Application Fee: \$2,300.00 / After-the-Fact: \$4,300.00

(includes \$200.00 advertising/noticing fee and \$100.00 fire review fee)

Please complete this application and attach all required documents. This will help staff process your request quickly and obtain necessary information without delay. If you have any questions, please call 305-809-3764.

PROPERTY DESCRIPTION: Site Address: 601 Truman Ave	
Zoning District: HNC-1	
Real Estate (RE) #:000127270-000000	& 00017270-000100
Property located within the Historic District?	
<b>APPLICANT:</b> □ Owner	🖾 Authorized Representative
Name: <u>Trepanier &amp; Associates</u> ,	Inc.
Mailing 1421 First Street #101	Address
City: Key West	State:FL, 33040_Zip
Home/Mobile Phone: NA	State: FL, 33040 Zip Office: 305-293-8983 Fax: 305-293-8748
Email:Thomas@owentrepanier.com	n
Name: <u>Venter Enterprises, LLC</u> Mailing 608 Griffin Lane  City: Key West	Address State: FL, 33040 Zip
City: Key West	State: FL, 33040 Zip Office: 6/0305-293-8983 Fax: 305-293-8748
Home/Mobile Phone: NA	Office: C/0303-293-8983 Fax: 303-293-8748
Email: $ extstyle  extsty$	com
Description of Proposed Construction, Devo	elopment, and Use:
	See attached
List and describe the specific variance(s) be	ing requested:
	See attached
Are there any easements, deed restrictions of the second states of the second s	or other encumbrances attached to the property?   Yes No cuments:

Vill any work be within the drip yes, provide date of landscape a	⊠ Yes □ N					
this variance request for habit	his variance request for habitable space pursuant to Section 122-1078?					
<b>lease fill out the relevant Site</b> pace and F.A.R. <i>provide square</i>			ng Coverage, Imp	pervious Surface, Op		
	Site I	Data Table				
	Code Requirement	Existing	Proposed	Variance Request		
Zoning	requirement		<u> </u>			
Flood Zone						
Size of Site						
Height	0000	2000000				
Front Setback	( 1 1 1	Cooottoo	hod )			
Side Setback	<del>                                     </del>	See attac	nea 🔾			
Side Setback	- Cu	www	burry			
Street Side Setback						
Rear Setback						
F.A.R						
Building Coverage						
Impervious Surface						
Parking						
Handicap Parking						
Bicycle Parking						
Open Space/ Landscaping						
Number and type of units						
Consumption Area or Number of seats						

This application is reviewed pursuant to Section 90-391 through 90-397 of the City of Key West Land Development Regulations (LDRs). The City's LDRs can be found in the Code of Ordinances online at <a href="http://www.municode.com/Library/FL/Key\_West">http://www.municode.com/Library/FL/Key\_West</a> under Subpart B.

\*Please note, variances are reviewed as quasi-judicial hearings, and it is improper for the owner or applicant to speak to a Planning Board member or City Commissioner about the hearing.

### **Standards for Considering Variances**

Before any variance may be granted, the Planning Board and/or Board of Adjustment must find all of the following requirements are met: Please print your responses.

- Existence of special conditions or circumstances. That special conditions and circumstances exist which are
  peculiar to the land, structure or building involved and which are not applicable to other land, structures
  or buildings in the same zoning district.
   Special conditions exist which creates undue burden limiting development potential on the property. Original
  use of the existing historic structure was as a gas station which dictated a large front setback to allow for
  vehicle traffic on and off the property and situated the building in the side and rear setbacks. As a result,
  historically sympathetic development on the rear lot together with compliance with parking regulations
  requires a large front setback. In addition, though the project will increase actual parking while reducing
  parking demand however, the act of enclosing existing outdoor activity within a HARC-approved building
  and building affordable housing, triggers the parking code.
- 2. Conditions not created by applicant. That the special conditions and circumstances do not result from the action or negligence of the applicant.
  - Conditions are not created by the applicant. The special conditions and circumstances of the property predate the current owner of this historic property. The proposed action of the owner is to enhance and redevelop the property to benefit the needs of the community by enclosing existing outdoor activity, reducing intensity and parking demand while adding employee housing.
- 3. Special privileges not conferred. That granting the variance(s) requested will not confer upon the applicant any special privileges denied by the land development regulations to other lands, buildings or structures in the same zoning district.
  - Special privileges will not be conferred upon the granting of the variance. The variance process is available to all property owners in this district, and if other owners attempt to construct affordable housing and increase off-street parking as part of their projects, they are entitled to the same process and consideration of fact.
- 4. Hardship conditions exist. That literal interpretation of the provisions of the land development regulations would deprive the applicant of rights commonly enjoyed by other properties in this same zoning district under the terms of this ordinance and would work unnecessary and undue hardship on the applicant.
  - Hardship conditions exist. Parking and rear setback requirements deny reasonable use of the property and prevents much needed affordable residential housing from being developed.
- 5. Only minimum variance(s) granted. That the variance(s) granted is/are the minimum variance(s) that will make possible the reasonable use of the land, building or structure.
  - Only the minimum variances are being requested to allow for reasonable development of the rear parcel. Storm water and impervious surface are improved and building coverage remains compliant.

6. Not injurious to the public welfare. That granting of the variance(s) will be in harmony with the general intent and purpose of the land development regulations and that such variances will not be injurious to the area involved or otherwise detrimental to the public interest or welfare.

The granting of this variance is not injurious to the public welfare, in fact it will allow for the placement of 4 affordable housing units for permanent residents. Reducing the intensity and maintaining the presence of recreational vehicle rental use on the property furthers the city's goal of promoting multi-modal and environmentally friendly transportation.

7. Existing nonconforming uses of other property shall not be considered as the basis for approval. That no other nonconforming use of neighboring lands, structures, or buildings in the same district, and that no other permitted use of lands, structures or buildings in other districts shall be considered grounds for the issuance of a variance.

Existing nonconforming uses of the other property are not considered as the basis for approval.

## The Planning Board and/or Board of Adjustment shall make factual findings regarding the following:

- That the standards established in Section 90-395 have been met by the applicant for a variance.
- That the applicant has demonstrated a "good neighbor policy" by contacting or attempting to contact all noticed property owners who have objected to the variance application, and by addressing the objections expressed by these neighbors. Please describe how you have addressed the "good neighbor policy."

REQUIRED SUBMITTALS: *All* of the materials listed below must be submitted in order to have a complete application. Applications will not be processed until all materials are provided. Please submit one (1) paper copy of the materials to the Planning Department along with one (1) electronic copy of materials on a flash drive.

- ☑ Correct application fee. Check may be payable to "City of Key West."
- ☑ Notarized verification form signed by property owner or the authorized representative.
- Notarized authorization form signed by property owner, if applicant is not the owner.
- ☑ Copy of recorded warranty deed
- ☑ Monroe County Property record card
- ☐ Signed and sealed survey (Survey must be within 10 years from submittal of this application)
- ☑ Site plan (plans **MUST** be signed and sealed by an Engineer or Architect)

#### **Description of Proposed Construction, Development, and Use:**

This application adjoins a major development plan and conditional use approval at 601 Truman Avenue and 919 Simonton Street.

601 Truman Avenue and 919 Simonton Street are two independent lots of record under common ownership. Both lots are currently used for the small recreational power-driven equipment rentals, low speed vehicle rentals, bicycle rentals, sales, service/repair, manufacturing, outdoor display, and indoor and outdoor storage commonly known as the "Moped Hospital". This project will aggregate the lots for the purposes of development.

We seek to reduce the scope and scale of the existing operation and convert the corner to a restaurant with food and drink service.

This application specifically seeks variance approval to reduce the capacity and intensity of the rentals, sales, service/repair, manufacturing and outdoor display and storage to allow for the adaptive reuse of the historic service station building as a restaurant use with food and drink service.

Phase I encompasses the adaptive reuse and restoration of the historic service station located on the 601 Truman Avenue parcel. The building will be interiorly renovated and exteriorly restored to become the flagship location of the Cuban Coffee Queen. Improvements to the site include stormwater management, landscaping, and parking. Outdoor display and storage will be dramatically reduced, and nonconforming fencing will be completely eliminated.

Phase II encompasses the 919 Simonton Street parcel. The existing 1,052 sq. ft. of nonconforming commercial structures will be removed and replaced with 1,775 sq. ft. of commercial floor area in a mixed-use building to contain the remaining rental vehicle activity indoors and create 4 units of deed restricted affordable employee housing. Like Phase I, Phase II site work will include improvements to setbacks, stormwater management, landscaping, open space, and parking.

Table 1, below, contains an inclusive list of development activities by property and phase.

## List and describe the specific variance(s) being requested:

- Variance to Sec. 108-572. Schedule of off-street parking requirements by use generally, of 119 auto spaces from the 124 spaces required to the 4 (1 ADA, 1 standard, 2 compact) spaces proposed (an improvement of the existing demand 135.3 auto spaces and 2 substandard-sized spaces existing).
- Variance to Sec. 108-641. Driveways, aisles, and stalls, of 1-ft. from the 9-ft parking stall width to the 2 8-ft wide proposed parking stalls (an improvement of the 2 narrower substandard-size spaces existing).
- Variance to Sec. 122-810.(4)a. Building coverage, of 3.4% from the 50% required to the 53.4% proposed in Phase II (42.1% building coverage existing).
- Variance to Sec. 122-810.(4)b. Impervious surface, of 32.9% from the 60% required to the 92.9% proposed in Phase II (an improvement of the 100% impervious surface existing).
- Variance to Sec. 122-810.(6)b. Side yard setback, of 2.8 ft. from the 5 ft. required to the 2.2 ft. proposed due to existing historic structure (0.0 ft. existing due to nonhistorical nonconforming structures).
- Variance to Sec. 122-810.(6)c. Rear yard setback, of 9.8 ft. from the 15 ft. required to the 5.2 ft proposed (0.0 ft. existing due to nonhistorical nonconforming structures).
- Variance to Sec. 122-810.(6)d. Street side setback, of 0.3 ft. from the 7.5 ft. required to the 7.2 ft. proposed due to existing historic structure (7.2 ft. existing).
- Variance to Sec. 122-776.(b). Minimum size dwelling, of 457 sq. ft. from the 750 sq. ft. required to the 293 sq. ft. proposed.

Table 1. Activity by Property and Phase:

	Historic	Property and Phase:	Prop	posed Use
Property	Use	Existing Use	Phase I	Phase II
			Convert the area and use of the 3,684 sq. ft. of outdoor storage of rental vehicles to restaurant seating, 1 new standard auto + 1 new ADA parking spaces, 16 new bicycle-scooter spaces, and new landscaping area, and maintain an existing area on the corner for approx. 5 rental vehicles.	
601 Service Truman Station		Small recreational power-driven equipment	Reduce accessory small vehicle sales, service/repair, and manufacturing.	
	rentals, sales, service/ repair, indoor and outdoor storage, and	Change licensing of the vehicle type of 50 small recreational power-driven vehicle rentals from scooter to golf carts/ electric cars.	No Change	
	manufacturing with 2,011 sq. ft. indoor and	Construct ADA restrooms.		
	4,633 sq. ft. of outdoor use.	Convert 1,604 sq. ft. of exiting indoor vehicular sales, service/repair, storage, and manufacturing area to restaurant-related uses (kitchen, seating, etc.), accessory retail, storage, and warehousing.		
			Reduce impervious surface by approximately 434 sq. ft. (a 4.2% improvement).	
			Create approx. 494 sq. ft. of landscaping.	
		Small recreational		Demolish 1,052 sq. ft. of nonconforming nonhistorical commercial structures used for vehicular service/repair, storage and manufacturing.
	Restaurant		Demolish 35 sq. ft. of nonconforming nonhistorical	Build 1,872 sq. ft. of commercial floor area to move vehicular service/repair, and storage area indoors.
919		repair, indoor and outdoor storage, and manufacturing with	commercial structure used for vehicular service/repair, storage, and manufacturing to construct a commercial restaurant grease trap.	Build 4 affordable accessory infill units of approximately 293-336 sq. ft. in size.
Simonton	Service	3,595 sq. ft. of outdoor use, inclusive of 1,060 sq. ft. of nonconforming	Change 2 substandard parking spaces to 2 compact-	Construct 8 new bicycle parking spaces for the affordable accessory infill units.
	Station	nonhistorical structures and 2 substandard	width auto parking spaces.	Reduce impervious surface by an additional 289 sq. ft. for 723 sq. ft. of open space (a 7.1% improvement).
		parking spaces.		Create approx. 289 sq. ft. of additional landscaping.
				Install stormwater management.

Table 2. Site Data (Aggregated 601 Truman & 919 Simonton):

Site Data	Daweithad/ Dawingd	Evicting	Propo	Compliance	
Site Data	Permitted/ Required	Existing	Phase 1	Phase 2	Compliance
Zoning	HNC-1	HNC-1	No Change	No Change	Complies
FLUM	HC	HC	No Change	No Change	Complies
Flood Zone	NGVD 29: X-Zone NAVD 88: AE 9	NGVD 29: X-Zone NAVD 88: AE 9	No Change	No Change	Complies
Year Built	-	Pre-1945	No Change	No Change	Complies
Site Size	4,000 sq. ft.	10,239 sq. ft.	No Change	No Change	Complies
Height	35 ft.	16 ft.	No Change	23.5 ft.	Complies
Density	16 du/ac (4 units) + 1 aff. du bonus	0	0	4 Affordable	Complies
Building Coverage	50% (5,120 sq. ft.)	42.1%	41.6%	53.4%	Variance of
	(5)=== 54: 13.)	(4,308 sq. ft.)	(4,260 sq. ft.)	(5,468 sq. ft.)	3.4%
Floor Area Ratio	1.0	0.4	0.4	0.5	Complies
		(4,308 sq. ft.)	(4,260 sq. ft.)	(5,080 sq. ft.)	
Impervious Surface	60% (6,143 sq. ft.)	100%	95.8% (9,805 sq. ft.)	92.9% (9,516 sq. ft.)	Improvement
Open Space	Ex: 20% (2,048 sq. ft.) Ph 1: 20% (2,048 sq. ft.) Ph 2: 25% (2,568 sq. ft.)	0%	4.2% (438 sq. ft.)	7.1% (723 sq. ft.)	Improvement
Landscape	20% (2,048 sq. ft.)	0%	4.8% (494 sq. ft.)	7.7% (783 sq. ft.)	Improvement
Setback – Front	5 ft.	5 ft.	5 ft.	5 ft.	Complies
Setback – Side	5 ft.	0 ft.	0 ft.	2.2 ft. <sup>2</sup>	Improvement
Setback – Street Side	7.5 ft.	7.2 ft.	7.2 ft.	7.2 ft.	No Change
Setback – Rear	15 ft.	0 ft.	0 ft.	5.2 ft.	Improvement
Parking – Auto	Existing = 135.3 Proposed = 124.0	2 spaces (substandard size)	4 spaces (1 standard, 2 compact + 1 ADA)	4 spaces (1 standard, 2 compact + 1 ADA)	Improvement
Parking – Bicycle/Scooter	Existing = 14.3 Proposed = 24.0	0 spaces	16 spaces	24 spaces	Complies

 $<sup>^1</sup>$  Pursuant to Sec. 108-346(b), mixed use open space is based on the proportion of residential area (1,531 sq. ft. or 13% of total area) and nonresidential area (10,159 sq. ft. or 87% of total area).  $^2$  Existing historic structure sits 2.2 ft away from lot line to remain; existing accessory structure creating a 0-ft

setback at lot line to be fully removed.



The Monroe County Property Appraiser's office maintains data on property within the County solely for the purpose of fulfilling its responsibility to secure a just valuation for ad valorem tax purposes of all property within the County. The Monroe County Property Appraiser's office cannot guarantee its accuracy for any other purpose. Likewise, data provided regarding one tax year may not be applicable in prior or subsequent years. By requesting such data, you hereby understand and agree that the data is intended for ad valorem tax purposes only and should not be relied on for any other purpose.

By continuing into this site you assert that you have read and agree to the above statement.

#### Summary

 Parcel ID
 00017270-000000

 Account#
 1017736

 Property ID
 1017736

 Millage Group
 10KW

Location Address 601 TRUMAN Ave. KEY WEST

Legal Description KW PT LOT 1 SQR 7 TR 4 G2-177 OR807-1018/20 OR976-9/11 OR1706-2011/12 OR2662-2113/14 OR3049-1163

(Note: Not to be used on legal documents.)

Neighborhood 32080 Property Class SERVICE SHOPS (2500) Subdivision

Sec/Twp/Rng 06/68/25
Affordable Housing No



#### Owner

#### VENTER ENTERPRISES LLC

608 Griffin Ln Key West FL 33040

	2020	2019	2018	2017
+ Market Improvement Value	\$179,730	\$179,730	\$180,060	\$180,060
+ Market Misc Value	\$18,271	\$18,271	\$18,271	\$18,271
+ Market Land Value	\$731,205	\$838,141	\$809,239	\$379,505
= Just Market Value	\$929,206	\$1,036,142	\$1,007,570	\$577,836
= Total Assessed Value	\$769,098	\$699,180	\$635,619	\$577,836
- School Exempt Value	\$0	\$0	\$0	\$0
= School Taxable Value	\$929,206	\$1,036,142	\$1,007,570	\$577,836

Land Use	Number of Units	Unit Type	Frontage	Depth
(2500)	6 644 00	Square Foot	67	99

#### **Commercial Buildings**

Style SERV SHOPS ETC / 25C

Gross Sa Ft 2.596 Finished Sq Ft Perimiter 2,150 0 Stories Interior Walls C.B.S. **Exterior Walls** Roof Material Exterior Wall1 Exterior Wall2 C.B.S. Foundation **Ground Floor Area** Floor Cover Full Bathrooms Half Bathrooms 0 Heating Type Year Built

Year Remodeled
Effective Year Built 1994
Condition

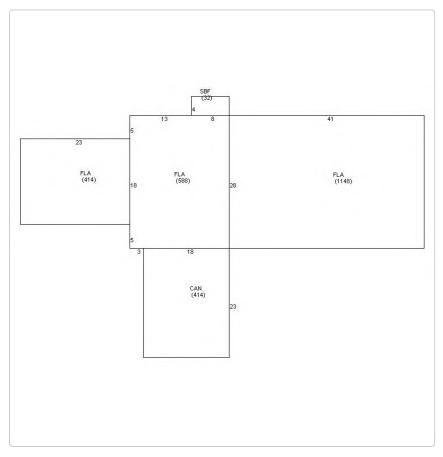
Code	Description	Sketch Area	Finished Area	Perimeter
CAN	CANOPY	414	0	0
FLA	FLOOR LIV AREA	2,150	2,150	0
SBF	UTIL FIN BLK	32	0	0
TOTAL		2 506	2 150	n

Description	Year Built	Roll Year	Quantity	Units	Grade
CONC PATIO	1975	1976	1	4080 SF	2
CH LINK FENCE	1980	1981	1	336 SF	1
CONC PATIO	1980	1981	1	360 SE	2

Sale Date	Sale Price	Instrument	Instrument Number	Deed Book	Deed Page	Sale Qualification	Vacant or Improved
9/30/2020	\$1,525,000	Warranty Deed	2285415	3049	1163	99 - Unqualified	Improved
12/12/2013	\$825,000	Warranty Deed		2662	2113	05 - Qualified	Improved
6/27/2001	\$411,000	Warranty Deed		1706	2011	M - Unqualified	Improved

Notes <b>♦</b>	Permit Type ◆	Amount <b>♦</b>	Date Completed <b>♦</b>	Date Issued <b>♦</b>	Number <b>♦</b>
BLOVK-IN 2 A/C HOLES		\$1,500	11/5/2004	8/2/2004	04-2583
INSTALL 3 A/C,DUCTLESS		\$4,800	11/5/2004	7/13/2004	04-2302
CLEAN/PAINT BLDG		\$1,000	10/7/2002	5/7/2002	0201175
27 SOS RUBBER ROLL ROOFIN		\$10,000	12/7/2000	2/11/2000	0000347

#### Sketches (click to enlarge)





No data available for the following modules: Buildings, Mobile Home Buildings, Exemptions.

User Privacy Policy GDPR Privacy Notice Last Data Upload: 10/21/2020, 2:31:43 AM



Version 2.3.91



The Monroe County Property Appraiser's office maintains data on property within the County solely for the purpose of fulfilling its responsibility to secure a just valuation for ad valorem tax purposes of all property within the County. The Monroe County Property Appraiser's office cannot guarantee its accuracy for any other purpose. Likewise, data provided regarding one tax year may not be applicable in prior or subsequent years. By requesting such data, you hereby understand and agree that the data is intended for ad valorem tax purposes only and should not be relied on for any other purpose.

By continuing into this site you assert that you have read and agree to the above statement.

#### Summary

 Parcel ID
 00017270-000100

 Account#
 8804016

 Property ID
 8804016

 Millage Group
 10KW

Location Address 919 SIMONTON St, KEY WEST

Legal Description KW PT LOT 1 SQR 7TR 4 OR84-460/462 OR807-1018/1020 OR976-9/11 OR1706-2011/12 OR2662-2113/14 OR3049-1163

Neighborhood Property Class PARKING LOT (2800)

(Note: Not to be used on legal documents.)
32080
PARKING LOT (2800)

Subdivision
Sec/Twp/Rng 06/68/25
Affordable Housing No

#### Owner

VENTER ENTERPRISES LLC

608 Griffin Ln Key West FL 33040

Land Use

	2020	2019	2018	2017
+ Market Improvement Value	\$0	\$0	\$0	\$0
+ Market Misc Value	\$0	\$0	\$0	\$0
+ Market Land Value	\$442,365	\$557,764	\$552,552	\$259,128
= Just Market Value	\$442,365	\$557,764	\$552,552	\$259,128
= Total Assessed Value	\$344,898	\$313,544	\$285,040	\$259,128
- School Exempt Value	\$0	\$0	\$0	\$0
= School Taxable Value	\$442,365	\$557,764	\$552,552	\$259,128

(2800)		3,595.00		Square Foot		0	0	
Sale Date	Sale Price	Instrument	Instrument Number	Deed Book	Deed Page	Sale Qualification	Vacant or Improved	
9/30/2020	\$1,525,000	Warranty Deed	2285415	3049	1163	99 - Unqualified	Improved	
12/12/2013	\$825,000	Warranty Deed		2662	2113	05 - Qualified	Improved	
6/27/2001	\$1	Warranty Deed		1706	2011	M - Unqualified	Improved	

Unit Type



Number of Units

No data available for the following modules: Buildings, Commercial Buildings, Mobile Home Buildings, Yard Items, Exemptions, Permits, Sketches (click to enlarge), Photos.

<u>User Privacy Policy</u> <u>GDPR Privacy Notice</u>

ast Data <u>Upload: 10/21/2020, 2:31:43 AM</u>

Schneider GEOSPATIAL

Depth

Frontage

Version 2.3.91

Doc # 2285415 Bk# 3049 Pg# 1163 Recorded 10/9/2020 at 12:32 PM Pages 6 Filed and Recorded in Official Records of MONROE COUNTY KEVIN MADOK REC: \$52.50 Deed Doc Stamp \$10,675.00

Prepared by and return to:
Gregory S. Oropeza, Esq.
Attorney at Law
Oropeza Stones Cardenas, PLLC
221 Simonton Street
Key West, FL 33040
305-294-0252
File Number: 20-619
Consideration: \$1,525,000.00

Parcel Identification No. 00017270-000000 and 00017270-000100

\_[Space Above This Line For Recording Data]\_\_\_\_\_

# **Warranty Deed**

(STATUTORY FORM - SECTION 689.02, F.S.)

This Indenture made this \_\_\_\_\_\_\_\_ day of September, 2020 between Square Foot Properties, Inc., a Florida corporation whose post office address is 22 Spoonbill Way, Key West, FL 33040 of the County of Monroe, State of Florida, grantor\*, and Venter Enterprises, LLC, a Florida limited liability company whose post office address is 608 Griffin Lane, Key West, FL 33040 of the County of Monroe, State of Florida, grantee\*,

Witnesseth that said grantor, for and in consideration of the sum of TEN AND NO/100 DOLLARS (\$10.00) and other good and valuable considerations to said grantor in hand paid by said grantee, the receipt whereof is hereby acknowledged, has granted, bargained, and sold to the said grantee, and grantee's heirs and assigns forever, the following described land, situate, lying and being in Monroe County, Florida, to-wit:

On the Island of Key West and is known as a part of Tract Four according to William A. Whitehead's map of said island, delineated in February, 1829, and is further known as a part of Lot Two in Square Number Seven according to Simonton & Wall's Addition to Key West, recorded in Deed Book "E", Page 245, of the Public Records of Monroe County, Florida, but is now better known and described as part of Lot One of Block One, according to a diagram of Charles R. Pierce's Subdivision of Lots One and Two, Square Seven in said Tract Four, according to C.W. Tift's map dated 1874, which diagram of Charles R. Pierce's is recorded in Plat Book 1 on Page 20, of the Public Records of Monroe County, Florida. Said part of Lot One according to Charles R. Pierce's diagram being described by metes and bounds as follows:

Commencing at the corner of Division and Simonton Streets and running thence in a Northeasterly direction along the Northwesterly side of Division Street Ninety-nine (99) feet and Two (2) inches; thence at right angles in a Northwesterly direction Sixty-seven (67) feet; thence at right angles in a Southwesterly direction Ninety-nine (99) feet and Two (2) inches out to Simonton Street; thence at right angles in a Southeasterly direction along Simonton Street Sixty-seven (67) feet to the Point of Beginning.

#### AND

On the Island of Key West and is known as a part of Tract Four (4), according to William A. Whitehead's map of said Island delineated in February, 1829, and is further known as a part of Lot Two (2), in Square Seven (7), according to Simonton and Wall's Addition to Key West, recorded in Deed Book "E", Page 245, of the Public Records of Monroe County, Florida, but is now better known and described as part of Lot One (1) and part of Lot Two (2), of Block One (1), according to a diagram of Charles R. Pierce's subdivision of Lots One (1) and Two (2), Square Seven (7), in said Tract Four (4), according to C.W. Tift's map, dated 1874, which diagram of Charles R. Pierce's subdivision is recorded in Plat Book 1, at Page 20, of the Public Records of Monroe County, Florida.

DoubleTime®

Doc. # 2285415 Page Number: 2 of 6

Commencing at a point on the Northeasterly side of Simonton Street, distant 67 feet Northwesterly from the corner of the intersection of Simonton Street and Truman Avenue (formerly Division Street) and from said point run thence North 38° 30' West 36.25 feet; thence North 51° 30' East 99.165 feet; thence South 38° 30' East 36.25 feet; thence South 51° 30' West 99.2 feet to the Point or Place of Beginning on Simonton Street.

Subject to taxes for 2020 and subsequent years; covenants, conditions, restrictions, easements, reservations and limitations of record, if any.

and said grantor does hereby fully warrant the title to said land, and will defend the same against lawful claims of all persons whomsoever.

\* "Grantor" and "Grantee" are used for singular or plural, as context requires.

In Witness Whereof, grantor has hereunto set grantor's hand and seal the day and year first above written.

Signed, sealed and delivered in our presence:

Square Foot Properties, Inc., a Florida corporation

Lisa J. Smith-Duffy, President

Printed Name of Witness

ANN HINES

Signature of Witness

JANE CUMBERPATCH

Printed Name of Witness

Warranty Deed (Statutory Form) - Page 2

DoubleTime®

Doc. # 2285415 Page Number: 3 of 6

State of	London	
Countyof_	England.	-
J	0	-

The foregoing instrument was acknowledged before me by means of [X] physical presence or [] online notarization, this 26 day of September, 2020 by Lisa J. Smith-Duffy, President of Square Foot Properties, Inc., a Florida corporation, on behalf of the corporation. We/she [] is personally known to me or [] has produced

Notary Public

Printed Name:

BALDEU. K. BATTU

My Commission Expires:

- PV - G

This 28th September 2020

Warranty Deed (Statutory Form) - Page 3

DoubleTime®

Doc. # 2285415 Page Number: 4 of 6

Prepared by and Return to: Oropeza Stones & Cardenas 221 Simonton Street Key West, FL 33040

# RESOLUTIONS OF CORPORATE BOARD AUTHORIZING EXECUTION OF SALE OF ALL ASSETS NOT IN THE ORDINARY COURSE OF BUSINESS AND SHAREHOLDER APPROVAL AND COMPLIANCE WITH FLORIDA STATUTES §607.1202

LISA J. SMITH-DUFFY, the President/Secretary/Treasurer, sole Director and sole Shareholder of SQUARE FOOT PROPERTIES, INC., a Florida corporation (the "Corporation"), does hereby certify as follows:

- 1. I am the duly elected and qualified President/Secretary/Treasurer of SQUARE FOOT PROPERTIES, INC., a Florida corporation (the "Corporation") and the keeper of the records and corporate seal of said Corporation.
- 2. The Corporation owns fee simple title to real properties located 601 Truman Avenue, Key West, Florida and 919 Simonton Street, Key West, Florida, which properties are more particularly described as follows:

On the Island of Key West and is known as a part of Tract Four according to William A. Whitehead's map of said island, delineated in February, 1829, and is further known as a part of Lot Two in Square Number Seven according to Simonton & Wall's Addition to Key West, recorded in Deed Book "E", Page 245, of the Public Records of Monroe County, Florida, but is now better known and described as part of Lot One of Block One, according to a diagram of Charles R. Pierce's Subdivision of Lots One and Two, Square Seven in said Tract Four, according to C.W. Tift's map dated 1874, which diagram of Charles R. Pierce's is recorded in Plat Book 1 on Page 20, of the Public Records of Monroe County, Florida. Said part of Lot One according to Charles R. Pierce's diagram being described by metes and bounds as follows:

Commencing at the corner of Division and Simonton Streets and running thence in a Northeasterly direction along the Northwesterly side of Division Street Ninety-nine (99) feet and Two (2) inches; thence at right angles in a Northwesterly direction Sixty-seven (67) feet; thence at right angles in a Southwesterly direction Ninety-nine (99) feet and Two (2) inches out to Simonton Street; thence at right angles in a Southeasterly direction along Simonton Street Sixty-seven (67) feet to the Point of Beginning.

#### AND

On the Island of Key West and is known as a part of Tract Four (4), according to William A. Whitehead's map of said Island delineated in February, 1829, and is further known as a part of Lot Two (2), in Square Seven (7), according to Simonton and Wall's Addition to Key West, recorded in Deed Book "E", Page 245, of the Public Records of Monroe County, Florida, but is now better known and described as part of Lot One (1) and part of Lot Two (2), of Block One (1), according to a diagram of Charles R. Pierce's subdivision of Lots One (1) and

on a anti-tration de como como como a manda a compaña de la compa

Doc. # 2285415 Page Number: 5 of 6

DocuSign Envelope ID: FE049BE5-016F-466C-91ED-94E04E812F06

Two (2), Square Seven (7), in said Tract Four (4), according to C.W. Tift's map, dated 1874, which diagram of Charles R. Pierce's subdivision is recorded in Plat Book 1, at Page 20, of the Public Records of Monroe County, Florida.

Commencing at a point on the Northeasterly side of Simonton Street, distant 67 feet Northwesterly from the corner of the intersection of Simonton Street and Truman Avenue (formerly Division Street) and from said point run thence North 38° 30' West 36.25 feet; thence North 51° 30' East 99.165 feet; thence South 38° 30' East 36.25 feet; thence South 51° 30' West 99.2 feet to the Point or Place of Beginning on Simonton Street.

(collectively the "Property")

3. The following is a true and correct copy of resolutions duly adopted at a special meeting of the Board of Directors of SQUARE FOOT PROPERTIES, INC., a Florida corporation held in accordance with its bylaws at its offices located in Key West, Florida, on the \_\_\_\_\_ day of September, 2020, and the same are now in full force and effect.

## **COPY OF RESOLUTIONS**

RESOLVED that the execution and delivery of that certain Commercial Contract (the "Contract") dated August 10, 2020, for the purchase and sale of the Property, by and between, SQUARE FOOT PROPERTIES, INC., a Florida corporation, as Seller, and MARIUS VENTER, which Contract was assigned to VENTER ENTERPRISES, LLC, a Florida limited liability company, as Buyer, and any and all amendments thereto (the "Contract Documents"), and other documents referred to therein, and/or related thereto are hereby ratified and approved; and

FURTHER RESOLVED that the taking of any and all necessary action to consummate purchase and sale of the Property (the "Purchase and Sale Transaction") and the execution of all documents by LISA J. SMITH-DUFFY, on behalf of the Corporation, to effect said Purchase and Sale Transaction, are hereby ratified and approved; and

FURTHER RESOLVED that, the Purchase and Sale Transaction is a disposition of all or substantially all of the Company's property otherwise than in the usual and regular course of business, requiring approval of all shareholders in accordance with the requirements of Florida Statutes §607.1202; and

4. The following named person has been duly elected to the office of President of SQUARE FOOT PROPERTIES, INC., a Florida corporation, he/she continues to hold this office at the present time, and the signature appearing hereon is the genuine, original signature of said person;

LISA J. SMITH-DUFFY, as President

5. LISA J. SMITH-DUFFY, is duly authorized to enter into the Purchase and Sale Transaction, and is duly authorized to execute any and all documents on behalf of the Corporation, in connection with said transaction.

Doc. # 2285415 Page Number: 6 of 6

WHEREOF, I have hereunto affixed my name as President/Secretary/Treasurer of said Corporation, this \_\_\_\_\_ day of September, 2020.

SQUARE FOOT PROPERTIES, INC., a Florida corporation,

LISA J. SMITH-DUFFY, President/Secretary/Treasurer

I / WE HEREBY CERTIFY that I/we are all of the directors of SQUARE FOOT PROPERTIES, INC., a Florida corporation and that the foregoing is a true and correct copy of resolutions passed as therein set forth, and that the same are now in full force and effect, and that the Purchase and Sale Transaction referenced therein is approved.

LISA J. SMITH-DUFFY, sole director of SQUARE FOOT

PROPERTIES, INC., a Florida corporation

I/WE HEREBY CERTIFIY that I/we are all of the shareholders of SQUARE FOOT PROPERTIES, INC., a Florida corporation, and that the foregoing is a true and correct copy of resolutions passed as therein set forth, and that the same are now in full force and effect, and that the Purchase and Sale Transaction referenced therein is approved.

LISA J. SMITH-DUFFY, sole shareholder of SQUARE FOOT

PROPERTIES, INC., a Florida corporation



Department of State / Division of Corporations / Search Records / Search by Entity Name /

## **Detail by Entity Name**

Florida Limited Liability Company VENTER ENTERPRISES, LLC

**Filing Information** 

**Document Number** L20000269804

**FEI/EIN Number** NONE

**Date Filed** 09/08/2020

State FL

**Status ACTIVE** 

**Principal Address** 

**601 TRUMAN AVENUE** KEY WEST, FL 33040

**Mailing Address** 

608 GRIFFIN LANE KEY WEST, FL 33040

Registered Agent Name & Address

VENTER, MARIUS L 608 GRIFFIN LANE KEY WEST, FL 33040

Authorized Person(s) Detail

Name & Address

Title AMBR

VENTER, MARIUS L **608 GRIFFIN LANE** KEY WEST, FL 33040

**Annual Reports** 

No Annual Reports Filed

**Document Images** 

09/08/2020 -- Florida Limited Liability

View image in PDF format

# **City of Key West Planning Department**



# **Authorization Form**

(Where Owner is a Business Entity)

Please complete this form if someone other than the owner is representing the property owner in this matter.

, Marius Venter	
Please Print Name of person	on with authority to execute documents on behalf of entity
Manager	Venter Enterprises, LLC
Name of office (President, Manag	ing Member) Name of owner from deed
authorize Trepanier and A	ssocaiates, Inc.
Ple	ease Print Name of Representative
to be the representative for this applica	tion and act on my/our behalf before the City of Key West.
to be the representative to this approx	
Signafure of person with	anthority to execute documents on behalf on entity owner
	10/16/2020
Subscribed and sworn to (or affirmed)	before me on this
<sub>by</sub> Marius Venter	
Name of person with an	uthority to execute documents on behalf on entity owner
He/She is personally known to me or h	nas presentedas identification
	<b>~~~~~</b>
Notary's Signature and Seal	Notary Public State of Florida Lauren Christine Mongelli
Notary's Signature and Seal	My Commission GG 909917 Expires 07/11/2023
Laurana Managalli	£
Name of Acknowledger typed, printed or	stamped
Commission Number, if any	



Commission Number, if any

# City of Key West Planning Department Verification Form

(Where Applicant is an entity)

I, Thomas Francis-Siburg , in my capacity as _	Associate
(print name)	(print position; president, managing member)
of Trepanier & Associates, Inc.	
(print name o	f entity)
being duly sworn, depose and say that I am the Authoriz the deed), for the following property identified as the su	red Representative of the Owner (as appears on bject matter of this application:
601 Truman Ave & 919 Simonton Stree	t
Street address of suit	eject property
I, the undersigned, declare under penalty of perjury un Authorized Representative of the property involved in a drawings and sketches attached hereto and all the statement true and correct.	his application; that the information on all plans
In the event the City or the Planning Department relies untrue or incorrect, any action or approval based on said	on any representation herein which proves to be representation shall be subject to revocation.
Mony Sit	
Signature of Applicant	
Subscribed and sworn to (or affirmed) before me on this	3-27-2021 by
Thomas Francis - Siburg. Name of Applicant	date
He/She is personally known to me or has presented	as identification.
Notary's Signature and Seal  Rich as A Puent  Name of Acknowledger typed, printed or stamped	RICHARD PUENTE  Notary Public – State of Florida  Commission # GG 168119  My Comm. Expires Mar 2, 2022  Bonded Ihrough National Notary Assn.
G & 168119	



Post Office Box 1409 Key West, FL 33041-1409 (305) 809-3700

August 27, 2013

Mr. Gregory Oropeza Smith / Oropeza, P.L. 138-142 Simonton Street Key West, FL 33040

Subject: Moped Hospital - Grandfathering

Dear Greg:

Yes, as we discussed this afternoon, Moped Hospital is grandfathered from the recently passed ordinance on recreational vehicle rentals, in that the business may have up to 177 moped, 50 electric car and 150 bicycle licenses, even though not all are presently utilized. This operations will be subject to registration, reporting and decal provisions.

Very truly yours,

Donald Leland Craig

Cc: Larry Erskine, ESQ.

# **Business Tax Receipt**

This Document is a business tax receipt Holder must meet all City zoning and use provisions. P.O. Box 1409, Key West, Florida 33040 (305) 809-3955

**Business Name** 

MINTY'S GOLF CART AND SCOOTER RENTALS

Location Addr

601 TRUMAN AVE

Lic NBR/Class

LIC2020-

TRANSPORTATION SERVICES

Issued Date

000666 11/17/2020

Expiration Date: September 30, 2021

SCOOTERS JET SKIS AND OTHER MOTOR DRIVEN VEHICLE

**RENTALS** 

Comments:

**AUTHORIZED FOR 177 MOPEDS / 50 E-CARS** 

Restrictions:

MINTY'S GOLF CART AND SCOOTER

This document must be prominently displayed.

RENTALS

**601 TRUMAN AVE** 

MINTY'S LLC

# **Business Tax Receipt**

This Document is a business tax receipt Holder must meet all City zoning and use provisions. P.O. Box 1409, Key West, Florida 33040 (305) 809-3955

**Business Name** 

MINTY'S GOLF CART & SCOOTER RENTALS

Location Addr

601 TRUMAN AVE

Lic NBR/Class

LIC2020-

TRANSPORTATION SERVICES

000667

**Issued Date** 

9/30/2020

Expiration Date: September 30, 2021

BICYCLES EQUIPMENT AND OTHER NON MOTOR DRIVEN RENTALS

Comments:

**AUTHORIZED FOR 150 BICYCLE RENTALS** 

Restrictions:

MINTY'S GOLF CART & SCOOTER

This document must be prominently displayed.

**RENTALS** 

**601 TRUMAN AVE** 

MINTY'S LLC

# **Business Tax Receipt**

This Document is a business tax receipt Holder must meet all City zoning and use provisions. P.O. Box 1409, Key West, Florida 33040 (305) 809-3955

**Business Name** 

MINTY'S GOLF CART & SCOOTER RENTALS

Location Addr

601 TRUMAN AVE

Lic NBR/Class

LIC2020-

RETAIL WHOLESALE OR MAIL ORDER

Issued Date

000668 11/17/2020

Expiration Date: September 30, 2021

RETAIL ESTABLISHMENT 0 TO 500 SQ FT

Comments:

**RETAIL MOPEDS** 

Restrictions:

MINTY'S GOLF CART & SCOOTER

**RENTALS** 

**601 TRUMAN AVE** 

This document must be prominently displayed.

MINTY'S LLC

# **Business Tax Receipt**

This Document is a business tax receipt Holder must meet all City zoning and use provisions. P.O. Box 1409, Key West, Florida 33040 (305) 809-3955

**Business Name** 

LLOYD'S TROPICAL BIKE TOUR

Location Addr

601 TRUMAN AVE

Lic NBR/Class

2223

MISCELLANEOUS OTHER SERVICES

**Issued Date** 

7/6/2020

Expiration Date: September 30, 2021

MISCELLANEOUS OTHER SERVICE

Comments:

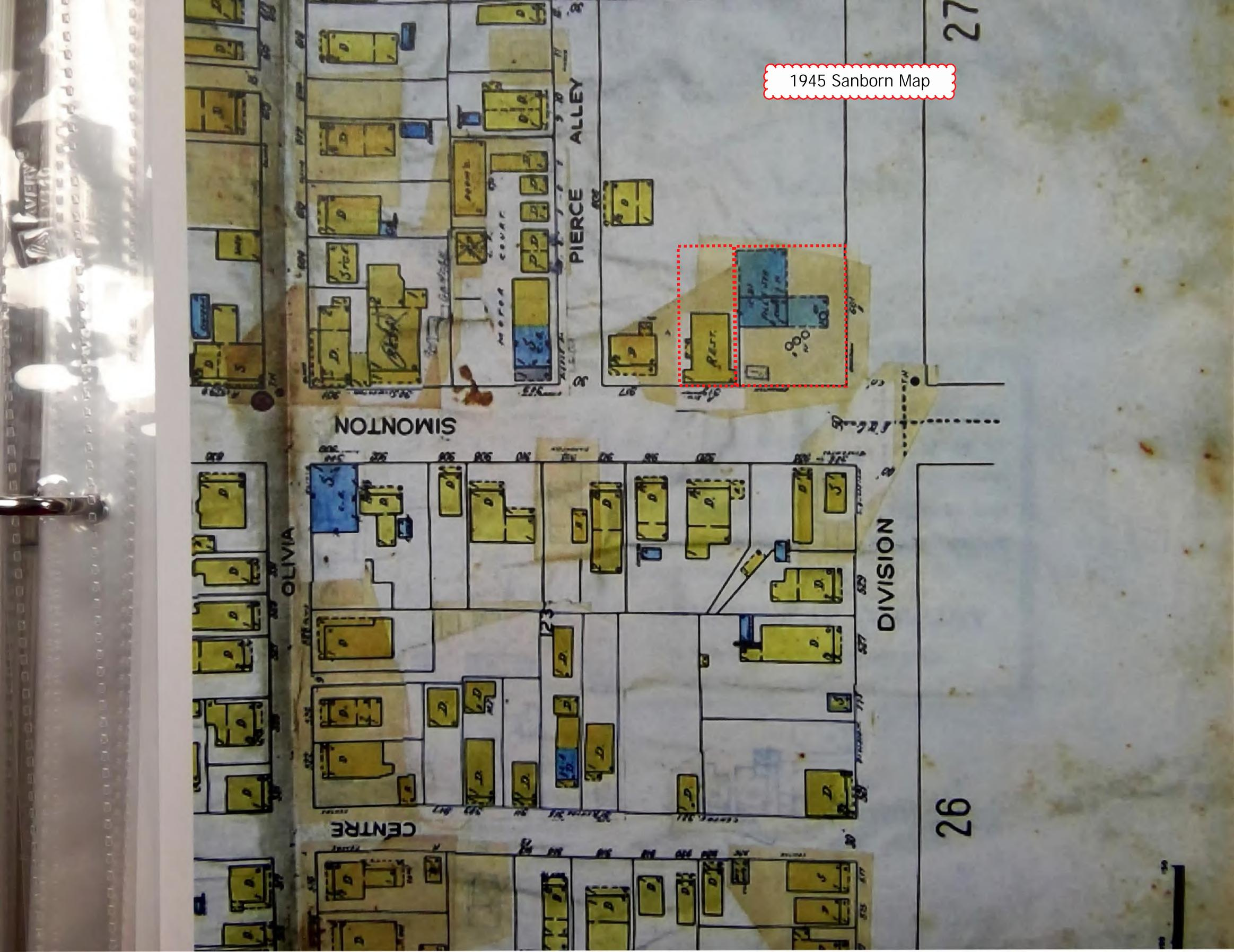
**BIKE TOUR** 

Restrictions:

LLOYD'S TROPICAL BIKE TOUR 110 C PEARY COURT

This document must be prominently displayed.

MAGER, S LLOYD





# = INON PIPE. = LENOTH = SURVEYOR BUSINESS NUMBER = MEASURED AND RECORD = MEASURED = MANHOLE = NORTH NUMBER = NAIL AND DIS = NO IDENTIFICATION NUMBER = NOT TO SCALE = OFFICIAL RECORDS BOOK = MINUTE OR FEET = SECOND OR INCH = PLAT PAVEMENT = PLAT BOOK = POINT OF COMPOUND CURVATURE = POINT OF CURVATURE = PLANTER = PROFESSIONAL LAND SURVEYOR POINT OF INTERSECTION = PUINT OF COMMENCE = POINT OF TERMINATION = POINT OF REVERSE CURVATURE = PROFESSIONAL SURVEYOR AND MAPPER = RADIUS OR RECORD = REGULAR = RANGE = REGISTERED LAND SURVEYOR = PICHT OF WAY RIGHT OF WAY STATION TANGENT SANITARY SEWER

ABBREVIATIONS

AIR CONDITIONER

= CONCRETE = CONCRETE POST

EDGE OF PAVEMENT

FLORIDA POWER AND LIGHT

FOUND IRON PIPE

= IRON PIPE.

CONCRETE, BLOCK, STUCCO

= DELTA
= DELTA
= DUCTILE IRON PIPE
= EAST
= ENGINEERING BUSINESS NUMBER
= ELECYATION
= ELECTRIC
= ENCROACHMENT

CATCH BAS

= CLEAR

## FLOOD INFORMATION:

COMMUNITY NUMBER : 120168 PANEL NUMBER 12087C1516 DATE OF FIRM FIRM ZONE

## FIELD WORK INFORMATION

DATE SIGNED AND SEALED :03-24-2020 REVISED FIELD SURVEY

## SYMBOL LEGEND:

CONC. POLE



TRAFFIC SIGNAL BOX

FIRE HYDRANT

STORM SEWER/CATCH BASIN

■ WATER METER

→ SIGN

₩ WATER VALVE EL.1.05 ELEVATIONS

⇒ TRAFFIC LANE FLOW

CENTER LINE

M MONUMENT LINE

Ø DIAMETER.

#### SURVEYOR'S NOTES

- EXAMINATION OF THE ABSTRACT OF THE TITLE WILL HAVE TO BE MADE TO DETERMINE RECORD INSTRUMENTS IF ANY, AFFECTING THE PROPERTY
- 2. LOCATION AND IDENTIFICATION OF UNDERGROUND ENCROACHMENTS OR UTILITIES ON AND/OR ADJACENT TO THE PROPERTY WERE NOT SECURED AS SUCH INFORMATION WAS
- 3. NO SEARCH OF PUBLIC RECORDS HAS BEEN MADE (BY THIS OFFICE) FOR ACCURACY AND OR OMISSIONS 4. THIS CERTIFICATION IS ONLY FOR THE LANDS AS DÈSCRIBED, IT IS NOT A CERTIFICATION OF TITLE, ZONING, EASEMENTS, OR FREEDOM FROM ENCUMBRANCES, "TITLE" ABSTRACT
- 5. THERE MAY BE ADDITIONAL RESTRICTIONS THAT ARE NOT SHOWN ON THIS SURVEY THAT MAY BE FOUND IN THE PUBLIC RECORDS OF THIS COUNTY.
- . THIS SURVEY HAS BEEN PREPARED FOR THE EXCLUSIVE USE OF ENTITIES NAMED HEREON AND THE CERTIFICATION DOES NOT EXTEND TO ANY UNNAMED PARTY. IMENSIONS, BEARINGS OR ANGLES INDICATED HEREIN ARE MEASURED AND ARE THE SAME AS PLAT VALUES UNLESS OTHERWISE INDICATED BEARINGS ARE BASED ON SHOWN
- PLAT VALUES (IF ANY) OR AN ASSUMED VALUE. R ALL RIGHTS OF WAYS SHOWN ARE PUBLIC UNLESS OTHERWISE NOTED
- UTILITY FACILITIES WITHIN UTILITY EASEMENTS NOT NOTED AS VIOLATIONS, DRIVEWAYS OR PORTIONS THEREOF WITHIN ROADWAYS NOT NOTED AS VIOLATIONS OR ENCROACHMENTS.
- 10. THE LEGAL DESCRIPTION WAS FURNISHED BY THE CLIENT
- 11. THIS DRAWING IS PROPERTY OF ZURWELLE-WHITTAKER, INC AND CANNOT BE REPRODUCED WITHOUT WRITTEN CONSENT

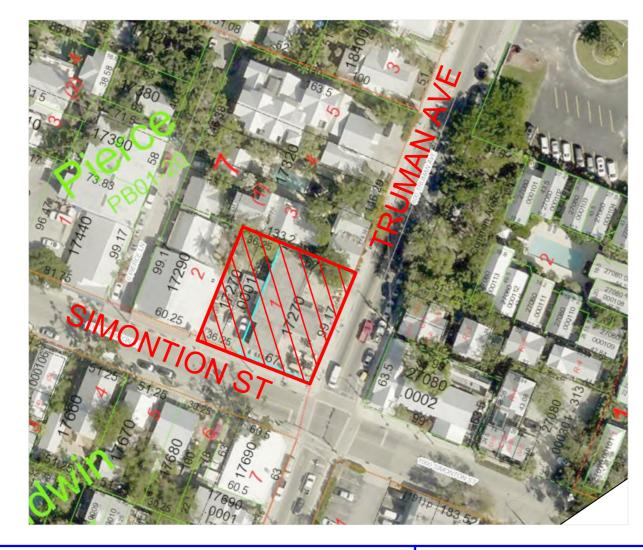
  12. THE ELEVATION INFORMATION SHOWN HEREON (IF ANY) IS RELATIVE TO THE NATIONAL GEODETIC VERTICAL DATUM, (N.G.V.D.), OF 1929 UNLESS OTHER WISE NOTED 13. BENCHMARK USED: NGS BENCHMARK & FPRN (SEE BENCHMARK INFO.)
- 14. COORDINATES SHOWN ARE RELATIVE TO THE NORTH AMERICAN DATUM OF 1983/90 AS BASED ON THE STATE OF FLORIDA'S D.O.T. FLORIDA PERMANENT REFERENCE NETWORK (F.P.R.N.) A GPS/GNSS REFERENCE NETWORK. BASE STATION USED: FLKW (KEY WEST STATION)

  15. COORDINATE CONVERSIONS (IF ANY) HAVE BEEN CONVERTED USING CORPSCON VERSION 6.6.1, FROM U.S. ARMY CORPS OF ENGINEERS. ALEXANDRIA, VIRGINA.
- 16. UNLESS IT BEARS THE SIGNATURE AND THE ORIGINAL RAISED SEAL OF A FLORIDA LICENSED PROFESSIONAL SURVEYOR AND MAPPER, THIS DRAWING SKETCH, PLAT OR MAP IS FOR INFORMATIONAL PURPOSES ONLY AND IS NOT VALID.
- 17. ACCURACY OF HORIZONTAL CONTROL:(FOR EXPECTED USE OF LAND AS DEFINED BY (5J-17)) THE FIELD MEASUREMENTS VERIFIED BY CALCULATIONS OF A CLOSED GEOMETRIC FIGURE BASED UPON FIELD INFORMATION TAKEN IN THE FIELD BY TOTAL STATION AND OR GPS.

  X COMMERCIAL/HIGH RISK LINEAR: 1 FOOT IN 10,000 FEET

SUBURBAN LINEAR: 1 FOOT IN 7.500 FEET LINEAR: 1 FOOT IN 5,000 FEET

# LOCATION MAP (N.T.S.)



#### BENCHMARK INFORMATION:

National Geodetic Survey, Retrieval Date = MARCH 24, 2020
AA0019 DESIGNATION - V 267
AA0019 STATE/COUNTY- FL/MONROE
AA0019 COUNTRY - US
AA0019 USGS QUAD - KEY WEST (2018)
AA0019\* NAD 83(1986) POSITION- 24 33 12.00 (N) 081 47 43.41 (W)
AA0019\* NAVD 88 ORTHO HEIGHT - 1.789 (meters) 5.87 (feet) ADJUSTED AA0019 GEOID HEIGHT - -21.764 (meters)
AA0019 DYNAMIC HEIGHT - 1.786 (meters) GEÓID18 5.86 (feet) COMP AA0019 MODELED GRAVITY - 978,953.7 (mgal) AA0019 VERT ORDER - FIRST CLASS II
AA0019.The orthometric height was determined by differential leveling and

AA0019.adjusted by the NATIONAL GEODETIC SURVEY
AA0019 SUPERSEDED SURVEY CONTROL AA0019 NGVD 29 (??/??/92) 2.199 (m) AA0019 NGVD 29 (09/01/92) 2.199 (m) AA0019 MGVD 29 (09/01/92) 2.199 (m) AA0019\_MARKER: DB = BENCH MARK DISK 7.21 (f) SUPERSEDED 12 7.21 (f) ADJUSTED 12 AA0019\_SETTING: 46 = COPPER-CLAD STEEL ROD W/O SLEEVE (10 FT.+) AA0019\_STAMPING: V 267 1966

**LEGAL DESCRIPTION:** 

On the Island of Key West and is known as a part of Tract Four according to William A. Whitehead's map of said Island, delineated in February, 1829, and is further known as a part of Lot Two in Square Number Seven according to Simonton & Wall's addition to Key West, recorded in Deed Book "E", Page 245, of the Public Records of Monroe County, Florida, but is now better known and described as part of Lot One of Block One, according to a diagram of Charles R. Pierce's subdivision of Lots One and Two, Square Seven in said Tract Four, according to C.W. Tift's map dated 1874, which diagram of Charles R. Pierce's is recorded in Plat Book 1 on Page 20, of the Public Records of Monroe County, Florida. Said part of Lots One according to Charles R. Pierce's diagram being described by metes and bounds as follows:

Cmmencing at the corner of Division and Simonton Streets and running thence in a Northeasterly direction along the Northwesterly side of Division Street Ninety-nine (99) feet and two (2) inches; thence at right angles in a Northwesterly direction Sixty-seven (67) feet; thence at right angles in a Southwesterly direction Ninety-nine (99) feet and two (2) inches out to Simonton Street; thence at right angles in a Southeasterly direction along Simonton Street Sixty-seven (67) feet to the point of beginning. Being the same property conveyed to Gulf Refining Company, a corporation chartered and existiong under the laws of the State of Texas, by Dr. J.M. Renedo and Nieves Marias Renedo, his wife and Ygnacio Cobo and Amparo Cobo, his wife, by deed dated February 9, 1929 and recorded in the Office of the Clerk of the Citcuit Court of Monroe County, Florida on 2/19/29 in Book G-2, Pages 177 to 180. inclusive.

AND ALSO property described as follows:

On the Island of Key West and is known as a part of Tract Four (4), according to William A. Whitehead's map of said Island delineated in February, 1829, and is further known as a part of Lot Two (2), in Square Seven (7), according to Simonton and Wall's Addition to Key West. recorded in Deed Book "E", Page 245, of the Public Records of Monroe County, Florida, but is now better known and described as part of Lot One (1) and part of Lot Two (2), of Block One (1), according to a diagram of Charles R. Pierce's subdivision of Lots One (1) and Two (2). Square Seven (7), in said Tract Four (4), according to C.W. Tift's map, dated 1874, which diagram of Charles R. Pierce's subdivision is recorded in Plat Book 1, at Page 20, of the Public Records of Monroe County, Florida.

Commencing at a point on the Northeasterly side of Simonton Street, distant 67 feet Northwesterly from the corner of the intersection of Simonton Street and Truman Avenue (formerly Division Street), and from said point run thence N 38°30' W 36.25 feet; thence N 51°30' E 99.165 feet; thence S 38°30' E 36.25 feet; thence S 51°30' W 99.2 feet to the point or place of beginning on Simonton Street. Being the same property conveyed to Gulf Oil Corporation, a corporation existing under the laws of Pennsylvania, by Celio Diaz and Angelina Diaz, his wife, by Warranty Deed dated December 28, 1956 and recorded in the Public Records of Monroe County, Florida in Official Records Book 84, Pages 460 to 462,

SURVEYORS NOTE:

SHEET SIZE 13"X19"

THIS IS SHEET 1 OF 2. FOR GRAPHIC MAP

SEE PAGE 2 OF 2. NOT VALID OR COMPLETE WITHOUT ACCOMPANYING PAGE 2 OF 2.

**SQUARE FOOT PROPERTIES, INC. 601 TRUMAN AVENUE KEY WEST, FL 33040** 

N/A FIFI D BOOK N/A 1"=20' 1 OF 2 SURVEYOR'S CERTIFICATE:

. DRE

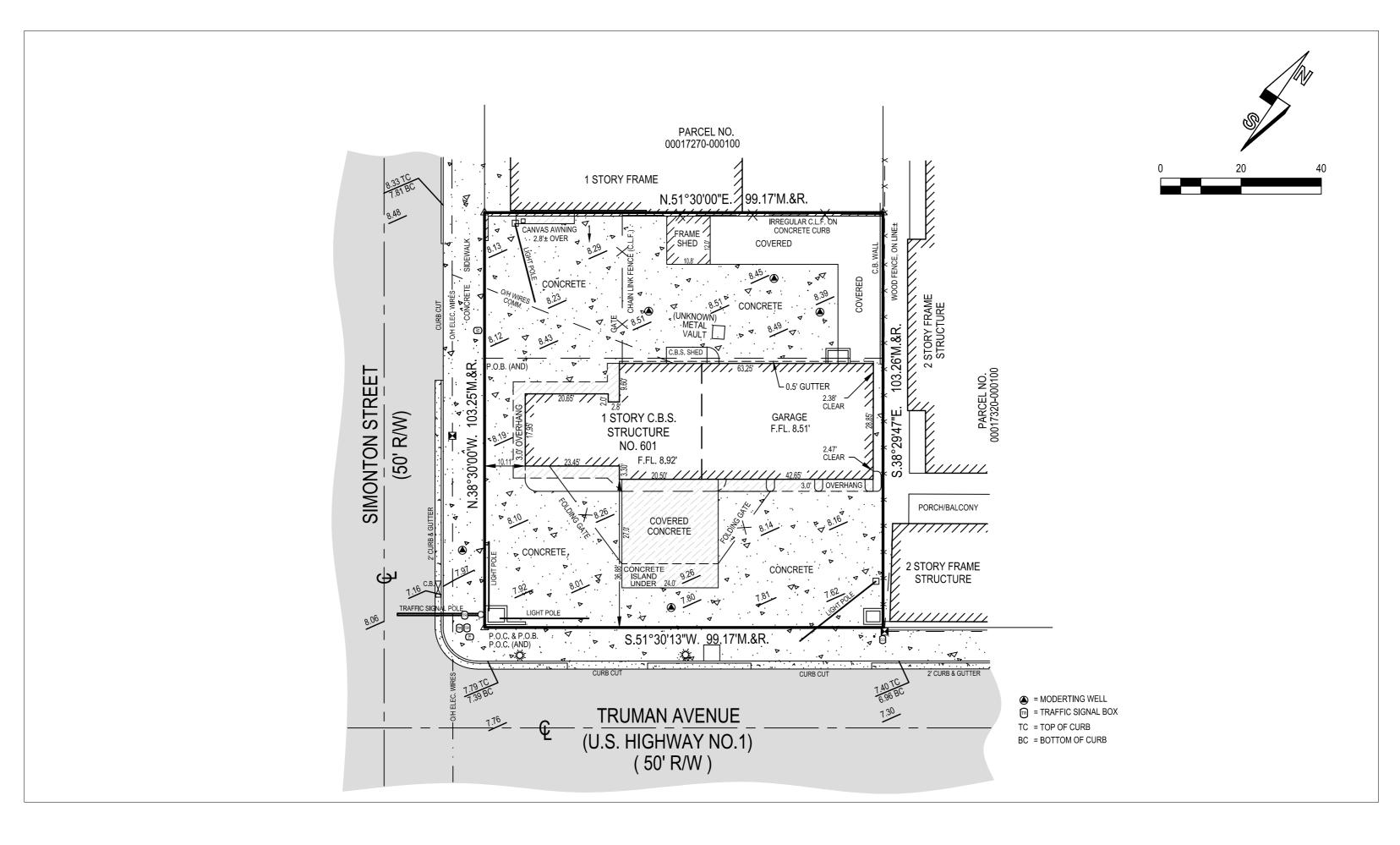
EAM

I HEREBY CERTIFY THAT THE ATTACHED "BOUNDARY SURVEY" WAS PREPARED UNDER MY DIRECTION AND IS TRUE AND CORRECT TO THE BEST OF MY KNOWLEDGE AND BELIEF, AND THAT THE SURVEY MEETS THE STANDARDS OF PRACTICE SET FORTH BY THE FLORIDA BOARD OF PROFESSIONAL SURVEYORS AND MAPPERS PURSUANT TO CHAPTER 5J-17, FLORIDA ADMINISTRATIVE CODE PURSUANT TO SECTION 472.027.

\Fred\Island Surveying Data\Data MCSM\Drawnings\Key West\Block 74\601 TRUMAN 3-17-20\601 TRUMAN CLEAN.dwg

MONROE COUNTY SURVEYING & MAPPING, INC SURVEYORS & MAPPERS, CIVIL ENGINEERS

A DIVISION OF ZURWELLE-WHITTAKER, INC (ESTAB. 1926) 1100 TRUMAN AVENUE, KEY WEST, FL 33040 CERTIFICATE OF AUTHORIZATION NO. LB8236 PH: (305) 534-4668 OR (305) 293-0466 FAX (305) 531-4589 WWW.MCSMCO.C MEMBER: FLORIDA LAND SURVEYOR'S COUNCIL, FLORIDA SURVEYING AND MAPPING SOCIETY



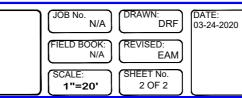
SURVEYORS NOTE: THIS IS SHEET 2 OF 2, FOR LEGAL DESCRIPTION NOTES, ABBREVIATIONS, LOCATION MAP AND ETCETERA PLEASE SEE SHEET 1 OF 2 SHEET SIZE 13"X19"



MONROE COUNTY SURVEYING & MAPPING, INC SURVEYORS & MAPPERS, CIVIL ENGINEERS A DIVISION OF ZURWELLE-WHITTAKER, INC (ESTAB. 1926)

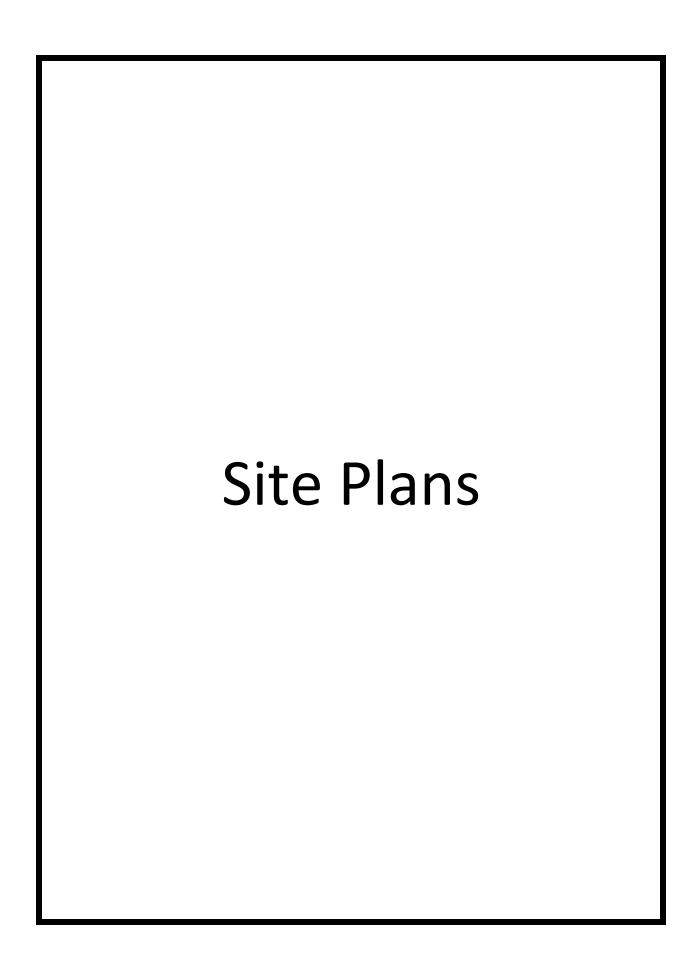
1100 TRUMAN AVENUE, KEY WEST, FL 33040 CERTIFICATE OF AUTHORIZATION NO. LB8236 PH: (305) 534-4668 OR (305) 293-0466 FAX (305) 531-4589 WWW.MCSMCC.COM MEMBER: FLORIDA LAND SURVEYOR'S COUNCIL, FLORIDA SURVEYING AND MAPPING SOCIETY

SQUARE FOOT PROPERTIES, INC. 601 TRUMAN AVENUE KEY WEST, FL 33040



SURVEYOR'S CERTIFICATE:

I HEREBY CERTIFY THAT THE ATTACHED "BOUNDARY SURVEY" WAS PREPARED UNDER MY DIRECTION AND IS TRUE AND CORRECT TO THE BEST OF MY KNOWLEDGE AND BELIEF, AND THAT THE SURVEY MEETS THE STANDARDS OF PRACTICE SET FORTH BY THE FLORIDA BOARD OF PROFESSIONAL SURVEYORS AND MAPPERS PURSUANT TO CHAPTER 5J-17, FLORIDA ADMINISTRATIVE CODE PURSUANT TO SECTION 472.027. ALSO THAT THERE ARE NO VISIBLE ENCROACHMENTS OTHER THAT SHOWN HEREON.



#### SITE DATA 601 TRUMAN AVE. PROPOSED PROPOSED COMPLIANCE EXISTING ITEM REQ. PER LDR PHASE-I PHASE-I DISTRICT COMPLIES SITE AREA 10,241 SQ. FT. 4,000 SQ. FT. **EXISTING EXISTING** COMPLIES LOT SIZE 40' X 100' (MIN) COMPLIES **EXISTING EXISTING** 99.17' x 103.25' 6,144 SQ FT 10,241 SQ. FT. VARIANCE **IMPERVIOUS** (60% MAX) 100% 3,584 SQ FT WAIVER **OPEN SPACE** 0 SQ. FT. (35% MIN) ISTING NONCONFORM 4,308 SQ. FT. 5,120 SQ FT 4,260 SQ FT 5,120 SQ FT COMPLIES **BUILDING COV.** 42% (50% MAX) (42%) (50%) 16 DU / ACRE (3.8 DU) MAXIMUM DENSITY: 16 O DU 5 AFF. DU O DU / ACRE 1 DU BONUS(601 TRUMAN) COMPLIES **DWELLING UNITS PER** DU BONUS (919 SIMONTO ACRE (16 DU/ACRE) = 5.8 DU MAXIMUM FLOOR AREA 4,308 SQ. FT. 4,260 SQ. FT. 4,322 SQ. FT. 10,241 SQ. FT. COMPLIES **RATIO: 1.0.** SETBACKS FRONT SETBACK 10'-1" 5' TRUMAN COMPLIES TRUMAN AVE. VARIANCE O'-O" 2'-2" SIDE SETBACK XISTING NONCONFORM STREET SIDE SETBACK VARIANCE 7'-2 1/2" 7.5' SIMONTON 7'-2 1/2" SIMONTON STREET XISTING NONCONFORM REAR SETBACK VARIANCE $O_{I}-O_{II}$ 15' $O_{I}-O_{II}$ COMPLIES BUILDING HEIGHT 16'-0" EXISTING 23'-6 1/2" **FEMA MAP FLOOD**

ZONE X, (NGVD 1929)

SITE LOCATION MAP



# **GENERAL NOTES:**

1. DO NOT SCALE ANY DRAWING.

**DESIGN NOTES:** 

- 2. WRITTEN DIMENSIONS HAVE PRECEDENCE OVER SCALED DIMENSIONS. LARGER SCALE DETAILS HAVE PRECEDENCE OVER SMALLER SCALE DETAILS. ANY DISCREPANCIES ARE TO REPORTED TO ARCHITECT PRIOR TO CONSTRUCTION.
- 3. CONSULT THE ARCHITECT IN THE EVENT ANY ITEM OF WORK NECESSARY FOR THE PROPER COMPLETION OF THE PROJECT IS NOT SPECIFICALLY COVERED IN THE DRAWINGS.
- 4. ALL WORK SHALL BE OF SUPERIOR QUALITY PERFORMED IN A MANNER CONSISTENT WITH INDUSTRY STANDARDS, ALL BUILDING CODE REQUIREMENTS AND IN A PROFESSIONAL MANNER BY MECHANICS SKILLED AND LICENSED IN THEIR RESPECTIVE TRADES.
- 5. ALL MANUFACTURED ARTICLES, MATERIALS AND EQUIPMENT SHALL BE APPLIED, INSTALLED, ERECTED AND CONNECTED IN ACCORDANCE WITH MANUFACTURER'S DIRECTIONS AND RECOMMENDATIONS.
- 6. ANY DISCREPANCIES BETWEEN DRAWINGS, LOCAL CODES, BUILDING INSPECTOR REQUIREMENTS AND/OR EXISTING CONDITIONS SHALL BE REFERRED TO THE ARCHITECT FOR RESOLUTION. ALL DIMENSIONS AND CONDITIONS OF EACH TRADE ARE TO BE VERIFIED PRIOR TO COMMENCEMENT OF CONSTRUCTION OR THE WORK OF EACH SPECIFIC TRADE.
- 7. ALL WORK SHALL CONFORM TO THE REQUIREMENTS OF MUNICIPAL, LOCAL, FEDERAL AND STATE LAWS, AS WELL AS ANY OTHER GOVERNING REQUIREMENTS, AND CONVENTIONAL
- GUIDELINES, WHETHER OR NOT SPECIFIED ON THE DRAWINGS. 8. ALL DAMAGED AND DEFECTIVE MATERIAL AND WORKMANSHIP IN CONNECTION WITH THE WORK SHALL BE REMOVED, REPLACED, AND RECTIFIED.
- 9. ALL LEGALLY REQUIRED APPROVALS AND PERMITS NECESSARY FOR THE EXECUTION AND COMPLETION OF THE WORK SHALL BE OBTAINED. 10. ALL TIE-INS AND UTILITY SERVICES ARE TO BE COORDINATED WITH THE RESPECTIVE UTILITY
- COMPANY. 11. ALL CONSTRUCTION DEBRIS SHALL BE REMOVED PRIOR TO THE COMPLETION OF THE PROJECT.
- 12. ALL EXISTING TREES, SHRUBS, VEGETATION, AND LANDSCAPE ELEMENTS OR FEATURES ADJACENT TO AND IN THE VICINITY OF THE BUILDING AND STAGING AREAS SHALL BE PROTECTED DURING THE ENTIRE PERIOD OF CONSTRUCTION.
- 13. ANY REVISIONS MUST BE APPROVED BY: ARCHITECT PRIOR TO TO CONSTRUCTION.
- 14. ALL DRAWINGS, SPECIFICATIONS AND RELATED DOCUMENTS ARE THE COPYRIGHT PROPERTY OF THE ARCHITECT AND ENGINEER. DRAWINGS, SPECIFICATIONS AND RELATED DOCUMENTS ARE FOR USE ON THIS PROJECT ONLY AND USE OR REPRODUCTION OF A PART OR WHOLE IS FORBIDDEN WITHOUT THE ARCHITECT'S AND ENGINEER'S WRITTEN PERMISSION THIS DRAWING IS NOT TO BE USED FOR CONSTRUCTION UNTIL SEALED AND SIGNED BY THE ARCHITECT/ENGINEER.

# A RENOVATION & DEVELOPMENT PLAN FOR

# 601 TRUMAN

**KEY WEST, FL 33040** 


# **DRAWING SCHEDULE:**

- TITLE & PROJECT INFORMATION C1.1 **EXISTING FLOOR & ROOF PLAN**
- EXISTING FLOOR PLAN Ex1.1 **EXISTING ELEVATIONS**
- LIFE SAFETY PLANS, SECTIONS & CODE SUMMARY - PHASE I & II
- ARCHITECTURAL SITE PLAN + FLOOR PLAN PHASE I ARCHITECTURAL SITE PLAN + FLOOR PLAN - PHASE II BACK BUILDING 1ST & 2ND FLOOR PLAN - PHASE II
- A1.3 BACK BUILDING SECTIONS - PHASE II
- A1.4 ROOF PLANS - PHASE I & II
- A2.1 **ELEVATIONS - PHASE I**

A2.3

- **A2.2**
- **ELEVATIONS, BACK BUILDING PHASE II**

HARC CONTEXT ELEVATIONS



T.S. NEAL

ARCHITECTS INC.

22974 OVERSEAS HWY

CUDJOE KEY, FL

33042

305-340-8857

251-422-9547

PRELIMINARY **DESIGN ONLY** NOT FOT CONSTRUCTION

# ABBREVIATION LEGEND:

= ADJUSTABLE ADJA. = ADJACENT ALUM. = ALUMINUM = ARCHITECTURAL = BALCONY = BOARD = CAST IN PLACE C.I.P. = CONTROL JOINT = CLOSET CONC = CONCRETE = DRYER = DIMENSION = DISHWASHER = DRAWING = ELECTRICAL ELECT. ELEV. = ELEVATOR = ELECTRICAL PANEL EQ. = EQUAL = EXISTING = EXPANSION JOINT FREZ. = FREEZER GYP. BD. = GYPSUM WALL BOARD HORZ. = HORIZONTAL = HOUR MAX. = MAXIMUM = MECHANICAL MECH. = MICROWAVE OVEN = MINIMUM MIN. = MOISTURE RESISTANT N.A. = NOT APPLICABLE = NOT IN CONTRACT N.I.C. = OPPOSITE HAND о.н.

> R.A. = RETURN AIR REF. = REFERENCE REFR. = REFRIGERATOR = REQUIRED SCHED. = SCHEDULE = SQUARE FOOT SIM. = SIMILAR STOR. = STORAGE STRUCT. = STRUCTURAL SQ. = SQUARE TL = TILE = TREADS TRDS.

PT.

P.T.


TYP. = TYPICAL U.C. = UNDER COUNTER U.N.O. = UNLESS NOTED OTHERWISE VERT. = VERTICAL


= PAINTED

= PRESSURE TREATED

V.I.F. = VERIFY IN FIELD = WASHER W/ = WITH = WOOD = WATER HEATER

DRAWN: EDSA-TSN CHECKED: -DATE: 11-05-2021







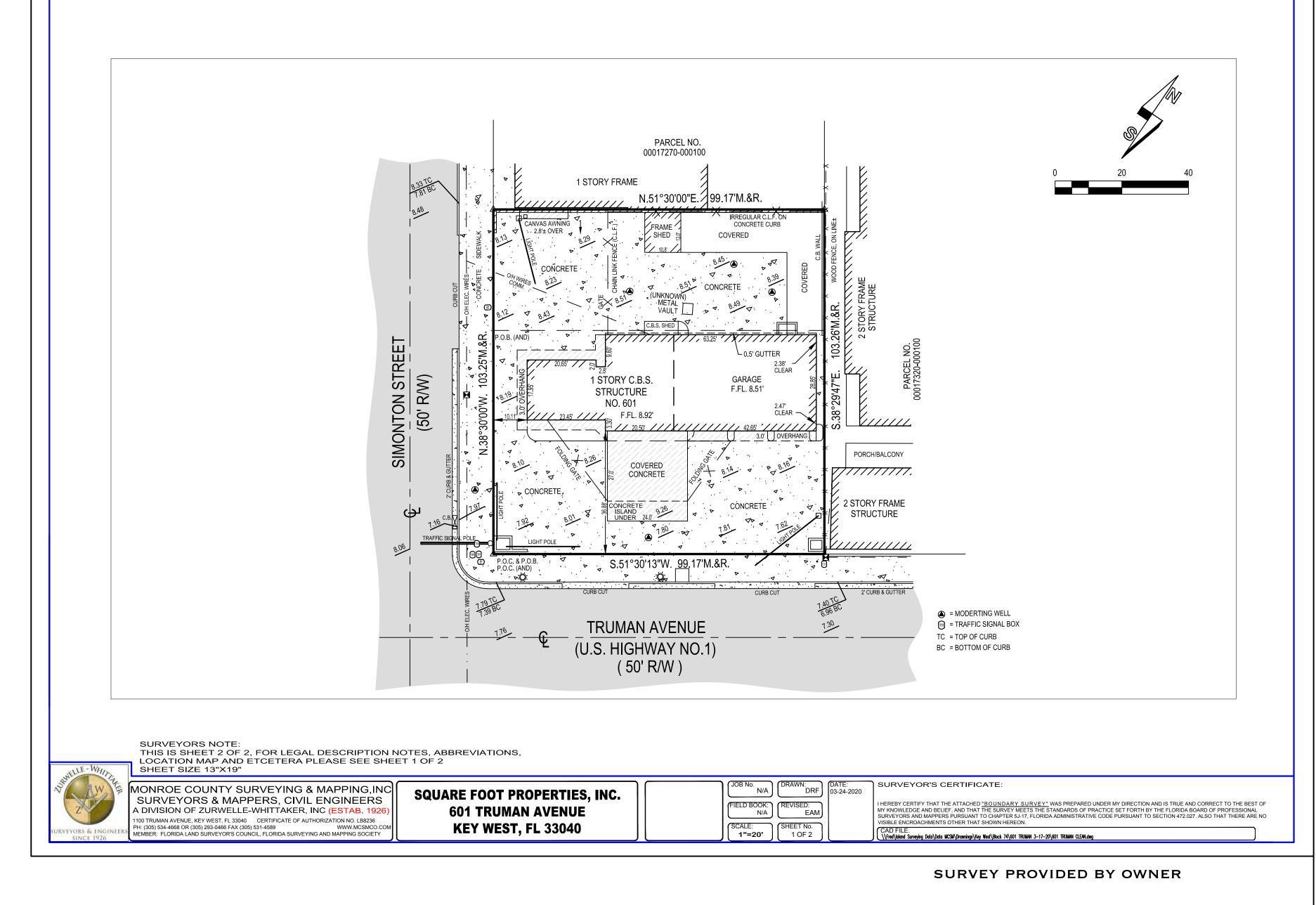
COMMENTS:

**SCOPE OF WORK:** 

PHASE I - RENOVATION TO EXISTING HISTORIC STRUCTURE & EXISTING SITE.


PHASE II - New Golf Cart & Scooter Storage BUILDING WITH (4) RESIDENTIAL UNITS, ABOVE.

TIMOTHY SETH NEAL FLA. REGISTRATION # AR97505



T.S. NEAL
ARCHITECTS INC.

22974 OVERSEAS HWY
CUDJOE KEY, FL
33042



305-340-8857 251-422-9547

PRELIMINARY
DESIGN ONLY
NOT FOT
CONSTRUCTION

A RENOVATION FOR 601 TRUMAN AVE. KEY WEST,F L 33040

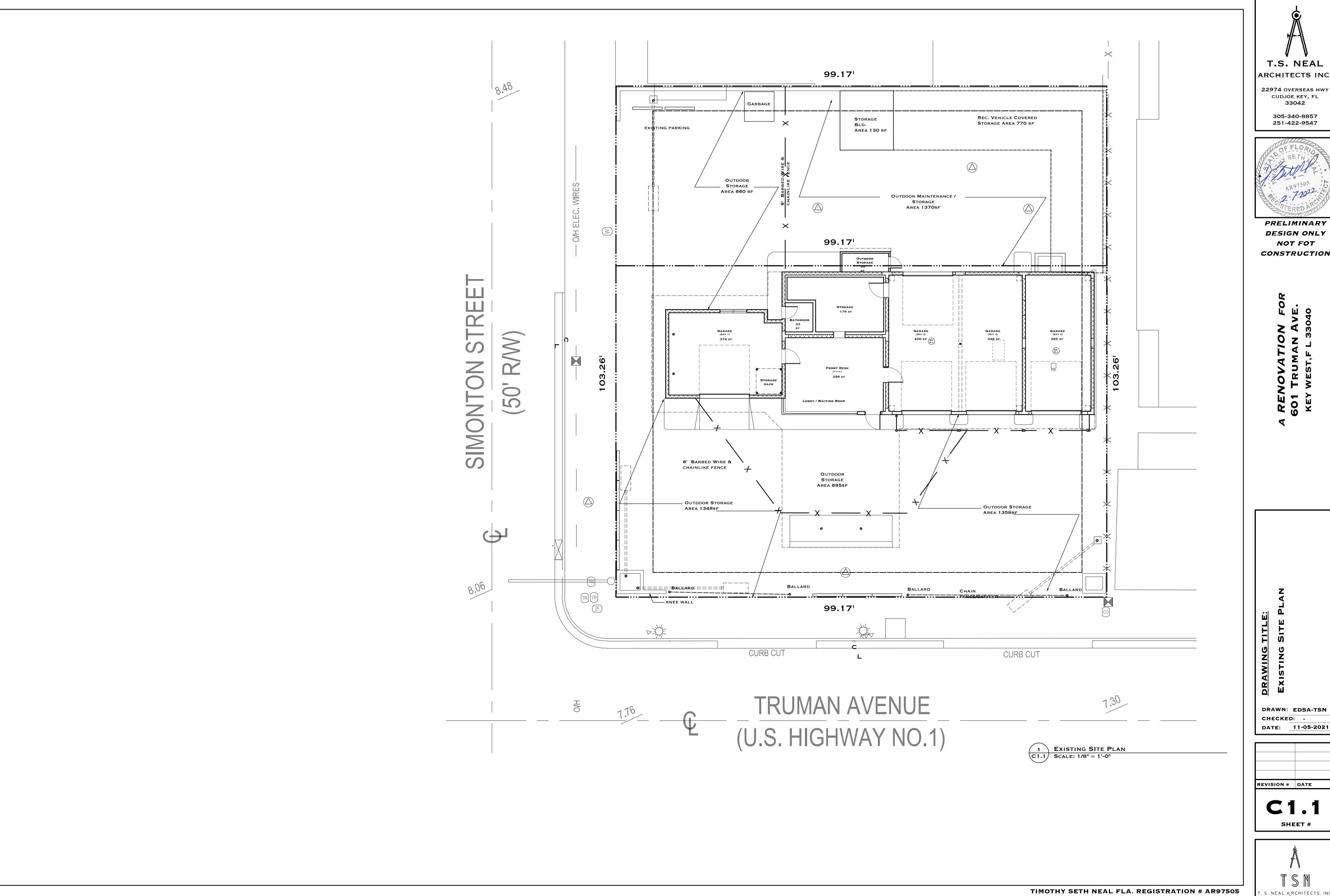
DRAWING TITLE: SURVEY & FEC


DRAWN: EDSA-TSN
CHECKED: DATE: 11-05-2021

REVISION # DATE

C1.0








ARCHITECTS INC.

305-340-8857 251-422-9547

33042



PRELIMINARY **DESIGN ONLY** NOT FOT CONSTRUCTION

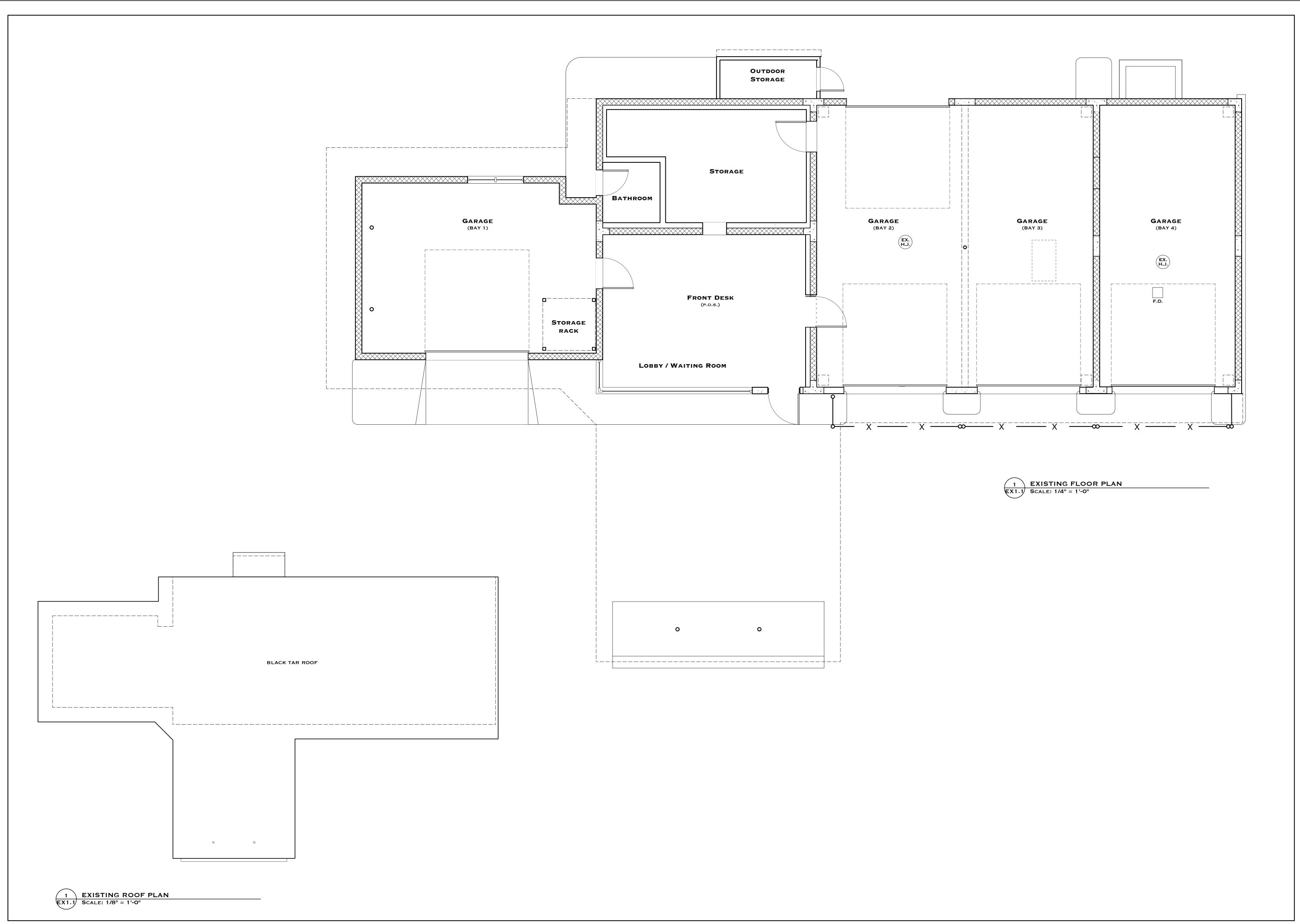
DRAWING TEXISTING S


DRAWN: EDSA-TSN CHECKED: -DATE: 11-05-2021

REVISION # DATE

. S. NEAL ARCHITECTS, IN


SHEET #






ARCHITECTS INC. 22974 OVERSEAS HWY CUDJOE KEY, FL

305-340-8857 251-422-9547

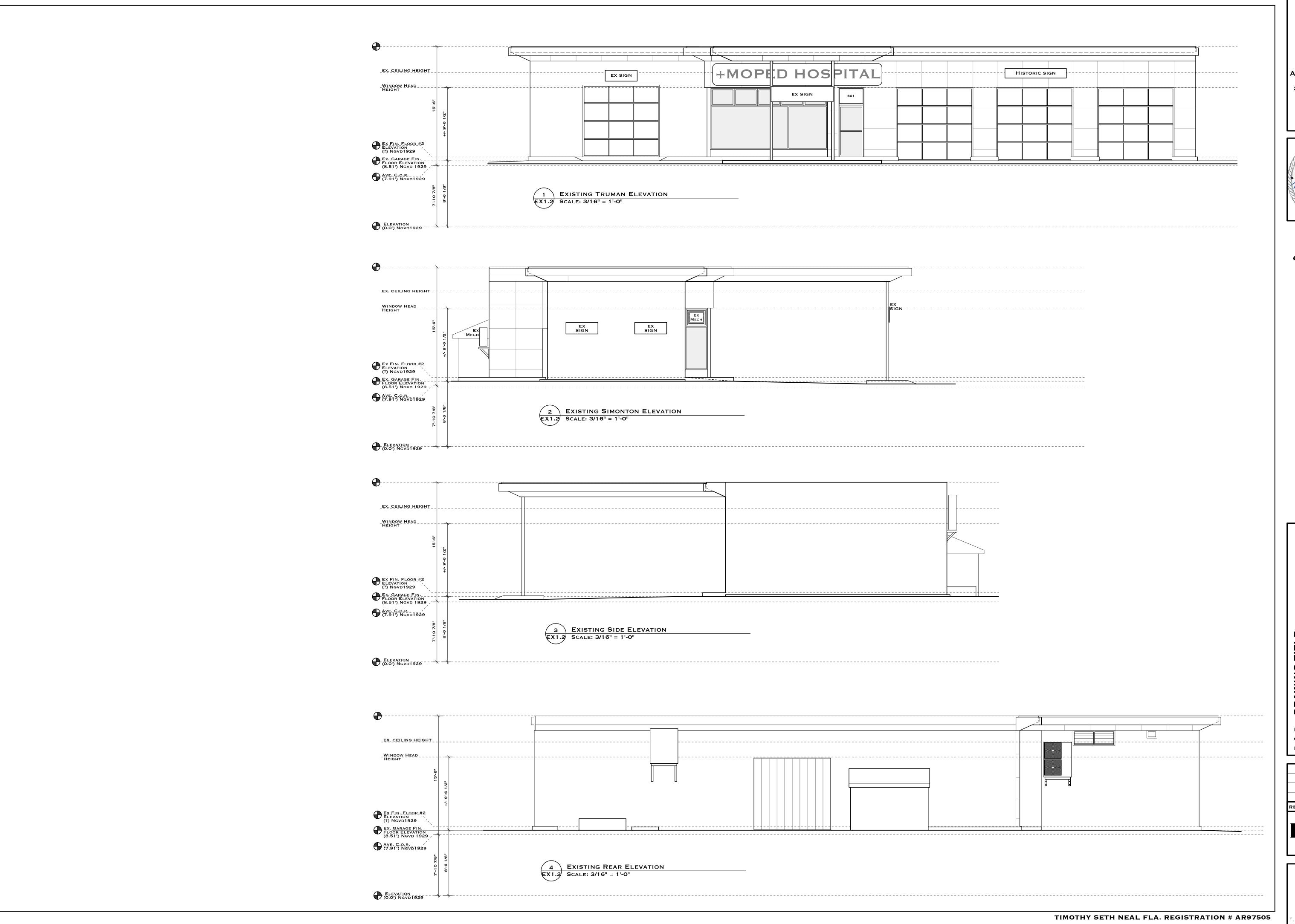



PRELIMINARY DESIGN ONLY NOT FOT CONSTRUCTION

DRAWN: EDSA-TSN CHECKED: -DATE: 11-05-2021










22974 OVERSEAS HWY
CUDJOE KEY, FL
33042

305-340-8857 251-422-9547




PRELIMINARY
DESIGN ONLY
NOT FOT
CONSTRUCTION

RENOVATION FOR 601 TRUMAN AVE. KEY WEST, F L 33040

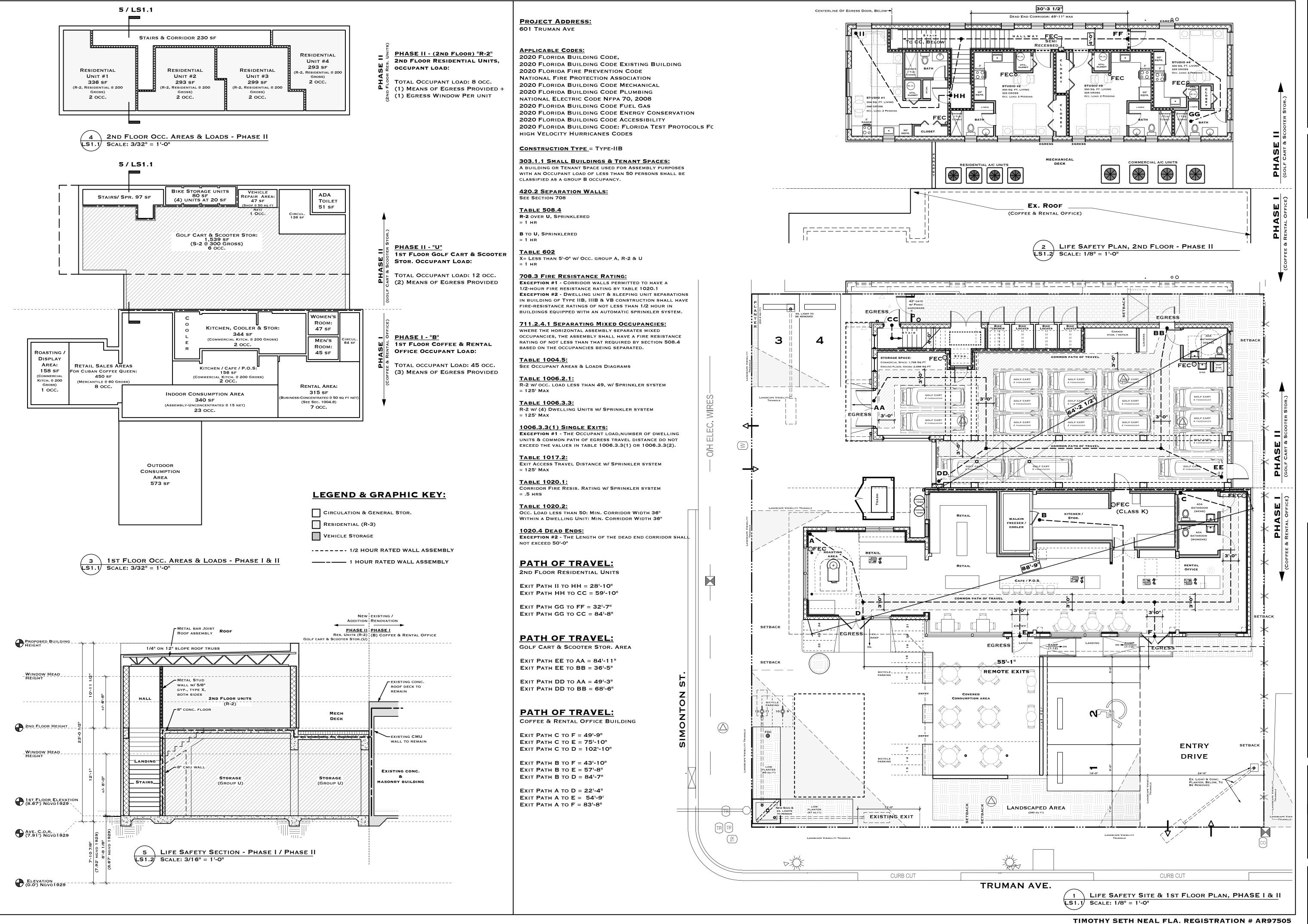
DRAWING TITLE: EXISTING ELEVATIONS

DRAWN: EDSA-TSN
CHECKED: DATE: 11-05-2021



EX1.2






T.S. NEAL

ARCHITECTS INC. 22974 OVERSEAS HWY CUDJOE KEY, FL 33042

> 305-340-8857 251-422-9547



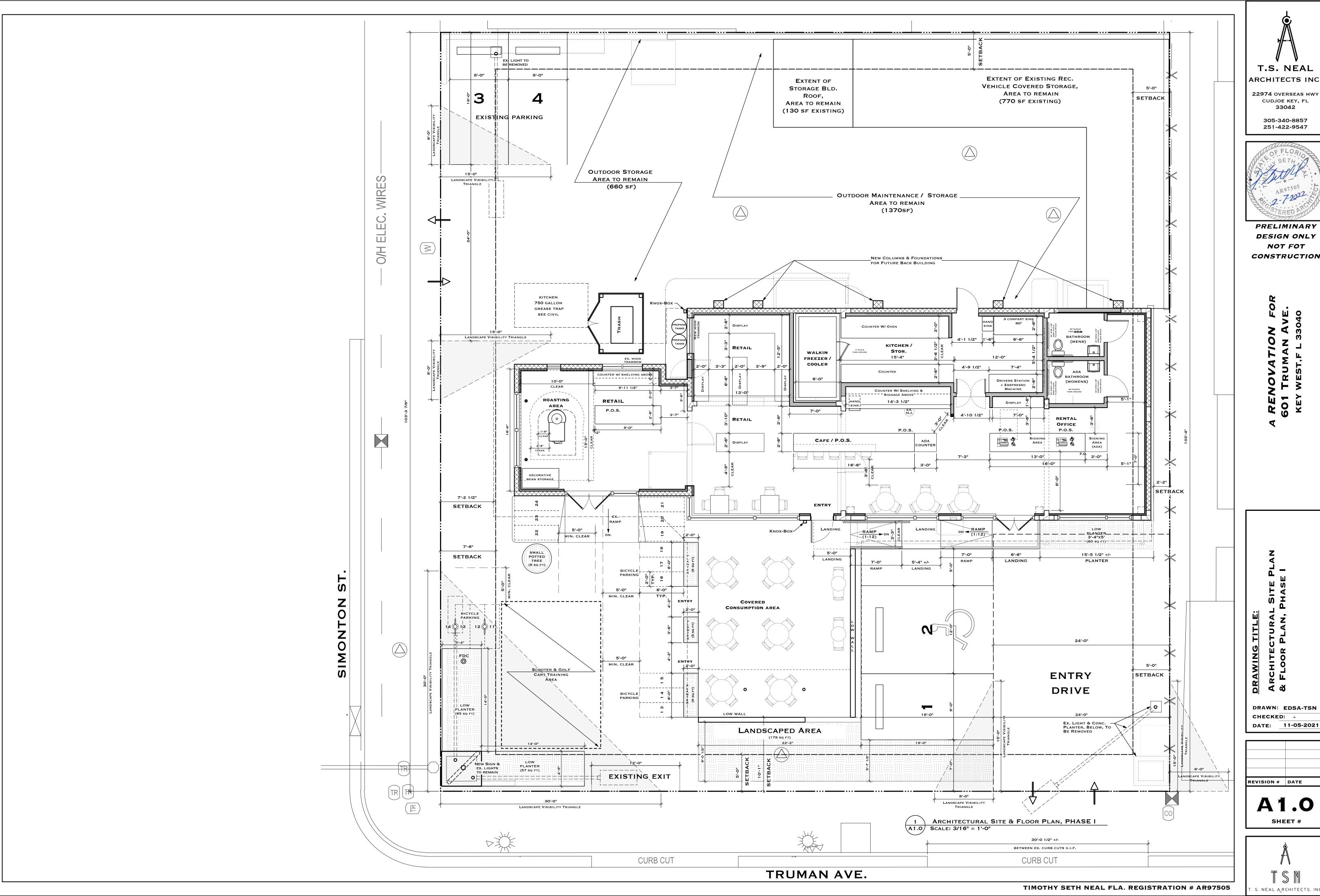
**PRELIMINARY DESIGN ONLY** NOT FOT

CONSTRUCTION

DRAWING DRAWN: EDSA-TSN CHECKED: -DATE: 11-05-2021

REVISION # DATE SHEET #

S. NEAL ARCHITECTS, INC



T.S. NEAL ARCHITECTS INC.

33042

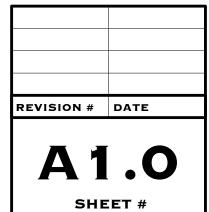
305-340-8857 251-422-9547



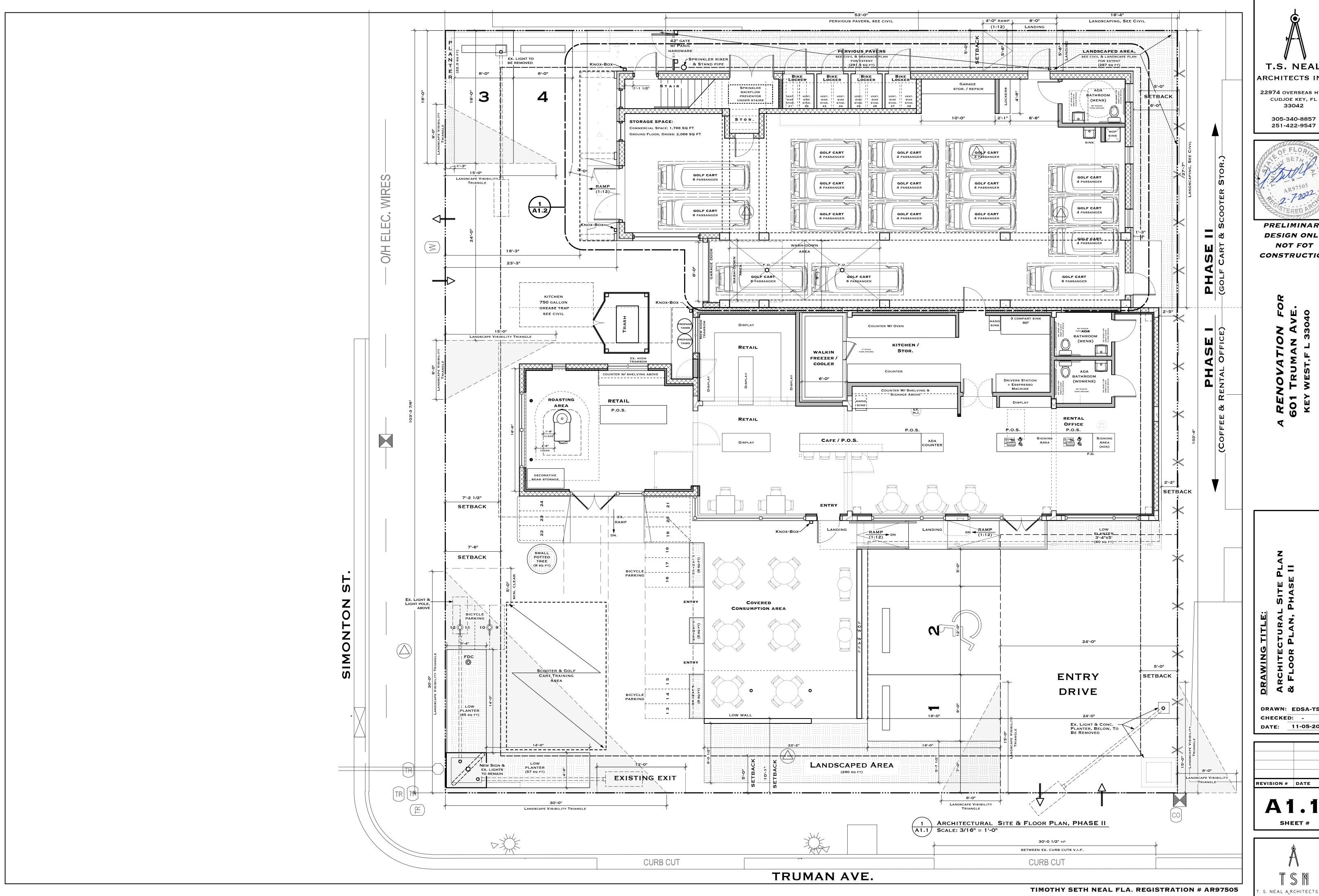
PRELIMINARY **DESIGN ONLY** NOT FOT CONSTRUCTION


DRAWING TITLE: ARCHITECTURAL & FLOOR PLAN, F

DRAWN: EDSA-TSN CHECKED: -DATE: 11-05-2021










22974 OVERSEAS HWY CUDJOE KEY, FL 33042



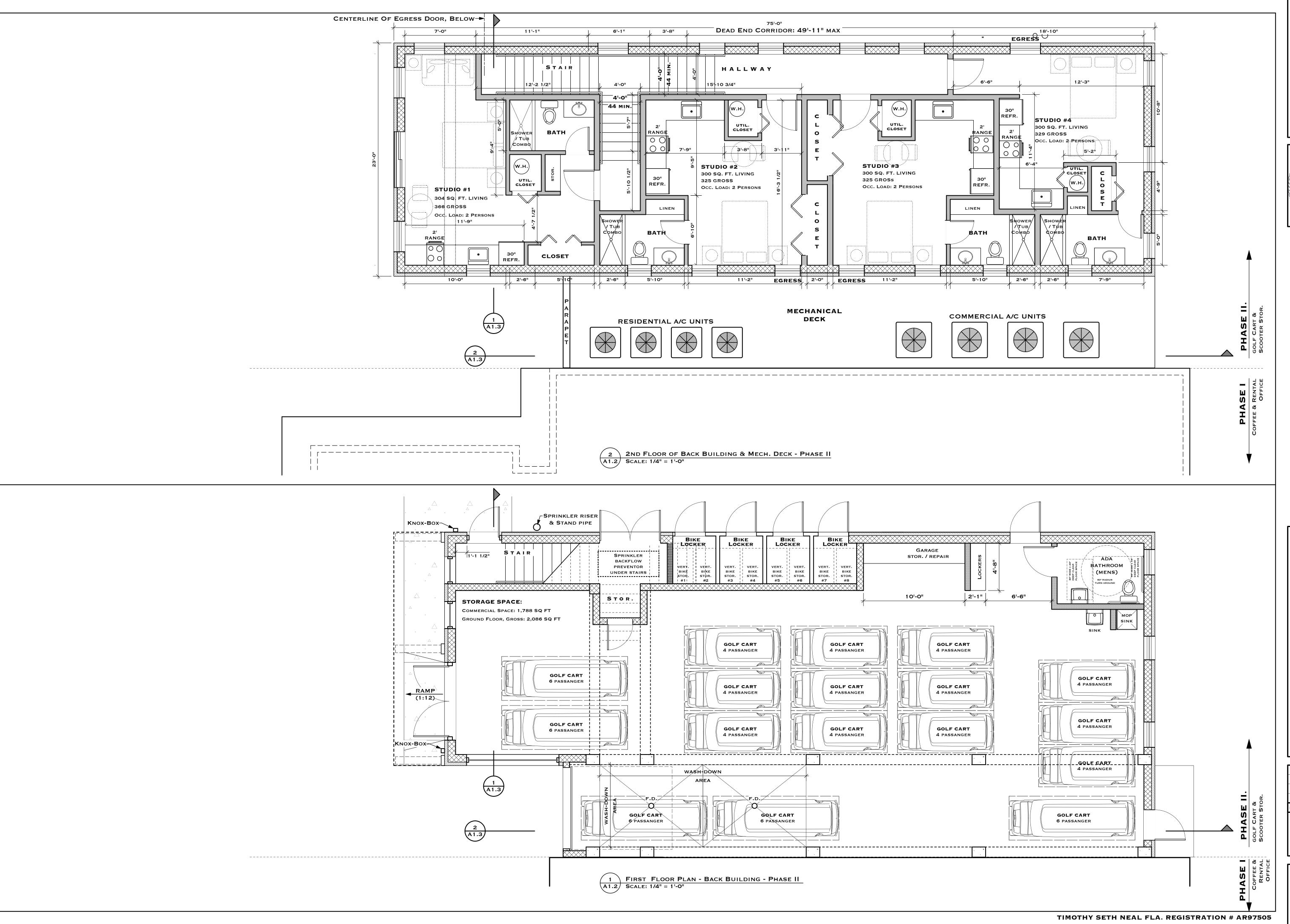
**PRELIMINARY** DESIGN ONLY NOT FOT CONSTRUCTION


DRAWING TITLE:
ARCHITECTURAL
& FLOOR PLAN, F

DRAWN: EDSA-TSN CHECKED: -DATE: 11-05-2021









ARCHITECTS INC.


22974 OVERSEAS HWY

CUDJOE KEY, FL

33042

305-340-8857

251-422-9547



PRELIMINARY
DESIGN ONLY
NOT FOT

NOT FOT
CONSTRUCTION

A RENOVATION FOR 601 TRUMAN AVE.

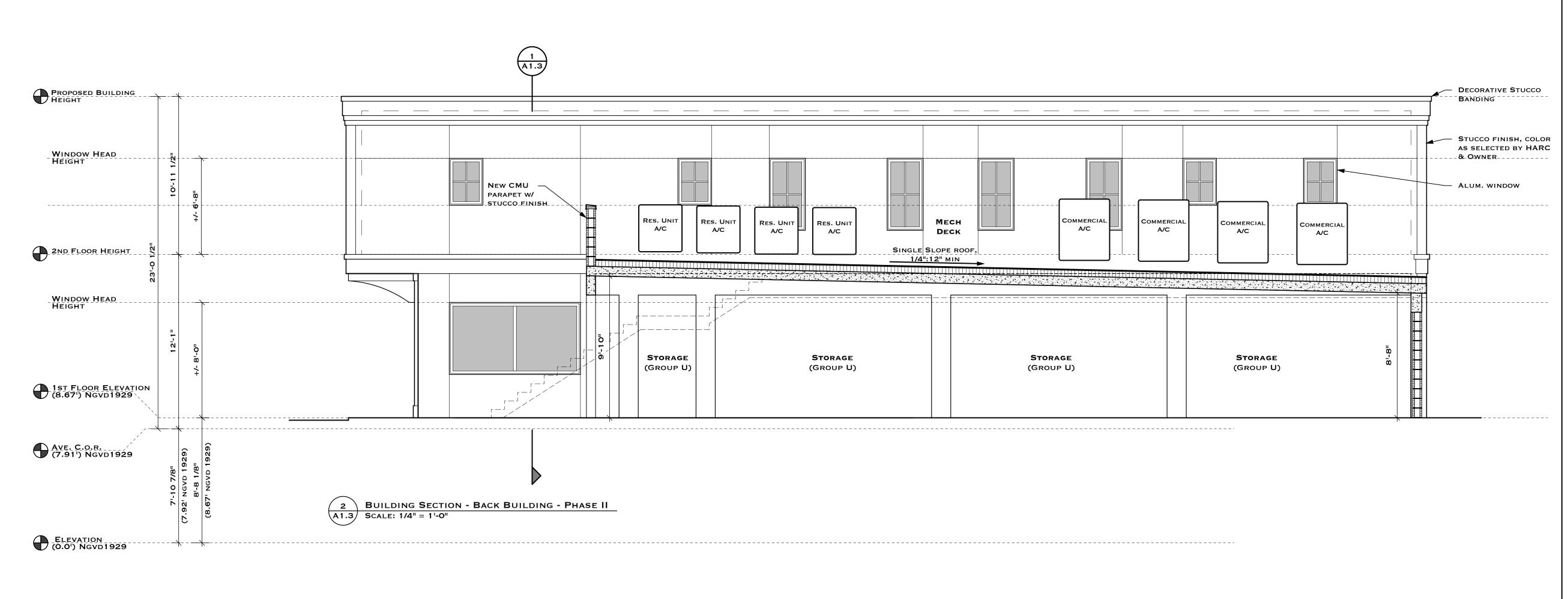
DRAWING TITLE:
BACK BUILDING - FIRST FLOOR
& SECOND FLOOR PLANS PHASEII

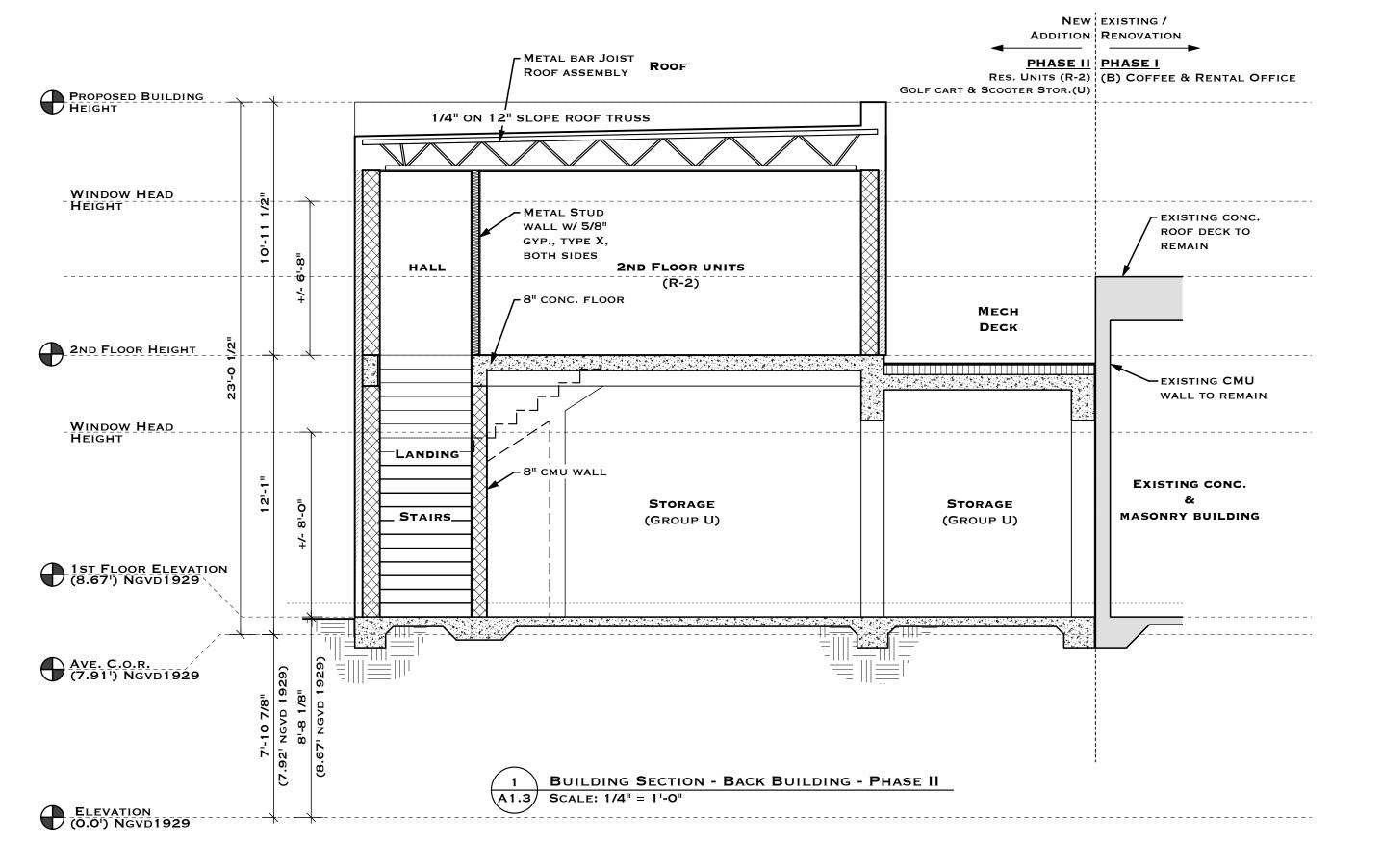
DRAWN: EDSA-TSN
CHECKED: DATE: 11-05-2021


REVISION # DATE

A1.2
SHEET #










22974 OVERSEAS HWY CUDJOE KEY, FL 33042

> 305-340-8857 251-422-9547

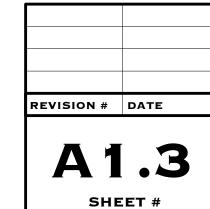


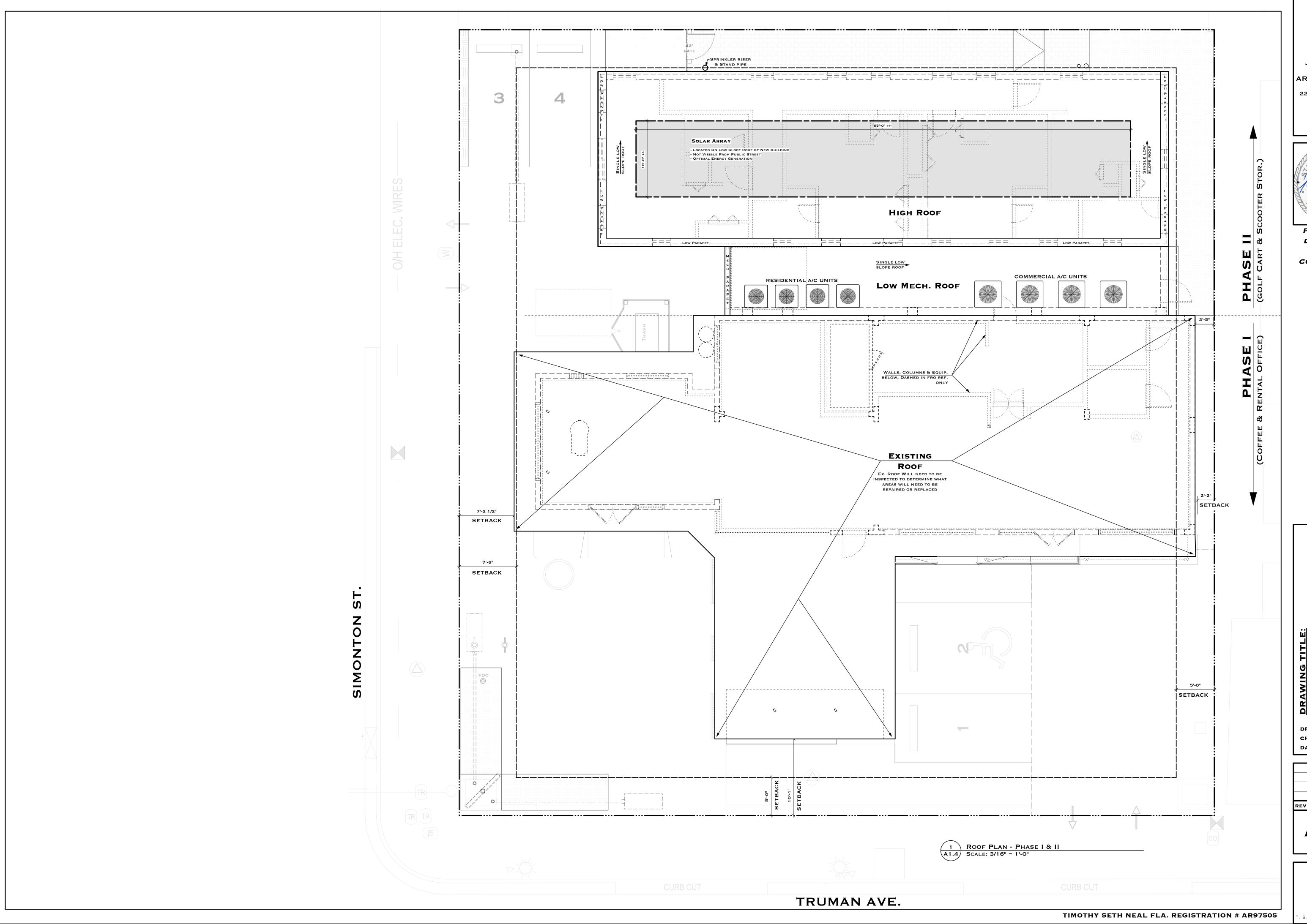
PRELIMINARY
DESIGN ONLY
NOT FOT
CONSTRUCTION


4 RENOVATION FOR 601 TRUMAN AVE. KEY WEST,F L 33040

DRAWING TITLE:
SECTIONS - BACK BUILDING PHASE II

DRAWN: EDSA-TSN
CHECKED: DATE: 11-05-2021








ARCHITECTS INC. 22974 OVERSEAS HWY CUDJOE KEY, FL


> 33042 305-340-8857 251-422-9547



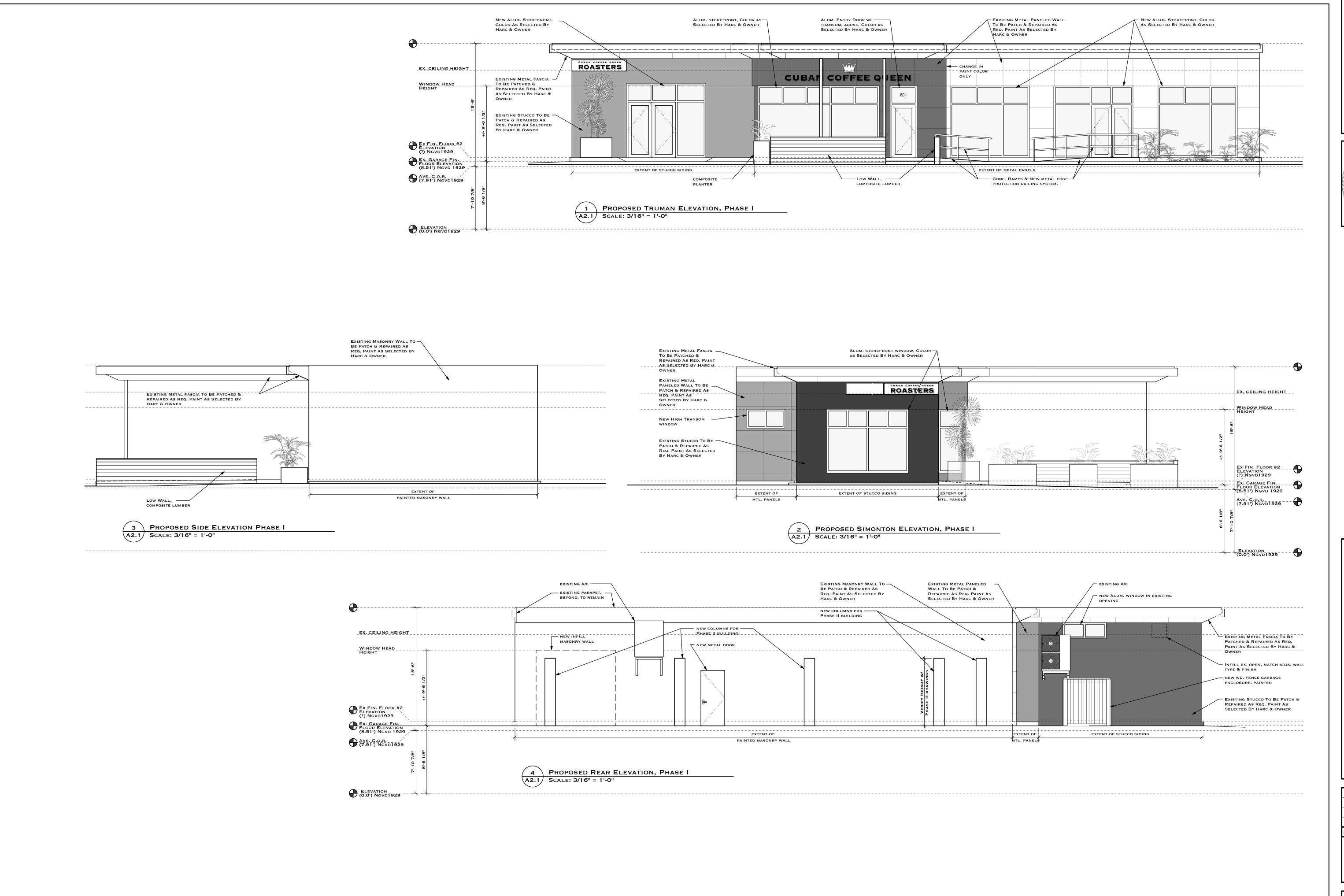
PRELIMINARY **DESIGN ONLY** NOT FOT

CONSTRUCTION

DRAWN: EDSA-TSN CHECKED: -DATE: 11-05-2021








22974 OVERSEAS HWY CUDJOE KEY, FL 33042 305-340-8857

251-422-9547




PRELIMINARY
DESIGN ONLY
NOT FOT
CONSTRUCTION

601 TRUMAN AVE.
KEY WEST,F L 33040

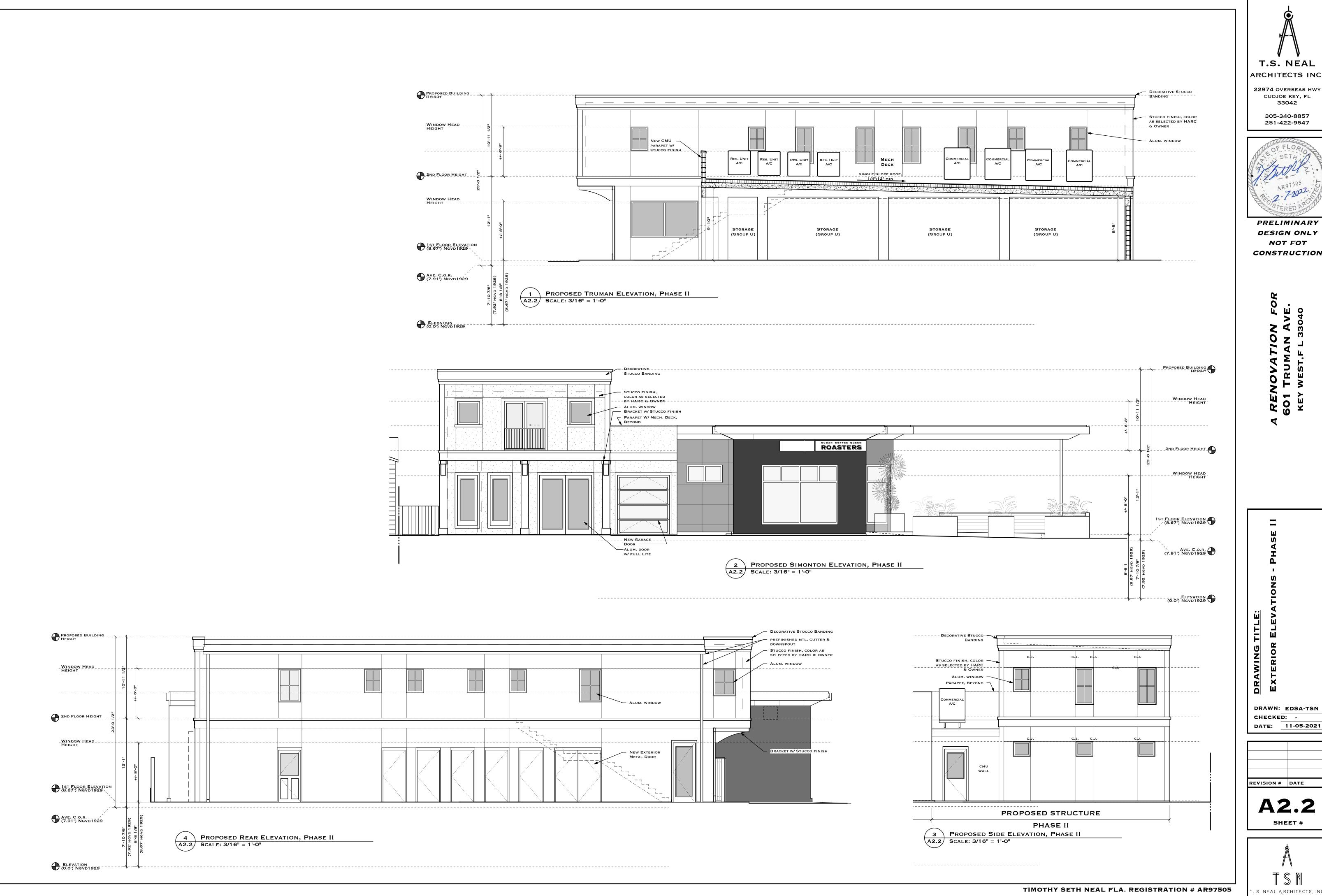
DRAWING TITLE: EXTERIOR ELEVATIONS PHASE I

DRAWN: EDSA-TSN
CHECKED: DATE: 11-05-2021



**A2.1**SHEET #






T.S. NEAL ARCHITECTS INC.


> CUDJOE KEY, FL 33042

305-340-8857 251-422-9547



PRELIMINARY **DESIGN ONLY** NOT FOT CONSTRUCTION

DRAWN: EDSA-TSN CHECKED: -DATE: 11-05-2021



SHEET #

. S. NEAL ARCHITECTS, INC




ARCHITECTS INC.

T.S. NEAL

22974 OVERSEAS HWY

CUDJOE KEY, FL 33042

305-340-8857 251-422-9547




PRELIMINARY DESIGN ONLY NOT FOT CONSTRUCTION

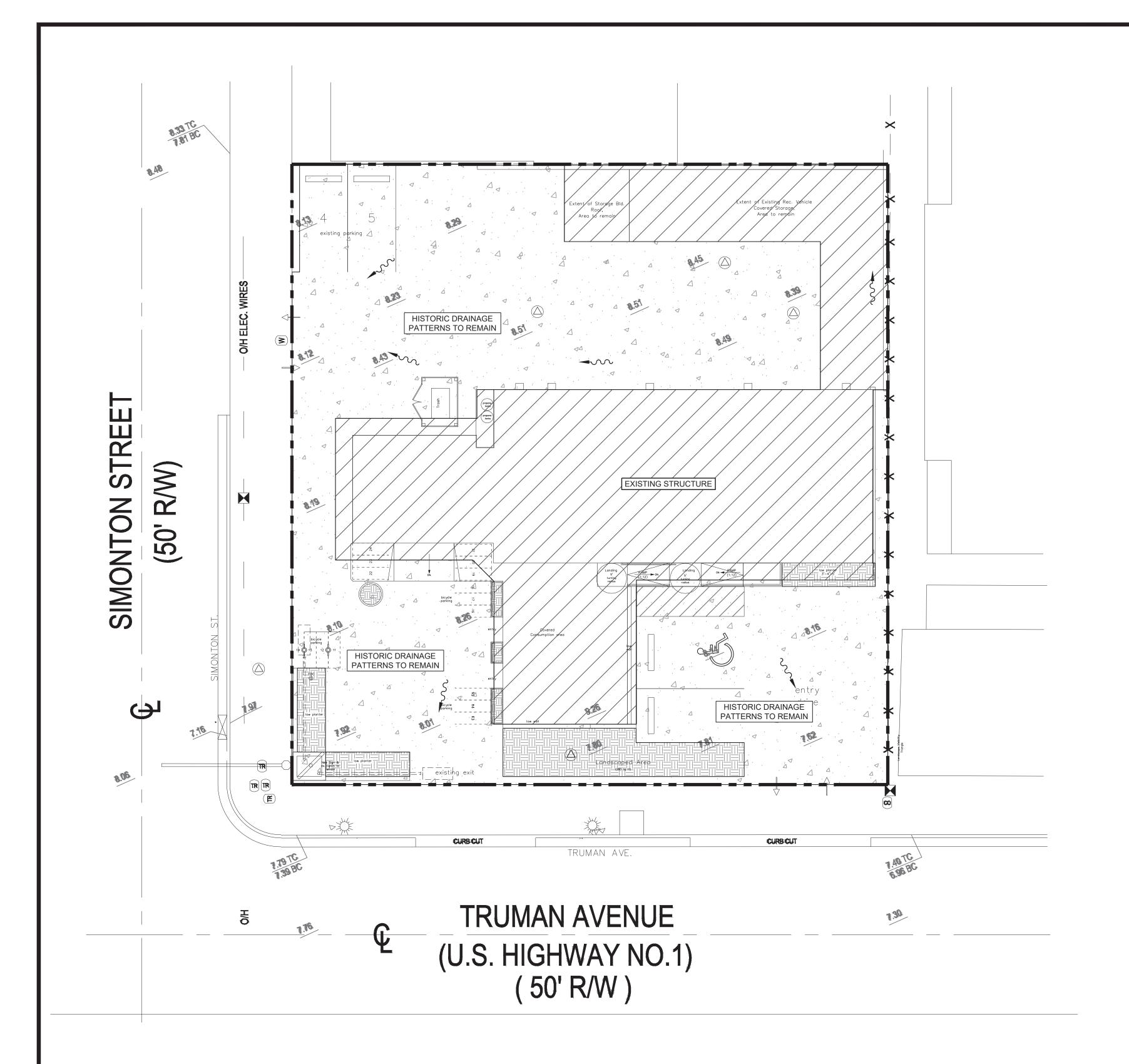
DATE: 11-05-2021 REVISION # DATE

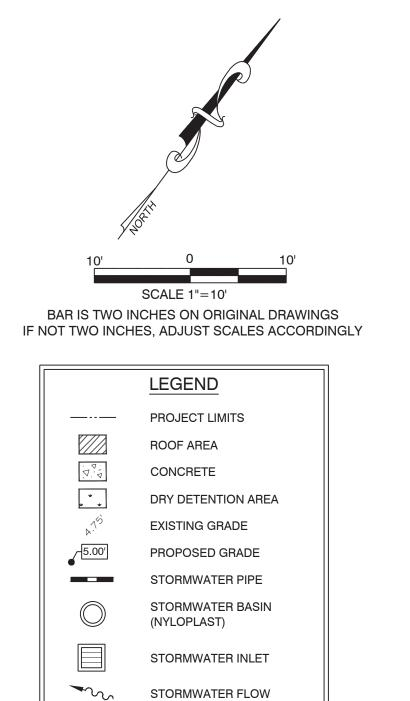
DRAWN: EDSA-TSN

CHECKED: -

SHEET #







NOTE:SYMBOLS IN LEGEND ARE NOT TO SCALE

Stormwater Qua	antity Calcul	ations			
Pre Development					
Project Area		0.235	ac	10,241.0	sf
Pervious Area		0.000	ac	-	sf
Impervious Area		0.235	ac	10,241.0	sf
Percent Impervious Area		100.0%			
Information below per SFWMD ERP Vol II					
Rainfall: 25 Year / 24 Hour Event	P <sub>24</sub>	9.0	in		
Rainfall: 25 Year / 72 Hour Event	P <sub>72</sub>	12.0	in		
Depth to Water Table		4	ft		
Predeveloped Available Storage		8.18	in		
Soil Storage	S	0.00	in		
$Q_{pre} = \frac{(P - 0.2S)^2}{}$	$Q_{pre}$	9.00	in	25YR/24HR	
(P + 0.8S)	Q <sub>pre</sub>	12.00	in	25YR/72HR	
Runoff Volume (25 year/24 hour design event)	V <sub>25yr/24hr</sub>	2.116	ac-in		
Runoff Volume (25 year/72 hour design event)	V <sub>25yr/72hr</sub>	2.821	ac-in		
Post Development					
Project Area		0.235	ac	10,241.0	sf
Pervious Area		0.011	ac	458.0	sf
Impervious Area		0.225	ac	9,783.0	sf
Percent Impervious Area		95.5%		·	
Information below per SFWMD ERP Vol II					
Rainfall: 25 Year / 24 Hour Event	P <sub>24</sub>	9.0	in		
Rainfall: 25 Year / 72 Hour Event	P <sub>72</sub>	12.0	in		
Depth to Water Table		4	ft		
Developed Available Storage		8.18	in		
Soil Storage	S	0.37	in		
$Q_{pre} = (P - 0.2S)^2$	$Q_{pre}$	8.58	in	25YR/24HR	
$Q_{pre} = \frac{(P - 0.2S)^2}{(P + 0.8S)}$	Q <sub>pre</sub>	11.57	in	25YR/72HR	
Runoff Volume (25 year/24 hour design event)	V <sub>25yr/24hr</sub>	2.016	ac-in		
Runoff Volume (25 year/72 hour design event)	V <sub>25yr/72hr</sub>	2.721	ac-in		
Volume Difference (25 year/24 hour design event)	)				
$Q_{post-pre} = Q_{post} - Q_{pre}$	Q <sub>post-pre</sub>	-0.42	in		
	$V_{post-pre}$	-0.100	ac-in	(362)	ft <sup>3</sup>
Volume Difference (25 year/72 hour design event)					
$Q_{post-pre} = Q_{post} - Q_{pre}$	$Q_{post-pre}$	-0.43	in		
	$V_{post-pre}$	-0.101	ac-in	(365)	$ft^3$

**PHASE** PLAN CONCEPTUAL

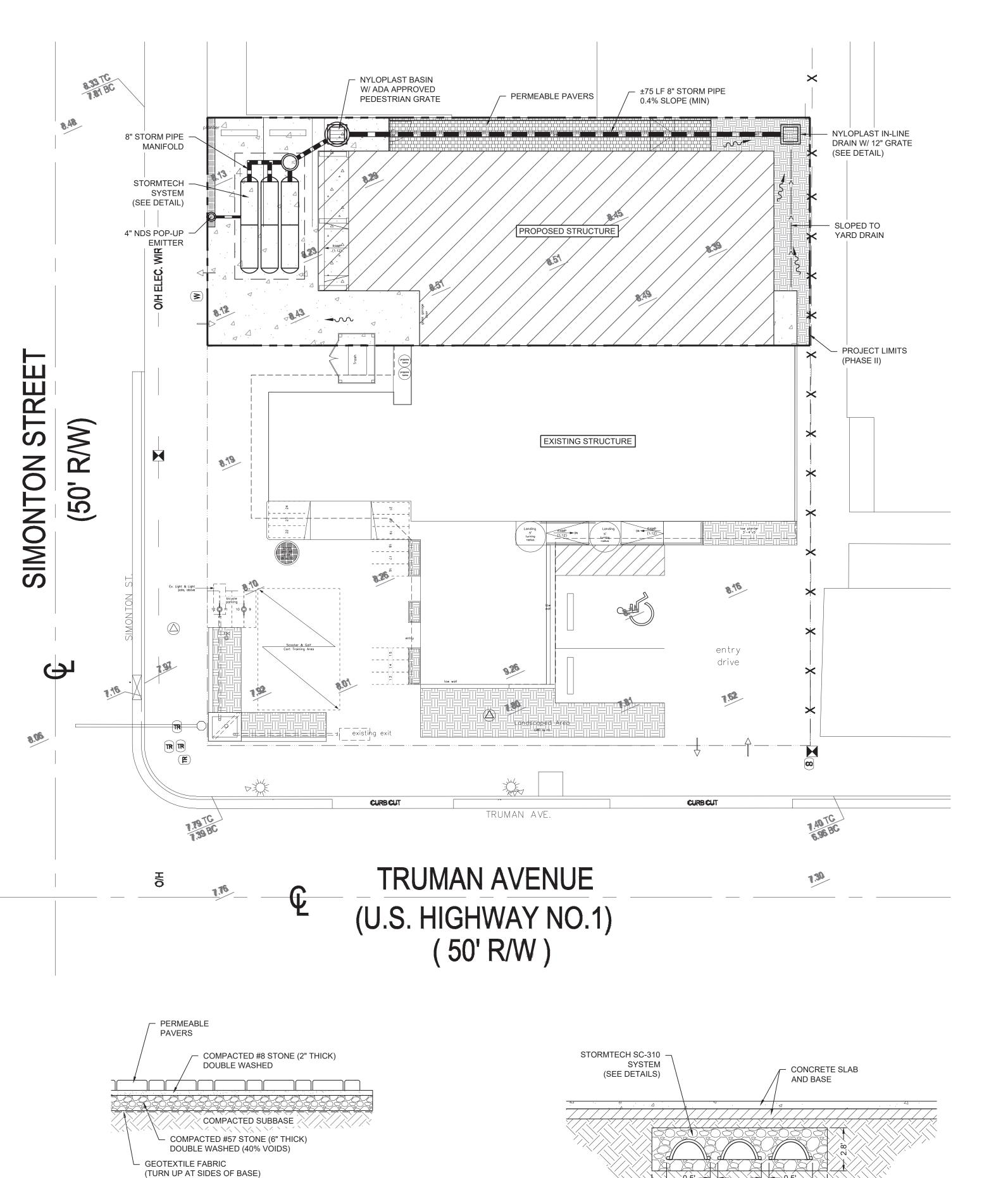
CHECKED: CONCEPTUAL DRAINAGE PLAN (PHASE I)

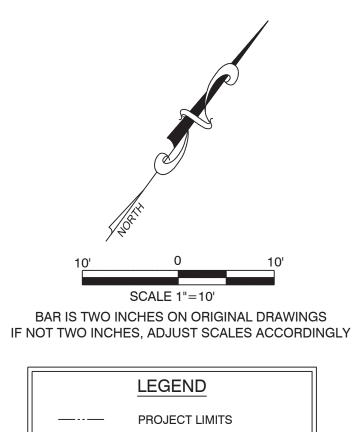
201027 1/21/2022

601 TRUMAN AVENUE

CIVIL SHEET LIST
C-1 PHASE I CONCEPTUAL PLAN
C-2 PHASE II CONCEPTUAL PLAN
C-3 CIVIL DETAILS

REDUCTION IN IMPERVIOUS AREA.
 HISTORICAL DRAINAGE PATTERNS TO REMAIN THE SAME.





**ROOF AREA** CONCRETE DRY DETENTION AREA EXISTING GRADE PROPOSED GRADE STORMWATER PIPE STORMWATER BASIN (NYLOPLAST) STORMWATER INLET STORMWATER FLOW NOTE:SYMBOLS IN LEGEND ARE NOT TO SCALE

- 1. DOWNSPOUTS DIRECTED INTO STORMWATER MANAGEMENT SYSTEM. PROVIDE AIR-GAP AT INTERFACE FOR EMERGENCY OVERFLOW.
- 2. SEE SHEET C-3 FOR STORMTECH CHAMBER AND SYSTEM DETAILS.

Stormwater Qu	antity Calcul	ations			
Pre Development					
Project Area		0.085	ac	3,719.0	
Pervious Area		0.003	ac	136.0	
Impervious Area		0.082	ac	3,583.0	
Percent Impervious Area		96.3%			
Information below per SFWMD ERP Vol II					
Rainfall: 25 Year / 24 Hour Event	P <sub>24</sub>	9.0	in		
Rainfall: 25 Year / 72 Hour Event	P <sub>72</sub>	12.0	in		
Depth to Water Table		4	ft		
Predeveloped Available Storage		8.18	in		
Soil Storage	S	0.30	in		
$Q_{pre} = \frac{(P - 0.2S)^2}{}$	$Q_{pre}$	8.65	in	25YR/24HR	
(P + 0.8S)	$Q_{pre}$	11.65	in	25YR/72HR	
Dunoff Valuma (25 year/24 have design event)	V.	0.720	aa in		
Runoff Volume (25 year/24 hour design event)	V <sub>25yr/24hr</sub>	0.739	ac-in		
Runoff Volume (25 year/72 hour design event)	V <sub>25yr/72hr</sub>	0.994	ac-in		
Post Development					
Project Area		0.085	ac	3,719.0	
Pervious Area		0.013	ac	559.0	
Impervious Area		0.073	ac	3,160.0	
Percent Impervious Area		85.0%			
Information below per SFWMD ERP Vol II					
Rainfall: 25 Year / 24 Hour Event	P <sub>24</sub>	9.0	in		
Rainfall: 25 Year / 72 Hour Event	P <sub>72</sub>	12.0	in		
Depth to Water Table		4	ft		
Developed Available Storage		8.18	in		
Soil Storage	S	1.23	in		
$Q_{pre} = (P - 0.2S)^2$	$Q_{pre}$	7.68	in	25YR/24HR	
$Q_{pre} = \frac{(P - 0.2S)^2}{(P + 0.8S)}$	$Q_{pre}$	10.64	in	25YR/72HR	
Runoff Volume (25 year/24 hour design event)	<b>V</b> 25yr/24hr	0.655	ac-in		
Runoff Volume (25 year/72 hour design event)	V <sub>25yr/72hr</sub>	0.908	ac-in		
Volume Difference (25 year/24 hour design event	)				_
0 -0 0	0	0.07	:		
$Q_{post-pre} = Q_{post} - Q_{pre}$	Q <sub>post-pre</sub>	-0.97	in	/	
Volume Difference (25 year/72 hour design event	V <sub>post-pre</sub>	-0.083	ac-in	(302)	_
Sinciples (Ed your, / E nour design event	,				
$Q_{post-pre} = Q_{post} - Q_{pre}$	$Q_{post-pre}$	-1.01	in		
	$V_{post-pre}$	-0.086	ac-in	(312)	

3,719 ft<sup>2</sup>

2,250 ft 910 f

559 1

910 ft

310 ft

310 ft<sup>3</sup>

323 ft

0.085 ac

0.02

**Retention Details** 

24%

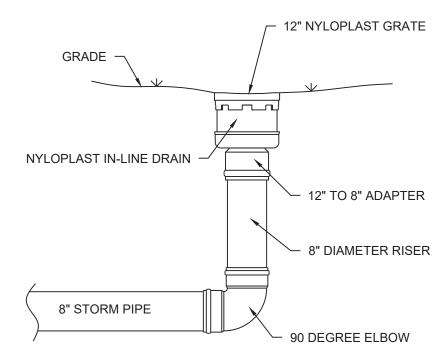
0.085 ac-in

0.052 ac-in

0.085 ac-in

0.089 ac-in

0.089 <u>ac-in</u>



IN-LINE DRAIN TYPICAL DETAIL

SCALE: N.T.S.

Project Area

Other Impervious

Impervious Area for Water Quality

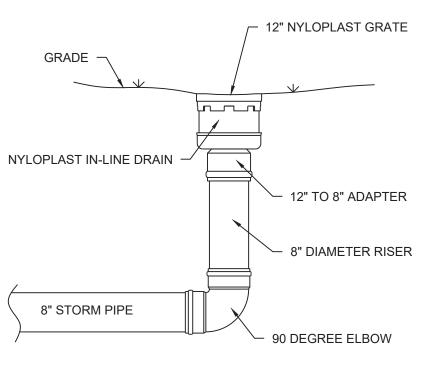
StormTech Chamber System

**Retention Provided (Total)** 

A) One inch of Runoff over Project Area

3) 2.5 inches x Impervious Area for Water Quality

Total Retention Required (Water Quality Controls)



CONCEPTUAL DRAINAGE PLAN (PHASE II)

DRAWN:

PHA

AN

CONCEPT

CHECKED:

AVENUE

TRUM

601

201027 1/21/2022 C-2

1. PERMEABLE PAVER WATER STORAGE IS NOT INCLUDED IN STORMWATER CALCULATIONS AND IS SHOWN TO DEMONSTRATE ADDITIONAL ON-SITE STORAGE CAPACITY.

PERMEABLE PAVER DETAIL

Paver Area

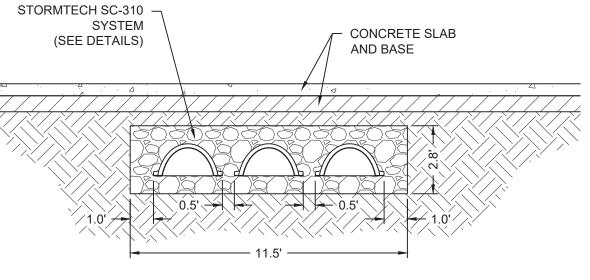
Permeable Paver Storage Calculations

Storage Provided **52.8 Cubic Feet** 

Stone Layer Thickness 6 Inches

264 Square Feet

SCALE: N.T.S.



SCALE: N.T.S.

STORMTECH SYSTEM SECTION

1. SEE SHEET C-3 FOR ADDITIONAL DETAILS.



# STORMTECH CHAMBER SPECIFICATIONS

- . CHAMBERS SHALL BE STORMTECH SC-740 OR SC-310.
- CHAMBERS SHALL BE MANUFACTURED FROM VIRGIN POLYPROPYLENE OR POLYETHYLENE RESINS.
- CHAMBER ROWS SHALL PROVIDE CONTINUOUS, UNOBSTRUCTED INTERNAL SPACE WITH NO INTERNAL SUPPORT PANELS THAT WOULD IMPEDE FLOW OR LIMIT ACCESS FOR INSPECTION.
- THE STRUCTURAL DESIGN OF THE CHAMBERS, THE STRUCTURAL BACKFILL, AND THE INSTALLATION REQUIREMENTS SHALL ENSURE THAT THE LOAD FACTORS SPECIFIED IN THE AASHTO LRFD BRIDGE DESIGN SPECIFICATIONS, SECTION 12.12, ARE MET FOR: 1) LONG-DURATION DEAD LOADS AND 2) SHORT-DURATION LIVE LOADS, BASED ON THE AASHTO DESIGN TRUCK WITH CONSIDERATION FOR IMPACT AND MULTIPLE VEHICLE
- CHAMBERS SHALL MEET ASTM F2922 (POLYETHYLENE) OR ASTM F2418-16 (POLYPROPYLENE), "STANDARD SPECIFICATION FOR THERMOPLASTIC CORRUGATED WALL STORMWATER COLLECTION CHAMBERS".
- CHAMBERS SHALL BE DESIGNED AND ALLOWABLE LOADS DETERMINED IN ACCORDANCE WITH ASTM F2787, "STANDARD PRACTICE FOR STRUCTURAL DESIGN OF THERMOPLASTIC CORRUGATED WALL STORMWATER
- ONLY CHAMBERS THAT ARE APPROVED BY THE SITE DESIGN ENGINEER WILL BE ALLOWED. THE CHAMBER MANUFACTURER SHALL SUBMIT THE FOLLOWING UPON REQUEST TO THE SITE DESIGN ENGINEER FOR APPROVAL BEFORE DELIVERING CHAMBERS TO THE PROJECT SITE:
- a. A STRUCTURAL EVALUATION SEALED BY A REGISTERED PROFESSIONAL ENGINEER THAT DEMONSTRATES THAT THE SAFETY FACTORS ARE GREATER THAN OR EQUAL TO 1.95 FOR DEAD LOAD AND 1.75 FOR LIVE LOAD, THE MINIMUM REQUIRED BY ASTM F2787 AND BY AASHTO FOR THERMOPLASTIC PIPE.
- A STRUCTURAL EVALUATION SEALED BY A REGISTERED PROFESSIONAL ENGINEER THAT DEMONSTRATES THAT THE LOAD FACTORS SPECIFIED IN THE AASHTO LRFD BRIDGE DESIGN SPECIFICATIONS, SECTION 12.12, ARE MET. THE 50 YEAR CREEP MODULUS DATA SPECIFIED IN ASTM F2418 OR ASTM F2922 MUST BE USED AS PART OF THE AASHTO STRUCTURAL EVALUATION TO VERIFY LONG-TERM PERFORMANCE.
- c. STRUCTURAL CROSS SECTION DETAIL ON WHICH THE STRUCTURAL EVALUATION IS BASED.
- 8. CHAMBERS AND END CAPS SHALL BE PRODUCED AT AN ISO 9001 CERTIFIED MANUFACTURING FACILITY.

# **INSPECTION & MAINTENANCE**

- A. INSPECTION PORTS (IF PRESENT)
  - A.1. REMOVE/OPEN LID ON NYLOPLAST INLINE DRAIN
  - A.2. REMOVE AND CLEAN FLEXSTORM FILTER IF INSTALLED
  - A.3. USING A FLASHLIGHT AND STADIA ROD, MEASURE DEPTH OF SEDIMENT AND RECORD ON MAINTENANCE LOG
  - A.4. LOWER A CAMERA INTO ISOLATOR ROW FOR VISUAL INSPECTION OF SEDIMENT LEVELS (OPTIONAL)
  - A.5. IF SEDIMENT IS AT, OR ABOVE, 3" (80 mm) PROCEED TO STEP 2. IF NOT, PROCEED TO STEP 3. B. ALL ISOLATOR ROWS
  - B.1. REMOVE COVER FROM STRUCTURE AT UPSTREAM END OF ISOLATOR ROW B.2. USING A FLASHLIGHT, INSPECT DOWN THE ISOLATOR ROW THROUGH OUTLET PIPE
  - ) MIRRORS ON POLES OR CAMERAS MAY BE USED TO AVOID A CONFINED SPACE ENTRY ii) FOLLOW OSHA REGULATIONS FOR CONFINED SPACE ENTRY IF ENTERING MANHOLE B.3. IF SEDIMENT IS AT, OR ABOVE, 3" (80 mm) PROCEED TO STEP 2. IF NOT, PROCEED TO STEP 3.
- STEP 2) CLEAN OUT ISOLATOR ROW USING THE JETVAC PROCESS A. A FIXED CULVERT CLEANING NOZZLE WITH REAR FACING SPREAD OF 45" (1.1 m) OR MORE IS PRFFFRRFD
- B. APPLY MULTIPLE PASSES OF JETVAC UNTIL BACKFLUSH WATER IS CLEAN C. VACUUM STRUCTURE SUMP AS REQUIRED
- STEP 3) REPLACE ALL COVERS, GRATES, FILTERS, AND LIDS; RECORD OBSERVATIONS AND ACTIONS.
- STEP 4) INSPECT AND CLEAN BASINS AND MANHOLES UPSTREAM OF THE STORMTECH SYSTEM.

- 1. INSPECT EVERY 6 MONTHS DURING THE FIRST YEAR OF OPERATION. ADJUST THE INSPECTION INTERVAL BASED ON PREVIOUS OBSERVATIONS OF SEDIMENT ACCUMULATION AND HIGH WATER ELEVATIONS.
- 2. CONDUCT JETTING AND VACTORING ANNUALLY OR WHEN INSPECTION SHOWS THAT MAINTENANCE IS

# System Volume and Bed Size **Installed Storage Volume:** 323.35 cubic ft. **Storage Volume Per Chamber:** 14.70 cubic ft. **Number Of Chambers Required: Number Of End Caps Required: Chamber Rows:** 20.75 ft. Maximum Length: Maximum Width: 11.50 ft. 238.61 square ft. **Approx. Bed Size Required: System Components**

# IMPORTANT - NOTES FOR THE BIDDING AND INSTALLATION OF THE SC-310/SC-740 SYSTEM

- STORMTECH SC-310 & SC-740 CHAMBERS SHALL NOT BE INSTALLED UNTIL THE MANUFACTURER'S REPRESENTATIVE HAS COMPLETED A PRE-CONSTRUCTION MEETING WITH THE INSTALLERS.
- 2. STORMTECH SC-310 & SC-740 CHAMBERS SHALL BE INSTALLED IN ACCORDANCE WITH THE "STORMTECH SC-310/SC-740/DC-780
- CHAMBERS ARE NOT TO BE BACKFILLED WITH A DOZER OR AN EXCAVATOR SITUATED OVER THE CHAMBERS. STORMTECH RECOMMENDS 3 BACKFILL METHODS:
- BACKFILL AS ROWS ARE BUILT USING AN EXCAVATOR ON THE FOUNDATION STONE OR SUBGRADE.

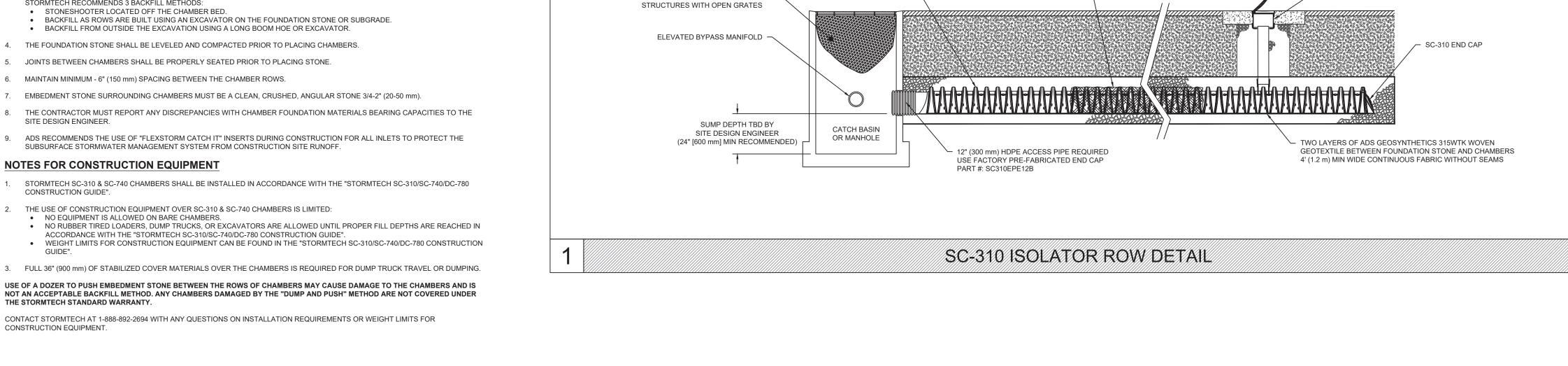
- 7. EMBEDMENT STONE SURROUNDING CHAMBERS MUST BE A CLEAN, CRUSHED, ANGULAR STONE 3/4-2" (20-50 mm).
- 8. THE CONTRACTOR MUST REPORT ANY DISCREPANCIES WITH CHAMBER FOUNDATION MATERIALS BEARING CAPACITIES TO THE
- 9. ADS RECOMMENDS THE USE OF "FLEXSTORM CATCH IT" INSERTS DURING CONSTRUCTION FOR ALL INLETS TO PROTECT THE SUBSURFACE STORMWATER MANAGEMENT SYSTEM FROM CONSTRUCTION SITE RUNOFF.

# NOTES FOR CONSTRUCTION EQUIPMENT

- 1. STORMTECH SC-310 & SC-740 CHAMBERS SHALL BE INSTALLED IN ACCORDANCE WITH THE "STORMTECH SC-310/SC-740/DC-780
- THE USE OF CONSTRUCTION EQUIPMENT OVER SC-310 & SC-740 CHAMBERS IS LIMITED:
- NO EQUIPMENT IS ALLOWED ON BARE CHAMBERS.
- ACCORDANCE WITH THE "STORMTECH SC-310/SC-740/DC-780 CONSTRUCTION GUIDE".
- USE OF A DOZER TO PUSH EMBEDMENT STONE BETWEEN THE ROWS OF CHAMBERS MAY CAUSE DAMAGE TO THE CHAMBERS AND IS

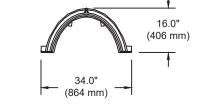
NOT AN ACCEPTABLE BACKFILL METHOD. ANY CHAMBERS DAMAGED BY THE "DUMP AND PUSH" METHOD ARE NOT COVERED UNDER THE STORMTECH STANDARD WARRANTY.

CONSTRUCTION EQUIPMENT



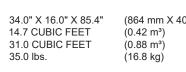
SC-310 CHAMBER

# 90.7" (2304 mm) ACTUAL LENGTH ——— 85.4" (2169 mm) INSTALLED LENGTH — <⇒ BUILD ROW IN THIS DIRECTION OVERLAP NEXT CHAMBER HERE (OVER SMALL CORRUGATION)



CHAMBER STORAGE MINIMUM INSTALLED STORAGE\*

\*ASSUMES 6" (152 mm) ABOVE, BELOW, AND BETWEEN CHAMBERS



(864 mm X 406 mm X 2169 mm)

PRE-FAB STUBS AT BOTTOM OF END CAP FOR PART NUMBERS ENDING WITH "B"

PART#	STUB	Α	В	С
SC310EPE06T / SC310EPE06TPC	6" (150 mm)	0 6" (244 mm)	5.8" (147 mm)	
SC310EPE06B / SC310EPE06BPC	6" (150 mm)	9.6" (244 mm)		0.5" (13 mm)
SC310EPE08T / SC310EPE08TPC	8" (200 mm)	11.9" (302 mm)	3.5" (89 mm)	
SC310EPE08B / SC310EPE08BPC	0 (200 111111)	11.9 (302 11111)		0.6" (15 mm)
SC310EPE10T / SC310EPE10TPC	10" (250 mm)	12.7" (323 mm)	1.4" (36 mm)	
SC310EPE10B / SC310EPE10BPC	10" (250 mm)	12.7 (323 11111)		0.7" (18 mm)
SC310EPE12B	12" (300 mm)	13.5" (343 mm)		0.9" (23 mm)

ALL STUBS, EXCEPT FOR THE SC310EPE12B ARE PLACED AT BOTTOM OF END CAP SUCH THAT THE OUTSIDE DIAMETER OF THE STUB IS FLUSH WITH THE BOTTOM OF THE END CAP. FOR ADDITIONAL INFORMATION CONTACT STORMTECH AT 1-888-892-2694.

\* FOR THE SC310EPE12B THE 12" (300 mm) STUB LIES BELOW THE BOTTOM OF THE END CAP APPROXIMATELY 0.25" (6 mm). BACKFILL MATERIAL SHOULD BE REMOVED FROM BELOW THE N-12 STUB SO THAT THE FITTING SITS LEVEL. NOTE: ALL DIMENSIONS ARE NOMINAL

SC-310 TECHNICAL SPECIFICATIONS

# ACCEPTABLE FILL MATERIALS: STORMTECH SC-310 CHAMBER SYSTEMS

COVER ENTIRE ISOLATOR ROW WITH ADS GEOSYNTHETICS 601T NON-WOVEN GEOTEXTILE

5' (1.5 m) MIN WIDE

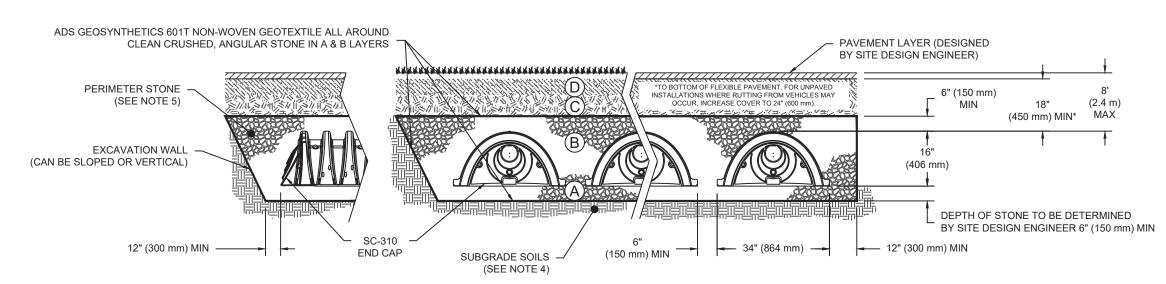
OPTIONAL INSPECTION PORT

	MATERIAL LOCATION	DESCRIPTION	AASHTO MATERIAL	COMPACTION / DENSITY
	MATERIAL LOCATION	DESCRIPTION	CLASSIFICATIONS	REQUIREMENT
D	FINAL FILL: FILL MATERIAL FOR LAYER 'D' STARTS FROM THE TOP OF THE 'C' LAYER TO THE BOTTOM OF FLEXIBLE PAVEMENT OR UNPAVED FINISHED GRADE ABOVE. NOTE THAT PAVEMENT SUBBASE MAY BE PART OF THE 'D' LAYER	ANY SOIL/ROCK MATERIALS, NATIVE SOILS, OR PER ENGINEER'S PLANS. CHECK PLANS FOR PAVEMENT SUBGRADE REQUIREMENTS.	N/A	PREPARE PER SITE DESIGN ENGINEER'S PLANS. PAVED INSTALLATIONS MAY HAVE STRINGENT MATERIAL AND PREPARATION REQUIREMENTS.
С	INITIAL FILL: FILL MATERIAL FOR LAYER 'C' STARTS FROM THE TOP OF THE EMBEDMENT STONE ('B' LAYER) TO 18" (450 mm) ABOVE THE TOP OF THE CHAMBER. NOTE THAT PAVEMENT SUBBASE MAY BE A PART OF THE 'C' LAYER.	GRANULAR WELL-GRADED SOIL/AGGREGATE MIXTURES, <35% FINES OR PROCESSED AGGREGATE.  MOST PAVEMENT SUBBASE MATERIALS CAN BE USED IN LIEU OF THIS LAYER.	OR	BEGIN COMPACTIONS AFTER 12" (300 mm) OF MATERIAL OVER THE CHAMBERS IS REACHED. COMPACT ADDITIONAL LAYERS IN 6" (150 mm) MAX LIFTS TO A MIN. 95% PROCTOR DENSITY FOR WELL GRADED MATERIAL AND 95% RELATIVE DENSITY FOR PROCESSED AGGREGATE MATERIALS. ROLLER GROSS VEHICLE WEIGHT NOT TO EXCEED 12,000 lbs (53 kN). DYNAMIC FORCE NOT TO EXCEED 20,000 lbs (89 kN).
В	EMBEDMENT STONE: FILL SURROUNDING THE CHAMBERS FROM THE FOUNDATION STONE ('A' LAYER) TO THE 'C' LAYER ABOVE.	CLEAN, CRUSHED, ANGULAR STONE	# 57 STONE	NO COMPACTION REQUIRED.
Α	FOUNDATION STONE: FILL BELOW CHAMBERS FROM THE SUBGRADE UP TO THE FOOT (BOTTOM) OF THE CHAMBER.	CLEAN, CRUSHED, ANGULAR STONE	AASHTO M43 <sup>1</sup> 3, 357, 4, 467, 5, 56, 57	PLATE COMPACT OR ROLL TO ACHIEVE A FLAT SURFACE. <sup>2,3</sup>

STORMTECH HIGHLY RECOMMENDS -

FLEXSTORM PURE INSERTS IN ANY UPSTREAM

- 1. THE LISTED AASHTO DESIGNATIONS ARE FOR GRADATIONS ONLY. THE STONE MUST ALSO BE CLEAN, CRUSHED, ANGULAR. FOR EXAMPLE, A SPECIFICATION FOR #4 STONE WOULD STATE: "CLEAN, CRUSHED, ANGULAR NO. 4 (AASHTO M43) STONE".
- STORMTECH COMPACTION REQUIREMENTS ARE MET FOR 'A' LOCATION MATERIALS WHEN PLACED AND COMPACTED IN 6" (150 mm) (MAX) LIFTS USING TWO FULL COVERAGES WITH A VIBRATORY COMPACTOR. 3. WHERE INFILTRATION SURFACES MAY BE COMPROMISED BY COMPACTION, FOR STANDARD DESIGN LOAD CONDITIONS, A FLAT SURFACE MAY BE ACHIEVED BY RAKING OR DRAGGING WITHOUT COMPACTION EQUIPMENT. FOR SPECIAL LOAD DESIGNS, CONTACT STORMTECH FOR COMPACTION REQUIREMENTS.



# NOTES:

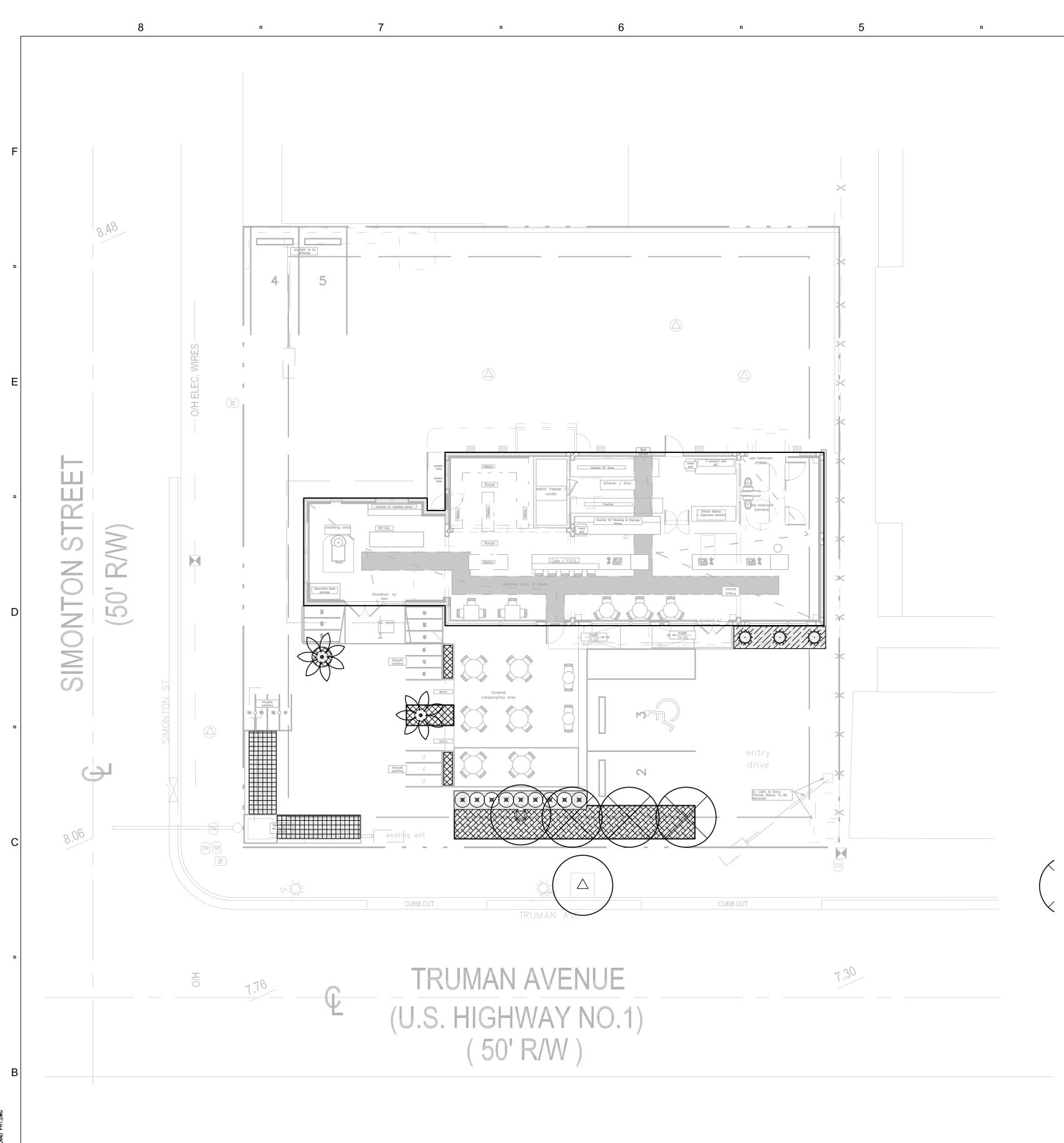
- 1. SC-310 CHAMBERS SHALL CONFORM TO THE REQUIREMENTS OF ASTM F2418 "STANDARD SPECIFICATION FOR POLYPROPYLENE (PP) CORRUGATED WALL STORMWATER COLLECTION CHAMBERS", OR ASTM F2922 "STANDARD SPECIFICATION FOR POLYETHYLENE (PE) CORRUGATED WALL STORMWATER COLLECTION CHAMBERS".
- 2. SC-310 CHAMBERS SHALL BE DESIGNED IN ACCORDANCE WITH ASTM F2787 "STANDARD PRACTICE FOR STRUCTURAL DESIGN OF THERMOPLASTIC CORRUGATED WALL STORMWATER COLLECTION
- 3. "ACCEPTABLE FILL MATERIALS" TABLE ABOVE PROVIDES MATERIAL LOCATIONS, DESCRIPTIONS, GRADATIONS, AND COMPACTION REQUIREMENTS FOR FOUNDATION, EMBEDMENT, AND FILL MATERIALS.
- 4. THE SITE DESIGN ENGINEER IS RESPONSIBLE FOR ASSESSING THE BEARING RESISTANCE (ALLOWABLE BEARING CAPACITY) OF THE SUBGRADE SOILS AND THE DEPTH OF FOUNDATION STONE WITH CONSIDERATION FOR THE RANGE OF EXPECTED SOIL MOISTURE CONDITIONS.
- 5. PERIMETER STONE MUST BE EXTENDED HORIZONTALLY TO THE EXCAVATION WALL FOR BOTH VERTICAL AND SLOPED EXCAVATION WALLS.

SC-310 CROSS SECTION DETAIL

TRUN 601 DRAWN: **DESIGNED:** CHECKED: DETAILS

AVENUE

1/21/2022



PLANT SCH	IEDUL	E.						
TREES	CODE	QTY	BOTANICAL NAME	COMMON NAME	CONT	CAL	SIZE	
Δ	СО	1	Chrysophyllum oliviforme	Satinleaf	25 GAL.	10` HT X 5` SPRD	2" CAL.	
	PE	2	Ptychosperma elegans	Alexander Palm	F.G.	14` C.T.		
	SG	1	Simarouba glauca	Paradise Tree	25 GAL.	10`-12` STD		
	TR	4	Thrinax radiata	Florida Thatch Palm	F.G.	10` GW		
SHRUBS	CODE	QTY	BOTANICAL NAME	COMMON NAME	CONTAINER	SIZE		
<del>**</del> **	CR	3	Cordyline fruticosa `Red Sister`	Red Sister Ti Plant	3 GAL.	24" OA, HEAVY		
×	SB2	9	Spartina bakeri	Sand Cord Grass	3 GAL.	24"-30" OA, FULL		
SHRUB AREAS	CODE	QTY	BOTANICAL NAME	COMMON NAME	CONT	SIZE		
	<del>∏</del>	31	Chrysobalanus icaco	Coco Plum	3 GAL.	18" HT.		24" o.c.
	ıc	22	Ixora chinensis	Chinese Ixora	3 GAL.	FULL		18" o.c.
	ZP	13	Zamia pumila	Coontie	3 GAL.	18"-24" OA.		24" o.c.
GROUND COVERS	CODE	QTY	BOTANICAL NAME	COMMON NAME	CONT	SIZE		
	EL	210	Ernodea littoralis	Golden Creeper	3 GAL	FULL		12" o.c.

phase 1 landscape area= 519 sq.ft.

A RENOVATION FOR 601 TRUMAN AVE

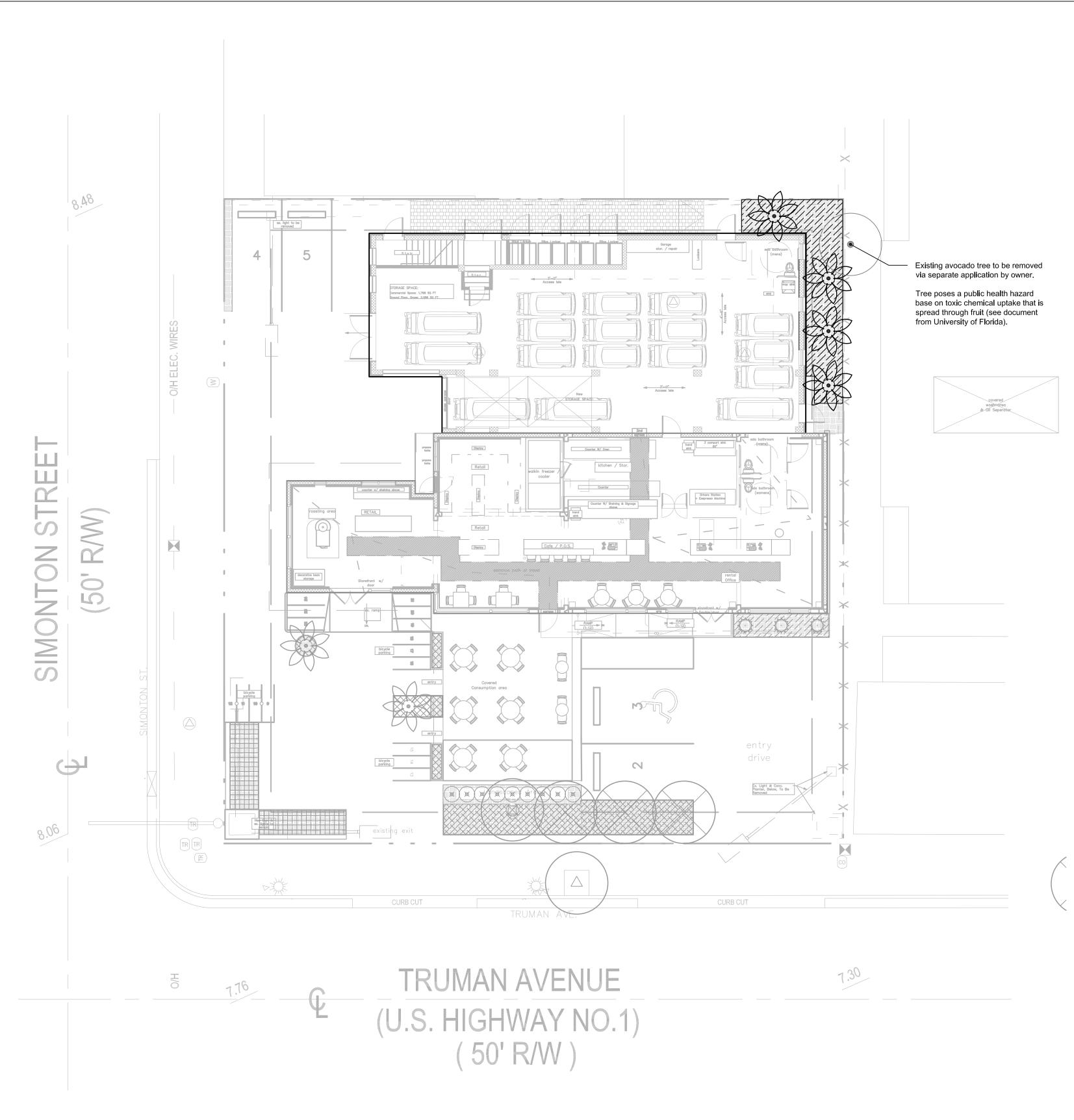
601 TRUMAN AVE & 919 SIMONTON ST KEY WEST, FL 33040

VENTER ENTERPRISE, LLC MARIUS VENTER

608 GRIFFIN LANE KEY WEST, FL 33040

REGISTRATION

SHEET NUMBER



PLANT SC	CHEDU	JLE					
TREES	CODE	QTY	BOTANICAL NAME	COMMON NAME	CONT	CAL	
	PE	4	Ptychosperma elegans	Alexander Palm	F.G.	14` C.T.	
SHRUB AREAS	CODE	QTY	BOTANICAL NAME	COMMON NAME	CONT	SIZE	SPACING
	ZP	59	Zamia pumila	Coontie	3 GAL.	18"-24" OA.	24" o.c.

phase 2 landscape area= 239 sq.ft.

A RENOVATION FOR 601 TRUMAN AVE

601 TRUMAN AVE & 919 SIMONTON ST KEY WEST, FL 33040

VENTER ENTERPRISE, LLC


MARIUS VENTER

608 GRIFFIN LANE KEY WEST, FL 33040

REGISTRATION



SHEET NUMBER L1.02



October 25, 2021

Mr. Thomas Francis-Siburg, MSW, MURP, AICP Planner / Development Specialist Trepanier & Associates, Inc. 1421 First Street Key West, Florida 33040-3648

Re: Moped Hospital / Cuban Coffee Queen 601 Truman Avenue, Key West, Florida Traffic Statement

Dear Thomas:

The Moped Hospital is an existing moped, golf cart, and bicycle rental, sales, service / repair and manufacturing business located in the northern quadrant of the intersection at Simonton Street and Truman Avenue in Key West, Monroe County, Florida. More specifically, the subject site is located at 601 Truman Avenue. This project seeks to reduce the intensity of the existing operations at this site and create a coffee shop and employee housing.

The existing operations on the site are licensed for 177 mopeds, 50 golf carts, and 150 bicycles. In addition, the site has 1,440 square feet of retail / service area and 2,855 square feet of storage / warehousing area. The proposed operations will be implemented in two (2) phases. Phase 1 will include the addition of the coffee shop (Cuban Coffee Queen) with a floor area of approximately 2,177 square feet, a reduction in the in the number of mopeds from 177 to 127, an increase in the number of golf carts from 50 to 100, and a decrease in the number of bicycles from 150 to 63. In addition, the retail / service area will be reduced to 315 square feet and the storage / warehousing area will be reduced to 1,768 square feet. Phase 2 will involve the reduction in the number of bicycles to 56, an increase in the retail / service area to 362 square feet, an increase of the storage / warehousing area to 2,849 square feet, and the addition of four (4) affordable residential units. The floor plans for this development are presented in Attachment A. The purpose of this traffic statement is to document the anticipated traffic impacts associated with these proposed actions.

# <u>Trip Generation Analysis – Cuban Coffee Queen</u>

In order to estimate the trip generation characteristics of the proposed Cuban Coffee Queen, traffic counts were performed at another Cuban Coffee Queen store in Key West. The location chosen was their 5 Key Lime Square store which is their busiest store and has the largest number of seats and retail area. (The store area at this location is approximately 2,397 square feet.) The counts were collected on their busiest days of the week (Friday, Saturday and Sunday) during the peak season (3/19/21 - 3/21/21). During each of these days, the number of customers arriving in 30-minute intervals was documented according to their mode of transportation (i.e. automobile, moped, bicycle, or walking). The results of this data collection effort are presented in Attachment B.

For the purposes of this analysis, the number of customers arriving by automobile and moped have been highlighted due to the fact that these modes consume roadway capacity whereas bicyclists and pedestrians generally do not. Over the three-day survey period, the average number of customers arriving by automobile was 19 and the average number of customers arriving by moped was 31. (It is acknowledged that more than one customer may have arrived in/on one vehicle; however, in order to present a

conservative analysis each automobile customer was assumed to have arrived in/on one vehicle without any other passengers.) The results of this analysis indicate that, on a typical day, approximately 50 customers arrive at this Cuban Coffee Queen by automobile or moped.

Given that each customer generates two (2) trips per visit (i.e. an entering trip and an exiting trip), this site generates on average 100 vehicle trips per day. During the morning, the number of customers arriving by automobile or moped in the peak hour is 11, or 22 trips. The number of customers in the PM peak hour is five (5), or 10 trips. Since trips for this type of land use are typically based upon the building area, an adjustment for the proposed store size is appropriate. As mentioned previously, the proposed floor area for this use is 2,177 square feet and the size of the store at 5 Key Lime Square is 2,397 square feet. As a result, the estimated number of trips for the proposed location is estimated to be approximately 91% of that observed at the existing location. This adjustment yields 91 daily vehicle trips, 20 AM peak hour vehicle trips, and nine (9) PM peak hour vehicle trips.

# <u>Trip Generation Analysis – Moped Hospital</u>

As noted previously, the proposed modifications to the operating characteristics of the Moped Hospital involve a reduction of 50 mopeds (from 177 to 127) and an increase of 50 golf carts (from 50 to 100). The net effect on roadway capacity of a reduction of 50 mopeds and an increase of 50 golf carts is essentially zero. There will be a significant reduction in the number of bicycles at this location (currently 150 and 56 at Phase 2); however, this reduction will have little impact on roadway capacity in the area. As mentioned previously, there is a net zero impact on roadway capacity of the existing and proposed operating characteristics of the Moped Hospital.

# **Trip Generation Analysis – Residential Units**

Four (4) affordable residential dwelling units will be included as part of the Phase 2 redevelopment of the Moped Hospital site. Per Sec. 122-1470 of the City of Key West Code of Ordinances, bicycle and scooter / moped parking can be provided for infill / affordable housing units in lieu of providing automobile parking. Given that these proposed residential units will comply with this parking alternative, it is evident that the number of traditional vehicle trips to be generated will be less than residential units with automobile parking.

According to the Institute of Transportation Engineers (ITE) *Trip Generation Manual* (11<sup>th</sup> Edition), low-rise multifamily housing units generate approximately 6.74 trips per dwelling unit on a weekday. The AM and PM peak hour trip generation rates are 0.40 and 0.51 trips per dwelling unit, respectively. With the aforementioned absence of automobile parking associated with these proposed dwelling units, it appears reasonable to assume that very few trips will be generated by these units. However, in order to present a conservative analysis, a trip reduction of 50% is believed to be more than reasonable. As such, the number of trips to be generated by the four (4) dwelling units is 14 weekday trips, one (1) AM peak hour trip, and one (1) PM peak hour trip.

# Trip Generation Analysis – Retail / Service Area

According to the Institute of Transportation Engineers (ITE) *Trip Generation Manual (11<sup>th</sup> Edition)*, retail space (<40k square feet) generates approximately 54.45 trips per 1,000 square feet on a weekday. The AM and PM peak hour trip generation rates are 2.36 and 6.59 trips per 1,000 square feet, respectively. Given the reduction in floor area from 1,440 square feet to 362 square feet, the number of daily trips is expected to be reduced by 59 trips and the number of AM and PM peak hour trips is expected to be reduced by three (3) and seven (7) trips, respectively.

# Trip Generation Analysis – Storage / Warehousing Area

According to the Institute of Transportation Engineers (ITE) *Trip Generation Manual* (11<sup>th</sup> Edition), warehousing space generates approximately 1.71 trips per 1,000 square feet on a weekday. The AM and PM peak hour trip generation rates are 0.17 and 0.18 trips per 1,000 square feet, respectively. Given the that the floor area for this use will ultimate be almost equivalent (i.e. 2,855 square feet of existing area and 2,849 square feet of proposed floor area at Phase 2) the number of trips will be roughly equivalent.

# **Traffic Impacts**

In accordance with Sec. 18-358 of the City's Code of Ordinances, the traffic impacts associated with the proposed coffee shop and affordable residential units to be co-located with the Moped Hospital must be addressed. More specifically, insignificant (or "de minimis") impacts are defined as those that constitute an impact of less than three percent (3.0%) of the capacity on the local transportation network.

Based upon the location of the existing development and the proposed land uses, it is expected that the vehicles associated with the coffee shop and affordable dwelling units will arrive by and depart throughout the City's street grid network in a variety of directions as to minimize their impacts to any single roadway or intersection. However, for the purposes of this analysis, our focus is on both Simonton Street and Truman Avenue. For the purposes of this analysis, it has been assumed that the new site traffic will equally distribute to both Simonton Street and Truman Avenue.

Therefore, it is estimated that up to 23 net new daily vehicle trips, nine (9) net new AM peak hour vehicle trips and up to two (2) net new PM peak hour vehicle trips will impact both of these roadways.

# **Capacity Analyses**

The Florida Department of Transportation (FDOT) maintains a traffic count station (#908112) on Simonton Street approximately 200 feet to the southeast of Petronia Street which is approximately 500 feet to the northwest of the subject site. The most recent annual traffic counts for this station indicate that there are approximately 5,300 vehicles on this roadway segment on a daily basis. Based upon the published K-Factor (peak-to-daily percentage) of 9.00, the peak hour traffic volume at this location is estimated to be approximately 477 vehicles.

The FDOT also maintains a traffic count station (#905011) on Truman Avenue approximately 200 feet east of Duval Street which is roughly 300 feet west of the subject site. The most recent annual traffic counts for this station indicate that there are approximately 11,900 vehicles on this roadway segment on a daily basis. Based upon the published synopsis reports published by the FDOT, the AM peak hour traffic volume at this location is approximately 690 vehicles and the PM peak hour traffic volume at this location is approximately 845. The traffic count data for both of these count stations is presented in Attachment C to this memorandum.

According to the FDOT's 2020 Quality / Level of Service Handbook, in urbanized areas two-lane undivided, class II (35 miles per hour or slower posted speed limit), state roadways without exclusive turn lanes have a daily capacity of approximately 11,840 vehicles and a peak hour capacity of approximately 1,064 vehicles. These capacities apply to Truman Avenue. For non-state roadways without exclusive turn lanes the daily capacity is approximately 10,360 vehicles and the peak hour capacity is approximately 930 vehicles. These capacities apply to Simonton Street. Please see Attachment D for the referenced level of service thresholds. The daily and peak hour traffic impacts to the adjacent roadway segments are summarized in Table 1 below.

# Table 1 Moped Hospital / Cuban Coffee Queen Traffic Impacts 601 Truman Avenue - Key West, Florida

		Daily			Peak Hour	
Roadway	Capacity	Project Traffic	% Impact	Capacity	Project Traffic	% Impact
Truman Avenue (SR 5/ US 1) - W of Simonton Street	11,840	23	0.19%	1,064	9	0.85%
Truman Avenue (SR 5/ US 1) - E of Simonton Street	11,840	23	0.19%	1,064	9	0.85%
Simonton Street - N of Truman Avenue	10,360	23	0.22%	930	9	0.97%
Simonton Street - S of Truman Avenue	10,360	23	0.22%	930	9	0.97%

As indicated in Table 1 above, the projected daily and peak hour vehicle trips associated with the proposed coffee shop and affordable dwelling units are substantially less than the 3.0% significance thresholds on each of the directly impacted roadway segments adjacent to the site. Therefore, these volumes will not constitute a significant impact on the local street network.

# **Conclusions**

Based upon the foregoing analysis and assessment of the traffic operations associated with the proposed Cuban Coffee Queen and the affordable residential dwelling units to be co-located with the existing Moped Hospital at Truman Avenue and Simonton Street in Key West, it is evident that the resulting daily and peak hour traffic can be accommodated within the City's 3.0% traffic impact threshold on the directly impacted roadways.

If you have any questions or require additional information, please do not hesitate to contact me.

Sincerely,

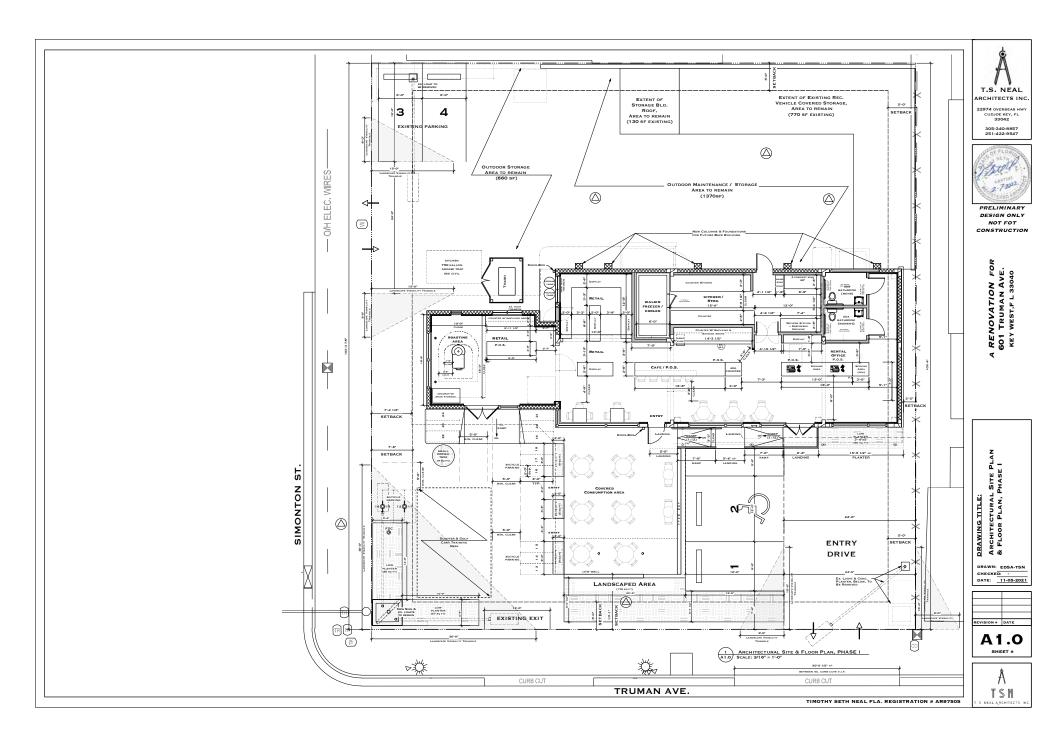
KBP CONSULTING, INC.

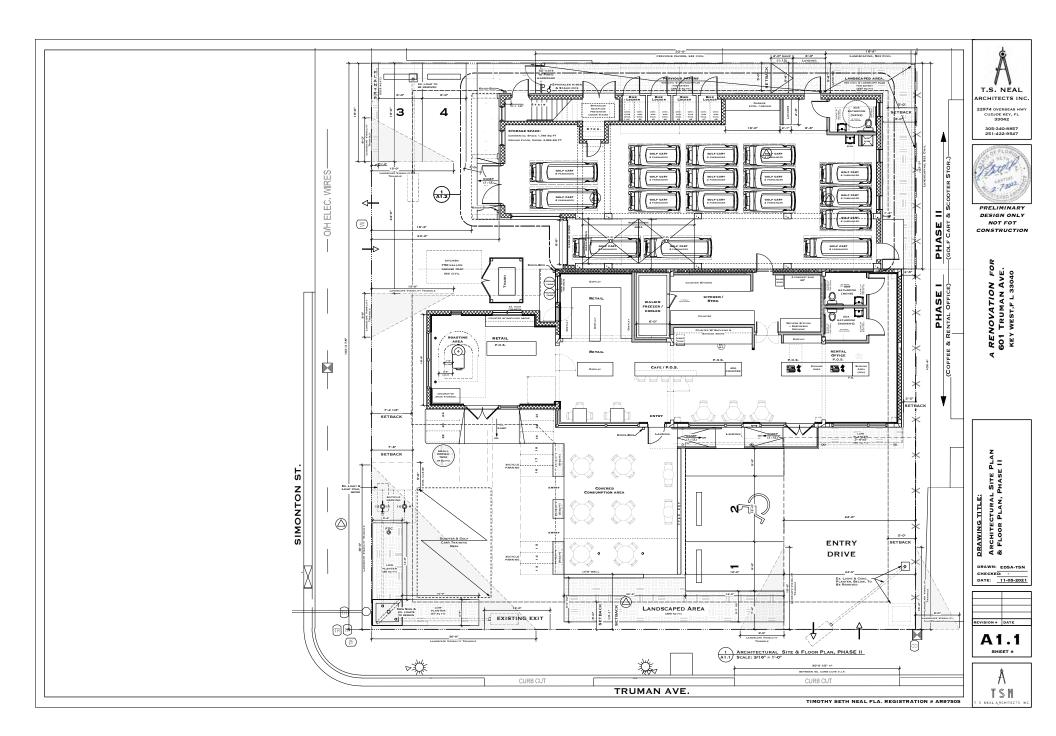
Karl B. Peterson, P.E.

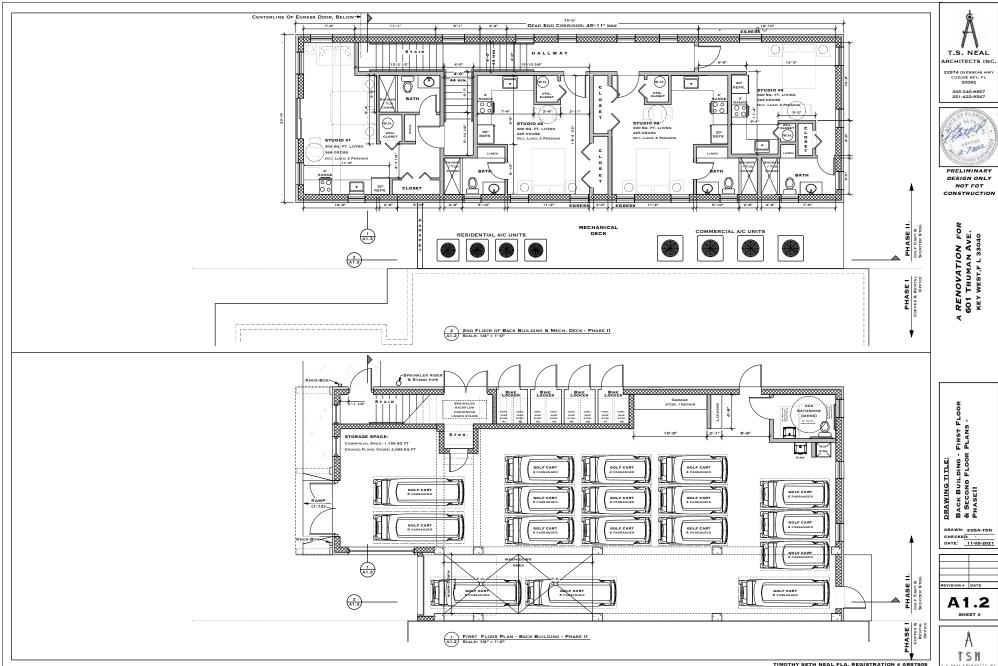
Senior Transportation Engineer

# **Attachment A**

**Floor Plans** 









# **Attachment B**

**Cuban Coffee Queen – 5 Key Lime Square** 

**Customer Data** 

Cuban Coffee Queen Traffic Counts 5 Key Lime Square - Key West, Florida

Period Friday, 3/19/2021 Saturday, 3/20/2021				021	Sı	ınday, 3/	21/20	21	Total Count Daily Average														
Start	End	Auto	Scooter	Bike	Walk	Auto	Scooter	Bike	Walk	Auto	Scooter	Bike	Walk	Auto	Scooter	Bike	Walk	Total	Auto	Scooter	Bike	Walk	Total
Open	7:30 AM	0	0	4	6	0	0	2	6	0	0	0	3	0	0	6	15	21	0.0	0.0	2.0	5.0	7.0
7:30 AM	8:00 AM	0	0	3	4	0	0	0	5	0	0	0	4	0	0	3	13	16	0.0	0.0	1.0	4.3	5.3
8:00 AM	8:30 AM	1	3	5	15	1	9	5	29	0	2	2	14	2	14	12	58	86	0.7	4.7	4.0	19.3	28.7
8:30 AM	9:00 AM	3	4	20	34	2	2	15	46	0	6	8	56	5	12	43	136	196	1.7	4.0	14.3	45.3	65.3
9:00 AM	9:30 AM	2	7	22	27	1	4	11	39	2	1	10	55	5	12	43	121	181	1.7	4.0	14.3	40.3	60.3
9:30 AM	10:00 AM	4	8	12	39	2	0	13	53	1	1	6	41	7	9	31	133	180	2.3	3.0	10.3	44.3	60.0
10:00 AM	10:30 AM	4	0	15	35	2	1	9	45	2	1	7	52	8	2	31	132	173	2.7	0.7	10.3	44.0	57.7
10:30 AM	11:00 AM	2	3	17	33	1	4	8	36	1	2	8	45	4	9	33	114	160	1.3	3.0	11.0	38.0	53.3
11:00 AM	11:30 AM	1	0	10	25	0	2	6	34	2	2	8	30	3	4	24	89	120	1.0	1.3	8.0	29.7	40.0
11:30 AM	12:00 PM	2	2	4	20	0	4	4	27	1	1	5	29	3	7	13	76	99	1.0	2.3	4.3	25.3	33.0
12:00 PM	12:30 PM	2	3	5	22	2	2	12	42	1	0	8	22	5	5	25	86	121	1.7	1.7	8.3	28.7	40.3
12:30 PM	1:00 PM	2	4	4	15	0	0	12	28	0	0	4	14	2	4	20	57	83	0.7	1.3	6.7	19.0	27.7
1:00 PM	1:30 PM	1	0	2	18	0	3	6	25	1	0	4	22	2	3	12	65	82	0.7	1.0	4.0	21.7	27.3
1:30 PM	2:00 PM	1	0	3	12	1	2	1	11	0	0	1	6	2	2	5	29	38	0.7	0.7	1.7	9.7	12.7
2:00 PM	2:30 PM	1	1	8	20	1	0	4	9	0	0	2	7	2	1	14	36	53	0.7	0.3	4.7	12.0	17.7
2:30 PM	3:00 PM	1	2	4	26	1	0	0	14	1	1	0	4	3	3	4	44	54	1.0	1.0	1.3	14.7	18.0
3:00 PM	3:30 PM	0	1	2	4	0	0	0	4	0	0	2	11	0	1	4	19	24	0.0	0.3	1.3	6.3	8.0
3:30 PM	4:00 PM	0	0	3	9	0	0	2	7	0	1	3	4	0	1	8	20	29	0.0	0.3	2.7	6.7	9.7
4:00 PM	4:30 PM	1	0	0	6	0	0	2	11	0	2	1	20	1	2	3	37	43	0.3	0.7	1.0	12.3	14.3
4:30 PM	5:00 PM	0	0	1	11	0	0	0	7	0	0	1	4	0	0	2	22	24	0.0	0.0	0.7	7.3	8.0
5:00 PM	5:30 PM	0	1	0	8	0	2	0	10	0	0	0	4	0	3	0	22	25	0.0	1.0	0.0	7.3	8.3
5:30 PM	6:00 PM	1	0	0	4	0	0	0	5	0	0	1	11	1	0	1	20	22	0.3	0.0	0.3	6.7	7.3
6:00 PM	6:30 PM	0	0	4	4	0	0	0	11	0	0	2	9	0	0	6	24	30	0.0	0.0	2.0	8.0	10.0
6:30 PM	Close	1	0	0	6	0	0	0	10	0	0	0	6	1	0	0	22	23	0.3	0.0	0.0	7.3	7.7
T	Гotal	30	39	148	403	14	35	112	514	12	20	83	473	56	94	343	1390	1883	19	31	114	463	628

# **Attachment C**

**FDOT Traffic Data** 

### FLORIDA DEPARTMENT OF TRANSPORTATION TRANSPORTATION STATISTICS OFFICE 2019 HISTORICAL AADT REPORT

COUNTY: 90 - MONROE

SITE: 8112 - SIMONTON ST, 200' SOUTH OFPETRONIA ST (2011 OFF SYSTEM CYCLE)

YEAR	AADT	DII	RECTION 1	DIE	RECTION 2	*K FACTOR	D FACTOR	T FACTOR
2019	5300 T	N	2700	S	2600	9.00	54.70	4.70
2018	5300 S	N	2700	S	2600	9.00	55.10	6.60
2017	5300 F	N	2700	S	2600	9.00	53.90	4.70
2016	5300 C	N	2700	S	2600	9.00	54.90	8.80
2015	6600 Т		0		0	9.00	54.30	8.10
2014	6300 S					9.00	55.20	3.80
2013	6200 F		0		0	9.00	54.80	7.30
2012	6100 C	N	0	S	0	9.00	55.00	8.20

AADT FLAGS: C = COMPUTED; E = MANUAL ESTIMATE; F = FIRST YEAR ESTIMATE

S = SECOND YEAR ESTIMATE; T = THIRD YEAR ESTIMATE; R = FOURTH YEAR ESTIMATE

V = FIFTH YEAR ESTIMATE; 6 = SIXTH YEAR ESTIMATE; X = UNKNOWN

\*K FACTOR: STARTING WITH YEAR 2011 IS STANDARDK, PRIOR YEARS ARE K30 VALUES

### FLORIDA DEPARTMENT OF TRANSPORTATION TRANSPORTATION STATISTICS OFFICE 2019 HISTORICAL AADT REPORT

COUNTY: 90 - MONROE

SITE: 5011 - SR 5/US-1/TRUMAN AV, 200' E DUVAL ST

YEAR	AADT	DIE	RECTION 1	DIF	RECTION 2	*K FACTOR	D FACTOR	T FACTOR
2019	11900 C	W	5800	E	6100	9.00	54.70	3.60
2018	11200 C	W	5700	E	5500	9.00	55.10	6.60
2017	9300 C	W	4800	E	4500	9.00	53.90	4.70
2016	9100 C	W	4300	E	4800	9.00	54.90	8.80
2015	10200 C	W	5500	E	4700	9.00	54.30	8.10
2014	9300 C	W	4600	E	4700	9.00	55.20	3.80
2013	8500 C	W	4600	E	3900	9.00	54.80	7.30
2012	8100 C	W	4000	E	4100	9.00	55.00	8.20
2011	9000 C	W	4500	E	4500	9.00	55.10	8.30
2010	9700 C	W	4800	E	4900	10.26	56.84	10.30
2009	9300 C	W	4300	E	5000	10.23	56.56	8.40
2008	8600 C	N	4400	S	4200	10.45	54.98	8.60
2007	8600 C	N	4600	S	4000	10.00	55.10	9.80
2006	7600 C	N	3700	S	3900	10.08	55.69	12.30
2005	8200 C	N	4300	S	3900	10.40	55.70	5.50
2004	10400 C	N	5000	S	5400	10.00	56.00	3.10

AADT FLAGS: C = COMPUTED; E = MANUAL ESTIMATE; F = FIRST YEAR ESTIMATE

S = SECOND YEAR ESTIMATE; T = THIRD YEAR ESTIMATE; R = FOURTH YEAR ESTIMATE

V = FIFTH YEAR ESTIMATE; 6 = SIXTH YEAR ESTIMATE; X = UNKNOWN

\*K FACTOR: STARTING WITH YEAR 2011 IS STANDARDK, PRIOR YEARS ARE K30 VALUES

COUNTY: 90 STATION: 5011

DESCRIPTION: SR 5/US-1/TRUMAN AV, 200' E DUVAL ST

START DATE: 08/13/2019

START TIME: 0000

		DIRE	ECTION:	E		1ST	DIRE	ECTION:	W		COMBINED
TIME	1ST	2ND	3RD	4TH	TOTAL	1ST 	2ND	3RD	4TH	TOTAL	TOTAL
0000	35	28	22	16	101	17	18	15	12	62	101AL 163 106 84 51 72 110 271
0100	25	15	15	11	66	11	11	9	9	40	106
0200	15	14	11	11	51	10	10	7	6	33	84
0300	4	10	12	6	32	3	4	4	8	19	51
0400	13	14	8	12	47	9	4	5	7	25	72
0500	8	8	18	16	50	13	13	17	17	60	110
0600	14	20	32	37	103	19	30	53	66	168	271
						0.1	13	70	0 /	222	498
0800	60	81	70	78	289	83	93	86	74	336	625
0900	77	77	78	68	300	65	70	81	67	283	583
1000	80	64	61	87	292	81	73	83	83	320	612
1100	87	85	80	86	338	86	83	87	78	334	672
1200	60 77 80 87 106	88	89	98	381	65 81 86 79	95	93	67 83 78 82	349	730
T300	88	71	100	99	358	101	92	79	98	370	728
1400	84	86	83	84		80	78	79	83	320	657
1500	103	104	115	112	434	93	8.8	8.0	83 94 98 83 69	355	789
1600	107	113	99	108	427	70	77	88	98	333	760
1700	124	110	84	92	410	92 94 82	89	94	83	358	768
1800	88	80	94	79	341	94	81	88	69	332	673
1900	75	74	64	73	286	82	89	67	65	303	589
2000	65	81	69	69	284	51	60	68	66	245	529
2100	67	55	64	54	240	51	47	45	36	179	419
2200	56	54	53	46	209	45	30	29	27	131	340
2300	37	45	37	33	152	28	38	18	26	110	768 673 589 529 419 340 262
24-HOUR	TOTALS:	:			5727					5364	11091
				 P	EAK VOLU	 ME INFORN	 MATION				
	DIRE	ECTION:	E		DIR	ECTION: V	N	C	OMBINED	DIRECT	IONS
	HOUR	VC	LUME		HOUR	VOLU	JME		HOUR	VOL	UME
A.M.	845		310		745	3	349		800		625
P.M.	1530		447		1645	3	373		1630		808
DAILY	1530		447		1645	ME INFORMECTION: VOLU	373		1630		808
TRUCK P	ERCENTAC	GE 4.	19			3.30	)			3.7	6

CLASSIFICATION SUMMARY DATABASE

11 12

15 TOTTRK TOTVOL

177 5364

GENERATED BY SPS 5.0.49P

336 4358

W 361 4111

DIR

E

COUNTY: 90 STATION: 5011

DESCRIPTION: SR 5/US-1/TRUMAN AV, 200' E DUVAL ST

3 4 5

12 121

829 44 145

START DATE: 08/14/2019

START TIME: 0000

DIRECTION: E DIRECTION: W COMBINED 2ND 3RD 4TH TOTAL 1ST 2ND 3RD 4TH TOTAL TOTAL TIME 1ST85 | 20 12 13 12 29 18 16 22 57 l 8 8 43 5 11 11 15 12 6 39 | 27 l 14 8 11 4 10 31 6 5 7 68 l 2.71 9.0 63 53 68 75 54 53 53 46 48 200 63 53 60 52 228 77 48 51 48 43 35 29 34 141 20 121 36 44 27 146 38 33 30 24-HOUR TOTALS: PEAK VOLUME INFORMATION 
 DIRECTION:
 E
 DIRECTION:
 W
 COMBINED DIRECTIONS

 HOUR
 VOLUME
 HOUR
 VOLUME
 HOUR
 VOLUME

 745
 327
 715
 406
 715
 716

 1630
 479
 1415
 385
 1615
 847

 1630
 479
 715
 406
 1615
 847
 A.M. P.M. DAILY 1630 3.00 TRUCK PERCENTAGE 4.10 3.56 CLASSIFICATION SUMMARY DATABASE

6 7 8

1 0

20 0

9 10 11 12 13 14 15 TOTTRK TOTVOL

0 0

Ω

238 5799

169 5624

1 0 0 0 0

GENERATED BY SPS 5.0.49P

DIR 1

E 344 4388

390 4285

COUNTY: STATION:

DESCRIPTION: SR 5/US-1/TRUMAN AV, 200' E DUVAL ST

START DATE: 08/15/2019

START TIME: 0000

DIRECTION: E DIRECTION: W COMBINED 2ND 3RD 4TH TOTAL 1ST 2ND 3RD 4TH TOTAL TOTAL TIME 1ST37 22 17 21 97 | 11 12 17 10 50 | 147 22 12 11 12 57 14 10 6 10 13 13 46 4 9 36 l 6 10 14 10 10 44 1.0 54 l 8.2 86 85 93 80 56 75 62 78 81 74 58 75 56 60 249 55 55 48 42 200 63 69 64 64 260 54 63 59 45 48 42 32 159 55 46 48 39 188 30 25 29 14 98 5696 11666 24-HOUR TOTALS: PEAK VOLUME INFORMATION DIRECTION: E DIRECTION: W COMBINED DIRECTIONS
HOUR VOLUME HOUR VOLUME HOUR VOLUME
730 322 730 407 730 729
1615 461 1630 424 1630 880
1615 461 1630 424 1630 880 A.M. P.M. DAILY 1615 3.25 TRUCK PERCENTAGE 3.95 3.61

CLASSIFICATION SUMMARY DATABASE

3 4 5 6 7 8 9 10 11 12 13 14 15 TOTTRK TOTVOL 885 37 153 14 2 27 2 1 0 0 0 0 0 236 5970 788 18 132 12 2 19 2 0 0 0 0 0 0 185 5696

GENERATED BY SPS 5.0.49P

DIR 1

E 343 4506

362 4361

# **Attachment D**

**FDOT Level of Service Tables** 

**Urbanized Areas** 

										January 2020
	INTERRU	JPTED F	LOW FACI	LITIES			UNINTER	RUPTED FLO	W FACILITIE	S
	STATE SIG	GNALI	ZED ART	ERIALS				FREEWAY	YS	
	Class I (40 mp	h or hig	her posted	speed limit	t)			Core Urbani	zed	
Lanes	Median	В	C	D	E	Lanes	В	C	D	E
2	Undivided	*	16,800	17,700	**	4	47,600	66,400	83,200	87,300
4	Divided	*	37,900	39,800	**	6	70,100	97,800	123,600	131,200
6	Divided	*	58,400	59,900	**	8	92,200	128,900	164,200	174,700
8	Divided	*	78,800	80,100	**	10	115,300	158,900	203,600	218,600
	~ /					12	136,500	192,400	246,200	272,900
	Class II (35 m)		wer posted	speed limi	· /		/	,	Í	, ,
Lanes	Median	В	C	D	E			Urbanized	1	
2	Undivided	*	7,300	14,800	15,600	Lanes	В	C	D	E
4	Divided	*	14,500	32,400	33,800	4	45,900	62,700	75,600	85,400
6	Divided	*	23,300	50,000	50,900	6	68,900	93,900	113,600	128,100
8	Divided	*	32,000	67,300	68,100	8	91,900	125,200	151,300	170,900
						10	115,000	156,800	189,300	213,600
	Non-State Sign	nalized	Roadway A	Adjustmen	its		Fre	eeway Adjust	tments	
			ling state volui	mes			Auxiliary Lanes		Ramp	)
			ated percent.)				nt in Both Direc		Meteri	
	Non-State Si	ignalized	Roadways	- 10%			+ 20,000		+ 5%	
		<b>Turn l</b> Exclusiv	L <b>ane Adjus</b> e Exclu		ljustment	U	NINTERRU	PTED FLO	W HIGHW	AYS _

		Exclusive	Exclusive	Adjustment
Lanes	Median	Left Lanes	Right Lanes	Factors
2	Divided	Yes	No	+5%
2	Undivided	No	No	-20%
Multi	Undivided	Yes	No	-5%
Multi	Undivided	No	No	-25%
_	=	=	Yes	+ 5%

## **One-Way Facility Adjustment**

Multiply the corresponding two-directional volumes in this table by 0.6

### BICYCLE MODE<sup>2</sup>

(Multiply vehicle volumes shown below by number of directional roadway lanes to determine two-way maximum service volumes.)

### Paved Shoulder/Bicycle $\mathbf{C}$ D Е Lane Coverage 0-49% 2,900 7,600 19,700 50-84% 2,100 6,700 19,700 >19,700 >19,700 85-100% 9,300 19,700

# PEDESTRIAN MODE<sup>2</sup>

(Multiply vehicle volumes shown below by number of directional roadway lanes to determine two-way maximum service volumes.)

Sidewalk Coverage	В	C	D	E
0-49%	*	*	2,800	9,500
50-84%	*	1,600	8,700	15,800
85-100%	3,800	10,700	17,400	>19,700

# BUS MODE (Scheduled Fixed Route)<sup>3</sup>

(Buses in peak hour in peak direction)

Sidewalk Coverage	В	C	D	E
0-84%	> 5	$\geq 4$	$\geq 3$	$\geq 2$
85-100%	> 4	$\geq 3$	$\geq 2$	$\geq 1$

	71 (11 ( 1 12 14 14	CI ILD.		1011 111	10
Lanes	Median	В	C	D	E
2	Undivided	11,700	18,000	24,200	32,600
4	Divided	36,300	52,600	66,200	75,300
6	Divided	54.600	78.800	99.400	113.100

# **Uninterrupted Flow Highway Adjustments**

Lanes	Median	Exclusive left lanes	Adjustment factors
2	Divided	Yes	+5%
Multi	Undivided	Yes	-5%
Multi	Undivided	No	-25%

<sup>1</sup>Values shown are presented as two-way annual average daily volumes for levels of service and are for the automobile/truck modes unless specifically stated. This table does not constitute a standard and should be used only for general planning applications. The computer models from which this table is derived should be used for more specific planning applications. The table and deriving computer models should not be used for corridor or intersection design, where more refined techniques exist. Calculations are based on planning applications of the HCM and the Transit Capacity and Quality of Service Manual.

Florida Department of Transportation Systems Implementation Office  $\underline{https://www.fdot.gov/planning/systems/}$ 

<sup>&</sup>lt;sup>2</sup> Level of service for the bicycle and pedestrian modes in this table is based on number of vehicles, not number of bicyclists or pedestrians using the facility.

<sup>&</sup>lt;sup>3</sup> Buses per hour shown are only for the peak hour in the single direction of the higher traffic

<sup>\*</sup> Cannot be achieved using table input value defaults.

<sup>\*\*</sup> Not applicable for that level of service letter grade. For the automobile mode, volumes greater than level of service D become F because intersection capacities have been reached For the bicycle mode, the level of service letter grade (including F) is not achievable because there is no maximum vehicle volume threshold using table input value defaults.

Urbanized Areas<sup>1</sup>

January 2020

	Orbanized Areas					January 2				
	INTERRU	JPTED FI	LOW FACII	LITIES			UNINTERR	UPTED FLOV	W FACILITIE	S
	STATE SIG	GNALIZ	ZED ART	ERIALS				FREEWAY	'S	
	Class I (40 m)	oh or higl	ner posted s	peed limit)	)		(	Core Urbaniz	ed	
Lanes	Median	В	C	D	Е	Lanes	В	C	D	E
2	Undivided	*	1,510	1,600	**	4	4,050	5,640	6,800	7,420
4	Divided	*	3,420	3,580	**	6	5,960	8,310	10,220	11,150
6	Divided	*	5,250	5,390	**	8	7,840	10,960	13,620	14,850
8	Divided	*	7,090	7,210	**	10	9,800	13,510	17,040	18,580
	CI II (25			1.11	,	12	11,600	16,350	20,930	23,200
	Class II (35 m	•	-	-				•	,	ĺ
Lanes	Median	В	С	D	Е			Urbanized		
2	Undivided	*	660	1,330	1,410	Lanes	В	C	D	E
4	Divided	*	1,310	2,920	3,040	4	4,130	5,640	7,070	7,690
6	Divided	*	2,090	4,500	4,590	6	6,200	8,450	10,510	11,530
8	Divided	*	2,880	6,060	6,130	8	8,270	11,270	13,960	15,380
						10	10,350	14,110	17,310	19,220
	Non-State Sig	nalized I	Roadway A	djustment	ts		Fre	eway Adjusti	ments	
	(Alter	correspondi	ng state volun	nes		A	uxiliary Lanes		Ramp	)
by the indicated percent.)				Presen	t in Both Direct	ions	Meterii	ng		
Non-State Signalized Roadways - 10%					+ 1,800		+ 5%			
	Median &	t Turn L	ane Adjus	tments		I III	HATEDDI	DTED EL A	w menw	I A VIC
		Exclusive	Exclus	sive Ad	justment		NINTERRU!			AYS

		Exclusive	Exclusive	Adjustment
Lanes	Median	Left Lanes	Right Lanes	Factors
2	Divided	Yes	No	+5%
2	Undivided	No	No	-20%
Multi	Undivided	Yes	No	-5%
Multi	Undivided	No	No	-25%
_	_	_	Yes	+ 5%

# **One-Way Facility Adjustment**

Multiply the corresponding two-directional volumes in this table by 0.6

### BICYCLE MODE<sup>2</sup>

(Multiply vehicle volumes shown below by number of directional roadway lanes to determine two-way maximum service volumes.)

Paved				
Shoulder/Bicycle				
Lane Coverage	В	C	D	E
0-49%	*	260	680	1,770
50-84%	190	600	1,770	>1,770
85-100%	830	1,700	>1,770	**

# PEDESTRIAN MODE<sup>2</sup>

(Multiply vehicle volumes shown below by number of directional roadway lanes to determine two-way maximum service volumes.)

Sidewalk Coverage	В	C	D	Е
0-49%	*	*	250	850
50-84%	*	150	780	1,420
85-100%	340	960	1,560	>1,770

### BUS MODE (Scheduled Fixed Route)<sup>3</sup>

(Buses in peak hour in peak direction)

Sidewalk Coverage	В	C	D	E
0-84%	> 5	$\geq 4$	$\geq 3$	$\geq 2$
85-100%	> 4	$\geq 3$	$\geq 2$	$\geq 1$

Lanes	Median	В	C	D	Е
2	Undivided	1,050	1,620	2,180	2,930
4	Divided	3,270	4,730	5,960	6,780
6	Divided	4,910	7,090	8,950	10,180

# **Uninterrupted Flow Highway Adjustments**

Lanes	Median	Exclusive left lanes	Adjustment factors
2	Divided	Yes	+5%
Multi	Undivided	Yes	-5%
Multi	Undivided	No	-25%

<sup>1</sup>Values shown are presented as peak hour directional volumes for levels of service and are for the automobile/truck modes unless specifically stated. This table does not constitute a standard and should be used only for general planning applications. The computer models from which this table is derived should be used for more specific planning applications. The table and deriving computer models should not be used for corridor or intersection design, where more refined techniques exist. Calculations are based on planning applications of the HCM and the Transit Capacity and Quality of Service Manual.

<sup>2</sup> Level of service for the bicycle and pedestrian modes in this table is based on number of vehicles, not number of bicyclists or pedestrians using the facility.

Source:

Florida Department of Transportation Systems Implementation Office https://www.fdot.gov/planning/systems/

<sup>&</sup>lt;sup>3</sup> Buses per hour shown are only for the peak hour in the single direction of the higher traffic flow.

<sup>\*</sup> Cannot be achieved using table input value defaults.

<sup>\*\*</sup> Not applicable for that level of service letter grade. For the automobile mode, volumes greater than level of service D become F because intersection capacities have been reached. For the bicycle mode, the level of service letter grade (including F) is not achievable because there is no maximum vehicle volume threshold using table input value defaults.

# Environmental Report & Recommendations



November 29, 2021

Mr. Marius Venter Venter Enterprises, LLC 608 Griffin Lane Key West, Florida 33040

Re: <u>Environmental Recommendations</u>

Moped Hospital 601 Truman Avenue and 919 Simonton Street Key West, Monroe County, Florida FDEP Facility ID No.: 44/8841232

Dear Mr. Venter:

An underground plume of contaminants is present due to the historical fuel use and underground storage tanks at the above referenced site. Laboratory analyses of groundwater samples collected in August 2011 and March 2020 (Exhibit A – 2011 and 2020 Site Assessment Reports) reported dissolved hydrocarbon concentrations in groundwater samples that were above Table V Natural Attenuation Source Concentrations (NADCs) and Table I Groundwater Concentration Target Levels (GCTLs) as listed in Chapter 62-777, Florida Administrative Code (Exhibit B – Groundwater Analytical Maps).

The Florida Department of Environmental Protection has established a priority scoring system to secure State funding to cleanup sites. This site's priority score is 9 and could obtain future funding through the Low-Scored Site Initiative (LSSI) program which applies to sites with scores ≤ 29. FDEP is currently performing cleanup on sites scored 11 and above.

We are aware of City regulations requiring the removal of existing onsite paving to allow the creation of pervious areas, landscaping, and stormwater management. Upon review of the of the current proposed development plans (Exhibit C – 2021 Development Plans) we strongly recommend impervious ground surface be maintained until the groundwater meets GCTLs, or as otherwise directed by the City of Key West. We also suggest the following environmental conditions for the redevelopment approval:

 An FDEP-approved impermeable vapor barrier be installed beneath the footprint of the proposed new building at 919 Simonton Street.

- Stormwater management systems should be installed after the groundwater meets Chapter 62-777 Contaminant Cleanup Target Levels, or as otherwise directed by the City of Key West.
- Landscaping should be installed after the groundwater meets Chapter 62-777 Contaminant Cleanup Target Levels, or as otherwise directed by the City of Key West.

If you have questions, please let me know.

Sincerely,

PREMIUM ENVIRONMENTAL CONSULTING, LLC

John C. Baeringer, P.G.

John C. Barringer

President

# EXHIBIT A 2011 AND 2020 SITE ASSESSMENT REPORTS



March 30, 2020

Mr. Marius Venter 1007 Varela Center #A Key West, Florida 33040

Re: Groundwater Sampling Report

Moped Hospital 601 Truman Avenue Key West, Monroe County, Florida FDEP Facility ID No.: 44/8841232

Dear Mr. Venter:

Premium Environmental Consulting, LLC (PEC) has completed groundwater sampling activities as authorized by the Professional Service Agreement signed on March 16, 2020. These activities were conducted in accordance with the applicable portions set forth in Chapter 2010-278, Laws of Florida, Section 376.3071(11), Florida Statutes (FS), consistent with the guidance documents for the FDEP Low Score Site Initiative (LSSI) program and the Petroleum Restoration Program. Laboratory analyses of groundwater samples collected in August 2011, as part of a previous LSSI investigation, reported dissolved hydrocarbon concentrations in groundwater samples that were above Table V Natural Attenuation Source Concentrations (NADCs) and Table 1 Groundwater Concentration Target Levels (GCTLs) as listed in Chapter 62-777, Florida Administrative Code (FAC). PEC sampled existing monitoring wells to evaluate current site conditions, and this report summarizes the work performed and the laboratory results of the groundwater sampling.

On March 20, 2020, PEC personnel gauged and collected samples from monitoring wells MW-1 through MW-4 and MW-A for laboratory analyses. The groundwater samples were submitted to Pace Analytical Laboratories, Inc. (Pace) for analyses by United States Environmental Protection Agency (EPA) Method 8260 for benzene, toluene, ethylbenzene, total xylenes (BTEX), and methyl tertbutyl ether (MTBE), Method 8270 for polynuclear aromatic hydrocarbons (PAHs), and Method 6010 for total lead.

Analytical results of groundwater samples from monitoring wells MW-1 through MW-4 exceeded FDEP target levels; however, a significant decrease in dissolved hydrocarbon concentrations was observed when compared to the August 2011 groundwater sampling results. PEC will discuss the results with the FDEP in order to determine possible actions to achieve closure.

A site map is provided as **Figure 1**, and groundwater analytical summary tables are provided in **Tables 1 and 2**. Field notes, groundwater sampling logs and equipment calibration logs are provided in **Attachment A**. Laboratory analytical results are provided in **Attachment B**, and tables summarizing the groundwater analytical results from August 2011 are provided for comparison in **Attachment C**.

If you have questions, please let me know.

Sincerely,

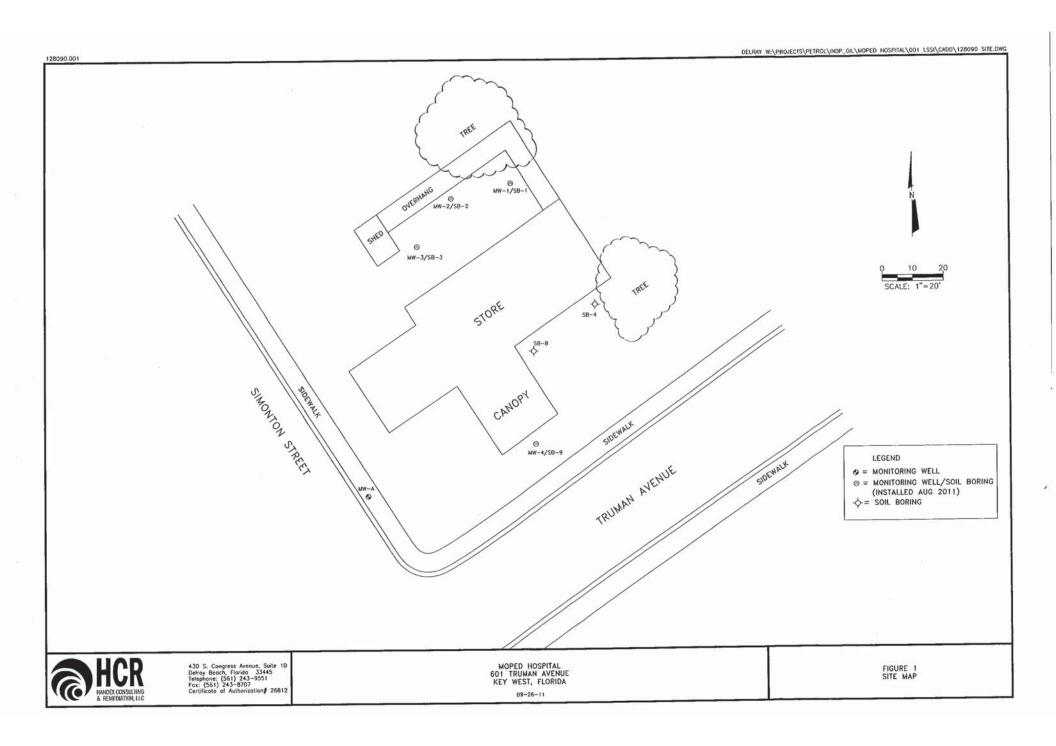
PREMIUM ENVIRONMENTAL CONSULTING, LLC

John C. Baeringer, P.G.

John C. Barringer

President





## TABLE 1: GROUNDWATER MONITORING WELL ANALYTICAL SUMMARY - VOCs and Metals

Facility ID#: 44/8841232 Facility Name: Moped Hospital See notes at end of table.

Sample  Location Date		Benzene	Toluene	Ethyl- benzene	Total Xylenes	Total VOAs	MTBE	EDB	1,2-Di- chloro- ethane	Total Arsenic	Cadmium	Total Chro- mium	Total Lead
Location	Date	(ug/L)	(ug/L)	(ug/L)	(ug/L)	(ug/L)	(ug/L)	(ug/L)	(ug/L)	(ug/L)	(ug/L)	(ug/L)	(ug/L)
MW-1	03/20/2020	2.3	1.9	7.6	2.1 I	13.9	0.51 U	NS	NS	NS	NS	NS	32.3
MW-2	03/20/2020	10.2	2.1	9.2	5.6	27.1	0.51 U	NS	NS	NS	NS	NS	35.0
MW-3	03/20/2020	1.1	1.1	37.4	11.0	50.6	0.51 U	NS	NS	NS	NS	NS	15.3
MW-4	03/20/2020	4.7	0.62 I	3.6	2.1 U	8.9	0.51 U	NS	NS	NS	NS	NS	7.0 l
MW-A	03/20/2020	0.30 U	0.33 U	0.30 U	2.1 U	2.1 U	0.51 U	NS	NS	NS	NS	NS	4.6 U
GCTLs		1	40	30	20	NA	20	0.02	3	10	5	100	15
NADCs		100	400	300	200	NA	200	2	300	100	50	1000	150

#### Notes:

NA = Not Available

NS = Not Sampled

GCTLs = Groundwater Cleanup Target Levels specified in Table I of Chapter 62-777, F.A.C.

NADCs = Natural Attenuation Default Source Concentrations specified in Table V of Chapter 62-777, F.A.C.

**Exceeds GCTL Limit** 

**Exceeds NADC Limit** 

### TABLE 2: GROUNDWATER MONITORING WELL ANALYTICAL SUMMARY - PAHs and TRPHs

Facility ID#: 44/8841232

Facility Name: Moped Hospital

See notes at end of table.

Sample		TRPHs	Naph- thalene	1-Methyl- naph- thalene	2-Methyl- naph- thalene	Acenaph- thene	Acenaph- thylene	Anthra-cene	Benzo (g,h,i) perylene	Fluoran- thene	Fluorene	Phenan- threne	Pyrene	Benzo (a) pyrene	Benzo (a) anthra-cene	Benzo (b) fluoran- thene	Benzo (k) fluoran- thene	Chrysene	Dibenz (a,h) anthra-cene	Indeno (1,2,3-cd) pyrene
Location	Date	(ug/L)	(ug/L)	(ug/L)	(ug/L)	(ug/L)	(ug/L)	(ug/L)	(ug/L)	(ug/L)	(ug/L)	(ug/L)	(ug/L)	(ug/L)	(ug/L)	(ug/L)	(ug/L)	(ug/L)	(ug/L)	(ug/L)
MW-1	03/20/2020	NS	57.1	24.6	0.68 U	4.1	0.030 U	0.043 U	0.15 U	0.21 l	2.8	1.2	0.17 I	0.12 U	0.055 U	0.027 U	0.16 U	0.026 U	0.13 U	0.12 U
MW-2	03/20/2020	NS	117	72.7	19.8	18.1	0.20 I	1.2	0.15 U	2.1	10.9	9.7	0.89	0.12 U	0.055 U	0.027 U	0.16 U	0.026 U	0.13 U	0.12 U
MW-3	03/20/2020	NS	609	53.5	13.8	26.9	0.23 I	0.43 I	0.15 U	0.75	15.9	7.3	0.56	0.12 U	0.055 U	0.027 U	0.16 U	0.026 U	0.13 U	0.12 U
MW-4	03/20/2020	NS	36.8	18.9	18.0	0.31 I	0.030 U	0.043 U	0.15 U	0.071 l	0.28 I	0.27 I	0.044 I	0.12 U	0.055 U	0.027 U	0.16 U	0.026 U	0.13 U	0.12 U
MW-A	03/20/2020	NS	3.3	4.3	6.5	0.089 I	0.030 U	0.043 U	0.15 U	0.053 I	0.12 I	0.16 U	0.052 I	0.12 U	0.055 U	0.027 U	0.16 U	0.026 U	0.13 U	0.12 U
GCTLs		5000	14	28	28	20	210	2100	210	280	280	210	210	.2**	.05a	.05a	.5	4.8	.005a	.05a
NADCs		50000	140	280	280	200	2100	21000	2100	2800	2800	2100	2100	20	5	5	50	480	.5	5

#### Notes:

NA = Not Available

NS = Not Sampled

GCTLs = Groundwater Cleanup Target Levels specified in Table I of Chapter 62-777, F.A.C.

NADCs = Natural Attenuation Default Source Concentrations specified in Table V of Chapter 62-777, F.A.C.

a = See the October 12, 2004 "Guidance for the Selection of Analytical Methods and for the Evaluation of Practical Quantitation Limits" to determine how to evaluate data when the CTL is lower than the PQL.

Exceeds GCTL Limit

Exceeds NADC Limit

<sup>\*\* =</sup> As provided in Chapter 62-550, F.A.C.

## ATTACHMENT A

FIELD NOTES, GROUNDWATER SAMPLING LOGS AND EQUIPMENT CALIBRATION LOGS

Location 60/ TrumanAve, Key West Date 3/20/20 Project/Client Maped Gospital Fac. ID# 44/8841232, Partly cloudy, 83°F, John Baenhaer of PEC, LLC arrived on site at 3:00 PM, The purpose of the visit is to sample five existing monitoring wells. John Backinger conducted calibration of 45 t Pro Plus Meter (NO, specific conductance, and pH) at office prior to arrival at site, and also collected initial calibration verification readings at the office. Refer to the calibration logs for Actuils. Proceeded to start groundwater sampling activities. Refer to the groundwater sampling logs for details regarding punging and sampling. The stop/stop fines are listed below: mw-1, start 3:44 pm, stop 4:10 pm, mw-2, start 4:30 pm, stap 4:55 pm; mw-3, start 5: 25 PM, stop 5:50 PM; MW-A, start 6:06 PM stop 6:35 PM; MW-4, start 6:54 PM, stop 7:20 pm. The groundwater samples were immediately placed on ice. John Baeringer collected continuing calibration venification neadings from 1ST ProPlus and Hach 2100 Q (turbidity) from 7:55 to 8:10 pm. Departed site at 8:20 pm. John Barringer

SITE NAME: <b>V</b>	oped Hos	spital				ITE OCATION: 60	1 Truman	Avenue, I	Key Wes	st, FL	
WELL NO:	Mw-	1		SAMPLE	ID: M	W-1			DATE: 3	120/2	0
						SING DA	TA			1 - 1 -	
WELL	(inches):	tl TUBING				INTERVAL	STATIC [	DEPTH	AD PL	IRGE PUMP T	YPE
	(inches):	1 WELL VO	TER (inches): 0	WELL DEP	TH: a feet	to 12 feet	TO WATER) Y	ER (feet): 6	UU OF	R BAILER: PP	
(only fill out	if applicable)	1 1000000000000000000000000000000000000	- /	3	feet - 6			- 1/		h	96 gallons
EQUIPMEN (only fill out	IT VOLUME P	URGE: 1 EQL	JIPMENT VOL.	= PUMP VOL	JME + (TUE	BING CAPACIT	feet) X	UBING LENGTH	gallons/fo	ELL VOLUME	1 <sup>™</sup> gallons
INITIAL DIL	MP OR TUBIN	C	/ FINIAL DUM		llons + (	Towns Williams	ns/foot X	fee	t) +	gallons	
	WELL (feet):	G 7,5	DEPTH IN V	P OR TUBING VELL (feet):	7.5	/ PURGING INITIATE	DAT: 3:44	PURGING ENDED AT	4:00 PK	TOTAL VOI	
TIME	VOLUME PURGED (gallons)	CUMUL. VOLUME PURGED (gallons)	PURGE RATE (gpm)	DEPTH TO WATER (feet)	pH (standard units)	TEMP. (°C)	COND. (circle units) µmhos/cm or µS/cm	DISSOLVED OXYGEN (circle units) mg/L) or % saturation	TURBIDI (NTUs	TY COLO	R ODOR
3:54 pm	1.0	1.0		6,28	6.58	28,0	1139	0,17	2,54	Cles	ar None
3157PM	-	1.3	. 1	678	6.58	28,0	1136	6,16	2165	11	11
4:00 PM	0.3	1.6	.	6.28	6.58	28.0	1136	0.15	1.87	Clea	1
								125			
WELL CAP	ACITY (Gallon	s Per Foot):	0.75" = 0.02; Ft.): 1/8" = 0.0	1" = 0.04;	1.25" = 0.0				5" = 1.02;	6" = 1.47;	<b>12"</b> = 5.88
	EQUIPMENT O	and the state of t	Sur State	P = Bladder P	= 0.0014; ump: F		Submersible Pu		0.006; 1/2 Peristaltic Pur		5/8" = 0.016 ther (Specify)
				Diaddori	The second secon	LING DA		ilip, FF-F	enstante Fui	пр, 0-0	trier (Specify)
SAMPLED	BY (PRINT) / A	enlation:	1000	SAMPLER(S)	SIGNATUR	E(S):		SAMPLING INITIATED A	T: 4:05F	SAMPLIN ENDED A	G 4:10 PM
PUMP OR		751		TUBING		0		-FILTERED: Y	N	FILTER S	
CONTRACT PROPERTY	NELL (feet): ONTAMINATION	ON: DUM		MATERIAL CO		PE/S		on Equipment T			
				CA1101 =	TUBING		placed)	DUPLICATE		N	Water Commence
SAMPLE ID CODE	# CONTAINERS	MATERIAL CODE		PRESERVATI USED	VE -	ATION (includin TOTAL VOL ED IN FIELD (n	FINAL	ANALYSIS A METHO	AND/OR I	SAMPLING EQUIPMENT CODE	SAMPLE PUMP FLOW RATE (mL per minute)
mw-1	3	CG	40 ML	HCL				8260 BTEX	(/MTBE	APP	200
Mw-/	1	AG	250 ML	None				8270 P	AHs	APP	400
Mw-1	1	HDPE	250 ML	HNO3				6010 1	РВ	APP	400
											7,0
REMARKS:											
TEMAKKO.											
MATERIAL		win state Colonian	T = Teflon;		pecify)	High Density P		LDPE = Low D			= Polypropylene;
	EQUIPMENT	F	APP = After (Thr RFPP = Reverse	Flow Peristal	ic Pump;		BP = Blade Method (Tubing er 62-160, F.A	Gravity Drain);	SP = Electric O = Othe	Submersible Fer (Specify)	Pump;

<sup>2.</sup> STABILIZATION CRITERIA FOR RANGE OF VARIATION OF LAST THREE CONSECUTIVE READINGS (SEE FS 2212, SECTION 3)

NAME: MO	oped Hos	pital				ITE OCATION: 60	01 Truman	Avenue, K	(ey West, I	FL	
WELL NO:	Mw-			SAMPLE	ID: M	w-2			DATE: 3/	20/20	
	7.0					GING DA	TA		- /	1-	
WELL DIAMETER	(inches):	TUBING DIAMET	ER (inches): 0.	25 DEF	LL SCREEN	INTERVAL to leet	STATIC TO WAT	ER (feet): 61	S OR BA	E PUMP TYF	PE
(only fill out i	f applicable)		= (	12	feet -	5.15	feet) X	WELL CAPAC	ITY gallons/foot	= 0.9	4 gallons
(only fill out i	T VOLUME PU f applicable)	JRGE: 1 EQUI	PMENT VOL.				TY X T	UBING LENGTH	) + FLOW CELL	VOLUME	/ gallone
INITIAL PUN	IP OR TUBING	3 1	FINAL PUMF	OR TUBING	allons + (		ons/foot X	PURGING		gallons =	gallons
DEPTH IN V	/ELL (feet):	7.5	DEPTH IN W		7.5	INITIATE	DAT: 4:36	PURGING ENDED AT:	4:46 pm ;	PURGED (ga	
TIME	VOLUME PURGED (gallons)	CUMUL. VOLUME PURGED (gallons)	PURGE RATE (gpm)	DEPTH TO WATER (feet)	pH (standard units)	TEMP. (°C)	COND. (circle units) µmhos/cm or (µS/cm)	DISSOLVED OXYGEN (circle units) mg/L)or % saturation	TURBIDITY (NTUs)	COLOR (describe	ODOR
4:40 pm	1,0	1,0	2	6.40	6.67	28.7	906	2.66	33.4	Clear	- None
4:43 pm	.3	1.3	. 1	6,40'	6,67	28.7	906	1.25	30.0	Clear	None
4:46 pm	, 3	1,6	. 1	6,40	6,68	28.7	904	0.59	28,9	Clear	None
		2									
WELL CAD	CITY (Callan	Des Frank 0	7511 - 0.00	411 0 0 1	1000						
TUBING INS	IDE DIA. CAF	PACITY (Gal./F	t.): 1/8" = 0.0	006; 3/16"	<b>1.25"</b> = 0.0 = 0.0014;	1/4" = 0.002	26; 5/16" = 0	.004; 3/8" = 0	).006; 1/2" =	0.010; 5	2" = 5.88 8" = 0.016
PURGING E	QUIPMENT C	ODES: B	= Bailer; B	P = Bladder F		PLING DA	Submersible Pu	imp; PP = P	eristaltic Pump;	O = Oth	er (Specify)
SAMPLED B	Y (PRINT) /A	en hae-		SAMPLER(S)				SAMPLING INITIATED A	T: 4:50	SAMPLING ENDED AT	
PUMP OR T	UBING	7.5		TUBING (		PE/S	FIELD	)-FILTERED: Y		FILTER SIZ	
	NTAMINATIO	N: PUMF		WATERIALO	TUBING		eplaced)	DUPLICATE:		N	
SAMPI	E CONTAINE	R SPECIFICAT	TION	SAMPLE	PRESERVA	ATION (includ	ing wet ice)	INTEND	ED SAI		SAMPLE PUMP
SAMPLE ID CODE	# CONTAINERS	MATERIAL CODE	VOLUME	PRESERVAT USED	The same of the same of the	TOTAL VOL	mL) FINAL	ANALYSIS A		IPMENT	FLOW RATE (mL per minute)
nw-2	3	CG	40 ML	HCL	ADDI			8260 BTEX	/MTBE	APP	200
nw-2	1	AG	250 ML	None				8270 PA	AHs	APP	400
nw-2	1	HDPE	250 ML	HNO3				6010 F	РВ	APP	400
									-		
REMARKS:								33			
MATERIAL		AG = Amber G S = Silicone;		The same of the sa		High Density I	Polyethylene;	LDPE = Low De	ensity Polyethyle	ne; PP =	Polypropylene;
SAMPLING	EQUIPMENT		PP = After (Thr			B = Bailer	DD - DI- I	der Pump; Es	SP = Electric Su		77

<sup>2.</sup> STABILIZATION CRITERIA FOR RANGE OF VARIATION OF LAST THREE CONSECUTIVE READINGS (SEE FS 2212, SECTION 3)

SITE	oped Hos	nital			1 000	TE DCATION: 60	01 Truma	n Avenue, ł	Key West	, FL	
WELL NO:	Mw.			SAMPLE	ID: M	w-3			DATE:	120/20	
						SING DA	TΛ		)	120/20	
WELL		// TUBING	3	WE	LL SCREEN			DEPTH	PUE	RGE PUMP TY	'PE
DIAMETER		DIAMET	TER (inches): 0	.25 DEF	PTH: 2 feet	to 12 feet	TO WA	TER (feet):	37 OR	BAILER: PP	
(only fill out	UME PURGE: if applicable)	1 WELL VOL	UME = (TOTA	AL WELL DEF	TH - STA	TIC DEPTH	O WATER)	X WELL CAPAC	ITY		
******			= (	12	feet -	37	feet)	x 0.16	gallons/foo	ot = 0.9	70 gallons
(only fill out	IT VOLUME PU if applicable)	JRGE: 1 EQU	IPMENT VOL.		LUME + (TUE	BING CAPACI	TY X	TUBING LENGTH	) + FLOW CE	LL VOLUME	
INITIAL DIL	MP OR TUBINO		FINAL DUM	= g:	allons + (	gallo	ons/foot X	feet	() +	gallons :	
	WELL (feet):	7.5	DEPTH IN V	P OR TUBINO VELL (feet):	7.5	PURGIN INITIATI	ED AT: 5:2	PURGING 5 PMENDED AT	5:40P	TOTAL VOL	allons): 1.5
TIME	VOLUME PURGED (gallons)	CUMUL. VOLUME PURGED (gallons)	PURGE RATE (gpm)	DEPTH TO WATER (feet)	pH (standard units)	TEMP.	COND. (circle units) µmhos/cm or uS/cm	DISSOLVED	TURBIDIT (NTUs)	Y COLOR	R ODOR
Mw-3	5,34PM	. 9	9.	6,44	7.35	27.2	334.3	0.41	19.0	Clean	r None
MW-3	5:37PM	.3	1.2	6,44	7.35	27.2	33),4	0,33	23,3	-(	
mw-3	5:40 PM	. 3	1.5	6.44	7,35	27,2	328,4	1,29	23.7		1
7111				Uit	1, 22		30-6	0,01	0.3.	Clar	
							4				
WELL CAP	ACITY (Gallons	s Per Foot): 0	<b>0.75</b> " = 0.02;	1" = 0.04;	<b>1.25"</b> = 0.0					6" = 1.47;	<b>12"</b> = 5.88
A de allerante de la companya della companya de la companya della	SIDE DIA. CAP EQUIPMENT C			0006; 3/16' BP = Bladder F	' = 0.0014;		26; 5/16" = Submersible F		0.006; 1/2' Peristaltic Pum		5/8" = 0.016
		0020. 0	Daner, L	n – Diaddei i		LING DA		ump, FF-F	enstallic Fulli	ip, <b>0</b> = 01	ther (Specify)
	BY (PRINT) / A		· C	SAMPLER(S)	/ 1 //	E(S): Brem	ies	SAMPLING INITIATED A	T. 5:45	SAMPLIN ENDED A	G 5150 PM
PUMP OR	TUBING	gerio	1	TUBING (	porce			D-FILTERED: Y	_	FILTER SI	
	WELL (feet):	1.5		MATERIAL C		PE/S		ation Equipment T			
FIELD DEC	ONTAMINATIO	N: PUM	PYN	)	TUBING	YNG	eplaced)	DUPLICATE	: Y	N	
	LE CONTAINE	R SPECIFICA	TION	SAMPLE	PRESERVA	ATION (includ	ing wet ice)	INTENE		SAMPLING	SAMPLE PUMP
SAMPLE ID CODE	# CONTAINERS	MATERIAL CODE	VOLUME	PRESERVAT USED	Contract of the contract of th	TOTAL VOL ED IN FIELD (	mL) FINAL	ANALYSIS A METH		QUIPMENT CODE	FLOW RATE (mL per minute)
MW-3	3	CG	40 ML	HCL	ADDE	(		8260 BTEX		APP	200
MW-3	1	AG	250 ML	None				8270 P	AHs	APP	400
Mw-3	1	HDPE	250 ML	HNO3				6010	РВ	APP	400
											100
REMARKS											
, LINAINO											
MATERIAL			Glass; CG = T = Teflon;	Clear Glass; O = Other (S		High Density	Polyethylene;	LDPE = Low D	ensity Polyeth	nylene; PP	= Polypropylene;
SAMPLING	EQUIPMENT	R	APP = After (Th	e Flow Perista	altic Pump;	CALSON CONTRACTOR		ng Gravity Drain);	SP = Electric O = Other	Submersible F r (Specify)	Pump;

<sup>2.</sup> STABILIZATION CRITERIA FOR RANGE OF VARIATION OF LAST THREE CONSECUTIVE READINGS (SEE FS 2212, SECTION 3)

SITE	ped Hos	nital				TE DCATION: 60	)1 Truman	Avenue, k	Key West,	FL	
WELL NO:	Mw-1			SAMPLE	ID: M	W-4			DATE: 3	bala	
		1				SING DA	TΔ			12/2	3
WELL		TUBING	3	WEL	L SCREEN		STATIC	DEPTH	PLIRG	SE PUMP TY	'DE
DIAMETER		DIAMET	TER (inches): 0.	.25 DEP	TH: 2 feet t	o 12 feet	TO WATE	ER (feet): 5	42 OR B	AILER: PP	
(only fill out i	JME PURGE: f applicable)	1 WELL VOL	.UME = (TOTA				O WATER) X	WELL CAPAC	ITY		_
			= (	12	feet - 5	5.42	feet) X		gallons/foot		5 gallons
(only fill out i	f VOLUME PU f applicable)	JRGE: 1 EQU	IPMENT VOL.	= PUMP VOLU	JME + (TUB	ING CAPACI	TY X T	UBING LENGTH	l) + FLOW CELL	VOLUME	
(				= ga	llons + (	gallo	ns/foot X	feet	t) +	gallons	gallons
DEPTH IN V	IP OR TUBINO /ELL (feet):	7.61	FINAL PUMP DEPTH IN W	OR TUBING VELL (feet):	7.0	PURGIN INITIATE	G AT: 6154	PURGING PMENDED AT:	7:11pm	TOTAL VOL PURGED (g	UME allons): [7
TIME	VOLUME PURGED (gallons)	CUMUL. VOLUME PURGED (gallons)	PURGE RATE (gpm)	DEPTH TO WATER (feet)	pH (standard units)	TEMP. (°C)	COND. (circle units) µmhos/cm or µS/cm	DISSOLVED OXYGEN (circle units) mg/L or % saturation	TURBIDITY (NTUs)	COLOR (describ	
7:05PM	1.1	1.1		5.49	6,87	30.3	703	0.36	40.3	Clean	- None
2:08 pm	. 3	1.4	*	5,49	6.89	30.2	702	0.35	43.9	Clca	
7:11 PM	, 3	1.7	9	5,49	6.89	30.2	702	0.30	43.3	Class	Al.
WELL CAPA	ACITY (Gallons	s Per Foot): 0	0.75" = 0.02;	1" = 0.04;	1.25" = 0.00	5; <b>2</b> " = 0.1	6; <b>3</b> " = 0.37;	<b>4"</b> = 0.65;	5" = 1.02: 6	" = 1.47;	12" = 5.88
	IDE DIA. CAP QUIPMENT C		Ft.): 1/8" = 0.0 = Bailer; B	006; 3/16" P = Bladder P	= 0.0014;	1/4" = 0.002	6; <b>5/16"</b> = 0. Submersible Pu	.004; 3/8" = 0		= 0.010;	5/8" = 0.016 her (Specify)
					SAMP	LING DA					, , , , ,
SAMPLED B	Y (PRINT) / A		PEC "	SAMPLER(S)	SIGNATURE	Been	des	SAMPLING INITIATED A	T: 7/15PM	SAMPLIN ENDED A	G 7i20pm
PUMP OR T	UBING	70"		TUBING /		0.000		-FILTERED: Y		FILTER SI	ZE: μm
DEPTH IN V	ONTAMINATION	N: PUM	-	MATERIAL CO		PE/S		on Equipment Ty		0	
		1000		N. A. L. Carrier and Co.	TUBING		eplaced)	DUPLICATE		(N)	
SAMPLE	# CONTAINERS	R SPECIFICA MATERIAL CODE		PRESERVATI USED	VE T	TION (includi TOTAL VOL D IN FIELD (r	FINAL	ANALYSIS A	AND/OR EQ	MPLING UIPMENT CODE	FLOW RATE (mL per minute)
nw-4	3	CG	40 ML	HCL	.,556			8260 BTEX	(/MTBE	APP	260
nw-4	1	AG	250 ML	None				8270 P	AHs	APP	400
mw-4	1	HDPE	250 ML	HNO3				6010 I	РВ	APP	400
77.00											400
REMARKS:											7.00-1111-11-1111
MATERIAL		AG = Amber (		Clear Glass; O = Other (S		High Density F	Polyethylene;	LDPE = Low D	ensity Polyethyl	ene; PP	= Polypropylene;
SAMPLING	EQUIPMENT	CODES: A	APP = After (The	rough) Peristal	tic Pump;	B = Bailer; SM = Straw	BP = Blade Method (Tubing		SP = Electric St O = Other (		oump;

NOTES: 1. The above do not constitute all of the information required by Chapter 62-160, F.A.C.

<sup>2.</sup> STABILIZATION CRITERIA FOR RANGE OF VARIATION OF LAST THREE CONSECUTIVE READINGS (SEE FS 2212, SECTION 3)

SITE					SIT		1 Truman	Avenue, Ke	ey West, F	=L	
NAME: <b>М</b> О	ped Hos	oital				orthort. GG		,		1 1	
WELL NO:	Mw-	A		SAMPLE II	D: //	w-A		0	DATE: 3/	20/20	
					PURG	ING DA	TA				
WELL DIAMETER (	inches): 2	7 TUBING DIAMET	ER (inches): 0.2	25 DEPT	SCREEN I	14 feet		R (feet): 5,9	4 OR BA	E PUMP TYPE AILER: PP	
WELL VOLU (only fill out if		1 WELL VOL	UME = (TOTAL = (	14		COEPTH T	feet) X	WELL CAPACIT	gallons/foot		gallons
EQUIPMENT (only fill out if		IRGE: 1 EQUI	PMENT VOL. =		ME + (TUB ons + (		ry X Tu	JBING LENGTH) feet)		gallons =	gallons
INITIAL PUN DEPTH IN W	IP OR TUBINO VELL (feet):	7.5'	FINAL PUMP DEPTH IN W	OR TUBING ELL (feet):	7.5	BUROIN	0	PURGING PN ENDED AT:	6:25PM	TOTAL VOLUM PURGED (gallo	
TIME	VOLUME PURGED (gallons)	CUMUL. VOLUME PURGED (gallons)	PURGE RATE (gpm)	DEPTH TO WATER (feet)	pH (standard units)	TEMP. (°C)	COND. (circle units) µmhos/cm or µS/cm	OXYGEN (circle units) mg/D or % saturation	TURBIDITY (NTUs)	COLOR (describe)	ODOR (describe)
6:19 PM	1.3	1.3	. 1	5.99	7.20	28.8	469	0.27	3.67	Clear	
6122PM	.3	1.6	0	5.99	7.20	28.8	469	0.27	1,90	Clear	
6:25 PM	.3	1.9	-1	5,99	7,20	28.8	469	0.22	0.89	Clear	None
TUBING INS	ACITY (Gallon SIDE DIA. CAI	Colonia de	t.): <b>1/8"</b> = 0.0			1/4" = 0.002		.004; <b>3/8"</b> = 0	The same of the sa	= 0.010; 5/3	2" = 5.88 8" = 0.016 er (Specify)
PURGING	EQUIPMENT	ODES: B	- Dallel, D	P - Blaudel P		LING D		amp, 11 – 10	Shotaldo I dilip	, Count	, (open,)
SAMPLED E	BY (PRINT) / A	1	PEC	SAMPLER(S)			(	SAMPLING INITIATED A	T: 6:30p	SAMPLING MENDED AT:	6:35PM
PUMP OR T	TUBING	nhger/	-1	TUBING MATERIAL CO	DE: HD	PE/S	FIELD	D-FILTERED: Y	(N)	FILTER SIZ	
	ONTAMINATI	ON: PUM		)	TUBING		replaced)	DUPLICATE:	7.11.	N	
SAMPLE	PLE CONTAINI	ER SPECIFICA		SAMPLE		ATION (includ	ding wet ice)	INTEND ANALYSIS A	ND/OR EC	UIPMENT	SAMPLE PUMP FLOW RATE
ID CODE	CONTAINERS	CODE	VOLUME	USED		ED IN FIELD	(mL) pH	8260 BTEX		APP	(mL per minute)
MW-A	3	CG AG	40 ML 250 ML	HCL None				8270 PA	SAN SERVICE SE	APP	400
MW-A	1	HDPE	250 ML	HNO3				6010 F	W. 224	APP	400
MW-A		HDFE	250 IVIL	11103				00101		7.0.	00)
REMARKS							18				
MATERIAL	CODES:	AG = Amber S = Silicone:	Glass; CG =	Clear Glass; O = Other (S		High Density	Polyethylene;	LDPE = Low De	ensity Polyethy	vlene; PP =	Polypropylene;
SAMPLING	EQUIPMENT	CODES:	APP = After (Th	rough) Perista e Flow Perista	altic Pump; Itic Pump;			g Gravity Drain);	SP = Electric S O = Other	Submersible Pu (Specify)	ımp;

NOTES: 1. The above do not constitute all of the information required by Chapter 62-160, F.A.C.

2. Stabilization Criteria for range of variation of last three consecutive readings (see FS 2212, section 3)

# Turbidity Calibration Log (DEP SOPs FT1000 & FT1600)

		Reg	ional Op	erations Cen	ters				
Meter ID: 39		e of Last Calib	ration:	2/20/20	_ P	roject N	lame: Mope	d Ho	spital
Quarterly Calibra Sampler Name:	John Baen	ninger	Date:	2/20/20					
Standard Valu (Use Primary Formazin Standar		Lot #	Di	splayed Dur	formation ing Calibrate one)	tion?	Value Displaye	P	alibration lass / Fail
20,0 N	TU 7/2020	A 9084		Meter Readin		lue	20,1	10	P/ F
100.0 N	TU 6/2020	A 9080		Meter Readin	g) Next Va	lue	101.0		P / F
800,0 N	TU 7/2020	A 9085	5 (1	leter Readin	g) Next Va	lue	796.0		P)/ F
	TU			Meter Readin		TO THE STATE OF TH			P/F
Initial Calibration	Verification (ICV)	(Only perform I	CV immed	liately after qu	uarterly calib	r. Do no	t use < 0.1 NTU	standa	and for ICI/ I
Sampler Name:	John Baenn	ger	Date:	2/20/20	Time	110	7 PM (ETZ)	CTZ (ci	rcle one)
Standard Value (Use A Primary Formazin Standar	Exp. Date	Lot #		NTU		/ Fail			•
10:0 N	TU 6/2020	A9079		10.5	(P)/	F			
Secondary Gel Sta	ndard Quarterly \						ı after avarterly	calib	and ICM
Sampler Name:	White the same of						ETZ/		
Standard Value Range NTU	Previous Value Assigned NTU	Exp. Date	Lot	# N	leter Readi NTU w value assig	ing	Acceptable (Calculate us assigned & acce	Range ing nev	e, NTU w value
0-10									,
10 – 100									
100 - 1000									
Daily Continuing C	Calibration Verifica	ation (CCV) (re	guired eve	ery day that m	eter is used				
Date Time (24h: CT-E	Sampler Na	me Star	ndard ype le one)	Standard Value NTU	Exp. Date		Rea	eter ding	Pass / Fail
3/20/20 8:10	pm John Baer	hate Forma	zin/Gel	10.0	6/2020	Ago			P/F
			zin / Gel		1	10.10	( )		P/F
		Forma	zin / Gel						P/F
		Forma	zin / Gel						D/E

Comments:

Formazin / Gel

P/F

P/F

P/F

P/F

P/F

P/F

<sup>\*</sup>Acceptance Criteria: 0.1-10 NTU  $\rightarrow$  ± 10 %; 11-40 NTU  $\rightarrow$  ± 8 %; 41-100 NTU  $\rightarrow$  ± 6.5 %; >100 NTU  $\rightarrow$  ± 5 %; Acceptable ranges for common standards: 20 NTU (18.4 - 21.6 NTU); 100 NTU (93.5 - 106.5 NTU); 800 NTU (760 - 840 NTU)

## CALIBRATION AND VERIFICATION LOG (FDEP SOP FT 1000-FT 1500, FD 1000-FD 4000)

Meter ID: 19C103325 RQ-Project: Moped Hospital

Boldly "X" this box if there are qualified data on this page.

Notes: (1) Always wait for meter to stabilize before recording any readings.

- (2) Report all digits displayed. Do not round before reporting measurements. (See special instructions for depth).
- (3) For Calibrations, record calibrated meter reading. Do not record initial meter reading before calibration.

Temperature (Quarterly) FT 1400

Date of Last Temperature Verification

DO DEP SOP FT 1500	Name	Date	Time	Temp °C	Baro- meter mmHg	D.O. Chart mg/L	Meter D.O. mg/L	% DO	Probe Charge	Probe Gain	Pass / Fail	Lab / Field
Calibr.	John Baeringer	-3/20/20	8:30AN	124.7	768.7	9,309	8,41	101.2			P/F	L) F
ICV	John Baeninger	3/20/20	8:32A1	124.7	768.7	8.309	8.37	100,9			P/F	L) F
CCV	In his Baeringer		7155Ph	2 4	786,5	7.997	8,06	100.7			PF	L/F
CCV	7										P/F	L/F

DO Acceptance criteria from Table ± 0.3 mg/L. Rapid-Pulse Sensors: DO Gain Range 0.7 to 1.4; DO Charge Range 25-75.

Optical: DO gain range 0.85 to 1.15 (Pro DSS 0.75 to 1.50); DO charge N/A. Steady-state & Galvanic Sensors: DO Gain & Charge N/A.

Spec. Cond. FT 1200	Name	Date	Time CT-ET	Lot#	Expir. Date	Standard µmhos/cm	Meter Reading µmhos/cm	Pass / Fail	Lab / Field
Calibr.	John Brennger	3/20/20	8:35AV	06A 118	01/21	1,413	1,416	PF	(D) F
ICV		3/20/20	8:37Am	06A118	61/21	1,413	1.417	P/F	(L)/ F
CCV	John Barringer		8163pm		61/21	1.413	1,419	P/F	L/E
CCV	J	1-1-1-			1 701	1	/	P/F	L/F

Conductivity Acceptance criteria ± 5%

pH DEP SOP FT 1100	Name	Date	Time CT-ET	Lot#	Expir. Date	pH Buffer SU	Temp °C	Meter reading SU	mV	Pass / Fail	Lab / Field
Calibr.	John Brennger	3/20/20	8:41 A	196K054	2/21	7. 0	24.4	7,0		P/ F	6/ F
Calibr.	John Baenhger	3/20/20	8:45A1	m96c044	3/21	4. 0	24.4	4.0		D/F	(D) F
Calibr.	John Baenhger	3/20/20	8:50 An	1968956	2/21	10.0	24.5	10.0		P/F	LY F
ICV	John Baenhyer		8:52A	m 96B 956	2/21	10,0	24.6	10,61		₽ F	(L)) F
ccv	John Baeninge	3/20/20	715900	96K054	2/21	7.0	29,3	7,10		PF	L/F
CCV	3									P/F	L/F

pH Acceptance criteria ± 0.2 SU; mV pH 7 Range 0 ± 50; mV pH 4 Range +180 ± 50; mV pH 10 Range -180 ± 50; If mV are recorded: slope from 7 to 10 \_\_\_\_\_, slope from 4 to 7 \_\_\_\_\_ (both must be between 165 and 180 mV)

Does meter have a depth sensor that will be used to measure total depth & sample depth? YES / NO / NA (not surf. water project) If YES, complete daily Calibr. & ICV below and list date of last quarterly depth verification:

If NO, what will be used? (circle one) Secchi Disk Line / Sonar Unique ID: \_\_\_\_\_\_; Date of last verification: \_\_\_\_

Depth Sensor (Daily Calibration & ICV)	Name	Date	Time CT-ET	Value (0.00 or Offset), meters	ICV Value, meters	Pass / Fail	Lab / Field
Pressure mode in air						P/F	L/F

keport two decimal places. Round numbers ≤ 4 down, ≥ 5 up. TeV acceptance criteria ± 5 % or ± 0.05m, whichever is greater.
COMMENTS:
SIMILETS.

# ATTACHMENT B LABORATORY ANALYTICAL RESULTS





March 27, 2020

John Baeringer Premium Environmental Consulting, LLC 1350 NE 23 Place Pompano Beach, FL 33064

RE: Project: Moped Hospital Pace Project No.: 35538982

#### Dear John Baeringer:

Enclosed are the analytical results for sample(s) received by the laboratory on March 21, 2020. The results relate only to the samples included in this report. Results reported herein conform to the most current, applicable TNI/NELAC standards and the laboratory's Quality Assurance Manual, where applicable, unless otherwise noted in the body of the report.

If you have any questions concerning this report, please feel free to contact me.

Sincerely,

Terrence Anderson terrence.anderson@pacelabs.com 954-582-4300 Project Manager

**Enclosures** 

cc: Phil Cook, Premium Environmental Consulting



(954)582-4300



#### **CERTIFICATIONS**

Project: Moped Hospital Pace Project No.: 35538982

#### **Pace Analytical Services Ormond Beach**

8 East Tower Circle, Ormond Beach, FL 32174

Alaska DEC- CS/UST/LUST Alabama Certification #: 41320 Arizona Certification# AZ0819

Colorado Certification: FL NELAC Reciprocity

Connecticut Certification #: PH-0216

Delaware Certification: FL NELAC Reciprocity

Florida Certification #: E83079 Georgia Certification #: 955

Guam Certification: FL NELAC Reciprocity Hawaii Certification: FL NELAC Reciprocity

Illinois Certification #: 200068

Indiana Certification: FL NELAC Reciprocity

Kansas Certification #: E-10383 Kentucky Certification #: 90050

Louisiana Certification #: FL NELAC Reciprocity Louisiana Environmental Certificate #: 05007

Maryland Certification: #346 Michigan Certification #: 9911

Mississippi Certification: FL NELAC Reciprocity

Missouri Certification #: 236

Montana Certification #: Cert 0074 Nebraska Certification: NE-OS-28-14 New Hampshire Certification #: 2958 New Jersey Certification #: FL022 New York Certification #: 11608

North Carolina Environmental Certificate #: 667

North Carolina Certification #: 12710
North Dakota Certification #: R-216
Oklahoma Certification #: D9947
Pennsylvania Certification #: 68-00547
Puerto Rico Certification #: FL01264
South Carolina Certification: #96042001
Tennessee Certification #: TN02974

Texas Certification: FL NELAC Reciprocity

US Virgin Islands Certification: FL NELAC Reciprocity Virginia Environmental Certification #: 460165

West Virginia Certification #: 9962C

Wisconsin Certification #: 9962C
Wisconsin Certification #: 399079670

Wyoming (EPA Region 8): FL NELAC Reciprocity



#### **SAMPLE SUMMARY**

Project: Moped Hospital Pace Project No.: 35538982

Lab ID	Sample ID	Matrix	Date Collected	Date Received
35538982001	MW-1	Water	03/20/20 16:05	03/21/20 15:53
35538982002	MW-2	Water	03/20/20 16:50	03/21/20 15:53
35538982003	MW-3	Water	03/20/20 17:45	03/21/20 15:53
35538982004	MW-4	Water	03/20/20 19:15	03/21/20 15:53
35538982005	MW-A	Water	03/20/20 18:30	03/21/20 15:53



#### **SAMPLE ANALYTE COUNT**

Project: Moped Hospital Pace Project No.: 35538982

Lab ID	Sample ID	Method	Analysts	Analytes Reported	Laboratory
35538982001	MW-1	EPA 6010	CS2	1	PASI-O
		EPA 8270 by SIM	CB1	20	PASI-O
		EPA 8260	CLT	10	PASI-O
35538982002	MW-2	EPA 6010	CS2	1	PASI-O
		EPA 8270 by SIM	CB1	20	PASI-O
		EPA 8260	CLT	10	PASI-O
35538982003	MW-3	EPA 6010	CS2	1	PASI-O
		EPA 8270 by SIM	CB1	20	PASI-O
		EPA 8260	CLT	10	PASI-O
35538982004	MW-4	EPA 6010	CS2	1	PASI-O
		EPA 8270 by SIM	CB1	20	PASI-O
		EPA 8260	CLT	10	PASI-O
35538982005	MW-A	EPA 6010	CS2	1	PASI-O
		EPA 8270 by SIM	CB1	20	PASI-O
		EPA 8260	CLT	10	PASI-O



#### **SUMMARY OF DETECTION**

Project: Moped Hospital Pace Project No.: 35538982

Lab Sample ID	Client Sample ID					
Method	Parameters	Result	Units	Report Limit	Analyzed	Qualifier
5538982001	MW-1					
EPA 6010	Lead	32.3	ug/L	10.0	03/24/20 11:42	
EPA 8270 by SIM	Acenaphthene	4.1	ug/L	0.50	03/26/20 00:31	
EPA 8270 by SIM	Fluoranthene	0.21 l	ug/L	0.50	03/26/20 00:31	
EPA 8270 by SIM	Fluorene	2.8	ug/L	0.50	03/26/20 00:31	
EPA 8270 by SIM	1-Methylnaphthalene	24.6	ug/L	2.0	03/26/20 00:31	
EPA 8270 by SIM	Naphthalene	57.1	ug/L	2.0	03/26/20 00:31	
PA 8270 by SIM	Phenanthrene	1.2	ug/L	0.50	03/26/20 00:31	
PA 8270 by SIM	Pyrene	0.17 I	ug/L	0.50	03/26/20 00:31	
PA 8260	Benzene	2.3	ug/L	1.0	03/26/20 19:28	
PA 8260	Ethylbenzene	7.6	ug/L	1.0	03/26/20 19:28	
PA 8260	Toluene	1.9	ug/L	1.0	03/26/20 19:28	
PA 8260	Xylene (Total)	2.1	ug/L	5.0	03/26/20 19:28	
PA 8260	m&p-Xylene	3.5 I	ug/L	4.0	03/26/20 19:28	
PA 8260	o-Xylene	2.1	ug/L	1.0	03/26/20 19:28	
5538982002	MW-2		ŭ			
EPA 6010	Lead	35.0	ug/L	10.0	03/24/20 11:46	
PA 8270 by SIM	Acenaphthene	18.1	ug/L	0.50	03/26/20 00:53	
PA 8270 by SIM	Acenaphthylene	0.20	ug/L	0.50	03/26/20 00:53	
PA 8270 by SIM	Anthracene	1.2	ug/L	0.50	03/26/20 00:53	
PA 8270 by SIM	Fluoranthene	2.1	ug/L	0.50	03/26/20 00:53	
PA 8270 by SIM	Fluorene	10.9	ug/L	0.50	03/26/20 00:53	
PA 8270 by SIM	1-Methylnaphthalene	72.7	ug/L	2.0	03/26/20 00:53	
PA 8270 by SIM	2-Methylnaphthalene	19.8	ug/L	2.0	03/26/20 00:53	
EPA 8270 by SIM	Naphthalene	117	ug/L	2.0	03/26/20 00:53	
PA 8270 by SIM	Phenanthrene	9.7	ug/L	0.50	03/26/20 00:53	
PA 8270 by SIM	Pyrene	0.89	ug/L	0.50	03/26/20 00:53	
PA 8260	Benzene	10.2	ug/L	1.0	03/26/20 19:53	
PA 8260	Ethylbenzene	9.2	ug/L	1.0	03/26/20 19:53	
PA 8260	Toluene	2.1	ug/L	1.0	03/26/20 19:53	
PA 8260	Xylene (Total)	5.6	ug/L	5.0	03/26/20 19:53	
PA 8260	m&p-Xylene	4.2	ug/L	4.0	03/26/20 19:53	
PA 8260	o-Xylene	1.3	ug/L	1.0	03/26/20 19:53	
5538982003	MW-3		J			
PA 6010	Lead	15.3	ug/L	10.0	03/24/20 11:49	
PA 8270 by SIM	Acenaphthene	26.9	ug/L	0.50	03/26/20 01:16	
PA 8270 by SIM	Acenaphthylene	0.23 I	ug/L	0.50	03/26/20 01:16	
PA 8270 by SIM	Anthracene	0.43 I	ug/L	0.50	03/26/20 01:16	
PA 8270 by SIM	Fluoranthene	0.75	ug/L	0.50	03/26/20 01:16	
PA 8270 by SIM	Fluorene	15.9	ug/L	0.50	03/26/20 01:16	
PA 8270 by SIM	1-Methylnaphthalene	53.5	ug/L	2.0	03/26/20 01:16	
PA 8270 by SIM	2-Methylnaphthalene	13.8	ug/L	2.0	03/26/20 01:16	
PA 8270 by SIM	Naphthalene	609	ug/L	20.0	03/26/20 12:48	
PA 8270 by SIM	Phenanthrene	7.3	ug/L	0.50	03/26/20 01:16	
PA 8270 by SIM	Pyrene	0.56	ug/L	0.50	03/26/20 01:16	
PA 8260	Benzene	1.1	ug/L	1.0	03/26/20 20:18	
PA 8260	Ethylbenzene	37.4	ug/L	1.0	03/26/20 20:18	

#### **REPORT OF LABORATORY ANALYSIS**

This report shall not be reproduced, except in full, without the written consent of Pace Analytical Services, LLC.



#### **SUMMARY OF DETECTION**

Project: Moped Hospital Pace Project No.: 35538982

.ab Sample ID	Client Sample ID					
Method	Parameters	Result	Units	Report Limit	Analyzed	Qualifiers
5538982003	MW-3					
EPA 8260	Toluene	1.1	ug/L	1.0	03/26/20 20:18	
PA 8260	Xylene (Total)	11.0	ug/L	5.0	03/26/20 20:18	
PA 8260	m&p-Xylene	7.0	ug/L	4.0	03/26/20 20:18	
PA 8260	o-Xylene	4.0	ug/L	1.0	03/26/20 20:18	
5538982004	MW-4					
EPA 6010	Lead	7.0 I	ug/L	10.0	03/24/20 11:53	
PA 8270 by SIM	Acenaphthene	0.31 I	ug/L	0.50	03/26/20 01:38	
PA 8270 by SIM	Fluoranthene	0.071 I	ug/L	0.50	03/26/20 01:38	
PA 8270 by SIM	Fluorene	0.28 I	ug/L	0.50	03/26/20 01:38	
PA 8270 by SIM	1-Methylnaphthalene	18.9	ug/L	2.0	03/26/20 01:38	
PA 8270 by SIM	2-Methylnaphthalene	18.0	ug/L	2.0	03/26/20 01:38	
PA 8270 by SIM	Naphthalene	36.8	ug/L	2.0	03/26/20 01:38	
PA 8270 by SIM	Phenanthrene	0.27 I	ug/L	0.50	03/26/20 01:38	
PA 8270 by SIM	Pyrene	0.044 I	ug/L	0.50	03/26/20 01:38	
PA 8260	Benzene	4.7	ug/L	1.0	03/26/20 20:43	
PA 8260	Ethylbenzene	3.6	ug/L	1.0	03/26/20 20:43	
PA 8260	Toluene	0.62 I	ug/L	1.0	03/26/20 20:43	
EPA 8260	o-Xylene	0.53 I	ug/L	1.0	03/26/20 20:43	
5538982005	MW-A					
EPA 8270 by SIM	Acenaphthene	0.089 I	ug/L	0.50	03/26/20 02:01	
PA 8270 by SIM	Fluoranthene	0.053 I	ug/L	0.50	03/26/20 02:01	
PA 8270 by SIM	Fluorene	0.12 l	ug/L	0.50	03/26/20 02:01	
PA 8270 by SIM	1-Methylnaphthalene	4.3	ug/L	2.0	03/26/20 02:01	
PA 8270 by SIM	2-Methylnaphthalene	6.5	ug/L	2.0	03/26/20 02:01	
PA 8270 by SIM	Naphthalene	3.3	ug/L	2.0	03/26/20 02:01	
PA 8270 by SIM	Pyrene	0.052 I	ug/L	0.50	03/26/20 02:01	



Project: Moped Hospital
Pace Project No.: 35538982

Date: 03/27/2020 11:36 AM

Pace Project No.: 35538982									
Sample: MW-1	Lab ID:	35538982001	Collected	d: 03/20/2	0 16:05	Received: 03/	/21/20 15:53 Ma	atrix: Water	
Parameters	Results	Units	PQL	MDL	DF	Prepared	Analyzed	CAS No.	Qual
6010 MET ICP	Analytical	Method: EPA 6	010 Prepar	ation Meth	od: EPA	3010			
Lead	32.3	ug/L	10.0	4.6	1	03/24/20 01:44	03/24/20 11:42	7439-92-1	
8270 MSSV PAHLV by SIM	Analytical	Method: EPA 8	270 by SIM	Preparation	on Meth	od: EPA 3510			
Acenaphthene	4.1	ug/L	0.50	0.040	1	03/25/20 13:15	03/26/20 00:31	83-32-9	
Acenaphthylene	0.030 U	ug/L	0.50	0.030	1	03/25/20 13:15	03/26/20 00:31	208-96-8	
Anthracene	0.043 U	ug/L	0.50	0.043	1	03/25/20 13:15	03/26/20 00:31	120-12-7	
Benzo(a)anthracene	0.055 U	ug/L	0.10	0.055	1	03/25/20 13:15	03/26/20 00:31	56-55-3	
Benzo(a)pyrene	0.12 U	ug/L	0.20	0.12	1	03/25/20 13:15	03/26/20 00:31	50-32-8	
Benzo(b)fluoranthene	0.027 U	ug/L	0.10	0.027	1	03/25/20 13:15	03/26/20 00:31	205-99-2	
Benzo(g,h,i)perylene	0.15 U	ug/L	0.50	0.15	1	03/25/20 13:15	03/26/20 00:31	191-24-2	
Benzo(k)fluoranthene	0.16 U	ug/L	0.50	0.16	1	03/25/20 13:15	03/26/20 00:31	207-08-9	
Chrysene	0.026 U	ug/L	0.50	0.026	1	03/25/20 13:15	03/26/20 00:31	218-01-9	
Dibenz(a,h)anthracene	0.13 U	ug/L	0.15	0.13	1	03/25/20 13:15	03/26/20 00:31	53-70-3	
Fluoranthene	0.21 I	ug/L	0.50	0.018	1	03/25/20 13:15	03/26/20 00:31	206-44-0	
Fluorene	2.8	ug/L	0.50	0.088	1	03/25/20 13:15	03/26/20 00:31	86-73-7	
Indeno(1,2,3-cd)pyrene	0.12 U	ug/L	0.15	0.12	1	03/25/20 13:15	03/26/20 00:31	193-39-5	
1-Methylnaphthalene	24.6	ug/L	2.0	0.19	1	03/25/20 13:15	03/26/20 00:31	90-12-0	
2-Methylnaphthalene	0.68 U	ug/L	2.0	0.68	1	03/25/20 13:15	03/26/20 00:31	91-57-6	
Naphthalene	57.1	ug/L	2.0	0.29	1	03/25/20 13:15	03/26/20 00:31	91-20-3	
Phenanthrene	1.2	ug/L	0.50	0.16	1	03/25/20 13:15	03/26/20 00:31		
Pyrene	0.17 I	ug/L	0.50	0.032	1	03/25/20 13:15	03/26/20 00:31		
Surrogates		-9-			•				
2-Fluorobiphenyl (S)	67	%	38-92		1	03/25/20 13:15	03/26/20 00:31	321-60-8	
p-Terphenyl-d14 (S)	85	%	54-112		1	03/25/20 13:15	03/26/20 00:31	1718-51-0	
8260 MSV, Short List	Analytical	Method: EPA 8	260						
Benzene	2.3	ug/L	1.0	0.30	1		03/26/20 19:28	71-43-2	
Ethylbenzene	7.6	ug/L	1.0	0.30	1		03/26/20 19:28	100-41-4	
Methyl-tert-butyl ether	0.51 U	ug/L	2.0	0.51	1		03/26/20 19:28	1634-04-4	
Toluene	1.9	ug/L	1.0	0.33	1		03/26/20 19:28	108-88-3	
Xylene (Total)	2.1 I	ug/L	5.0	2.1	1		03/26/20 19:28	1330-20-7	
m&p-Xylene	3.5 I	ug/L	4.0	2.1	1		03/26/20 19:28	179601-23-1	
o-Xylene	2.1	ug/L	1.0	0.27	1		03/26/20 19:28	95-47-6	
Surrogates	07	0/	70 120		4		02/26/20 40:20	460 00 4	
4-Bromofluorobenzene (S)	87	%	70-130		1		03/26/20 19:28		
1,2-Dichloroethane-d4 (S)	108	%	70-130		1		03/26/20 19:28		
Toluene-d8 (S)	97	%	70-130		1		03/26/20 19:28	2037-26-5	



Project: Moped Hospital Pace Project No.: 35538982

Date: 03/27/2020 11:36 AM

Sample: MW-2	Lab ID:	35538982002	Collected:	03/20/20	16:50	Received: 03/	21/20 15:53 Ma	atrix: Water	
Parameters	Results	Units	PQL	MDL	DF	Prepared	Analyzed	CAS No.	Qua
6010 MET ICP	Analytical	Method: EPA 6	010 Prepara	ation Metho	od: EPA	3010			
Lead	35.0	ug/L	10.0	4.6	1	03/24/20 01:44	03/24/20 11:46	7439-92-1	
8270 MSSV PAHLV by SIM	Analytical	Method: EPA 8	270 by SIM	Preparatio	n Meth	od: EPA 3510			
Acenaphthene	18.1	ug/L	0.50	0.040	1	03/25/20 13:15	03/26/20 00:53	83-32-9	
Acenaphthylene	0.20 I	ug/L	0.50	0.030	1	03/25/20 13:15	03/26/20 00:53	208-96-8	
Anthracene	1.2	ug/L	0.50	0.043	1	03/25/20 13:15	03/26/20 00:53	120-12-7	
Benzo(a)anthracene	0.055 U	ug/L	0.10	0.055	1	03/25/20 13:15	03/26/20 00:53	56-55-3	
Benzo(a)pyrene	0.12 U	ug/L	0.20	0.12	1	03/25/20 13:15	03/26/20 00:53	50-32-8	
Benzo(b)fluoranthene	0.027 U	ug/L	0.10	0.027	1	03/25/20 13:15	03/26/20 00:53	205-99-2	
Benzo(g,h,i)perylene	0.15 U	ug/L	0.50	0.15	1	03/25/20 13:15	03/26/20 00:53	191-24-2	
Benzo(k)fluoranthene	0.16 U	ug/L	0.50	0.16	1	03/25/20 13:15	03/26/20 00:53	207-08-9	
Chrysene	0.026 U	ug/L	0.50	0.026	1	03/25/20 13:15	03/26/20 00:53	218-01-9	
Dibenz(a,h)anthracene	0.13 U	ug/L	0.15	0.13	1	03/25/20 13:15	03/26/20 00:53	53-70-3	
Fluoranthene	2.1	ug/L	0.50	0.018	1	03/25/20 13:15	03/26/20 00:53	206-44-0	
Fluorene	10.9	ug/L	0.50	0.088	1	03/25/20 13:15	03/26/20 00:53	86-73-7	
ndeno(1,2,3-cd)pyrene	0.12 U	ug/L	0.15	0.12	1	03/25/20 13:15	03/26/20 00:53	193-39-5	
I-Methylnaphthalene	72.7	ug/L	2.0	0.19	1	03/25/20 13:15	03/26/20 00:53	90-12-0	
2-Methylnaphthalene	19.8	ug/L	2.0	0.68	1	03/25/20 13:15	03/26/20 00:53	91-57-6	
Naphthalene	117	ug/L	2.0	0.29	1	03/25/20 13:15	03/26/20 00:53	91-20-3	
Phenanthrene	9.7	ug/L	0.50	0.16	1	03/25/20 13:15	03/26/20 00:53	85-01-8	
Pyrene	0.89	ug/L	0.50	0.032	1	03/25/20 13:15	03/26/20 00:53	129-00-0	
Surrogates		Ū							
2-Fluorobiphenyl (S)	67	%	38-92		1	03/25/20 13:15	03/26/20 00:53	321-60-8	
o-Terphenyl-d14 (S)	81	%	54-112		1	03/25/20 13:15	03/26/20 00:53	1718-51-0	
8260 MSV, Short List	Analytical	Method: EPA 8	260						
Benzene	10.2	ug/L	1.0	0.30	1		03/26/20 19:53	71-43-2	
Ethylbenzene	9.2	ug/L	1.0	0.30	1		03/26/20 19:53	100-41-4	
Methyl-tert-butyl ether	0.51 U	ug/L	2.0	0.51	1		03/26/20 19:53	1634-04-4	
Toluene	2.1	ug/L	1.0	0.33	1		03/26/20 19:53	108-88-3	
(ylene (Total)	5.6	ug/L	5.0	2.1	1		03/26/20 19:53	1330-20-7	
n&p-Xylene	4.2	ug/L	4.0	2.1	1		03/26/20 19:53	179601-23-1	
o-Xylene	1.3	ug/L	1.0	0.27	1		03/26/20 19:53		
Surrogates					_				
1-Bromofluorobenzene (S)	88	%	70-130		1		03/26/20 19:53		
1,2-Dichloroethane-d4 (S)	105	%	70-130		1		03/26/20 19:53		
Toluene-d8 (S)	97	%	70-130		1		03/26/20 19:53	2037-26-5	



Project: Moped Hospital Pace Project No.: 35538982

Date: 03/27/2020 11:36 AM

Pace Project No.: 35538982									
Sample: MW-3	Lab ID:	35538982003	Collected	03/20/20	17:45	Received: 03/	21/20 15:53 Ma	atrix: Water	
Parameters	Results	Units	PQL	MDL	DF	Prepared	Analyzed	CAS No.	Qual
6010 MET ICP	Analytical	Method: EPA 6	010 Prepara	ation Meth	od: EPA	3010			
Lead	15.3	ug/L	10.0	4.6	1	03/24/20 01:44	03/24/20 11:49	7439-92-1	
8270 MSSV PAHLV by SIM	Analytical	Method: EPA 8	270 by SIM	Preparation	n Meth	od: EPA 3510			
Acenaphthene	26.9	ug/L	0.50	0.040	1	03/25/20 13:15	03/26/20 01:16	83-32-9	
Acenaphthylene	0.23 I	ug/L	0.50	0.030	1	03/25/20 13:15	03/26/20 01:16	208-96-8	
Anthracene	0.43 I	ug/L	0.50	0.043	1	03/25/20 13:15	03/26/20 01:16	120-12-7	
Benzo(a)anthracene	0.055 U	ug/L	0.10	0.055	1	03/25/20 13:15	03/26/20 01:16	56-55-3	
Benzo(a)pyrene	0.12 U	ug/L	0.20	0.12	1	03/25/20 13:15	03/26/20 01:16	50-32-8	
Benzo(b)fluoranthene	0.027 U	ug/L	0.10	0.027	1	03/25/20 13:15	03/26/20 01:16	205-99-2	
Benzo(g,h,i)perylene	0.15 U	ug/L	0.50	0.15	1	03/25/20 13:15	03/26/20 01:16	191-24-2	
Benzo(k)fluoranthene	0.16 U	ug/L	0.50	0.16	1	03/25/20 13:15	03/26/20 01:16	207-08-9	
Chrysene	0.026 U	ug/L	0.50	0.026	1	03/25/20 13:15	03/26/20 01:16	218-01-9	
Dibenz(a,h)anthracene	0.13 U	ug/L	0.15	0.13	1	03/25/20 13:15	03/26/20 01:16	53-70-3	
Fluoranthene	0.75	ug/L	0.50	0.018	1	03/25/20 13:15	03/26/20 01:16	206-44-0	
Fluorene	15.9	ug/L	0.50	0.088	1	03/25/20 13:15	03/26/20 01:16	86-73-7	
Indeno(1,2,3-cd)pyrene	0.12 U	ug/L	0.15	0.12	1		03/26/20 01:16		
1-Methylnaphthalene	53.5	ug/L	2.0	0.19	1		03/26/20 01:16		
2-Methylnaphthalene	13.8	ug/L	2.0	0.68	1	03/25/20 13:15	03/26/20 01:16		
Naphthalene	609	ug/L	20.0	2.9	10	03/25/20 13:15	03/26/20 12:48		
Phenanthrene	7.3	ug/L	0.50	0.16	1	03/25/20 13:15	03/26/20 01:16		
Pyrene	0.56	ug/L	0.50	0.032	1	03/25/20 13:15	03/26/20 01:16		
Surrogates	0.00	ug, L	0.00	0.002	•	00/20/20 10:10	00/20/20 01:10	120 00 0	
2-Fluorobiphenyl (S)	66	%	38-92		1	03/25/20 13:15	03/26/20 01:16	321-60-8	
p-Terphenyl-d14 (S)	82	%	54-112		1	03/25/20 13:15	03/26/20 01:16	1718-51-0	
8260 MSV, Short List	Analytical	Method: EPA 8	260						
Benzene	1.1	ug/L	1.0	0.30	1		03/26/20 20:18	71-43-2	
Ethylbenzene	37.4	ug/L	1.0	0.30	1		03/26/20 20:18	100-41-4	
Methyl-tert-butyl ether	0.51 U	ug/L	2.0	0.51	1		03/26/20 20:18	1634-04-4	
Toluene	1.1	ug/L	1.0	0.33	1		03/26/20 20:18	108-88-3	
Xylene (Total)	11.0	ug/L	5.0	2.1	1		03/26/20 20:18	1330-20-7	
m&p-Xylene	7.0	ug/L	4.0	2.1	1		03/26/20 20:18	179601-23-1	
o-Xylene Surrogates	4.0	ug/L	1.0	0.27	1		03/26/20 20:18	95-47-6	
4-Bromofluorobenzene (S)	90	%	70-130		1		03/26/20 20:18	460-00-4	
1,2-Dichloroethane-d4 (S)	102	%	70-130		1		03/26/20 20:18		
Toluene-d8 (S)	100	%	70-130		1		03/26/20 20:18		



Project: Moped Hospital
Pace Project No.: 35538982

Date: 03/27/2020 11:36 AM

Sample: MW-4	Lab ID:	35538982004	Collected:	03/20/20	19:15	Received: 03/	21/20 15:53 Ma	atrix: Water	
Parameters	Results	Units	PQL	MDL	DF	Prepared	Analyzed	CAS No.	Qua
6010 MET ICP	Analytical	Method: EPA 6	010 Prepara	ition Metho	od: EPA	3010			
_ead	7.0 I	ug/L	10.0	4.6	1	03/24/20 01:44	03/24/20 11:53	7439-92-1	
3270 MSSV PAHLV by SIM	Analytical	Method: EPA 8	270 by SIM	Preparation	n Meth	od: EPA 3510			
Acenaphthene	0.31 I	ug/L	0.50	0.040	1	03/25/20 13:15	03/26/20 01:38	83-32-9	
Acenaphthylene	0.030 U	ug/L	0.50	0.030	1	03/25/20 13:15	03/26/20 01:38	208-96-8	
Anthracene	0.043 U	ug/L	0.50	0.043	1	03/25/20 13:15	03/26/20 01:38	120-12-7	
Benzo(a)anthracene	0.055 U	ug/L	0.10	0.055	1	03/25/20 13:15	03/26/20 01:38	56-55-3	
Benzo(a)pyrene	0.12 U	ug/L	0.20	0.12	1	03/25/20 13:15	03/26/20 01:38	50-32-8	
Benzo(b)fluoranthene	0.027 U	ug/L	0.10	0.027	1	03/25/20 13:15	03/26/20 01:38	205-99-2	
Benzo(g,h,i)perylene	0.15 U	ug/L	0.50	0.15	1	03/25/20 13:15	03/26/20 01:38	191-24-2	
Benzo(k)fluoranthene	0.16 U	ug/L	0.50	0.16	1	03/25/20 13:15	03/26/20 01:38	207-08-9	
Chrysene	0.026 U	ug/L	0.50	0.026	1	03/25/20 13:15	03/26/20 01:38	218-01-9	
Dibenz(a,h)anthracene	0.13 U	ug/L	0.15	0.13	1	03/25/20 13:15	03/26/20 01:38	53-70-3	
luoranthene	0.071 I	ug/L	0.50	0.018	1	03/25/20 13:15	03/26/20 01:38	206-44-0	
luorene	0.28 I	ug/L	0.50	0.088	1	03/25/20 13:15	03/26/20 01:38	86-73-7	
ndeno(1,2,3-cd)pyrene	0.12 U	ug/L	0.15	0.12	1	03/25/20 13:15	03/26/20 01:38	193-39-5	
-Methylnaphthalene	18.9	ug/L	2.0	0.19	1	03/25/20 13:15	03/26/20 01:38	90-12-0	
2-Methylnaphthalene	18.0	ug/L	2.0	0.68	1	03/25/20 13:15	03/26/20 01:38	91-57-6	
laphthalene	36.8	ug/L	2.0	0.29	1	03/25/20 13:15	03/26/20 01:38	91-20-3	
Phenanthrene	0.27 I	ug/L	0.50	0.16	1	03/25/20 13:15	03/26/20 01:38	85-01-8	
Pyrene	0.044 I	ug/L	0.50	0.032	1	03/25/20 13:15	03/26/20 01:38	129-00-0	
Surrogates		· ·							
2-Fluorobiphenyl (S)	68	%	38-92		1	03/25/20 13:15	03/26/20 01:38	321-60-8	
o-Terphenyl-d14 (S)	81	%	54-112		1	03/25/20 13:15	03/26/20 01:38	1718-51-0	
3260 MSV, Short List	Analytical	Method: EPA 8	260						
Benzene	4.7	ug/L	1.0	0.30	1		03/26/20 20:43	71-43-2	
Ethylbenzene	3.6	ug/L	1.0	0.30	1		03/26/20 20:43	100-41-4	
Methyl-tert-butyl ether	0.51 U	ug/L	2.0	0.51	1		03/26/20 20:43	1634-04-4	
oluene	0.62 l	ug/L	1.0	0.33	1		03/26/20 20:43	108-88-3	
(ylene (Total)	2.1 U	ug/L	5.0	2.1	1		03/26/20 20:43	1330-20-7	
n&p-Xylene	2.1 U	ug/L	4.0	2.1	1		03/26/20 20:43	179601-23-1	
o-Xylene	0.53 I	ug/L	1.0	0.27	1		03/26/20 20:43		
Surrogates									
-Bromofluorobenzene (S)	90	%	70-130		1		03/26/20 20:43	460-00-4	
,2-Dichloroethane-d4 (S)	99	%	70-130		1		03/26/20 20:43	17060-07-0	
Toluene-d8 (S)	97	%	70-130		1		03/26/20 20:43	2037-26-5	



Project: Moped Hospital
Pace Project No.: 35538982

Date: 03/27/2020 11:36 AM

Sample: MW-A	Lab ID:	35538982005	Collected	: 03/20/20	18:30	Received: 03/	21/20 15:53 Ma	atrix: Water	
Parameters	Results	Units	PQL	MDL	DF	Prepared	Analyzed	CAS No.	Qua
6010 MET ICP	Analytical	Method: EPA 6	010 Prepara	ation Meth	od: EPA	3010			
Lead	4.6 U	ug/L	10.0	4.6	1	03/24/20 01:44	03/24/20 11:56	7439-92-1	
8270 MSSV PAHLV by SIM	Analytical	Method: EPA 8	270 by SIM	Preparation	on Meth	od: EPA 3510			
Acenaphthene	0.089 I	ug/L	0.50	0.040	1	03/25/20 13:15	03/26/20 02:01	83-32-9	
Acenaphthylene	0.030 U	ug/L	0.50	0.030	1	03/25/20 13:15	03/26/20 02:01	208-96-8	
Anthracene	0.043 U	ug/L	0.50	0.043	1	03/25/20 13:15	03/26/20 02:01	120-12-7	
Benzo(a)anthracene	0.055 U	ug/L	0.10	0.055	1	03/25/20 13:15	03/26/20 02:01	56-55-3	
Benzo(a)pyrene	0.12 U	ug/L	0.20	0.12	1	03/25/20 13:15	03/26/20 02:01	50-32-8	
Benzo(b)fluoranthene	0.027 U	ug/L	0.10	0.027	1	03/25/20 13:15	03/26/20 02:01	205-99-2	
Benzo(g,h,i)perylene	0.15 U	ug/L	0.50	0.15	1	03/25/20 13:15	03/26/20 02:01	191-24-2	
Benzo(k)fluoranthene	0.16 U	ug/L	0.50	0.16	1	03/25/20 13:15	03/26/20 02:01	207-08-9	
Chrysene	0.026 U	ug/L	0.50	0.026	1	03/25/20 13:15	03/26/20 02:01	218-01-9	
Dibenz(a,h)anthracene	0.13 U	ug/L	0.15	0.13	1	03/25/20 13:15	03/26/20 02:01	53-70-3	
Fluoranthene	0.053 I	ug/L	0.50	0.018	1	03/25/20 13:15	03/26/20 02:01	206-44-0	
Fluorene	0.12 I	ug/L	0.50	0.088	1	03/25/20 13:15	03/26/20 02:01	86-73-7	
ndeno(1,2,3-cd)pyrene	0.12 U	ug/L	0.15	0.12	1	03/25/20 13:15	03/26/20 02:01	193-39-5	
1-Methylnaphthalene	4.3	ug/L	2.0	0.19	1	03/25/20 13:15	03/26/20 02:01	90-12-0	
2-Methylnaphthalene	6.5	ug/L	2.0	0.68	1	03/25/20 13:15	03/26/20 02:01	91-57-6	
Naphthalene	3.3	ug/L	2.0	0.29	1	03/25/20 13:15	03/26/20 02:01	91-20-3	
Phenanthrene	0.16 U	ug/L	0.50	0.16	1	03/25/20 13:15	03/26/20 02:01	85-01-8	
Pyrene	0.052 I	ug/L	0.50	0.032	1	03/25/20 13:15	03/26/20 02:01	129-00-0	
Surrogates		Ū							
2-Fluorobiphenyl (S)	72	%	38-92		1	03/25/20 13:15	03/26/20 02:01	321-60-8	
o-Terphenyl-d14 (S)	90	%	54-112		1	03/25/20 13:15	03/26/20 02:01	1718-51-0	
8260 MSV, Short List	Analytical	Method: EPA 8	260						
Benzene	0.30 U	ug/L	1.0	0.30	1		03/26/20 21:08	71-43-2	
Ethylbenzene	0.30 U	ug/L	1.0	0.30	1		03/26/20 21:08	100-41-4	
Methyl-tert-butyl ether	0.51 U	ug/L	2.0	0.51	1		03/26/20 21:08	1634-04-4	
Toluene	0.33 U	ug/L	1.0	0.33	1		03/26/20 21:08	108-88-3	
(ylene (Total)	2.1 U	ug/L	5.0	2.1	1		03/26/20 21:08	1330-20-7	
n&p-Xylene	2.1 U	ug/L	4.0	2.1	1		03/26/20 21:08	179601-23-1	
o-Xylene Surregatos	0.27 U	ug/L	1.0	0.27	1		03/26/20 21:08	95-47-6	
Surrogates 4-Bromofluorobenzene (S)	93	%	70-130		1		03/26/20 21:08	460-00-4	
` '	93 97	%	70-130 70-130		1		03/26/20 21:08		
1,2-Dichloroethane-d4 (S)	-				1				
Toluene-d8 (S)	104	%	70-130		1		03/26/20 21:08	2037-26-5	



#### **QUALITY CONTROL DATA**

Project: Moped Hospital
Pace Project No.: 35538982

 QC Batch:
 620148
 Analysis Method:
 EPA 6010

 QC Batch Method:
 EPA 3010
 Analysis Description:
 6010 MET

 Associated Lab Samples:
 35538982001, 35538982002, 35538982003, 35538982004, 35538982005

METHOD BLANK: 3371128 Matrix: Water

Associated Lab Samples: 35538982001, 35538982002, 35538982003, 35538982004, 35538982005

Blank Reporting

 Parameter
 Units
 Result
 Limit
 MDL
 Analyzed
 Qualifiers

 Lead
 ug/L
 4.6 U
 10.0
 4.6 03/24/20 10:56
 03/24/20 10:56

LABORATORY CONTROL SAMPLE: 3371129

Date: 03/27/2020 11:36 AM

Spike LCS LCS % Rec Parameter Units Conc. Result % Rec Limits Qualifiers Lead ug/L 250 254 102 80-120

MATRIX SPIKE & MATRIX SPIKE DUPLICATE: 3371130 3371131 MS MSD 35538915011 Spike Spike MS MSD MS MSD % Rec Max Parameter Units Result Conc. Conc. Result Result % Rec % Rec Limits **RPD** RPD Qual Lead 75-125 20 ug/L 4.6 U 250 250 240 242 96 97

Results presented on this page are in the units indicated by the "Units" column except where an alternate unit is presented to the right of the result.



#### **QUALITY CONTROL DATA**

Project: Moped Hospital Pace Project No.: 35538982

 QC Batch:
 621012
 Analysis Method:
 EPA 8260

 QC Batch Method:
 EPA 8260
 Analysis Description:
 8260 MSV

 Associated Lab Samples:
 35538982001, 35538982002, 35538982003, 35538982004, 35538982005

METHOD BLANK: 3374729 Matrix: Water

Associated Lab Samples: 35538982001, 35538982002, 35538982003, 35538982004, 35538982005

		Blank	Reporting			
Parameter	Units	Result	Limit	MDL	Analyzed	Qualifiers
Benzene	ug/L	0.30 U	1.0	0.30	03/26/20 11:40	
Ethylbenzene	ug/L	0.30 U	1.0	0.30	03/26/20 11:40	
m&p-Xylene	ug/L	2.1 U	4.0	2.1	03/26/20 11:40	
Methyl-tert-butyl ether	ug/L	0.51 U	2.0	0.51	03/26/20 11:40	
o-Xylene	ug/L	0.27 U	1.0	0.27	03/26/20 11:40	
Toluene	ug/L	0.33 U	1.0	0.33	03/26/20 11:40	
Xylene (Total)	ug/L	2.1 U	5.0	2.1	03/26/20 11:40	
1,2-Dichloroethane-d4 (S)	%	114	70-130		03/26/20 11:40	
4-Bromofluorobenzene (S)	%	92	70-130		03/26/20 11:40	
Toluene-d8 (S)	%	110	70-130		03/26/20 11:40	

LABORATORY CONTROL SAMPLE: 3374730

Date: 03/27/2020 11:36 AM

		Spike	LCS	LCS	% Rec	
Parameter	Units	Conc.	Result	% Rec	Limits	Qualifiers
Benzene	ug/L		20.0	100	70-130	
Ethylbenzene	ug/L	20	18.9	94	70-130	
m&p-Xylene	ug/L	40	38.5	96	70-130	
Methyl-tert-butyl ether	ug/L	20	16.7	83	64-124	
o-Xylene	ug/L	20	18.6	93	70-130	
Toluene	ug/L	20	18.6	93	70-130	
Xylene (Total)	ug/L	60	57.0	95	70-130	
1,2-Dichloroethane-d4 (S)	%			110	70-130	
4-Bromofluorobenzene (S)	%			96	70-130	
Toluene-d8 (S)	%			99	70-130	

MATRIX SPIKE SAMPLE:	3375017						
		35538968038	Spike	MS	MS	% Rec	
Parameter	Units	Result	Conc.	Result	% Rec	Limits	Qualifiers
Benzene	ug/L	0.30 U	20	20.3	102	70-130	
Ethylbenzene	ug/L	0.30 U	20	19.6	98	70-130	
m&p-Xylene	ug/L	2.1 U	40	40.2	100	70-130	
Methyl-tert-butyl ether	ug/L	0.51 U	20	15.8	79	64-124	
o-Xylene	ug/L	0.27 U	20	19.2	96	70-130	
Toluene	ug/L	0.33 U	20	19.9	99	70-130	
Xylene (Total)	ug/L	2.1 U	60	59.3	99	70-130	
1,2-Dichloroethane-d4 (S)	%				103	70-130	
4-Bromofluorobenzene (S)	%				93	70-130	
Toluene-d8 (S)	%				99	70-130	

Results presented on this page are in the units indicated by the "Units" column except where an alternate unit is presented to the right of the result.



Date: 03/27/2020 11:36 AM

#### **QUALITY CONTROL DATA**

Project: Moped Hospital Pace Project No.: 35538982

SAMPLE DUPLICATE: 3375016 35538968037 Dup Max RPD Parameter Units Result Result RPD Qualifiers 0.30 U 0.30 U Benzene ug/L 40 0.30 U 0.30 U Ethylbenzene ug/L 40 2.1 U m&p-Xylene ug/L 2.1 U 40 Methyl-tert-butyl ether 0.51 U 0.51 U 40 ug/L o-Xylene 0.27 U 0.27 U 40 ug/L Toluene ug/L 0.33 U 0.33 U 40 2.1 U 2.1 U 40 Xylene (Total) ug/L 1,2-Dichloroethane-d4 (S) % 111 108 40 4-Bromofluorobenzene (S) % 93 92 40 111 Toluene-d8 (S) % 105 40

Results presented on this page are in the units indicated by the "Units" column except where an alternate unit is presented to the right of the result.



Date: 03/27/2020 11:36 AM

#### **QUALITY CONTROL DATA**

Project: Moped Hospital Pace Project No.: 35538982

QC Batch: 620449 Analysis Method: EPA 8270 by SIM

QC Batch Method: EPA 3510 Analysis Description: 8270 Water PAHLV by SIM MSSV

Associated Lab Samples: 35538982001, 35538982002, 35538982003, 35538982004, 35538982005

METHOD BLANK: 3372489 Matrix: Water

Associated Lab Samples: 35538982001, 35538982002, 35538982003, 35538982004, 35538982005

		Blank	Reporting			
Parameter	Units	Result	Limit	MDL	Analyzed	Qualifiers
1-Methylnaphthalene	ug/L	0.19 U	2.0	0.19	03/25/20 18:26	
2-Methylnaphthalene	ug/L	0.68 U	2.0	0.68	03/25/20 18:26	
Acenaphthene	ug/L	0.040 U	0.50	0.040	03/25/20 18:26	
Acenaphthylene	ug/L	0.030 U	0.50	0.030	03/25/20 18:26	
Anthracene	ug/L	0.043 U	0.50	0.043	03/25/20 18:26	
Benzo(a)anthracene	ug/L	0.055 U	0.10	0.055	03/25/20 18:26	
Benzo(a)pyrene	ug/L	0.12 U	0.20	0.12	03/25/20 18:26	
Benzo(b)fluoranthene	ug/L	0.027 U	0.10	0.027	03/25/20 18:26	
Benzo(g,h,i)perylene	ug/L	0.15 U	0.50	0.15	03/25/20 18:26	
Benzo(k)fluoranthene	ug/L	0.16 U	0.50	0.16	03/25/20 18:26	
Chrysene	ug/L	0.026 U	0.50	0.026	03/25/20 18:26	
Dibenz(a,h)anthracene	ug/L	0.13 U	0.15	0.13	03/25/20 18:26	
Fluoranthene	ug/L	0.018 U	0.50	0.018	03/25/20 18:26	
Fluorene	ug/L	0.088 U	0.50	0.088	03/25/20 18:26	
Indeno(1,2,3-cd)pyrene	ug/L	0.12 U	0.15	0.12	03/25/20 18:26	
Naphthalene	ug/L	0.29 U	2.0	0.29	03/25/20 18:26	
Phenanthrene	ug/L	0.16 U	0.50	0.16	03/25/20 18:26	
Pyrene	ug/L	0.032 U	0.50	0.032	03/25/20 18:26	
2-Fluorobiphenyl (S)	%	71	38-92		03/25/20 18:26	
p-Terphenyl-d14 (S)	%	85	54-112		03/25/20 18:26	

LABORATORY CONTROL SAMPLE:	3372490					
		Spike	LCS	LCS	% Rec	
Parameter	Units	Conc.	Result	% Rec	Limits	Qualifiers
1-Methylnaphthalene	ug/L	5	3.5	70	40-96	
2-Methylnaphthalene	ug/L	5	3.5	70	40-94	
Acenaphthene	ug/L	5	3.6	73	42-96	
Acenaphthylene	ug/L	5	3.7	74	39-90	
Anthracene	ug/L	5	3.9	78	46-109	
Benzo(a)anthracene	ug/L	5	4.3	87	50-116	
Benzo(a)pyrene	ug/L	5	4.5	89	48-117	
Benzo(b)fluoranthene	ug/L	5	4.5	89	51-124	
Benzo(g,h,i)perylene	ug/L	5	4.0	80	47-121	
Benzo(k)fluoranthene	ug/L	5	4.7	95	50-125	
Chrysene	ug/L	5	4.5	90	53-122	
Dibenz(a,h)anthracene	ug/L	5	4.0	79	45-123	
Fluoranthene	ug/L	5	4.4	89	52-119	
Fluorene	ug/L	5	3.8	75	44-100	
Indeno(1,2,3-cd)pyrene	ug/L	5	4.0	80	46-121	
Naphthalene	ug/L	5	3.5	71	40-91	

Results presented on this page are in the units indicated by the "Units" column except where an alternate unit is presented to the right of the result.



p-Terphenyl-d14 (S)

Date: 03/27/2020 11:36 AM

#### **QUALITY CONTROL DATA**

88

54-112

Project: Moped Hospital Pace Project No.: 35538982

LABORATORY CONTROL SAMPLE: 3372490 Spike LCS LCS % Rec Parameter Units Conc. Result % Rec Limits Qualifiers ug/L 47-111 Phenanthrene 5 4.1 81 89 51-120 Pyrene ug/L 5 4.4 2-Fluorobiphenyl (S) % 73 38-92

%

MATRIX SPIKE & MATRIX S	PIKE DUPLI	CATE: 3372	818		3372819							
			MS	MSD								
	;	35539157001	Spike	Spike	MS	MSD	MS	MSD	% Rec		Max	
Parameter	Units	Result	Conc.	Conc.	Result	Result	% Rec	% Rec	Limits	RPD	RPD	Qual
1-Methylnaphthalene	ug/L	1.2 I	5	5	5.1	4.9	78	75	40-96	3	40	
2-Methylnaphthalene	ug/L	0.88 I	5	5	4.7	4.6	76	74	40-94	3	40	
Acenaphthene	ug/L	0.040 U	5	5	3.8	3.7	75	74	42-96	2	40	
Acenaphthylene	ug/L	0.030 U	5	5	3.8	3.7	76	74	39-90	3	40	
Anthracene	ug/L	0.043 U	5	5	3.9	3.9	79	78	46-109	0	40	
Benzo(a)anthracene	ug/L	0.055 U	5	5	4.3	4.3	86	85	50-116	0	40	
Benzo(a)pyrene	ug/L	0.12 U	5	5	4.4	4.4	89	88	48-117	0	40	
Benzo(b)fluoranthene	ug/L	0.027 U	5	5	4.4	4.3	88	87	51-124	1	40	
Benzo(g,h,i)perylene	ug/L	0.15 U	5	5	3.9	3.8	77	76	47-121	2	40	
Benzo(k)fluoranthene	ug/L	0.16 U	5	5	4.6	4.6	93	93	50-125	0	40	
Chrysene	ug/L	0.026 U	5	5	4.4	4.4	89	88	53-122	1	40	
Dibenz(a,h)anthracene	ug/L	0.13 U	5	5	3.9	3.8	78	77	45-123	1	40	
Fluoranthene	ug/L	0.018 U	5	5	4.4	4.4	89	88	52-119	1	40	
Fluorene	ug/L	0.088 U	5	5	4.0	3.9	79	77	44-100	2	40	
Indeno(1,2,3-cd)pyrene	ug/L	0.12 U	5	5	3.9	3.9	78	77	46-121	1	40	
Naphthalene	ug/L	5.1	5	5	10.9	10.7	116	112	40-91	2	40	J(M1)
Phenanthrene	ug/L	0.16 U	5	5	4.1	4.1	82	81	47-111	1	40	
Pyrene	ug/L	0.032 U	5	5	4.4	4.4	88	88	51-120	0	40	
2-Fluorobiphenyl (S)	%						74	72	38-92			
p-Terphenyl-d14 (S)	%						84	84	54-112			

Results presented on this page are in the units indicated by the "Units" column except where an alternate unit is presented to the right of the result.



#### **QUALIFIERS**

Project: Moped Hospital Pace Project No.: 35538982

#### **DEFINITIONS**

DF - Dilution Factor, if reported, represents the factor applied to the reported data due to dilution of the sample aliquot.

ND - Not Detected at or above adjusted reporting limit.

TNTC - Too Numerous To Count

MDL - Adjusted Method Detection Limit.

PQL - Practical Quantitation Limit.

RL - Reporting Limit - The lowest concentration value that meets project requirements for quantitative data with known precision and bias for a specific analyte in a specific matrix.

S - Surrogate

1,2-Diphenylhydrazine decomposes to and cannot be separated from Azobenzene using Method 8270. The result for each analyte is a combined concentration.

Consistent with EPA guidelines, unrounded data are displayed and have been used to calculate % recovery and RPD values.

LCS(D) - Laboratory Control Sample (Duplicate)

MS(D) - Matrix Spike (Duplicate)

**DUP - Sample Duplicate** 

RPD - Relative Percent Difference

NC - Not Calculable.

SG - Silica Gel - Clean-Up

U - Indicates the compound was analyzed for, but not detected.

N-Nitrosodiphenylamine decomposes and cannot be separated from Diphenylamine using Method 8270. The result reported for each analyte is a combined concentration.

Pace Analytical is TNI accredited. Contact your Pace PM for the current list of accredited analytes.

TNI - The NELAC Institute.

#### **LABORATORIES**

PASI-O Pace Analytical Services - Ormond Beach

#### **ANALYTE QUALIFIERS**

Date: 03/27/2020 11:36 AM

- I The reported value is between the laboratory method detection limit and the laboratory practical quantitation limit.
- U Compound was analyzed for but not detected.
- J(M1) Estimated Value. Matrix spike recovery exceeded QC limits. Batch accepted based on laboratory control sample (LCS) recovery.



#### **QUALITY CONTROL DATA CROSS REFERENCE TABLE**

Project: Moped Hospital Pace Project No.: 35538982

Date: 03/27/2020 11:36 AM

Lab ID	Sample ID	QC Batch Method	QC Batch	Analytical Method	Analytical Batch
35538982001	MW-1	EPA 3010	620148	EPA 6010	620154
35538982002	MW-2	EPA 3010	620148	EPA 6010	620154
35538982003	MW-3	EPA 3010	620148	EPA 6010	620154
35538982004	MW-4	EPA 3010	620148	EPA 6010	620154
35538982005	MW-A	EPA 3010	620148	EPA 6010	620154
35538982001	MW-1	EPA 3510	620449	EPA 8270 by SIM	620764
35538982002	MW-2	EPA 3510	620449	EPA 8270 by SIM	620764
35538982003	MW-3	EPA 3510	620449	EPA 8270 by SIM	620764
35538982004	MW-4	EPA 3510	620449	EPA 8270 by SIM	620764
35538982005	MW-A	EPA 3510	620449	EPA 8270 by SIM	620764
35538982001	MW-1	EPA 8260	621012		
35538982002	MW-2	EPA 8260	621012		
35538982003	MW-3	EPA 8260	621012		
35538982004	MW-4	EPA 8260	621012		
35538982005	MW-A	EPA 8260	621012		



# WO#:35538982



al Request Document
Il relevant fields must be completed accurately

Section A	Section B	35538982			Г	
Required Client Information:	Required Project Information	1	Invoice Information:			Page: 1 Of 1
ompany: Premium Environmental Consulting, LLC	Report To John Baeringer		Attention		,	
ddress 1350 NE 23 Place	Сору То		Company Name	Same as sect. F	1	
Pompano Beach, FL 33064			Address:		NE SE	Regulatory Agency
mail jbaeringer@pecfla.com	Purchase Order #:		Pace Quote:			
hone: (561)613-9985 Fax	Project Name Moped Ho	spital	Pace Project Manager			State / Location
equested Due Date: 5 day TAT	Project #:		Pace Profile # 104	56-4	1 1 1 1 1 1 1 1 1 1 1 1 1 1 1 1 1 1 1 1	FL
MATT Drink Wate	water www stands of the stands	START END	Present Sawpite Femp at Collection   Present Sawpite Femp at Collection   Presented   Pres	NaOH	d Analysis Filtered (Y/N)	Reserval Critorine (V/N)  Reserval Critorine (V/N)
12 ADDITIONAL COMMENTS	DEL MOUSEUED EN	//AFFILIATION DATE	TIME	ACCEPTED BY / AFFILIATION	DATE TIME	SAMPLE CONDITIONS
ADDITIONAL COMMENTS	RELINQUISHED BY			ACCEPTED BY AFFICIATION		
	JohnBas	eniger 3/21/8	3153AM	yes puice	3/2/PW 1553	-0.3
<del>ப</del>		SAMPLER NAME AND SIGN	ATIRE			
Page 19		PRINT Name of SAMPL		Baenhas C		ved on ved on ref
of 2		SIGNATURE of SAMPL	ER: John B	DATE Signed	3/21/26	TEMP in C Received : ce (Y/N) Custacy Sealed Cooler (Y/N)



Project Manager Review:

Sample Condition Upon Receipt Form
Document No.:
F-FL-C-007 rev. 13

May 30, 2018
Issuing Authority:
Pace Florida Quality Office

### Sample Condition Upon Receipt Form (SCUR)

Project WO#: 35538982 Date and Initials of person: Due Date: 03/30/20 Examining contents:\_ (4) Project Manager PM: TGA Label: Client: CLIENT: 36-PREENV Deliver: pH: Time: 1553 Thermometer Used: Initials: State of Origin: For WV projects, all containers verified to ≤6 °C Cooler #1 Temp. C -0.5 (Visual) 12-0 (Correction Factor) -0-3 (Actual) Samples on ice, cooling process has begun (Visual) (Correction Factor) Cooler #2 Temp.°C (Actual) ☐ Samples on ice, cooling process has begun Cooler #3 Temp.°C (Visual) (Correction Factor) (Actual) Samples on ice, cooling process has begun (Visual) (Correction Factor) Cooler #4 Temp.°C (Actual) Samples on ice, cooling process has begun Cooler #5 Temp.°C (Visual) (Correction Factor) (Actual) Samples on ice, cooling process has begun Cooler #6 Temp.°C (Visual) (Correction Factor) (Actual) Samples on ice, cooling process has begun ☐ Fed Ex ☐ UPS ☐ USPS ☐ Client ☐ Commercial ☐ Pace Other\_ Courier: ☐ First Overnight ☐ Priority Overnight ☐ Standard Overnight ☐ Ground ☐ International Priority ☐ Other ☐ Recipient ☐ Sender ☐ Third Party ☐ Credit Card Billing: □ Unknown Tracking # Custody Seal on Cooler/Box Present: Yes No Ice: We Blue Dry None Seals intact: Yes No Packing Material: Bubble Wrap Bubble Bags None Other\_\_ Samples shorted to lab (If Yes, complete) Shorted Date: Shorted Time: Qty:\_\_\_\_\_ Comments: ØYes □ No □N/A Chain of Custody Present ✓Yes □ No □N/A Chain of Custody Filled Out ZYes □ No □N/A Relinquished Signature & Sampler Name COC Samples Arrived within Hold Time ØYes □ No □N/A No □N/A Rush TAT requested on COC ⊠Ŷes □ No □N/A Sufficient Volume ZYes □ No □N/A Correct Containers Used ZYes □ No □N/A Containers Intact Sample Labels match COC (sample IDs & date/time of ZYes □ No □N/A collection) All containers needing acid/base preservation have been Preservation Information: ØYes □ No □N/A checked. Preservative: All Containers needing preservation are found to be in Lot #/Trace #: ☑Yes □ No □N/A compliance with EPA recommendation: Time: Date: Exceptions: VOA, Coliform, TOC, O&G, Carbamates Initials: □Yes Z No □N/A Headspace in VOA Vials? ( >6mm): No DN/A Trip Blank Present: □Yes Client Notification/ Resolution: Person Contacted: Date/Time: Comments/ Resolution (use back for additional comments):

Date:

### ATTACHMENT C

### GROUNDWATER ANALYTICAL SUMMARY TABLES FROM 2011 LSSI SITE ASSESSMENT REPORT

## TABLE 3 SUMMARY OF GROUNDWATER ANALYSES VOAS BY EPA METHOD 8260 & LEAD BY EPA METHOD 6010

# MOPED HOSPITAL 601 TRUMAN AVENUE KEY WEST, MONROE COUNTY, FLORIDA FDEP FACILITY ID: 44/8841232

Sar	nple	D	7.1	Pa. II	Total			Methylene
Location	Date	Велгепе	Toluene	Ethylbenzene	Xylenes	MTBE	Lead	Chloride
Table I	GCTLs	1	40	30	20	20	15	5
Table V	NADSCs	100	400	300	200	200	<u>150</u>	<u>500</u>
MW-1	8/19/2011	<u>854</u>	18,3	48.3	170	0.500 U	30.8	151
MW-2	8/19/2011	29.8	0.500 U	5.30	4.6	0.500 U	23.1	2.50 U
MW-3 ✓	8/19/2011	33.8	10.6	92,4	44	0.500 U	NS	NS
MW-4 V	8/19/2011	<u>269</u>	0.500 U	30.6	2.0	0.500 U	NS	NS
MW-A ✓	8/19/2011	0.500 U	0.500 U	2.40	0.50 U	0.500 U	NS	NS

### NOTES:

All results reported in micrograms per liter (ug/l). NS = Not Sampled

**BOLD** numbers indicate a Table I GCTL exceedance

**BOLD Underlined** numbers indicate a Table V NADSC exceedance

(from 2011 LSSI Report prepared by HCR)



<sup>&</sup>quot;BTEX" denotes volatile organic aromatics (benzene, toluene, ethylbenzene, and total xylenes). "MTBE" denotes methyl-tert-butyl ether.

<sup>&</sup>quot;Table I GCTLs" refers to Table I, Groundwater Cleanup Target Levels (GCTLs) of FDEP Chapter 62-777 FAC.

<sup>&</sup>quot;Table V NADSCs" refers to Table V, Natural Attenuation Default Source Concentrations (NADSCs) of FDEP Chapter 62-777 FAC.

<sup>&</sup>quot;I" = Result is between the Practical Quantitative Limit (PQL) and the Method Detection Limit (MDL).

<sup>&</sup>quot;U" = The compound was analyzed for but not detected.

### TABLE 4 SUMMARY OF GROUNDWATER ANALYSES PAHS BY EPA METHOD 8270 & TRPH BY FL-PRO

### MOPED HOSPITAL 601 TRUMAN AVENUE KEY WEST, MONROE COUNTY, FLORIDA FDEP FACILITY ID: 44/8841232

Sa	mple	Acenaph-	Acenaph-	Anthra-	Benzo(a)	Benzo(a)-	Benzo(b)-	Benzo(g,h,i)-	Benzo(k)-	Chrysene	Dibenzo(a,h)-	Fluoranthene	Fluorene	Indeno(1,2,3-	1-methyl	2-methyl	Naphthalene	Phenanthrene	Pyrene	TRP
Location	Date	thene	thylene	cene	Anthracene	Pyrene	Fluoranthene	Perylene	Fluoranthene	Onlysons	Anthracene	Tidolalililelle	Truoreno	c.d) Pyrene	Naphthalene	Naphthalene	reopholaene	r nenariumano	ryielle	TICE
Table	I GCTLs	20	210	2100	0.05	0.2	0.05	210	0.5	4.8	0.005	280	280	0.05	28	28	14	210	210	5,000
Table V	/ NADSCs	200	2100	21000	5	20	5	2100	<u>50</u>	480	0.5	2800	2800	5	280	280	140	2100	2100	50,00
MW-1	8/19/2011	4 6.78	0.0264 U	0.8911	0.06301	0.0133 U	0.0154 U	0.0142 U	0.0116 U	0.0165 U	0.00560 U	0.5091	6.29	0.0107 U	41.8	56.8	202	7.84	0.641	1,170
MW-2	8/19/2011 V	10.0	0.0264 U	1.61	0.09901	0.0133 U	0.0154 U	0.0142 U	0.0116 U	0.0165 U	0.00560 U	2.03	9.19	0.0107 U	37.9	61.7	178	11.3	0.958	1,080
MW-3	8/19/2011	31.0	0.0264 U	3.68	0.457	0.09601	0.125	0.03701	0.109	0.386	0.00560 U	4.81	23.01	0.03001	107	112	816	23.21	2.79	2,670
MW-4	8/19/2011 V	0.6291	0.0264 U	0.00560 U	0.0113 U	0.0133 U	0.0154 U	0.0142 U	0.0116 U	0.0165 U	0.00560 U	0.09001	0.7231	0.0107 U	94.9	184	438	0.7191	0.09201	2,390
MW-A	8/19/2011 (/	0.1651	0.0264 U	0.00560 U	0.0113 U	0.0133 U	0.0154 U	0.0142 U	0.0116 U	0.0165 U	0.00560 U	0.05701	0.1901	0.0107 U	13.8	10.9	17.8	0.2171	0.05101	534

### MOTEC

All results reported in micrograms per liter (ug/L). NS = Not Sampled

"PAHs" denotes Polynuclear Aromatic Hydrocarbons. "TRPH" denotes Total Recoverable Petroleum Hydrocarbons.

"Table I GCTLs" refers to Table I, Groundwater Cleanup Target Levels (GCTLs) of FDEP Chapter 62-777 FAC.

"Table V NADSCs" refers to Table V, Natural Attenuation Default Source Concentrations (NADSCs) of FDEP Chapter 62-777 FAC.

"I" = Result is between the Practical Quantitative Limit (PQL) and the Method Defection L!mit (MDL).

"U" = The compound was enalyzed for but not detected.

BOLD numbers indicate a Table I GCTL exceedance

BOLD Underlined numbers indicate a Table V NADSC exceedance

(From 2011 LSSI Report prepared by HCR)





September 30, 2011

Ms. Michelle Allard, P.G. Florida Department of Environmental Protection Bureau of Petroleum Storage Systems, Section 5 2600 Blair Stone Road, MS 4585 Tallahassee, FL 32399-2400

RE: Site Assessment Report

> Moped Hospital **601 Truman Avenue**

Key West, Monroe County, Florida FDEP Facility ID No.: 44/8841232 HCR Project No.: 128090.001

Discharge Date: 6/20/1996 (ATRP-Partial)

Site Priority Ranking Score: 9

Dear Ms. Allard.

Handex Consulting & Remediation-Southeast, LLC (HCR) is pleased to provide the Florida Department of Environmental Protection (FDEP) with this Site Assessment Report for the above-referenced facility. Should you have any questions, please contact the undersigned at 561-243-9551, extension 1318.

Sincerely,

HANDEX CONSULTING AND REMEDIATION-SE, LLC

Philip Cook, P.G.

cc:

Senior Project Manager

Philz R Cue

Mr. Stephen P. Olson, MCOLSON Corporation, 601 Truman Avenue, Key West, FL 33040-3234



### SITE ASSESSMENT REPORT

**SEPTEMBER 2011** 

Moped Hospital 601 Truman Avenue **Key West, Monroe County, Florida** FDEP Facility ID No.: 44/8841232

Prepared for:

Ms. Michelle Allard, P.G. Florida Department of Environmental Protection **Bureau of Petroleum Storage Systems, Section 5** 2600 Blair Stone Road, MS 4585 Tallahassee, FL 32399-2400

Prepared by:

### HANDEX CONSULTING AND REMEDIATION-SE, LLC.

430 South Congress Avenue, Suite 1D Delray Beach, Florida 33445 Geology Business License # GB 85

Mallory Oft Staff Hydrogeologist

Senior Project Manager

9-30-11

### SITE ASSESSMENT REPORT

Moped Hospital 601 Truman Avenue Key West, Monroe County, Florida FDEP Facility ID No.: 44/8841232

### Statement of Professional Certification

I, Philip R. Cook, P.G. No. 1154, certify that I currently hold an active license in the State of Florida and am competent through education or experience to provide the geological service contained in this report. I further certify that, in my professional judgment, the components of this Site Assessment Report dated September 30, 2011 satisfy the requirements set forth in FDEP Task Assignment 2011-95-W94589, and was prepared by me or under my responsible charge. Moreover, I certify that Handex Consulting and Remediation – Southeast, LLC holds an active Geology Business License #522 to provide the geological service.

Reviewed by:

Philip R. Cook, P.G.

No. 1154

Senior Project Manager



### **TABLE OF CONTENTS**

1.0	INTRODUCTION1
2.0	SITE HISTORY1
3.0	ASSESSMENT ACTIVITIES2
3.1	SOIL SAMPLING (AUGUST 16 & 17, 2011)
3.2	MONITORING WELL INSTALLATION (AUGUST 16 & 17, 2011)
3.3	GROUNDWATER SAMPLING (AUGUST 19, 2011)
4.0	CONCLUSIONS & RECOMMENDATIONS4
	<u>FIGURES</u>
Site M	lap1
Distrib	oution of BTEX & MTBE in Soil (August 17, 2011)2
Distrik	oution of PAHs & TRPH in Soil (August 17, 2011)3
Distrik	oution of VOAs & Lead in Groundwater (August 19, 2011)4
Distrib	oution of PAHs & TRPH in Groundwater (August 19, 2011) 5
	TABLES
	nary of Soil Analyses ( & MTBE by EPA Method 8260B)1
	nary of Soil Analyses s by EPA Method 8270C & TRPH by FL-PRO)2
	nary of Groundwater Analyses s by EPA Method 8260B & Lead by EPA 6010)3
	nary of Groundwater Analyses by EPA Method 8270C & TRPH by FL-PRO)

### **APPENDICES**

Work Order #2011-95-W94589	۸
Lithologic Boring Logs	B
Benzo(a)pyrene Conversion Table	C
Laboratory Analytical Reports and Chain-of-Custody Documentation	C
FDEP Well Construction and Development Logs	E
FDEP Groundwater Sampling Logs	F

### SITE ASSESSMENT REPORT

Moped Hospital 601 Truman Avenue Key West, Monroe County, Florida FDEP Facility ID No.: 44/8841232

### 1.0 INTRODUCTION

Handex Consulting and Remediation, LLC-SE (HCR) has prepared this Site Assessment Report (SAR) for the Moped Hospital facility located at 601 Truman Avenue, Key West, Monroe County, Florida. A Site Map depicting the facility layout is included as **Figure 1**.

The site is currently in the Petroleum Cleanup Pre-Approval program with a site score of 9. This SAR describes the methodology and results of site assessment activities performed at the site under the Low-Scored Site Initiative (LSSI) program in August 2011.

### 2.0 SITE HISTORY

According to the FDEP SCTM database, the facility utilized three 3,000-gallon Underground Storage Tanks (USTs) containing unknown fuels, one 550-gallon waste oil UST and one 550-gallon UST containing mineral spirits (non-regulated material). Documentation found in the OCULUS database indicates that these USTs were abandoned on site on June 14, 1988 by Hauber Enterprises, Inc. On June 28, 1996, George B. Wittmer Associates, Inc. (GBWA) submitted a Limited Preliminary Site Investigation (LPSI) letter report which documented the advancement of two soil borings to assess the soil quality conditions on site. The results of the soil field analysis and inspection yielded moderate to strong petroleum odors and Photoionization Detector (PID) readings up to 420 parts per million (ppm). Based on the results of the investigation, a Discharge Reporting Form (DRF) dated June 28, 1996 was submitted to FDEP. On November 6, 1996, FDEP deemed the site eligible for state-administered cleanup under the Abandoned Tank Restoration Program (ATRP) based on the contamination related to storage of petroleum products. However, the eligibility excluded waste oil and mineral spirits contamination. No other documentation was found available in the OCULUS database from 1996 to 2011.

A cost proposal to conduct site assessment activities under the Low Score Site Initiative (LSSI) program was submitted and Work Order #2011-95-W94589 was issued on June 7, 2011. A copy of Work Order #2011-95-W94589 is included as **Appendix A**.

### 3.0 ASSESSMENT ACTIVITIES

### 3.1 Soil Sampling (August 16 & 17, 2011)

On August 16 and 17, 2011, HCR advanced soil borings SB-1, SB-2, SB-3, SB-4, SB-8, and SB-9 across the site. Soil borings SB-4 and SB-8 were advanced to a total depth of approximately six feet below land surface (BLS) and the remaining soil borings were advanced to a total depth of approximately 12 feet BLS. After consultation with FDEP Team Five, the number of borings indicated in the work order was reduced due to the difficulty in conducting the borings in native limestone.

The soil borings were advanced in 2-foot depth increments to the water table and collected using a decontaminated stainless steel hand auger. Each soil sample was field screened using a Toxic Vapor Analyzer (TVA). The TVA was utilized in general accordance with the protocol outlined in Chapter 62-770.200(12) F.A.C. Prior to analysis, the TVA was calibrated to a methane standard as recommended by the manufacturer. If an unfiltered TVA reading was detected, an additional reading was taken with the use of an activated charcoal filter to correct for methane. The total corrected net hydrocarbon measurement was determined by subtracting the filtered reading from the unfiltered reading. The TVA screening results ranged from less than 1 part per million (ppm) to 1338 ppm.

During the advancement of the soil borings the general shallow surficial lithology was determined to consist of concrete to approximately one foot BLS followed by limestone to approximately 12 feet BLS. The lithologic boring logs summarizing the soil sample descriptions and TVA field data are included as **Appendix B**.

On August 17, 2011, soil samples SB-4 (4-5') and SB-8 (0-2') were collected and shipped to Pace Analytical, a Florida-certified environmental laboratory (FDEP CompQAP #E86240), for laboratory analyses of benzene, toluene, ethylbenzene, total xylenes (BTEX) plus methyl-tert-butyl-ether (MTBE) by Environmental Protection Agency (EPA) Method 8260B, polynuclear aromatic hydrocarbons (PAHs) by EPA Method 8270C, and Total Recoverable Petroleum Hydrocarbons (TRPH).

Laboratory analysis of the soil samples collected from SB-4 (4-5') and SB-8 (0-2') indicated hydrocarbon concentration that were either within the Table II Soil Cleanup Target Levels (SCTLs) or below the laboratory detection limit (BDL). However, note that the laboratory detection limit for benzene (0.0264 mg/kg) in soil sample SB-4 (4-5') was slightly above the Residential Direct Exposure Table II SCTL (0.007 mg/kg).

Additionally, the Benzo(a)pyrene Conversion Table was utilized for soil sample SB-8 (0-2') since laboratory analytical results indicated the presence of at least one of the carcinogenic PAHs at a concentration equal to or higher than the

Method Detection Limit (MDL). Based on the calculation, the total benzo(a)pyrene equivalents concentration was determined to be below the FDEP Residential Direct Exposure SCTL.

The soil laboratory analytical data is summarized on **Tables 1** and **2** and depicted in **Figures 2** and **3**. A copy of the Benzo(a)pyrene Conversion Table is included as **Appendix C**. A copy of the soil laboratory analytical report and chain-of-custody documentation are included in **Appendix D**.

### 3.2 Monitoring Well Installation (August 16 & 17, 2011)

On August 16 & 17, 2011, HCR installed shallow monitoring wells MW-1, MW-2, MW-3, and MW-4 to assess groundwater quality conditions at the site. Monitoring well MW-1 was installed in the location of SB-1, MW-2 was installed in the location of SB-2, MW-3 was installed in the location of SB-3 and MW-4 was installed in the location of SB-9. The shallow monitoring wells were installed with a track mounted Geoprobe direct-push rig to a total depth of approximately 12 feet BLS with 10 feet of 0.010-inch slotted screen located from 2 to 12 feet BLS. The annular space between the well screen and the borehole was filled with a 20/30 grade sand filter pack to a height of approximately one foot above the well screen. The filter pack was sealed with a layer of 30/65 grade fine sand, followed by cement grout to the surface. A locking cap was placed on top of each well. The wells were completed with eight-inch diameter manholes within 18-inch by 18-inch concrete pads. The monitoring wells were developed until clear. The well construction and development logs are included as **Appendix E**.

### 3.3 Groundwater Sampling (August 19, 2011)

On August 19, 2011, HCR collected depth to water measurements and groundwater samples from newly installed monitoring wells MW-1, MW-2, MW-3, and MW-4 and existing monitoring well MW-A.

Groundwater samples were collected in general accordance with the revised Chapter 62-160 F.A.C. Standard Operating Procedures (SOP) for Field Activities (DEP-SOP-001/01), which became effective on June 8, 2004. The groundwater samples were placed on ice and shipped to Pace Analytical, a Florida-certified environmental laboratory (FDEP CompQAP #E86240). Groundwater samples collected from monitoring wells MW-1 and MW-2 were analyzed for the Table B parameters and groundwater samples collected from monitoring wells MW-3, MW-4, and MW-A were analyzed for BTEX plus MTBE by EPA Method 8260, PAHs by EPA Method 8270, and TRPH by FL-PRO. Copies of the FDEP groundwater sampling logs are included as **Appendix F**.

Laboratory analyses of the groundwater samples collected on August 19, 2011, reported dissolved hydrocarbon concentrations in monitoring wells MW-1, MW-2, MW-3, and MW-4 that were above the Table V Natural Attenuation Default

Source Concentrations (NADSCs) and dissolved hydrocarbon concentrations in monitoring well MW-A that were above the Table I Groundwater Cleanup Target Levels (GCTLS). Additionally, lead was reported above the Table I GCTL in the samples collected from monitoring wells MW-1 and MW-2. Methylene chloride was also reported above the Table I GCTL in the sample collected from monitoring well MW-1; however, methylene chloride is a common laboratory contaminant and was also detected in the trip blank for this site.

A summary of the August 2011 groundwater analysis is presented on **Tables 3** and **4** and illustrated on **Figures 4** and **5**. The laboratory analytical report and chain-of-custody documentation for this sampling event are included in **Appendix D**.

### 4.0 CONCLUSIONS & RECOMMENDATIONS

On August 16 and 17, 2011, HCR advanced soil borings SB-1, SB-2, SB-3, SB-4, SB-8, and SB-9 across the site. Soil borings SB-4 and SB-8 were advanced to a total depth of approximately six feet BLS and the remaining soil borings were advanced to a total depth of approximately 12 feet BLS. The soil borings were advanced in 2-foot depth increments to the water table and collected using a decontaminated stainless steel hand auger. Each soil sample was field screened using a TVA. The TVA screening results ranged from less than 1 ppm to 1338 ppm.

On August 17, 2011, soil samples SB-4 (4-5') and SB-8 (0-2') were collected for laboratory analyses of BTEX plus MTBE by EPA Method 8260B, PAHs by EPA Method 8270C, and TRPH.

Laboratory analysis of the soil samples collected from SB-4 (4-5') and SB-8 (0-2') indicated hydrocarbon concentration that were either within the Table II SCTLs or BDL. Additionally, the Benzo(a)pyrene Conversion Table was utilized for soil sample SB-8 (0-2') since laboratory analytical results indicated the presence of at least one of the carcinogenic PAHs at a concentration equal to or higher than the MDL. Based on the calculation, the total benzo(a)pyrene equivalents concentration was determined to be below the FDEP Residential Direct Exposure SCTL.


Additionally, on August 16 & 17, 2011, HCR installed shallow monitoring wells MW-1, MW-2, MW-3, and MW-4 to assess groundwater quality conditions at the site. Monitoring well MW-1 was installed in the location of SB-1, MW-2 was installed in the location of SB-3, and MW-4 was installed in the location of SB-9. The shallow monitoring wells were installed with a track mounted Geoprobe direct-push rig to a total depth of approximately 12 feet BLS with 10 feet of 0.010-inch slotted screen located from 2 to 12 feet BLS.

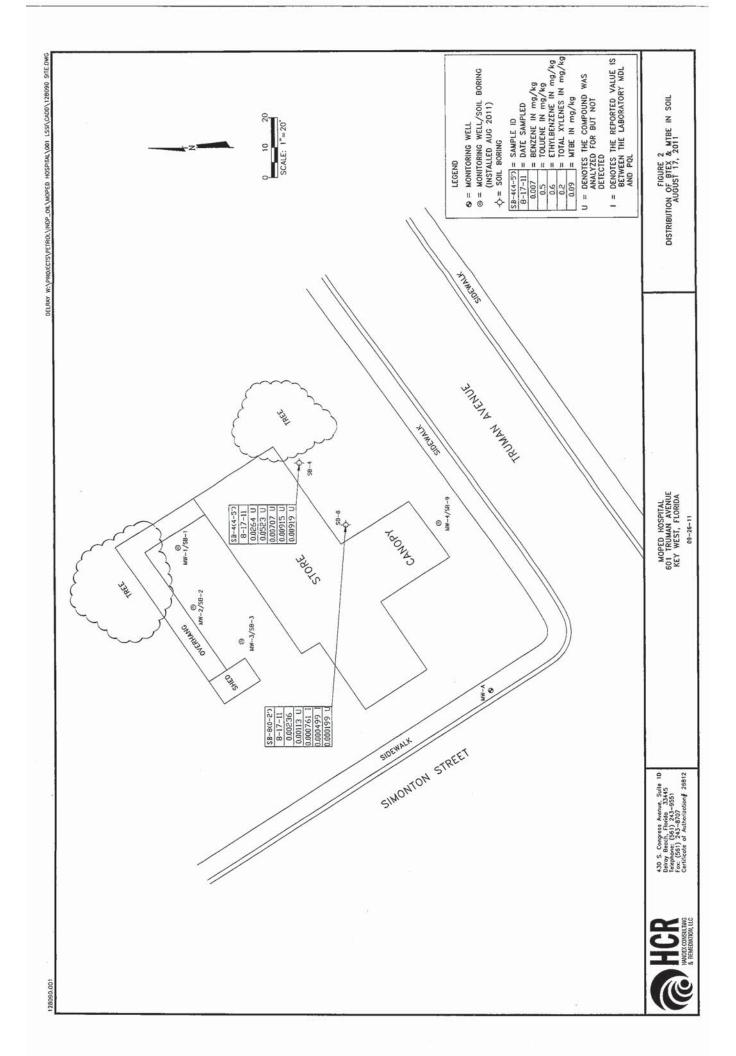
On August 19, 2011, HCR collected depth to water measurements and groundwater samples from newly installed monitoring wells MW-1, MW-2, MW-3, and MW-4 and existing monitoring well MW-A.

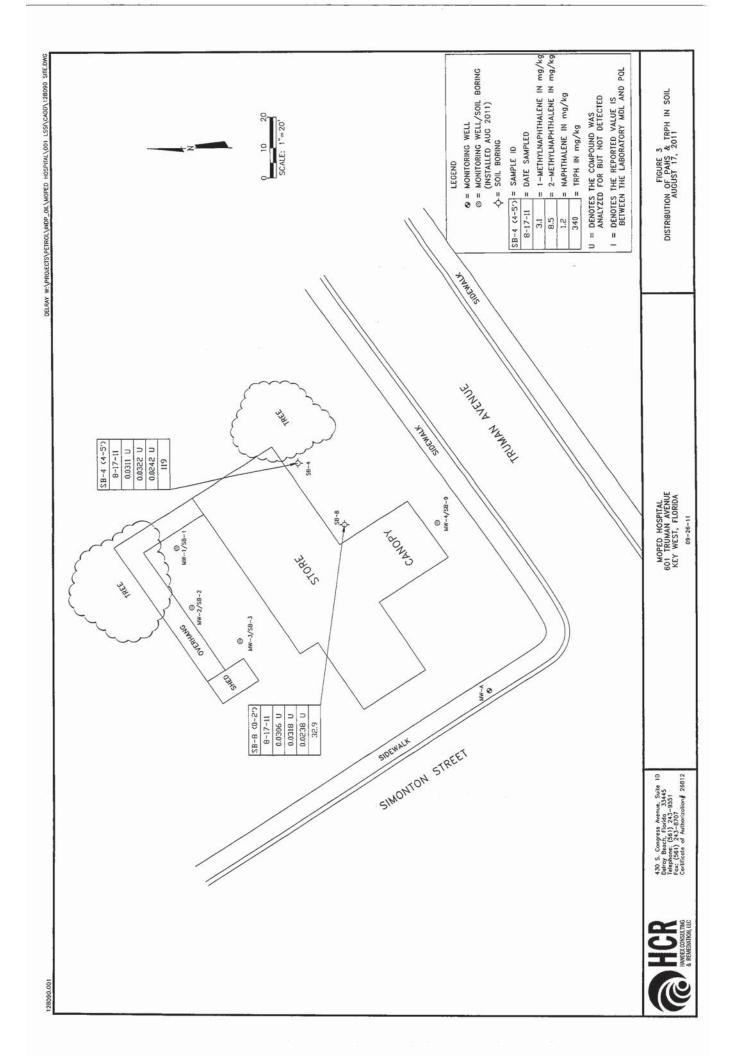
Groundwater samples collected from monitoring wells MW-1 and MW-2 were analyzed for the Table B parameters and groundwater samples collected from monitoring wells MW-3, MW-4, and MW-A were analyzed for BTEX plus MTBE by EPA Method 8260, PAHs by EPA Method 8270, and TRPH by FL-PRO.

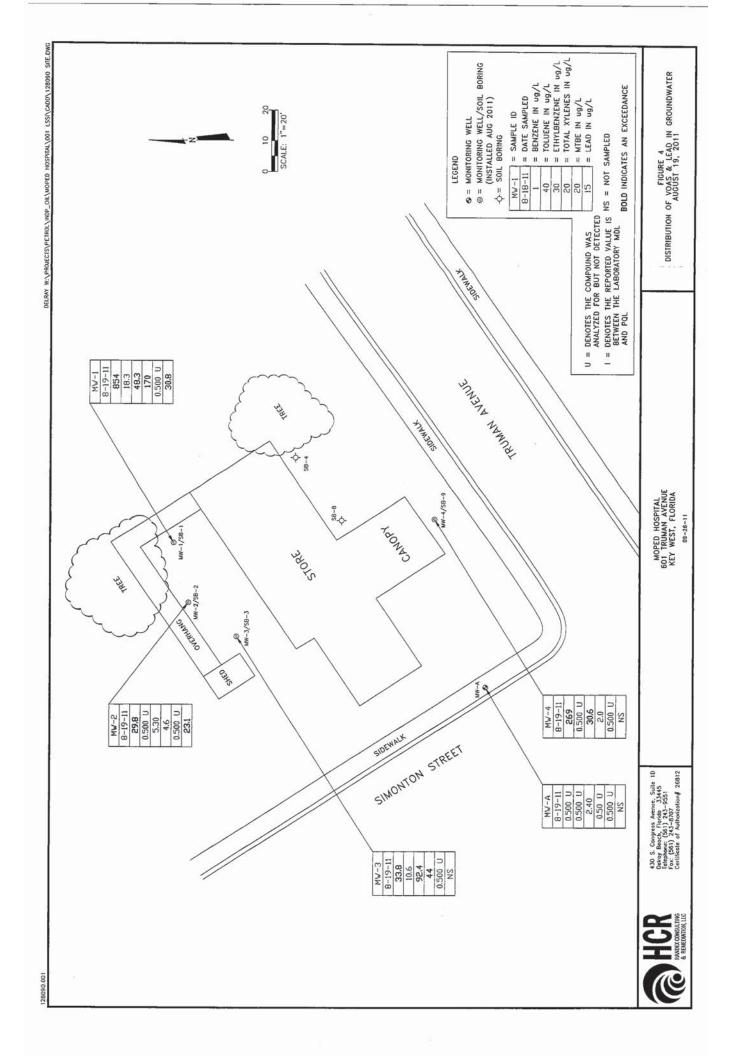
Laboratory analyses of the groundwater samples collected on August 19, 2011, reported dissolved hydrocarbon concentrations in monitoring wells MW-1, MW-2, MW-3, and MW-4 that were above the Table V NADSCs and dissolved hydrocarbon concentrations in monitoring well MW-A that were above the Table I GCTLS. Additionally, lead was reported above the Table I GCTL in monitoring wells MW-1 and MW-2. Methylene chloride was also reported above the Table I GCTL in the sample collected from monitoring well MW-1; however, methylene chloride is a common laboratory contaminant and was also detected in the trip blank for this site.

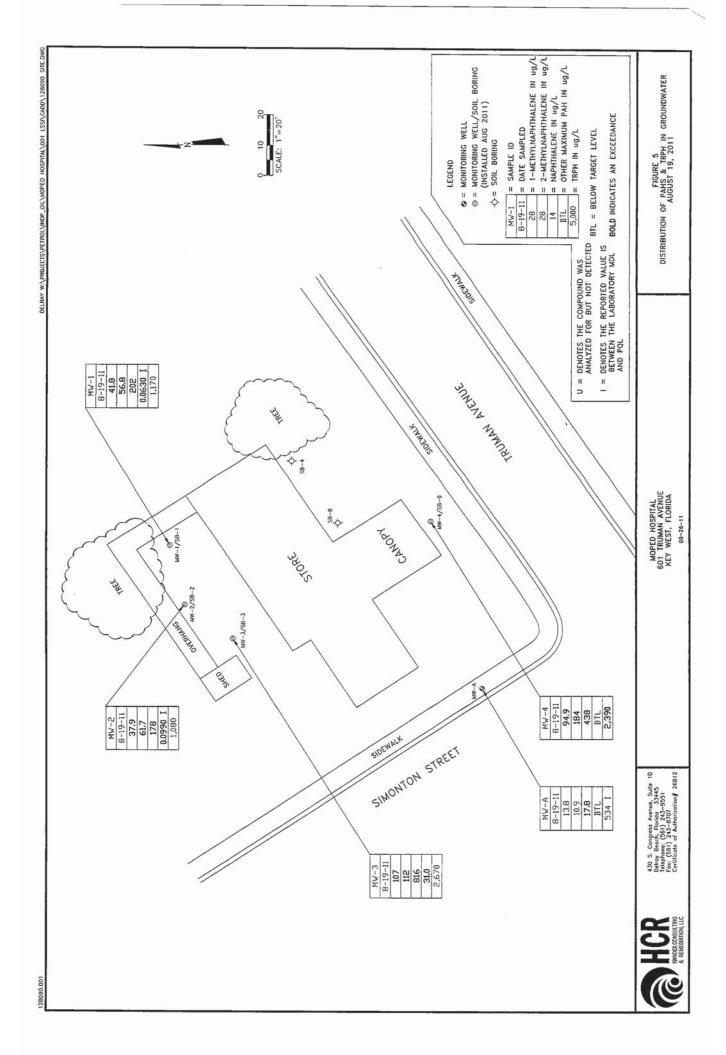
Based on the groundwater laboratory analytical results the site does not currently qualify for an SRCO. Additional assessment activities at the site will be placed on hold until funding becomes available.














# TABLE 1 SUMMARY OF SOIL ANALYSES BTEX + MTBE BY EPA METHOD 8260

# MOPED HOSPITAL 601 TRUMAN AVENUE KEY WEST, MONROE COUNTY, FLORIDA FDEP FACILITY ID: 44/8841232

Sample	0			Ethyl-	Total	
Location	Date	Benzene	Toluene	penzene	Xylenes	MTBE
Direct Exposure Residential	-	1.2	7500	1500	130	4400
Direct Exposure Commercial/Industrial	al/Industrial	1.7	00009	9200	700	2400
Leachability Based on Groundwater Criteria	ındwater Criteria	0.007	6.5	9.0	0.2	0.09
SB-4 (4-5') V	8/17/2011	0.0264 U	0.0523 U	0.00707 U	0.00915 U	0.00919 U
SB-8 (0-2')	8/17/2011	0.00236	0.00113 U	0.0007611	0.0004991	0.000199 U

NOTES:

All results reported in milligrams per kilogram (mg/kg). NS = Not Sampled

"BTEX" denotes volatile organic aromatics (benzene, toluene, ethylbenzene, and total xylenes). "MTBE" denotes methyl-tert-butyl ether.

"Direct Exposure Residential" refers to Chapter 62-777 F.A.C. Table II Soil Cleanup Target Levels (SCTLs), Direct Exposure Residential Target Le "Direct Exposure Commercial/Industrial" refers to Chapter 62-777 F.A.C. Table II Soil Cleanup Target Levels, Direct Exposure Commercial Target "Leachability Based on Groundwater Criteria" refers to Chapter 62-777 F.A.C. Table II Soil Cleanup Target Levels, Leachability Based on Groundwater Criteria Target Levels. All SCTLs are from Chapter 62-777, FAC effective April 17, 2005.

"I" = Result is between the Practical Quantitative Limit (PQL) and the Method Detection Limit (MDL).

"U" = The compound was analyzed for but not detected.

BOLD numbers indicate Table II SCTL exceedance.



## ® HCR

# PAHS BY EPA METHOD 8270 & TRPH BY FL-PRO SUMMARY OF SOIL ANALYSES TABLE 2

## KEY WEST, MONROE COUNTY, FLORIDA FDEP FACILITY ID: 44/8841232 **601 TRUMAN AVENUE** MOPED HOSPITAL

	E L	460	2,700	340	119	32.9
	ryrene	2,400	45,000	880	0.0380 U	J 0.0375 U
Phen-	anthrene	2,200	36,000	250	0.0368 U	0.0363 U
Naphth- Phen-	alene	55	300	1.2	0.0242 U (	0.0238 U
2-Methyl	Naphthalene	210	2,100	8.5	0.0322 U	0.0318 U 0.0238 U 0.0363 U
1-Methyl	Naphthalene	200	1,800	3.1	0.0311 U	0.0306 U
Indeno(1,2,3-c,d)	Pyrene	#	#	9.9	0.0391 U	0.0386 U
Elipton	Licologica	2,600	33,000	160	0.0265 U	0.0261 U
Fluor-	anthene	3,200	59,000	1,200	0.0437 U 0.0265 U	0.0431 U
Dibenzo(a,h)-	Anthracene	#	#	0.7	0.0311 U	0.0306 U
Chareono		#	#	77	0.0265 U	0.0261 U
Benzo(k)-	Perylene Fluoranthene	#	#	24	0.0380 U	0.0375 U
Benzo(g,h,i)-		2,500	52,000	32,000	0.0311 U	0.03711
Benzo(b)-	Fluoranthene	#	#	2.4	0.0230 U	0.02911
Benzo(a)-	Pyrene	0.1	0.7	8	0.0288 U	0.0284 U
Acenaph- Acenaph- Anthra- Benzo(a) Benzo(a)	thylene cene Anthracene Pyrene	#	*	8.0	0.0322 U	8/17/2011 V 0.0250 U 0.0341 U 0.0397 U 0.0318 U 0.0284 U
Anthra-	cene	21,000	300,000	2,500	0.0403 U	U 76E0.0
Acenaph-	thylene	1,800 21,000	20,000	27	0.0345 U	0.0341 U
Acenaph-	thene	2,400	20,000	2.1	8/17/2011 V 0.0253 U 0.0345 U 0.0403 U	0.0250 U
			_	riteria,	17	1
пріе	Date	ential	nercial/Industria	Groundwaler C	8/17/201	8/17/201
Sample	Location	Direct Exposure Residential	Direct Exposure Commercial/Industrial	Leachability Based on Groundwaler Criteria	SB-4 (4-5')	SB-8 (0-2')

NOTES:

All results reported in miligrams per kilogram (mg/kg).

All results reported in miligrams per kilogram (mg/kg).

PAH5\* denotes Polymuclea. Aromatic Hydrocarbons. "TRPH" denotes Total Recoverable Petroleum Hydrocarbons.

"Direct Exposure Residential" refers to Chapter 62-777 F.A.C. Table II Soil Cleanup Target Levels, Direct Exposure Residential refers to Chapter 62-777 F.A.C. Table II Soil Cleanup Target Levels, Direct Exposure Commercial Target Levels.

"Direct Exposure Commercial Integrate Chapter 62-777 F.A.C. Table II Soil Cleanup Target Levels, Leachability Based on Groundwater Criteria" refers to Chapter 62-777 F.A.C. Table II Soil Cleanup Target Levels, Loachability Based on Groundwater Criteria Target Levels.

"All SCTLs are from Chapter 62-777 F.A.C effective April 17. 2005"

"All SCTLs are from Chapter 62-777 F.A.C effective April 17. 2005"

"The compound was analyzed for but not detected.

BOLD numbers indicate Table II SCTL exceedance.

## TABLE 3 SUMMARY OF GROUNDWATER ANALYSES VOAS BY EPA METHOD 8260 & LEAD BY EPA METHOD 6010

# MOPED HOSPITAL 601 TRUMAN AVENUE KEY WEST, MONROE COUNTY, FLORIDA FDEP FACILITY ID: 44/8841232

Sai	mple	D.		Fu	Total		<u> </u>	Methylene
Location	Date	Велгепе	Toluene	Ethylbenzene	Xylenes	MTBE	Lead	Chloride
Table	GCTLs	1	40	30	20	20	15	5
Table V	NADSCs	100	400	300	200	200	<u>150</u>	<u>500</u>
MW-1	8/19/2011	<u>854</u>	18.3	48.3	170	0.500 U	30.8	151
MW-2	8/19/2011	29.8	0.500 U	5.30	4,6	0.500 U	23.1	2.50 U
MW-3 ✓	8/19/2011	33.8	10.6	92.4	44	0.500 U	NS	NS
MW-4 V	8/19/2011	<u>269</u>	0.500 U	30.6	2.0	0.500 U	NS	NS
MW-A ✓	8/19/2011	0.500 U	0.500 U	2.40	0.50 U	0.500 U	NS	NS

### NOTES:

All results reported in micrograms per liter (ug/l). NS = Not Sampled

**BOLD** numbers indicate a Table I GCTL exceedance

BOLD Underlined numbers indicate a Table V NADSC exceedance

<sup>&</sup>quot;BTEX" denotes volatile organic aromatics (benzene, toluene, ethylbenzene, and total xylenes). "MTBE" denotes methyl-tert-butyl ether.

<sup>&</sup>quot;Table I GCTLs" refers to Table I, Groundwater Cleanup Target Levels (GCTLs) of FDEP Chapter 62-777 FAC.

<sup>&</sup>quot;Table V NADSCs" refers to Table V, Natural Attenuation Default Source Concentrations (NADSCs) of FDEP Chapter 62-777 FAC.

<sup>&</sup>quot;I" = Result is between the Practical Quantitative Limit (PQL) and the Method Detection Limit (MDL).

<sup>&</sup>quot;U" = The compound was analyzed for but not detected.



# TABLE 4 SUMMARY OF GROUNDWATER ANALYSES PAHS BY EPA METHOD 8270 & TRPH BY FL-PRO

# MOPED HOSPITAL 601 TRUMAN AVENUE KEY WEST, MONROE COUNTY, FLORIDA FDEP FACILITY ID: 44/8841232

Benzo(a)- Benzo(b)-	_	_	-(q)o	Benzo(g.h.t)-	Benzo(k)-	Chrysene	Dibenzo(a,h)-	Fluoranthene	Fliorene	Indeno(1,2,3-	1-methyl	2-methyl	Manhthalene	Phenanthrana	Durana	TRDH
Pyrene Fluoranthene Perylene		Fluoranthene	Perylene	_	Fluoranthene	amped mo	Anthracene	o louis and a	0.000	c.d) Pyrene	Naphthalene	Naphthalene	and a second	r menoriminare	r yrana	u lucu
0.2 0.05 210	0.05		210		0.5	4.8	0.005	280	280	0.05	28	28	14	210	210	2,000
20 5 2	52	52	24	2100	80	480	0.5	2800	2800	5	280	280	140	2100	2100	50.000
0.0133 U 0.0154 U 0	0.0154 U	0.0154 U	0	0.0142 U	0.0116 U	0.0165 U	0.00560 U	0.5091	6.29	0.0107 U	41.8	56.8	202	7.84	0.641	1,170
0.0133 U 0.0154 U 0.	0.0154 U	0.0154 U	0	0.0142 U	0.0116 U	0.0165 U	0.00560 U	2.03	9.19	0.0107 U	37.9	61.7	178	11.3	0.958	1,080
0.09601 0.125	0.125	0.125	8	0.03701	0.109	0.386	0.00560 U	4.81	23.01	0.03001	107	112	816	23.21	2.79	2,670
0.0133 U 0.0154 U				0.0142 U	0.0116 U	0.0165 U	0.00560 U	0.09001	0.7231	0.0107 U	94.9	184	438	0.7191	0.09201	2,390
0.0133 U 0.0154 U				0.0142 U	0.0116 U	0.0165 U	0.00560 U	0.05701	0.1901	0.0107 U	13.8	10.9	17.8	0.2171	0.05101	5341

All results reported in micrograms per lifer (uglt.). NS = Not Sampled
\*PAHs\* denotes Polynucteer Aromatic Hydrocarbons. \*TRPH\* denotes Total Recoverable Petroteum Hydrocarbons.
\*Table I GCTLs\* refers to Table I, Groundwaler Cleanup Target Levels (GCTLs) of FDEP Chapter 62-777 FAC.


Trable V NADSCs\* refers to Table V. Natural Attenuation Default Source Concentrations (NADSCs) of FDEP Chapter 62-777 FAC.

"I\* = Result is between the Practical Quantitative Limit (PQL) and the Method Defaction Limit (MDL).

"U\* = The compound was analyzed for but not detected.

BQLD numbers indicate a Table I GCTL exceedance.

BQLD unmbers indicate a Table V NADSC exceedence.



## Florida DEP - Bureau of Petroleum Storage Systems - Petroloum Cleanup Preapproval Program SC Verbal Authorization for Change in Scope of Work

FDEF	Yask Assignment#	2011-95-W94	589 (	FACID#:	44/884	1232	Site Manager:	Michelle Allard
	actor Name:	Handex Consulting	and Remedi				actor Phone #:	561-243-9551
Site N	lame and Address:	Moped Hospital					_	
	to be paid,	orization for the cost these changes will no order or task assign	eed to be inco ment (Includir	orporated in ng coples o	nto the app of all applica	licable cha	ange order/involco ontractor & mater)	a for the
	·				yucar.			
Fleld Work	Section & Number	Template Activity	/ Description		Cost p	er Item	# of Items	Authorized Costs
rı/a		al / SA Report Prepi actual amount will be det			ni el duing inv		subtotal;	
	ntractor/Equip. Purch						guip, Rental	Authorized Costs
Child	subtatat (	with 10% markup).		<del></del>				
Fleid Work		lare" Labor Rales	Labor Ho	urs . A	ulhorized		(no markup):  Misc. Expenses  Equipment:	Authorized Costs
_							Materials:	
							Other:	
	Equipment Kit Costs: (See Price Ust)	\$0.00		total*:	& equipmen	l kit contol	subtotal:	
	<u>Deliverat</u>	(a)ek	Previous Due			10 Date(a)	FDEF	<sup>2</sup> Cost Share
1sl: 2nd:								horized Costs
3rd; 4th: 5th: Final;				<del></del>			Period of to:	Service extended
	equested by Contractor	Representative: Jul	lo Michel		1	(Sprusion)	Date:	8/5/2011
	thorized by FDEP Sitescepted Contractor Re		Philip Allard	Cook	Phr	UUQQO Cogning Ka	White B	18/1 <u>1</u> 10111
Cos	st Conter Administrator App ed Hospital VCOM: xis	·	(Print Name)	Raylew	er Initals (op	(Strature) (Jonal):	Date; S	18/11

### um Storage Systems

### Low Scored Site Initiative Work Order

Work Order Number:

2011-95-W94589

Cost Center #: 37450404555

9

Category: 087888/FY 10-11/UP

FDEP Facility Id #:

44/8841232

Score:

Contract #: PPA003 Eligibility: LSSI

Site Name:

MOPED HOSPITAL

County:

Monroe

Address (Street, City):

601 TRUMAN AVE, KEY WEST

Contractor Name:

HANDEX CONSULTING AND REMEDIATION-SOUTHEAST, LLC

CID #:

01184 20-3908156

Contractor Address:

430 S CONGRESS AVE, SUITE 1D, DELRAY BEACH, FL 33445

FEID #:

561/243-9551 ext.118

FDEP Site Manager:

Contractor Representative: Philip Cook Michelle Allard

Phone #:

Cleanup Phase: Cleanup Activity: Site Assessment SITE ASSESSMENT

Phone #: 850/222-6446 ext.255

Work Order Description:

In accordance with section 376.30711(1)(b), F.S., all work, including verbal change orders (VCOs), must be preapproved by the Department prior to the work being performed or the costs being incurred.

Per proposal received 4/21/11 (completed 5/27/11) Handex has stated the acceptable cleanup goal of LSSI will be SRCO only. Work order consists of 1 Event: 1 prop prep, HASP, 1-2 per mobe for in-house DPT completion of 9 borings to WT (approx 10' BLS) screening w/OVA at 2' intervals, collecting 6 samples fr highest OVA locations w/at least 1 fr 0-2' interval representing the most impacted native soil (see SPT for all lab analyses by Xenco), SPLP & TPH speciation to be performed only w/Tm 5 SM approval, installation of 4 MWs w/10' screen (see backup spreadsheet for oversight & kit costs); 1-1 man mobe for sampling of newly installed wells and 1 existing well w/water levels. Upon receipt of event results, Handex to contact SM to discuss next field activities or discontinuation of LSSI work. Final deliverable to be a general report w/updated figures, tables and recommendations. All work to be performed in accordance w/Chapter 62,770, F.A.C., BPSS SOP 10/08, DEP SOP 001/01 and LSSI Guidance effective 2/21/11. Any changes to scope of work must have Tm 5 SM approval.

Due Date 1:
Due Date 2:
Due Date 3:
Due Date 4:
Due Date 5:
Due Date 6:
First Day Day Con CO COL
Doute Final Due Date: Sep. 30, 2011 ture Date To U months after W/D return date

Amount:

\$16,725.74

This WORK ORDER is not in effect until signed by all parties. The FDEP will not pay any amount of this WORK ORDER until the original signed copy has been returned to the FDEP. The FDEP will not pay for any portion of the scope of work that has not been performed as of the date of invoice.

Performance of this work order shall be governed by the terms of the preapproval work order performance agreement (PPA) listed above and the additional terms and conditions on the following pages.

FDEP Site Manager:	Mussell allard	Date <u>5/27/2011</u>
FDEP Manager:	The state of the s	_6/2/11
Cost Center Administrator:	Dr. X.M	6/2/11
Contractor Representative:	Inly R Con	6-7-11
Contractor Representative: (second contractor signature is optional)		

FDEP Use Only:

Technical review: Fiscal Review:

Initials

page 1 of 6

Work Order # 2011-95-W94589

### NOTICE

ALL PRIME CONTRACTORS, SUBCONTRACTORS AND VENDORS ARE STRONGLY ENCOURAGED TO REVIEW THE TERMS AND CONDITIONS OF THIS CONTRACT

### **WORK ORDER TERMS & CONDITIONS**

### 1. Certification of Performance

- a. The PRIME CONTRACTOR signing this Work Order agrees to be bound by the terms and conditions contained herein.
- b. The PRIME CONTRACTOR signing this Work Order agrees to perform the approved scope of work at the approved cost. Any changes to the scope of work or cost must be approved in writing by the Florida Department of Environmental Protection (DEPARTMENT).
- c. The PRIME CONTRACTOR agrees that it is responsible for the professional quality, technical accuracy, timely completion and coordination of all designs, drawings, specifications, reports, other services and installations furnished under this Work Order.
- d. The PRIME CONTRACTOR represents that its services and installations shall be performed in a manner consistent with that level of care and skill ordinarily exercised by other professional consultants under similar circumstances at the time the services are performed.
- e. The PRIME CONTRACTOR certifies that it currently meets all of the qualifications for participation in the Petroleum Cleanup Preapproval Program as required by Sections 376.30711(2)(b)-(c), Florida Statutes (F.S.), and any other appropriate Florida laws and as outlined in Section 2.2 of the Preapproval SOP. The PRIME CONTRACTOR further certifies that it will not knowingly permit any of these qualifications to lapse during the duration of this Work Order. The PRIME CONTRACTOR agrees that if any of the qualifications do lapse, it will immediately notify the DEPARTMENT and will suspend the performance of this Work Order until all the qualifications are met.
- f. The PRIME CONTRACTOR certifles that it has read, understands and will perform all work in accordance with these terms and conditions, applicable statutes, and any rules and guidance issued by the DEPARTMENT and the standards of performance therein.

### 2. Additional Terms and Conditions

- a. This Work Order is issued to the listed PRIME CONTRACTOR and is not transferable or assignable. However, pursuant to Section 376.30711(5)(a), F.S., invoices submitted pursuant to this Work Order are assignable. Persons wishing to exercise this option should refer to section 6.7.10 of the Preapproval SOP and/or contact the DEPARTMENT for assistance. The PRIME CONTRACTOR or the PRIME CONTRACTOR's in-house services, subsidiaries or affiliates, shall not subcontract, assign, or transfer any work under this Work Order that:
  - (1) Costs \$2,500 or more and is not covered by a Preapproval fixed cost template or fixed price schedule without the prior written consent of the DEPARTMENT using the verbal authorization form. No first tier subcontractor or vendor awarded work under this Work Order shall further subcontract, assign, or transfer any work that costs \$2,500 or more without the prior written consent of the DEPARTMENT using the verbal authorization form. All requests from first tier subcontractors or vendors to the DEPARTMENT for prior written approval must be made through the PRIME CONTRACTOR. Violations of this provision shall result in forfeiture of payment for the associated work;

Work Order # 2011-95-W94589

- (2) Costs \$2,500 or more and is covered by a Preapproval fixed cost template or fixed price schedule without providing prior written notice to the DEPARTMENT before the work is performed. No first tier subcontractor or vendor awarded work under this Work Order shall further subcontract, assign, or transfer any work that costs \$2,500 or more without providing prior written notice to the DEPARTMENT before the work is performed. All such notices from first tier subcontractors or vendors to the DEPARTMENT must be made through the PRIME CONTRACTOR. Violations of this provision shall result in forfeiture of payment for the associated work.
- b. The PRIME CONTRACTOR shall provide a copy of this Work Order, including the terms and conditions, to each and every subcontractor and vendor regardless of value.
- c. The PRIME CONTRACTOR agrees to be responsible for the fulfillment of all work elements included in any subcontract consented to by the DEPARTMENT and agrees to be responsible for the payment of all monies due under any subcontract in accordance with Subsection 287.0585(1) and Subsections 376.30711(5)(d) and (e), F.S., see Chapter 2008-127, Laws of Florida (L.O.F.), and paragraphs 2. j and 2. l of this agreement. It is understood and agreed by the PRIME CONTACTOR that the DEPARTMENT shall not be liable to any subcontractor or vendor for any expenses or liabilities incurred under the subcontract and that the PRIME CONTRACTOR shall be solely liable to the subcontractor or vendor for all expenses and liabilities incurred under the subcontract.
- d. The issuance of this Work Order does not constitute an approval, certification, or endorsement of the PRIME CONTRACTOR by the DEPARTMENT. The DEPARTMENT hereby gives its written consent to use the subcontractors and vendors designated in the proposal for the work as designated in the proposal.
- e. The issuance of this Work Order does not convey any vested rights or any exclusive privileges. Neither does it authorize any injury to public or private property or any invasion of personal rights, nor any infringement of federal, state, or local laws or regulations. This Work Order is not a waiver of, or approval of, any other DEPARTMENT permit or approval that may be required for other aspects of the total project which are not addressed in this Work Order.
- f. This Work Order does not relieve the PRIME CONTRACTOR from liability for harm or injury to human health or welfare, animal or plant life, or properly, caused by its activities or from penalties therefore; nor does it allow the PRIME CONTRACTOR to cause or contribute to pollution in contravention of Florida Statutes and DEPARTMENT rules.
- g. All documents, reports correspondence, invoices, billings and any other written or electronic records related to this Work Order are considered to be public records. The DEPARTMENT may unilaterally cancel this Work Order, remove the PRIME CONTRACTOR as the designated cleanup contractor for the subject site, or cancel the PRIME CONTRACTOR's participation in the Preapproval Program for failure of the PRIME CONTRACTOR to maintain such public records and allow unrestricted access to such public records as specified by Chapter 119, F.S.
- h. The PRIME CONTRACTOR, by accepting this Work Order, specifically agrees to allow authorized DEPARTMENT personnel, and personnel of a contracted Local Program or Team, to observe and inspect the work being performed under this Work Order, including:
  - (1) Access to any public records that must be kept under conditions of the Work Order;
  - (2) Inspection of the facility, equipment, practices, or operations required under this Work Order; and
  - (3) Sampling or monitoring of any substances or parameters at any location reasonable or necessary to assure compliance with this Work Order or DEPARTMENT rules.
- i. The PRIME CONTRACTOR agrees that this Work Order is subject to the applicable provisions of Section 287.058, F.S., Section 287.0582, F.S., Section 287.0585, and Subsection 376.30711(5), F.S., (see Chapter 2008-127, L.O.F.).

### Work Order # 2011-95-W94589

- J. Pursuant to Subsection 287.0585(1) and Subsection 376.30711(5), F.S., (see Chapter 2008-127, L.O.F.) the PRIME CONTRACTOR, or persons to which the PRIME CONTRACTOR has assigned its right to payment, is responsible for prompt payment of all subcontractors and vendors under this Work Order within 7 working days from the date of receipt of payment from the DEPARTMENT, and the provisions of Subsection 287.0585(2), F.S., do not apply. If the PRIME CONTRACTOR receives less than full payment from the DEPARTMENT for the services or goods of the subcontractors or vendors, then the PRIME CONTRACTOR shall be required to disburse only the funds to the subcontractors and vendors in the same proportion as paid by the DEPARTMENT.
- k. In accordance with Section 287.0585, F.S., the DEPARTMENT is not responsible for ensuring that the PRIME CONTRACTOR provides payment to all subcontractors and vendors. Section 287.0585, F.S., authorizes the Department of Legal Affairs (DLA) in the Attorney General's Office to provide legal assistance to subcontractors and vendors in proceedings brought against Contractors for non-compliance with the prompt payment provisions of that section, as well as the payment of penalties and restitution for attorney's fees and related expenses of the aggrieved party or the DLA.
- I. For final invoices, all subcontractors and vendors must be paid by the PRIME CONTRACTOR prior to submittal of the final invoice for this Work Order for all of their costs included in all of the PRIME CONTRACTOR's invoices submitted for this Work Order prior to the final invoice in proportion to the amount approved for payment by the DEPARTMENT. The PRIME CONTRACTOR shall also be required to submit a properly completed Contractor Release of Claim Form stating that it acknowledges these requirements, that prompt payment of all subcontractors and vendors for all of their costs included in the final invoice is required as outlined in paragraph 2. j. above, that penalties for non-compliance and provisions for legal assistance from the Department of Legal Affairs are included in Subsection 287.0585(1), F.S., that the work was completed in accordance with this Work Order, and that upon receipt of the final payment it releases the property owner and the DEPARTMENT from any claims arising from this Work Order.
- m. If this Work Order has been issued pursuant to a Preapproved Advanced Cleanup (PAC) or Petroleum Cleanup Participation Program (PCPP) contract, then the termination of that contract may result in the immediate termination of this Work Order.
- n. The State of Florida's performance and obligation to pay for services under this Work Order is contingent upon appropriations by the Legislature in effect at the time of execution. Authorization for continuation and completion of this Work Order and payment associated therewith may be rescinded with proper notice at the discretion of the DEPARTMENT if Legislative appropriations are reduced.
- o. In accordance with Subsection 376.30711(5)(b), F.S., (see Chapter 2008-127, L.O.F.) the PRIME CONTRACTOR shall submit invoices to the DEPARTMENT within 30 days after the date of the DEPARTMENT's written acceptance of each interim deliverable and written approval of the final deliverable specified in the Work Order. It is understood and agreed by the PRIME CONTRACTOR that failure to submit interim invoices within this timeframe may result in monetary penalties and failure to submit the final invoice within this timeframe may result in the automatic closure of the Work Order and forfeiture of the unpaid balance of the Work Order.
- p. The purchase of non-expendable equipment costing \$1,000.00 or more under this Work Order shall remain the property of the DEPARTMENT and be subject to the provisions of Section 7.4 of the Preapproval Program SOP. The PRIME CONTRACTOR shall have the use of the equipment for authorized purposes under the Work Order until the required work has been completed provided adequate maintenance procedures are implemented. When no longer needed, the PRIME CONTRACTOR shall return all non-expendable equipment purchased under this Work Order to the DEPARTMENT. However, if the responsible party or property owner wish to acquire the equipment, the DEPARTMENT, at its discretion, may elect to transfer ownership of the equipment to the responsible party or property owner in exchange for payment or trade based on its fair market value as of the date of title transfer. All such ownership transfers are subject to approval of the DEPARTMENT's Surplus Property Review Board and must be documented in a formal agreement executed by both parties in a format approved by the DEPARTMENT such as a Funding Transition Agreement or Site Rehabilitation Funding Allocation Agreement.
- q. The PRIME CONTRACTOR acknowledges that the total amount of this Work Order is not considered to be a fixed price contract or a lump sum contract.

### Work Order # 2011-95-W94589

- r. The PRIME CONTRACTOR represents that if it (or any entity that it has an ownership interest in or has an ownership interest in it) has a financial or ownership interest in the cleanup site that is the subject of this Work Order, that written notice has already been provided to the Site Manager stating the specific nature of the interest in the property and who holds that interest.
- s. In addition to any other remedies available at law, failure to implement any of the terms and conditions of this Work Order shall be considered a breach of contract and shall subject the PRIME CONTRACTOR to cancellation of this Work Order, loss of payment, or removal as the designated PRIME CONTRACTOR. Individual contract terms may also have other specific remedies for violations.

### 3. Audit - Access to Records & Purpose

- a. The PRIME CONTRACTOR shall maintain organized and cataloged books, records, documents and all subcontractor and vendor invoices directly or indirectly pertinent to performance under this Work Order in accordance with generally accepted accounting principles consistently applied. All such records shall be kept at one of the Prime Contractor's offices located within the legal boundaries of the State of Florida per Chapter 6, F.S. or made available at such office within five business days of receipt of a request from the DEPARTMENT. The DEPARTMENT, the State or their authorized representatives shall have access to such records without charge for audit or investigation purposes during the term of the Work Order and for three years following Work Order completion. Failure to maintain such required records shall constitute a breach of contract and could result in forfeiture of remaining payments on this Work Order, removal as the designated PRIME CONTRACTOR for the subject site or dismissal of the PRIME CONTRACTOR from participation in the Preapproval Program.
- b. The PRIME CONTRACTOR acknowledges that there are several purposes of a DEPARTMENT audit:
  - 1) To confirm the actual level of effort and costs for comparison with the Preapproval Fixed Cost Templates, Fixed Price Schedule and Level of Effort guidelines. Such information is not intended for cost recovery, but will be used to support future adjustments in these fixed costs program wide; and
  - 2) To confirm compliance with the terms and conditions of the Work Order, the Preapproval standard operating procedures, applicable DEPARTMENT rules and guidance, and to investigate instances of criminal violations pursuant to Section 376.302, F.S., any of which may result cost recovery or other appropriate action.

### 4. Dispute Resolution - Suspension or Cancellation of Work

- a. The DEPARTMENT may order a suspension or cessation of work in order to resolve disputes regarding a PRIME CONTRACTOR'S performance or the performance of their subcontractor. If this is necessary, the DEPARTMENT will notify the PRIME CONTRACTOR either verbally and/or in writing by either express or certified USPS mail or private express mail with a copy of the notification sent to the property owner. The PRIME CONTRACTOR or its subcontractors will not be pald for any work performed or idle time during such suspension or cancellation until the DEPARTMENT determines what, if any payments should be made.
- b. The DEPARTMENT may initiate a suspension or cancellation of work. The DEPARTMENT reserves the right to suspend or cancel work for good cause. Good cause includes, but is not limited to, failure to comply with the provisions of this Work Order, failure to acquire proper state, federal or local permits, any audit or report indicating that any phase of actual work completed was inconsistent with the approved scope or cost, or failure of a PRIME CONTRACTOR to maintain its required qualifications.
- c. A written notice of intent to suspend or cancel work shall give the PRIME CONTRACTOR a minimum of fifteen (15) working days to respond and to correct the deficiencies unless the DEPARTMENT's initial findings are so egregious that no remedies are acceptable. In cases where the findings are egregious, the DEPARTMENT reserves the right to remove the PRIME CONTRACTOR from the site and take whatever actions may be necessary.
- d. If the PRIME CONTRACTOR does not remedy the deficiency within the timeframe allotted, the Work Order shall be deemed suspended or canceled at the discretion of the DEPARTMENT.
- e. In the event the DEPARTMENT determines, in its sole discretion, that the PRIME CONTRACTOR or any of its subcontractors is in breach of the terms and conditions of this Work Order, the DEPARTMENT reserves the right to exercise all remedies at law and equity.

Work Order # 2011-95-W94589

### (FOR PRIME CONTRACTOR, SUBCONTRACTOR & VENDOR REFERENCE)

\*Note: Effective July 1, 2008, Subsection 376.30711(5)(e), F.S. (see Chapter 2008-127, L.O.F.) stipulates that Subsection 287.0585(2), F.S., shall not apply to payments associated with preapproved site rehabilitation agreements. Therefore, payment agreements between preapproval contractors and their subcontractors and suppliers will not affect the statutory requirement in Subsection 287.0585(1), F.S., for preapproval contractors to make prompt payment to subcontractors and suppliers within seven (7) days of receipt of payment from the Department. Penalties for non-compliance and provisions for legal assistance are included in Subsection 287.0585(1), F.S. (see applicable statutory citations below):

Subsection 376.30711(5)(d) & (e), F.S. (2008)

376.30711 Preapproved site rehabilitation,

(5)(d) Contractors or persons to which the contractor has assigned its right to payment pursuant to paragraph (a) shall make prompt payment to subcontractors and suppliers for their costs associated with a preapproved site rehabilitation agreement pursuant to s. 287.0585(1).

(5)(e) The exemption in s. 287.0585(2) shall not apply to payments associated with a preapproved site rehabilitation agreement.

Section 287.0585, Florida Statutes (2004)

287.0585 Late payments by contractors to sub-contractors and suppliers; penalty.

- (1) When a contractor receives from a state agency any payment for contractual services, commodities, supplies, or construction contracts, except those construction contracts subject to the provisions of chapter 339. the contractor shall pay such money's received to each subcontractor and supplier in proportion to the percentage of work completed by each subcontractor and supplier at the time of receipt of the payment. If the contractor receives less than full payment, then the contractor shall be required to disburse only the funds received on a prorata basis with the contractor, sub-contractors, and suppliers, each receiving a prorated portion based on the amount due on the payment. If the contractor without reasonable cause fails to make payments required by this section to subcontractors and suppliers within 7 working days after the receipt by the contractor of full or partial payment, the contractors shall pay to the subcontractors and suppliers a penalty in the amount of one-half of 1 percent of the amount due, per day, from the expiration of the period allowed herein for payment. Such penalty shall be in addition to actual payments owed and shall not exceed 15 percent of the outstanding balance due. In addition to other fines or penalties, a person found not in compliance with any provision of this subsection may be ordered by the court to make restitution for attorney's fees and all related costs to the aggrieved party or the Department of Legal Affairs when it provides legal assistance pursuant to this section. The Department of Legal Affairs may provide legal assistance to subcontractors or vendors in proceedings brought against contractors under the provisions of this section.
- (2) This section shall not apply when the contract between the contractor and subcontractors or subvendors provides otherwise.

### Petroleum Preapproval Program Work Order Template

### First Event

Work Order #: 2011-95-W94589	FDEP/LP Site Mgr:	MICHELLE ALLARD	Cost Share Information	1
Facility (d #: 448841232	Site Name:	MOPED HOSPITAL	FDEP Share:	100.00%
Contractor #: 01184	Contractor Name:	HANDEX CONSULTING AND REMEDIA	ATION-SOUTHE#AND/Iclant/Owner Share:	0.00%
Date: 05/27/11	FDEP Contract #:	PPA003	Total:	100.00%

			•						
W	ork Description:	LSSI assessment							
					Oı	riginal	CI	nange	
	Tom	plate	Comments / Notes	Allowed Cost	Number of	Kara Cast	Change	Change Costs	Template Total
_			Comments i Notes	Allowed Cost	Items	Itom Cost	Amount	Change Costs	Cost
Se	ction A: Packaged \							_	
1		•	(using in-house personnel)	\$3,048.90		\$0.00		\$0.00	\$0.00
			est (using in-house personnel)	<b>\$2,05</b> 5. <b>3</b> 9		\$0.00		\$0.00	\$0.00
3		or Extraction Pilot Te	est (using in-house personnel)	\$3,197.27	$\vdash$	\$0.00	<u></u>	\$0.00	\$0.00
4			•	\$851.42	L	\$0.00		\$0.00	\$0.00
5		llowance - Small Sys		\$2,776.92		\$0.00	-	\$0.00	\$0,00
7	RAI Monthly O&M A RAI Monthly O&M A			\$3,254.33 \$3,831.74	$\vdash$	\$0,00 \$0,00	<del> </del>	\$0.00	\$0.00
	-		nce - Thermox/Catox Treatment	\$478.03		\$0.00	1	\$0.00 \$0.00	\$0.00 \$0.00
۰	Tota Coppenientor	ZOWI MONIENY ZOKOMAN	ilos - Midilioxicatox Meauliditi		A Subtotals:	\$0.00	l	\$0.00 \$0.00	\$0.00 \$0.00
Se	ction B: Office Activ	ities. Parl I		dectron.	A Subjoidis.	30.00		90.00	40.00
	Proposal Preparation	-	Completed 5/27/11	\$536.08	1	\$536,08		\$0.00	\$538.08
	File Review	••	0011p10104 0721111	\$583.13	<del>                                     </del>	\$0.00	<del></del>	\$0.00	\$0.00
	Permits			\$730.45	$\vdash$	\$0.00	<del></del>	\$0.00	\$0.00
4	Site Health & Safety	Pian		\$341.70	1	\$341.70		\$0.00	\$341.70
6	,		ckage (Initial or TPOC)	\$270.59	<del></del>	\$0.00		\$0,00	\$0,00
	,		, , , , , , , , , , , , , , , , , , , ,		B Subtotals:	\$877.78		\$0.00	\$877,78
So	ction C: Field Activi	tles				<u></u>			
1	Mobilization (2 pers	ons)		\$810.76	1.0	\$810.76		\$0.00	\$810.76
Ź	Mobilization (1 pers	ion)		\$453,05	1.0	\$453.05		\$0.00	\$453.05
	Drilling Setup (w/util			\$565.93		\$0.00		\$0.00	\$0.00
	SB for Soil Screening	•		\$236.65		\$0.00		\$0,00	\$0.00
		-	lali (> 10 ft to ≤ 30 ft)	\$354.98		\$0,00		\$0.00	\$0.00
	SB for Soil Screenin	g or Plezometer Insi	lali (> 30 fl)	\$473.31		\$0.00		\$0.00	\$0.00
	Well Install (≤ 20 ft)			\$484.26		\$0.00	<u> </u>	\$0.00	\$0.00
	Well Install (> 20 ft t	o ≲ 4∪ π)		\$726.39	ļ	\$0.00	ļ	\$0.00	\$0,00
	Well Install (> 40 ft)	naged (c. 40 B)		64 450 70		\$0.00	<b>——</b>	\$0.00	\$0,00
	Well Install, double a Well Install, multiple	, ,		\$1,452.78	$\overline{}$	\$0.00	<u> </u>	\$0.00	\$0,00
	Recovery Well Insta			\$968.52	$\vdash$	\$0.00 \$0.00		\$0,00	\$0.00
	Recovery Well Insta			\$900.02	$\vdash$	\$0.00		\$0.00 \$0.00	\$0.00 \$0.00
	Air Sparging Well In	•		\$363,20	<del></del>	\$0.00		\$0.00	\$0.00
	Soil VE Well Install			\$236.65	<del></del>	\$0.00	<u> </u>	\$0.00	\$0.00
	AS and/or Soil VE W			\$250.00		\$0.00	<del></del>	\$0.00	\$0,00
	Well or Piezometer			\$85.85	<del>  </del>	\$0.00	<del></del>	\$0.00	\$0.00
	Recovery or Multi-ph		nent	\$243.18	$\Box$	\$0.00		\$0.00	\$0.00
	Well Sampling with			\$241.75	5	\$1,208.75		\$0.00	\$1,208.75
20	Water Level or Free	Product Gauging		\$24.58		\$0.00		\$0.00	\$0.00
	Free Product Gaugin	ng & Bailing (per wel	0	\$116.13		\$0.00		\$0.00	\$0.00
22	Area Survey			\$968.52		\$0,00		\$0.00	\$0.00
			ast 1/10th) x number of people]	\$694.28		\$0.00		\$0.00	\$0.00
	1	•	(no per diem included)	. \$342.06		\$0.00	<u> </u>	\$0.00	\$0.00
25	Per Diem (total day	s x number of people	e)	\$117.96		\$0.00		\$0.00	\$0,00
Q.a.	tion D: Other Field	Wark		Section (	Subtotals:	<u>\$2,472.56</u>		<u>\$0.00</u>	\$2,472.56
	Other Field Work	ITŲIR		\$2,366.53		\$2,366.53		\$0.00	80 000 E0
	Other Field Work			₹2,300.03		\$2,366.53 \$0.00	<b></b>	\$0.00	\$2,366.53 \$0.00
-	Out I I I I I I I I I I I I I I I I I I I			Section (	Subtotals:	\$2,366.53	L	1 \$0.00 \$0.00	\$2,366.63
Sec	tion E: Other Equip	. Rental Cost(s)		Geodon L	- Juniotais.	92,000.00		40.00	42,300.03
	Other Equipment					\$0.00		\$0.00	\$0,00
	Other Equipment					\$0.00		\$0,00	\$0.00
				Section E	E Subtotals:	<u>\$0.00</u>		\$0.00	\$0.00

### Petroleum Preapproval Program Work Order Template

### First Event

Work Order #: 2011-95-W9458	9 Facility Id #: 448841232	Site Name:	MOPED HOS	PITAL		_ Date:	05/27/11
			Original		CI	nange	
Template	Comments / Notes	Allowed Cost	Number of Items	Item Cost	Change Amount	Change Costs	Template Tota Cost
ection F: In-house Service Cost(s)						_	
Laboratory				\$0.00		\$0.00	\$0.00
2 Drilling		<u> </u>		\$0.00		\$0.00	\$0.00
3 Direct Push		\$2,490.73		\$2,490,73		\$0.00	\$2,490,73
Construction				\$0.00		\$0.00	\$0.0
5 Other				\$0.00	<u> </u>	\$0.00	\$0.0
	( <del></del>		F Subtolais:	<b>\$2,490.73</b>		<u>\$0.00</u>	<u>\$2,490.7</u>
ection G: Subcontractor Cost(s)	Sub Markup = 10.00%	Unit Cost	# Units		Do not include mark	-	
Laboratory (from worksheet)	Xenco	\$4,902.29		\$5,392.52	ļ	\$0.00	\$5,392.5
Laboratory	Encores	\$12.00	4	\$52.80		\$0.00	\$52.8
Mobile Lab				\$0.00	ļ	\$0.00	\$0.0
Drilling				\$0.00		\$0.00	\$0.0
Direct Push				\$0.00	ļ	\$0.00	\$0,0
Construction				\$0.00	ļ	\$0.00	\$0.0
Non-Capital Equip, and/or Materials				\$0.00		\$0.00	\$0.0
Remedial Equip/System Lease				\$0.00	·	\$0.00	\$0.0
Disposal			<b></b>	\$0.00	ļ	\$0.00	\$0.0
Other			السيسا	\$0.00		\$0.00	\$0.0
ection G1: Remedial System Purchase		Section	G Subtotals:	<u>\$5,445.32</u>		<u>\$0,00</u>	<u>\$5,445.3</u>
Remedial System Costs	•			***	Do not include marks	-	
				\$0.00		\$0.00	\$0.0
PAC Remedial System Costs		Remedial System	- Cubtotalar	\$0.00 \$0.00		J \$0.00	\$0.00
ection H: Office Activities, Part II		Kemediai oystei	ij Subtotais:	30.00		<u>\$0.00</u>	\$0.00
General / SA Report	Field Work x Multiplier				Field Work ≍	\$0.00	
Field Work Costs (Secs C & D) =	\$4,839.09 25%	\$1,209,77	1.0	\$1,209.77	1.0	\$0.00	\$1,209,77
Letter / NPDES Report	\$4,000.00 £070	\$282.27	<del></del>	\$0.00	1.0	\$0.00	\$0.06
O&M Quarterly Report		\$1,645.53	<del></del>	\$0.00	<del></del>	\$0.00	\$0.0
O&M Annual Report		\$3,036.45	<b> </b>	\$0.00		\$0.00	\$0.0
Pilol Test Plan		\$730,17	<del>                                     </del>	\$0.00	l	\$0.00	\$0.0
Pilot Test Report		\$1,275,27	<u> </u>	\$0.00	<b>—</b>	\$0.00	\$0.0
Level 1 LSRAP or RAP Modification		\$1,401.02	<del></del>	\$0.00	· -	\$0.00	\$0.0
Level 2 LSRAP or RAP Modification		\$2,742.89	$\vdash$	\$0.00	<del></del>	\$0.00	\$0.0
Level 3 LSRAP or RAP Modification		\$4,868.33	$\vdash$	\$0.00		\$0.00	\$0.0
Level 4 LSRAP or RAP Modification		\$8,038.42	<del></del>	\$0.00		\$9.00	\$0.0
Level 1 Remedial Action Plan		\$12,072.42	$\vdash$	\$0.00		\$0.00	\$0.0
Level 2 Remedial Action Plan		\$16,076.85		\$0.00	<del>                                     </del>	\$0.00	\$0.0
As-built Drawings (P.E. red lined)		\$617.81		\$0.00		\$0.00	\$0.0
Construction Drawings and Specs		\$3,398.01	<u> </u>	\$0.00	_	\$0.00	\$0.00
RAC Bid Package Solicitation/Evaluation	on	\$1,916.72		\$0.00		\$0.00	\$0.0
RA Startup Report		\$2,386.61	$\overline{}$	\$0,00		\$0.00	\$0.00
Soll Source Removal Report		\$1,768.80		\$0.00		\$0.00	\$0.00
Natural Attenuation Plan		\$1,079.88		\$0.00		\$0.00	\$0.00
Remedial Action Interim Report		\$530.10	<del>                                     </del>	\$0.00		\$0.00	\$0.00
General Remedial Action Report		\$1,079.88		\$0.00		\$0.00	\$0.00
NA or Post RA Monitoring Quarterly Re	port '	\$530.10		\$0,00		\$0.00	\$0.00
NA or Post RA Monitoring Annual Repo	- <del>-</del>	\$1,324,39	$\vdash$	\$0,00	<del></del>	\$0.00	\$0.00
Well Abandonment Report	<del></del>	\$244.51	<del></del>	\$0.00	<del></del>	· ·	
<del>-</del>		•	<del>  </del>	-		\$0.00	\$0.00
Initial Map & Table Generation	· ·	\$1,863.05	1	\$1,863.05		\$0.00	\$1,863.05
Other Report Type (backup spreadshe	eet)			\$0.00	]	\$0.00	\$0.00
			l Subtotals:				

### Deliverables

	<u>Due Date</u>	Deliverable / Documentation							
Interim Deliverable	Invoice Only	Lab results, field notes, recommendation							
Final Deliverable Information (Specify only if selected for this event)									
Detiverable #	1	General / SA Report							
Deliverable Due	09/30/11	·							
Period of Service to:		See front of work order							

### Cumulative Work Order Totals (less Retainage)

Involce	Previous	This Event	<u>Total</u>
# 1-6 Events	n/a	\$13,652.92	\$13,652.92
# 7 Remediai Systems	n/a	\$0.00	\$0.00
# 8 Final Deliverable	n/a	\$3,072.82	\$3,072.82
# 9 Retainage	n/a	\$0.00	\$0.00
Work Order Total		\$16,726.74	\$16,725.74

### This Event Template Totals

	(1110-01	one rompiate	1000	
	Event Total;	<u>Original</u> \$16,725.74	<u>Change</u> \$0.00	<u>Total</u> \$16,725.74
Retainage:	0%			

This Event Template Invoice Totals (less Retainage)

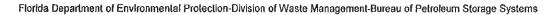
title Attent template inteles fetals (less fetalings)									
Invoice	Original	Change	Total						
# 1 1st Event	\$13,652.92	\$0.00	\$13,652.92						
#7 Remedial Systems	\$0.00	\$0.00	\$0.00						
#8 Final Deliverable	\$3,072.82	\$0.00	\$3,072.82						
# 9 Retainage	\$0.00	\$0.00	\$0.00						
Event Template Total	\$16,725.74	\$0.00	\$18,725.74						

EVENT 1	T- '		Analidical D	aramalam le	votes number	of complex to	r each metho	d)				
Groundwater Sample	Number of Events	BTEX + MTBE EPA 8021B	BTEX + MTBE EPA 8260B	PAHs EPA 8270C	PAHs EPA 6310	TRPHs	Lead EPA 6010B	VOAs & VOHs EPA 8021B	VOAs & VOHs EPA 8260B	EOB EPA 504	EDB EPA 8011	Chapi 62-77 Table
Locations MW-1	Events	6921B	0200B	6270G	0310	FLIPRO	60108	8021B	820UB	504	8011	lable
MW-2	1 1	<u> </u>		<del></del>	i			<b>!</b> -	<u> </u>	<b></b>	<u> </u>	<u> </u>
MW-3	1 <del>- i i</del>		1 -	1		1	<del> </del>		<del> </del>		<u> </u>	<del>                                  </del>
	1 i		1	i	<b></b>	<del>  i</del>						
MW-A	<del>                                     </del>		I- <del></del> -	1	-	<del></del>		·				
SPLP analyses			2	2								
No. Samples Cost per Sample Subtotal	\$1,964.09	0 \$60.67 \$0.00	5 \$60.67 \$303.35	\$ \$128.89 \$644.45	0 \$128.89 \$0.00	3 \$96.05 \$288.15	0 \$15.16 \$0.00	0 \$128.89 \$0.00	0 \$128.69 \$0.00	0 \$50.55 \$0.00	0 \$55.61 \$0.00	2 \$374. \$748
Suototal	\$1,804.08	BTEX+	BTEX +	4011,10	40.00	41.00.10	40.00	\$0.00	As, Cd,	SPLP	<b>\$0.00</b>	<b>Ģ1</b> 40,
	1	MTBE	MTBE	PAHs	PAHs		VOHs .	VOHs	Cr. Pb	Extraction	!	ĺ
	Number of	EPA	EPA	EPA	EPA	TRPHs	EPA	EPA	EPA	EPA	тен	İ
Soil /Air Sample Locations	Events	8021B	8260B	6270C	8310	FL-PRO	8021B	8260B	6010B	1312	Speciation	EPA T
SS-1	1	OVEID	1	1	0310	1	00210	φρούΠ	QVIVD	1912	эрецапоп	EFA I
\$\$.2	1 1		1	1		1			<del></del>	l	<del> </del>	-
S\$.3	<del>  - i -  </del>		<del></del> -		<del> </del>	i				<u> </u>	<b></b>	
\$\$_4	<del>  i  </del>		1	1	<del> </del>	1						
\$\$.5	1		<del>- i -</del>		[	1	<del> </del>	l	<del> </del>	l	<del></del>	
\$\$-5 \$\$-6	1	<u> </u>	<del> </del>	;		1	<u> </u>		<u> </u>	<b></b>		
SPLP analyses	<del>   </del>		<del>'</del>	<u> </u>		<u>-</u>		<b>-</b> - i		4		
Speciation	<del> -                                    </del>									4	- 2	
No. Samples	<del>                                     </del>	O	6	6	0	6	0	0	0	4	2	0
Cost per Sample	1	\$67.23	\$67.23	\$136,49	\$136,49	\$98,58	\$80.69	\$80.89	\$70.76	\$101.10	\$350.00	\$126.
	\$2,918.20	\$0.00	\$403.38	\$818.94	\$0.00	\$591,40	\$0.00	\$0,00	\$0.00	\$404.40	\$700.00	\$0.0

Event '	f Total	Lab	Cost:
---------	---------	-----	-------

\$4,902.	29
----------	----

EVENT 2	1		Analytical P	arameters (e	nler number	of samples fo	r each metho	d)				
		BTEX+	BTEX+		Γ		Τ	VOAs &	VOAs &			
	1	MTBE	MTBE	PAHs	PAHs		Lead	VOHs	VOHs	EDB	EOB	Chapte
Groundwater Sample	Number of	EPA	EPA	EPA	EPA	TRPHs	EPA	EPA	EPA	EPA	EPA	62-770
Locations	Events	8021B	8260B	8270C	8310	FL-PRO	6010B	8021B	8260B	504	8011	Table E
						111111						
			l — —		Ĺ.				1			
					ļ							
· · · · · · · · · · · · · · · · · · ·			<b>!</b>							l		
		ļ.——	<u> </u>	ļ	<b> </b>							
	-		<u> </u>		<b> </b>					ļ		<del> </del>
	1 1		l	· · · · · · · · ·	<del></del>	-	<del> </del>	<del></del>		<del> </del>		<del></del>
			<del></del>		<del>                                     </del>			<b> </b>		<del> </del>		
	1 -						<del> </del>				<del></del>	1
<del></del>	1		l									
<del> </del>							t -					
	1					ļ						
			ļ			ļ				<u> </u>		
	<del> </del> -					<del> </del>		<b></b>		<del>  </del>		
	<del> </del>					<u> </u>						<del> </del>
No. Samples		0	0	0	0	0	0	0	0	0	0	0
Cost per Sample		\$60.67	\$60.67	\$128.89	\$128,89	\$96.05	\$15.16	\$128.89	\$128.89	\$50.55	\$55.61	\$374.0
Subtotal	\$0.00	\$0.00	\$0.00	\$0,00	\$0.00	\$0.00	\$0.00	\$0.00	\$0.00	\$0.00	\$0.00	\$0.00
		BTEX+	BTEX+						Aε, Cd,	SPLP		
		MTBE	MTBE	PAHs	PAHs		VOHs	VOHs	Cr. Pb	Extraction		1
	Number of	EPA	EPA	EPA	EPA	TRPHs	EPA	EPA	EPA	EPA	Modified	ì
Soil /Air Sample Locations	Events	80218	8260H	8270C	8310	FL-PRO	8021B	8260B	6010B	1312	EPA 18	EPA TO
CONTRA CAMPIC LOCALIONS	210,110	40210	01003	02100	02.10	127110	04215	02000		1012	PI PI IO	LIKIO
	1					-	-			1		$\vdash$
<del></del>	†I									1		
	1						ļ		-			
No. Samples		0	0	0	0	0	0	0	0	0	0	0
Cost per Sample		\$67.23	\$67.23	\$136.49	\$136.49	\$98.58	\$80.89	\$80.89	\$70.76	\$101.10	\$126.37	\$126.3
Subtotal	\$0,00	\$0.00	\$0.00	\$0.00	\$0.00	\$0.00	\$0.00	\$0.00	\$0.00	\$0.00	\$0.00	\$0.00



#### Petroleum Preapproval Program Work Order Template

Work Order #:	2011-95-W94589							
FDEP Facility ID#:	448841232			Subtask A	1 day DPT-9	) borings, 4 w	ells	
Site Name:	MOPED HOSPITAL			Subtask B				
	HANDEX CONSULTING AND RE	MEDIATIO	ON-SOUTHEAS	Subtask C				
•	MICHELLE ALLARD			Subtask D				
WO Description:	LSSI assessment			Subtask E				
Date:	May 27, 2011		Event					
			Template					
Labor Rate	Personnel Category		<u>Totals</u>	<u>A</u>	<u>_B_</u>	_ <u>C_</u>	<u>D</u>	<u>E</u>
\$27.80	MLP		10.0	10.0	0.0	0.0	0.0	0.0
\$23.36	ULT		10.0	10.0	0.0	0.0	0.0	0.0
\$0.00			0.0	0.0	0.0	0.0	0.0	0.0
\$0.00			0.0	0.0	0.0	0.0	0.0	0.0
\$0.00			0.0	0.0	0.0	0.0	0.0	0.0
			0.0	0.0	0.0	0.0	0.0	0.0
			0,0	0.0	0.0	0.0	0.0	0.0
\$0.00			0.0	0.0	0.0	0.0	0,0	0.0
\$0.00			0.0	0.0	0.0	0.0	0.0	0.0
\$0.00			0.0	0.0	0.0	0.0	0.0	0.0
	TOTAL HOURS		20.0	20.0	0.0	0.0	0.0	0.0
1)	Bare Labor Cost		\$511.60	511.60	0.00	0.00	0.00	0.00
2)	Project Management (line 1)	15.0%	\$76.74	76.74	0.00	0.00	0.00	0.00
3)	Indirect, Overhead, G&A, Fee							
	(lines 1 & 2)	194.0%	\$1,141.38	1141.38	0.00	0.00	0.00	0,00
. 4)	Total Labor Cost		\$1,729.72	1,729.72	0.00	0.00	0.00	0.00
5)	Equipment Rental		\$0.00	0.00	0.00	0.00	0.00	0.00
6)	Other Direct Costs (lines 1 & 2)	10.0%	\$58.83	58. <b>83</b>	0.00	0.00	0.00	0.00
7)	Soli Assessment Kit		\$577.98	577.98	0.00	0.00	0.00	0.00
8)	CONTRACTOR SUBTOTAL		\$2,366.53	2,366.53	0.00	0.00	0.00	0.00
9)	Per Diem		\$0.00	0.00	0.00	0.00	0.00	0,00
•	Extra Vehicle		\$0.00	0.00	0.00	0.00	0.00	0.00
11)	Personal Protection Equipment		\$0.00	0.00	0.00	0.00	0.00	0.00
	Other Subcentracters		\$0.00	0.00	0.00	0.00	0.00	0.00
•	Sub Handling Fee (line 12)	10.0%	\$0.00	0.00	0.00	0.00	0.00	0.00
-	Equipment Purchase		\$0.00	0.00	0.00	0.00	0.00	0.00
-	Equip Purchase Fee	10.0%		0.00	0.00	0,00	0.00	0.00
•								
	SUBCONTRACTOR SUBTOTAL		\$0.00	0.00	0.00	0,00	0.00	0.00
ŕ	TOTAL PRICE (less relainage)		\$2,366.53	2,366.53	0.00	0.00	0.00	0.00
18)	RETAINAGE	0.0%	\$0.00	0.00	0.00	0.00	0.00	0.00
19)	TOTAL PRICE (including retainag	θ)	\$2,366.53	2,366.53	0,00	0.00	0.00	0.00

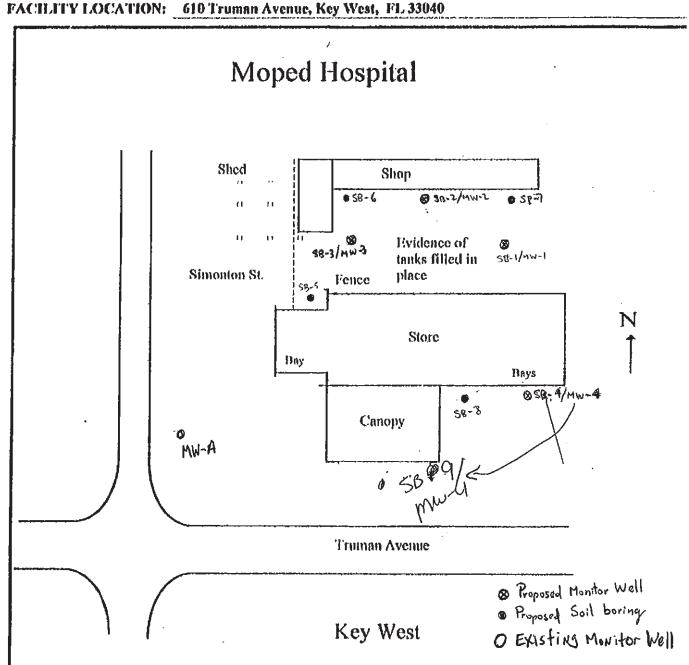
Template-033011-PPA1: Backup Spreadsheet: 5/27/2011: 9:62 AM

(Note: Subtask totals do not automatically populate lemplate)

# STATE OF FLORIDA DEPARTMENT OF ENVIRONMENTAL PROTECTION POLLUTANT STORAGE TANK SYSTEM INSPECTION REPORT FORM - COVER PAGE

PAGE: <u>3</u> OF PRINTED: 9/30/96

FACILITY ID: 448841232 FACILITY NAME: Moped Paspital
FACILITY LOCATION: 610 Truman Avenue, Key West, FL 33040



10°C MAY 96/261-262

RECEIVED
OCT 1 4 1996
D.E.P. Harathon

Get Directions My Maps



Priceline Cheap Hotels - www.priceline.com - Save up to 60% on Hotel Rooms! Priceline: No One Deals Like We Do.

#### Michelle Allard

From:

Cook, Philip [PCook@handexmail.com]

Sent:

Monday, May 16, 2011 12:06 PM

To:

Michelle Allard

Subject:

RE: proposals for JDJ (fac 448511639), Moped Hosp (448841232) and Boas (449101760)

Attachments: Lab Quote.pdf

Hi Michelle,

Attached is my response regarding your comments. I you want, please give me a call to discuss.

#### General Comments:

- 1. We would prefer not to piggy back the work since we may have to be flexible due to staffing and site access issues. V U Ponder Checking costs of Cnot to Combine MA
- 2. An email quote from Xenco Labs for the speciation is attached.
- Yes, you are correct. That was an oversight on our part since we included personnel time on our backup spreadsheet.

JDJ-448511639

I agree.

Moped Hospital-448841232

- 1. We have confirmed with the owner that he is willing to pay the deductible.
- SB-8 and SB-4/MW-4 were proposed to provide assessment to the south of the tanks. If you do not think this is necessary, I have no problem deleting them.
- l agree.

Boas-449101760

1 I agree.

Please let me know if you would like us to revise our proposal or if you will just make the change to the work order. Also, please give me a call if you would like to discuss or if you have any questions.

Thanks,

#### PHILIP R. COOK, P.G.

Senior Project Manager

Handex Consulting and Remediation, LLC 430 South Congress Avenue Delray Beach, Florida 33445

Phone:

561-243-9551 561-243-8707

Fax: Cell:

561-243-8707 561-635-7219

----Original Message-----

From: Michelle Allard [mailto:mallard@wrscompass.com]

Sent: Wednesday, April 27, 2011 12:47 PM

To: Baeringer, John

**Subject:** proposals for JDJ (fac 448511639), Moped Hosp (448841232) and Boas (449101760)

John-I have been assigned the 3 referenced proposals. I have some general comments/questions that apply to

all three and then some that apply to a specific proposal.

General comments/questions:

- 1. Since all 3 of these sites are in Key West, have you given thought to "piggy backing" the work? If so, can we reduce the amount/cost of mobes for the DPT rig and field personnel? Perhaps reducing the same amounts from each proposal so that the costs will still be evenly distributed among the three. Note-we can enter ½ mobes in the work order template now.
- 2. The GW SPLP analyses needs to be added to the lab costs for each of the proposals, as does a couple of TPH speciation for the soil samples. Could you get the price for speciation from Xenco?
- For each of the proposals, since you are also collecting soil samples using DPT and putting in wells with the auger attachment, you do not get a drill setup, also you do not get the line items under Section C for the borings or well installation.

Proposal specific comments/questions:

#### JDJ-448511639

 Only change I am considering is reducing the soil samples for lab analyses to 6, with 2 SPLP extraction and 2 TPH speciation.

#### Moped Hospital-448841232

- As of right now, legislation has been tacked onto a bill waiving the deductibles and PCPP copays for LSSI, we are not sure if it will get through yet. Is your site owner aware that if he/she receives a SRCO, the deductible may be required and if so, would he/she be willing to pay it?
- 2. Please explain the locations of SB-8 and SB-4/MW-4. Were there dispensers under the canopy? If so, why not move them closer to the canopy?
- 3. Lab analyses-I would like to reduce the Table B analyses for GW to 2 samples from the most likely contaminated well locations and the other 3 samples be run for BTEX+MTBE, PAHs and TPHs. Soil analyses, I would like to reduce the number of SPLP to 2 samples, add 2 samples for speciation and lead and reduce the overall soil samples to 6.


#### Boas-449101760

 Only changes I have are to the lab. Reducing one of the Chapter B to BTEX+MTBE, PAHs and TPHs, reducing soil lab to 6, adding 2 lead and speciation, reducing SPLP to 2.

Please let me know if these changes are acceptable and your thoughts about the combining of work order efforts,

Thanks!

Miskelle Allard, P.G.
Senior Geologist
WRSCOMPASS
508-A Capital Circle S.E.
Tallahassee, FL 32301
T 850-222-6446 ext. 255
F 850.222.4049



								el of_	
Boring/Well Number:	]	Permit N	lumber:			FDEP Facilit	•		II .
SB-114W-1			1A			4488			
Site Name:	]	Borehol	e Start Da	te: 8,16.11	Borehole Start	l'ime: 114	5	IX A	
Moped Hospital			End Da	te: 8.16.11	End 7	Time: 152		A	
Environmental Contractor:			st's Name			Environment		mician	's Name:
HCR	ln l		ness (incl		notor (inches):	NA-		Depth (	feet):
Drilling Company:		ON CA		Borenote Dian	neter (monos).	1001	12	epin (	icoty.
Drilling Method(s): Apparer	t Borehole	DTW (i	n feet	Measured Well DTV	V (in feet after	OVA (list me	odel an	d checl	k type):
Solid Item auger from s	oil moistur	e conten	i): 🗸 🖟 [	water recharges in	well): 5,60	TVA	1000	/ IÇ	FID   PID
Disposition of Drill Cuttings [check m				rum 🗍 Spread	Backfill	Stock	qoile		Other
(describe if other or multiple items are	checked,	):							
Borehole Completion (check one):		Vell	☐ Grou	t Bentonite	Backfi		Other (c	escribe	e)
	<u>.</u>								
S 0 U								3	Lab Soil and Groundwater
Unfiltered OVA  SPT Blows (per six inches) Sample Recovery (inches) Sample Depth Interval (feet) Sample Type	Filtered OVA	Z	Depth (feet)	Sampl	e Description		USCS Symbo	Moisture Content	Samples (list
C Bio ix in che c Re ple D	red (	Net OVA	th (f	(Include grain size ba	sed on USCS, odd ther remarks)	ers, staining,	Syn	აე წ	sample number
OV.  ws ches cove s) eptt feet	OVA	À	eet)	and o	thet Telliai rs)		lode	nter	and depth or temporary screen
7 9 4							<u>'</u>	#	interval)
HA				0-5" (Uncr	ete, 5"-	ι'		D	
DC 0-21 - NA LI	_	;LI	— ' i	Readrock					
DC VA ZI		il	2				]	]	
		ŀ	_	1-1.25 brow					
1-4' NS	NS	NS	3	limestone	rodes, in	15'			
	}								
			_ 4	Caprock li cannot 90		incella .		H	
			5	cannot 90	Wan ce	on they.	ļ		
	ļ		├ °	initiate	Solid St	lm	]	W.	
			6	augers at	- 1.25'			MW	
				1.25-12'		re.		3	
			— <sup>7</sup>			,		Ιí	<u> </u>
			. 8	collected					
				soil sampl			-		
			- °	auger coll	ected fo	V		1	
			10	1					
			11	Strong odor	in m	turated			
			12	drill cuttin	ngs			V	

Sample Type Codes: PH = Post Hole; HA = Hand Auger, SS = Split Spoon; ST = Shelby Tube; DP = Direct Push; SC = Sonic Core; DC = Drill Cuttings Moisture Content Codes: D = Dry; M = Moist; W = Wet; S = Saturated

											Pag	ge l of	<u> </u>
Boring	/Well N	lumber				Permit 1	Number:			FDEP Facili	• .		on Number:
		518-7	11W-	l _		\	IA	<u>-</u>	<del></del>	4488	412		
Site N	ame:					Borehol	le Start D	ate: 8-16-11	Borehole Start	101	-		м 🔀 РМ
		1000	d Ho	voite	Ц		End Da	9-19.11	End 7	Time: 160			M X PM
Enviro			actor.	'		Geologi	ist's Nam	e: UNIG		Environment		lınician	i's Name:
Drillin	HC((	~		<u> </u>	Paveme	nt Thick		hes): Borehole Dian	neter (inches):			Depth (	feet):
	HUL	any.					^01 (r-				12		
Drillin	g Meth	od(s):	A. 111	Apparer	nt Boreho	le DTW (	in feet	Measured Well DTW	V (in feet after	OVA (list m			** '
50)	Ch &	cas	auger					water recharges in		TV4:00		_	FID   PID
Dispo	sition of	Drill (	Cuttings [	check m	ethod(s)	)]:	∏ E	orum ∏i Spread	Backfill Backfill	Stock	φi <b>l</b> e		Other
(descr	ibe if ou	her or	multiple i	tems are									
Boreh	ole Con	pletion	ı (check o	one);	区	Well	☐ Gro	it 🗍 Bentonite	☐ Backfi		Other (	describ	e)
Sample Type	Sample Depth Interval (feet)	Sample Recovery (inches)	SPT Blows (per six inches)	Unfiltered OVA	Filtered OVA	Net OVA	Depth (feet)	(include grain size bas and of	lher remarks)		USCS Symbol	Moisture Content	Lab Soil and Groundwater Samples (list sample number and depth or temporary screen interval)
JAP DC		<u>*</u>	NA	Z)		41	1 2 3 4 4 5 6 7 8 9 10 11	0-4" concre Winnest Base material, limestone. Sumple co augers. Wi for screen only. We 12.20' b	2-4' 50i Hecheld fi H be 42e Ty purpo	on d offs		TO MANY MANY MANY MANY MANY MANY MANY MANY	Interval)
IJ	ĺ				1	1	12					W	1

Sample Type Codes: PH = Post Hole; HA = Hand Auger; SS = Split Spoon; ST = Shelby Tube; DP = Direct Push; SC = Sonic Core; DC = Drill Cuttings Moisture Content Codes: D = Dry; M = Moist; W = Wet; S = Saturated

		-									Pag	ge l of	
Boring/Well	Number	:			Permit 1	Number:				FDEP Facili	•		on Number:
SK	-3/M	W-3			<u> </u>	NA			·	4488			
Site Name:	7				Borehol	e Start Da	ite: 8	16.11	Borehole Start				
MO	<u>sed</u>	HOSP	ital			End Da		16.11	End 1				м 🕅 РМ
Environmen	tal Conti					st's Name			_	Environment  NA	tal Tec	hnician	ı's Name:
H( Drilling Cor				Paveme		ness (incl		Borehole Dian	neter (inches):		rehole	Depth (	(feet):
	CR			4	(7)	crete	/-	4"			12		
Drilling Me				t Borehol	le DTW (	in feet (		asured Well DTV		OVA (list m			** .
solid s						t): 、 <b>~</b> ()	_ \ W	ater recharges in		TVA-1			FID PID
Disposition					_		run	X   Spread	☐ Backfill	Ĭ∑ Stock	фж		Other
(describe if											NIL 1	d 7	->
Borchole Co	mpletio	n (check e	one):	ΙX	Well	☐ Gro≀	ıt	Bentonite	☐ Backfi		лиег (	describ	ej 
Sample Depth Interval (feet) Sample Type	Sample Recovery (inches)	SPT Blows (per six inches)	Unfiltered OVA	Filtered OVA	Net OVA	Depth (feet)	(Inclu	de grain slze ba	e Description sed on USCS, odo ther remarks)	ors, staining,	USCS Symbol	Moisture Content	Lab Soil and Groundwater Samples (list sample number and depth or temporary screen interval)
HA 3-1 2-4 DC		NA	۷)		4	1 2 3 4 5 6 7 8 9 10 11	roc fill has fill 2- bro cou gra 501	materi keen d lis 60%. ccs, brow f Fill m m in welly roc		-21 area (e). 048 107). gnt 040 i exte		D MWW	interval)
.		1	1			12	1					1	

Sample Type Codes: PH = Post Hole; HA = Hand Auger; SS = Split Spoon; ST = Shelby Tube; DP = Direct Push; SC = Sonic Core; DC = Drill Cuttings Moisture Content Codes: D = Dry; M = Moist; W = Wet; S = Saturated

			ge 1 of
Boring/Well Number:	Permit Number:	FDEP Facility Ident	
Site Name:	NA	4488 412	·
		Borehole Start Time: 950	IX AM □ PM
HUPED HOSpital Environmental Contractor:	End Date: (7.17.1)	End Time: 1010	M □ PM
HCK	Geologist's Name:	Environmental Tech	mician's Name:
Drilling Company: Pave	ement Thickness (inches): Borehole Diam		Depth (feet):
	6" concrete 4"	6'	
Drilling Method(s): Apparent Bore from soil mo	rehole DTW (in feet Measured Well DTW		
	oisture content):		☑ FID ☐ PID
Disposition of Drill Cuttings [check method	1	Backfill	Cther .
(describe if other or multiple items are chec	· · · · · · · · · · · · · · · · · · ·	E/Parks = 500	
Borehole Completion (check one):	Well Grout Bentonite	∏ Backfill ☐ Other (d	escribe)
Filtered OVA  Unfiltered OVA  SPT Blows (per six inches)  Sample Recovery (inches)  Sample Depth Interval (feet)  Sample Type	!	e	Lab Soil and Groundwater
Filtered OVA Unfiltered OVA SPT Blows (per six inches) Sample Recovery (inches) Sample Depth Interval (feet) Sample Type	Net OVA  Sample  (include grain size base)  and oth	Description ed on USCS, odors, staining, are remarks)	Groundwater Samples (list sample number and depth or temporary screen
ad O	(include grain size base	ed on USCS, odors, staining, oner remarks)	sample number
pe et) very		bol	temporary screen
	13.60 Caca 10	4 (01)-11	- Interval)
HA NA SU W	50 - Base fill ma		
1 1 1 1 1 1 20 1 2		tarial 1-1.25'	
6"	2 limestone 80	090 WI mid	
	3 brown sano	v 10%.1-251	\
00/2-4   21 -	21 Hard limest	sne. Use solid	Sail lab
12'	'   4		Soil lab Sample SB-4
		to break-up	14.(1)
		ct a polverized	11 (7 3)
1 4.674 1 1074 4	1070 6 Sample at a	) 7' for	for analysis
	screening	only 2-3'	17 1 1
DRY	1 1 7 1	′ 11	W/S 1030m
		o as above.	
	- 8 3' advance	DP. 3-6'	
	- 9 Refusal at	6' Hardrock.	
	10 3-6' Limes	tore.	
	_ 11		
	12		


Sample Type Codes: PH = Post Hole, HA = Hand Auger; SS = Split Spoon; ST = Shelby Tube; DP = Direct Push; SC = Sonic Core; DC = Drill Cuttings Moisture Content Codes: D = Dry; M = Moist; W = Wet; S = Saturated

		Pennit	Number:	<del></del>		70 YO YO YO YO YOU ALL			
		1					. *		ion Number:
			1/2		l		188		
		Boreho	le Start D	Q 17 7 14 1	Borehole Start	~(	12		
i/_				ate: 8.17.11	End'	<del></del>	40	N.	
		Geolog	ist's Nam	,		Environmen		hnicia	n's Name:
<u> </u>	Paveme	ent Thic			neter (inches);			Depth	(feet):
	6"	(00	cret	2.0	ſ ` ´	İ	61		(/
Apparer	nt Boreho	le DTW	(in feet	Measured Well DTW	•				** /
					- 7				FID PID
			L_i L	rum   Spread	X Backfill	∐ Stoc	kpile	П	Other
		<del></del>		P-2	····				
one):	j_ <u>i</u>	Well	J_∳ Gro	t [] Bentonite	Xi Backfi	II	Other (	describ	e)
Unfiltered OVA	Filtered OVA	Net OVA	Depth (feet)	(include grain size bas	ed on USCS, odo	ers, staining,	USCS Symbol	Moisture Content	Lab Soil and Groundwater Samples (list sample number and depth or temporary screen interval)
61	4	57 19	9 10	foodrock, be 125'- 1.5' layer, 1.5- flm grain W limiston 20% sands, 2-3' same 3' Hard ro advance E Umestone brown flu 4-4.5' sta limestone.	Hord ro 2' Brow ved sam e Pragg 80% vol as abov CK (limes) PT. 3:2 frags w m samos ined by 4.5'-5'	rial. CK  ods  cks. cks. sup. tone), 15-41		ent D S S S S S S S S S S S S S S S S S S	
	check markens are one):  Unfiltered OVA	Apparent Boreho from soil moisticheck method(s) tems are checked over the cone):  Unfiltered OVA  GI 4  19 4  19 4	Pavement Thic 6" (0) Apparent Borehole DTW from soil moisture content check method(s)]: Items are checked): One): Well  Unfiltered OVA  OI 4 57	Pavement Thickness (inc 6" COCCLEX Apparent Borehole DTW (in feet from soil moisture content): 5 check method(s)]:  Items are checked):  One): Well Grow  Unfiltered OVA Peth  Of 4 57 1  2  19 19 19 19 338  10 4  10 10 10 10 10 10 10 10 10 10 10 10 10 1	Pavement Thickness (inches): Borehole Diam  6" CONCRETE.  Apparent Borehole DTW (in feet from soil moisture content): 5" Water recharges in check method(s)]: Drum Spread  tenus are checked):  one): Well Grout Bentonite  Well Grout Bentonite  Sample (include grain size bas and of the grain size bas and o	Pavement Thickness (inches): Borehole Diameter (inches): 6" CONCLETE 4"  Apparent Borehole DTW (in feet from soil moisture content): 5"  Check method(s)]: Drum Spread Backfill tents are checked):  One): Well Grout Bentonite Backfill  Sample Description (include grain size based on USCS, odd and other remarks)  O-6" Concrete, 6"-  LOUGH A 57 - 1  LOUGH A 57 - 5 - 5 - 5 - 5 - 5 - 5 - 5 - 5 - 5	Pavement Thickness (inches): Borehole Diameter (inches): Borehole DTW (in feet after from soil moisture content): SI Measured Well DTW (in feet after from soil moisture content): SI Drum Spread Backfill Stock tems are checked):  Items are checked):  One): Well Grout Bentonite Backfill Stock tems are checked):  One): Well Grout Bentonite Backfill Grout Backfill Grout Bentonite Backfill Grout Backfill Gro	Pavement Thickness (inches): Borehole Diameter (inches): Borehole 6" CONCLETE 4"  Apparent Borehole DTW (in feet after from soil moisture content): S   Measured Well DTW (in feet after from soil moisture content): S   Measured Well DTW (in feet after water recharges in well): NA TVA-IVX (list model at water recharges in well): N	Pavement Thickness (inches):    Borehole Diameter (inches):   Borehole Depth G' (O) CCL LE.   A"   G'   Con CCL LE.   A"   G'   Con CCL LE.   A"   G'   Con CCL LE.   A"   G'   G'   Con CCL LE.   A"   G'   G'   G'   G'   G'   G'   G'   G

Sample Type Codes: PH = Post Hole; HA = Hand Auger; SS = Split Spoon; ST = Shelby Tube; DP = Direct Push; SC = Sonic Core; DC = Drill Cuttings Moisture Content Codes: D = Dry; M = Moist; W = Wet; S = Saturated

								Page 1 of
	g/Well 1					Permit	Number:	
	B-9	/MW	1-4			<u> </u>	M	4488 41232
Site N			8 a a C ( )	.1		Boreho	ole Start D	0/10/11
			<u>Ospitu</u>	<u>u</u>		ļ	End D	611)//1
	onmenta   CYL	ii Cont	ractor:			1 12	ist's Nam - (U/	
	ng Com	pany:			Paveme	ent Thic	r (OC) kness (inc	ches): Borehole Diameter (inches): Borehole Depth (feet):
1	1CR						crete	e 4' 12'
Drilli 573	ng Meth	od(s):	waer	Apparer	it Boreho	le DTW	(in feet	Measured Well DTW (in feet after OVA (list model and check type):
	)jo <u>g 51</u>		,				ιτ): ~ <u>)</u>	water recharges in well): \$\int 1\forall 1\foral
			Cuttings [			_	1; T	Drum 🕅 Spread 🧻 Backfill 📉 Stockpike 🗀 Other
			multiple i			d): Well		Dentaria Destaria
Boreh	iole Con	ipietio	n (check o	one):	1./5	weц	☐ Gro	out 🗍 Bentonite 🗍 Backfill 📋 Other (describe)
Sample Type	Sample Depth Interval (feet)	Sample Recovery (inches)	SPT Blows (per six inches)	Unfiltered OVA	Filtered OVA	Net OVA	Depth (feet)	Sample Description (Include grain size based on USCS, odors, staining, and other remarks)  Lab Soil and Groundwater Samples (list sample number and depth or temporary screen interval)
HA	0-2'	ι".	NA	W2	NS	NS	1	0-6" concret, 6"-1' racoral, D 11-1.2' Asphalt layer, 1.21
YC -	2-4			23	41	23	6 7 8 9	Caprock limestone.  1.2-12' Solid limestone.  Grabbed a polverized  Koek sample off of the Mangers for senelaring  purposes only.  Strong hydrocorbon  odors at the saturated  zone. Well set to 121615.
$\downarrow$	į						<sup>  1</sup>	

Sample Type Codes: PH = Post Hole; HA = Hand Auger; SS = Split Spoon; ST = Shelby Tube; DP = Direct Push; SC = Sonic Core; DC = Drill Cuttings Moisture Content Codes: D = Dry; M = Moist; W = Wet; S = Saturated



## Benzo(a)pyrene Conversion Table

For Direct Exposure Soil Cleanup Target Levels

Site Name:	Moped Hospital
Location:	601 Truman Avenue
Facility ID No.:	44/8841232
Soil Sample No.	SB-8 (0-2')
Sample Date	8/17/2011
Location:	
Depth (ft):	0-2'

INSTRUCTIONS: Calculate Total Benzo(a)pyrene Equivalents if at least one of the carcinogenic PAHs is detected in the sample at a concentration equal to or higher than the Method Detection Limit (MDL), whether quantified with certainty (the concentration reported has no qualifier) or estimated (the concentration reported has a "J", "T" or "J" qualifier). Enter the contaminant concentrations (in mg/kg) for all seven carcinogenic PAHs in the yellow boxes using the following criteria (and see table below):

- 1. If quantified with certainty, or estimated and has the "J" qualifier, enter the reported value;
- 2. If not detected at the MDL (the concentration reported is the MDL followed by the "U" qualifier) enter 1/2 of the reported value;
- If detected at a concentration lower than the MDL and the concentration is estimated (has the "T"
  qualifier) enter the estimated value;
- 4. If detected at a concentration equal to or higher than the MDL but lower than the Practical Quantitation Limit (PQL) and the concentration is estimated (has the "I" qualifier) enter the estimated value;
- 5. If detected at a concentration equal to or higher than the MDL but lower than the PQL and it is not estimated (the concentration reported is the PQL followed by the "M" qualifier) enter 1/2 of the reported value.

Contaminant	Concentration (mg/kg)	Toxic Equivalency Factor	Benzo(a)pyrene Equivalents
Benzo(a)pyrene	0.0142	1.0	0.014
Benzo(a)anthracene	0.0159	0.1	0.002
Benzo(b)fluoranthene	0.0291	0.1	0.003
Benzo(k)fluoranthene	0.01875	0.01	0.000
Chrysene	0.01305	0.001	0,000
Dibenz(a,h)anthracene	0.0153	1.0	0.015
Indeno(1,2,3-cd)pyrene	0.0193	0.1	0.002


DE Residential = 0.1 mg/kg; DE Industrial = 0.7 mg/kg

Total Benzo(a)pyrene Equivalents = 0,0

The concentration shown does not exceed the Residential Direct Exposure SCTL of 0.1 mg/kg.

The concentration shown does not exceed the Industrial Direct Exposure SCTL of 0.7 mg/kg.

	Summary C	riterla for Table Entries	
Detection	Concentration Reported	Data Qualifier	Enter
Various	Quantified with certainty	None	reported value
Various	Estimated	J	reported (estimated) value
ND at MDL	MDL	U	1/2 reported value
< MDL	Estimated	T	reported (estimated) value
≥ MDL but < PQL	Estimated		reported (estimated) value
≥ MDL but < PQL	PQL	М	1/2 reported value



# **Analytical Report 425485**

# for Handex of Delray Beach

Project Manager: PHIL COOK

Moped Hospital

30-AUG-11

Collected By: Client

Pace Analytical\*

3231 NW 7th Avenue, Boca Raton, FL 33431 Ph:(561) 447-7373 Fax:(561) 447-6136

Boca Raton (EPA Lab Code: FL01273): Florida(E86240),South Carolina(96031001), Louisiana(04154), Georgia(917) North Carolina(444), Texas(T104704468-TX), Illinois(002295), Florida(E86349) Pace Analytical\*

30-AUG-11

Project Manager: PHIL COOK
Handex of Delray Beach
430 South Congress Avenue Suite 1D
Delray Beach, FL 33445

Reference: PACE Report No: 425485

Moped Hospital Project Address:

#### PHIL COOK:

We are reporting to you the results of the analyses performed on the samples received under the project name referenced above and identified with the PACE Report Number 425485. All results being reported under this Report Number apply to the samples analyzed and properly identified with a Laboratory ID number. Subcontracted analyses are identified in this report with either the NELAC certification number of the subcontract lab in the analyst ID field, or the complete subcontracted report attached to this report.

Unless otherwise noted in a Case Narrative, all data reported in this Analytical Report are in compliance with NELAC standards. Estimation of data uncertainty for this report is found in the quality control section of this report unless otherwise noted. Should insufficient sample be provided to the laboratory to meet the method and NELAC Matrix Duplicate and Matrix Spike requirements, then the data will be analyzed, evaluated and reported using all other available quality control measures.

The validity and integrity of this report will remain intact as long as it is accompanied by this letter and reproduced in full, unless written approval is granted by PACE Analytical Services. This report will be filed for at least 5 years in our archives after which time it will be destroyed without further notice, unless otherwise arranged with you. The samples received, and described as recorded in Report No. 425485 will be filed for 60 days, and after that time they will be properly disposed without further notice, unless otherwise arranged with you. We reserve the right to return to you any unused samples, extracts or solutions related to them if we consider so necessary (e.g., samples identified as hazardous waste, sample sizes exceeding analytical standard practices, controlled substances under regulated protocols, etc).

We thank you for selecting PACE Analytical Services to serve your analytical needs. If you have any questions concerning this report, please feel free to contact us at any time.

Respectfully

Terrence Anderson

Office Manager





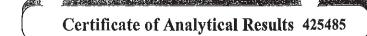
# Handex of Delray Beach, Delray Beach, FL

Moped Hospital

Sample Id	Matrix	Date Collected	Sample Depth	Lab Sample Id
SB-8 (0-2')	S	08-17-11 09:55		425485-001
SB-4 (4-5')	S	08-17-11 10:30		425485-002



Percent Moisture



### Handex of Delray Beach, Delray Beach, FL

#### Moped Hospital

1,00

1.00

%

08/19/11 08:49

Sample Id: SB-8 (	0-2')	Matri	ix: Soil		Da	te Received: Au	g-18-11 11:0
Lab Sample Id: 42548	5-001	Date Collecte	ed: Aug-17-	11 09:55			
Analytical Method:	Percent Moisture	<u></u>		<del> </del>			
Tech:	ARM					% Molsture:	
Analyst:	ARM					Basis: We	t Weight
Seq Number:	866890						
rameter	Cas Number	Result	POL	MDY.	Units	Analysis Date	Flag

11.9

TMOIST



#### Certificate of Analytical Results 425485

#### Handex of Delray Beach, Delray Beach, FL

Moped Hospital

Sample Id: SB-8 (0-2') Matrix: Soil

Lab Sample Id: 425485-001 Date Collected: Aug-17-11 09:55

Prep Method: SW5030B

Date Received: Aug-18-11 11:00

% Moisture: 11.9

Date Prep: Aug-22-11 22:46 Basis: Dry Weight

Analyst: BRL Date Prep: Aug-

Seq Number: 867261

Tech:

Analytical Method: BTEX by SW8260B

BRL

Parameter Cas Number Result PQL MDL Units Analysis Date Flag DH 71-43-2 0.00236 0.00125 0.000573 Benzene mg/kg 08/25/11 23:33 0.000153 Ethylbenzene 100414 0.000761 0.00125 08/25/11 23:33 mg/kg I 1 0.000300 m,p-Xylenes 179601-23-1 0.000499 0.00374 08/25/11 23:33 mg/kg Ĭ 1 MTBE 1634-04-4 U 0.00125 0.000199 08/25/11 23:33 U ıng/kg 1 o-Xylene 95-47-6 U 0.00125 0.000198 mg/kg 08/25/11 23:33 U 1 Toluene 108-88-3 U 0.00249 0.00113 mg/kg 08/25/11 23:33 U 1 Total Xylenes 1330-20-7 0.000499 0.00125 0.000198 08/25/11 23:33 T mg/kg ı Total BTEX 0.00362 0.00125 0.000153 mg/kg 08/25/11 23:33

Analytical Method: PAHs by SW846 8270C

Tech: LUA

Analyst: BAT

Seq Number: 867151

Prep Method: SW3550

% Moisture: 11.9

Date Prep: Aug-23-11 13:00 Basis: Dry Weight

Parameter Cas Number Result PQL MDL Units **Analysis Date** Flag Dil Acenaphthene 83-32-9 U 0.114 0.0250 08/24/11 18:36 U mg/kg Acenaphthylene 208-96-8 U 0.114 0.0341 08/24/11 18:36 U mg/kg 1 08/24/11 18:36 Anthracene 120-12-7 U 0.114 0.0397 U mg/kg 1 Benzo(a)anthracene 56-55-3 U 0.114 0.0318 U mg/kg 08/24/11 18:36 1 Benzo(a)pyrene 50-32-8 U 0.0749 0.0284 08/24/11 18:36 U mg/kg Benzo(b)fluoranthene 205-99-2 0.0291 0.114 0.0227 mg/kg 08/24/11 18:36 I ĭ Benzo(g,h,i)perylene 191-24-2 0.0371 0.114 0.0306 08/24/11 18:36 mg/kg I Benzo(k)fluoranthene 207-08-9 U 0.114 0.0375 08/24/11 18:36 U nig/kg Chrysene 218-01-9 U 0.114 0.0261 mg/kg 08/24/11 18:36 IJ 1 Dibenz(a,h)anthracene 53-70-3 U 0,0749 0,0306 08/24/11 18:36 U mg/kg Flyoranthene 206-44-0 U 0.114 0.0431 mg/kg 08/24/11 18:36 11 Fluorene 86-73-7 U 0.114 0.0261 08/24/11 18:36 U mg/kg 2-Methylnaphthalene 91-57-6 υ 0.227 0.0318 08/24/11 18:36 IJ mg/kg I-Methylnaphthalene 90-12-0 U 0.114 0.0306 mg/kg 08/24/11 18:36 U Naphthalene 91-20-3 U 0.114 0.0238 U mg/kg 08/24/11 18:36 Phenanthrene 85-01-8 U 0.114 0.0363 U mg/kg 08/24/11 18:36 1 129-00-0 U Pyrene 0.114 0.0375 mg/kg 08/24/11 18:36 U 1 193-39-5 Indeno(1,2,3-c,d)Pyrene U 0.114 0.0386 mg/kg 08/24/11 18:36 U 1

Project; Florida Standard List of Methods



FL-PRO



#### Handex of Delray Beach, Delray Beach, FL

#### Moped Hospital

Sample Id: SB-8 (0-2') Matrix: Soil Date Received: Aug-18-11 11:00

Lab Sample Id: 425485-001 Date Collected: Aug-17-11 09:55

FL-PRO

Analytical Method: TPH by FLPRO Prep Method: SW3550

Tech: LUA % Moisture: 11.9

22.7

3.29

mg/kg

08/24/11 04:44

Analyst: JEZ Date Prep: Aug-23-11 10:30 Basis: Dry Weight

Seq Number: 867090

Parameter Cas Number Result PQL MDL Units Analysis Date Flag Dil

32.9

Project: Florida Standard List of Methods

1



# Certificate of Analytical Results 425485

## Handex of Delray Beach, Delray Beach, FL

### Moped Hospital

Sample Id: SB-4 (4-5') Lab Sample Id: 425485-002		Matrix: Soil  Date Collected: Aug-17-11 10:30		Date Received: Aug-18-11 11:00				
Analytical Method: Tech:						% Moisture:		
Analyst:	ARM					Basis: We	t Weight	
Seq Number:	866890							
Parameter	Cas Number	Result	PQL	MDL	Units	Analysis Date	Flag	Dil
Percent Moisture	TMOIST	13.1	1.00	1.00	%	08/19/11 08:49		1

Project; Florida Standard List of Methods

# Pace Analytical\*

Sample Id: SB-4 (4-5')

#### Certificate of Analytical Results 425485

#### Handex of Delray Beach, Delray Beach, FL

Moped Hospital

Date Received: Aug-18-11 11:00

Lab Sample Id: 425485-002 Date Collected: Aug-17-11 10:30

Analytical Method: BTEX by SW8260B Prep Method: SW5030B

Tech: BRL % Moisture: 13.1

Matrix: Soil

Analyst: BRL Date Prep: Aug-29-11 09:12 Basis: Dry Weight

Seq Number: 867424

Flag Parameter Analysis Date Cas Number Result PQL MDL Units Dil 0.0575 Ū Benzene 71-43-2 U 0.0264 mg/kg 08/28/11 23:29 50 Ethylbenzene 100-41-4 U 0.0575 0.00707 08/28/11 23:29 U 50 mg/kg m,p-Xylenes 179601-23-1 U 0.173 0.0138 08/28/11 23:29 U 50 mg/kg MTBE U 0.0575 08/28/11 23:29 U 50 1634-04-4 0.00919 mg/kg o-Xylene 95-47-6 U 0,0575 0.00915 08/28/11 23:29 U 50 mg/kg Toluene U 08/28/11 23:29 U 50 108-88-3 0.115 0.0523 mg/kg Total Xylenes U 0.0575 08/28/11 23:29 U 50 1330-20-7 0,00915 mg/kg Total BTEX 0.0575 0.00707 08/28/11 23:29 50 U mg/kg

Analytical Method: PAHs by SW846 8270C Prep Method: SW3550

Tech: LUA % Moisture: 13.1

Analyst: BAT Date Prep: Aug-23-11 13:00 Basis: Dry Weight

Seq Number: 867151

Dii Parameter Cas Number Result PQL MDL Units Analysis Date Flag 83-32-9 U 0.115 0.0253 08/24/11 18:54 U Acenaphthene mg/kg 1 U 0.115 0.0345 08/24/11 18:54 U Acenaplithylene 208-96-8 mg/kg 1 0.0403 U 0.115 08/24/11 18:54 U Anthracene 120-12-7 1 mg/kg Benzo(a)anthracene U 0.115 0.0322 08/24/11 18:54 U 56-55-3 1 mg/kg Benzo(a)pytene 50-32-8 U 0,0759 0.0288 mg/kg 08/24/11 18:54 U 1 U 0.115 0.0230 08/24/11 18:54 U Benzo(b)fluoranthene 205-99-2 mg/kg 1 U 0.115 0.0311 08/24/11 18:54 Ū Benzo(g,h,i)perylene 191-24-2 1 mg/kg U 0.115 0.0380 08/24/11 18:54 U Benzo(k)fluoranthene 207-08-9 mg/kg 1 U 0.115 0.0265 08/24/11 18:54 U Chrysene 218-01-9 mg/kg 1 08/24/11 18:54 Dibenz(a,h)anthracene 53-70-3 U 0.0759 0.0311 U mg/kg 1 U 08/24/11 18:54 U Fluoranthene 206-44-0 0.£15 0.0437 mg/kg 1 86-73-7 U 0.115 0.0265 08/24/11 18:54 U Fluorene mg/kg 1 2-Methylnaphthalene 91-57-6 IJ 0.230 0.0322 08/24/11 18:54 U 1 mg/kg Ū i-Methylnaphthalene 90-12-0 П 0.115 0.0311 mg/kg 08/24/11 18:54 1 U Naphthalene U 0.115 0.0242 08/24/11 18:54 91-20-3 mg/kg 1 U 0.115 0.0368 08/24/11 18:54 U Phenanthrene 85-01-8 mg/kg 1 08/24/11 18:54 U 129-00-0 U 0.115 0.0380 mg/kg 1 Pyrene 193-39-5 U 0.115 0.0391 08/24/11 18:54 U Indeno(1,2,3-c,d)Pyrene mg/kg 1

Project: Florida Standard List of Methods



# Certificate of Analytical Results 425485

#### Handex of Delray Beach, Delray Beach, FL

#### Moped Hospital

Sample Id: SB-4 (4-5')

Date Received: Aug-18-11 11:00

Lab Sample Id: 425485-002

Date Collected; Aug-17-11 10:30

Matrix: Soil

Analytical Method: TPH by FLPRO

Prep Method: SW3550

Tech: LUA

% Moisture: 13.1

Analyst: JEZ

Date Prep: Aug-23-11 10:30

Basis: Dry Weight

Seq Number: 867090

23.0

Parameter

FL-PRO

Cas Number

FL-PRO

Result PQL

119

MDL 3.34

Units mg/kg 08/24/11 05:20

Analysis Date Flag Dil

Project: Florida Standard List of Methods



## Flagging Criteria



#### FLORIDA flagging criteria

Data were reviewed by the Department Supervisor and QA Director

- A Value reported is the mean (average) of two or more determinations.
- B Results based upon colony counts outside the acceptable range.
- J Estimated value; value not accurate. All results with a "J" qualifier require comment.
  - J1: Surrogate Recoveries exceed established QA/QC Limits
  - J2: No known QA/QC exists.
  - J3: Reported value failed to meet established QA/QC limits or the sample matrix interfered with the ability to make an accurate determination
  - J4: The data is questionable due to improper laboratory or field protocols
- Q Sample held beyond the accepted holding time
- T Value reported is less than the laboratory method detection limit. The value is reported for informational purposes, only and shall not be used in statistical analysis.
- U Compound was analyzed for but not detected at the MDL Level.
- V Analyte was detected in both the sample and the associated method blank.
- Y Laboratory analysis was from an unpreserved or improperly preserved sample. The data may not be accurate.
- I The reported value is between the laboratory MDL and the laboratory PQL.
- \* Not analyzed due to interference.
- R Significant rain in the past 48 hours.
- ! Data deviates from historically established concentration ranges.

Recipient of the Prestigious Small Business Administration Award of Excellence in 1994.

Certified and approved by numerous States and Agencies.

A Small Business and Minority Status Company that delivers SERVICE and QUALITY

Houston - Dallas - San Antonio - Austin - Tampa - Miami - Latin America

Phone 11381 Meadowglen Lane Suite L Houston, Tx 77082-2647 (281) 589-0692 (281) 589-0695 11078 Morrison Rd., Suite D, Dallas, TX 75229 (972) 481-9999 (972) 481-9998 (210) 509-3334 5309 Wurzbach, Ste 104 Sah Antonio TX 78238 (201) 509-3335 2618 South Falkenburg, Riverview, FL 33569 (813) 620-2000 (813) 620-2033 5757 NW 158th St, Miami Lakes, FL 33014 (305) 823-8500 (305) 823-8555



# Flagging Criteria



- X In our quality control review of the data a QC deficiency was observed and flagged as noted. MS/MSD recoveries were found to be outside of the laboratory control limits due to possible matrix /chemical interference, or a concentration of target analyte high enough to effect the recovery of the spike concentration. This condition could also effect the relative percent difference in the MS/MSD.
- **D** The sample(s) were diluted due to targets detected over the highest point of the calibration curve, or due to matrix interference. Dilution factors are included in the final results. The result is from a diluted sample.
- F RPD exceeded lab control limits.
- L The LCS data for this analytical batch was reported below the laboratory control limits for this analyte. The department supervisor and QA Director reviewed data. The samples were either reanalyzed or flagged as estimated concentrations.
- H The LCS data for this analytical batch was reported above the laboratory control limits. Supporting QC Data were reviewed by the Department Supervisor and QA Director. Data were determined to be valid for reporting.
- \* (Next to analyte name or method description) = Outside XENCO's scope of NELAC accreditation

Recipient of the Prestigious Small Business Administration Award of Excellence in 1994.

Certified and approved by numerous States and Agencies.

A Small Business and Minority Status Company that delivers SERVICE and QUALITY

	Phone	Fax
11381 Meadowglen Lane Suite L Houston, Tx 77082-2647	(281) 589-0692	(281) 589-0695
11078 Morrison Rd., Suite D, Dallas, TX 75229	(972) 481-9999	(972) 481-9998
5309 Wurzbach, Ste 104 San Antonio TX 78238	(210) 509-3334	(201) 509-3335
2618 South Falkenburg, Riverview, FL 33569	(813) 620-2000	(813) 620-2033
5757 NW 158th St, Miami Lakes, FL 33014	(305) 823-8500	(305) 823-8555



Project Name: Moped Hospital

Work Orders: 425485,

Lab Batch #: 867090

Sample: 425485-001 / SMP

Project ID:

Batch: 1

Matrix: Soil

Units: mg/kg	Date Analyzed: 08/24/11 04:44	SURROGATE RECOVERY STUDY				
Т	PH by FLPRO Analytes	Amount Found [A]	True Amount [B]	Recovery %R [D]	Control Limits %R	Flags
o-Terphenyl		0.110	0.100	110	62-109	J
Pentatriacontane		0.230	0.200	115	10-171	

Lab Batch #: 867090

Sample: 425485-002/SMP

Batch: 1

Matrix: Soil

Units: mg/kg	Date Analyzed: 08/24/11 05:20	SURROGATE RECOVERY STUDY				
TI	PH by FLPRO Analytes	Amount Found [A]	True Antount [B]	Recovery %R [D]	Control Lindts %R	Flags
o-Terphenyl		0.120	0.100	120	62-109	J
Pentatriacontane		0.250	0.200	125	10-171	

Lab Batch #: 867151

Sample: 425485-001 / SMP

Batch; 1

Matrix: Soil

Units: mg/kg Date Analyzed: 08/24/11 18:36	SU	JRROGATE R	ECOVERY	STUDY	
PAHs by SW846 8270C	Antount Found [A]	True Amount [B]	Recovery %R	Control Limits %R	Flags
Analytes			[D]		
2-Fluorobiphenyl	1.39	1,67	83	47-100	
Nitrobenzene-d5	1.29	1,67	17	44-97	<del></del>
Terphenyl-D14	1.56	1,67	93	41-113	

Lab Batch #: 867151

Sample: 425485-002 / SMP

Batch: 1

Matrix: Soil

Units: mg/kg Date Analyzed: 08/24/11 18:54	SURROGATE RECOVERY STUDY						
PAHs by SW846 8270C	Amount Found	True Amount [B]	Recovery	Control Limits %R	Flags		
Analytes	[A]	[D]	[D]	7610			
2-Fluorobiphenyl	1.27	1.67	76	47-100			
Nitrobenzene-d5	1.20	1.67	72	44-97			
Terphenyl-D14	1.52	1.67	91	41-113			

Surrogate Recovery [D] = 100 \* A / B
All results are based on MDL and validated for QC purposes.

<sup>\*</sup> Surrogate outside of Laboratory QC limits

<sup>\*\*</sup> Surrogates outside limits; data and surrogates confirmed by reanalysis

<sup>\*\*\*</sup> Poor recoveries due to dilution



Project Name: Moped Hospital

Work Orders: 425485,

Lab Batch #: 867261

Sample: 425485-001 / SMP

Project ID: Batch: 1

Matrix: Soil

Units: mg/kg Date Analyzed: 08/25/11 23:33	SU	RROGATE F	ECOVERY	STUDY	
BTEX by SW8260B	Amount Found [A]	True Amount [B]	Recovery %R [D]	Control Limits %R	Flags
Analytes			Ιν,		
4-Bromofluorobenzene	0.0351	0.0300	117	78-137	
Dibromofluoronæthane	0.0303	0.0300	101	81-115	
Toluene-D8	0.0300	0.0300	100	86-117	

Lab Batch #: 867424

Sample: 425485-002 / SMP

Batch:

Matrix: Soil

Units: mg/kg Date Analyzed: 08/28/11 23:29	SURROGATE RECOVERY STUDY						
BTEX by SW8260B  Analytes	Amount Found {A}	True Amount [B]	Recovery %R [D]	Control Limits %R	Flags		
4-Bromofluorobenzene	0.0301	0.0300	100	78-137			
Dibromofluoromethane	0.0294	0.0300	98	81-115	<del></del>		
Toluene-D8	0.0307	0.0300	102	86-117			

Lab Batch #: 867090

Sample: 609667-1-BLK / BLK

Batch:

Matrix: Solid

Units: mg/kg	Date Analyzed: 08/23/11 21:04	SURROGATE RECOVERY STUDY					
TI	PH by FLPRO	Amount Found [A]	True Amount [B]	Recovery	Control Limits %R	Flags	
	Analytes		''	[D]			
o-Terphenyl		0.100	0.100	100	62-109		
Pentatriacontane		0.220	0.200	110	10-171		

Lab Batch #: 867151

Sample: 609663-1-BLK/BLK

Batch: 1

Matrix: Solid

Units: mg/kg Date Analyzed: 08/24/11 12:39	SURROGATE RECOVERY STUDY				
PAHs by SW846 8270C  Analytes	Amount Found [A]	True Amount [B]	Recovery %R [D]	Control Limits %R	Flags
2-Fluorobiphenyl	1.55	1.67	93	47-100	
Nitrobenzene-d5	1,59	1.67	95	44-97	1
Terphenyl-D14	1.72	1.67	103	41-113	

Surrogate Recovery [D] = 100 \* A / B

<sup>\*</sup> Surrogate outside of Laboratory QC limits

<sup>\*\*</sup> Surrogates outside limits; data and surrogates confirmed by reanalysis

<sup>\*\*\*</sup> Poor recoveries due to dilution



Project Name: Moped Hospital

Work Orders: 425485,

Lab Batch #: 867261

Sample: 609720-I-BLK/BLK

Project ID:

Batch: 1

Matrix: Solid

Units: mg/kg Date Analyzed: 08/25/11 19:56	SURROGATE RECOVERY STUDY						
BTEX by SW8260B	Amount Found [A]	True Amount [B]	Recovery %R [D]	Control Limits %R	Flags		
Analytes  4-Bromofluorobenzene	0.0326	0.0300	109	78-137			
Dibromofluoromethane	0.0294	0.0300	98	81-115			
Toluene-D8	0.0310	0.0300	103	86-117			

Lab Batch #: 867424

Sample: 609934-1-BLK / BLK

Batch: 1

Matrix: Solid

Units: mg/kg Date Analyzed: 08/28/11 19:26	SURROGATE RECOVERY STUDY						
BTEX by SW8260B	Amount Found [A]	True Amount [B]	Recovery %R	Control Limits %R	Flags		
Analytes			[D]				
4-Bromofluorobenzene	0.0312	0.0300	104	78-137			
Dibromofluoromethane	0.0301	0,0300	100	81-115			
Toluene-D8	0.0306	0.0300	102	86-117			

Lab Batch #: 867090

Sample: 609667-1-BKS/BKS

Batch: 1

Matrix: Solid

Units: mg/kg	Date Analyzed: 08/23/11 21:39	SURROGATE RECOVERY STUDY					
TI	PH by FLPRO Analytes	Amount Found [A]	True Amount [B]	Recovery %R [D]	Control Limits %R	Flags	
o-Terphenyl		0.120	0.100	120	62-109	1	
Pentatriacontane		0.250	0.200	125	10-171		

Lab Batch #: 867151

Sample: 609663-1-BKS / BKS

Batch: 1

Matrix: Solid

Units: mg/kg Date Analyzed: 08/24/11 12:5	7 SU	SURROGATE RECOVERY STUDY					
PAHs by SW846 8270C	Amount Found [A]	True Amount [B]	Recovery %R	Control Limits %R	Flags		
Analytes			[D]				
2-Fluorobiphenyl	1.47	1.67	88	47-100			
Nitrobenzene-d5	1.45	1.67	87	44-97			
Terphenyl-D14	1.62	1.67	97	41-113			

Surrogate Recovery [D] = 100 \* A / B

<sup>\*</sup> Surrogate outside of Laboratory QC limits

<sup>\*\*</sup> Surrogates outside limits; data and surrogates confirmed by reanalysis

<sup>\*\*\*</sup> Poor recoveries due to dilution



Project Name: Moped Hospital

Work Orders: 425485,

Project ID:

Lab Batch #: 867261

Sample: 609720-1-BKS / BKS

Batch: 1

Matrlx: Solid

Units: mg/kg Date Analyzed: 08/25/11 18:20	SURROGATE RECOVERY STUDY					
BTEX by SW8260B  Analytes	Amount Found [A]	True Amount [B]	Recovery %R [D]	Control Limits %R	Flags	
4-Bromofluorobenzene	0.0296	0.0300	99	78-137		
Dibromofluoromethane	0.0306	0.0300	102	81-115		
Toluene-D8	0.0297	0.0300	99	86-117		

Lab Batch #: 867424

Sample: 609934-1-BKS/BKS

Batch: 1

Matrix: Solid

Units: mg/kg Date Analyzed: 08/28/11 17:49	SURROGATE RECOVERY STUDY					
BTEX by SW8260B  Analytes	Amount Found [A]	True Amount [B]	Recovery %R [D]	Control Limits %R	Flags	
4-Bromofluorobenzene	0.0292	0.0300	97	78-137		
Dibromofluoromethane	0.0302	0.0300	101	81-115		
Toluene-D8	0.0299	0,0300	100	86-117		

Lab Batch #: 867090

Sample: 425526-001 S / MS

Batch: 1

1 Matrix: Soil

Units: mg/kg	Date Analyzed: 08/23/11 22:15	SURROGATE RECOVERY STUDY					
ТР	H by FLPRO	Amount Found [A]	True Amount [B]	Recovery %R	Control Limits %R	Flags	
	Analytes			[D]			
o-Terphenyl		0.0900	0.100	90	62-109		
Pentatriacontane		0.200	0.200	100	10-171	•	

Lab Batch #: 867151

Sample: 425578-002 S / MS

Batch; 1

Matrix: Soil

Units: mg/kg Date Analyzed: 08/24/11 20:22 SURROGATE RECOVERY STUDY						
PAHs	by SW846 8270C	Amount Found [A]	True Amount [B]	Recovery %R	Control Limits %R	Flags
	Analytes			[D]		
2-Fluorobiphenyl		1.22	1.67	73	47-100	
Nitrobenzene-d5		1.26	1.67	75	44-97	
Terphenyl-D14		1.46	1.67	87	41-113	

Surrogate Recovery [D] = 100 \* A/B

<sup>\*</sup> Surrogate outside of Laboratory QC limits

<sup>\*\*</sup> Surrogates outside limits; data and surrogates confirmed by reanalysis

<sup>\*\*\*</sup> Poor recoveries due to dilution



Project Name: Moped Hospital

Work Orders: 425485,

Lab Batch #: 867261

Sample: 425427-001 S/MS

Project ID:

Batch: 1

Matrix: Soil

Units: mg/kg Date Analyzed: 08/26/11 02:23	SURROGATE RECOVERY STUDY					
BTEX by SW8260B  Analytes	Amount Found [A]	True Ameunt [B]	Recovery %R [D]	Control Limits %R	Flags	
4-Bromofluorobenzene	0.0300	0.0300	100	78-137		
Dibromofluoromethane	0.0302	0.0300	101	81-115		
Toluene-D8	0,0303	0.0300	101	86-117		

Lab Batch #: 867424

Sample: 425485-002 S / MS

Ratch

Matrix: Soil

Units: mg/kg Date Analyzed: 08/29/11 01:00	SURROGATE RECOVERY STUDY						
BTEX by SW8260B  Analytes	Amount Found [A]	True Amount [B]	Recovery %R [D]	Control Limits %R	Flags		
4-Bromofluorobenzene	0,0297	0.0300	99	78-137			
Dibromofluoromethane	0.0297	0.0300	99	81-115			

Lab Batch #: 867090

Toluene-D8

Sample: 425526-001 SD / MSD

Batch:

0.0299

Matrix: Soil

100

86-117

0.0300

Units: mg/kg Date Analyzed: 08/23/11 22:50	SU	SURROGATE RECOVERY STUDY					
TPH by FLPRO  Analytes	Amount Found [A]	True Amount [B]	Recovery %R [D]	Control Limits %R	Flags		
o-Terplienyl	0.100	0.100	100	62-109			
Pentatriacontane	0.210	0.200	105	10-171			

Lab Batch #: 867151

Saniple: 425578-002 SD / MSD

Batch: 1

Matrix: Soil

Units: mg/kg Date Analyzed: 08/24/11 20:40	SURROGATE RECOVERY STUDY					
PAHs by SW846 8270C	Amount Found [A]	True Amount [B]	Recovery %R [D]	Control Limits %R	Flags	
Analytes			[[]]	ļ		
2-Fluorobiphenyl	1.23	1.67	74	47-100		
Nitrobenzene-d5	1.23	1.67	74	44-97		
Terphenyl-D14	1.56	1.67	93	41-113		

Surrogate Recovery [D] = 100 \* A / B

<sup>\*</sup> Surrogate outside of Laboratory QC limits

<sup>\*\*</sup> Surrogates outside limits; data and surrogates confirmed by reanalysis

<sup>\*\*\*</sup> Poor recoveries due to dilution



Project Name: Moped Hospital

Work Orders: 425485, Lab Batch #: 867261

Sample: 425427-001 SD / MSD

Project ID:

Batch: 1

Matrix: Soil

Units: mg/kg Date Analyzed: 08/26/11 02:47 SURROGATE RECOVERY STUDY					···
BTEX by SW8260B  Analytes	Amount Found [A]	True Amount [B]	Recovery %R [D]	Control Limits %R	Flags
4-Bromofluorobenzene	0.0300	0.0300	100	78-137	
Dibromofluoromethane	0.0299	0.0300	100	81-115	
Toluene-D8	0.0299	0.0300	100	86-117	

Lab Batch #: 867424

Sample: 425485-002 SD / MSD

Ratch

Matrix: Soil

Units: 1mg/kg	Date Analyzed: 08/29/11 01:30	SURROGATE RECOVERY STUDY				
втв	X by SW8260B  Analytes	Amount Found [A]	True Amount [B]	Recovery %R [D]	Control Limits %R	Fiags
4-Bromofluorobenzene		0.0298	0.0300	99	78-137	
Dibromofluoromethane		0.0302	0.0300	101	81-115	<del>-</del>
Toluene-D8		0.0300	0.0300	100	86-117	

Surrogate Recovery [D] = 100 \* A/BAll results are based on MDL and validated for QC purposes.

<sup>\*</sup> Surrogate outside of Laboratory QC limits

<sup>\*\*</sup> Surrogates outside limits; data and surrogates confirmed by reanalysis

<sup>\*\*\*</sup> Poor recoveries due to dilution



### **Blank Summary**

425485

#### Handex of Delray Beach, Delray Beach, FL

Moped Hospital

Sample Id: 609663-1-BLK Matrix: SOLID

Lab Sample Id: 609663-1-BLK

Prep Method: SW3550

Analytical Method: PAHs by SW846 8270C Date Analyzed: Aug-24-11 12:30

Date Analyzed: Aug-24-11 12:39	Analyst: BAT	1		: Aug-23-11 13:00		Tech: LUA						
Seq Number: 867151												
Parameter	Cas Number	Result	PQL	MDL	Units	Flag	Dil					
Acenaphthene	83-32-9	U	0.100	0,0220	mg/kg	U	1					
Acenaplithylene	208-96-8	U	0.100	0.0300	mg/kg	U	1					
Anthracene	120-12-7	U	0.100	0.0350	mg/kg	U	1					
Benzo(a)anthracene	56-55-3	Ū	0.100	0.0280	mg/kg	U	1					
Benzo(a)pyrene	50-32-8	U	0.0660	0.0250	mg/kg	Ū	1					
Benzo(b)fluoranthene	205-99-2	U	0.100	0.0200	mg/kg	U	1					
Benzo(g,h,i)perylene	191-24-2	U	0.100	0.0270	mg/kg	U	1					
Benzo(k)fluoranthene	207-08-9	U	0.100	0.0330	mg/kg	U	1					
Chrysene	218-01-9	U	0.100	0.0230	mg/kg	U	1					
Dibenz(a,h)anthracene	53-70-3	U	0.0660	0.0270	mg/kg	U	1					
Fluoranthene	206-44-0	U	0.100	0.0380	mg/kg	U	1					
Fluorene	86-73-7	Ū	0.100	0.0230	mg/kg	U	1					
2-Methylnaphthalene	91-57-6	U	0.200	0.0280	mg/kg	U	1					
1-Methylnaphthalene	90-12-0	U	0.100	0.0270	mg/kg	U	1					
Naphthalene	91-20-3	U	0.100	0,0210	mg/kg	U	1					
Phenanthrene	85-01-8	U	0.100	0.0320	mg/kg	U	1					
Pyrene	129-00-0	U	0.100	0.0330	mg/kg	U	1					
Indeno(1,2,3-c,d)Pyrene	193-39-5	U	0.100	0.0340	mg/kg	U	1					

Project: Florida Standard List of Methods



## Blank Summary

425485

#### Handex of Delray Beach, Delray Beach, FL

Moped Hospital

Sample Id: 609667-1-BLK Matrix: SOLID

Lab Sample Id: 609667-1-BLK

Analytical Method: TPH by FLPRO Prep Method: SW3550

Date Analyzed: Aug-23-11 21:04 Analyst: JEZ Date Prep: Aug-23-11 10:30 Tech: LUA

Seq Number: 867090

Parameter Cas Number Result PQL MDL Units Flag Dil

FL-PRO U 20.0 2.90 mg/kg U 1

Project: Florida Standard List of Methods

Version: 1.007





425485

#### Handex of Delray Beach, Delray Beach, FL

Moped Hospital

Sample Id: 609720-1-BLK Matrix: SOLID

Lab Sample Id: 609720-1-BLK

Analytical Method: BTEX by SW8260B Prep Method: SW5030B

Date Analyzed: Aug-25-11 19:56 Analyst: BRL Date Prep: Aug-22-11 22:46

Tech: BRL

Seq Number: 867261 Parameter Flag Dil Units PQL MDL Cas Number Result Benzene 71-43-2 0.00100 0.000460 U U mg/kg 1 Ethylbenzene 100-41-4 U U 0.00100 0.000123 mg/kg 1 179601-23-1 m,p-Xylenes U U 0.00300 0.000241 mg/kg 1 MTBE U 1634-04-4 U 0.00100 0.000160 mg/kg o-Xylene 95-47-6 U 0.00100 0.000159 U mg/kg Toluene 108-88-3 U U 0.00200 0.000909 mg/kg 1 Total Xylenes 1330-20-7 U 0.00100 0.000159 U mg/kg 1 Total BTEX U 0.00100 0.000123 U 1 mg/kg

Project: Florida Standard List of Methods

Version: 1.007



### **Blank Summary**

425485

#### Handex of Delray Beach, Delray Beach, FL

Moped Hospital

Sample Id: 609934-1-BLK Matrix: SOLID

Lab Sample Id: 609934-1-BLK

Analytical Method: BTEX by SW8260B

Prep Method: SW5030B

Date Analyzed: Aug-28-11 19:26 Analyst: BRL Date Prep: Aug-29-11 09:12 Tech: BRL

-	Seq Number: 867424				TVIII, BILB		
Parameter	Cas Number	Result	PQL	MDL	Units	Flag	Dil
Benzene	71-43-2	U	0.00100	0.000460	mg/kg	U	1
Ethylbenzene	100-41-4	U	0.00100	0.000123	mg/kg	U	1
m,p-Xylenes	179601-23-1	U	0.00300	0.000241	mg/kg	U	1
MTBE	1634-04-4	U	0.00100	0.000160	mg/kg	U	1
o-Xylene	95-47-6	U	0.00100	0.000159	mg/kg	U	1
Toluene	108-88-3	U	0.00200	0.000909	mg/kg	U	1
Total Xylenes	1330-20-7	U	0.00100	0.000159	mg/kg	U	1
Total BTEX		U	0.00100	0.000123	mg/kg	U	1

Project: Florida Standard List of Methods



# Blank Summary

425485

Tech: ARM

#### Handex of Delray Beach, Delray Beach, FL

Moped Hospital

Sample Id: 866890-1-BLK Matrix: SOLID

Lab Sample Id: 866890-1-BLK

Analytical Method: Percent Moisture Prep Method:

Date Analyzed: Aug-19-11 08:49 Analyst: ARM Date Prep:

Seq Number: 866890

Parameter Units Flag Dil Cas Number Result PQL MDL Percent Moisture **TMOIST** U 1.00 1.00 % 1 U



## **QC Summary**

425485

## Handex of Delray Beach, Delray Beach, FL

Moped Hospital

Seq Number:	BTEX by SW82601 867261 609720-1-BLK	}		Matrix:	Solid 609720-1-	อนต		Pr	ep Metho Date Pro		5030B 22/2011	
MB Sample Id:  Parameter	MB Result	Spike Amount	LCS Result	LCS %Rec	009720-1	·DKG	Limits			Units	Analysis Date	Flag
Benzene Toluene	<0.000460 <0.000909	0.05 0.05	0.0439 0.0419	88 84			73-128 67-116			mg/kg mg/kg	08/25/11 18:20 08/25/11 18:20	
Analytical Method: Seq Number: MB Sample Id:	BTEX by SW8260B 867424 609934-1-BLK	3	LCS Sar		Solid 609934-1-	BKS		Pr	ep Metho Date Pro		5030B 29/2011	
Parameter	MB Result	Spike Amount	LCS Result	LCS %Rec			Limits			Units	Analysis Date	Flag
Benzene Toluene	<0.000460 <0.000909	0.05 0.05	0.0449 0.0429	90 86			73-128 67-116			mg/kg mg/kg	08/28/11 17:49 08/28/11 17:49	
Analytical Method: Seq Number: Parent Sample Id:	BTEX by SW8260I 867261 425427-001	ŀ		Matrix;	Soil 425427-00	01 S			ep Metho Date Pro	ep: 08/2	5030B 22/2011 427-001 SD	
Parameter	Parent	Spike	MS	3.40								
2 41 41110101	Result	Amount	Result	MS %Rec	MSD Result	MSD %Rec	Limits	%RPD	RPD Limit	Units	Analysis Date	Flag
Benzene Toluene	Result <0.000606 <0.00120	Amount 0.0659 0.0659		-	MSD Result 0,0460 0.0321	MSD %Rec 70 49	73-128 67-116	%RPD 14 24		Units mg/kg mg/kg	•	Flag J J
Benzene	<0.000606 <0.00120	0.0659 0.0659	Result 0.0398 0.0253	%Rec 60	Result 0,0460	%Rec 70 49	73-128	14 24 Pr	Limit 20 20 20 ep Metho Date Pre	mg/kg mg/kg od: SW: ep: 08/2	Date 08/26/11 02:23	J
Benzene Toluene  Analytical Method: Seq Number:	<0.000606 <0.00120 BTEX by SW8260B 867424	0.0659 0.0659	Result 0.0398 0.0253	%Rec 60 38 Matrix:	Result 0.0460 0.0321 Soil	%Rec 70 49	73-128	14 24 Pr	Limit 20 20 20 ep Metho Date Pre	mg/kg mg/kg od: SW: ep: 08/2	Date 08/26/11 02:23 08/26/11 02:23 5030B	J





#### Handex of Delray Beach, Delray Beach, FL

Moped Hospital

Analytical Method:	PAHs by SW846 82	70C				Prep Method: SW3	3550	
Seq Number:	867151			Matrix:	Solid	Date Prep: 08/2	3/2011	
MB Sample Id:	609663-1-BLK		LCS Sar	nple Id:	609663-1-BKS	•		
Parameter	MB Result	Spike Amount	LCS Result	LCS %Rec	Limits	Units	Analysis Date	Flag
Acenaphthene	< 0.0220	1.67	1.34	80	64-106	ıng/kg	08/24/11 12:57	
Acenaphthylene	< 0.0300	1.67	1.46	87	64-113	nig/kg	08/24/11 12:57	
Anthracene	< 0.0350	1,67	1,35	81	65-103	mg/kg	08/24/11 12:57	
Benzo(a)anthracene	< 0.0280	1.67	1.50	90	69-106	mg/kg	08/24/11 12:57	
Benzo(a)pyrene	< 0.0250	1.67	1.41	84	58-111	mg/kg	08/24/11 12:57	
Benzo(b)fluoranthene	<0.0200	1.67	1.26	75	43-133	mg/kg	08/24/11 12:57	
Benzo(g,h,i)perylene	< 0.0270	1.67	1,59	95	52-131	mg/kg	08/24/11 12:57	
Benzo(k)fluoranthene	<0,0330	1.67	1.52	91	45-121	mg/kg	08/24/11 12:57	
Chrysene	<0,0230	1.67	1.49	89	60-110	mg/kg	08/24/11 12:57	
Dibenz(a,h)anthracene	< 0.0270	1.67	1.48	89	54-130	mg/kg	08/24/11 12:57	
Fluoranthene	<0.0380	1.67	1.50	90	65-112	mg/kg	08/24/11 12:57	
Fluorene	< 0.0230	1.67	1.43	86	63-107	mg/kg	08/24/11 12:57	
2-Methylnaphthalene	< 0.0280	1.67	1.29	77	62-97	mg/kg	08/24/11 12:57	
I-Methylnaphthalene	< 0.0270	1.67	1.32	79	62-96	mg/kg	08/24/11 12:57	
Naphthalene	<0,0210	1.67	1.28	77	63-102	mg/kg	08/24/11 12:57	
Phenanthrene	< 0.0320	1.67	1.40	84	66-107	mg/kg	08/24/11 12:57	
Pyrene	< 0.0330	1.67	1.43	86	67-110	mg/kg	08/24/1  12:57	

Analytical Method: PAHs by SW846 8270C

< 0.0340

1.67

Seq Number: 867151

Indeno(1,2,3-c,d)Pyrene

Parent Sample Id: 425578-002 Matrix: Soil

88

1.47

MS Sample Id: 425578-002 S

47-137

Prep Method: SW3550

mg/kg

Date Prep: 08/23/2011 MSD Sample Id: 425578-002 SD

08/24/11 12:57

Parameter	Parent Result	Spike Amount	MS Result	MS %Rec	MSD Result	MSD %Rec	Limits	%RPD	RPD Llmit	Units	Analysis Date	Flag
Acenaphthene	<0.0251	1.9	1.31	69	1.33	70	46-108	2	20	nig/kg	08/24/11 20:22	
Acenaphthylene	< 0.0342	1.9	1.41	74	1,46	77	45-112	3	20	mg/kg	08/24/11 20:22	
Anthracene	<0.0400	1.9	1.37	72	1.44	76	46-108	5	20	mg/kg	08/24/11 20:22	
Benzo(a)anthracene	< 0.0320	1,9	1.54	81	1.64	86	47-115	6	20	mg/kg	08/24/11 20:22	
Benzo(a)pyrene	< 0.0285	1.9	1.46	77	1,55	82	44-115	6	20	mg/kg	08/24/11 20:22	
Benzo(b)fluoranthene	< 0.0228	1.9	1.25	66	1.37	72	49-109	9	20	mg/kg	08/24/11 20:22	
Benzo(g,h,i)perylene	<0.0308	1.9	1.56	82	1.64	86	49-110	5	20	mg/kg	08/24/11 20:22	
Benzo(k)fluoranthene	<0.0377	1.9	1.62	85	1.69	89	18-142	4	20	mg/kg	08/24/11 20:22	
Chrysene	< 0.0263	1.9	1.48	78	1.59	84	51-123	7	20	mg/kg	08/24/11 20:22	
Dibenz(a,h)anthracene	< 0.0308	1.9	1.53	81	1.58	83	48-113	3	20	mg/kg	08/24/11 20:22	
Fluoranthene	< 0.0434	1.9	1.54	81	1.63	86	47-116	6	20	mg/kg	08/24/11 20:22	
Fluorene	<0.0263	1.9	1.43	75	1.47	77	48-108	3	20	mg/kg	08/24/11 20:22	
2-Methylnaphthalene	< 0.0320	1.9	1.31	69	1.26	66	47-99	4	20	mg/kg	08/24/11 20:22	
1-Methylnaphthalene	< 0.0308	1.9	1.30	68	1.27	67	47-93	2	20	mg/kg	08/24/11 20;22	
Naphthalene	<0.0240	1.9	1.27	67	1.23 '	65	45-104	3	20	mg/kg	08/24/11 20:22	
Phenanthrene	< 0.0365	1.9	1.43	75	1.49	78	47-113	4	20	mg/kg	08/24/11 20:22	
Pyrene	< 0.0377	1.9	1.44	76	1.55	82	49-104	7	20	mg/kg	08/24/11 20:22	
Indeno(1,2,3-c,d)Pyrene	<0.0388	1.9	1.46	77	1.55	82	50-109	6	30	mg/kg	08/24/11 20:22	



Parameter

Percent Moisture

Parent

Result

2.05



#### Handex of Delray Beach, Delray Beach, FL

### Moped Hospital

Analytical Method; Seq Number: MB Sample Id:	TPH by FLPRO 867090 609667-1-BLK			Matrix: nple Id:	Solid 609667-1-	-BKS		Pr	ep Metho Date Pro		3550 3/2011	
Parameter	MB Result	Spike Amount	LCS Result	LCS %Rec			Limits			Units	Analysis Date	Flag
FL-PRO	<2.90	56.5	82.8	147			62-204			mg/kg	08/23/11 21:39	
Analytical Method: Seq Number: Parent Sample Id:	TPH by FLPRO 867090 425526-001			Matrix:	Soil 425526-0	01 S			ep Metho Date Pro D Sample	ep: 08/2	3550 3/2011 526-001 SD	
Parameter	Parent Result	Spike Amount	MS Result	MS %Rec	MSD Result	MSD %Rec	Limits	%RPD	RPD Limit	Unlis	Analysis Date	Flag
FL-PRO	<3.49	67.9	77.6	114	91.6	135	62-204	17	25	mg/kg	08/23/11 22:15	
Analytical Method: Seq Number: Parent Sample Id:	Percent Moisture 866890 425523-001			Matrix:	Sludge			M	D Sample	e Id: 425:	523-001 D	
Parameter	Parent Result				MD Result			%RPD	RPD Limit	Units	Analysis Date	Flag
Percent Moisture	12.9				12,7			2	20	%	08/19/11 08:49	
Analytical Method: Seq Number: Parent Sample Id:	Percent Moisture 866890 425518-001			Matrix:	Soil			M	D Sample	e Id: 425:	518-001 D	

MD

1.95

Result

%RPD RPD

Limit

20

Analysis

Date

08/19/11 08:49

Flag

Units

%

Handex Consulting & Remediation	Handex 6 Digit Location Code / Site ID		128090				ノザノ	,			Γ
ONSULTING					Chain	Chain of Custody Record	Record		Page: 1	of: 1	
	& REMET	NOTTAIL	•		S	Preservatives (see codes)	See codes)		Laboratory: Pace Analytical Address:	alytical	
430 S, Congress Ave Delray Beach	. 2	33445				Analyses Requested	adriested			Terrence Anderson	
Fax:	ું હું	3707							ry Facil		
Sampled by [Print Name(s)]/Application		andia,	HCR		) ) ) ) ) ) ) ) ) ) ) ) ) ) ) ) ) ) )	(77) (77)			Project Name: Sampling QAP No.:	Moped Hospite!	
)/3	0	IA.			aHAq	'ਤੇ <i>ਹ</i>			Approval Date: TAT	STANDARD	-T
	P	Col. Method (see codes)	Matrix (		ถ	105			Other: Remarks	Lab. No.	ن و
	1-1	o	260	Ш	×						
	2802	\$	کا	S	×						Т
-					<b>4</b>	× >	-		できている。		T
-					*	( ×	-				Γ
											7
1					†	-					T
				$\dagger$	-	-	-  -  -				Т
			-								П
				-							
											Τ
										-	$\top$
						-					Т
											П
Details			<b>西班牙里</b>	0	1	otal Number of C	ontainers			_	T
		Rem No.	Relinquishe	d by/Affillatic		Date	l I		Accepted by/Affillation	Н	
Ma			E. (O.	11/ 11/4	7	11-7-11	U,4	100	6- 10ase		g
				`			·				
ടച്ചിട്ട to ret@handexmall.co	E										
Julio Michel					+			+			Ŧ
FDEP					_						Γ
int #		Lab Comme	割		Ī		2 2	duced	NJ Data De	Iverable info	Γ-
		Seal #	Preserve	Where Applica			3 3	_		ercial "A"	
1				ర్				<u>-</u>	Comir	ercial "B"	
			Temperatur		<u></u>			Jeiíverable	State	Forms	
- 1					- 1		Ber	(Specify)			
	- 1	SE a Sedimen		P = SQ	SW =	uriace Water	6	Λ ≈ M	Vater (Blanks)	O = Other	7
		E ice Only		= Nitric Acid +		► Phosphoric Acid	S = Sut	Jric Acid + Ice	M = Methanol	0 = 05er	Т
1	l	1935		Founding						O II O II O	٦
	Return	Sampled   Sampled   Date   Time   PS-2   P	Sampled   Sampled   Date   Time   PS-2   P	Sampled   Col. Method   Mar     Date   Time   (see codes) (see codes)   Structure     Structure   Structure   Structure   Structure     Structure   Structure   Structure   Structure   Structure     Structure	Sampled   Col. Method   Matrix   Number of	Sampled   Col. Method   Matrix   Number of   Early   Sampled   Col. Method   Matrix   Number of   Early   See codes) (see codes) (see codes)   Containers   X	Sampled   Col. Method   Matrix   Number of   East   Col. Method   Matrix   Number of   East   Col. Method   Col. Method   Matrix   Number of   East   Col. Method   East   Col. Method   East   East   Col. Method   Sampled   Col. Method   Matrix   Number of   Edge   Parameter   Sampled   Col. Method   Matrix   Number of   E. A.   X   X   X   X   X   X   X   X   X	Sample   Co. 11   Co. 11   Co. 12   C	CATOLOGY   Continuency   Catology   Continuency   Catology   Cat		

<u> </u>	24 - <u>2000/2008</u> 575527557522 - 2000/2002/2002/2002/2002/2002/2002/
Sample Condition Upon Recei	ipt Form (SCUR) Table Number:
Pace Analytical Client Name: Hand	dex Project # 424485 425485
ourler: Ted Ex UPS USPS Clent Commercia	ial Pace Other
racking # 8356 6484 6133	•
custody Seal on Cooler/Box Present:  yes  no Sea	als inlact: Lives □no Date and Initials of person examining
acking Material: 🔲 Bubble Wrap 🏻 Bubble Bags 🔲 None	Othercontents:
	/e) Blue None
Cooler Temperature C 2. 7 (Visual)(Correction	(Temp should be above freezing to 0°-6°C). If below 0°C, then on Factor)(Actual) was sample frozen?
	□Yes □No
Receipt of samples satisfactory:	Rush TAT requested on COC:
f yes, then all conditions below were met:	If no, then mark box & describe issue (use comments area if necessary):
Chain of Custody Present	
Chain of Custody Filled Out	
Relinquished Signature & Sampler Name COC Samples Arrived within Hold Time	
Sufficient Volume	
Correct Containers Used	
Containers Intact	
Sample Labels match COC (sample IDs & date/time of collection)	П
	No Labels: No Time/Date on Labels:
U) containers needing preservation are found to be in	THE EBOOK. CO. THE THIRD DO NOT KNOW.
compliance with EPA recommendation. No Headspace In VOA Vials ( >6mm):	
AO LIESUS PISOS ILLA ACIA AISIS ( SUITITI).	
Client Notification/ Resolution:	
	ete/fime:
Comments/ Resolution (use back for additional comments):	
	Date:
Project Manager Review;	Date.
Finished Product	Information Only
F.P. Sample ID:	Size & Qty of Bottles Received
Production Code:	x 5 Gal
	x 1 Gal
Date/Time Opened:	x 1 Liter x 500 mL
Number of Unoponed Bottles Remaining:	x 250 mL x Other;
Extra Sample in Shed: Yes No	



## **XENCO Laboratories**

### Prelogin/Nonconformance Report- Sample Log-In

Client: Pace Analytical - Boca Raton, FL

Date/ Time Received: 08/18/2011 11:00:00 AM

Work Order #: 425485

Acceptable Temperature Range: 0 - 6 degC Air and Metal samples Acceptable Range: Ambient

Temperature Measuring device used:

	Sample Receipt Check	clist Comments
#1 *Temperature of cooler(s)?		2.4
#2 *Shipping container in good condit	ion?	Yes
#3 *Samples received on ice?		Yes
#4 *Custody Seals intact on shipping	container/ cooler?	Yes
#5 Custody Seals intact on sample bo	ottles/ container?	Yes
#6 *Custody Seals Signed and dated	for Containers/coolers	Yes
#7 *Chain of Custody present?		Yes
#8 Sample instructions complete on 0	Chain of Custody?	Yes
#9 Any missing/extra samples?		Yes
#10 Chain of Custody signed when re	linquished/ received?	Yes
#11 Chain of Custody agrees with sar	nple label(s)?	Yes
#12 Container label(s) legible and Inta	ict?	Yes
#13 Sample matrix/ properties agree v	with Chain of Custody?	Yes
#14 Samples in proper container/ bott	le?	Yes
#15 Samples properly preserved?		Yes
#16 Sample container(s) intact?		Yes
#17 Sufficient sample amount for indi	cated test(s)?	Yes
#18 All samples received within hold t	ime?	Yes
#19 Subcontract of sample(s)?		Yes
#20 VOC samples have zero headspa	ce (less than 1/4 inch bubble)?	Yes
#21 <2 for all samples preserved with	HNO3,HCL, H2SO4?	Yes
#22 >10 for all samples preserved with	h NaAsO2+NaOH, ZnAc+NaOH	l? Yes
* Must be completed for after-hours do		cing in the refrigerator
Analyst: PH	Device/Lot#	
NonConformance:		
Corrective Action Taken:		
	•	
	Nonconformance Docur	mentation
Contact:	Contacted by :	DateTime :
Checklist completed by:	Robert Khusalnov	Date: <u>08/18/2011</u>
Checklist reviewed by:	Robert Khusalnov	Date: 08/18/2011

# **Analytical Report 425640**

## for Handex of Delray Beach

Project Manager: JULIO MICHEL

Moped Hospital

26-SEP-11

Collected By: Client

Pace Analytical

3231 NW 7th Avenue, Boca Raton, FL 33431 Ph:(561) 447-7373 Fax:(561) 447-6136

Boca Raton (EPA Lab Code: FL01273): Florida(E86240),South Carolina(96031001), Louisiana(04154), Georgia(917) North Carolina(444), Texas(T104704468-TX), Illinois(002295), Florida(E86349) Pace Analytical

26-SEP-11

Project Manager: JULIO MICHEL Handex of Delray Beach 430 South Congress Avenue Suite 1D Delray Beach, FL 33445

Reference: PACE Report No: 425640

Moped Hospital Project Address:

#### JULIO MICHEL:

We are reporting to you the results of the analyses performed on the samples received under the project name referenced above and identified with the PACE Report Number 425640. All results being reported under this Report Number apply to the samples analyzed and properly identified with a Laboratory ID number. Subcontracted analyses are identified in this report with either the NELAC certification number of the subcontract lab in the analyst ID field, or the complete subcontracted report attached to this report.

Unless otherwise noted in a Case Narrative, all data reported in this Analytical Report are in compliance with NELAC standards. Estimation of data uncertainty for this report is found in the quality control section of this report unless otherwise noted. Should insufficient sample be provided to the laboratory to meet the method and NELAC Matrix Duplicate and Matrix Spike requirements, then the data will be analyzed, evaluated and reported using all other available quality control measures.

The validity and integrity of this report will remain intact as long as it is accompanied by this letter and reproduced in full, unless written approval is granted by PACE Analytical Services. This report will be filed for at least 5 years in our archives after which time it will be destroyed without further notice, unless otherwise arranged with you. The samples received, and described as recorded in Report No. 425640 will be filed for 60 days, and after that time they will be properly disposed without further notice, unless otherwise arranged with you. We reserve the right to return to you any unused samples, extracts or solutions related to them if we consider so necessary (e.g., samples identified as hazardous waste, sample sizes exceeding analytical standard practices, controlled substances under regulated protocols, etc).

We thank you for selecting PACE Analytical Services to serve your analytical needs. If you have any questions concerning this report, please feel free to contact us at any time.

Respectfully

Terrence Anderson

Office Manager



## Sample Cross Reference 425640

## Handex of Delray Beach, Delray Beach, FL

#### Moped Hospital

Sample Id	Matrix	Date Collected	Sample Depth	Lab Sample Id
MW-1	W	08-19-11 09:36		425640-001
MW-2	W	08-19-11 10:31		425640-002
MW-3	W	08-19-11 11:38		425640-003
MW-4	W	08-19-11 12:34		425640-004
MW-A	W	08-19-11 01:32		425640-005
Trip Blank	W	08-19-11 00:00		425640-006

# Pace Analytical\*

## Certificate of Analytical Results 425640

#### Handex of Delray Beach, Delray Beach, FL

Moped Hospital

Sample Id: MW-1		Matri	x: Ground			ate Received: Au	g-22-11 1	
Lab Sample Id: 42564	0-001	Date Collecte	d: Aug-19-1	11 09:36				
Analytical Method:	EDB / DBCP by SW-846 80	011			]	Prep Method: EX	T_8011	
Tech:	BRL					% Moisture:		
Analyst:	BRL	Da	te Pren: A	ug-29-11 00:	00			
Seq Number:						SUB: E83079		
Parameter	Cas Number	Result	PQL	MDL	Unlis	Analysis Date	Flag	Di
1,2-Dibromoethane	106-93-4	U	0.010	0.0063	ng/L	09/04/11 04:55	U	
Analytical Method:	ICP Metals by SW846 6010	В				Prep Method: SW	/3010A	
Tech:	IST					% Moisture:		
Analyst:	IST	Da	te Prens A	ug-26-11 10:	12			
Seg Number:		Du	te ricp. 11	ug-20-11 10,	12	SUB: E83079		
<del></del>	00,270					30D. E03079		
Parameter	Cas Number	Result	PQL	MDL	Units	Analysis Date	Flag	D
Lead	7439-92-I	30.8	10.0	5.00	ug/L	08/26/11 03:44		
Analytical Method:	PAHs by SW846 8270C					Prep Method: SW	/3510C	
Tech:	HEA					% Moisture:		
Analyst:	BAT	Da	te Pren: A:	ug-23-11 08:	00			
Seq Number:		-	to I I of					
Parameter	Cas Number	Result	PQL	MDL	Units	Analysis Date	Flag	Di
1-Methylnaphthalene +	90-12-0	41.8	20.0	0.522	ug/L	08/25/11 10:32		2
2-Methylnaphthalene	91-57-6	56.8	20.0	0.604	ug/L	08/25/11 10:32		2
Accnaphthene	83-32-9	6.78	1.00	0.0270	ug/L	08/23/11 20:50		
Acenaphthylene	208-96-8	U	1.00	0.0264	ug/L	08/23/11 20:50	U	
Anthracene	120-12-7	0.891	1.00	0.00560	ug/L	08/23/11 20:50	I	
Benzo(a)anthracene	56-55-3	0.0630	0.100	0.0113	ug/L	08/23/11 20:50	1	
Benzo(a)pyrene	50-32-8	U	0.100	0.0133	ug/L	08/23/11 20:50	U	
Benzo(b)fluoranthene	205-99-2	U	0.100	0.0154	ug/L	08/23/11 20:50	U	
Benzo(g,h,i)perylene	191-24-2	U	0.100	0.0142	ug/L	08/23/11 20:50	U	
Benzo(k)fluoranthene	207-08-9	U	0.100	0.0116	ug/L	08/23/11 20:50	U	
Chrysene	218-01-9	U	0.100	0.0165	ug/L	08/23/11 20:50	υ	

Project: Florida Standard List of Methods

Dibenz(a,h)anthracene

Indeno(1,2,3-c,d)Pyrenc

Fluoranthene

Naphthalene

Phenanthrene

Fluorene

Pyrene

53-70-3

206-44-0

86-73-7

193-39-5

91-20-3

85-01-8

129-00-0

U

U

0.509

6.29

202

7.84

0.641

0.200

1.00

1.00

0.100

20.0

1.00

0.100

0.00560

0.00780

0.0112

0.0107

0.688

0.0136

0.00840

ug/L

ug/L

ug/L

ug/L

ug/L

ug/L

ug/L

08/23/11 20:50

08/23/11 20:50

08/23/11 20:50

08/23/11 20:50

08/25/11 10:32

08/23/11 20:50

08/23/11 20:50

U

I

U

I

1

I

1

20

I



#### Handex of Delray Beach, Delray Beach, FL

Moped Hospital

Sample Id: MW-1

Matrix: Ground Water

Date Received: Aug-22-11 17:45

Lab Sample Id: 425640-001

Date Collected: Aug-19-11 09:36

Analytical Method: TPH by FLPRO

Prep Method: SW3510C

Tech: HEE

% Moisture:

Analyst: JEZ

Seq Number: 867081

Date Prep: Aug-23-11 09:00

Parameter FL-PRO

Cas Number

FL-PRO

Result PQL 1.17 0.694 MDL 0.153

Units mg/L

Analysis Date 08/24/11 13:50

Flag Dil

# Pace Analytical\*

## Certificate of Analytical Results 425640

#### Handex of Delray Beach, Delray Beach, FL

Moped Hospital

Sample Id: MW-1

Matrix: Ground Water

Date Received: Aug-22-11 17:45

Lab Sample Id: 425640-001

Date Collected: Aug-19-11 09:36

Analytical Method: VOA PP List by SW-846 8260BPP

Tech: SUB

% Moisture:

Analyst: SUB

Seq Number: 868	3247					SUB: E83079		
Parameter	Cas Number	Result	PQL	MDL	Units	Analysis Date	Flag	Đil
1,1,1-Trichloroethane	71-55-6	U	1.00	0.500	ug/L	08/28/11 15:24	U	1
1,1,2,2-Tetrachloroethane	79-34-5	U	0.500	0.120	ug/L	08/28/11 15:24	U	1
1,1,2-Trichloroethane	79-00-5	υ	1.00	0.500	ug/L	08/28/11 15:24	U	1
1,1-Dichloroethane	75-34-3	U	1.00	0.500	ug/L	08/28/11 15:24	U	1
I, I-Dichloroethene	75-35-4	υ	1.00	0.500	ug/L	08/28/11 15:24	U	1
1,2-Dichloroethane	107-06-2	υ	1.00	0.500	ug/L	08/28/11 15:24	U	- 1
1,2-Dichloropropane	78-87-5	U	1.00	0.500	ug/L	08/28/11 15:24	U	1
2-Chloroethyl Vinyl Ether	110-75-8	U	1.00	0.500	ug/L	08/28/11 15:24	U	1
Açrolein	107-02-8	υ	20.0	10.0	ug/L	08/28/11 15:24	U	- 1
Acrylonitrile	107-13-1	U	10.0	5.00	ug/L	08/28/11 15:24	U	1
Benzene	71-43-2	854	1.00	0,500	ug/L	08/28/11 15:24		10
Bromodichloromethane	75-27-4	U	0.600	0.270	ug/L	08/28/11 15:24	U	- 1
Bromoform	75-25-2	U	1.00	0.500	ug/L	08/28/11 15:24	Ū	1
Methyl bromide	74-83-9	U	1.00	0.500	ug/L	08/28/11 15:24	U	1
Carbon Tetrachloride	56-23-5	υ	1.00	0.500	ug/L	08/28/11 15:24	U	1
Chlorobenzene	108-90-7	U	1.00	0.500	ug/L	08/28/11 15:24	U	1
Chloroethane	75-00-3	U	1.00	0.500	ug/L	08/28/11 15:24	U	1
Chloroform	67-66-3	U	1.00	0.500	ug/L	08/28/11 15:24	U	1
Methyl Chloride	74-87-3	υ	1.00	0.620	ug/L	08/28/11 15:24	U	1
cis-1,3-Dichloropropene	1 <b>0</b> 061-01-5	U	0.500	0.250	ug/L	08/28/11 15:24	U	1
Dibromochloromethane	124-48-1	U	0.500	0.260	ug/L	08/28/11 15:24	U	1
Ethylbenzene	100-41-4	48.3	1.00	0.500	ug/L	08/28/11 15:24		1
Methylene Chloride	75-09-2	151	5.00	2,50	ug/L	08/28/11 15:24		1
MTBE	1634-04-4	U	1.00	0.500	ng/L	08/28/11 15:24	U	1
Tetrachloroethylene	127-18-4	U	1.00	0.500	ug/L	08/28/11 15:24	U	1
Toluene	108-88-3	18.3	1.00	0.500	ug/L	08/28/11 15:24		1
Total Xylenes	1330-20-7	170	1.0	0.50	ug/L	08/28/11 15:24		1
trans-1,2-dichloroethylenc	156-60-5	U	1.00	0.500	ug/L	08/28/11 15:24	U	1
trans-1,3-dichloropropene	1 <b>0</b> 061-02-6	υ	0.500	0.250	ug/L	08/28/11 15:24	U	ı
Trichloroethylene	7 <b>9-</b> 01-6	U	1.00	0.500	ug/L	08/28/11 15:24	U	1
Trichlorofluoromethane	75-69-4	υ	1.00	0.500	ug/L	08/28/11 15:24	U	1
Vinyl Chloride	75-01-4	U	1.00	0.500	ug/L	08/28/11 15:24	U	1

# Pace Analytical\*

#### Certificate of Analytical Results 425640

#### Handex of Delray Beach, Delray Beach, FL

Moped Hospital

Sample Id: MW-2 Matrix: Ground Water Date Received: Aug-22-11 17:45

Lab Sample Id: 425640-002 Date Collected: Aug-19-11 10:31

Analytical Method: EDB / DBCP by SW-846 8011 Prep Method: EXT\_8011

Tech: BRL % Molsture:

Analyst: BRL Date Prep: Aug-29-11 00:00

**Seq Number:** 867763 SUB: E83079

Flag DII Parameter Cas Number Result PQL MDL Units **Analysis Date** 0,0063 U 106-93-4 U 0.010 ug/L 09/04/11 04:55 1,2-Dibromoethane

Analytical Method: ICP Metals by SW846 6010B Prep Method: SW3010A

Tech: IST % Moisture:

Analyst: IST Date Prep: Aug-26-11 10:12

Seq Number: 867298 SUB: E83079

Parameter Units **Analysis Date** Flag Dil Cas Number Result PQL MDL Lead 7439-92-I 23.1 10.0 5.00 ug/L 08/26/11 03:49

Analytical Method: PAHs by SW846 8270C Prep Method: SW3510C

Tech: HEA % Moisture:

Analyst: BAT Date Prep: Aug-23-11 08:00 Seq Number: 867103

DII Parameter Units Analysis Date Flag Cas Number -Result PQL MDL 08/25/11 10:49 20 1-Methylnaphthalene + 90-12-0 37.9 20.0 0.522 ug/L 2-Methylnaphthalene 20.0 0.604 08/25/11 10:49 91-57-6 61.7 ug/L

20 08/23/11 21:08 1 Acenaphthene 83-32-9 10.0 1.00 0.0270 ug/L 08/23/11 21:08 U 1 0.0264 Acenaphthylene 208-96-8 U 1.00 ug/L 08/23/11 21:08 0.00560 Anthracene 120-12-7 1.61 1.00 ug/L 08/23/11 21:08 I 56-55-3 0.0990 0.100 0.0113 Benzo(a)anthracene ug/L 0.100 0.0133 08/23/11 21:08 U 1 Benzo(a)pyrene 50-32-8 U ug/L 08/23/11 21:08 U Benzo(b)fluoranthene 205-99-2 U 0.100 0,0154 ug/L 08/23/11 21:08 U U 0.100 0.0142 Benzo(g,h,i)perylene 191-24-2 ug/L 08/23/11 21:08 U U 0.100 0.0116 Benzo(k)fluoranthene 207-08-9 ug/L 08/23/11 21:08 U U 0.100 0.0165 Chrysene 218-01-9 ug/L U 0.200 0.00560 08/23/11 21:08 U Dibenz(a,h)anthracene 53-70-3 ug/L Fluoranthene 206-44-0 2.03 1.00 0.00780 ug/L 08/23/11 21:08 08/23/11 21:08 Fluorene 86-73-7 9.19 1.00 0.0112 ug/L 08/23/11 21:08 U L 0.0107 Indeno(1,2,3-c,d)Pyrene 193-39-5 U 0.100 ug/L 08/25/11 10:49 20 Naphthalene 178 20.0 0.688 ug/L 91-20-3 08/23/11 21:08 1 85-01-8 1.00 0.0136 ug/L Phenanthrene 11,3 0.958 0.100 0.00840 08/23/11 21:08 1 129-00-0 ug/L Pyrene



## Handex of Delray Beach, Delray Beach, FL

Moped Hospital

PQL

0.680

Sample Id: MW-2 Matrix: Ground Water

Lab Sample Id: 425640-002 Date Collected: Aug-19-11 10:31 Date Received: Aug-22-11 17:45

Analytical Method: TPH by FLPRO

Prep Method: SW3510C

Tech: HEE

% Moisture:

Analyst: JEZ

Seq Number: 867081

Date Prep: Aug-23-11 09:00

Parameter FL-PRO

Cas Number

FL-PRO

Result 1.08 MDL 0.150

Units mg/L

**Analysis Date** 08/24/11 14:26

Flag DII

# Face Analytical\*

## Certificate of Analytical Results 425640

#### Handex of Delray Beach, Delray Beach, FL

Moped Hospital

Sample Id: MW-2

Matrix: Ground Water

Date Received: Aug-22-11 17:45

Lab Sample Id: 425640-002

Date Collected: Aug-19-11 10:31

Analytical Method: VOA PP List by SW-846 8260BPP

% Moisture:

Tech: SUB Analyst: SUB

Seq Number: 868	247					SUB: E83079		
Parameter	Cas Number	Result	PQL	MDL	Units	Analysis Date	Flag	DH
1,1,1-Trichloroethane	71-55-6	U	1.00	0.500	ug/L	08/28/11 15:48	U	1
1,1,2,2-Tetrachloroethane	79-34-5	U	0.500	0.120	ug/L	08/28/11 15:48	U	1
1,1,2-Trichloroethane	79-00-5	U	1.00	0.500	ug/L	08/28/11 15:48	U	1
1,1-Dichloroethane	75-34-3	U	1.00	0.500	ug/L	08/28/11 15:48	U	1
1,1-Dichloroethene	75-35-4	U	1.00	0.500	ug/L	08/28/11 15:48	U	1
1,2-Dichloroethane	107-06-2	U	1.00	0.500	ug/L	08/28/11 15:48	U	· 1
1,2-Dichloropropane	78-87-5	U	1.00	0.500	ug/L	08/28/11 15:48	U	1
2-Chloroethyl Vinyl Ether	110-75-8	U	1.00	0.500	ug/L	08/28/11 15:48	U	1
Acrolein	107-02-8	U	20.0	10,0	ug/L	08/28/11 15:48	U	- 1
Acrylonitrile	107-13-1	บ	10.0	5.00	ug/L	08/28/11 15:48	U	1
Benzenc	71-43-2	29.8	1.00	0.500	ug/L	08/28/11 15:48		ı
Bromodichloromethane	75-27-4	U	0.600	0.270	ug/L	08/28/11 15:48	U	1
Bromoform	75-25-2	U	1.00	0.500	ug/L	08/28/11 15:48	U	1
Methyl bromide	74-83-9	U	1,00	0.500	ug/L	08/28/11 15:48	U	l
Carbon Tetrachloride	56-23-5	U	1.00	0.500	ug/L	08/28/11 15:48	U	l
Chlorobenzene	108-90-7	υ	1.00	0.500	ug/L	08/28/11 15:48	U	I
Chloroethane	75-00-3	υ	1.00	0.500	ug/L	08/28/11 15:48	U	1
Chloroform	67-66-3	U	1.00	0.500	ug/L	08/28/11 15:48	U	i
Methyl Chloride	74-87-3	U	1.00	0,620	ug/L	08/28/11 15:48	U	- 1
cis-1,3-Dichloropropene	10061-01-5	U	0.500	0.250	ug/L	08/28/11 15:48	U	1
Dibromochloromethane	124-48-I	U	0.500	0.260	ug/L	08/28/11 15:48	U	1
Ethylbenzene	100-41-4	5.30	1.00	0.500	ug/L	08/28/11 15:48		1
Methylene Chloride	75-09-2	U	5.00	2.50	ug/L	08/28/11 15:48	U	1
МТВЕ	1634-04-4	U	1.00	0.500	ug/L	08/28/11 15:48	U	1
Tetrachloroethylene	127-18-4	บ	1.00	0.500	ug/L	08/28/11 15:48	U	1
Toluene	108-88-3	υ	1.00	0.500	ug/L	08/28/11 15:48	U	1
Total Xylenes	1330-20-7	4.6	1.0	0.50	ug/L	08/28/11 15:48		1
trans-1,2-dichloroethylene	156-60-5	υ	1.00	0.500	ug/L	08/28/11 15:48	U	1
trans-1,3-dichloropropene	10061-02-6	U	0.500	0.250	ug/L	08/28/11 15:48	U	1
Trichloroethylene	79-01-6	Ū	1.00	0.500	ug/L	08/28/11 15:48	U	1
Trichlorofluoromethane	75-69-4	Ū	1,00	0,500	ug/L	08/28/11 15:48	U	1
Vinyl Chloride	75-01-4	U	1.00	0,500	ug/L	08/28/11 15:48	U	ı

# Pace Analytical\*

#### Certificate of Analytical Results 425640

THE CAR STATE STATES OF THE PARTY OF THE PAR

#### Handex of Delray Beach, Delray Beach, FL

Moped Hospital

Sample Id: MW-3 Matrix: Ground Water Date Received: Aug-22-11 17:45

Lab Sample Id: 425640-003 Date Collected: Aug-19-11 11:38

Analytical Method: BTEX by SW8260B

Tech: SUB

Analyst: SUB

Scq Number: 868247

% Moisture:

SUB: E83079

Parameter Units Analysis Date Flag Dii Cas Number Result POL MDL ug/L 08/28/11 16:12 Benzene 71-43-2 33,8 1.00 0.500 1 Ethylbenzene 08/28/11 16:12 100-41-4 1.00 0.500 92.4 ug/L 1 m,p-Xylenes 179601-23-1 1.00 0.500 08/28/11 16:12 44.2 ug/L MTBE 08/28/11 16:12 1634-04-4 U 1.00 0.500 ug/L П 1 08/28/11 16:12 o-Xylene U 1.00 0.500 u 1 95-47-6 ug/L Tolucne 108-88-3 1.00 0.500 08/28/11 16:12 1 10,6 ug/L Total Xylenes 08/28/11 16:12 1330-20-7 0.50 1 44 1.0 ug/L Total BTEX 180 1.0 0.50 ug/L 08/28/11 16:12 1

Analytical Method: PAHs by SW846 8270C

Tech: HEA

HEA

Analyst: BAT

Prep Method: SW3510C

% Moisture:

Date Prep: Aug-23-11 08:00

Seq Number: 867103 Parameter Units **Analysis Date** Flag DII Cas Number Result PQL MDL 1-Methylnaphthalene + 90-12-0 107 100 2.61 ug/L 08/25/11 11:07 100 91-57-6 ug/L 08/25/11 11:07 100 2-Methylnaphthalenc 112 100 3.02 Acenaphthene 83-32-9 31.0 100 2.70 ug/L 08/25/11 11:07 Ī 100 Acenaphthylene 1.00 0.0264 ug/L 08/23/11 21:26 U 208-96-8 U 1 ug/L 1.00 0.00560 08/23/11 21:26 Anthracene 120-12-7 3.68 1 0.0113 0.100 ug/L 08/23/11 21:26 Benzo(a)anthracene 56-55-3 0.457 1 0.0133 08/23/11 21:26 1 50-32-8 0.0960 0.100 Benzo(a)pyrene ug/L 1 Benzo(b)fluoranthene 205-99-2 0.100 0.0154 ug/L 08/23/11 21:26 0.125 1 08/23/11 21:26 Benzo(g,h,i)perylene 191-24-2 0.0370 0.100 0.0142 ug/L I 1 Benzo(k)fluoranthenc 0.0116 ug/L 08/23/11 21:26 207-08-9 0.109 0.100 1 ug/L 08/23/11 21:26 Chrysene 0.386 0.100 0.0165 218-01-9 1 0.200 08/23/11 21:26 U Dibenz(a,h)anthracene 53-70-3 0,00560 ug/L 1 П Fluoranthene 206-44-0 4.81 1.00 0.00780 ug/L 08/23/11 21:26 1 ug/L Fluorene 86-73-7 23.0 100 1.12 08/25/11 11:07 I 100 ug/L 0.0300 0.100 0.0107 Indeno(1,2,3-c,d)Pyrene 193-39-5 08/23/11 21:26 1 100 Naphthalene 91-20-3 100 3,44 ug/L 08/25/11 11:07 816 Phenanthrene 100 85-01-8 23.2 100 1.36 ug/L 08/25/11 11:07 I 129-00-0 2.79 0.100 0.00840 ug/L 08/23/11 21:26 Pyrene 1



#### Handex of Delray Beach, Delray Beach, FL

Moped Hospital

Sample Id: MW-3

Matrix: Ground Water

Date Received: Aug-22-11 17:45

Lab Sample Id: 425640-003

Date Collected: Aug-19-11 11:38

Analytical Method: TPH by FLPRO

Prep Method: SW3510C

Tech: HEE

% Moisture:

Analyst: JEZ

Date Prep: Aug-23-11 09:00

Seq Number: 867081

0.680

Parameter FL-PRO

Cas Number

FL-PRO

Result PQL 2,67

MDL 0.150

Units mg/L

**Analysis Date** 08/24/11 15:01

Flag

Dil



#### Handex of Delray Beach, Delray Beach, FL

Moped Hospital

Sample Id: MW-4 Matrix: Ground Water Date Received: Aug-22-11 17:45

Lab Sample Id: 425640-004 Date Collected: Aug-19-11 12:34

Analytical Method: BTEX by SW8260B

Tech: SUB

Analyst: SUB

Seq Number: 868247 SUB: E83079

Parameter Analysis Date Flag D!I Cas Number Result PQL MDL Units 71-43-2 Benzene 269 1.00 0.500 ug/L 08/28/11 16:36 5 Ethylbenzene 100-41-4 30.6 1.00 0.500 ug/L 08/28/11 16:36 m,p-Xylenes 179601-23-1 2.00 1.00 0.500 08/28/11 16:36 ug/L MTBE 1634-04-4 U 1.00 0.500 08/28/11 16:36 ug/L o-Xylene 95-47-6 U 1.00 0.500 08/28/11 16:36 ug/L Toluene 108-88-3 U 1.00 0.500 ug/L 08/28/11 16:36 Total Xylenes 1330-20-7 2.0 1.0 0.50 08/28/11 16:36 ug/L Total BTEX 300 1.0 0.50 08/28/11 16:36 ug/L

Analytical Method: PAHs by SW846 8270C

Tech: HEA

Analyst: BAT

Date Prep: Aug-23-11 08:00

% Moisture:

Prep Method: SW3510C

% Moisture:

Seq Number: 867103

Parameter Cas Number Units Analysis Date Flag Dil Result PQL MDL . . 1-Methylnaphthalene + 90-12-0 94.9 50.0 1.31 ug/L 08/25/11 11:25 50 2-Methylnaphthalene 91-57-6 184 50,0 1.51 08/25/11 11:25 50 ug/L Accnaphthene 83-32-9 0.629 1.00 0.0270 08/23/11 21:44 ug/L Acenaphthylene 208-96-8 U 1.00 0.0264 08/23/11 21:44 U ug/L Anthracene 120-12-7 U 1.00 0.00560 ug/L 08/23/11 21:44 U Benzo(a)anthracene 56-55-3 U 0.1000.0113 ug/L 08/23/11 21:44 U Benzo(a)pyrene 50-32-8 U 0.1000.0133 08/23/11 21:44 U ug/L Benzo(b)fluoranthene 205-99-2 U 0.1000.0154 08/23/11 21:44 U ug/L Benzo(g,h,i)perylene 191-24-2 U 0.1000.0142 08/23/11 21:44 U ug/L Benzo(k)fluoranthene 207-08-9 U 0.100 0.0116 08/23/11 21:44 U ug/L Chrysene 218-01-9 U 0.1000.0165 ug/L 08/23/11 21:44 U Dibenz(a,h)anthracene 53-70-3 U 0.200 0.00560 08/23/11 21:44 U ug/L Fluoranthene 206-44-0 0.0900 1.00 0.00780 08/23/11 21:44 ug/L Fluorene 86-73-7 0.723 1.00 0.0112 08/23/11 21:44 ·I ug/L Indeno(1,2,3-c,d)Pyrene 193-39-5 U 0.100 0.0107 ug/L 08/23/11 21:44 U Naphthalene 91-20-3 438 50.0 1.72 ug/L 08/25/11 11:25 50 Phenanthrene 85-01-8 0.719 1.00 0.0136 ug/L 08/23/11 21:44 Ι Pyrene 129-00-0 0.0920 0.100 0.00840 ug/L 08/23/11 21:44



#### Handex of Delray Beach, Delray Beach, FL

Moped Hospital

Sample Id: MW-4

Matrix: Ground Water Date Received: Aug-22-11 17:45

Date Collected: Aug-19-11 12:34

Analytical Method: TPH by FLPRO Tech: HEE

Lab Sample Id: 425640-004

% Moisture:

Prep Method: SW3510C

Date Prep: Aug-23-11 09:00

Seq Number: 867081

Analyst: JEZ

Flag Dil Parameter Analysis Date Units Cas Number Result PQL MDL FL-PRO FL-PRO 2.39 0.680 0.150 mg/L 08/24/11 16:13

# , Pace Analyticai"

## Certificate of Analytical Results 425640

#### Handex of Delray Beach, Delray Beach, FL

Moped Hospital

Sample Id: MW-A

Matrix: Ground Water

Date Received: Aug-22-11 17:45

Lab Sample Id: 425640-005

Date Collected: Aug-19-11 01:32

Analytical Method: BTEX by SW8260B

Tech: SUB

% Moisture:

Analyst: SUB

Seq Number: 868247

SUB: E83079

						00B. B05077		
Parameter	Cas Number	Result	PQL	MDL	Units	Analysis Date	Flag	DII
Benzene	71-43-2	U	1.00	0.500	ug/L	08/28/11 16:59	U	1
Ethylbenzene	100-41-4	2.40	1.00	0.500	ug/L	08/28/11 16:59		- 1
m,p-Xylenes	179601-23-1	U	1.00	0.500	ug/L	08/28/11 16:59	Ų	1
MTBE	1634-04-4	U	1.00	0.500	ug/L	08/28/11 16:59	U	1
o-Xylene	95-47-6	U	1.00	0.500	ug/L	08/28/11 16:59	U	1
Toluene	108-88-3	U	1.00	0.500	ug/L	08/28/11 16:59	U	1
Total Xylenes	1330-20-7	U	1.0	0.50	ug/L	08/28/11 16:59	U	1
Total BTEX		2.4	1.0	0.50	ug/L	08/28/11 16:59		1

Analytical Method: PAHs by SW846 8270C

Tech: HEA

Prep Method: SW3510C

% Moisture:

Analyst: BAT

Date Prep: Aug-23-11 08:00

Seq Number: 867103

Parameter	Cas Number	Result	PQL	MDL	Units	Analysis Date	Flag	Dil
			-			•	B	21
1-Methylnaphthalene +	90-12-0	13.8	1.00	0.0261	ug/L	08/23/11 22:02		1
2-Methylnaphthalene	91-57-6	10.9	1.00	0.0302	ug/L	08/23/11 22:02		1
Acenaphthene	83-32-9	0.165	1.00	0.0270	ug/L	08/23/11 22:02	I	1
Acenaphthylene	208-96-8	U	1.00	0.0264	ug/L	08/23/11 22:02	U	1
Anthracene	120-12-7	U	1.00	0.00560	ug/L	08/23/11 22:02	U	1
Benzo(a)authracene	56-55-3	U	0.100	0.0113	ug/L	08/23/11 22:02	U	1
Benzo(a)pyrene	50-32-8	U	0.100	0,0133	ug/L	08/23/11 22:02	U	1
Benzo(b)fluoranthene	205-99-2	U	0.100	0.0154	ug/L	08/23/11 22:02	U	1
Benzo(g,h,i)perylene	191-24-2	U	0.100	0.0142	ug/L	08/23/11 22:02	U	1
Benzo(k)fluoranthene	207-08-9	υ	0.100	0.0116	ug/L	08/23/11 22:02	U	1
Chrysene	218-01-9	U	0.100	0.0165	ug/L	08/23/11 22:02	U	1
Dibenz(a,h)anthracene	53-70-3	U	0.200	0.00560	ug/L	08/23/11 22:02	U	1
Fluoranthene	206-44-0	0.0570	1.00	0.00780	ug/L	08/23/11 22:02	I	1
Fluorene	86-73-7	0.190	1.00	0.0112	ug/L	08/23/11 22:02	I	1
Indeno(1,2,3-c,d)Pyrene	193-39-5	U	0.100	0.0107	ug/L	08/23/11 22:02	U	i
Naphthalene	91-20-3	17.8	5.00	0.172	ug/L	08/25/11 11:42		5
Phenanthrene	85-01-8	0.217	1.00	0.0136	ug/L	08/23/11 22:02	I	- 1
Pyrene	129-00-0	0.0510	0.100	0.00840	ug/L	08/23/11 22:02	I	1



## Handex of Delray Beach, Delray Beach, FL

Moped Hospital

Sample Id: MW-A

Matrix: Ground Water

Date Received: Aug-22-11 17:45

Lab Sample Id: 425640-005

Date Collected: Aug-19-11 01:32

Analytical Method: TPH by FLPRO

Prep Method: SW3510C

% Moisture:

Tech: HEE

Analyst: JEZ

Date Prep: Aug-23-11 09:00

Seq Number: 867081

0.680

Parameter

Cas Number

Result PQL MDL 0.150 Units

Analysis Date

Flag

DII

1

FL-PRO

FL-PRO

0.534

mg/L

08/24/11 16:48

I

# Pace Analytical\*

### Certificate of Analytical Results 425640

#### Handex of Delray Beach, Delray Beach, FL

Moped Hospital

Sample Id: Trip Blank Matrix: Ground Water Date Received: Aug-22-11 17:45
Lab Sample Id: 425640-006 Date Collected: Aug-19-11 00:00

Analytical Method: EDB / DBCP by SW-846 8011 Prep Method: EXT\_8011

Tech: BRL % Moisture:

Analyst: BRL Date Prep: Aug-29-11 00:00

**Seq Number:** 867763 SUB: E83079

Parameter Flag Dil Units **Analysis Date** Cas Number Result POL MDL 1,2-Dibromoethane 106-93-4 0.010 0.0063 ug/L 09/04/11 04:55 U

Analytical Method: VOA PP List by SW-846 8260BPP

Tech: SUB % Moisture:

 Analyst:
 SUB

 Seq Number:
 868248

 SUB: E83079

Parameter	Cas Number	Result	PQI,	MDL	Units	Analysis Date	Flag	Dil
1,1,1-Trichloroethane	71-55-6	U	1.00	0.500	ug/L	08/29/11 11:08	U	1
1,1,2,2-Tetrachloroethane	79-34-5	U	0.500	0.120	ug/L	08/29/11 11:08	U	1
1,1,2-Trichloroethane	79-00-5	U	1.00	0.500	ug/L	08/29/11 11:08	U	1
1,1-Dichloroethane	75-34-3	U	1.00	0.500	ug/L	08/29/11 11:08	U	I
1,1-Dichloroethene	75-35-4	U	1.00	0.500	ug/L	08/29/11 11:08	U	1
1,2-Dichloroethane	107-06-2	U	1.00	0.500	ug/L	08/29/11 11:08	U	1
1,2-Dichloropropane	78-87-5	U	1.00	0.500	ug/L	08/29/11 11:08	U	1
2-Chloroethyl Vinyl Ether	110-75-8	U	1.00	0.500	ug/L	08/29/11 11:08	U	. 1
Acrolein	107-02-8	U	20.0	10.0	ug/L	08/29/11 11:08	U	1
Acrylonitrile	107-13-1	U	10.0	5.00	ug/L	08/29/11 11:08	U	1
Benzene	71-43-2	U	1.00	0.500	ug/L	08/29/11 11:08	U	1
Bromodichloromethane	75-27-4	U	0.600	0.270	ug/L	08/29/11 11:08	U	1
Bromoform	75-25-2	U	00.1	0.500	ug/L	08/29/11 11:08	U	1
Methyl bromide	74-83-9	U	1.00	0.500	ug/L	08/29/11 11:08	U	1
Carbon Tetrachloride	56-23-5	U	1.00	0.500	ug/L	08/29/11 11:08	U	1
Chlorobenzene	108-90-7	υ	1.00	0.500	ug/L	08/29/11 11:08	U	1
Chloroethane	75-00-3	U	1.00	0.500	ug/L	08/29/11 11:08	U	1
Chloroform	67-66-3	U	1.00	0.500	ug/L	08/29/11 11:08	U	1
Methyl Chloride	74-87-3	บ	1.00	0.620	ug/L	08/29/11 11:08	U	1
cis-1,3-Dichloropropene	10061-01-5	U	0.500	0.250	ug/L	08/29/11 11:08	U	1
Dibromochloromethane	124-48-1	U	0.500	0.260	ug/L	08/29/11 11:08	U	1
Ethylbenzene	100-41-4	U	1.00	0.500	ug/L	08/29/11 11:08	U	1
Methylene Chloride	75-09-2	2.90	5.00	2.50	ug/L	08/29/11 11:08	IJ	1
Tetrachloroethylene	127-18-4	U	1.00	0.500	ug/L	08/29/11 11:08	U	1
Toluene	108-88-3	U	1.00	0.500	ug/L	08/29/11 11:08	U	1
trans-1,2-dichloroethylene	156-60-5	U	1.00	0,500	ug/L	08/29/11 11:08	U	i
trans-1,3-dichloropropene	10061-02-6	U	0.500	0.250	ug/L	08/29/11 11:08	U	1
Trichloroethylene	79-01-6	U	1.00	0.500	ug/L	08/29/11 11:08	U	I
Trichlorofluoromethane	75-69-4	υ	1.00	0.500	ug/L	08/29/11 11:08	U	1
Vinyl Chloride	75-01-4	U	1.00	0.500	ug/L	08/29/11 11:08	U	I



## Flagging Criteria



#### FLORIDA flagging criteria

Data were reviewed by the Department Supervisor and QA Director

- A Value reported is the mean (average) of two or more determinations.
- B Results based upon colony counts outside the acceptable range.
- J Estimated value; value not accurate. All results with a "J" qualifier require comment.
  - J1: Surrogate Recoveries exceed established QA/QC Limits
  - J2: No known QA/QC exists.
  - J3: Reported value failed to meet established QA/QC limits or the sample matrix interfered with the ability to make an accurate determination
  - J4: The data is questionable due to improper laboratory or field protocols
- Q Sample held beyond the accepted holding time
- T Value reported is less than the laboratory method detection limit. The value is reported for informational purposes, only and shall not be used in statistical analysis.
- U Compound was analyzed for but not detected at the MDL Level.
- V Analyte was detected in both the sample and the associated method blank.
- Y Laboratory analysis was from an unpreserved or improperly preserved sample. The data may not be accurate.
- I The reported value is between the laboratory MDL and the laboratory PQL.
- Not analyzed due to interference.
- R Significant rain in the past 48 hours.
- ! Data deviates from historically established concentration ranges.

Recipient of the Prestigious Small Business Administration Award of Excellence in 1994.

Certified and approved by numerous States and Agencies.

A Small Business and Minority Status Company that delivers SERVICE and QUALITY

Houston - Dallas - San Antonio - Austin - Tampa - Miami - Latin America

	Phone	Fax
11381 Mcadowglen Lane Suite L Houston, Tx 77082-2647	(281) 589-0692	(281) 589-0695
11078 Morrison Rd., Suite D, Dallas, TX 75229	(972) 481-9999	(972) 481-9998
5309 Wurzbach, Ste 104 San Antonio TX 78238	(210) 509-3334	(201) 509-3335
2618 South Falkenburg, Riverview, FL 33569	(813) 620-2000	(813) 620-2033
5757 NW 158th St, Miami Lakes, FL 33014	(305) 823-8500	(305) 823-8555
5309 Wurzbach, Ste 104 San Antonio TX 78238 2618 South Falkenburg, Riverview, FL 33569	(210) 509-3334 (813) 620-2000	(201) 509-33 (813) 620-20



## Flagging Criteria



- X In our quality control review of the data a QC deficiency was observed and flagged as noted. MS/MSD recoveries were found to be outside of the laboratory control limits due to possible matrix /chemical interference, or a concentration of target analyte high enough to effect the recovery of the spike concentration. This condition could also effect the relative percent difference in the MS/MSD.
- **D** The sample(s) were diluted due to targets detected over the highest point of the calibration curve, or due to matrix interference. Dilution factors are included in the final results. The result is from a diluted sample.
- F RPD exceeded lab control limits.
- L The LCS data for this analytical batch was reported below the laboratory control limits for this analyte. The department supervisor and QA Director reviewed data. The samples were either reanalyzed or flagged as estimated concentrations.
- H The LCS data for this analytical batch was reported above the laboratory control limits. Supporting QC Data were reviewed by the Department Supervisor and QA Director. Data were determined to be valid for reporting.
- (Next to analyte name or method description) = Outside XENCO's scope of NELAC accreditation

Recipient of the Prestigious Small Business Administration Award of Excellence in 1994.

Certified and approved by numerous States and Agencies.

A Small Business and Minority Status Company that delivers SERVICE and QUALITY

	Phone	Fax
11381 Meadowglen Lane Suite L Houston, Tx 77082-2647	(281) 589-0692	(281) 589-0695
11078 Morrison Rd., Suite D, Dallas, TX 75229	(972) 481-9999	(972) 481-9998
5309 Wurzbach, Ste 104 San Antonio TX 78238	(210) 509-3334	(201) 509-3335
2618 South Falkenburg, Riverview, FL 33569	(813) 620-2000	(813) 620-2033
5757 NW 158th St. Minmi Lakes, FL 33014	(305) 823-8500	(305) 823-8555



Project Name: Moped Hospital

Work Orders: 425640,

Project ID:

Lab Batch #: 867103

Sample: 425640-001 / SMP

Batch:

Matrix: Ground Water

Units: ug/L	Date Analyzed: 08/23/11 20:50	SURROGATE RECOVERY STUDY						
PAHs by SW846 8270C		Amount Found [A]	True Amount [B]	Recovery %R	Control Limits %R	Flags		
	Analytes			[D]				
2-Fluorobiphenyl		1.95	5.00	39	11-102			
Nitrobenzene-d5		1.58	5.00	32	10-109			
Terphenyl-D14		2.78	5.00	56	16-123			

Lab Batch #: 867103

Sample: 425640-002 / SMP

Batch:

Matrix: Ground Water

Units: ug/L Date Analyzed: 08/23/11 21:08	SURROGATE RECOVERY				
PAHs by SW846 8270C	Amount Found [A]	True Amount [B]	Recovery %R	Control Limits %R	Flags
Analytes	(A)	[]	[D]	,,,,,	
2-Fluorobiphenyl	2.16	5.00	43	11-102	
Nitrobenzene-d5	1.55	5.00	31	10-109	-
Terphenyl-D14	3.07	5.00	61	16-123	

Lab Batch #; 867103

Sample: 425640-003 / SMP

Batch: I Matrix: Ground Water

Units: ug/L Date Analyzed: 08/23/11 21:26	SURROGATE RECOVERY STUDY					
PAHs by SW846 8270C	Amount Found [A]	True Amount [B]	Recovery %R	Control Limits %R	Flags	
Analytes	[]	1~3	[D]			
2-Fluorobiphenyl	2.20	5.00	44	11-102		
Nitrobenzene-d5	1.39	5,00	28	10-109		
Terphenyl-D14	3.15	5,00	63	16-123		

Lab Batch #: 867103

Sample: 425640-004 / SMP

Batch: 1

Matrix: Ground Water

Units: ug/L	Date Analyzed: 08/23/11 21:44	SU	RROGATE RI	ECOVERY	STUDY	
PAHs	by SW846 8270C	Amount Found [A]	True Amount [B]	Recovery %R	Control Limits %R	Flags
	Analytes			[D]		
2-FluorobiphenyI		2.66	5.00	53	11-102	
Nitrobenzene-d5		1.33	5,00	27	10-109	
Terphenyl-D14	-	3.92	5.00	78	16-123	

Surrogate Recovery [D] = 100 \* A / B

<sup>\*</sup> Surrogate outside of Laboratory QC limits

<sup>\*\*</sup> Surrogates outside limits; data and surrogates confirmed by reanalysis

<sup>\*\*\*</sup> Poor recoveries due to dilution



Project Name: Moped Hospital

Work Orders: 425640,

Project ID:

Lab Batch #: 867103

Sample: 425640-005 / SMP

Batch:

Matrix: Ground Water

Units: ug/L	Date Analyzed: 08/23/11 22:02	SURROGATE RECOVERY STUDY						
PAH	s by SW846 8270C	Amount Found [A]	True Amount [B]	Recovery %R [D]	Control Limits %R	Flags		
	Analytes			[[]]				
2-Fluorobiphenyl		2.13	5.00	43	11-102	_		
Nitrobenzene-d5		1.27	5.00	25	10-109			
Terphenyl-D14		3.42	5,00	68	16-123			

Lab Batch #: 867081

Sample: 425640-001 / SMP

Batch: 1

Matrix: Ground Water

Units; mg/L	Date Analyzed: 08/24/11 13:50	St	RROGATE R	ECOVERY	STUDY	- <del>-</del> .
T	PH by FLPRO Analytes	Amount Found [A]	True Amount [B]	Recovery %R [D]	Control Limits %R	Flags
o-Terphenyl		0.0714	0.102	70	82-142	J
Pentatriacontane		0.173	0.204	85	10-152	

Lab Batch #: 867081

Sample: 425640-002 / SMP

Batch: 1

Matrix: Ground Water

Units: mg/L	Date Analyzed: 08/24/11 14:26	RROGATE R	ECOVERY	STUDY		
T	PH by FLPRO Analytes	Amount Found [A]	True Amount {B]	Recovery %R [D]	Control Limits %R	Flags
o-Terphenyl		0.0700	0.100	70	82-142	J
Pentatriacentane		0.150	0.200	75	10-152	

Lab Batch #: 867081

Sample: 425640-003 / SMP

Batch: 1

Matrix: Ground Water

Units: mg/L	Date Analyzed: 08/24/11 15:01	SURROGATE RECOVERY STUDY					
T	PH by FLPRO Analytes	Amount Found [A]	True Amount [B]	Recovery %R [D]	Control Limits %R	Flags	
o-Terphenyl		0.0700	0.100	70	82-142	J	
Pentatriacontane	_	0.160	0.200	80	10-152		

Surrogate Recovery [D] = 100 \* A / B

<sup>\*</sup> Surrogate outside of Laboratory QC limits

<sup>\*\*</sup> Surrogates outside limits; data and surrogates confirmed by reanalysis

<sup>\*\*\*</sup> Poor recoveries due to dilution



Project Name: Moped Hospital

Work Orders: 425640,

Project ID:

Lab Batch #: 867081

Sample: 425640-004 / SMP

Batch: 1

Matrix: Ground Water

Units: mg/L	Date Analyzed: 08/24/11 16:13	SU	RROGATE R	ECOVERY	STUDY	
Tì	PH by FLPRO Analytes	Amount Found [A]	True Amount [B]	Recovery %R [D]	Control Limits %R	Flags
o-Terphenyl		0.0800	0.100	80	82-142	J
Pentatriacontane		0.180	0.200	90	10-152	

Lab Batch #: 867081

Sample: 425640-005 / SMP

Batch: 1

Matrix: Ground Water

Units: mg/L Date Analyzed: 08/24	I/11 16:48 SU	RROGATE R	ECOVERY	STUDY	
TPH by FLPRO	Amount Found [A]	True Amount [B]	Recovery %R [D]	Control Limits %R	Flags
Analytes					
o-Terphenyl	0.0700	0.100	70	82-142	J
Pentatriacontane	0.170	0.200	85	10-152	

Lab Batch #: 867103

Sample: 425640-001 / DL

Batch: 1

Matrix: Ground Water

Units: ug/L Date Analyzed: 08/25/11 10:32	SURROGATE RECOVERY STUDY				
PAHs by SW846 8270C	Amount Found [A]	True Amount [B]	Recovery %R	Control Limits %R	Flags
Analytes		[22]	[D]		
2-Fluorobiphenyl	2.02	5.00	40	11-102	
Nitrobenzene-d5	2.14	5.00	43	10-109	
Terphenyl-D14	2.94	5.00	59	16-123	

Lab Batch #: 867103

Sample: 425640-002 / DL

Batch: 1

Matrix: Ground Water

Units: ug/L Date Analyzed: 08/25/11 10:49  PAHs by SW846 8270C  Analytes  -Fluorobinhenyl	Analyzed: 08/25/11 10:49	SURROGATE RECOVERY STUDY					
PAHs by SW8	346 8270C	Amount Found [A]	True Amount [B]	Recovery %R	Control Limits %R	Flags	
Analyt	es	• •		[D]			
2-Fluorobíphenyl		1.90	5,00	38	11-102		
Nitrobenzene-d5		1.76	5.00	35	10-109		
Terphenyl-D14		2.86	5.00	57	16-123		

Surrogate Recovery [D] = 100 \* A / B

<sup>\*</sup> Surrogate outside of Laboratory QC limits

<sup>\*\*</sup> Surrogates outside limits; data and surrogates confirmed by reanalysis

<sup>\*\*\*</sup> Poor recoveries due to dilution



Project Name: Moped Hospital

Work Orders: 425640,

Sample: 425640-003 / DL

Project ID:

Lab Batch #: 867103

Batch: 1 Matrix: Ground Water

Units: ug/L	Date Analyzed: 08/25/11 11:07	SU	RROGATE R	ECOVERY	STUDY	•
PAH	s by SW846 8270C  Analytes	Amount Found [A]	True Amount [B]	Recovery %R [D]	Control Limits %R	Flags
2-Fluorobiphenyl		2.60	5.00	52	11-102	
Nitrobenzene-d5		2.30	5.00	46	10-109	<u> </u>
Terphenyl-D14		4.70	5.00	94	16-123	

Lab Batch #: 867103

Sample: 425640-004 / DL

Batch: 1

Matrix: Ground Water

Units: ug/L	Date Analyzed: 08/25/11 11:25	SU	RROGATE R	RECOVERY	STUDY	
PAH	s by SW846 8270C	Amount Found	True Amount	Recovery	Control Limits	Flags
	Analytes	[A]	[B]	%R [D]	%R	
2-Fluorobiphenyl		2.60	5.00	52	11-102	
Nitrobenzene-d5		2.65	5,00	53	10-109	
Terphenyl-D14		3.95	5.00	79	16-123	-

Lab Batch #: 867103

Sample: 425640-005 / DL

Batch: 1

Matrix: Ground Water

Units: ug/L	Date Analyzed: 08/25/11 11:42	SU	RROGATE F	RECOVERY	STUDY	
PAHs b	y SW846 8270C	Amount Found [A]	True Amount [B]	Recovery %R	Control Limits %R	Flags
	Analytes	()	1~1	[D]	/•/	
2-Fluorobiphenyl		1.97	5.00	39	11-102	
Nitrobenzene-d5		1.55	5.00	31	10-109	
Terphenyl-D14		3.16	5.00	63	16-123	

Lab Batch #; 868247

Sample: 425640-001 / SMP

Batch: 1

Matrix: Ground Water

Units: ug/L	Date Analyzed: 08/28/11 15:24	SU	RROGATE R	ECOVERY	STUDY	
VOA PP L	ist by SW-846 8260BPP  Analytes	Amount Found [A]	True Amount [B]	Recovery %R [D]	Control Limits %R	Flags
1,2-Dichloroethane-D4		100	100	100	80-120	
4-Bromofluorobenzene		97	100	97	74-112	<u> </u>
Dibromofluoromethane		98	100	98	86-111	
Toluene-D8		110	100	110	88-116	

Surrogate Recovery [D] = 100 \* A / B

<sup>\*</sup> Surrogate outside of Laboratory QC limits

<sup>\*\*</sup> Surrogates outside limits; data and surrogates confirmed by reanalysis

<sup>\*\*\*</sup> Poor recoveries due to dilution



Project Name: Moped Hospital

Work Orders: 425640,

Project ID:

Lab Batch #: 868247

Sample: 425640-002 / SMP

Batch:

Matrix: Ground Water

Units: ug/L Date Analyzed: 08/28/11 15:48	SU	RROGATE R	ECOVERY	STUDY	
VOA PP List by SW-846 8260BPP  Analytes	Amount Found [A]	True Amount [B]	Recovery %R [D]	Control Limits %R	Flags
1,2-Dichloroethane-D4	96	100	96	80-120	
4-Bromofluorobenzene	98	100	98	74-112	
Dibromofluoromethane	96	100	96	86-111	
Toluene-D8	100	100	100	88-116	

Lab Batch #: 868247

Sample: 425640-003 / SMP

Batch: 1

Matrix: Ground Water

Units: ug/L	Date Analyzed: 08/28/11 16:12	SURROGATE RECOVERY STUDY					
	X by SW8260B  Analytes	Amount Found [A]	True Amount [B]	Recovery %R [D]	Control Limits %R	Flags	
1,2-Dichloroethane-D4		94	100	94	80-120		
4-Bromofluorobenzene		100	100	100	74-112	-	
Dibromofluoromethane		96	100	96	86-111		
Toluene-D8		110	100	110	88-116		

Lab Batch #: 868247

Sample: 425640-004 / SMP

Batch: 1

Matrix: Ground Water

Units: ug/L Date Analyzed: 08/28/11 16:36	SU	RROGATE R	RECOVERY	STUDY	
BTEX by SW8260B  Analytes	Amount Found [A]	True Amount [B]	Recovery %R [D]	Control Limits %R	Flags
1,2-Dichloroethane-D4	95	100	95	80-120	
4-Bromofluorobenzene	96	100	96	74-112	
Dibromofluoromethane	92	100	92	86-111	
Toluene-D8	100	100	100	88-116	

Lab Batch #: 868247

Sample: 425640-005 / SMP

Batch: I

Matrix: Ground Water

Units; ug/L Date Analyzed: 08/28/i1 16:59	SU	RROGATE R	ECOVERY	STUDY	
BTEX by SW8260B  Analytes	Amount Found [A]	True Amount [B]	Recovery %R [D]	Control Limits %R	Flags
1,2-Dichloroethane-D4	92	100	92	80-120	
4-Bromofluorobenzene	100	100	100	74-112	
Dibromofluoromethane	98	100	98	86-111	
Toluene-D8	110	100	110	88-116	

<sup>\*</sup> Surrogate outside of Laboratory QC limits

Surrogate Recovery [D] = 100 \* A / B

<sup>\*\*</sup> Surrogates outside limits; data and surrogates confirmed by reanalysis

<sup>\*\*\*</sup> Poor recoveries due to dilution



Project Name: Moped Hospital

Work Orders: 425640,

Project ID:

Lab Batch #: 868248

Sample: 425640-006 / SMP

Batch: 1

Matrix: Ground Water

Units: ug/L Date Analyzed: 08/29/11 11:0	s SU	SURROGATE RECOVERY STUDY						
VOA PP List by SW-846 8260BPP  Analytes	Amount Found [A]	True Amount [B]	Recovery %R [D]	Control Limits %R	Flags			
1,2-Dichloroethane-D4	98	100	98	80-120				
4-Bromofluorobenzene	98	100	98	74-112				
Dibromofluoromethane	100	100	100	86-111				
Toluene-D8	100	100	100	88-116				

Lab Batch #: 867763

Sample: 425640-001 / SMP

Batch: 1

Matrix: Ground Water

Units: ug/L	Date Analyzed: 09/04/11 04:55	SURROGATE RECOVERY STUDY				
EDB / D	BCP by SW-846 8011	Amount Found [A]	True Amount [B]	Recovery %R	Control Limits %R	Flags
	Analytes		,	[Đ]		
4-Bromofluorobenzene		U	U		70-130	

Lab Batch #: 867763

Sample: 425640-002 / SMP

Batch:

Matrix: Ground Water

Units: ug/L	Date Analyzed: 09/04/11 04:55	SURROGATE RECOVERY STUDY				
EDB/D	BCP by SW-846 8011	Amount Found [A]	True Amount [B]	Recovery %R	Control Limits %R	Flags
	Analytes			[D)		
4-Bromofluorobenzene		U	Ŭ		70-130	

Lab Batch #: 867763

Sample: 425640-006 / SMP

Batch:

Matrix: Ground Water

Units; ug/L	Date Analyzed: 09/04/11 04:55	SURROGATE RECOVERY STUDY				
EDB/D	BCP by SW-846 8011 Analytes	Amount Found [A]	Truc Amount [B]	Recovery %R [D]	Control Limits %R	Flags
4-Bromofluorobenzene		U	U		70-130	

Lab Batch #: 867081

Sample: 609688-1-BLK/BLK

Batch:

Matrix: Water

Units: mg/L Date Analyzed: 08/23/11 09:48		SURROGATE RECOVERY STUDY						
TP	H by FLPRO	Amount Found [A]	True Amount [B]	Recovery %R	Control Limits %R	Flags		
	Analytes			[D]				
o-Terphenyl		0.0700	0.100	70	82-142	J		
Pentatriacontane		0.160	0.200	80	10-152			

<sup>\*</sup> Surrogate outside of Laboratory QC limits

Surrogate Recovery [D] = 100 \* A / B

<sup>\*\*</sup> Surrogates outside limits; data and surrogates confirmed by reanalysis

<sup>\*\*\*</sup> Poor recoveries due to dilution



Project Name: Moped Hospital

Work Orders: 425640, Lab Batch #: 867103

Project ID:

Sample: 609708-1-BLK/BLK

Bateli: 1 Matrix: Water

Units: ug/L	Date Analyzed: 08/23/11 14:01	SURROGATE RECOVERY STUDY						
PAHs by SW846 8270C		Amount Found [A]	True Amount [B]	Recovery %R	Control Limits %R	Flags		
	Analytes		[ [2]	[D]	/412			
2-Fluorobiphenyl		2,11	5.00	42	11-102			
Nitrobenzene-d5		2,22	5.00	44	10-109			
Terphenyl-D14		3.04	5.00	61	16-123	-		

Lab Batch #: 868247

Sample: 868247-1-BLK/BLK

Batch:

Matrix: Water

Units: ug/L	Date Analyzed: 08/28/11 13:50	SURROGATE RECOVERY STUDY					
VOA PP L	ist by SW-846 8260BPP  Analytes	Amount Found [A]	True Amount [B]	Recovery %R [D]	Control Limits %R	Flags	
1,2-Dichloroethane-D4		110	100	110	80-120		
4-Bromofluorobenzene		100	100	100	74-112		
Dibromofluoromethane		97	100	97	86-111		
Toluene-D8		100	100	100	88-116		

Lab Batch #: 868248

**Sample:** 868248-1-BLK/BLK

Batch:

Matrix: Water

Units: ug/L	Date Analyzed: 08/29/11 10:45	SURROGATE RECOVERY STUDY						
VOA PP List by SW-846 8260BPP		Amount Found [A]	True Amount [B]	Recovery %R	Control Limits %R	Flags		
	Analytes			[D]				
1,2-Dichloroethane-D4		U	U		80-120	_		
4-Bromofluorobenzene		97	100	97	74-112			
Dibromofluoromethane		100	100	100	86-111			
Toluene-D8		100	100	100	88-116			

Lab Batch #: 867763

Sample: 610191-1-BLK/BLK

Batch: 1

Matrix: Water

Units: ug/L	Date Analyzed: 09/04/11 04:55	SURROGATE RECOVERY STUDY				
EDB / D	BCP by SW-846 8011 Analytes	Amount Found [A]	True Amount [B]	Recovery %R [D]	Control Limits %R	Flags
4-Bromofluorobenzene		U	U	_	70-130	

Surrogate Recovery [D] = 100 \* A / B

<sup>\*</sup> Surrogate outside of Laboratory QC limits

<sup>\*\*</sup> Surrogates outside limits; data and surrogates confirmed by reanalysis

<sup>\*\*\*</sup> Poor recoveries due to dilution



Project Name: Moped Hospital

Work Orders: 425640,

Project ID:

Lab Batch #: 867081

Sample: 609688-1-BKS / BKS

Batch: 1

Matrix: Water

Units: mg/L	Date Analyzed: 08/23/11 10:24	SURROGATE RECOVERY STUDY					
Tl	PH by FLPRO Analytes	Amount Found [A]	True Amount [B]	Recovery %R [D]	Control Limits %R	Flags	
o-Terphenyl		0.0800	0.100	80	82-142	J	
Pentatriacontane		0.190	0.200	95	10-152	_	

Lab Batch #: 867103

Sample: 609708-1-BKS / BKS

Batch:

Matrix: Water

Units: ug/L .Date Analyz	ed: 08/23/11 14:19	SURROGATE RECOVERY STUDY						
PAHs by SW846 8270C		Amount Found [A]	True Amount [B]	Recovery %R	Control Limits %R	Flags		
Analytes			i	[D]				
2-Fluorobiphenyl		2.23	5.00	45	11-102			
Nitrobenzene-d5		2.35	5.00	47	10-109			
Terphenyl-D14		3.54	5.00	71	16-123			

Lab Batch #: 868247

Sample: 868247-1-BKS / BKS

Batch: 1

Matrix: Water

Units: ug/L Date Analyzed: 08/28/11 12:39 SURROGATE RECOVERY STUDY					
VOA PP List by SW-846 8260BPP  Analytes	Amount Found [A]	True Amount [B]	Recovery %R [D]	Control Limits %R	Flags
1,2-Dichloroethane-D4	100	100	100	80-120	
4-Bromofluorobenzene	100	100	100	74-112	
Dibromofluoromethane	100	100	100	86-111	
Toluene-D8	100	100	100	88-116	

Lab Batch #: 868248

Sample: 868248-1-BKS / BKS

Batch: 1

Matrix: Water

Units: ug/L Dat	e Analyzed: 08/29/11 10:45 -	SURROGATE RECOVERY STUDY				
VOA PP List by S'		Amount Found [A]	True Amount [B]	Recovery %R [D]	Control Limits %R	Flags
1,2-Dichloroethane-D4		96	100	96	80-120	-
4-Bromofluorobenzene		100	100	100	74-112	
Dibromofluoromethane	<del> </del>	99	100	99	86-111	
Toluene-D8		100	100	100	88-116	

Surrogate Recovery [D] = 100 \* A / B

<sup>\*</sup> Surrogate outside of Laboratory QC limits

<sup>\*\*</sup> Surrogates outside limits; data and surrogates confirmed by reanalysis

<sup>\*\*\*</sup> Poor recoveries due to dilution



Project Name: Moped Hospital

Work Orders: 425640,

Project ID:

Lab Batch #: 867763

Sample: 610191-1-BKS / BKS

Batch: 1

Matrix: Water

Units; ug/L	Date Analyzed: 09/04/11 04:55	SURROGATE RECOVERY STUDY					
EDB / D	BCP by SW-846 8011	Amount Found [A]	True Amount [B]	Recovery %R	Control Limits %R	Flags	
	Analytes		`	[D]			
4-Bromofluorobenzene		<	<0.000000100		70-130		

Lab Batch #: 867081

Sample: 609688-1-BSD / BSD

Batch: 1

Matrix: Water

Units: mg/L	Date Analyzed: 08/23/11 10:59	SURROGATE RECOVERY STUDY					
T	PH by FLPRO Analytes	Amount Found [A]	True Amount [B]	Recovery %R [D]	Control Limits %R	Flags	
o-Terphenyl	· · · · · · · · · · · · · · · · · · ·	0.0900	0.100	90	82-142		
Pentatriacontane		0.180	0.200	90	10-152		

Lab Batch #: 867103

Sample: 609708-1-BSD / BSD

Batch: 1

Matrix: Water

Units: ug/L	Date Analyzed: 08/23/11 14:36	SURROGATE RECOVERY STUDY					
	s by SW846 8270C	Amount Found [A]	True Aniount [B]	Recovery %R [D]	Control Limits %R	Flags	
2-Fluorobiphenyl	Analytes	2.57	5,00	51	11-102		
Nitrobenzene-d5		2.83	5,00	57	10-109	<u> </u>	
Terphenyl-D14		3.62	5,00	72	16-123		

Lab Batch #: 868247

Sample: 868247-1-BSD / BSD

Batch: 1

Matrix: Water

Units: ug/L Date Analyzed: 08/28/11 13:20	SURROGATE RECOVERY STUDY				
VOA PP List by SW-846 8260BPP  Analytes	Amount Found [A]	True Amount [B]	Recovery %R [D]	Control Lindts %R	Flags
1,2-Dichlorocthane-D4	100	100	100	80-120	
4-Bromofluorobenzene	100	100	100	74-112	
Dibromofluoromethane	99	100	99	86-111	
Toluene-D8	100	100	100	88-116	

Surrogate Recovery [D] = 100 \* A / B

<sup>\*</sup> Surrogate outside of Laboratory QC limits

<sup>\*\*</sup> Surrogates outside limits; data and surrogates confirmed by reanalysis

<sup>\*\*\*</sup> Poor recoveries due to dilution



Project Name: Moped Hospital

Work Orders: 425640,

Project ID:

Lab Batch #: 868248

Sample: 868248-1-BSD / BSD

Matrix: Water Batch:

Units: ug/L Date Analyzed: 08/29/11 10:45	SU	SURROGATE RECOVERY STUDY				
VOA PP List by SW-846 8260BPP  Analytes	Amount Found [A]	True Amount [B]	Recovery %R [D]	Control Limits %R	Flags	
•			, ,			
1,2-Dichloroethane-D4	96	100	96	80-120		
4-Bromofluorobenzene	97	100	97	74-112		
Dibromofluoromethane	100	100	100	86-111		
Toluene-D8	100	100	100	88-116		

Lab Batch #: 867763

Sample: 425640-001 S / MS

Batch: 1

Matrix: Ground Water

Units: ug/L	Date Analyzed: 09/04/11 04:55	SURROGATE RECOVERY STUDY				
EDB / D	BCP by SW-846 8011	Amount Found [A]	True Amount [B]	Recovery %R	Control Limits %R	Flags
	Analytes		i	[D]		
4-Bromofluorobenzene		<	<0.000000100		70-130	

Lab Batch #: 867763

Sample: 425640-001 SD / MSD

Batch:

Matrix: Ground Water

Units: ug/L	Date Analyzed: 09/04/11 04:55	SURROGATE RECOVERY STUDY					
EDB / DI	BCP by SW-846 8011	Amount Found [A]	True Amount [B]	Recovery %R	Control Limits %R	Flags	
	Analytes			[D]			
4-Bromofluorobenzene		<	<0.000000100		70-130		

Surrogate Recovery [D] = 100 \* A / B

<sup>\*</sup> Surrogate outside of Laboratory QC limits

<sup>\*\*</sup> Surrogates outside limits; data and surrogates confirmed by reanalysis

<sup>\*\*\*</sup> Poor recoveries due to dilution



#### **Blank Summary**

425640

#### Handex of Delray Beach, Delray Beach, FL

Moped Hospital

Sample Id: 609688-1-BLK Matrix: WATER

Lab Sample Id: 609688-1-BLK

Analytical Method: TPH by FLPRO Prep Method: SW3510C

Date Analyzed: Aug-23-11 09:48 Analyst: JEZ Date Prep: Aug-22-11 11:00 Tech: HEE

Seq Number: 867081

Parameter Cas Number Result PQL MDL Units Flag Dil

FL-PRO FL-PRO U 0.680 0.150 mg/L U 1

Project: Florida Standard List of Methods

Version: 1.009



425640

# Handex of Delray Beach, Delray Beach, FL

Moped Hospital

Sample Id: 609708-1-BLK Matrix: WATER

Lab Sample Id: 609708-1-BLK

Analytical Method: PAHs by SW846 8270C

Prep Method: SW3510C

Date Analyzed: Aug-23-11 14:01	Analyst: BAT	Date Prep	: Aug-23-1	Tech			
Se	q Number: 867103						
Parameter	Cas Number	Result	PQL	MDL	Units	Flag	Dil
1-Methylnaphthalene +	90-12-0	U	1.00	0.0261	ug/L	U	1
2-Methylnaphthalene	91-57-6	Ū	1.00	0.0302	ug/L	U	1
Acenaphthene	83-32-9	U	1.00	0.0270	ug/L	U	i
Acenaphthylene	208-96-8	U	1.00	0.0264	ug/L	U	1
Anthracene	120-12-7	U	1.00	0.00560	ug/L	U	1
Benzo(a)anthracene	56-55-3	IJ	0.100	0.0113	ug/L	U	1
Benzo(a)pyrene	50-32-8	U	0.100	0.0133	ug/L	U	1
Benzo(b)fluoranthene	205-99-2	U	0.100	0.0154	ug/L	$\mathbf{U}$	1
Benzo(g,h,i)perylene	191-24-2	U	0.100	0.0142	ug/L	U	1
Benzo(k)fluoranthene	207-08-9	U	0.100	0.0116	ug/L	U	1
Chrysene	218-01-9	U	0.100	0.0165	ug/L	U	1
Dibenz(a,h)anthracene	53-70-3	U	0.200	0.00560	ug/L	U	1
Fluoranthene	206-44-0	U	1.00	0,00780	ug/L	U	1
Fluorene	86-73-7	U	1.00	0.0112	ug/L	U	1
Indeno(1,2,3-c,d)Pyrene	193-39-5	U	0.100	0.0107	ug/L	U	1
Naphthalene	91-20-3	U	1.00	0.0344	ug/L	U	1
Phenanthrene	85-01-8	U	1.00	0.0136	ug/L	U	1
Pyrene	129-00-0	U	0.100	0.00840	ug/L	U	1

Project: Florida Standard List of Methods



425640

### Handex of Delray Beach, Delray Beach, FL

Moped Hospital

Sample Id: 609891-1-BLK Matrix: WATER

Lab Sample Id: 609891-1-BLK

Prep Method: SW3010A

Date Analyzed: Aug-26-11 03:08

Analytical Method: ICP Metals by SW846 6010B

Analyst: IST

Date Prep: Aug-26-11 10:12

Tech: IST

Seq Number: 867298

SUB: E83079

Units Dil Parameter Flag PQL MDL Cas Number Result 7439-92-1 U 10.0 5.00 ug/L U 1 Lead

Project: Florida Standard List of Methods

Version: 1.009



425640

### Handex of Delray Beach, Delray Beach, FL

Moped Hospital

Sample Id: 610191-1-BLK Matrix: WATER

Lab Sample Id: 610191-1-BLK

Analytical Method: EDB / DBCP by SW-846 8011 Prep Method: EXT\_8011

Date Analyzed: Sep-04-11 04:55 Analyst: BRL Date Prep: Aug-29-11 00:00 Tech: BRL Seq Number: 867763 SUB: E83079

Seq Number: 867763 SUB: E83079

**Parameter** Units Flag Dil MDL PQLCas Number Result 1,2-Dibromoethane 106-93-4 U 0.010 0.0063 ug/L U 1 1,2-Dibromo-3-Chloropropane 96-12-8 ).0000327 0.0000101 ug/L U 1

Project: Florida Standard List of Methods

Version: 1.009



425640

### Handex of Delray Beach, Delray Beach, FL

CONTRACTOR CONTRACTOR

Moped Hospital

Sample Id: 868247-1-BLK Matrix: WATER Lab Sample Id: 868247-1-BLK

Analytical Method: VOA PP Lis	st by SW-846 8260BPP	Prep Method:								
Date Analyzed: Aug-28-11 13:50 Se	Analyst: SUB eq Number: 868247	Date Prep	:	SUE	Tech 3: E83079	: SUB				
Parameter	Cas Number	Result	PQL	MDL	Units	Flag	Dil			
1,1,1-Trichloroethane	71-55-6	U	1,00	0,500	ug/L	U	1			
1,1,2,2-Tetrachloroethane	79 <b>-</b> 34- <b>5</b>	U	0.500	0.120	ug/L	U	1			
1,1,2-Trichloroethane	79-00 <b>-5</b>	U	1.00	0.500	ug/L	U	1			
1,1-Dichloroethane	75-34 <b>-3</b>	U	1.00	0.500	ug/L	U	1			
1,1-Dichloroethene	75-35-4	U	1.00	0.500	ug/L	U	1			
1,2-Dichloroethane	107-06-2	U	1.00	0,500	ug/L	U	1			
1,2-Dichloropropane	78-87 <b>-5</b>	U	1.00	0.500	ug/L	U	1			
2-Chloroethyl Vinyl Ether	110-75-8	Ū	1.00	0.500	ug/L	U	1			
Acrolein	107-02-8	U	20.0	10.0	ug/L	U	1			
Acrylonitrile	107-13-1	U	10.0	5.00	ug/L	U	1			
Benzene	71-43-2	U	1.00	0.500	ug/L	U	1			
Bromodichloromethane	75-27-4	U	0.600	0.270	ug/L	U	1			
Bromoform	75-25 <b>-2</b>	U	1.00	0.500	ug/L	U	1			
Methyl bromide	74-83 <b>-9</b>	U	1.00	0.500	ug/L	U	1			
Carbon Tetrachloride	56-23-5	U	1.00	0.500	ug/L	U	1			
Chlorobenzene	108-9 <b>0</b> -7	U	1.00	0.500	ug/L	U	1			
Chloroethane	75-00-3	U	1.00	0.500	ug/L	U	1			
Chloroform	67-66-3	U	1.00	0.500	ug/L	U	1			
Methyl Chloride	74-87-3	U	1.00	0.620	ug/L	U	1			
cis-1,3-Dichloropropene	10061-01-5	U	0.500	0.250	ug/L	U	1			
Dibromochloromethane	1 <b>24-48</b> -1	U	0.500	0.260	ug/L	U	1			
Ethylbenzene	100-41-4	U	1.00	0.500	ug/L	U	1			
Methylene Chloride	75-09-2	U	5.00	2.50	ug/L	U	1			
Tetrachloroethylene	127-18-4	U	1.00	0.500	ug/L	U	1			
Toluene	108-88-3	U	1.00	0.500	ug/L	U	1			
trans-1,2-dichloroethylene	156- <b>60-</b> 5	U	1.00	0.500	ug/L	U	1			
trans-1,3-dichloropropene	10061 <b>-0</b> 2-6	U	0.500	0.250	ug/L	U	1			
Trichloroethylene	79-01-6	U	1.00	0.500	ug/L	U	1			
Trichlorofluoromethane	75-69-4	U	1.00	0.500	ug/L	U	1			
Vinyl Chloride	75-01-4	Ŭ	1.00	0.500	ug/L	U	1			

Project: Florida Standard List of Methods



425640

# Handex of Delray Beach, Delray Beach, FL

Moped Hospital

Sample Id: 868248-1-BLK Matrix: WATER Lab Sample Id: 868248-1-BLK

Analytical Method: VOA PP Lis	st by SW-846 8260BPP			Prep Method:						
Date Analyzed: Aug-29-11 10:45	Analyst: SUB	Date Prep	:	Tech: SUB						
Se	q Number: 868248			SUE	3: E83079					
Parameter	Cas Number	Result	PQL	MDL	Units	Flag	Dil			
1,1,1-Trichloroethane	71-55-6	U	1.00	0.500	ug/L	Ū	1			
1,1,2,2-Tetrachloroethane	79-34-5	U	0.500	0.120	ug/L	U	1			
1,1,2-Trichloroethane	79-00-5	U	1.00	0.500	ug/L	U	1			
1,I-Dichloroethane	75-34-3	U	1.00	0.500	ug/L	U	1			
1,1-Dichloroethene	75-35-4	U	1.00	0.500	ug/L	U	1			
1,2-Dichloroethane	107-06-2	U	1.00	0.500	ug/L	U	1			
1,2-Dichloropropane	78-87-5	U	1.00	0.500	ug/L	Ū	1			
2-Chloroethyl Vinyl Ether	110-75-8	Ū	1.00	0.500	ug/L	Ū	1			
Acrolein	107-02-8	U	20.0	10.0	ug/L	U	1			
Acrylonitrile	107-13-I	Ū	10.0	5.00	ug/L	Ū	ī			
Benzene	71-43-2	Ū	1.00	0.500	ug/L	Ū	1			
Bromodichloromethane	75-27-4	Ū	0.600	0.270	ug/L	Ü	1			
Bromoform	75-25-2	U	1.00	0.500	ug/L	U	1			
Methyl bromide	74-83-9	U	1.00	0.500	ug/L	U	1			
Carbon Tetrachloride	56-23-5	U	1.00	0.500	ug/L	U	1			
Chlorobenzene	108-90-7	U	1.00	0.500	ug/L	Ü	1			
Chloroethane	75-00-3	U	1.00	0.500	ug/L	Ū	1			
Chloroform	67-66-3	Ū	1.00	0.500	ug/L	Ū	1			
Methyl Chloride	74-87-3	Ū	1.00	0.620	ug/L	Ū	1			
cis-1,3-Dichloropropene	10061-01-5	Ū	0.500	0.250	ug/L	Ū	1			
Dibromochloromethane	124-48-1	U	0.500	0.260	ug/L	U	1			
Ethylbenzene	100-41-4	U	1.00	0.500	ug/L	U	1			
Methylene Chloride	75-09-2	Ū	5.00	2.50	ug/L	Ū	Ī			
Tetrachloroethylene	127-18-4	Ü	1.00	0.500	ug/L	Ŭ	ĩ			
Toluene	108-88-3	Ū	1.00	0.500	ug/L	Ū	ī			
trans-1,2-dichloroethylene	156-60-5	Ü	1.00	0.500	ug/L	Ū	ī			
trans-1,3-dichloropropene	10061-02-6	Ū	0.500	0.250	ug/L	Ŭ	1			
Trichloroethylene	79-01-6	Ū	1.00	0.500	ug/L	Ŭ	1			
Trichlorofluoromethane	75-69-4	Ü	1.00	0.500	ug/L	Ŭ	1			
Vinyl Chloride	75-01-4	Ü	1.00	0.500	ug/L	Ŭ	ĩ			

Project: Florida Standard List of Methods



# **QC** Summary

425640

### Handex of Delray Beach, Delray Beach, FL

Moped Hospital

Analytical Method:	EDB / DBCP by SW-846 8011		
Seq Number:	867763	Matrix:	Water
MB Sample Id:	610191-1-BLK	LCS Sample Id:	610191

Prep Method: EXT\_8011 Date Prep: 08/29/2011

EXT 8011

Flag

MB Sample Id: 610191-1-BLK LCS Sample Id: 610191-1-BKS

MB Spike LCS LCS Limits Units Analysis Fiag **Parameter** Result Date Result Amount %Rec 1,2-Dibromoethane < 0.0000121 0.00082 0.000947 116 70-130 09/04/11 04:55 ug/L

Analytical Method: EDB / DBCP by SW-846 8011 Prep Method: Prep Method: Prep Method: Data Prep Method: Prep Me

 Seq Number:
 867763
 Matrix:
 Ground Water
 Date Prep:
 08/29/2011

 Parent Sample Id:
 425640-001
 MS Sample Id:
 425640-001 S
 MSD Sample Id:
 425640-001 SD

RPD MS Spike MS %RPD Units Analysis Parent MSD MSD Limits Flag **Parameter** Limit Result Amount Result %Rec Date Result %Rec 09/04/11 04:55 1,2-Dibromoethane <0.0000121 0.00144 0.00163 113 0.00157 109 70-130 20 ug/L

Analytical Method: ICP Metals by SW846 6010B Prep Method:

Analytical Method:ICP Metals by SW846 6010BPrep Method:SW3010ASeq Number:867298Matrix:WaterDate Prep:08/26/2011MB Sample Id:609891-1-BLKLCS Sample Id:609891-1-BKS

Parameter MB Spike LCS LCS Limits Units Analysis Flag
Result Amount Result %Rec Date

Lcad <5.00 250 237 95 80-120 ug/L 08/26/11 03:12

Analytical Method: ICP Metals by SW846 6010B
Seq Number: 867298
Matrix: Ground Water Prep: 08/26/2011

Parent Sample Id: 425629-001 MS Sample Id: 425629-001 S MSD Sample Id: 425629-001 SD

MS MS RPD Units Analysis Parent Spike MSD MSD Limits Parameter Result Amount Result %Rec Llmit Date Result %Rec <5.00 250 251 100 249 100 75-125 20 ug/L 08/26/11 03:20 Lead



# **QC Summary**

425640

# Handex of Delray Beach, Delray Beach, FL

Moped Hospital

Analytical Method: Seq Number:	867103	270C		Matrix:		DVG			ep Metho	p: 08/2	3510C 23/2011	
MB Sample Id:	609708-1-BLK		LCS Sar	npię ia:	609708-1	-BK2		LCSI	•	1a: 609	708-1-BSD	
Parameter	MB Result	Spike Amount	LCS Result	LCS %Rec	LCSD Result	LCSD %Rec	Limits	%RPD	RPD Lindt	Units	Analysis Date	Flag
I-Methylnaphthalene	< 0.0261	5	2.20	44	2.62	52	10-107	17	20	ug/L	08/23/11 14:19	
2-Methylnaphthalene	< 0.0302	5	2.13	43	2.57	51	10-117	19	20	ug/L	08/23/11 14:19	
Acenaphthene	< 0.0270	5	2.39	48	2.73	55	10-114	13	20	ug/L	08/23/11 14:19	
Acenaphthylene	<0.0264	5	2.56	51	2.95	59	10-120	14	20	ug/L	08/23/11 14:19	
Anthracene	< 0.00560	5	2.71	54	2.98	60	10-122	9	20	ug/L	08/23/11 14:19	
Benzo(a)anthracene	< 0.0113	5	3.21	64	3.29	66	21-124	2	20	ug/L	08/23/11 14:19	
Benzo(a)pyrene	< 0.0133	5	3.17	63	3.16	63	17-121	0	20	ug/L	08/23/11 14:19	
Benzo(b)fluoranthene	< 0.0154	5	3.56	71	3.43	69	16-129	4	20	ug/L	08/23/11 14:19	
Benzo(g,lı,i)perylene	< 0.0142	5	3.22	64	3.29	66	12-109	2	20	ug/L	08/23/11 14:19	
Benzo(k)fluoranthene	< 0.0116	5	2.68	54	2.83	57	1 <b>0-124</b>	5	20	ug/L	08/23/11 14:19	
Chryscne	< 0.0165	5	3.29	66	3.30	66	20-134	0	20	ug/L	08/23/11 14:19	
Dibenz(a,lı)anthracene	<0.0056 <b>0</b>	5	2.88	58	2.96	59	10-110	3	20	ug/L	08/23/11 14:19	
Fluoranthene	<0.00780	5	3.17	63	3.36	67	10-136	6	20	ug/L	08/23/11 14:19	
Fluorene	< 0.0112	5	2.67	53	2.95	59	10-119	10	20	ug/L	08/23/11 14:19	
Indeno(1,2,3-c,d)Pyrene		5	2.99	60	3.00	60	10-115	0	20	ug/L	08/23/11 14:19	
Naphthalene	< 0.0344	5	2.12	42	2.55	51	10-121	18	20	ug/L	08/23/11 14:19	
Phenanthrene	< 0.0136	5	2.81	56	3.10	62	10-128	10	20	ug/L	08/23/11 14:19	
Pyrenc	<0.00840	5	3.07	61	3.09	62	15-123	1	20	ug/L	08/23/11 14:19	
Analytical Method:	TPH by FLPRO							Pr	ep Metho	d: SW:	3510C	
Seq Number:	867081			Matrix:	Water				Date Pre	p: 08/2	2/2011	
MB Sample Id:	609688-1-BLK		LCS Sar	nole Id:	609688-1	-BKS		LCSI			688-1 <b>-</b> BSD	
Parameter	MB	Spike	LCS	LCS	LCSD	LCSD	Limits	%RPD	RPD	Units	Analysis	Flag
1 111 111111111111	Result	Amount	Result	%Rec	Result	%Rec			Limit		Date	
FL-PRO	<0.150	1.7	1.92	113	1.89	111	55-118	2	20	mg/L	08/23/11 10:24	
Analytical Method:	VOA PP List by SV	V-846 8 <b>2</b> 60	BPP									
Seq Number:	868247			Matrix:	Water							
MB Sample Id:	868247-1-BLK		LCS Sar	nple Id:	868247-1	-BKS		LCSI	) Sample	Id: 868	247-1-BSD	
Parameter	MB Result	Spike Amount	LCS Result	LCS %Rec	LCSD Result	LCSD %Rec	Limits	%RPD	RPD Limit	Units	Analysis Date	Flag
1,1-Dichloroethene	<0.500	20	21.1	106	19.8	99	74-144	6	20	ug/L	08/28/11 12:39	
Benzene	< 0.500	20	21.4	107	20.9	105	78-121	2	20	ug/L	08/28/11 12:39	
Chlorobenzene	<0.500	20	20.8	104	20.4	102	80-120	2	20	ug/L	08/28/11 12:39	
Ethylbenzene	< 0.500	20	21.2	106	20.9	105	78-120	1	20	ug/L	08/28/11 12:39	
Toluene	<0,500	20	22.9	115	22,2	111	75-114	3	20	ug/L	08/28/11 12:39	
Trichloroethylene	< 0.500	20	21.0	105	20.1	101	80-125	4	20	ug/L	08/28/11 12:39	



# **QC Summary**

425640

# Handex of Delray Beach, Delray Beach, FL

Moped Hospital

Analytical Method: VOA PP List by SW-846 8260BPP

Seq Number: 868248 Matrix: Water

MB Sample Id: 868248-1-BLK LCS Sample Id: 868248-1-BKS LCSD Sample Id: 868248-1-BSD

Parameter	MB Result	Spike Amount	LCS Result	LCS %Rec	LCSD Result	LCSD %Rec	Limits	%RPD	RPD Limit	Units	Analysis Date	Flag
1,1-Dichloroethene	< 0.500	20	18.3	92	18.1	91	74-144	1	20	ug/L	08/29/11 10:45	
Benzene	< 0.500	20	19.3	97	19.4	97	78-121	1	20	ug/L	08/29/11 10:45	
Chlorobenzene	< 0.500	20	19.5	98	19.9	100	80-120	2	20	ug/L	08/29/11 10:45	
Ethylbenzene	< 0.500	20	19.9	100	20.1	101	78-120	1	20	ug/L	08/29/11 10:45	
Toluene	< 0.500	20	20.4	102	20.6	103	75-114	- 1	20	ug/L	08/29/11 10:45	
Trichloroethylene	< 0.500	20	19.0	95	19.1	96	80-125	1	20	ug/L	08/29/11 10:45	

425640

Managaran - Santan Campana - Santan Campana - Santan Campana - Santan Campana - Santan Campana - Santan Campana

Address	Containers of Table B Parameters	N	Laboratory: Address: Contact: Regulatory Fa Project Name: Sampling QAF Approval Date TAT Other:	Tarrence Anderson Culity No. Moped Hospital P.No.: STANDARD Remarks Lab. No.
HANDEX CONSULTING & REMEDIATION  430 S. Congress Ave FL 33445  561 243-9561  Sel 243-8707  Signature(s)  Signature(s)  Field ID No. Date. Time (see codes) (see codes) (mw2 4 10 11 - 3 6 6 6 6 6 6 6 6 6 6 6 6 6 6 6 6 6 6	Number of Containers of Table 8 Paginders	w DAHs by 8270C	Address:  Contact: Regulatory Fa Project Name: Sampling QAF Approval Date TAT Other:	Moped Hospital
Address: 430 S. Congress Ave  Delray Beach Phone: 561 243-9551  Sampler(s) Signature(s)  Item No. Field ID No. Date, Time (see codes) (see	Number of Containers  Table B Parameters	ONTAS vd sHAF         X X X           ORPLIFLEND         X X X	ory Fa	Moped Hospital
Delray Beach   FL   33445   Phone: 561243-9707   Sampler (s)   Affilliation   Phone   Sampler (s)   Affilliation   Phone   Sampler (s)   Affilliation   Phone   Sampler (s)   Affilliation   Phone   Sampler (s)   Affil   Phone   Sampler (s)   Affil   Phone   Sampler (s)   Affil   Phone   Sampler (s)   Affil   Phone	Number of Number of Table B Parameters	X X PAHs by 8270C	Value:	Moped Hospital STANDARD
Sampled by   Print Name(s) /Affilliation     Sampler(s) Signature(s)     Item   Field ID No.   Date.   Time   See codes     1	Number of Ontainers of Table B Parameters	X X X PAHs by 8270C	Regulatory Far Project Name: Sampling QAP Approval Date TAT Other:	STANDARD
Sampled by [Print Name(s)]/Affilliation (A) (2) (2) (2) (3) (4) (4) (4) (5) (5) (6) (6) (6) (6) (6) (6) (6) (6) (6) (6	Containers of Table B Parame	XX8 yd sHA9	ng QAF	Moped Hospital STANDARD
Item   Field ID No.   Date,   Time   (see codes)   Gev   Col. Method   Matrix   Item   No.   Date,   Time   (see codes)   Gev   Col. Method   Matrix   Item   Col. Method   Col. Method   Matrix   Item   Col. Method   Col. M	Number of Containers  X X Table B	sHA9 ×××	a Date	STANDARD
Item	Number of Containers	×××		
1 MW-1 5 1 1 9 3 6 GW 2 MW-2 4 1 1 9 3 6 GW 4 MW-4 5 MW-4 5 6 GW 5 MW-A 9 8 1 1 3 6 GW	(¢¢¢71	×××		
2 MW-2 4 M 1:38 G GW 3 MW-4 4 MW-4 5 W 1:38 G GW 5 MW-A 4 M 1:38 G GW	× · · · · · · · · · · · · · · · · · · ·	×××		
3 MW-3 4 4 1 1 - 5 8 G 4 MW-4 4 4 7 6 G 5 MW-A 4 7 7 G	, , , , , , , , , , , ,	×××		
5 MW-4 4 6 6 6 6 6	÷	××		
5 MW-A 4 1 1 5 G	) )	×		
Page 3				
Page 3				
Page 3				
age 3	-   			
3				
8				
ol ;				
339				
	-			
Shipping Details	ı ⊸	Total Number of Containers		Blatton   Time
Via: Item No. Relinquish	shed by/Afflilation	Date	I'me Accepted by/Alimaton	200
Returned: Via:		2000	111111	2011 N.K. 0001
Additional Comments:	なか	ᆚ	11	
	Mas	6-24-11	77/ 8/1	1 1 1 1 1 1 1 1 1 1 1 1 1 1 1 1 1 1 1
Case Mar Julio Michal				
Handex # Clien			nced	
Seal # Preserv	erve Where Applicable On ICE			Commercial "A"  Commercial "B"
Handex / Cilent Bill to #: Temperature	ature 2,2 c		Usk Deliverable Lother (Specify)	State Forms
Cash / Reimbursement		Control Medical	W = Water (Blanks)	O = Other
MATRIX CODES: A = Air GW = Groundwater SE = Sediment	SP II SOII	SW = Surface years	S = Sulfuric Acid + Ice M = Methanol	O = Other
PRESERVATIVE CODES: H= HCL + Ice   = Ice Only	N = Nigic Acid + ica			O = Other

AND STATE OF THE PROPERTY OF T

Sample Condition Upon Rece	eipt Form (SCUR)
Pace Analytical Client Name: \\C	Project # 429640
urier: 🔲 Fed Ex 🗎 UPS 🗍 USPS 🗍 Client 🔲 Commerc	clal [3] Pace
acking # yes	Date and Initials of person examining contents: 7 4 8 3.2.2 (1)
cking Material: Bubble Wrap Bubble Bags Dione	e Coner
rermometer Used TVOY Type of Ice: \	Wet Blue None
poler Temperaturo C D. (Visual)(October	□Yes LIN0
ecelpt of samples satisfactory.	Rush TAT requested on COC:  If no, then mark box & describe issue (use comments area if necessary):
yes, then all conditions below were met:	<del></del>
hain of Custody Present	
hain of Custody Filled Out	
elinquished Signature & Sampler Name COC amples Arrived within Hold Time	Ω
SE-Luck Volume	0
ufficient Volume orrect Containers Used	D
ontainers Intact	
Sample Labels match COC (sample IDs & date/time of collection)	No Labels: ☐ No Time/Date on Labels: ☐
All containers needing preservation are found to be in	
compliance with EPA recommendation. No Headspace in VOA Vials ( >6mm):	
Client Notification/ Resolution:	
Person Contacted:	Date/Time:
Comments/ Resolution (use back for additional comments):	
Project Manager Review:	Date:
Finished Prod	uct Information Only
F.P. Sample ID:	
Production Code:	x 2.5 Gal x 1 Gal
Date/Time Opened:	x 1 Liter x 500 mL
Number of Unopened Bottles Remaining:	x 250 mL x Other:
Extra Sample in Shed: Yes No	

F-FL-C-007 rev.03

Date Intitiated: April 6, 2011

# APPENDIX E


	W	VELL CONSTRU						
Well Number: Site	Name:			FDEP Pacil	ity I.D. Numbe	я: We	il Install I	Date(s):
MW-1	Munea	HUSPITA (		44/8	841232		8.16.	ll
Well Location and Type (check appro-			erched Monito		<u> </u>	Well Ins	stall Metho	od:
	nt-of-Way		hallow (Water	_	nitoring			Auger/
Off-Site Private Property			ntermediate or	=		DPT	casin	í
	sh-to-Grade		temediation or	-	_	Surface	Casing In:	stall Method:
If AG, list feet of riser above land surface	;e:	"					NA	
Borehole Denth Well Denth	Borehole I	Diameter Manhole Diam	meter	Well Pad Si				
(feet): 12 (feet): 12	(inches):		811		feet	by	feet	
Riser Diameter and Material:	Riser/Screen	Threaded		i -	h: <u>1</u> f		-1	
2", 90 PVC 5ch	Connections:	Other (describe)			from <u>()</u>	feet to	<u> Z</u>	feet
Screen Diameter and Material:		Screen Slot Size:	!		gth: <u>10</u> f		_	
2", 40 PVC sch		0.0101			from <u>2</u>	feet to	17	feet
	WA	1 <sup>st</sup> Surface Casing I.D.	(inches):	1st Surface	Casing Length:	:	feet	
also check: Permanent	Temporary			1	from 0			feet
2 <sup>nd</sup> Surface Casing Material:	NA	2 <sup>nd</sup> Surface Casing I.D	). (inches):	2 <sup>nd</sup> Surface	Casing Length	: <u> </u>	feet	
also check: Permanent	Temporary			<u> </u>	from 0	feet to	)	feet
3 <sup>rd</sup> Surface Casing Material:	NN	3 <sup>rd</sup> Surface Casing I.D	). (inches):	3 <sup>rd</sup> Surface	Casing Length	ı:	feet	
	Temporary		from 0 feet to feet					
Filter Pack Material and Size: Prep	packed Filter Ar	round Screen (check one	Filter Pack Length: feet					
20/30 Silicasand 1	Yes	IX No			from			feet
Filter Pack Seal Material and					Scal Length:		ろ_ feet	
Size: 30/65 fine sar	nd seal				from <u>0,5</u>			feet
Surface Seal Material:		- 1./4			al Length:		5 feet	:
grout, c	concrete	manhole			from <u>O</u>		0.5.	feet
						<del></del>		re sedebour
		WELL DEVELO	PMENT	DATA				
Well Development Date:		velopment Method (chec	k one):	Surge/P	ump RP	ump	Comp	oressed Air
- 8.17.11	_ Cut	her (describe)			. ,			
Development Pump Type (check):	Centrifugal	al Peristaltic	Depth to Gro		efore developi	ng in fee	t):	
Pumping Rate (gallons per minute):		aximum Drawdown of G			Well Purged D	Ory (chec	k one):	
t ambird vary (Parlotte bes weeners)	,		rPX		☐ Yes		□ No	
Pumping Condition (check one):	Total Develop		Developmen	ıt Duration	Development	Water Dr	rummed	
Continuous Intermittent	Removed (gall		(minutes):		(check one):		Yes	∏ No
Water Appearance (color and odor)	At Start of Deve	elopment:	Water Appea	arance (color	r and odor) At	End of D	evelopme	nt:
1			<u> </u>					
	TELECONST	RUCTIONORI	NEXTERO)	PMENT	REMARI	Œ.		
	خ کار نیانیا	ANDMARKTINGS	V, 44.7. 44.44.44.	Att American		***		<u>ala la la la la la la la la companya d</u>

SEE MURVEILE PITTMAN'S NOTES FOR WELL development data

	V	VELL CONSTRU	CTION	DATA						
Well Number:	Site Name:		<u> </u>	<u> </u>	ty I.D. Numbe	er: Well	Install Da	ate(s):		
11W-1	Toped	Hospital				5				
Well Location and Type (check a		Well Purpose: Pe	erched Monito	oring		Well Insta	ll Method	l:		
,	Right-of-Way	1	hallow (Water			solid	stem	auger		
Off-Site Private Property	again of,	7.5	ntermediate or			W/DP	1 casi	n f all Method:		
	Flush-to-Grade	<u></u>	temediation or	_		Sufface C	asing Insta	all'Method:		
If AG, list feet of riser above land su		-				NA				
Borehole Depth Well De	epth Borehole	Diameter Manhole Dia	meter	Well Pad Siz	ze:					
Borehole Depth Well Do (feet): 12' (feet):	12.10 (inches):	4" (inches):	8"	<u></u> _		by	feet			
Riser Diameter and Material:	Riser/Screen	Flush-Threaded		Riser Length	n: <u>2</u> f	feet				
2", 405Ch PKC	Connections:	Other (describe)		f	from <u>O</u>	feet to	<b>2</b> fe	eet		
Screen Diameter and Material:		Screen Slot Size:		Screen Leng	th: 10 f	eet				
2", 40 sch PVC		0.010''		<u>f</u>	from2_	feet to	<u>12</u> fe	eet		
1st Surface Casing Material:	VA	1 <sup>st</sup> Surface Casing I.D	). (inches):	1 <sup>st</sup> Surface (	Casing Length:	·	feet			
also check: Termanent	Temporary			1	from 0	feet to	f	eet		
2 <sup>nd</sup> Surface Casing Material: /	VA	2 <sup>nd</sup> Surface Casing I.D	D. (inches):	2 <sup>nd</sup> Surface	Casing Length	):	feet			
also check: Permanent	Temporary		!	1	from 0	feet to	f	eet		
3 <sup>rd</sup> Surface Casing Material:	VA	3 <sup>rd</sup> Surface Casing I.D	). (inches);	3 <sup>rd</sup> Surface (	Casing Length	):	feet			
also check: Permanent	Temporary			eet						
Filter Pack Material and Size:	Prepacked Filter A	round Screen (check one	<del>)</del> ;	Filter Pack	Length:	11	feet			
fr	☐ Yes	IX No		f	from	feet to	12 f	eet		
Filter Pack Seal Material and			, , , , , , , , , , , , , , , , , , , ,		Seal Length:	0.5	feet			
Size: 20/30 5110	a sand				from <b>0.5</b>	feet to	) <u>[</u> f	eet		
Surface Seal Material:		Z surive	seal.	Surface Sea	l Length:	<u></u>	5 feet			
Size: 20/30 5116 Surface Seal Material: 30/65 fine	e sand se	al & manhole	i, concrete	*	from <u>O</u>	feet to	<u> Dá</u> f	eet		
<u> </u>										
		WELL DEVELO	PMENT	DATA						
Well Development Date:		velopment Method (chec		Surge/Pu	mn   P	ump ]	Compre	essed Air		
8.17.11		ther (describe)	,		411 <u>k</u> , *	ш.т.				
Development Pump Type (chec			Depth to Gre	oundwater (b	efore developi	ing in feet)	:			
Submersible Other (desc		II LABIMIO	\$ 5		-	-				
Pumping Rate (gallons per minu		aximum Drawdown of G			Well Purged I	Dry (check	one):			
Lambing Wate (Ranous her ware	,	evelopment (feet):	Months are -	<i>D</i>	Yes		□No			
Pumping Condition (check one)	); Total Develop	oment Water	Developmen	nt Duration	Development	Water Dru	mmed			
Continuous Intermitte	·   ·	•	(minutes):		(check one):			∏ No _		
Water Appearance (color and o	dor) At Start of Dev	velopment:	Water Appe	arance (color	and odor) At	End of De	velopmen	t:		
	,	•								
							9000000000	000000000000		
	VELL CONS	TRUCTIONOR	DEVELO	PMENT	REMARI	KS.				
SOO MANUOLLE	Pittman	c notes for	- well	devero.	pnent	dat	ţ			

x,000,000	w	ELL CONSTRU	CTION	DATA				
Louis Louis		And the second of the second of the second	<u> </u>	* * 1 <u>* </u>	ty I.D. Numbe	r: lw	ell Install	Date(s):
Well Number: Site N	iame: Milani L	10spital		4488 4			8.16.	
		Well Purpose: Pe			1036		stall Meth	
Well Location and Type (check appropr		1 . =	rched Monito		itorina			auger
On-Site Right	ot-Way	1 7	-	r-Table) Mor Deep Monite		w/	DPT CO	asina
Off-Site Private Property	to Grade			Other (descr		Surface	Casing In	stall Method:
☐ Above Grade (AG) ☐ Flush		1_1 100	ATIONIALION OF	Oliu (usu	.11.0)			
If AG, list feet of riser above land surface:	- In 1 1 5	N. J. Iv. 1-1-Disc		Well Pad Si	201		NN	
Borehole Depth Well Depth	Rotenole I	Diameter Manhole Diameter (inches):	neter ⊷ [t	Well Lan 91		lası	fast	
(feet): 2 (feet): 12.3			8 <sup>[1</sup>		feet	<del>оу</del> —	feet	
Triage Dictilions and triangle	Riser/Screen	Flush-Threaded			h: <u>2</u> f		_	
2", 40 SCL PVC	Connections:	Other (describe)			from <u>O</u>		) <u>L</u>	feet
Screen Diameter and Material:		Screen Slot Size:			gth: <u></u>			
2", 40 sch MC		0.010"			from ZA		12	feet
1st Surface Casing Material:	4	1 <sup>st</sup> Surface Casing I.D.	. (inches):		Casing Length:		feet	,
also check: Permanent	Temporary				from 0			feet
2 <sup>pd</sup> Surface Casing Material: N.	A	2 <sup>nd</sup> Surface Casing I.D	. (inches):	1	Casing Length		feet	
also check: Permanent	Тетрогагу	L			from 0			feet
3rd Surface Casing Material: NA	r	3rd Surface Casing I.D	, (inches):		Casing Length		feet	
	Temporary	<u> </u>			from 0			
		ound Screen (check one)	):	l.	Length:	_	feet	
20/20 Silica sand	] Yes	[X No			from	feet to	12	feet
Filter Pack Seal Material and	- 201.0	۸	-1 1	1	Seal Length:	. —		
Size:		fire sand	HA!		from DJ			
Surface Seal Material:		d			ıl Length:		Σ feet	
9,00,1	mannok	e, concrete			from <u>Ö</u>	feet t	0 0.5	_feet
							· · · · · · · · · · · · · · · · · · ·	
		VELL DEVELO	PMENT	DATA				
Well Development Date:	1	elopment Method (chec	k one):	Surge/P	ump 🌅 P	ump	Com	pressed Air
8.17.11	Oth	er (describe)						
Development Pump Type (check):  Submersible Other (describe)		1 Peristaltic	Depth to Gre	oundwater (b	efore developi	ng in fee	et): 	
Pumping Rate (gallons per minute):		ximum Drawdown of G velopment (feet):	roundwater l	During	Well Purged I	Ory (che	ck one): No	
Pumping Condition (check one):	Total Develop	ment Water	Developmer	ıt Duration	Development	Water D	rummed	
Continuous Intermittent	Removed (gal		(minutes):		(check one):		Yes	∏ No
Water Appearance (color and odor)	At Start of Deve	elopment:	Water Appe	arance (colo	and odor) At	End of I	Developm	ent:
					,,			
	a de Cansa	RUCTIONOR	DEVELO	PMENT	REMARI	(S		
						(455,1,1,1,1,1)		<u>, , , , , , , , , , , , , , , , , , , </u>
see Marvelle Pith	mans n	otes for well	colvel(	SPMENT	aura			

		W V	ELL (	ONS	IRUCTION	DATA				
	Site Nam	e: OEG HO	roita	J		1 1-	ility I.D. Number		ell Install	Date(s):
Well Location and Type (check a Con-Site Off-Site Private Property	appropriate Right-of-V Flush-to-0	boxes): Vay	Well Pu		Perched Mon Shallow (Wai Intermediate Remediation	itoring ter-Table ) Mon or Deep Mon	onitoring itoring	Well Ins	stall Meth Soli Gug Casing Ir	end: of Stem end Opt Casing astall Method:
Borehole Depth Well D		Borehole '	Diameter	Manhol	e Diameter	Well Pad S	Size	L <i>N</i>	/1	
(feet): 12 (feet):		(inches):	a li	(inches)	I.		fcet	by	feet	
Riser Diameter and Material:  2 11 40 SCh PVC  Screen Diameter and Material:	Соп	er/Screen mections:	1	(describ Slot Size:	e)		from $\frac{\mathbf{Z}}{\mathbf{C}}$ from $\frac{\mathbf{Z}}{\mathbf{C}}$ fingth: $\frac{10}{\mathbf{C}}$ f	feet to	2	
2", 40 sch PV	<u>C</u>		0	.010	· · · · · · · · · · · · · · · · · · ·	<u> </u>	from <u>L</u>	feet to	12	feet
1 <sup>st</sup> Surface Casing Material: also check: Permanent	N/₹	mporary	1 <sup>st</sup> Surfa	ce Casin	g I.D. (inches):	1 <sup>st</sup> Surface	Casing Length:		feet	fort.
2 <sup>nd</sup> Surface Casing Material:	<u>/</u>	mporary	2 <sup>nd</sup> Surfa	ace Casir	ng I.D. (inches):	2 <sup>nd</sup> Surface	from 0 Casing Length		feet	teet
also check: Permanent	☐ Te	mporary					from 0			feet
3 <sup>rd</sup> Surface Casing Material:	ለ ሳ		3 <sup>rd</sup> Surfa	ice Casin	ng I.D. (inches):	1	Casing Length:		feet	
4100 01100111	Ten		1			<del></del>	from 0			feet
Filter Pack Material and Size: 20/30 S) II Ca Sarc		d Filter Arc	ound Scre N		k one):	Filter Pack	Length:		1_ feet	. feet
Filter Pack Seal Material and						Filter Pack	Seal Length:		5 feet	
size: 30/65 fin	l. 501	nd su	اما				from <u>0.5</u>	feet to	1	feet
Surface Seal Material: しゅへんば						1	al Length:		feet	feet
<del></del>						<del></del>		100110		Total
		V	ELL	)EVE	LOPMENT	DATA				
Well Development Date:			elopment l er (describ	-	check one):	Surge/P	ump 📙 Po	ımp	☐ Сотр	oressed Altr
Development Pump Type (check		Centrifugal			Depth to Gr	oundwater (t	pefore developin	ig in feet	):	
Pumping Rate (gallons per minu	ite):		kimum Dr elopment		of Groundwater	During	Well Purged D ☐ Yes	ry (checl	cone):	
Pumping Condition (check one)		al Developi noved (gall		er	Developme (minutes):	nt Duration	Development V (check one):		ummed Yes	ΜNo
Water Appearance (color and oc	lor) At Sta	art of Deve	lopment;		Water Appe	arance (colo	r and odor) At E	ind of De	evelopme	nt;
v	VIDIALE C	CONST	RUCTI	ON O	RDEVELO	PMENT	REMARK	S		
sec Harvelle p									<u> </u>	



		Мор	ped Hospital		SITE	ITION;			601 Trum	nan Avenue, Key We	PSI FL A	
MELL NO:	_ <del>-</del>	MW-1		SAMP			MW-1			DATE: S	16 /11	
					P	URGING DA					<del>[ ] [ ] [</del>	
/ELL		Z TUB	ING	W	ELL SCREEN	INTERVAL	S	TATIC DEPT	Н	PURGE	PUMP TYPE	
	- Carrette A		METER (inch		EPTH:	feet lo		O WATER (fe	et):	・シン OR BAIL	ER:	PP
	LUME PURGE I If applicable)	: 1 Well Vol	ume = (	TOTAL WELL D	EPTH -	STATIC DEPTI	H TO WATE	R) X	WEL	L CAPACITY		
	н аррисаетс)		= (	12.0	feet -	5.55		feet) X	1	6 gallons	/foot≃ /. △	
QUIPME	NT VOLUME P	URGE: 1 EC	UIPMENT V	/OL. = PUMI	VOLUME	+ (TUBING CAPA	CITY X			+ FLOW CELL V	OLUME	gallons
nly fill out	l if applicable)			_								
TIAL PUI	MP OR TUBING		FINAL PU	MP OR TUBING	gallons + (	0.0010	is/foot X	JRGING	feet) +	gallons TOTAL VOLUME	_ =	gallons
PTH IN Y	VELL (feet):	-6-	DEPTH IN	WELL (feet):	וואו	HATEDAT: 9'C	C) EN	DED AT:9	12	PURGED (gallons)	2.	0 01/
	VOLUME	CUMUL.	PURGE	DEPTH TO	l ′			DISSO	- 1			1
TIME	PURGED	VOLUME PURGED	RATE	WATER	pH (standard	TEMP (°C)	COND (µmhos/cm	OXYG (circle(mg		Turbidity (NTUs)	COLOR (decodes)	ODOR (describe)
166	(galions)	(gallons)	(gpm)	(feet)	units)	'-'	o(hg)cm)	satural		(4103)	(describe)	(describe)
166	0	[.0	· [(a	5.59	6.84	27 82	1.76	1.1.0	9	10.7	colorlos	Stelate
٢٥٢	-50	[-5]	.16		6.42	27.77	1.24	\$ 1.	¥7_	9.87	11	11
_المائه	-50	7.0	-16	!!	6.80	27.75	1.24	<u>S_i.</u> :	Z()	9.51	11	11
——	<del> </del> -		_		<del></del>			<u> </u>		<u> </u>		
		<del></del>			<u> </u>	ļ. <del>-</del>		ļ				
	<del></del>				<u> </u>			<u> </u>		<u> </u>		
		<del></del>		<del></del>	<u> </u>	<u> </u>		<del> </del>				
						<u> </u>		<del></del>				<u> </u>
	· .				<u> </u>	ļ		<del></del>			<del></del> _	
L CAPAC	I. ITY (Gallons Per Fo	ot): 0.75" =	= 0.02; 1" =	= 0.04; 1.25" = (	0.06; 2° = 0.1	le; 3°=0.37;	4* = 0.65;	5° = 1.02;	6" = 1.47	12" = 5.68	<u> </u>	
	IDE DIA. CAPAC		1/8" = 0.000		0014; 1/4	= 0.0026; -, 5/16		3/8" = 0.006			3°=0.016	
IGING E	QUIPMENT CODI	S: 8=1	Bailer, B	P = Bladder Pump	- 4	= Electric Submersible		PP = Perist	lallic Pun			
	Y PUINT) / AFF	UATION A	(ilail)		- <del>/-/</del> /	AMPLING DAT	A 	- <del>)</del>				
MIDI EN B			[ ]-W W 1	SAMPLER(S)(S)	BHATURES!			SAMPLING	3	9.12	SAMPLING SENDED AT:	136A
MPLED B	Marco	PDA	(C'Y)	(1/1/					MI:			
MP OR T	Marce	lef4		TUBING	M/1	1	FIE	J			·	
MP OR T	Marce UBING /ELL (feel):	lef4	6	TUBING MATERIAL CODE	<b>//</b>	PE	Filt	LD-FILTEREC	D: '		FILTER SIZE:	pm
MP OR T	Marce UBING /ELL (feel): ONTAMINATION:	PUMP		MATERIAL CODE	TUBING	Y Nyrepla	Filt (ced)	LD-FILTEREC	D: Y	Y 0	·	
MP OR TO	Marce UBING /ELL (feel):	ER SPECIFICA	тюн	MATERIAL CODE	TUBING SAM	Y Nyrepla APLE PRESERVATIO	Filt (ced)	LD-FILTEREC ration Equipm DUPLICAT	D: 'ent Type:	Y	FILTER SIZE:	pm
MP OR THE ID	Manea UBING /ELL (feel): ONTAMINATION: AMPLE CONTAIN			MATERIAL CODE	TUBING SAN RVATIVE	Y Nyrepla	Filt	LO-FILTEREC	D: 'ent Type:	Y INTENDED LYSIS AND/OR	FILTER SIZE:  N  SAMPLING EQUIPMENT	SAMPLE PUMP
MP OR TO PTH IN W LD DECC SA MPLE ID CODE	Mancol UBING /ELL (feel): DNTAMINATION: AMPLE CONTAIN #	ER SPECIFICA MATERIAL	тюн	MATERIAL CODE PRESEF US	TUBING SAN RVATIVE	Y Nyrepla APLE PRESERVATIO TOTAL VOL	Filt	LD-FILTERE( ration Equipment DUPLICAT	D: ent Type: E: ANAI	Y INTENDED LYSIS AND / OR METROD	N SAMPLING EQUIPMENT CODE	Jum SAMPLE PUMP FLOW RATE (mL per minute)
MP OR T	Maneo UBING /ELL (feel): EXTAMINATION: AMPLE CONTAIN # CONTAINERS	ER SPECIFICA MATERIAL CODE	VOLUME	MATERIAL CODE PRESEF US	TUBING SAN RVATIVE ED	Y Nyrepla APLE PRESERVATIO TOTAL VOL ADDED IN FIELD 80	Filt	LD-FILTERE( ration Equipment DUPLICAT	D: ent Type: E: ANAI	Y INTENDED LYSIS AND / OR METHOD TBE • YOHs by 82608	PILITER SIZE:  N SAMPLING EQUIPMENT CODE  LEPP	SAMPLE PUMP FLOW RATE (mL per minute) 76.6
MPORT PTHINW LD DECC SA MPLE ID CODE	Marco UBING FELL (feel): DATAMINATION: AMPLE CONTAIN # CONTAINERS	ER SPECIFICA MATERIAL CODE	VOLUME 40	PRESER US	TUBING SAN RVATIVE ED  a.	Y Nyrepla AFLE PRESERVATIO TOTAL VOL ADDED IN FIELD 80	Filt	LD-FILTERE( ration Equipment DUPLICAT	D: ent Type:	Y INTENDED LYSIS AND / OR METHOD TBE + VOHs by 82608	PILTER SIZE:  N  SAMPLING EQUIPMENT CODE  LTPP	SAMPLE PUMP FLOW RATE (mL per minute) Z.GG.
MP OR TO PTH IN WILD DECCO	UBING VELL (feel): PATAMINATION: AMPLE CONTAIN CONTAINERS 2 2	ER SPECIFICA MATERIAL CODE  66	VOLUME 40 40	PRESEF US	TUBING SAN RVATIVE ED a. a.	Y Nyrepla MPLE PRESERVATIC TOTAL VOL ADDED IN FIELD 80 80 1000	Filt	LD-FILTERE( ration Equipment DUPLICAT	D: ent Type: E: ANAI	Y INTENDED LYSIS AND / OR METHOD TBE + VOHs by 82608 608 by 6011 AHs by 6270C	PILITER SIZE:  N SAMPLING EQUIPMENT CODE  LEPP	SAMPLE PUMP FLOW RATE (mL per minute) Z.6.6 Z.6.C
MP OR THE IN WELD DECO	UBING //ELL (feet): PATAMINATION: AMPLE CONTAIN CONTAINERS 2 2 1	ER SPECIFICA MATERIAL CODE  66  66  A6	VOLUME 40 40 1000	PRESER US	TUBING SAN RVATIVE ED a. a. ine	Y Nyrepla AFLE PRESERVATIO TOTAL VOL ADDED IN FIELD 80 60 1000	Filt	LD-FILTERE( ration Equipment DUPLICAT	D: ent Type: E: ANAI  BTEX/M	Y INTENDED LYSIS AND / OR METHOD THE + VOHs by 82608 E08 by 6011 Alts by 62700 RPH by FL-PRO	PILTER SIZE:  N  SAMPLING EQUIPMENT CODE  LTPP	SAMPLE PUMP FLOW RATE (mL per minute) 76.6 26.6 125.
MP OR THE IN WILL DECOME	Marco  UBING //ELL (feel): PATAMINATION: AMPLE CONTAIN  CONTAINERS  2  2  1	ER SPECIFICA MATERIAL CODE  CG  CG  AG  AG	40 40 1000 1000	PRESER US	TUBING SAN RVATIVE ED a. a. ine	Y Nyrepla MPLE PRESERVATIC TOTAL VOL ADDED IN FIELD 80 80 1000	Filt	LD-FILTERE( ration Equipment DUPLICAT	D: ent Type: E: ANAI  BTEX/M	Y INTENDED LYSIS AND / OR METHOD TBE + VOHs by 82608 608 by 6011 AHs by 6270C	PILTER SIZE:  N  SAMPLING EQUIPMENT CODE  LTPP	SAMPLE PUMP FLOW RATE (mL per minute) Z.6.6 Z.6.C
MP OR THE IN WILD DECO	Marco  UBING //ELL (feel): PATAMINATION: AMPLE CONTAIN  CONTAINERS  2  2  1	ER SPECIFICA MATERIAL CODE  CG  CG  AG  AG	40 40 1000 1000	PRESER US	TUBING SAN RVATIVE ED a. a. ine	Y Nyrepla AFLE PRESERVATIO TOTAL VOL ADDED IN FIELD 80 60 1000	Filt	LD-FILTERE( ration Equipment DUPLICAT	D: ent Type: E: ANAI  BTEX/M	Y INTENDED LYSIS AND / OR METHOD THE + VOHs by 82608 E08 by 6011 Alts by 62700 RPH by FL-PRO	PILTER SIZE:  N  SAMPLING EQUIPMENT CODE  LTPP	SAMPLE PUMP FLOW RATE (mL per minute) 76.6 26.6 125.
MP OR THE IN WILD DECO	Marco  UBING //ELL (feel): PATAMINATION: AMPLE CONTAIN  CONTAINERS  2  2  1	ER SPECIFICA MATERIAL CODE  CG  CG  AG  AG	40 40 1000 1000	PRESER US	TUBING SAN RVATIVE ED a. a. ine	Y Nyrepla AFLE PRESERVATIO TOTAL VOL ADDED IN FIELD 80 60 1000	Filt	LD-FILTERE( ration Equipment DUPLICAT	D: ent Type: E: ANAI  BTEX/M	Y INTENDED LYSIS AND / OR METHOD THE + VOHs by 82608 E08 by 6011 Alts by 62700 RPH by FL-PRO	PILTER SIZE:  N  SAMPLING EQUIPMENT CODE  LTPP	SAMPLE PUMP FLOW RATE (mL per minute) 76.6 26.6 125.
MP OR TO PTH IN W LD DECC SY MPLE ID CODE AW-1 AW-1 AW-1	Marco  UBING //ELL (feel): PATAMINATION: AMPLE CONTAIN  CONTAINERS  2  2  1	ER SPECIFICA MATERIAL CODE  CG  CG  AG  AG	40 40 1000 1000 250	PRESEF US	TUBING SAN RVATIVE ED a. a. ine	Y Nyrepla AFLE PRESERVATIO TOTAL VOL ADDED IN FIELD 80 60 1000	Filt	LD-FILTERE( ration Equipment DUPLICAT	D: ent Type: E: ANAI  BTEX/M	Y INTENDED LYSIS AND / OR METHOD THE + VOHs by 82608 E08 by 6011 Alts by 62700 RPH by FL-PRO	PILTER SIZE:  N  SAMPLING EQUIPMENT CODE  LTPP	SAMPLE PUMP FLOW RATE (mL per minute) 76.6 26.6 125.
MP OR TO THE IN W. D DECCO Sy PLE ID ODE W-1 W-1 W-1 W-1 W-1	Marco  UBING //ELL (feel): PATAMINATION: AMPLE CONTAIN  CONTAINERS  2  2  1	ER SPECIFICA MATERIAL CODE  CG  CG  AG  AG	40 40 1000 1000 250	PRESEF US	TUBING SAN RVATIVE ED a. a. ine	Y Nyrepla AFLE PRESERVATIO TOTAL VOL ADDED IN FIELD 80 60 1000	Filt	LD-FILTERE( ration Equipment DUPLICAT	D: ent Type: E: ANAI  BTEX/M	Y INTENDED LYSIS AND / OR METHOD THE + VOHs by 82608 E08 by 6011 Alts by 62700 RPH by FL-PRO	PILTER SIZE:  N  SAMPLING EQUIPMENT CODE  LTPP	SAMPLE PUMP FLOW RATE (mL per minute) 76.6 26.6 125.
MP OR THE IN WILL DECOME	UBING VELL (feet): PATAMINATION: AMPLE CONTAIN CONTAINERS 2 2 1 1 1	ER SPECIFICA MATERIAL CODE  CG  CG  AG  AG	40 40 1000 1000 250	PRESEF US	TUBING SAN RVATIVE ED a. a. ine	Y Nigrepla AFLE PRESERVATIC TOTAL VOL ADDED IN FIELD 80 80 1000 1000 250	Filt	LD-FILTEREI ration Equipm  DUPLICAT  FINAL  PH	D: ent Type: E: ANAI  BTEX/M	Y INTENDED LYSIS AND / OR METHOD THE + VOHs by 82608 E08 by 6011 Alts by 62700 RPH by FL-PRO	PILTER SIZE:  N  SAMPLING EQUIPMENT CODE  LTPP	SAMPLE PUMP FLOW RATE (mL per mkrute) Z.G., G. Z.G., C. 125. 125.

<sup>2.</sup> STABILIZATION CRITERIA FOR RANGE OF VARIATION OF LAST THREE CONSECUTIVE READINGS (SEE FS 2212, SECTION 3) pH: ± 0.2 units Temperature± 0.2 °C Specific Conductence ± 5% Dissolved Oxygen all readings < 20% saturation (see Table FS 2200-2); optionally, ± 0.2 mg/L or ± 10% (whichever is greater)Turbidity: all readings ≤ 20 NTU; optionally ± 6 NTU or ± 10% (whichever is greater)

SITE	<del></del>		vloped Hospital		SITE				O1 Tauman Avenue Voville	ont El	
NAME:		MW-				ATION:			01 Truman Avenue, Key We	In /10	<del> </del>
WELL NO	:	- INITY	· <u>z</u>	SAM	PLE ID:	DUDCING I	MW-2		DATE: 4	/14 / 11	<del></del>
WELL		T	UBING	- Iv	VELL SCREE	PURGING I	JAIA	STATIC DEPTH	4 DURGE	PUMP TYPE	
DIAMETE	R (inches):	7 1	IAMETER (inches		EPTH;	feet to	feet	TO WATER (fee			PP
			OT) = emulo				PTH TO W		WELL CAPACITY		
	(only fill out if applicable)										
				1.30	feet -	5-70		feet) X	4/6 gallons	/foot = .9	7 gallons
	EQUIPMENT VOLUME PURGE: 1 EQUIPMENT VOL. = PUMP VOLUME + (TUBING CAPACITY X TUBING LENGTH) + FLOW CELL VOLUME (only fill col if applicable)										
INITIAL PU	MP OR TUBING		FINAL PUMF	OR TUBING	gallons +	<del></del>	allons/foot X	PURCING	feet) + gallons		gallons
DEPTH IN	WELL (feet):	7	DEPTH IN W			ITIATED AT:	10:15	ENDED AT: LC		): 2-1	و حے
ł	VOLUME	CUMUL.	PURGE	DEPTH TO	1			DISSOL			
TIME	PURGED	VOLUME	RATE	WATER	pH (standard	TEMP (°C)	CON, sortmu)	خ ا		COLOR (describe)	ODOR (describe)
	(gallons)	(galions)	(gpm)	(feet)	units)		o(hg	om) salurat		Clear	1
10:21	× 0	(.0	.16	5.76	6.99	<u> </u>			9 23.0	Ckudy	Sishtoo
10724	-50	1.5	16		6.95	79.99				Cler	17,
10,2	-60	2.0	16		6.95	29.92	- 90	4 1.1	6 18.4	11	11
<del></del>	<del> </del>	<del> </del>	<del>                                     </del>		<del> </del>	<del></del> -				ļ	11
-	<del> </del>	<del> </del>			-	<b></b>	$\rightarrow$			ļ	<u> </u>
<del></del>	<del> </del>	-	<del> </del>		<del> </del>		<del></del>	<del></del>	<del></del>		<u> </u>
	<del> </del>	<del> </del>	<del>                                     </del>		<del> </del>	-	<del></del>	<del></del>	<del></del>	<del> </del>	
	<del> </del>	<del> </del>	<del> </del>		<b>┤</b> -	-		<del>-   -</del>		<del></del>	<del>                                     </del>
			<del></del>		+	<del> </del>				<del> </del>	<del> </del>
WELL CAPAC	ITY (Gallons Per Fo	oct): 0.7	5" = 0.02; 1" = 0	1.04; 1.25" =	0.06; 2"=	0.16; 3" = 0.37	'; 4" = 0.65;	5" = 1.02;	6"=1.47; 12"=6.88		I
	IDE DIA. CAPAC		1/8" = 0.0006	·		/4" = 0.0026;	5/16" = 0.004;	3/8" = 0.006		8" = 0.016	
PURGING E	QUIPMENT COD	ES: B	= Bailer; BP	= Bładder Pum		P = Electric Subm	<del></del> -	PP = Perist	altic Pump; 0 = Other	(Specify)	
SAMPLED	Y (PRINT) / AFF	Though	(i)\r:		<del>-,, / /</del>	SAMPLING D	DATA	<del></del>			<del>,</del>
SAMPLE A	CAAA		( HC(C)) *	SAMPLER(S) S				SAMPLING	AT: 10.27	SAMPLING ENDED AT:	0.51
PUMP OR T	WACALLE TO THE TANKS	L.AV	<del>-</del>	- 1	10300A	<b>↓</b>			<del></del>	ENDED AT:	-,3/
DEPTH IN V			/	ubing Material, coi	DE:	PE		FIELD-FILTERED	( '')	FILTER SIZE:	µm
FIELD DEC	NOTAMINATION:	PUM	IP Y N	1)	TUBING	Y (N	(replaced)	DUPLICAT		A	
	AMPLE CONTAIN			1		AMPLE PRESERV			INTENDED	SAMPLING	SAMPLE PUMP
\$AMPLE ID CODE	CONTAINERS	MATERIA CODE	VOLUME		ervative ISED	ADDED IN F		FINAL pH	ANALYSIS AND / OR	EQUIPMENT	FLOW RATE
AW-2	2	CG	40	<del>                                     </del>	на			P11	METHOD	2FPP	(mL per minute)
AW-2	2	C6	40		на.	80			BTEX/MTRE + VOM: by 82608	1-4	76.6
MW-2	1	AG	1000		None	80			EDB by 8011	RFPP	76.C 125.
MW-2	1	Ye.	1000		2504	100			PAHs by 8270C	AM	125.
MW-2	ı	PE	250			100			TRPH by FL-PRO	000	
		- '-	250	<del>                                     </del>	INO3	250	<b>'</b>		Leed by 60109	MPY _	50.
-						<del>                                     </del>			<del>-</del>	-	
						<del> </del>			<del></del>	<del>                                     </del>	
			1	<del> </del>		<del>                                     </del>		<del></del>	<del></del>	<del> </del>	<del></del>
REMARKS:		<del></del>		Ь			l			L	L
MATERIAL (	ODDER. 1	0-1-1-	4			<del>-,</del> -	<del></del>	·· <u> </u>			
MATERIAL ( SAMPLING!!		G = Amber G P = After Perl:		<ul> <li>Clear Glass;</li> <li>B = Baller;</li> </ul>		olyethlene; = Bladder Pump;	PP = Polypro	oplene; S = 5 Electric Submersit	Silicone; T≃ Teffon;	O = Othe eristaltic Pump	r (Specify)
EQUIPMENT	CODES: RFF	P= Rerverse	Flow Peristalic Pu	mp;	SM = Strav	Method (Tubing			e Punip; PP = Pe = Vacuum Trap;	enstallic Pump 0 = Other (Sper	cify)
TEC.	4 Yba abaua da		to all of the Inform	41.					<u>~~</u>		

2. STABILIZATION CRITERIA FOR RANGE OF VARIATION OF LAST THREE CONSECUTIVE READINGS (SEE FS 2212. SECTION 3) pH: ± 0.2 units Temperature ± 0.2 °C Specific Conductance ± 5% Dissolved Oxygen all readings ≤ 20% saturation (see Table FS 2200-2); optionally, ± 0.2 mg/L or ± 10% (whichever is greater) are addings ≤ 20 NTU; optionally ± 5 NTU or ± 10% (whichever is greater)

SITE NAME:	Mond Herolia											
WELL NO:		MW-3		SAMPLE ID			MW-3			DATE: X	18/11	
			_		Р	URGING DA	ГА			- 0 /	1 0/ /	
WELL		TUBII	NG	WELL	SCREEN	INTERVAL		STATIC DEP	TH _	PURGE P	UMP TYPE	PP
DIAMETER	(Inches): 2	DIAM	ETER (inches):	1/4 DEPTI	<del>1</del> :	feet to	feet	TO WATER (	<sub>feel):</sub> 5	70 OR BAILE	R:	PP
WELL VOLUME PURGE: 1 Well Volume = (TOTAL WELL DEPTH - STATIC DEPTH TO WATER) X WELL CAPACITY												
(only fill out if applicable)												
			= (	<u> </u>	feet -	5.70	_	feet) X			oot = -99	gallons
	NT VOLUME P	URGE: 1 EQU	JIPMENT VOL	= PUMP V	OLUME	+ (TUBING CAPA	CITY X	TUBING L	ENGTH)	+ FLOW CELL VO	LUME	
(only fall out	if applicable)			= n:	allons + (	gallor	s/foot X		feet) +	gallons	×	gallons
INITIAL DIMO OF THOMAS												
DEPTHINY	/ELL (feet):	1	DEPTH IN WE		וואו	TATED AT:	06	ENDED AT:	118	PURGED (gallons):	2.0	Sel
		CUMUL.		DEPTH .					OLVED			ĺ
TIME	VOLUME	VOLUME	PURGE RATE	TO WATER	pН	TEMP	COND	·	GEN	TURBIDITY	COLOR	ODOR
	PURGED (gallons)	PURGED (gallons)	(gpm)	(feet)	slandard unils)	(°C)	(umnos/o	cm (ctrcler ת satur	1975 or %	(NTLUs)	(describe)	(describe)
11:12	0	1.0	-16 5	1 94 -	00.	30.14	1.27	<del>`  </del> -	58	20.2	Courty	7/2//
11 4	50	1.5	.16	3 7 7	0.96	<del>,</del>	172	-		168	1 1/	-4/3/h/002
नामंत्र	-50				0.91	30.66		1 1.	42		colonless	
11110	1.30	2.0	14	11	0.11	30.02	[22 0		24	15.1		- <i>//</i>
. —		<del>  -</del>										
	<del></del>					ļ <del></del>			]			
						<del> </del>			{			
						ļ <u> </u>						
				<u> </u>								
		L										
	ITY (Gallions Per Fo	-			2"=0.		4" = 0.65;	5" = 1,02;	6" = 1.47	7; 12 = 5.88		1
	IDE DIA. CAPAC QUIPMENT CODI		1/8" = 0.0006;	3/16" ≈ 0.001 Bladder Pump;	-	" = 0,0026; 5/1 " = Electric Submersi	6" = 0.004;	3/8" = 0.0	06; 1: Istaltic Pun		= 0.016	
ronding E	QUARENT COD	23. <b>0</b> -E	2011CI, DF-	Bladder Fully;	/ \ A	AMPLING DAT		rr-ru	Island Pun	np; O=Omer(	эреску) -	
G4140/F0 F			- Mich		<del>/ //</del>	AIII LING DA		···-1				
SAMPLEUE	BY (PRINT) / AFFI	LIAIDN:	111 (406)	AMPLER(S) AIRNA	JURIS .			SAMPLI		11.14	SAMPLING ENDED AT:	ל כווו
	_ Man	the 12	M10 /	IN	M	4				11.10	LINCO AT.	11,38
PUMP OR T		•	<b>~1</b>	BING	, ,	श <sub>र्व</sub>	- !	FIELD-FILTER		YN	FILTER SIZE:_	μm
	ONTAMINATION:	PUMP	Y /8	ATERIAL CODE:	BING	Y N (rep		Filtration Equip DUPLIC		<u> </u>		
	AMPLE CONTAIN		————(- <del>-</del>	,		MPLE PRESERVATI		Doreio	T	INTENDED	SAMPLING	SAMPLE PUMP
\$AMPLE ID	#	MATERIAL	T	PRESERVA		TOTAL VO		FINAL	- ANA	LYSIS AND / OR	EQUIPMENT	FLOW RATE
CODE	CONTAINERS	CODE	VOLUME	USED		ADDED IN FIEL		рΗ		METHOD	CODE	(mL per minute)
WW-3	2	CG.	40	на		80		-	рте	EX/MTBE by 82608	REPT	2G.C
W/V-3	1	ΑG	1000	None		1000			1	PAHs by 8270C	ASI	123
MW-3	1	AG	1000	H2504		1000					An	125.
WilA	·	, AB	1000	12304					_	TRPH by FL-PRO	11/2	12. 3-
			<del> </del>	<del></del>		<del>                                     </del>			1			
		<del></del>	<del> </del>	ļ		<del> </del>	$\longrightarrow$		+			
		<u> </u>	<del> </del>			<del> </del> _						
			<u> </u>									
			<u></u> _									
REMARKS:		-										
MATERIAL	CODES: A	G = Amber Gias	e' CO	Clear Glass;	pE - Da	hvothlose D	D = Dohn	plane: e	u Olisana	T = Telle=+	7 · 0 · -	r (Specify)
SAMPLING		P = After Pensta		B = Bailer:		bladder Pump;	P = Polypro ESP = I	piena; s Electric Subme	= Silicone; rsible Pum		o ≃ Otne ristaltic Pump	r (Specify)
EQUIPMEN			nu Perietalija Du	•		Maihad (Tubina Gra			T = Vacus		O = Olber / See	

NOTES: 1. The above do not constitute all of the information required by Chapter 62-160, F.A.C.

<sup>2.</sup> STABILIZATION CRITERIA FOR RANGE OF VARIATION OF LAST THREE CONSECUTIVE READINGS (SEE FS 2212. SECTION 3) pH:  $\pm$  0.2 units Temperature  $\pm$  0.2 °C Specific Conductance  $\pm$  5% Dissolved Oxygen all readings  $\leq$  20% saturation (see Table FS 2200-2); optionally,  $\pm$  0.2 rngf. or  $\pm$  10% (whichever is greater) urbidity: all readings  $\leq$  20 NTU; optionally  $\pm$  5 NTU or  $\pm$  10% (whichever is greater)

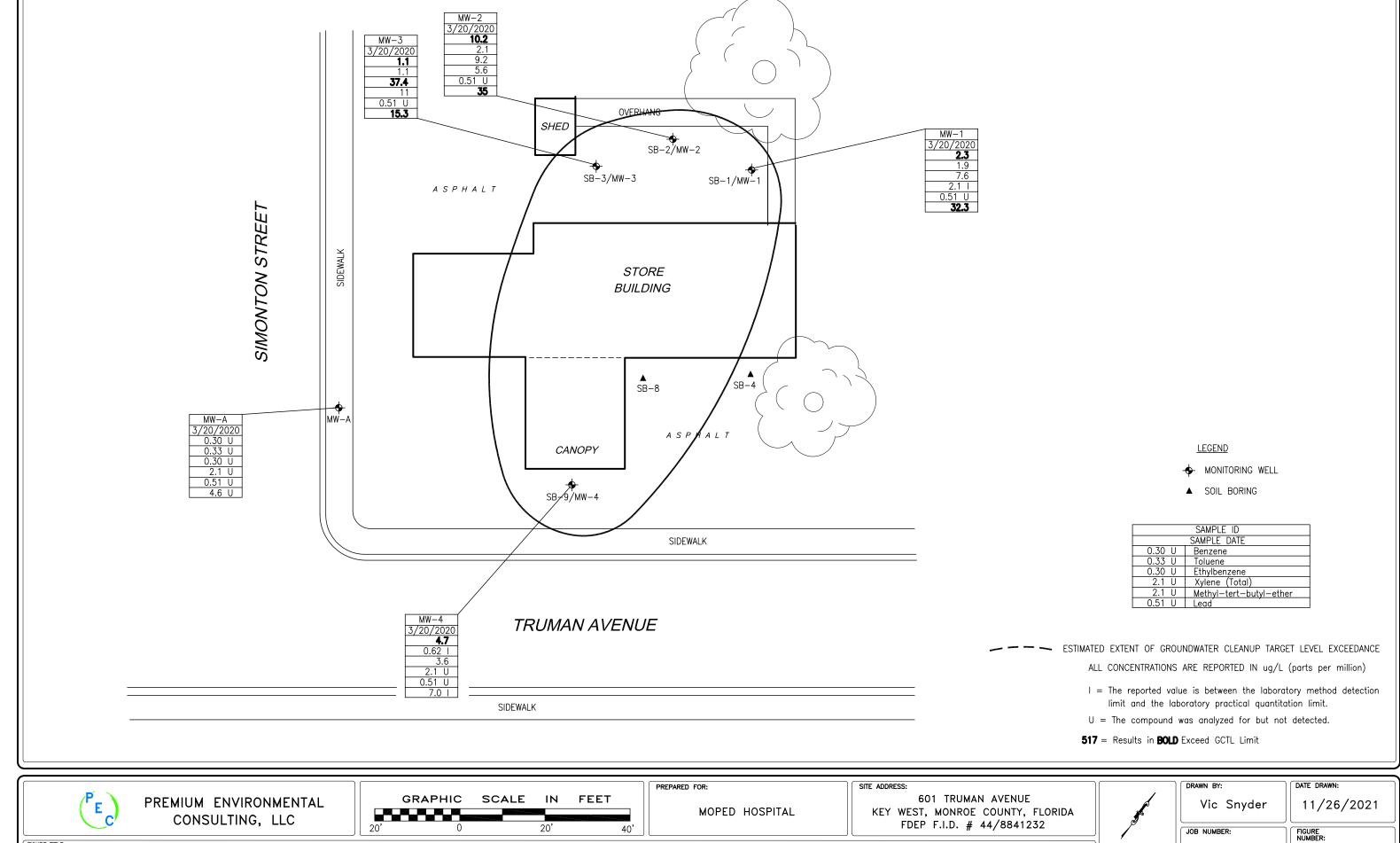
SITE NAME:		Мор	ed Hospital		SITE	TION:		60	1 Truman Avenue, Key	West FL	
WELL NO:		MW-4		\$AMPLE 10		<u> </u>	MW-4		DATE:	1/19///	
_ <del></del>					Р	URGING DA	ГА			· ( * <del>*</del> {//	
WELL	5	Z TUBI		1	SCREEN	INTERVAL		STATIC DEPTH	E 46	E PUMP TYPE	PP P
DIAMETER	(incres).	DIAN	METER (Inches)	<del></del>		feel to		TO WATER (fee	1): OR B	AILER:	
	LUME PURGE: if applicable)	1 Well Volu	ime = (TO	TAL WELL DEPT	н -	STATIC DEPTI	1 TO WAT	ER) X	WELL CAPACITY		
$= (12.35 \text{ feet} - 5.05 \text{ feet}) \times \frac{1}{6} \text{ gallons/foot} = \frac{1.16}{6} \text{ gallons}$											
EQUIPMENT VOLUME PURGE: 1 EQUIPMENT VOL. = PUMP VOLUME + (TUBING CAPACITY X TUBING LENGTH) + FLOW CELL VOLUME (only fill out if applicable)											
INITIAL PUN	IP OR TUBING		FINAL PUMP		llons + (	100110	s/foot X	PURGING	eet) + gallon		gallons
DEPTH IN W		<u> </u>	DEPTH IN WE			IATED AT: 124	00	ENDED AT: (Z	PURGED (gallo	ns): 2	.259/
	VOLUME	CUMUL.	BUDGE	DEPTH /				DISSOLV	1		
TIME	PURGED	VOLUME PURGED	PURGE RATE	TO WATER (	pH standard	TEMP (°C)	COND (µmhos/c			COLOR (describe)	ODOR (describe)
	(gallons)	(gallons)	(gpm)	(feet)	units)	(0)	φ <del>Ωβ/ς</del> π			clean	(describe)
11708	-0	1-25	15 3		7-01	3071	9/9	[70	21.9	Clayde	Stella
1241	.50	1:15]	_ کے ا	11 -	1.01	30,65	919			colonics	11
12314	.80	7.29	<u> </u>	<i>F</i> (	0198	30.62	り入と	1.40	17.	4	//
		<del>  -</del>				<u> </u>	<del></del>			<b></b>	''
<del></del>				<del></del>		<u> </u>	•	<del></del>			. <del>  </del>
	ļ		<del> </del>		1				<del> </del>		<del>                                     </del>
	-	-						-			<b></b>
		<del>                                     </del>	<del></del>								<del></del>
		<del></del>	—— <del> -</del>						<del></del>		
WELL CAPAC	TTY (Gallons Per Fo	ol): 0.75" =	0.02; 1" = 0.0	04; 1.25* = 0.06;	2" = 0.1	6; J <sup>4</sup> = 0.37;	4" = 0,65;	5" = 1.02;	6" = 1.47; 12" = 5.68	<u> </u>	1
	IDE DIA. CAPAC	<del></del>	1/8" = 0.0006; Baller: BP =	3/16" = 0.0014			≈ 0.004;	3/8" = 0.006;	1/2" = 0.010;	5/8" = 0.016	
- OKOMO E	QUIPMENT CODI	CO: D=1	baller; BP=	Bladder Pump;	•	= Electric Submersit MPLING DAT		PP = Perista	illic Pump; 0 = Oth	er (Specify)	
SAMPLED E	Y (PRINT) AFFI	LIATION	l s	AMPLERIS SIGNA		1/	<u> </u>	<del></del>		<del></del>	<del></del>
	Wor	releti		Mun	e			SAMPLING INITIATED		SAMPLING ENDED AT:	12,134
PUMP OR T DEPTH IN Y		6	1	BBING ATERIAL CODE;	V	PE.		FIELD-FILTERED	1	FILTER SIZE:	µm
	ONTAMINATION:	PUMP	Y N		BING	Y N (repl		Filtration Equipme DUPLICATI		/M	
	AMPLE CONTAIN	IER SPECIFICA	TION	· ·	SAI	APLE PRESERVATION			INTENDED	SAMPLING	SAMPLE PUMP
SAMPLE ID	# CONTAINER\$	Material, Code	VOLUME	PRESERVA*	TIVE .	TOTAL VOI		FINAL.	ANALYSIS AND / OR		FLOW RATE
				U\$ED		ADDED IN FIELD	(mr)	- Hq	METHOD	CODE	(mL per minute)
WW-4	5	<i>C</i> 6	40	HCL		80	-+		BTEX/ATBE by 82608	KTPY	1200
MW-4	<u> </u>	AG	1000	None		1000			PAHs by 82700	+ 1111	125.
W-4		AG	1000	12504		1000	-+		TRPH by FL-PRO	1117	1 ~ 2 .
	-		<del> </del>	<del> </del>			_		<del> </del>	-	<del>                                     </del>
			<del> </del>	<del> </del> -						<del> </del>	<del> </del>
			<del> </del>	<del> </del>				1	· · · · · · · · · · · · · · · · · · ·	· <del>  ··-</del>	
<del>-</del>		<del> </del>				<del></del>	-+	<del></del>			<del> </del>
REMARKS:			J	L		<del></del>					<u> </u>
IFAR-11			··								
MATERIAL (		.G = Amber Glas P = After Perista		Clear Glass; B = Baller;		yethlene; PF Bladder Pump;	= Polyprop	elene; S = S electric Submersib	ilicone; T = Tefk	on; 0 = Othe Peristaltic Pump	er (Specify)
EQUIPMENT	CODES: RFF	P= Rerverse Fl	ow Peristalitic Pur	mp; S	M = Straw	Method (Tubing Grav			ve rump; Pr≃ Vacuum Trap;	Penstavic Pump O ≃ Other (Spe	cify)
NOTES:	1. The above do	not constitute	all of the Inform	nation required by	Chapter 62	-160, F.A.C.			<u>'i</u>		<del></del> ,

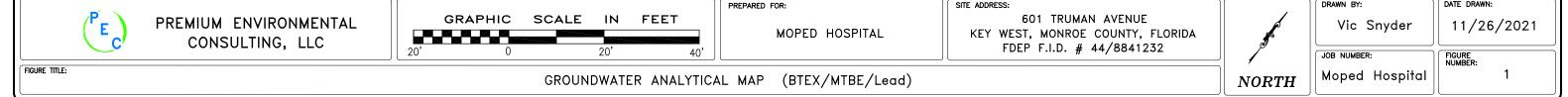
2. STABILIZATION CRITERIA FOR PANGE OF VARIATION OF LAST THREE CONSECUTIVE READINGS (SEE ES 2212. SECTION 3)
pH: ± 0.2 units Temperature± 0.2 °C Specific Conductance ± 5% Dissolved Oxygen all readings ≤ 20% saturation (see Table FS 2200-2);
optionally, ± 0.2 mg/L or ± 10% (whichever is greater) Turbidity: all readings ≤ 20 NTU; optionally ± 5 NTU or ± 10% (whichever is greater)

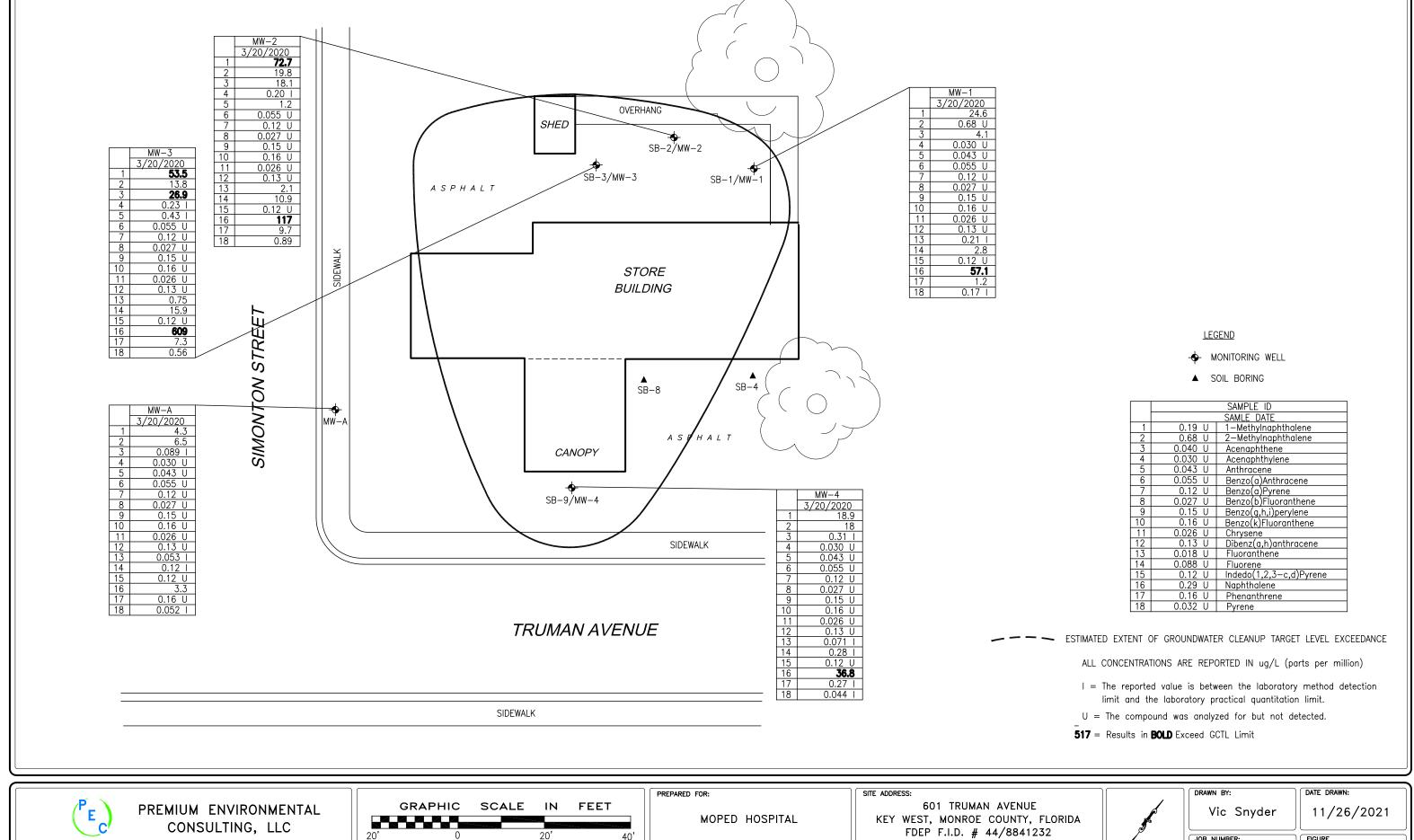
SITE NAME:	-	Moj	ped Hospital		SITE	TION:			01 Truman Avenua, F	Key West Fil.	
WELL NO:		MW-A	**	SAMP			MW-A		DATE:	3/10/11	
				1	Р	URGING DA				-1971//-	
WELL		TUB	BING	W	ELL SCREEN	INTERVAL	S	TATIC DEPTH	PU	JRGE PUMP TYPE	
DIAMETER			METER (Inches		EPTH:	feel lo	feet To	O WATER (fee	1): S-46 OF	R BAILER:	PP _
	LUME PURGE:	1 Well Volu	ume = (T	OTAL WELL D	EPTH -	STATIC DEPTI	H TO WATE	R) X	WELL CAPACIT	Y	
(only fill out if applicable)  = ( 14.20 feet - 5.46 feet) x ( gallons/foot = i 3.9 gallons											
= ( 1 1 - 1 - 1 - 1 - 1 - 2 - 1 - 2 - 1 - 2 - 2											
0450 10				. =	gallons + (		s/foot X	1	eet) + gal	lons =	gallons
	AP OR TUBING	6	FINAL PUM DEPTH IN V	P OR TUBING		RGING NATED AT:		URGING NDED AT:	1/2 TOTAL VOL	.UME 2	. Sogall
DEPTHIN	AETE (IGAI):	CUMUL.	DEFINING	DEPTH	O   INII	I IZ	_, <i>01</i> 0   E	DISSOL		alions): 2	900
ПМЕ	VOLUME	VOLUME	PURGE	то	pН	TEMP	COND	OXYGE		ITY COLOR	ODOR
1 IME	PURGED	PURGED	RATE	WATER	(standard	(°C)	(µmhos/cm	_	10.00		(describe)
Non (	(gallons)	(gallons)	(gpm)	(feet)	units)		or (19/cm)	Saltrain	on)	cler	11
306	0	1.50	.15	5.81	7.30	30.76	501	1-6			Stighton
1309	150	2-0	-65	<u>u_</u>	7.25	3064	500	1.4	7 9.8		11
100	180	250	45	· U	7.20	30.63	500	1.3			11
0										5 0 0 0 0 0 0 0 0 0 0 0 0 0 0 0 0 0 0 0	
						Ĺ					
3_33							12 - 14				
			V-10-0								
	a Angelia Mesaka sa										
<del></del>								1	-		
WELL CAPAC	ITY (Gallons Per Fo	0() 0.75	= 0.02, 1*=	0.04; 1.25 =	0.06; 2"=0.	16; 3" = 0.37;	4" = 0.65;	5" = 1.02;	6" = 1.47; 12" = 5	.88	100 100
	IDE DIA. CAPAC		1/8" = 0.000				6" = 0.004;	3/8" = 0.006;	1/2" = 0.010;	5/8" = 0.016	
PURGING E	QUIPMENT COD	ES: B≃	Bailer; BP	= Bladder Pump		≃ Electric Submersit	DATE OF THE PARTY	PP = Perista	ellic Pump; O =	Other (Specify)	
		A-1			-///	AMPLING DAT	A				
SAMPLED	CALP.	e DALL	Her	SAMPLER(S) SI	Surfury's:	7		SAMPLING INITIATED		SAMPLING ENDED AT:	1/22
PUMP OR T		6		UBING	1-00	DR.	FI	ELO-FILTERED	Y N	FILTER SIZE	µm
DEPTH IN V	VELL (feet): ONTAMINATION:			MATERIAL COD		10	S/76	Iration Equipme			
The second second second second second second				N)	TUBING	Y (N)(repl		DUPLICAT		<u>(Y</u>	-1
SAMPLEID	AMPLE CONTAIN	MATERIAL	T	DOCO	RVATIVE	MPLE PRESERVATI		FINAL	INTENDED ANALYSIS AND	SAMPLING OR EQUIPMENT	SAMPLE PUMP
CODE	CONTAINERS	CODE	VOLUME	200100000000000000000000000000000000000	SED	ADDED IN FIEL		pH	METHOD	CODE	(ml. per minute)
MW-A	2	(6	40		на	80			BTEX/MTBE by 82	DEHI	26.6
MW-A	1	AG	1000	_	ione	1000		•		10.10	125.
MW-A		TARREST A				A			PA3 is by 82700	0.0-1	125.
and.v	11	AG	1000		2504	1000			TRPH by FL-PRO	1911	123
			+	-							
			-	-						- FV - V	
-											
	18 20									l'	
REMARKS:		Trace .		division de la la la la la la la la la la la la la		and the th					
MATERIAL.	CODES: A	G = Amber Gla	ee. 00	= Clear Glass;	BP - P	hatblees	D = D=L=1		2010anar *	Toflog: 5 : 5	has (Case's 1
SAMPLING/		P = After Perist		B = Bailer,		lyethlene; Pl Bladder Pump;	P = Polyprople ESP = Ele	ene; S = 3 ectric Submersit		Teflon; O = Ot PP = Peristaltic Pump	her (Specify)
EQUIPMENT	CODES: RF	PP= Rerverse F	low Peristallic F	խոր;	SM = Straw	Method (Tubing Gra			Vacuum Trap;	O = Other (Sp	pecify)
NOTES:	1. The above do	not constitute	all of the Info	mation require	d by Chapter 62	2-160, F.A.C.	600min.20	33.575			1,3000 VI_1000

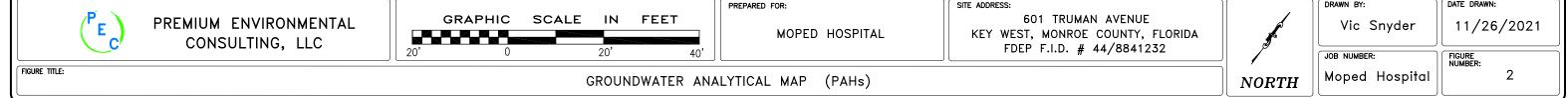
2. <u>STABILIZATION CRITERIA FOR RANGE OF VARIATION OF LAST THREE CONSECUTIVE READINGS (SEE FS 2212. SECTION 3)</u>
pH: ± 0.2 units Temperature± 0.2 °C Specific Conductance±6% Dissolved Oxygen all readings≤ 20% saturation (see Table FS 2200-2);
optionally, ± 0.2 mg/L or ± 10% (whichever is greater) untidity, all readings≤ 20 NTU; optionally ± 5 NTU or ± 10% (whichever is greater)

# EXHIBIT B GROUNDWATER ANALYTICAL MAPS







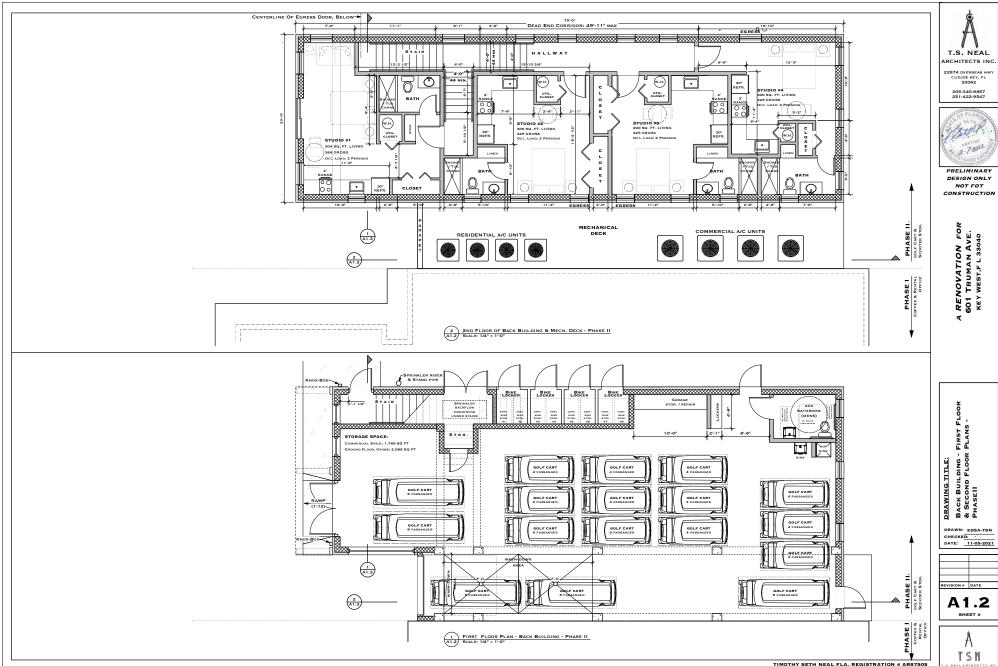




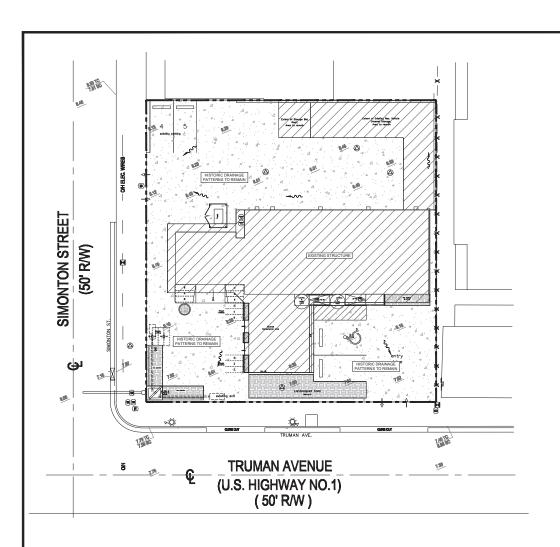
# EXHIBIT C 2021 DEVELOPMENT PLANS













LEGEND

PROJECT LIMITS Ø# .√° ,∞° ROOF AREA CONCRETE DRY DETENTION AREA EXISTING GRADE PROPOSED GRADE STORMWATER PIPE 0 STORMWATER BASIN (NYLOPLAST) STORMWATER INLET

Stormwater Qu	antity Calcu	rations			_
Pre Development					
Project Area		0.235	ac.	10,241.0	zf.
Pervious Area		0.000	ac		af
Impervious Area		0.215	ac.	10,241.0	st
Percent Impervious Area		100.0%			
Information below per SEWMD ERP Vol II					
Rainfall: 25 Year / 24 Hour Event	Pas	9.0	in		
Rainfall: 25 Year / 72 Hour Event	$p_{12}$	12.0	ln.		
Depth to Water Table		4	ft		
Predeveloped Available Storage		8.18	in		
Soil Storage	5	0.00	in		
Q <sub>per</sub> = (P - 0.25) <sup>2</sup>	Que	9.00	in	25YR/24HR	
(P+0.85)	Q <sub>rm</sub>	12.00	in	25YR/72HR	
Runoff Volume (25 year/24 hour design event)	Visuose	2.116	acin		
Runoff Volume (25 year/72 hour design event)	Visuality	2.821	acin		
Post Development					
Project Area		0.235	ac	10,241.0	st
Pervious Area		0.011	20	458.0	st
Impervious Area		0.225	20	9,783.0	st
Percent Impervious Area		95.5%			
Information below per SPWMD ERP Vol II					
Rainfall: 25 Year / 24 Hour Event	Pas	9.0	in		
Rainfall: 25 Year / 72 Hour Event	P12	12.0	in		
Depth to Water Table		4	ft		
Developed Available Storage		0.10	in		
Soil Storage	5	0.17	in		
O (P-0.25) <sup>2</sup>	Q <sub>cor</sub>	8.58	in	25YR/24HR	
(P+0.85)	Qper	11.57	in	2519/72148	
Runoff Volume (25 year/24 hour design event)	Visuose	2.016	ac-in		
Runoff Volume (25 year/72 hour design event)	Visyous	2.721	ac-in		
Volume Difference (25 year/24 hour design event	)				
Queron = Quer - Que	Quantum	-0.42	in		
	V <sub>post-per</sub>	-0.100	acin	(362)	R
Volume Difference [25 year/72 hour design event	9				
Quantum = Quant - Quan	Quality	-0.43	in		

NOTES:
1. REDUCTION IN IMPERVIOUS AREA.
2. HISTORICAL DRAINAGE PATTERNS TO REMAIN THE SAME.

**CONCEPTUAL PLAN - PHASE I** 

CONCEPTUAL DRAINAGE PLAN (PHASE I)

201027

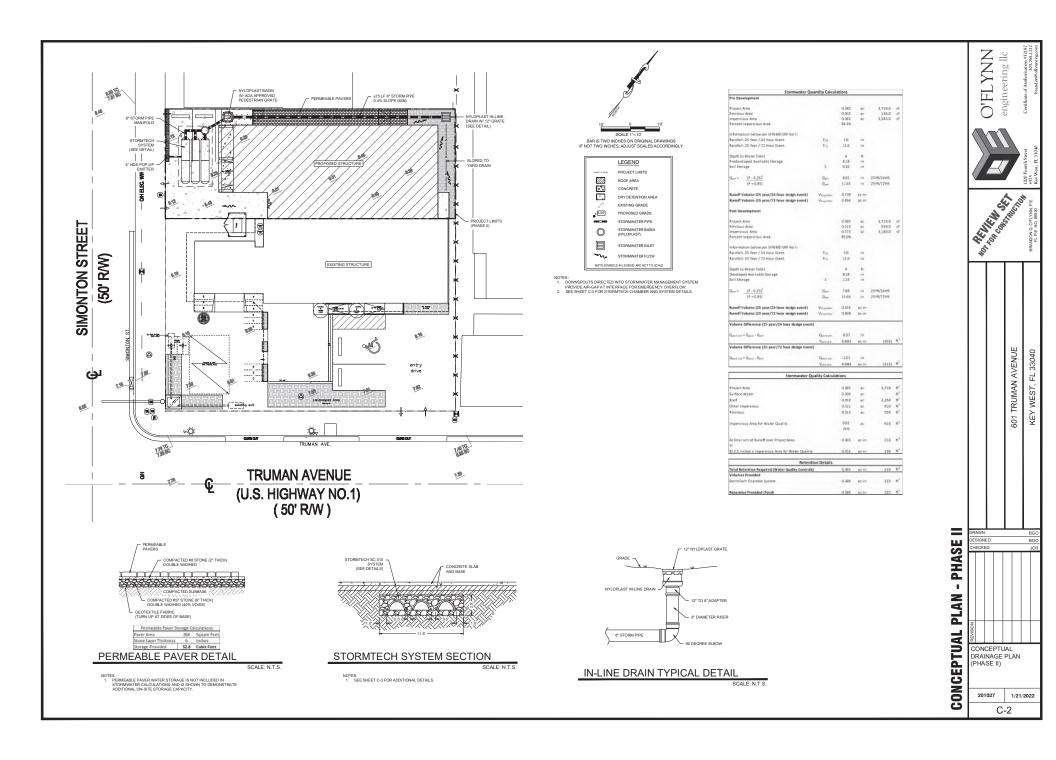
C-1

1/21/2022

601 TRUMAN AVENUE KEY WEST, FL 33040

O'FLYNN engineering Ilc

CIVIL SHEET LIST
C-1 PHASE I CONCEPTUAL PLAN
C-2 PHASE II CONCEPTUAL PLAN
C-3 CIVIL DETAILS





#### STORMTECH CHAMBER SPECIFICATIONS

- CHAMBERS SHALL BE MANUFACTURED FROM VIRGIN POLYPROPYLENE OR POLYETHYLENE RESINS.
- CHAMBER ROWS SHALL PROVIDE CONTINUOUS, UNOBSTRUCTED INTERNAL SPACE WITH NO INTERNAL SUPPORT PANELS THAT WOULD IMPEDE FLOW OR LIMIT ACCESS FOR INSPECTION.
- THE STRUCTURAL DESIGN OF THE CHAMBERS, THE STRUCTURAL BACKFILL, AND THE INSTALLATION REQUIREMENTS SHALL ENSURE THAT THE LOAD FACTORS SPECIFIED IN THE AASHTO LIFED BRIDGE DESIGN.
- CHAMBERS SHALL MEET ASTM F2922 (POLYETHYLENE) OR ASTM F2418-18 (POLYPROPYLENE), "STANDARD SPECIFICATION FOR THERMOPLASTIC CORRUGATED WALL STORMWATER COLLECTION CHAMBERS".
- CHAMBERS SHALL BE DESIGNED AND ALLOWABLE LOADS DETERMINED IN ACCORDANCE WITH ASTM F2787, "STANDARD PRACTICE FOR STRUCTURAL DESIGN OF THERMOPLASTIC CORRUGATED WALL STORMWATER
- ONLY CHAMBERS THAT ARE APPROVED BY THE SITE DESIGN ENGINEER WILL BE ALLOWED. THE CHAMBER MANUFACTURER SHALL SUBMIT THE FOLLOWING UPON REQUEST TO THE SITE DESIGN ENGINEER FOR APPEROVED LIFERING CHAMBERS TO THE PROJECT SITE:

- A STRUCTURAL EVALUATION SEALED BY A REGISTERED PROFESSIONAL ENGINEER THAT DEMONSTRATES THAT THE LOAD FACTORS SPECIFICD IN THE AASHTO LIFTO BRIDGE DESION SPECIFICATIONS, SECTION 12.12, ARE MET. THE SOVER CREEP MOLILIED DATA SPECIFIED IN ASTIF A222 WHIST SE USED AS PART OF THE AASHTO STRUCTURAL EVALUATION TO VERPY LONG-TERM PERFORMANCE. STRUCTURAL CROSS SECTION DETAIL ON WHICH THE STRUCTURAL EVALUATION IS BASED.
- CHAMBERS AND END CAPS SHALL BE PRODUCED AT AN ISO 9001 CERTIFIED MANUFACTURING FACILITY.

#### INSPECTION & MAINTENANCE

- - B. ALL ISCATOR ROWS
     IN ENAMOR COVER FROM STRUCTURE AT UPSTREAM END OF SOLATOR ROW
     USING A RASHLIGHT, RSPECT DOWN THE SOLATOR ROW THROUGH OUTLET PIPE
     IN MIRRORS NO PICES OR CAMERIS MAN YES USED TO ANGID A COME PER SPACE ENTRY
     IN FOLLOW GIBHA REQULATIONS FOR COMPRED SPACE ENTRY IF ENTERING MANAGLE
     IS SOLMENT & A, CAR AGOLE, 12 (Bossill) PROJECT DESTEP J. F. BOT, PROCEED TO SETEP.
- STEP 2) CLEAN OUT ISOLATOR ROW UISING THE JETUAL PROCESS

  A. A FRED DULKERT CLEANING NOZIZE WITH REAR FACING SPREAD OF 45" (1.1 m) OR MORE IS PREFERRED.

  B. APPLY MILLTER PASSES OF JETVAL UNTIL BACKFLUSH WATER IS CLEAN.
  C. VACUMUS STRUCTURE SUMP AS REQUIRED.
- STEP 3) REPLACE ALL COVERS, GRATES, FILTERS, AND LIDS; RECORD OBSERVATIONS AND ACTIONS.
- STEP 4) INSPECT AND CLEAN BASINS AND MANHOLES UPSTREAM OF THE STORMTECH SYSTEM.

#### NOTES

- INSPECT EVERY 6 MONTHS DURING THE FIRST YEAR OF OPERATION, ADJUST THE INSPECTION INTERVAL BASED ON PREVIOUS OBSERVATIONS OF SEDIMENT ACCUMULATION AND HIGH WATER ELEVATIONS.

System Volume an	d Bed Size
Installed Storage Volume:	323.35 cubic ft.
Storage Volume Per Chamber:	14.70 cubic ft.
Number Of Chambers Required:	6
Number Of End Caps Required:	6
Chamber Rows:	3
Maximum Length:	20.75 ft.
Maximum Width:	11.50 ft.
Approx. Bed Size Required:	238.61 square ft
System Compo	onents

#### IMPORTANT - NOTES FOR THE BIDDING AND INSTALLATION OF THE SC-310/SC-740 SYSTEM

- STORMTECH SC:310 & SC:740 CHAMBERS SHALL NOT BE INSTALLED UNTIL THE MANUFACTURER'S REPRESENTATIVE HAS COMPLETED A PRE-CONSTRUCTION MEETING WITH THE INSTALLERS.
- STORMTECH SC-310 & SC-740 CHAMBERS SHALL BE INSTALLED IN ACCORDANCE WITH THE "STORMTECH SC-310/SC-740/DC-780 CONSTRUCTION GUIDF"
- CHAMBERS ARE NOT TO BE BACKFILLED WITH A DOZER OR AN EXCAVATOR SITUATED OVER THE CHAMBERS. STORMTECH RECOMMENDS 3 BACKFILL METHODS:
- STORMTECH RECOMMENDS 3 BACKFILL METHODS:

  STONE-SHOOTER LOCATED OFF THE CHAMBER BED.

  BACKFILL AS ROWS ARE BUILT USING AN EXCAVATOR ON THE FOUNDATION STONE OR SUBGRADE.

  BACKFILL FROM QUISIDE THE EXCAVATION USING A LONG BOOM HOE OR EXCAVATOR.
- 4. THE FOUNDATION STONE SHALL BE LEVELED AND COMPACTED PRIOR TO PLACING CHAMBERS.
- 5. JOINTS BETWEEN CHAMBERS SHALL BE PROPERLY SEATED PRIOR TO PLACING STONE. 6. MAINTAIN MINIMUM - 6" (150 mm) SPACING BETWEEN THE CHAMBER ROWS.
- 7 FMRFDMENT STONE SURROUNDING CHAMBERS MUST BE A CLEAN CRUSHED, ANGULAR STONE SIA 27 (20.50 mm).
- 8. THE CONTRACTOR MUST REPORT ANY DISCREPANCIES WITH CHAMBER FOUNDATION MATERIALS BEARING CAPACITIES TO THE SITE DESIGN FINDWEER
- ADS RECOMMENDS THE USE OF "FLEXSTORM CATCH IT" INSERTS DURING CONSTRUCTION FOR ALL INLETS TO PROTECT THE SUBSURFACE STORMWATER MANAGEMENT SYSTEM FROM CONSTRUCTION SITE RUNOFF.

#### NOTES FOR CONSTRUCTION EQUIPMENT

NOTE: ALL DIMENSIONS ARE NOMINAL

- STORMTECH SC-310 & SC-740 CHAMBERS SHALL BE INSTALLED IN ACCORDANCE WITH THE "STORMTECH SC-310/SC-740/DC-750 CONSTRUCTION GUIDE".
- 2. THE USE OF CONSTRUCTION EQUIPMENT OVER SC-310 & 9C-740 CHAMBERS IS LIMITED:
- INC USE OF CONSTRUCTION EQUIPMENT COVER 5.5.19.8 5.C.140 CHAMBERS IS LIMITED.


  \*\*NO EQUIPMENT IS ALLOWED ON BRICK CHAMBERS.

  \*\*NO RIBBERT REPOLLOWEDS, DUMP TRUCKS, OR EXCANATIONS ARE ALLOWED UNIT, PROPER FILL DEPTHS ARE REACHED IN ACCIONABLEW WITH HE "STORMITED SO JOSES ZAUGO CONSTRUCTION QUICE".

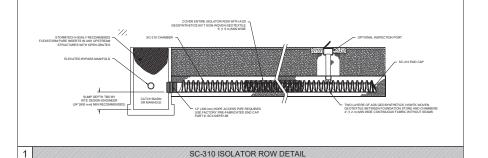
  \*\*WEIGHT LIMITS FOR CONSTRUCTION EQUIPMENT CAN BE FOUND IN THE "STORMITECH 5.5.19/5.C.140/C-780 CONSTRUCTION QUICE".

USE OF A DOZER TO PUSH EMBEDMENT STONE BETWEEN THE ROWS OF CHAMBERS MAY CAUSE DAMAGE TO THE CHAMBERS AND IS
NOT AN ACCEPTABLE BACKFILL METHOD. ANY CHAMBERS DAMAGED BY THE "DUMP AND PUSH" METHOD ARE NOT COVERED UNDER
THE STORMEROH STANDARD WARRANTY.

CONTACT STORMTECH AT 1-888-902-2694 WITH ANY QUESTIONS ON INSTALLATION REQUIREMENTS OR WEIGHT LIMITS FOR CONSTRUCTION EQUIPMENT.



SC-310 TECHNICAL SPECIFICATIONS



#### ACCEPTABLE FILL MATERIALS: STORMTECH SC-310 CHAMBER SYSTEMS

ı		MATERIAL LOCATION	DESCRIPTION	CLASSIFICATIONS	REQUIREMENT	
	D	FINAL FILL: FILL MATERIAL FOR LAYER 'O' STARTS FROM THE TOP OF THE 'C' LAYER TO THE BOTTOM OF FLEXIBLE PAVEMENT OR UNPAVED FINISHED GRADE ABOVE. NOTE THAT PAVEMENT SUBBASE MAY BE PART OF THE 'D' LAYER	ANY SOIL/ROCK MATERIALS, NATIVE SOILS, OR PER ENGINEERS PLANS, CHECK PLANS FOR PAVEMENT SUBGRADE REQUIREMENTS.	N/A	PREPARE PER SITE DESIGN ENGINEER'S PLANS. PAYED INSTALLATIONS MAY HAVE STRINGENT MATERIAL AND PREPARATION REQUIREMENTS.	
	С	INITIAL FILL: FILL MATERIAL FOR LAYER 'C' STARTS FROM THE TOP OF THE EMBEDMENT STONE (B' LAYER) TO 16" (MS0 mm) ABOVE THE TOP OF THE C'AMBEER NOTE THAT PAVEMENT SUBBASE MAY BE A PART OF THE 'C' LAYER.	GRANULAR WELL-GRADED SOILADGREGATE MIXTURES, <55%. FINES OR PROCESSED AGGREGATE. MOST PAVEMENT SUBBASE MATERIALS CAN BE USED IN LIEU OF THIS LAYER.	OR	BEGIN COMPACTIONS AFTER 12" (300 mm) OF MATERIAL OVER THE CHAMBERS B REACHED. COMPACT ADDITIONAL LAYERS IN 6" (190 mm) MAS LIFES TO A MIN. 95% PROCTOR DENSITY FOR WELL GRADED AM TERNIL AND 95% REA TIVE MATERIALS, ROLLER GROSS WHILLE WEIGHT NOT TO EXCEED 12:00 Its (53 NN), DYMANIC FORCE NOT TO EXCEED 2000 Its (98 NN).	
		EMBEDMENT STONE: FILL SURROUNDING THE CHAMBERS FROM THE FOUNDATION STONE (A' LAYER) TO THE 'C' LAYER ABOVE.	CLEAN, CRUSHED, ANGULAR STONE	#57 STONE	NO COMPACTION REQUIRED.	
	A	FOUNDATION STONE: FILL BELOW CHAMBERS FROM THE SUBGRADE UP TO THE FOOT (BOTTOM) OF THE CHAMBER	CLEAN, CRUSHED, ANGULAR STONE	AASHTO M43 <sup>1</sup> 3, 357, 4, 467, 5, 56, 57	PLATE COMPACT OR ROLL TO ACHIEVE A FLAT SURFACE 3.3	

- ESIGNATIONS ARE FOR GRADATIONS ONLY. THE STONE MUST ALSO BE CLEAN, CRUSHED, ANGULAR, FOR EXAMPLE, A SPECIFICATION FOR 14 STONE WOULD STATE: "CLEAN, CRUSHED TO MAS) STONE".
- (AMSCHOMAS) CHARM.

  MANACHINA SCHREIBENTS ARE MET FOR I'X LOCATION MATERIALS WHEN PLACED AND COMPACTED IN 6" (150 HHM) (MAX) LIFTS USING TWO FULL COVERAGES WITH A VIBRATORY COMPACTOR.

  MATION SURFACES MAY BE COMPROMISED BY COMPACTION, FOR STANDARD DESIGN. CAD CONDITIONS, A FLAT SURFACE MAY BE ACHEVED BY RAKING OR DRAGGING WITHOUT COMPACTION.

ADS GEOSYNTHETICS 601T NON-WOVEN GEOTEXTILE ALL AROUND	_		
CLEAN CRUSHED, ANGULAR STONE IN A & B LAYERS		PAVEMEN BY SITE D	IT LAYER (DESIGNED ESIGN ENGINEER)
PERMETER STONE (SEE NOTE 5)	8	TO ROTACH OF PLEASE E PRIMERENT FOR CHAPASTO BUT FLALANDON INVESTE RATE THO PRIOR VEHICLES SAME OCCUR, INCREMENT OF OUT (60 mm).	6" (150 mm) 8" (2.4 m) (450 mm) MIN" MAX
(CAN BE SLOPED OR VERTICAL)			16" (406 mm)
12" (300 mm) MIN SC-311		6° 34° (864 mm) —	DEPTH OF STONE TO BE DETERMINED BY SITE DESIGN ENGINEER 6" (150 mm) MIN 12" (300 mm) MIN

#### NOTES:

3

- . SC-110 CHAMBERS SHALL CONFORM TO THE REQUIREMENTS OF ASTM PAYS "STANDARD SPECIFICATION FOR POLYPROPYLENE (PP) CORRUDATED WALL STORMWATER COLLECTION CHAMBERS", OR ASTM F2922 "STANDARD SPECIFICATION FOR POLYETHYLENE (PE) CORRUGATED WALL STORMWATER COLLECTION CHAMBERS".
- 2 SC-316 CHAMBERS SHALL BE DESIGNED IN ACCORDANCE WITH ASTM F2787 "STANDARD PRACTICE FOR STRUCTURAL DESIGN OF THERMOPLASTIC CORRUPATED WALL STORMMATER COLLECTION CHAMBERS".
- 9 \*\*ACCOTAGE CILI MATEDIA 9\* TABLE ABOAL DO TABLE A 4. THE SITE DESIGN ENGINEER IS RESPONSIBLE FOR ASSESSING THE BEARING RESISTANCE (ALLOWABLE BEARING CAPACITY) OF THE SUBGRADE SOLS AND THE DEPTH OF FOUNDATION STONE WITH CONSIDERATION FOR THE RANGE OF EXPECTED SOLL MOISTURE CONDITIONS.
- 5. DERIMETER STONE MIST BE EXTENDED HORIZONTALLY TO THE EVCAVATION WALL FOR BOTH VERTICAL AND SLOPED EXCAVATION WALLS.


SC-310 CROSS SECTION DETAIL

ESIGNED 2 PLAI CONCEPTUAL DETAILS 201027 1/21/2022 C-3

TRUMAN AVENUE KEY WEST, FL 33040

601

O'FLYN! engineering



PLANT SCHEDULE 10" HT X 5" SPRD ※ ○ ※ 10'-12' STD 0 ( 382 24"-37" GA FULL SHRUB AREAS 34.00 18" HT. 18"0.6 Chinese boss FULL 18"-24" OA. 24" 0.0. 12° 0.0

phase 1 landscape area= 519 sq.ft.

SFGSMAT ON

A RENOVATION FOR 601 TRUMAN AVE 601 TRUMAN AVE 8 HIS SMONTON ST 537 FAST, PL 23840

VENTER ENTERPRISE, LLC

MARIUS VENTER

BOS GRIPPIN LANE KEY NEST, FL 33040

BROS FOR

JOHNSTI

JOHNSTI

JOHNSTI

FRO-BET ROMBER

JOCOD X

SALE: 1"

DRAWING SOALE AND BORTH A

PHASE 1: LANDSCAPE PLAN

L1.01

SHEET OF

NOT FOR CONSTRUCTION

