

# Historic Architectural Review Commission Staff Report for Item 9

To: Chairman Bryan Green and Historic Architectural Review Commission

Members

From: Kathleen McDonald, MHP

Historic Preservation Planner II

Meeting Date: June 28, 2022

Applicant: Carlos Rojas

Address: #1103 Watson Street

# Description of Work:

Demolition of non-historic sheds.

# Site Facts:

The property under review contains a historic one-story frame vernacular structure, which is listed on our survey as contributing, with a year built circa 1948. The footprint has been altered and enlarged over time and there are two small, non-historic sheds on the rear elevation of the structure. The property also contains a one-story accessory structure, which is utilized as a carport.

This project received variances to exceed allowed building coverage and impervious surface ratio from the Planning Board in May, 2022. One of the conditions of the approval was that the applicant also apply for an easement for the existing encroachments of a concrete wall and a frame shed over City right-of-way on Virginia Street. The easement has not yet been applied for.

# Ordinances Cited on Review:

• Section 102-217 (3), demolition for non-historic or non-contributing structures of the Land Development Regulations.

# **Staff Analysis:**

The Certificate of Appropriateness under review proposes the demolition of two small sheds attached to the rear of the house at 1103 Watson Street. The sheds are not historic. A proposal to construct an addition at the rear of the house is under review as part of this application.

It is staff's opinion that the request for the demolition of the existing non-historic sheds shall be based on the demolition criteria of Chapter 102 Section 218(b) of the LDR's. The criteria state the following;

- b) The historic architectural review commission shall not issue a certificate of appropriateness that would result in:
  - (1) Removing buildings or structures that are important in defining the overall historic character of a district or neighborhood so that the character is diminished;
    - It is staff's opinion that the removal of the sheds will not have a negative effect on the character of the surrounding neighborhood.
  - (2) Removing historic buildings or structures and thus destroying the historic relationship between buildings or structures and open space;
    - The sheds are non-historic.
  - (3) Removing an historic building or structure in a complex; or removing a building façade; or removing a significant later addition that is important in defining the historic character of a site or the surrounding district or neighborhood;
    - The sheds under review have not acquired historic significance that is important to the site or surrounding district.
  - (4) Removing buildings or structures that would otherwise qualify as contributing, as set forth in <u>section 102-62(3)</u>.
    - It is staff's opinion that the sheds in question will not qualify as contributing elements to the site or to the historic district in the near future.

It is staff's opinion that the Commission can review the request for demolition. If approved, this will be the only required reading for demolition.

# APPLICATION

HARC MAJOR PROJECTS CERTIFICATE OF APPROPRIATENESS \$441 NON-REFUNDABLE BASE APPLICATION FEE - OTHER FEES MAY BE APPLICABLE Rev 09/27/2021



# City of Key West 1300 White Street Key West, Florida 33040

•	ION FEE - OTHER FEES WA	T BE APPLICABLE Rev US	2//2021 E1
	HARC COA#	REVISION #	INITIAL & DATE
	2022-0022		TR
	FLOOD ZONE	ZONING DISTRICT	BLDG PERMIT#

A PRE-APPLICA	TION MEETING WITH HARC STAFF IS REQUIRED	PRIOR TO SUBMITTAL
ADDRESS OF PROPOSED PROJECT:	1103 WATSON STre	et Key West
NAME ON DEED:	JOANNO SHAMON	PHONE NUMBER 440-6124
OWNER'S MAILING ADDRESS:	1103 Watson Street	EMAIL
	JSHANNON@ METCRAF	Et I. com
APPLICANT NAME:	CARLOS PRIAS	PHONE NUMBER 3059233567
APPLICANT'S ADDRESS:	2012 ROOSEVELT Drive	EMAIL ACCY, tect KWA Hotma
	KAY West FL	
APPLICANT'S SIGNATURE:	1/1/2	DATE 4-29-22
ANY PERSON THAT MAKES CHANGES	TO AN APPROVED CERTIFICATE OF APPROPRIATENE	ESS MUST SUBMIT A NEW APPLICATION.
APPLICANT FURTHER STIPULATES THE DESCRIPTION OF WORK, AS DESCRIBEI AND THE SUBMITTED PLANS, THE AFOR PROJECT INCLUDES: REPLACEMENT PROJECT INVOLVES A CONTRIBUTING	L BE THE SCOPE OF WORK THAT IS CONTEMPLATED IT SHOULD FURTHER ACTION BE TAKEN BY THE CI D HEREIN, AND IF THERE IS CONFLICTING INFORMATION EMENTIONED DESCRIPTION OF WORK SHALL BE CONT  OF WINDOWS RELOCATION OF A STRUCTURE STRUCTURE: YES NO INVOLVES A H AT IS INDIVIDUALLY LISTED ON THE NATIONAL REGIS	TY FOR EXCEEDING THE SCOPE OF THE ON BETWEEN THE DESCRIPTION OF WORK ROLLING.  ELEVATION OF A STRUCTURE  HISTORIC STRUCTURE: YES NO
DETAILED PROJECT DESCRIPTION	on including materials, Height, dimensions, so	QUARE FOOTAGE, LOCATION, ETC.
MAIN BUILDING:		
Demolition (Please Fill out and	attach demolition appendix):  54 ed 5 see Plan	
	Page 1 of 2	MAY 1 1 2022 BY:

# APPLICATIONS MUST BE SUBMITTED IN PERSON WITH HARD COPIES BY 3PM ON THE SCHEDULED DEADLINE PLEASE SEND AN ELECTRONIC COPY OF ALL DOCUMENTS CITY\_HARC@CITYOFKEYWEST-FL.GOV

ACCESSORY STRUCTURE(S):

100				
PAVERS:	/	FENCES:		
	Construction of the Constr			
	Appropriate and the second sec			
DECKS:		PAINTING: Yes to match		
1				
SITE (INCLUDING GRADIN	G, FILL, TREES, ETC):	POOLS (INCLUDING EQUIPMENT):		
remove 1	parking space.			
CEPIACE W	parking space- 1+4 grass (GAS, AIC, VENTS, ETC):			
ACCESSORY EQUIPMENT	(GAS, A/C, VENTS, ETC).	OTHER:		
	•			
OFFICIAL USE ONLY:	HARC CON	IMISSION REVIEW	EXPIRES ON	
MEETING DATE:	APPROVED NOT APPROVED	DEFERRED FOR FUTURE CONSIDERATION	INITIAL:	
MEETING DATE:		DEFERRED FOR FUTURE CONSIDERATION	INITIAL:	
MEETING DATE:				
WEETING DATE:	APPROVED NOT APPROVED		INITIAL:	
REASONS OR CONDITIONS:	APPROVEDNOT APPROVED	DEFERRED FOR FUTURE CONSIDERATION	INITIAL:	
	APPROVEDNOT APPROVED		INITIAL:	
	APPROVEDNOT APPROVED		INITIAL:	
	APPROVEDNOT APPROVED		INITIAL:	
REASONS OR CONDITIONS:	APPROVEDNOT APPROVED		INITIAL:	
REASONS OR CONDITIONS:  STAFF REVIEW COMMENTS:	APPROVEDNOT APPROVED	DEFERRED FOR FUTURE CONSIDERATION	INITIAL:	
REASONS OR CONDITIONS:	APPROVEDNOT APPROVED		INITIAL:	

THIS APPLICATION MAY BE REVIEWED BY PLANNING DEPARTMENT STAFF.

# HARC Certificate of Appropriateness: Demolition Appendix

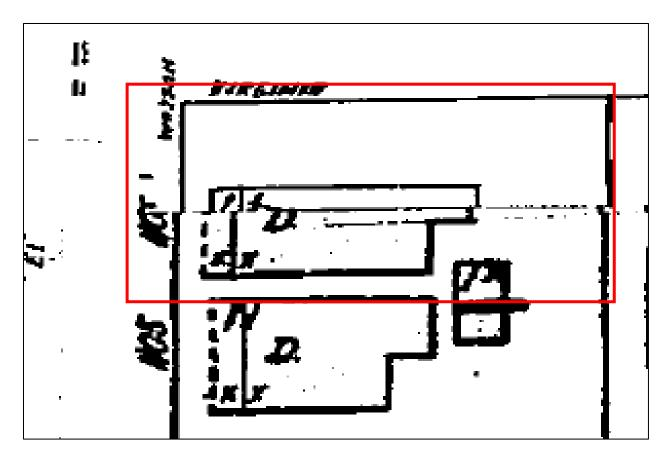
STOT WE COLUMN	City of Key West
War now	KEY WEST, FLORIDA 3304

HARC COA #	INITIAL & DATE
ZONING DISTRICT	BLDG PERMIT #

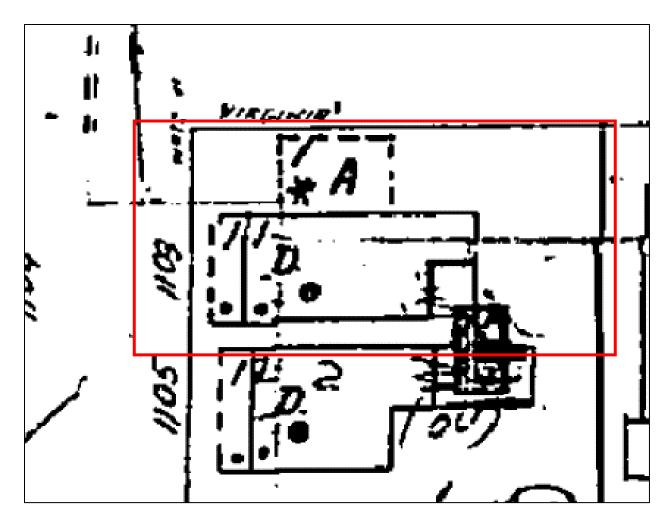
KEY WES	T, FLORIDA 33040
ADDRESS OF PROPOSED PROJECT:	1103 Watson Stroot Low Wast
PROPERTY OWNER'S NAME:	1103 Watson Street Key Wast
APPLICANT NAME:	Cirlos Rojas
Appropriateness, I realize that this proje	d and that the work shall conform to all applicable laws of this jurisdiction. By receiving a Certificate of ect will require a Building Permit approval PRIOR to proceeding with the work outlined above and that a oplication. I also understand that any changes to an approved Certificate of Appropriateness must be
PROPERTY OWNER'S SIGNATURE	25-4-2027 DATE AND PRINT NAME
	DETAILED PROJECT DESCRIPTION OF DEMOLITION
	DETAILED I ROSEOT DEGOME TION OF DEMOLITION
CRITERI	IA FOR DEMOLITION OF CONTRIBUTING OR HISTORIC STRUCTURES:
Before any Certificate of Appropri must find that the following require	iateness may be issued for a demolition request, the Historic Architectural Review Commission ements are met (please review and comment on each criterion that applies);
(1) If the subject of the application is irrevocably compromised by extreme	a contributing or historic building or structure, then it should not be demolished unless its condition is a deterioration or it does not meet any of the following criteria:
(a) The existing condition	on of the building or structure is irrevocably compromised by extreme deterioration.
(2) Or explain how the building or str	ructure meets the criteria below:
	ctive characteristics of a type, period, or method of construction of aesthetic or historic significance in the cant and distinguishable building entity whose components may lack individual distinction.

(b) Is not specifically associated with events that have made a significant contribution to local, state, or national history
(c) Has no significant character, interest, or value as part fo the development, heritage, or cultural characteristics of the
state or nation, and is not associated with the life of a person significant in the past.
(d) Is not the site of a historic event with significant effect upon society.
(e) Does not exemplify the cultural, political, economic, social, or historic heritage of the city.
 (e) Does not exemplify the cultural, political, economic, social, or historic heritage of the city.
(f) Does not portray the environment in an era of history characterized by a distinctive architectural style.
(g) If a part of or related to a square, park, or other distinctive area, nevertheless should not be developed or preserve
 according to a plan based on the area's historic, cultural, natural, or architectural motif.
 (h) Does not have a unique location or singular physical characteristic which represents an established and familiar v

	(i) Has not yielded, and is not likely to yield, information important in history.
	CRITERIA FOR DEMOLITION OF NON-CONTRIBUTING OR NON-HISTORIC STRUCTURES:
1	The following criteria will also be reviewed by the Historic Architectural Review Commission for proposed demolitions. Commission shall not issue a Certificate of Appropriateness that would result in the following conditions (please review comment on each criterion that applies);
-	(1) Removing buildings or structures that are important in defining the overall historic character of a district or neighborhood so that the character is diminished.
	Does not apply
	(2) Removing historic buildings or structures and thus destroying the historic relationship between buildings or structures and open space
	Doos Not Apply
	(3) Removing an historic building or structure in a complex; or removing a building facade; or removing a significant later addition that is important in defining the historic character of a site or the surrounding district or neighborhood.
	(A) Demoving buildings as should use that and different parties of the control of
•	(4) Removing buildings or structures that would otherwise qualify as contributing.
	Not seplicable



1948 Sanborn map with the property at 1103 Watson Street indicated in red.



1962 Sanborn map with the property at 1103 Watson Street indicated in red.

# PROJECT PHOTOS



1965 photo of the house at 1103 Watson Street.



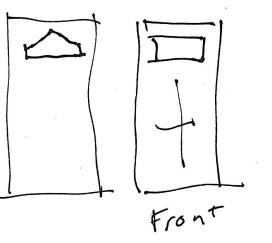
D617 Parol sched

Note

Note

Note

NoriNee Roceived




Bxc/<



Remove Locker/ shed

rear side

-Remove Sheq

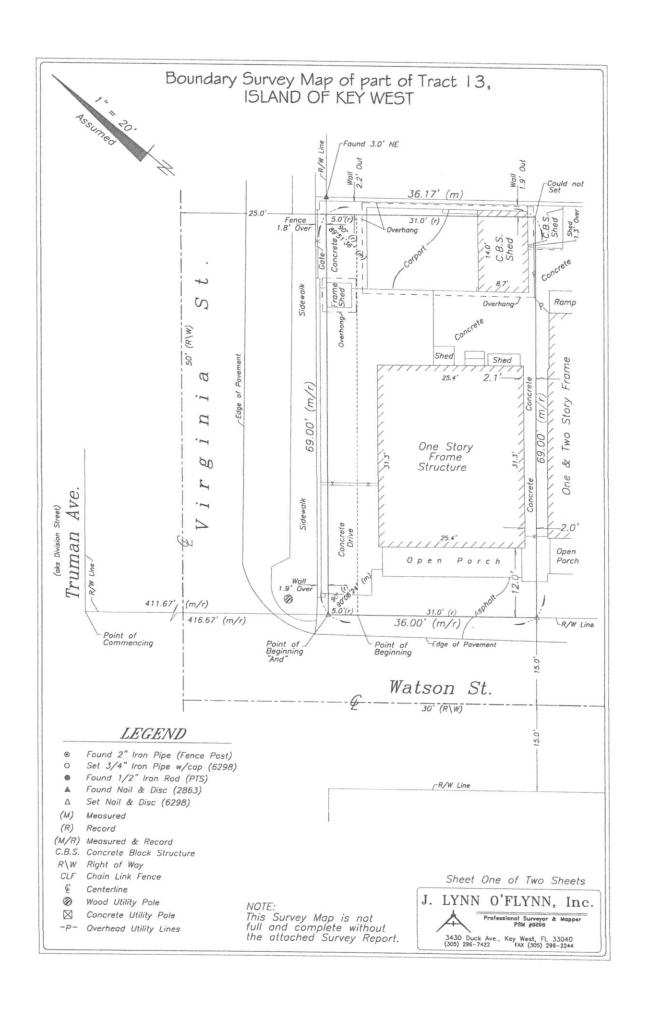


LOFT SIDR



Peno Durings

LeFt sid



# PROPOSED DESIGN

# VARIANCE/ HARC APPLICATION DRAWINGS REMODEL/ BATHROOM ADDITION 1103 Watson Street Key West, Florida January 19, 2022



Carlos O. Rojas Jr, AIA
AR 0016754

2012 Roosevelt Drive Key West, Fl 33040 (305) 923-3567 ArchitectKW@Hotmail.com

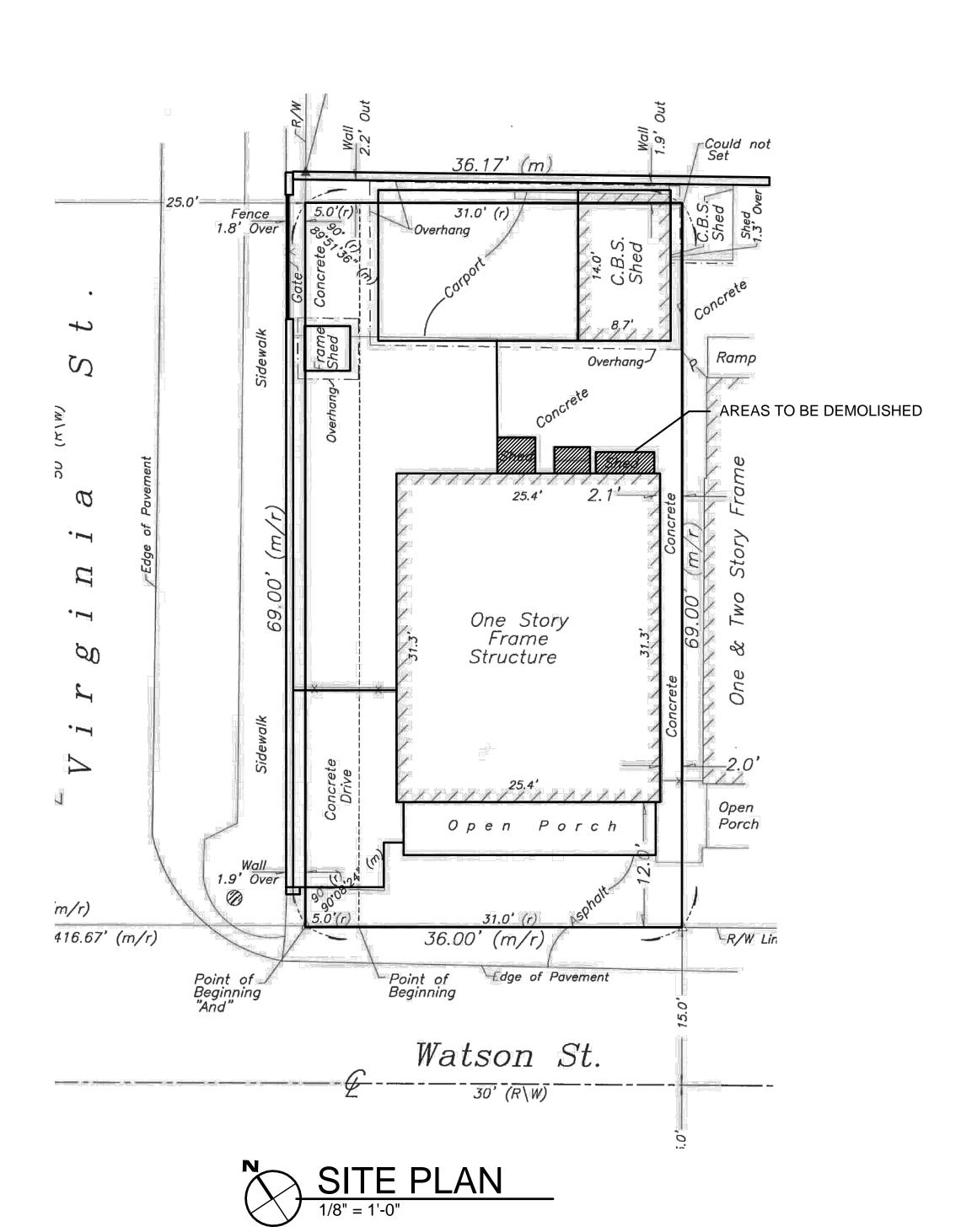
# Schedule of Drawings

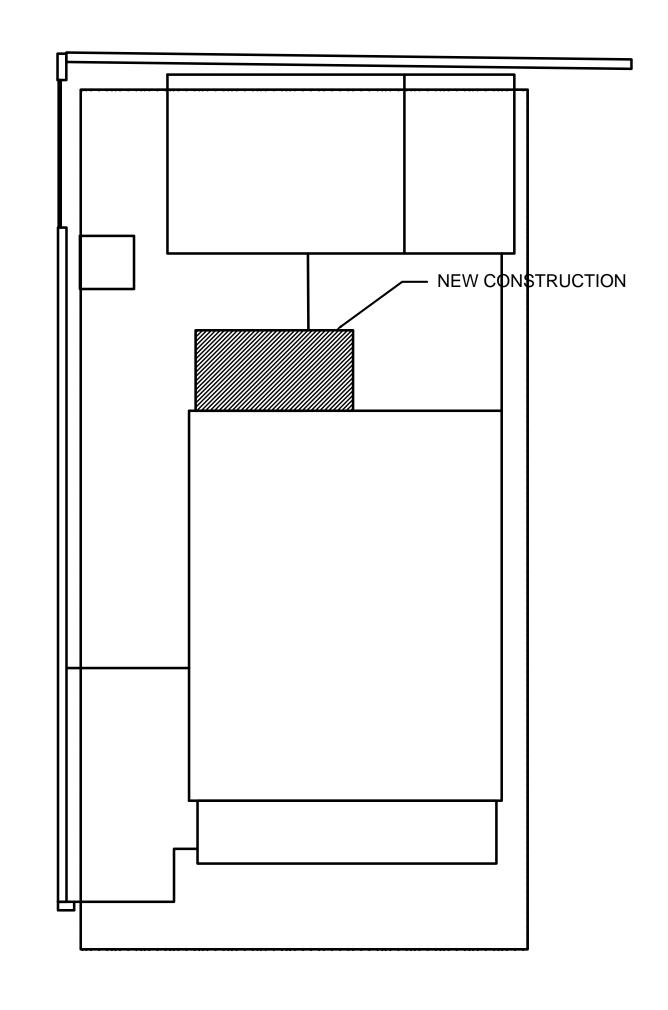
Sht.	Title
T-1	TITLE SHEET SCHEDULE OF DRAWINGS
AB-1	AS BUILT ELEVATIONS
C-1	SITE PLANS
C-2	SITE CALCULATIONS
A-1	1ST FLOOR PLAN
A-2	PROPOSED FRONT AND REAR ELEVATIONS

A-3 PROPOSED SIDE ELEVATIONS

# **Attached Documents**

/ ttdoriod Doddinorito	
Title	
SURVEY/ ELEVATION CERTIFICATE	
WINDOW AND DOOR MANUF. SPEC	









.

Carlos O. Rojas, AIA AR 0016754 2012 Roosevelt Drive Key West, Fl 33040 (305) 292-4870 (305) 923-3567 ArchitectKW@Hotmail.com

Revisions


Carlos O. Rojas, Al. 1103 Watson Street Key West, Florida

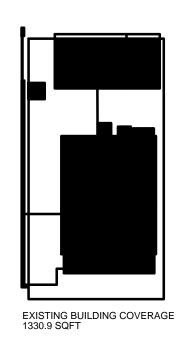
Project Number
0120821

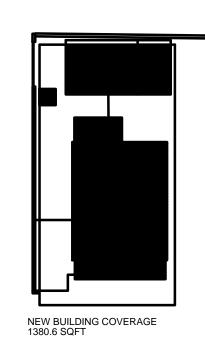
Date
12/8/2021

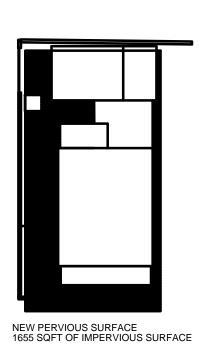
Drawn By
COR

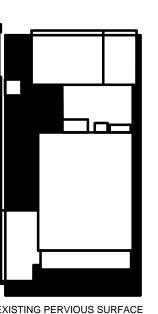
C<sub>1</sub>











EXISTING PERVIOUS SURFACE 1797 SQFT OF IMPERVIOUS SURFACE

SITE CALCULATION DIAGRAMS
SEE SITE TABLE FOR NUMERIC DESCRIPTION

	SIT	E CONDITION	ONS	
	EXISTING CONDITIONS	ALLOWABLE CONDITIONS	PROPOSED CONDITIONS	COMMENTS
DISTRICT	HMDR	HMDR	HMDR	
LOT SIZE	2589 SF	4000 SF MIN	2589 SF	EXISTING HARDSHIP
BUILDING AREA	1330.9 SF	1035 SF	1380.6 SF	EXISTING
BUILDING COVERAGE %	51.3%	40%	53.3%	NONCONFORMITY EXPANDING BY 2%
IMPERVIOUS COVERAGE	1797 SF	1553.4 SF	1655 SF	EXISTING
IMPERVIOUS COVERAGE %	69%	60%	63.9%	NONCONFORMITY REDUCING BY 5.1% IN COMPLIANCE
BUILDING HEIGHT	16'-3"	30'-0"	16'-3"	IN COMPLIANCE
FRONT SETBACK	7'-0"	10'-0"	7'-0"	NOT EXPANDING IN COMPLIANCE
SIDE SETBACK	2'-1"	5'-0"	2'-1"	NOT EXPANDING IN COMPLIANCE
REAR SETBACK	22'-5"	15'-0"	19'-5"	IN COMPLIANCE
STREET SIDE SETBACK	8'-9"	7'-6"	8'-9"	IN COMPLIANCE

# DESIGN DATA:

WIND VELOCITY: 180 MPH ASCE 7 - 10

VELOCITY PRESSURE: 48.1 P.S.F.

WIND IMPORTANCE: 1.0

BUILDING CONDITION: ENCLOSED

EXPOSURE CATEGORY: "C"

WIND PRESSURE COEFFICIENT(S) BASED ON ASCE 7-10

SOIL BEARING 2000 PSF (ASSUMED) COMPACT & TEST ALL FOOTINGS

CONC. @ 28 DAYS 2500 PSI

REINF. STL. - ASTM A615 GR 40 MORTAR TYPE "S"

CONC. MAS. - ASTM 90 OR ASTM C145 (1900 P.S.I. MIN.)

GROUT - 3/8" MIN. AGGREGATE 2,000 PSI

ROOF: LIVE LOAD - 40 PSI DEAD LOAD - 25 PSI

FLOOR LOADING:
LIVING AREAS-----50 PSF (LIVE LOAD)
DECKS/ENTRYS-----40 PSF (LIVE LOAD)

ALL STRUCTURAL WOOD MEMBERS ARE #2 SOUTHERN YELLOW PINE

LIVE LOADS ARE BASED UTILIZING THE TRIBUTARY AREA METHOD (TABLE 1604.6)

I CERTIFY THAT THESE DOCUMENTS COMPLY WITH THE FLORIDA BUILDING CODE 2020.



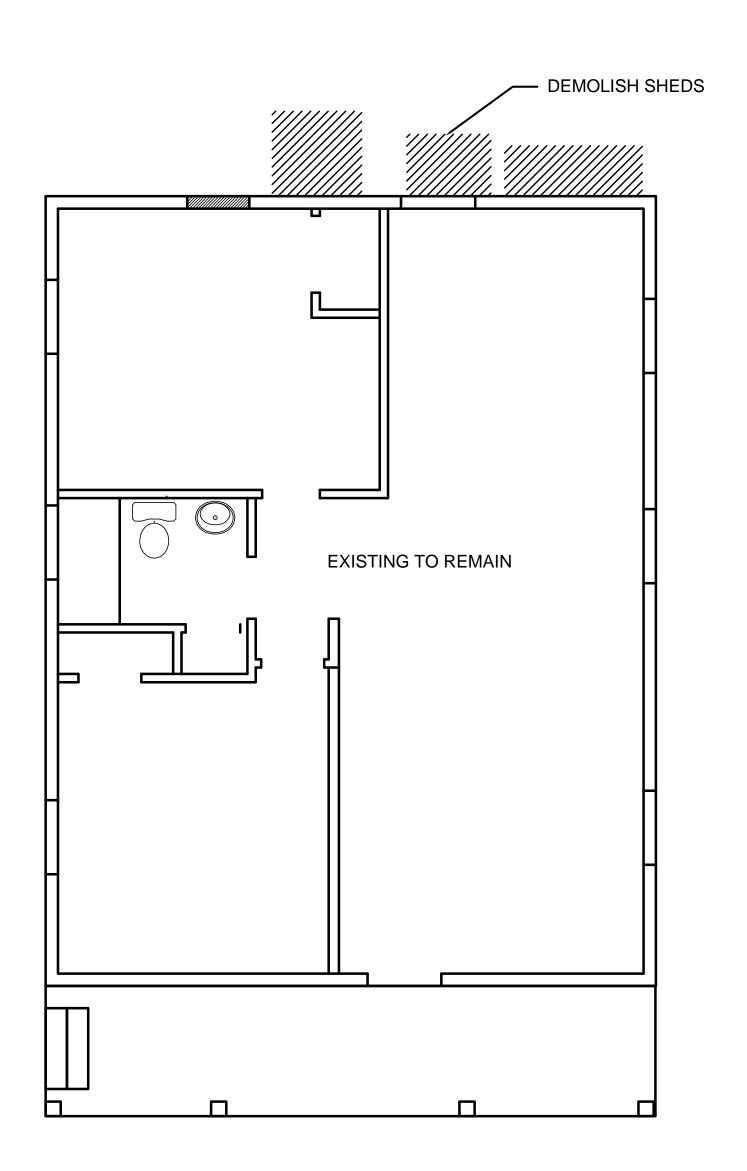
Carlos O. Rojas, AIA AR 0016754 2012 Roosevelt Drive Key West, FI 33040 (305) 292-4870 (305) 923-3567 ArchitectKW@Hofmail.com

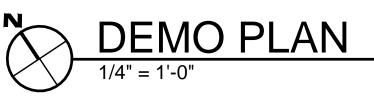
Revisions

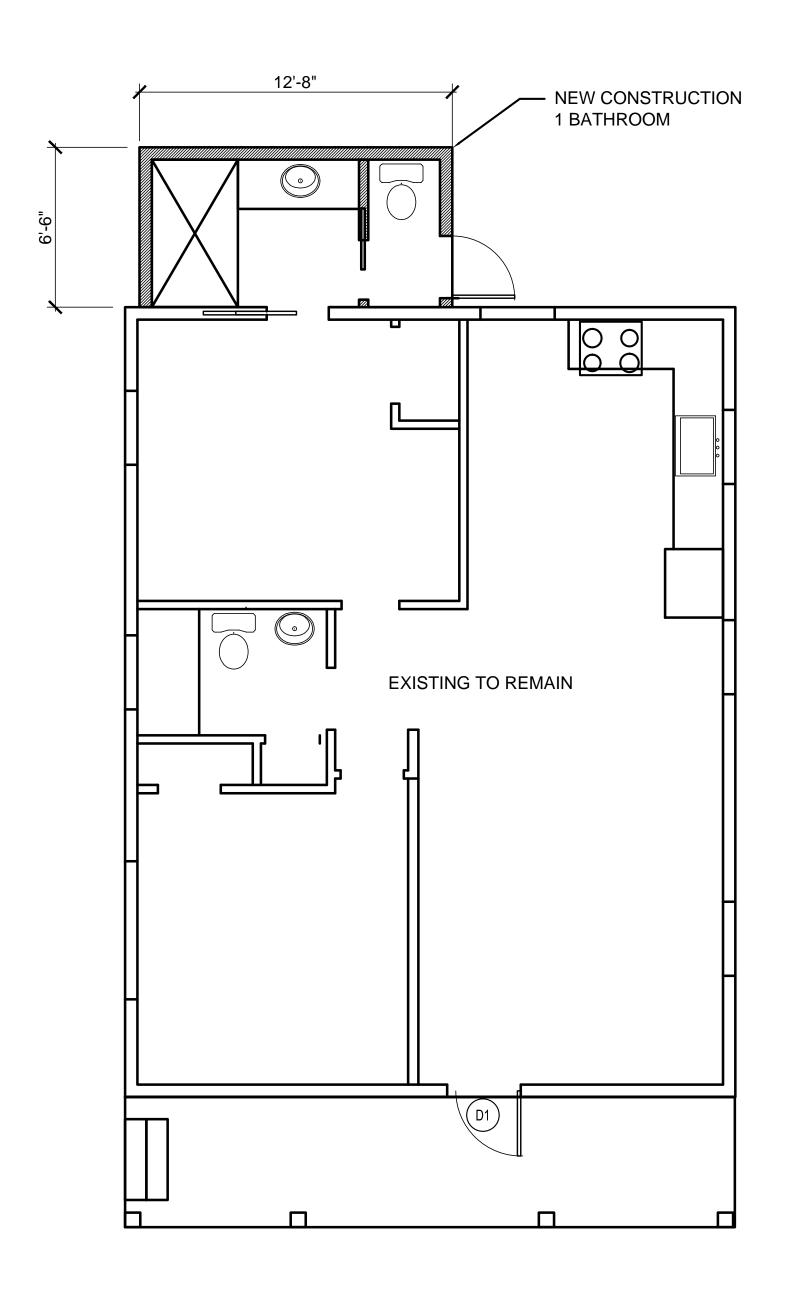
Carlos O. Rojas, Al 1103 Watson Street Key West, Florida

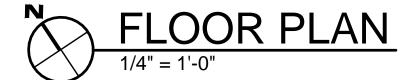
Project Number 0120821

Date 12/8/2021 Drawn By









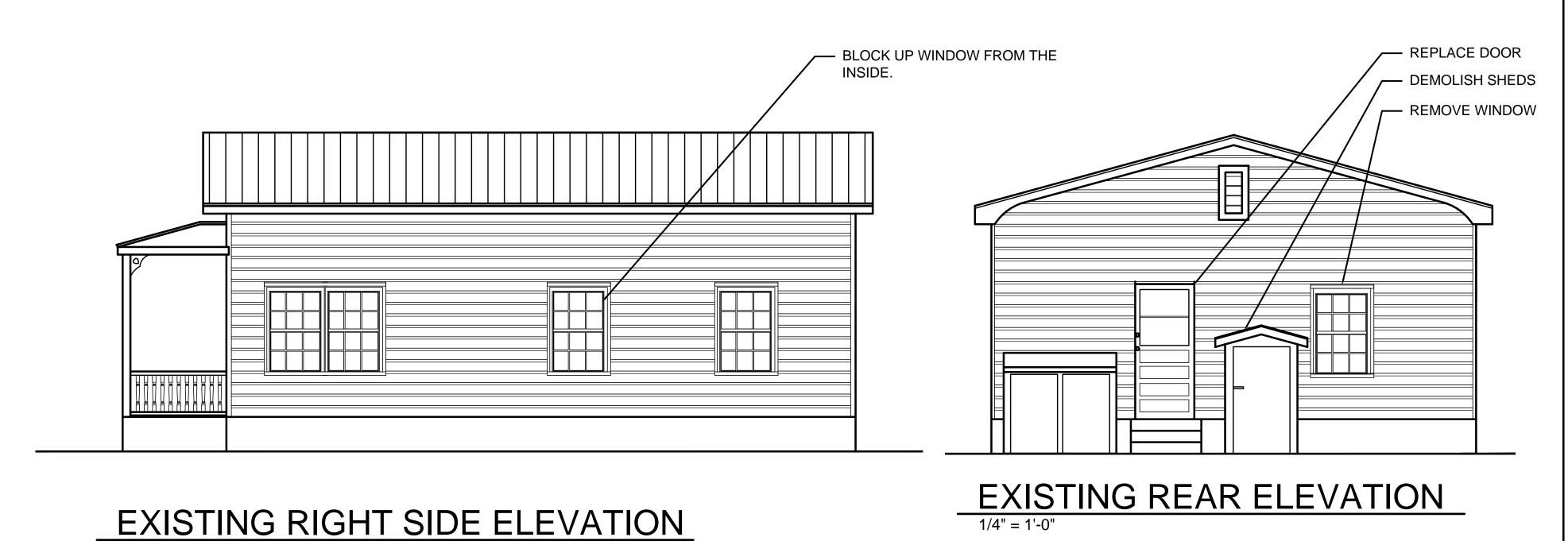


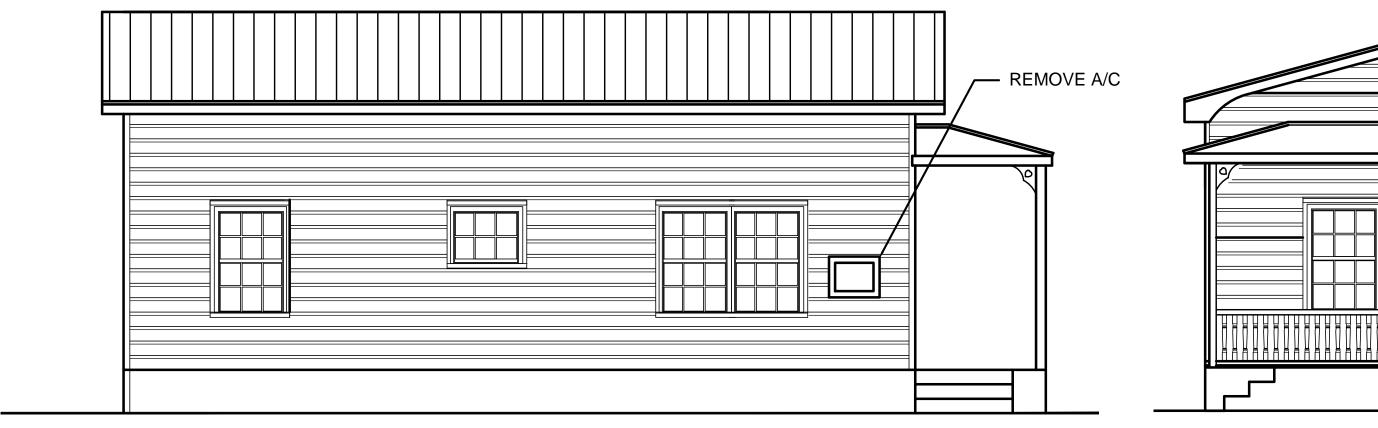
Carlos O. Rojas, AIA AR 0016754 2012 Roosevelt Drive Key West, FI 33040 (305) 292-4870 (305) 923-3567 Arrhite-rtKW@Hofmail.com

Carlos O. Rojas, A 1103 Watson Street Key West, Florida

Project Number 0120821 12/8/2021

Drawn By





EXISTING LEFT SIDE ELEVATION

1/4" = 1'-0"



EXISTING FRONT ELEVATION



2012 Roosevelt Drive Key West, FI 33040 (305) 292-4870 (305) 923-3567

evisions

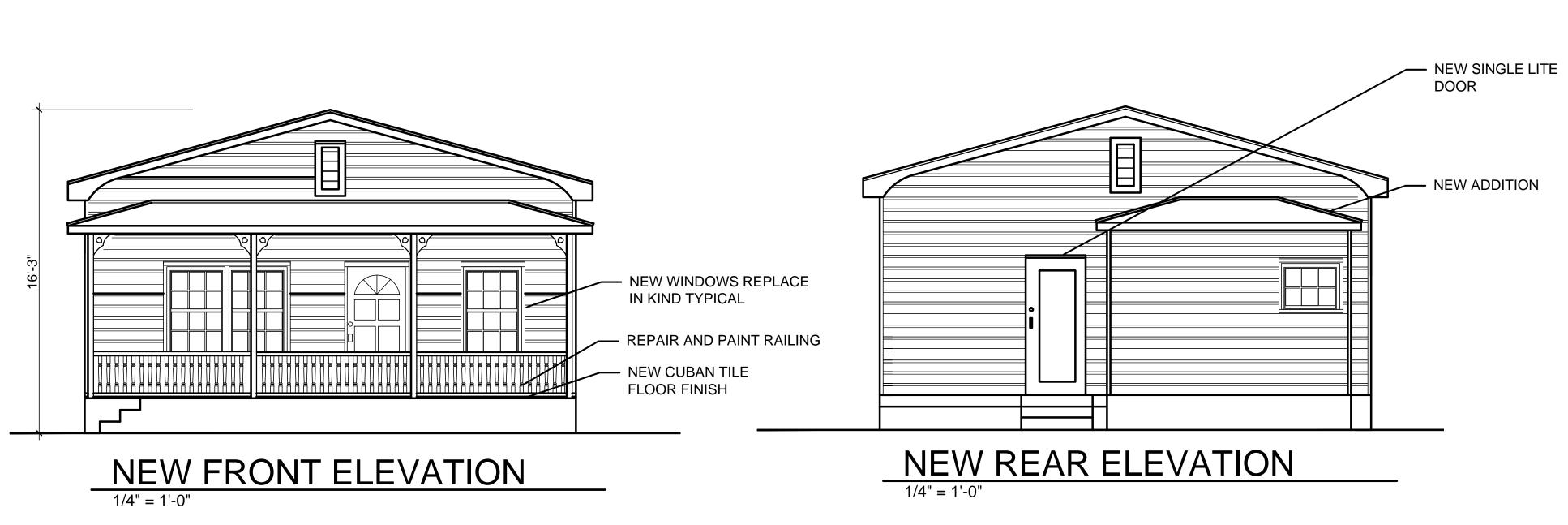
Revisions

Carlos O. Rojas, AIA 1103 Watson Street Key West, Florida

Project Number 0120821 Date 12/8/2021 Drawn By

JOR

AB1





Carlos O. Rojas, AIA AR 0016754 2012 Roosevelt Drive Key West, FI 33040 (305) 292-4870 (305) 923-3567 ArchitectKw@Hotmail.com

Revisions

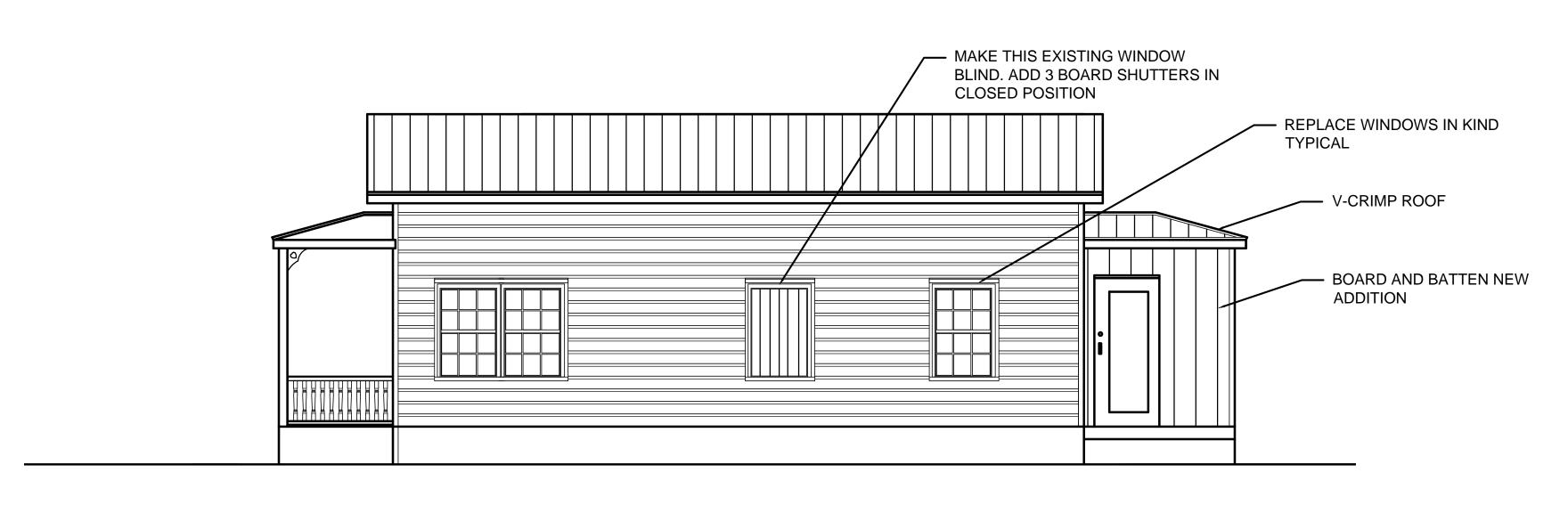
Carlos O. Rojas, AIA 1103 Watson Street Key West, Florida

Project Number
0120821

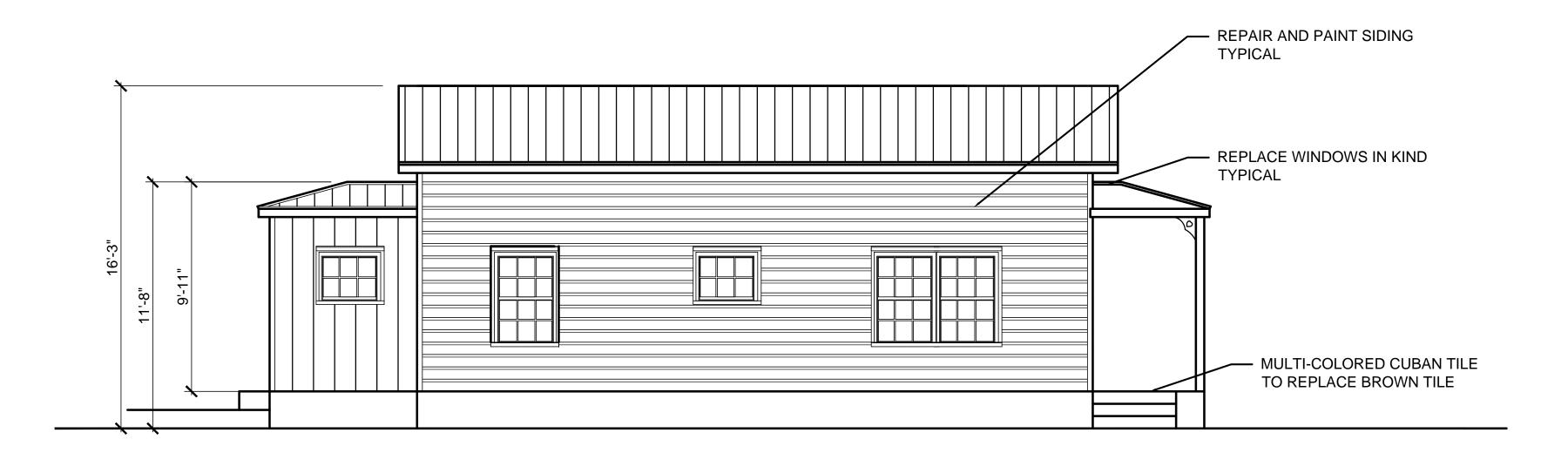
Date
12/8/2021

Drawn By
COR

**A2** 



# NEW RIGHT SIDE ELEVATION 1/4" = 1'-0"



# NEW LEFT SIDE ELEVATION

1/4" = 1'-0"



Carlos O. Rojas, AIA AR 0016754 2012 Roosevelt Drive Key West, FI 33040 (305) 292-4870 (305) 923-3567 ArchitectKW@Hotmail.com

Revisions

AA Carlos O. Rojas, Al 1103 Watson Street Key West, Florida

Project Number 0120821 12/8/2021 Drawn By

The Historic Architectural Review Commission will hold a virtual meeting at <u>5:00 p.m., June 28, 2022.</u> In order to view the live feed of the meeting, you can tune in to Comcast channel 77, AT&T Uverse channel 99, or type this link into your browser: http://keywestcity.granicus.com/MediaPlayer.php?publish\_id=1&embed=1

The purpose of the hearing will be to consider a request for:

# RENOVATIONS TO EXISTING HOUSE AND REAR ADDITION. DEMOLITION OF NON-HISTORIC SHEDS.

# #1103 Watson Street

**Applicant – Carlos Rojas Application #H2022-0022** 

If you wish to see the application or have any questions, you may contact the Planning Department during regular office hours at 305-809-3975 or visit our website at <a href="https://www.citvofkeywest-fl.gov">www.citvofkeywest-fl.gov</a>.

THIS NOTICE CAN NOT BE REMOVED FROM THE SITE UNTIL HARC FINAL DETERMINATION

**ADA ASSISTANCE:** It is the policy of the City of Key West to comply with all requirements of the Americans with Disabilities Act (ADA). Please call the TTY number at 800-955-8771 or 800-955-8770 (Voice) or the ADA Coordinator at 305-809-3811 at least five business days in advance for sign language interpreters, assistive listening devices, or materials in accessible format.

# PROPERTY APPRAISER INFORMATION



## Disdaimer

The Monroe County Property Appraiser's office maintains data on property within the County solely for the purpose of fulfilling its responsibility to secure a just valuation for ad valorem tax purposes of all property within the County. The Monroe County Property Appraiser's office cannot guarantee its accuracy for any other purpose. Likewise, data provided regarding one tax year may not be applicable in prior or subsequent years. By requesting such data, you hereby understand and agree that the data is intended for ad valorem tax purposes only and should not be relied on for any other purpose.

By continuing into this site you assert that you have read and agree to the above statement.

## Summary

Parcel ID Account® 00033480-000000 1034274 1034274 Property ID Miliage Group

10KW 1103 WATSON SI, KEY WEST Location

KW GWYNN SUB PT OF TR-13 G68-48 OR138-436/37 OR2248-1327/28 OR2903-859 Legal Description

OR2903-860 OR2932-1696 OR3108-2241 (Note: Not to be used on legal documents.)

6096

Neighborhood Property SINGLE FAMILY RESID (0100)

Class Subdivision

Sec/Twp/Rng Affordable 05/68/25 Housing



# Owner

SHANNON ROBERT SHANNON JOANNE 5025 Clear Valley Pl 5025 Clear Valley Pl Brandywine MD 20613 Brandywine MD 20613

### Valuation

	2021	2020	2019	2018
+ Market Improvement Value	\$107,641	\$89,701	\$85,856	\$87,138
+ Market Misc Value	\$4,826	\$4,826	\$4,826	\$4,821
+ Market Land Value	\$308,979	\$338,732	\$331,866	\$327,861
= Just Market Value	\$421,446	\$433,259	\$422,548	\$419,820
= Total Assessed Value	\$421,446	\$433,259	\$422,548	\$132,031
- School Exempt Value	(\$25,000)	(\$25,000)	\$0	(\$25,500)
- School Toroble Value	\$304.444	\$409.250	\$422 E48	\$104 E21

# Land

Land Use	Number of Units	Unit Type	Prontage	Depth
RESIDENTIAL DRY (010D)	2,139,00	Square Foot	31	69

# Buildings

Building ID Style Building Type 1 STORY ELEV FOUNDATION S.F.R. - R1/R1 GrossSq Ft Finished Sq Ft Stories Condition Perimeter Functional Obs 1306 1 Floor GOOD 112 Depreciation % Interior Walls WALL BD/WD WAL

**Exterior Walls** Year Built Effective Ye Foundation Roof Type Roof Coverage Flooring Type Heating Type

ABOVE AVERAGE WOOD 1948 2002 WD CONC PADS GABLE/HIP METAL SFT/HD WD NONE with 0% NONE

Code	Description	Sketch Area	Finished Area	Perimeter
CPF	COVERED PARKING FIN	294	0	70
OPX	EXC OPEN PORCH	125	0	60
FLA	FLOOR LIV AREA	775	775	112
ŞBF	ŲTIL FIN BLK	112	0	44
TOTAL		1,306	775	286

# Yard Items

Description	Year Built	Roll Year	Quantity	Units	Grade
CONC PATIO	1974	1975	1	322 SF	2
FENCES	1974	1975	1	632 SF	5
LC UTIL BLDG	1984	1985	1	12 \$F	1
WALLAIR COND	1987	1988	1	1UT	1
FENCES	1999	2000	1	50 SF	2

## Sales

Sale Date	Sale Price	Instrument	Instrument Number	Deed Book	Deed Page	Sale Qualification	Vacant or Improved
6/25/2021	\$600,000	Warranty Deed	2327701	3108	2241	01-Qualified	Improved
10/19/2018	\$100	Quit Claim Deed	2191456	2932	1696	30 - Unqualified	Improved
3/15/2018	ŧn.	Death Certificate	2164090	2003	940	99 - Unconfifed	Improved

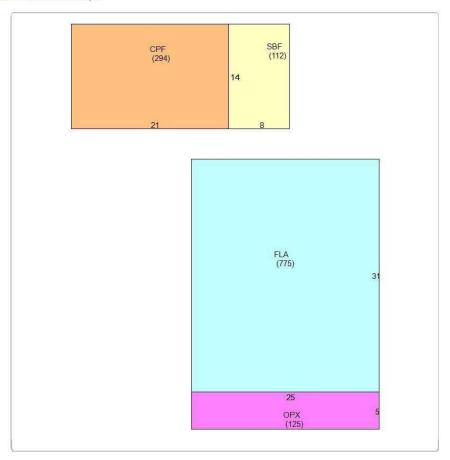
# **Permits**

Notes <b>♦</b>	Permit Type ◆	Amount <b>♦</b>	Date Completed <b>‡</b>	Date Issued ◆	Number <b>‡</b>
R&R metal v-crimp grace ice & water shield ridge cap 5 v-crimp metal roofing	Residential	\$12,000	3/16/2022	5/5/2022	22-0614
35C5V-CDIMD	Decidential	tenn	19/96/9001	A/10/2001	0102338

# View Tax Info

View Taxes for this Parcel

# Sketches (click to enlarge)



# **Photos**



# Мар



# **TRIM Notice**

2021 TRIM Notice (PDF)

# 2021 Notices Only

The Manne County Property Appraiser's office maintains data on property within the County solely for the purpose of fulfilling its responsibility to secure a just valuation for ad valorem tax purposes of all property within the County. The Manne County Property Appraiser's office cannot guarantee its accuracy for any other purpose. Likewise, data provided regarding one tax year may not be applicable in prior or subsequent years. By requesting such data, you hereby understand and agree that the User Privacy Policy CDPR Privacy Notice

Last Data Upload: 6/8/2022, 3:06:21 AM

Developed by Schneider

Version 2,3,198