

# Historic Architectural Review Commission Staff Report for Item 14

To: Chairman Bryan Green and Historic Architectural Review Commission

Members

From: Kathleen McDonald, MHP

Historic Preservation Planner II

Meeting Date: June 28, 2022

Applicant: Heather Korth

Address: #1319 Elizabeth Street

# **Description of Work:**

Demolition of rear shed, exterior staircase, and front portico.

# Site Facts:

The property under review contains a historic two-story frame vernacular structure, which is listed on our survey as contributing, with a year built circa 1951. However, the structure appears on the 1948 Sanborn map, and so the survey has an incorrect year built listed. At some point in time, the structure was converted into a duplex, and a staircase was added on the north property line to access the upstairs unit. The staircase is not visible in the historic 1965 photo.

# Ordinances Cited on Review:

• Section 102-217 (3), demolition for non-historic or non-contributing structures of the Land Development Regulations.

# Staff Analysis:

The Certificate of Appropriateness under review proposes the demolition of a rear shed, exterior staircase, and front portico at the property located at 1319 Elizabeth Street. The elements proposed for demolition are not historic. Renovations to the main structure and the addition of a front porch are under review as part of this application.

It is staff's opinion that the request for the demolition of the existing non-historic shed, staircase, and front portico shall be based on the demolition criteria of Chapter 102 Section 218(b) of the LDR's. The criteria state the following;

b) The historic architectural review commission shall not issue a certificate of appropriateness that would result in:

(1) Removing buildings or structures that are important in defining the overall historic character of a district or neighborhood so that the character is diminished;

It is staff's opinion that the removal of the shed, staircase, and front portico will not have a negative effect on the character of the surrounding neighborhood.

(2) Removing historic buildings or structures and thus destroying the historic relationship between buildings or structures and open space;

The elements proposed for demolition are non-historic.

(3) Removing an historic building or structure in a complex; or removing a building façade; or removing a significant later addition that is important in defining the historic character of a site or the surrounding district or neighborhood;

The elements under review have not acquired historic significance that is important to the site or surrounding district.

(4) Removing buildings or structures that would otherwise qualify as contributing, as set forth in section 102-62(3).

It is staff's opinion that the shed, staircase, and portico in question will not qualify as contributing elements to the site or to the historic district in the near future.

It is staff's opinion that the Commission can review the request for demolition. If approved, this will be the only required reading for demolition.

# APPLICATION

# HARC MAJOR PROJECTS CERTIFICATE OF APPROPRIATENESS

\$441 NON-REFUNDABLE BASE APPLICATION FEE - OTHER FEES MAY BE APPLICABLE Rev 09/27/2021 ET



١,	TION FEE - OTHER FEES MAY BE APPLICABLE REV 09/21/2021 ET						
	HARC COA#	REVISION#	INITIAL & DATE				
	FLOOD ZONE	ZONING DISTRICT	BLDG PERMIT#				

# A PRE-APPLICATION MEETING WITH HARC STAFF IS REQUIRED PRIOR TO SUBMITTAL

ADDRESS OF PROPOSED PROJECT: 1319 Elizabeth Street						
NAME ON DEED:	SUTHERLAND ADK HOLDINGS LLC	PHONE NUMBER 305-432-7600				
OWNER'S MAILING ADDRESS:	703 South St	EMAIL rjmtsm@gmail.com				
	Key West, FL 33040					
APPLICANT NAME: Heather Korth PHONE NUMBER 720-84						
APPLICANT'S ADDRESS:	1201 N. Williams St., Apt 3A	EMAIL heather@korthcollaborativedesign.com				
	Denver, CO 80218					
APPLICANT'S SIGNATURE:	Chather M. Keith	DATE 5/19/22				
ANY PERSON THAT MAKES CHANGES TO AN APPROVED CERTIFICATE OF APPROPRIATENESS MUST SUBMIT A NEW APPLICATION.  FLORIDA STATUTE 837.06: WHOEVER KNOWINGLY MAKES A FALSE STATEMENT IN WRITING AND WITH THE INTENT TO MISLEAD A PUBLIC  FLORIDA STATUTE 837.06: WHOEVER KNOWINGLY MAKES A FALSE STATEMENT IN WRITING AND WITH THE INTENT TO MISLEAD A PUBLIC  FLORIDA STATUTE 837.06: WHOEVER KNOWINGLY MAKES A FALSE STATEMENT IN WRITING AND WITH THE INTENT TO MISLEAD A PUBLIC  FLORIDA STATUTE 837.06: WHOEVER KNOWINGLY MAKES A FALSE STATEMENT IN WRITING AND WITH THE INTENT TO MISLEAD A PUBLIC  FLORIDA STATUTE 837.06: WHOEVER KNOWINGLY MAKES A FALSE STATEMENT IN WRITING AND WITH THE SCOPE OF THE SECOND-DEGREE  FLORIDA STATUTE AND WITH THE SCOPE OF WORK THAT IS CONTEMPLATED BY THE APPLICANT AND THE CITY. THE  APPLICANT FURTHER STIPULATES THAT SHOULD FURTHER ACTION BE TAKEN BY THE CITY FOR EXCEEDING THE SCOPE OF THE  APPLICANT FURTHER STIPULATES THAT SHOULD FURTHER ACTION BE TAKEN BY THE CITY FOR EXCEEDING THE SCOPE OF THE  APPLICANT FURTHER STIPULATES THAT SHOULD FURTHER ACTION BE TAKEN BY THE CITY FOR EXCEEDING THE SCOPE OF THE  APPLICANT FURTHER STIPULATES THAT SHOULD FURTHER ACTION BE TAKEN BY THE CITY FOR EXCEEDING THE SCOPE OF THE  APPLICANT FURTHER STIPULATES THAT SHOULD FURTHER ACTION BE TAKEN BY THE CITY FOR EXCEEDING THE SCOPE OF WORK AS  AND THE SUBMITTED PLANS, THE APPLICANT AND THE SCOPE OF WORK SHALL BE CONTROLLING.  PROJECT INVOLVES A CONTRIBUTING STRUCTURE: YES NO INVOLVES A HISTORIC STRUCTURE: YES NO PROJECT INVOLVES A STRUCTURE THAT IS INDIVIDUALLY LISTED ON THE NATIONAL REGISTER: YES NO PROJECT INVOLVES A STRUCTURE THAT IS INDIVIDUALLY LISTED ON THE NATIONAL REGISTER: YES NO PROJECT INVOLVES A STRUCTURE THAT IS INDIVIDUALLY LISTED ON THE NATIONAL REGISTER: YES NO FOR THE SCOPE OF WORK AS  DETAILED PROJECT DESCRIPTION INCLUDING MATERIALS, HEIGHT, DIMENSIONS, SQUARE FOOTAGE, LOCATION, ETC.						
MAIN BUIL BING						
MAIN BUILDING: The existing foundation is	s being replaced with a slab on grade. Windows on the front f	acade that were previously removed are being				
replaced and centered to make the facade	e symmetrical. The small roof/portico over the front door	is being replaced with a usable front porch.				
The existing windows and doors will be replaced	with aluminum, impact rated windows, with the exception of the wo	od front door. Double hung windows on the second				
	s to allow for more wall space. The exterior siding will be replace					
DEMOLITION (PLEASE FILL OUT AND ATTACH DEMOLITION APPENDIX): See Demolition Appendix for details.						
Rear shed, exterior stair, and front portico will be removed.						

# APPLICATIONS MUST BE SUBMITTED IN PERSON WITH HARD COPIES BY 3PM ON THE SCHEDULED DEADLINE PLEASE SEND AN ELECTRONIC COPY OF ALL DOCUMENTS CITY\_HARC@CITYOFKEYWEST-FL.GOV

ACCESSORY STRUCTURE(S): The rear shed will be removed.						
PAVERS: Some of the pa	avers on the front of the property will	FENCES: Existing fences to remai	n			
be removed to bring th	e impervious ratio into compliance.					
DECKS: A portion of the decki	ing is being removed to create a landscape buffer.	PAINTING: The exterior will receive new siding	and be painted white.			
SITE (INCLUDING GRADIN	IG, FILL, TREES, ETC): n/a	POOLS (INCLUDING EQUIPMENT): n/a				
ACCESSORY EQUIPMENT	(GAS, A/C, VENTS, ETC):	OTHER:				
Each floor will be provided	an electric tankless hot water heater and					
ducted ac/heat pump	system with 2 condensers outside.					
OFFICIAL USE ONLY:	HARC COMI	MISSION REVIEW	EXPIRES ON:			
MEETING DATE:	MARROVER MASS ARROVER D	DEFERRED FOR FUTURE CONSIDERATION	INITIAL:			
MEETING DATE:	APPROVEDNOTAPPROVED _	DEFERRED FOR FUTURE CONSIDERATION	INITIAL:			
	APPROVED NOT APPROVED	DEFERRED FOR FUTURE CONSIDERATION				
MEETING DATE:	APPROVED NOT APPROVED	DEFERRED FOR FUTURE CONSIDERATION	INITIAL:			
REASONS OR CONDITIONS:						
STAFF REVIEW COMMENTS:	STAFF REVIEW COMMENTS:					
FIRST READING FOR DEMO:		SECOND READING FOR DEMO:				
HARC STAFF SIGNATURE AND DATE: HARC CHAIRPERSON SIGNATURE AND DATE:						

THIS APPLICATION MAY BE REVIEWED BY PLANNING DEPARTMENT STAFF.

# HARC CERTIFICATE OF APPROPRIATENESS: DEMOLITION APPENDIX



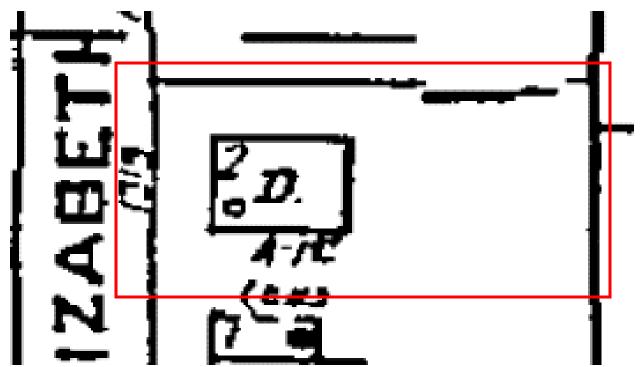
INITIAL & DATE		
BLDG PERMIT#		

THE COURT				
ADDRESS OF PROPOSED PROJECT:	1319 Elizabeth Street			
PROPERTY OWNER'S NAME:	SUTHERLAND ADK HOLDINGS LLC			
APPLICANT NAME:	Heather Korth			
Appropriateness I realize that this project	and that the work shall conform to all applicable laws of this jurisdiction. By receiving a Certificate of twill require a Building Permit approval PRIOR to proceeding with the work outlined above and that a dication. I also understand that any changes to an approved Certificate of Appropriateness must be the standard of the standar			
	DETAILED PROJECT DESCRIPTION OF DEMOLITION			
This project includes the demolition	on of a rear shed and exterior stairs, both of which were constructed in the setbacks			
	ont door will also be demoed to be replaced with a larger, more usable front porch			
All of the elements to be demolis	shed - the shed, exterior stairs, and portico - are non-historic and non-contributin			
additions that were done to	a historic, contributing structure.			

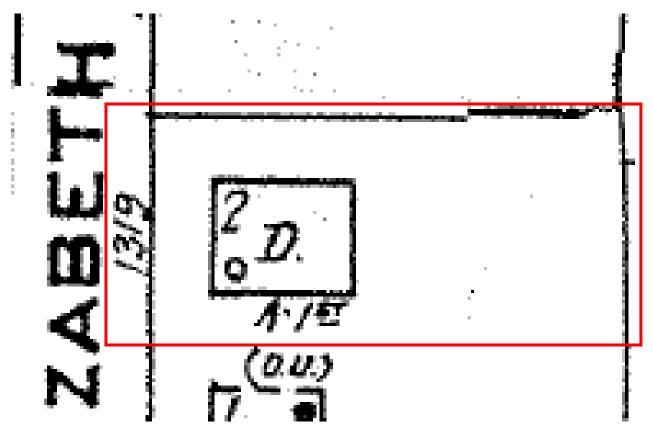
Before any Certificate of Appropriateness may be issued for a demolition request, the Historic Architectural Review Commission must find that the following requirements are met (please review and comment on each criterion that applies):  (1) If the subject of the application is a contributing or historic building or structure, then it should not be demolished unless its condition is irrevocably compromised by extreme deterioration or it does not meet any of the following criteria:  (a) The existing condition of the building or structure is irrevocably compromised by extreme deterioration.  (2) Or explain how the building or structure meets the criteria below:  (a) Embodies no distinctive characteristics of a type, period, or method of construction of aesthetic or historic significance in the city and is not a significant and distinguishable building entity whose components may lack individual distinction.	
CRITERIA FOR DEMOLITION OF CONTRIBUTING OR HISTORIC STRUCTURES:	
ust find that the following requirements are met (please review and comment on each criterion that applies):	
If the subject of the application is a contributing or historic building or structure, then it should not be demolished unless its condition	is
(a) Embodies no distinctive characteristics of a type, period, or method of construction of aesthetic or historic significance in city and is not a significant and distinguishable building entity whose components may lack individual distinction.	the

(b) Is not specifically associated with events that have made a significant contribution to local, state, or national history.		
(c)	Has no significant character, interest, or value as part of the development, heritage, or cultural characteristics of the cit	
(0)	state or nation, and is not associated with the life of a person significant in the past.	
(4)	In set the other for bished a resolutible significant office to one positive	
(d)	Is not the site of a historic event with significant effect upon society.	
(e)	Does not exemplify the cultural, political, economic, social, or historic heritage of the city.	
(f)	Does not portray the environment in an era of history characterized by a distinctive architectural style.	
(g)	If a part of or related to a square, park, or other distinctive area, nevertheless should not be developed or preserved according to a plan based on the area's historic, cultural, natural, or architectural motif.	
(h)	Does not have a unique location or singular physical characteristic which represents an established and familiar visual feature of its neighborhood or of the city, and does not exemplify the best remaining architectural type in a neighborhood.	

Nothing in this application is intended to alter the authority of the Building Official to condemn for demolition dangerous buildings, as provided in Section 102-218 of the Land Development Regulations and Chapter 14 of the Code of Ordinances.
(i) Has not yielded, and is not likely to yield, information important in history,
M ·
CRITERIA FOR DEMOLITION OF NON-CONTRIBUTING OR NON-HISTORIC STRUCTURES:
The following criteria will also be reviewed by the Historic Architectural Review Commission for proposed demolitions. The Commission shall not issue a Certificate of Appropriateness that would result in the following conditions (please review and comment on each criterion that applies):
(1) Removing buildings or structure that are important in defining the overall historic character of a district or neighborhood so that the character is diminished.
The shed, stairs, and front portico to be demoed are considered non-contributing and non-historic and
do not contribute to the overall historic character of the building or neighborhood.
(2) Removing historic buildings or structures and thus destroying the historic relationship between buildings or structures and open space.
The shed, stairs, and front portico did not create a historic relationship between buildings and were additions that were a detriment to
the overall character of the home. The addition of a more historically appropriate front porch will contribute to the overall character.
(3) Removing an historic building or structure in a complex; or removing a building façade; or removing a significant later addition that is important in defining the historic character of a site or the surrounding district or neighborhood.
The shed, stairs, and front portico were all later additions and did not contribute to or help define the historic character of the site or neighborhood.
(4) Removing buildings or structures that would otherwise qualify as contributing.
The existing building, shed, stairs, and front portico do not qualify as contributing.



1948 Sanborn map with the property at 1319 Elizabeth Street indicated in red. The "A 1<sup>st</sup>" indicates the first floor of the structure was used as a garage.



1962 Sanborn map with the property at 1319 Elizabeth Street indicated in red. The "A 1st" indicates the first floor of the structure was used as a garage.


# PROJECT PHOTOS



1965 photo showing the structure at 1319 Elizabeth Street.




SOUTH ELEVATION



SOUTH ELEVATION




**EAST ELEVATION** 



**EAST ELEVATION** 



**EAST ELEVATION** 



WEST ELEVATION





WEST ELEVATION





NORTH ELEVATION









701 SOUTH (SIDE THAT FACES ELIZABETH)

BEARING BASE: ALL BEARINGS ARE BASED ON 534°55'45"E ASSUMED ALONG THE CENTERLINE OF ELIZABETH ALLEY.

ALL ANGLES DEPICTED ARE 90 DEGREES UNLESS OTHERWISE INDICATED

ALL UNITS ARE SHOWN IN U.S. SURVEY FEET

ADDRESS: 1319 ELIZABETH STREET KEY WEST, FL 33040

COMMUNITY NO .: 120168 MAP NO .: 12087C-1516K MAP DATE: 02-18-05 FLOOD ZONE: X SHADED

# MAP OF BOUNDARY SURVEY



# LEGEND

- WATER METER

3 - SANITARY SEWER CLEAN OUT

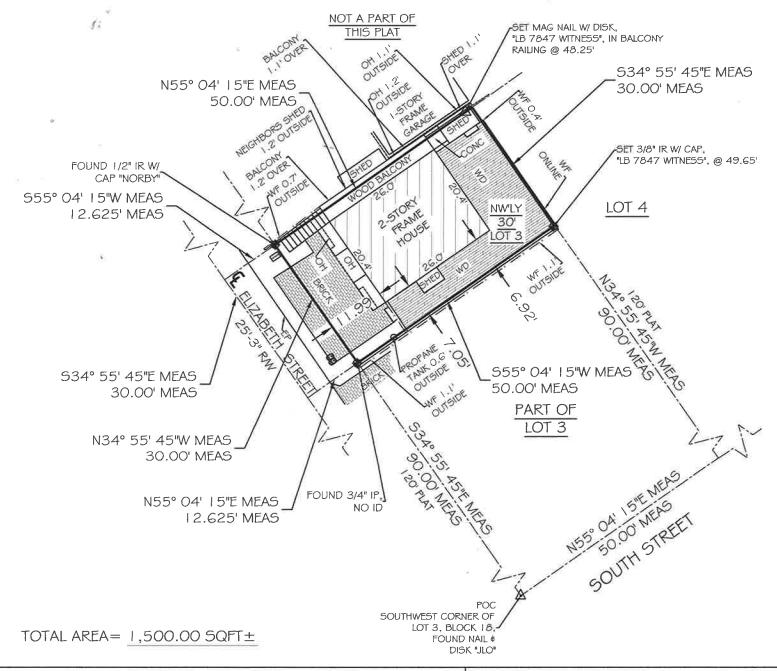
- MAILBOX

:O:- WOOD POWER POLE

□ - CONCRETE POWER POLE



LOCATION MAP - NTS SEC. 05-T685-R25E



# LEGAL DESCRIPTION -

The Northwest 30 feet of the following described parcel of land: Lot 3, Block 18, Tract 17, according to the Plat of the KEY WEST INVESTMENT COMPANY SUBDIVISION of Part of Tract 17, recorded in Plat Book 1 at Page 88 of the Public records of Monroe County, Florida, and which lot is bounded and described as follows: COMMENCING at the corner of Elizabeth and South Streets and running thence along South Street in a Northeasterly direction 50 feet; thence at right angles in a Northwesterly direction 120 feet; thence at right angles in a Southwesterly direction 50 feet; thence at right angles in a Southeasterly direction 120 feet along Elizabeth Street and to the Place of Beginning at the corner of Elizabeth and South Streets.

# CERTIFIED TO -

Mary C. Clapp; Capital Bank, N.A., ISAOA ATIMA; Smith Oropeza, P.L.; Chicago Title Insurance Company

10 40 20 NOTE: FOUNDATIONS BENEATH THE SURFACE ARE NOT SHOWN. MEASURED DIMENSIONS EQUAL PLATTED OR DESCRIBED DIMENSIONS UNLESS INDICATED OTHERWISE.

THE FOLLOWING IS A LIST OF ABBREVIATIONS THAT MAY BE FOUND ON THIS SHEET.

1"=20'

THE FOLLOWING IS A LIST OF AB
BPP = BACK-FLOW PREVENTER
BO = BLOW OUT
C 4 G = 2' CONCRETE CURB 4 GUTTER
CB = CONCRETE BLOCK
CBW = CONCRETE BLOCK WALL
CL = CENTERLINE
CLF = CHAINLINK FENCE
CM = CONCRETE MONUMENT
CONC = CONCRETE
CPP = CONCRETE POWER POLE
CVRD = CONCRETE
CPP = CONCRETE ANGLE
DELTA = CENTRAL ANGLE
DEASE = DRAINAGE EASEMENT
EL = ELEVATION
ENCL = BCLOSGURE
EP = EDGE OF PAVEMENT
FF = FINISHED FLOOR ELEVATION
FH = FIRE MYDRANT
FI = FENCE INSIDE
END = EDUIND

FI = FENCE INSIDE FND = FOUND FOL = FENCE ON LINE

GUY = GUY WRE HB = HOSE BIB IP = IRON PIPE IR = IRON ROD L = ARC LENGTH

IR = IKON ROD
L = ARC LENGTH
LS = LANDSCAPING
MB = MALLBOX
MEAS = MEASURED
MF = METAL FENCE
MIFML = METAL FENCE
MIFML = MEAN HIGH WATER LINE
NGVD = NATIONAL GEODETIC
VERTICAL DATUM (1929)
NTS = NOT TO SCALE
OH = ROOF OVERHANG
OHW = OVERHEAD WIRES
PC = POINT OF CURVE
PCP = PERMANENT CONTROL POINT
PK = PARKER KALON NAIL
POB = POINT OF DEGINNING
PI = POINT OF INTERSECTION

POC = POINT OF COMMENCEMENT
PRC = POINT OF REVERSE CURVE
PRM = PERMANENT REFERENCE
MONUMENT
PT = POINT OF TANGENT PT = POINT OF TANGENT
R = RADIUS
RW = RIGHT OF WAY LINE
SSCO = SANITARY SEWER CLEAN-OUT
SW = SIDE WALK
TBM = TEMPORARY BENCHMARK
TOB = TOP OF BANK
TOS = TOE OF SLOPE
TS = TRAFFIC SIGN
TYP = TYPICSI TYP = TYPICAL

U/R = UNREADABLE

U/E = UTILITY EASEMENT

WD = WOOD PECK

WF = WOOD FENCE

WL = WOOD LANDING WM = WATER METER WPP = WOOD POWER POLE WRACK LINE = LINE OF DEBRIS ON SHORE

NOTE: LEGAL DESCRIPTIONS HAVE BEEN FURNISHED BY THE CLIENT OR HIS/HER REPRESENTATIVE, PUBLIC RECORDS HAVE NOT BEEN RESEARCHED BY THE SURVEYOR TO DETERMINE THE ACCURACY OF THESE DESCRIPTIONS NOR HAVE ADJOINING PROPERTIES BEEN RESEARCHED TO DETERMINE OVERLAPS OR HIATUS. ADDITIONS OR DELETIONS TO SURVEY MAP OR REPORT BY OTHER THAN THE SIGNING PARTY IS PROHIBITED WITHOUT WRITTEN CONSENT OF THE SIGNING PARTY. THE BOLD LINE SHOWN HEREON REPRESENTS THE SURVEYORS OPINION OF THE DEED LINES. THE MEAN HIGH WATER LINE WAS NOT DETERMINED FOR THIS SURVEY, THE APPARENT MEAN HIGH WATER LINE IS SHOWN FOR REFERENCE ONLY.

SCALE:		1"=20	)ı
FIELD WORK (	) <u>/</u>	1/08/20	214
REVISION DATE	XX/XX/XXXX		
SHEET	1	OF	1
DRAWN BY:		MPB	
CHECKED BY:			

INVOICE NO .:

I HEREBY CERTIFY THAT THIS SURVEY WAS MADE UNDER MY RESPONSIBLE CHARGE AND MEETS THE MINIMUM TECHNICAL STANDARDS AS SET FORTH BY THE FLORIDA BOARD OF PROFESSIONAL SURVEYORS AND MAPPERS IN CHAPTER S.L. 1.7.05. FLORIDA ADMINISTRATIVE CODE PURSUANT TO SECTION 472.027, FLORIDA STATUTES AND COMPLIES WITH CHAPTER 177, PART II FLORIDA



NOT VALID WITHOUT THE SIGNATURE AND THE RAISED SEAL OF A FLORIDA SURVEYOR AND MAPPER

ERIC A. ISAACS, PSM #6783, PROFESSIONAL SURVEYOR AND MAPPER, LB# 7847



# FLORIDA KEYS LAND SURVEYING

WV = WATER VALVE

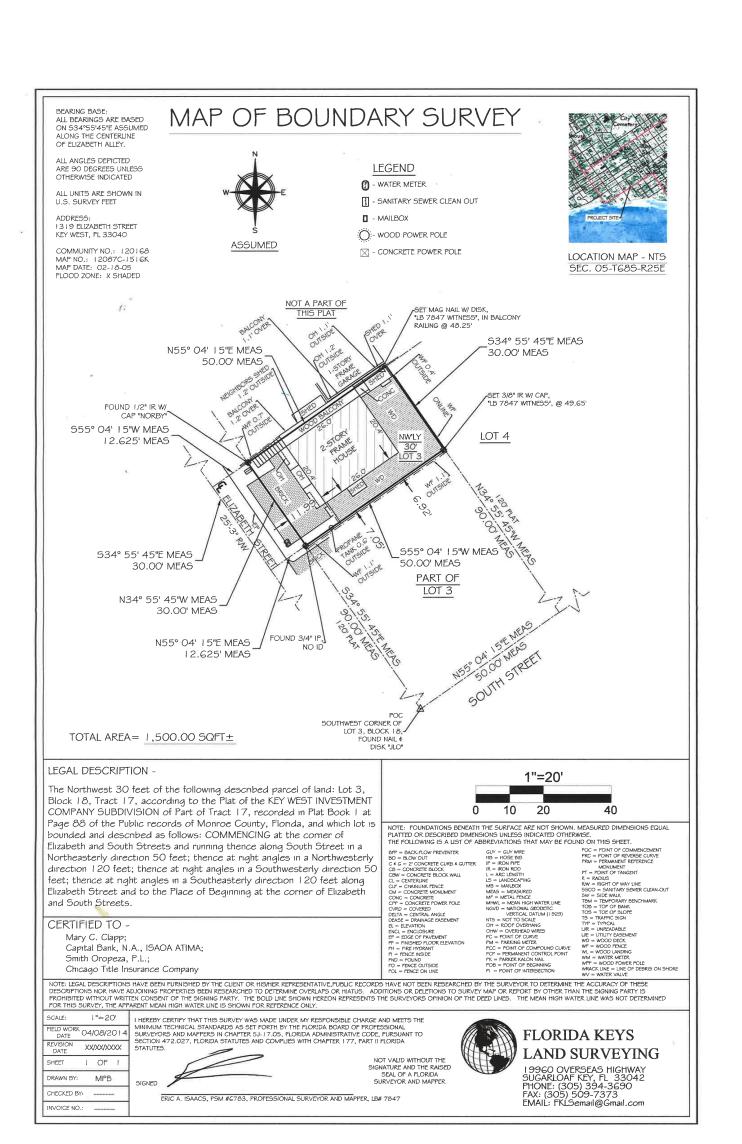
19960 OVERSEAS HIGHWAY SUGARLOAF KEY, FL 33042 PHONE: (305) 394-3690 FAX: (305) 509-7373 EMAIL: FKLSemail@Gmail.com

# PROPOSED DESIGN

# 1319 ELIZABETH STREET MALONEY & MAYKUT RENOVATION



**LOCATION MAP** 



SURVEY



# GENERAL NOTES

All work shall comply with the Florida Building Code, latest edition, and all applicable laws, codes and ordinances of the city, county, and the state of Florida. In the city of Key West, applicable Codes forming the basis of this design and compliance requirements for the contractor include:

BUILDING: Florida Building Code, Residential, 2020

ELECTRICAL: Florida Building Code, Residential, 2020 PLUMBING: Florida Building Code, Plumbing, 2020

MECHANICAL: Florida Building Code, Mechanical, 2020

EXISTING BUILDING: Florida Building Code, Existing Building, 2020

This project was designed in accordance with ASCE 7-16 and to resist a 180 mph ultimate wind load.

Contours and/or existing grades shown are approximate. Verify with field conditions. Final grading shall provide gradual slopes and grades. Slope all grades away from the building. Planting areas shall be graded with soil suitable for planting. Rock and debris will not be allowed.

Contractor shall verify all existing site conditions, their relationships, dimensions and locations and shall notify Architect of any discrepancies with these documents. Where discrepancies between drawings, specifications and code requirements occur, adhere to the most stringent requirement. Do not scale these drawings. Dimensions shall take precedence over scale. Drawings and specifications are complementary. Refer to all sheets of drawings and applicable sections of the specifications for interfaces of work with related trades.

Any errors, omissions, or conflicts found in the drawings shall be brought to the attention of the Architect before proceeding with the work.

The Contractor shall be responsible for all means, methods, techniques, sequences, procedures and coordination of the work.

In the event that any unusual conditions not covered by these documents are encountered during construction, the owner and Architect shall be notified immediately.

All materials and equipment shall be installed per manufacturer's instructions.

All existing plumbing and electrical to remain. See plans for additional plumbing and electrical work.

Contractor shall maintain the job site in a neat and safe condition at all times throughout the construction period.

After completion of construction, remove all debris and construction equipment. Restore site to original condition. Notify owner of any possible artifacts uncovered during site grading and throughout the course of construction. Furnish a receptacle on site to contain construction debris and maintain the site in an orderly manner to ensure public safety and prevent blowing debris. Comply with all requirements for selective demolition as specified, shown on the demolition plan, or called for in the selective demolition notes.

# SHEET INDEX

A-101 COVER SHEET

A-102 SITE PLAN

A-103 DEMO PLANS

A-104 PROPOSED PLANS

A-201 EXISTING ELEVATIONS

A-202 PROPOSED ELEVATIONS

A-301 SECTIONS

# SCOPE OF WORK

This project consists is of remodeling an up/down duplex, built in 1948, into a single family home. The existing foundation is being replaced with a slab on grade. On the exterior, a rear shed, exterior stair and balcony are being removed. Some decking is being removed and replaced with a landscape buffer. Windows on the front facade that were previously removed are being replaced and centered to make the facade symmetrical. The small roof/portico over the front door is being replaced with a usable front porch. The kitchen on the first floor is being relocated and a half bath is being added. A new staircase will be constructed on the interior. The second floor is redesigned to include two bedrooms with en suite bathrooms. The existing windows and doors will be replaced with aluminum, impact rated windows, with the exception of the wood front door. Each floor will be provided an electric tankless hot water heater and ducted ac/heat pump system. Electrical and plumbing will be replaced and relocated accordingly. The exterior siding will be replaced with a fiber cement siding in a novelty style.

# **PROJECT NOTES**

# A MATERIAL C.

ALL MATERIALS SHALL BE NEW UNLESS OTHERWISE NOTED.

 CONTRACTOR SHALL FURNISH AND INSTALL ALL MATERIALS REQUIRED FOR THE ASSEMBLIES IN WHICH THEY ARE PART. THIS INCLUDES ALL FASTENERS, JOINERS AND SEALERS.

# B. CONTRACT DOCUMENTS:

- . THE DRAWINGS, ARRANGEMENTS, ANNOTATIONS AND GRAPHICAL PRESENTATIONS ON THE CONTRACT DOCUMENTS ARE THE PROPERTY OF THE ARCHITECT WHO RETAINS OWNERSHIP AND AUTHORSHIP OF THE DOCUMENT IN IT'S ENTIRETY. THE DOCUMENTS ARE INSTRUMENTS OF SERVICE AND ARE THE INTELLECTUAL AND PHYSICAL PROPERTY OF THE ARCHITECT. AUTHORIZED USE OF THE DOCUMENTS ARE GRANTED SOLEY FOR THIS PROJECT AND NOT FOR THE CONSTRUCTION OF ANY OTHER PROJECT.
- 2. THE CONTRACTOR SHALL CAREFULLY EXAMINE ALL CONTRACT DOCUMENTS. THE CONTRACTOR SHALL COORDINATE THE WORK WITH ALL TRADES, INCLUDING BUT NOT LIMITED TO, STRUCTURAL; ELECTRICAL; MECHANICAL; PLUMBING; CIVIL DRAWINGS; AND SPECIALTY DRAWINGS INCLUDING SHOP DRAWINGS AND MATERIAL SPECIFICATIONS. ANY DEVIATIONS OR INCONSISTENCIES SHALL BE BROUGHT TO THE ATTENTION OF THE ARCHITECT PRIOR TO COMMENCEMENT OR CONTINUATION OF WORK.
- 3. ALL DRAWINGS ARE DIAGRAMMATIC AND SCHEMATIC IN NATURE. WORK INCLUDES CERTAIN COMPONENTS,
  APPURTENANCES AND RELATED SPECIALTIES THAT MAY NOT BE SHOWN. WORK ALSO INCLUDES ALL COMPONENTS OF
  ASSEMBLIES TO WHICH ARE PART OF THE ASSEMBLY. ARCHITECT SHALL PROVIDE ALL NECESSARY COMPONENTS
  REQUIRED FOR A COMPLETED STRUCTURE READY FOR HUMAN OCCUPANCY.

# C. RELATED - REFERENCED DOCUMENTS:

- ALL GENERAL CONDITIONS, SPECIAL REQUIREMENTS OR GENERAL REQUIREMENTS OF THE CONSTRUCTION SPECIFICATIONS OF MATERIAL MANUFACTURERS ARE MADE PART OF THIS SPECIFICATION AND HAVE THE SAME AFFECT AS IF COMPLETELY REPRODUCED.
- 2. ALL WORK SHALL BE CONDUCTED BY THE CONTRACTOR IN ACCORDANCE WITH THE LATEST ADOPTED EDITIONS OF BUILDING CODES AS OF THE DATE THE PERMIT IS ISSUED FOR THIS PROJECT. CONTRACTOR SHALL REPORT ANY DISCREPANCIES BETWEEN CURRENT CODE AND THE DRAWINGS OR SPECIFICATIONS TO THE ARCHITECT PRIOR TO WORK
- 3. ALL WORK SHALL BE IN ACCORDANCE WITH INDUSTRY STANDARDS.

# D. AGREEMENTS:

- ALL AGREEMENTS BETWEEN THE CONTRACTOR AND OWNER SHALL BE IN WRITING.
- 2. ALL AGREEMENTS SHALL SPELL OUT THE DUTIES AND RESPONSIBILITIES OF EACH PARTY.

# E. QUALIFICATIONS & ASSURANCES:

- THE CONTRACTOR AND ALL SUB-CONTRACTORS SHALL HAVE A MINIMUM OF 5 YEARS EXPERIENCE IN RESIDENTIAL CONSTRUCTION OF THE TRADE FOR WHICH THEY ARE CONTRACTED.
- 2. WHERE THE OWNER ACTS ON HIS OWN BEHALF WITH HIS/HER OWN FORCES, THE OWNER WARRANTS THAT HE/SHE HAS THE QUALIFICATIONS AND EXPERIENCE NECESSARY FOR THE ORGANIZATION AND COMPLETION OF WORK TO THE SAME STANDARDS AS THAT OF A HIRED CONTRACTOR.
- 3. THE CONTRACTOR AND ALL SUB-CONTRACTORS SHALL BE FULLY LICENSED AND BONDED FOR THE WORK FOR WHICH THEY ARE RESPONSIBLE. PROOF OF LISCENSURE SHALL BE PROVIDED TO THE OWNER PRIOR TO EXECUTION OF THE AGREEMENT.
- 4. ALL MATERIALS AND WORKMANSHIP SHALL BE WARRANTED FOR A MINIMUM OF 1 YEAR FROM THE DATE OF SUBSTANTIAL COMPLETION UNLESS OTHERWISE NOTED. THE WARRANTY SHALL INCLUDE THE COST OF MATERIALS, LABOR AND ANY COST ASSOCIATED WITH THE REPAIR.
- 5. MANUFACTURERS WARRANTIES SHALL BE THE PROPERTY OF THE OWNER AND SHALL BE TRANSFERRED TO THE OWNER UPON SUBSTANTIAL COMPLETION. MANUFACTURERS WARRANTIES SHALL NOT RELEASE THE BUILDER OF HIS RESPONSIBILITY DURING THE WARRANTY PERIOD.
- 6. ROOF SYSTEMS SHALL BE WARRANTED FOR A MINIMUM PERIOD OF 10 YEARS TO INCLUDE MATERIALS, LABOR AND ANY COST ASSOCIATED WITH THE REPAIR.

# F. PERMITS & FEES:

1. ALL PERMITS AND FEES SHALL BE THE RESPONSIBILITY OF THE CONTRACTOR.

2. CONTRACTOR SHALL SCHEDULE AND COORDINATE ALL INSPECTIONS. ARCHITECT AND OWNER SHALL BE NOTIFIED IN ADVANCE OF INSPECTIONS TO ENABLE THE ARCHITECT AND OWNER TO BE PRESENT IF DESIRED.

# ADVANCE OF INSPECTIO

1. CONTRACTOR SHALL HAVE A SAFETY PROGRAM IN PLACE AND SHALL BE SOLY RESPONSIBLE FOR THE

IMPLEMENTATION OF SUCH POLICY.

2. THIS PROJECT HAS BEEN DESIGNED IN ACCORDANCE WITH ALL BUILDING CODES, INCLUDING LOCAL AMENDMENTS, AT THE TIME OF PRODUCTION. ARCHITECT ASSUMES IMMEDIATE SUBMITTAL OF DRAWINGS TO THE BUILDING DEPARTMENT UPON COMPLETION. ARCHITECT IS NOT RESPONSIBLE FOR CODE CHANGES OCCURRING MORE THAN 6 MONTHS AFTER COMPLETION OF THESE DRAWINGS.



www.KorthCollaborativeDesign.com

# Heather Korth, Licensed Architect

FL License No: AR98012 CO License No: 00402981 1201 N. Williams St., Apt 3A Denver, CO 80218


Heather@KorthCollaborativeDesign.com 720.840.9578

# MALONEY & MAYKUT RENOVATION

1319 ELIZABETH STREET KEY WEST, FL 33040

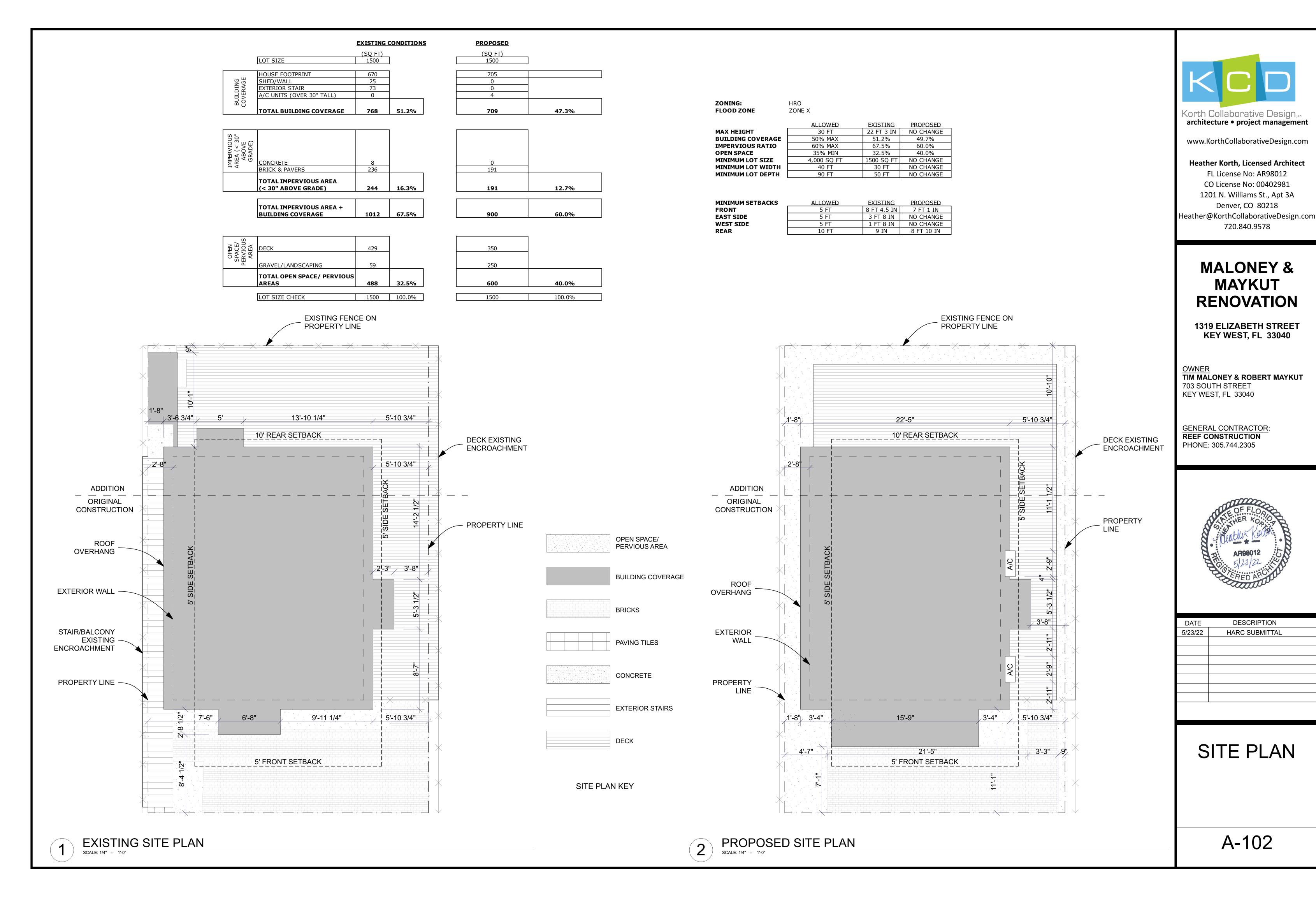
OWNER
TIM MALONEY & ROBERT MAYKUT
703 SOUTH STREET
KEY WEST, FL 33040

GENERAL CONTRACTOR:
REEF CONSTRUCTION
PHONE: 305.744.2305



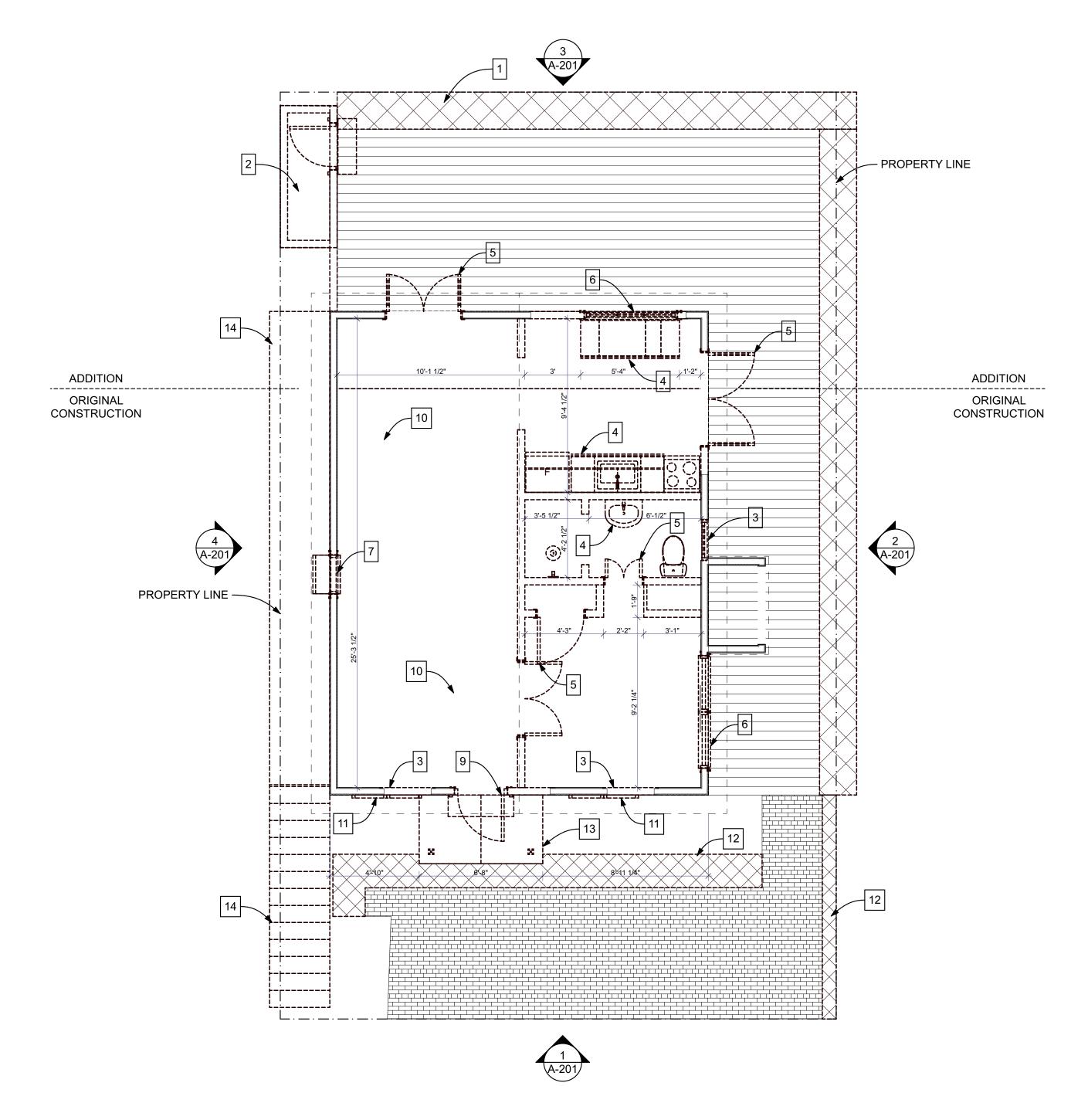
DATE	DESCRIPTION
5/23/22	HARC SUBMITTAL

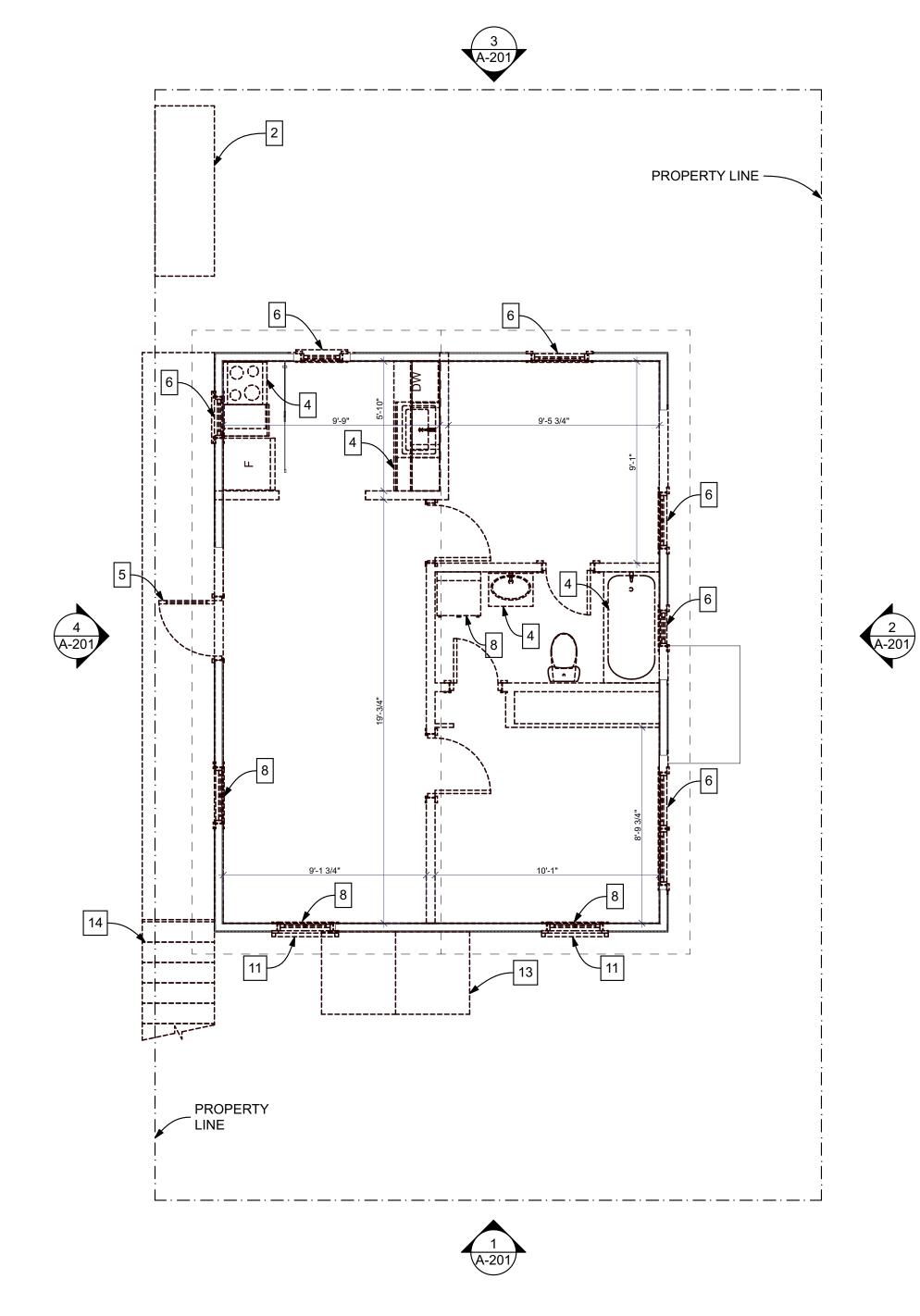
COVER SHEET



# **DEMO NOTES:**

- 1. REMOVE DECKING FOR LANDSCAPE BUFFER
- 2. REMOVE EXISTING SHED FOR LANDSCAPE BUFFER
- 3. CREATE OPENING (THAT PREVIOUSLY EXISTED) FOR WINDOW 4. REMOVE EXISTING CASEWORK AND FIXTURES
- 5. REMOVE DOOR
- 6. REMOVE WINDOW
- 7. REMOVE A/C UNIT AND FILL IN OPENING
- 8. REMOVE WINDOW & REPLACE WITH ALUMINUM, IMPACT RATED, SIMILAR STYLE
- 9. REPLACE WOOD EXTERIOR DOOR WITH WOOD, IMPACT RATED DOOR
- 10. REMOVE FLOORING TO REPAIR FOUNDATION
- 11. REMOVE EXISTING SHUTTERS 12. REMOVE BRICK
- 13. REMOVE EXISTING FRONT PORCH 14. REMOVE EXISTING EXTERIOR STAIR AND BALCONY
- 15. REMOVE EXISTING NOVELTY WOOD SIDING
- 16. REMOVE CANOPY OVER DOOR









www.KorthCollaborativeDesign.com

# Heather Korth, Licensed Architect

FL License No: AR98012 CO License No: 00402981 1201 N. Williams St., Apt 3A Denver, CO 80218 Heather@KorthCollaborativeDesign.com

720.840.9578

# **MALONEY & MAYKUT** RENOVATION

1319 ELIZABETH STREET **KEY WEST, FL 33040** 

TIM MALONEY & ROBERT MAYKUT 703 SOUTH STREET KEY WEST, FL 33040

**GENERAL CONTRACTOR:** REEF CONSTRUCTION PHONE: 305.744.2305



DATE	DESCRIPTION
5/23/22	HARC SUBMITTAL

DEMO PLANS



# WINDOW AND DOOR SCHEDULE

ID	SIZE	E DESCRIPTION			QUIREMENTS V <sub>ASD</sub>
1	2'-6" X 4'-5"	DOUBLE HUNG WINDOW, ALUMINUM IMPACT RATED	5	+43.1	-56.2
2	2'-6" X 3'-6"	DOUBLE HUNG WINDOW, ALUMINUM IMPACT RATED	5	+45.2	-60.4
4	6' X 2'	FIXED WINDOW, ALUMINUM IMPACT RATED	5	+43.1	-56.2
5	2' X 2'	CASEMENT WINDOW, ALUMINUM IMPACT RATED	4	+45.2	-48.9

# NOTES:

1. NEW CONDENSER FOR DUCTED AC/HEAT PUMP SYSTEM
2. INTERIOR AIR HANDLER UNIT FOR DUCTED AC/HEAT PUMP SYSTEM

3. ELECTRIC HOT WATER HEATER

4. 12" COUNTER OVERHANG

5. EXISTING FENCE TO REMAIN 6. NEW SHOWER

7. REPAIR AND REPLACE FOUNDATION AS NEEDED

8. EXHAUST VENT FOR RANGE HOOD

9. NEW FRONT PORCH, PRESSURE TREATED WOOD FRAME,

V-CRIMP ROOF, BEAD BOARD CEILING

10. NEW 1" X 6" FIBER CEMENT SIDING, NOVELTY STYLE, PAINTED WHITE

11. NEW ALUMINUM, IMPACT RATED WINDOW

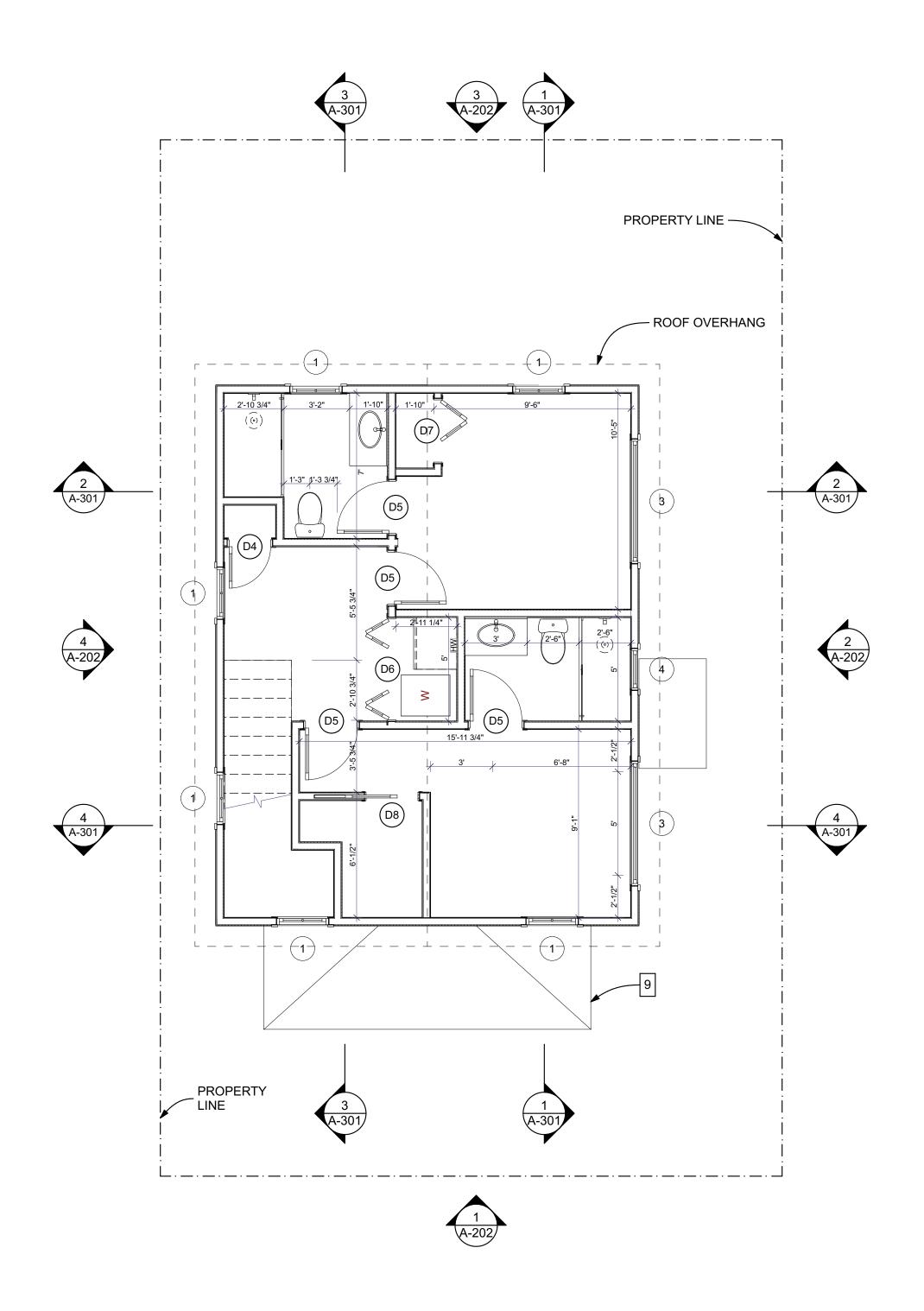
12. NEW ALUMINUM, IMPACTED RATED DOOR

13. NEW WOOD, IMPACT RATED DOOR 14. ACCESS DOOR TO UNDER STAIRS

# - PROPERTY LINE - ROOF OVERHANG 3'-2 1/4" 2'-6" 4'-11 1/4" ADDITION ADDITION ORIGINAL ORIGINAL CONSTRUCTION CONSTRUCTION BALCONY ABOVE — PROPERTY LINE -

# DOOR SCHEDULE

ID	SIZE	DESCRIPTION	WIND ZONE	WIND RE	QUIREMENTS V <sub>ASD</sub>
D1	3' X 6'-8"	EXTERIOR SWING DOOR, WOOD	4	+43.1	-46.8
D2	8' X 6'-8"	EXTERIOR 3 PANEL SLIDING DOOR, ALUMINUM IMPACT RATED	5	+40.2	-50.6
D3	6' X 6'-8"	EXTERIOR 2 PANEL SLIDING DOOR, ALUMINUM IMPACT RATED	5	+40.4	-51.0
D4	2' X 6'-8"	INTERIOR SWING DOOR, WOOD	N/A	N/A	N/A
D5	2'-6" X 6'-8"	INTERIOR SWING DOOR, WOOD	N/A	N/A	N/A
D6	5' X 6'-8"	INTERIOR BIFOLD DOOR, WOOD	N/A	N/A	N/A
D7	3' X 6'-8"	INTERIOR BIFOLD DOOR, WOOD	N/A	N/A	N/A
D8	2'-6" X 6'-8"	INTERIOR POCKET DOOR, WOOD	N/A	N/A	N/A





www.KorthCollaborativeDesign.com

# Heather Korth, Licensed Architect

FL License No: AR98012 CO License No: 00402981 1201 N. Williams St., Apt 3A Denver, CO 80218 Heather@KorthCollaborativeDesign.com

720.840.9578

# **MALONEY & MAYKUT** RENOVATION

**1319 ELIZABETH STREET KEY WEST, FL 33040** 

TIM MALONEY & ROBERT MAYKUT 703 SOUTH STREET KEY WEST, FL 33040

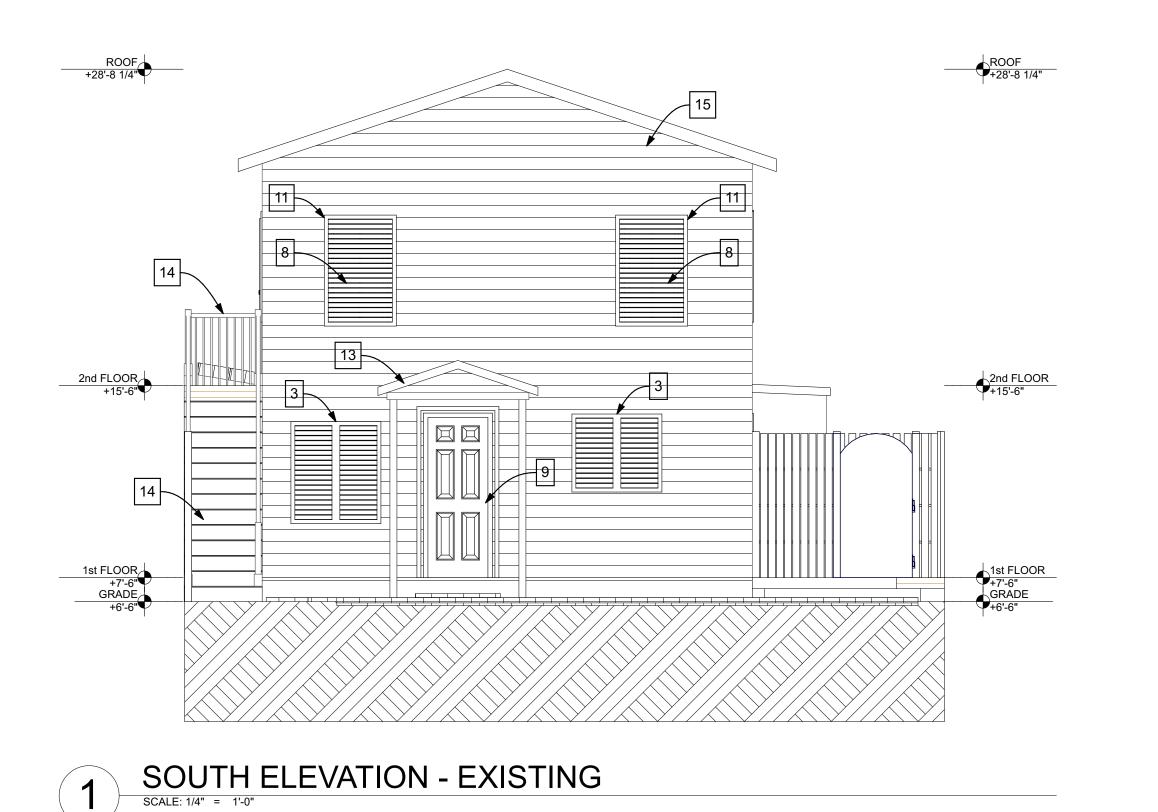
**GENERAL CONTRACTOR:** REEF CONSTRUCTION PHONE: 305.744.2305



DATE	DESCRIPTION
5/23/22	HARC SUBMITTAL

PROPOSED **FLOOR PLANS** 

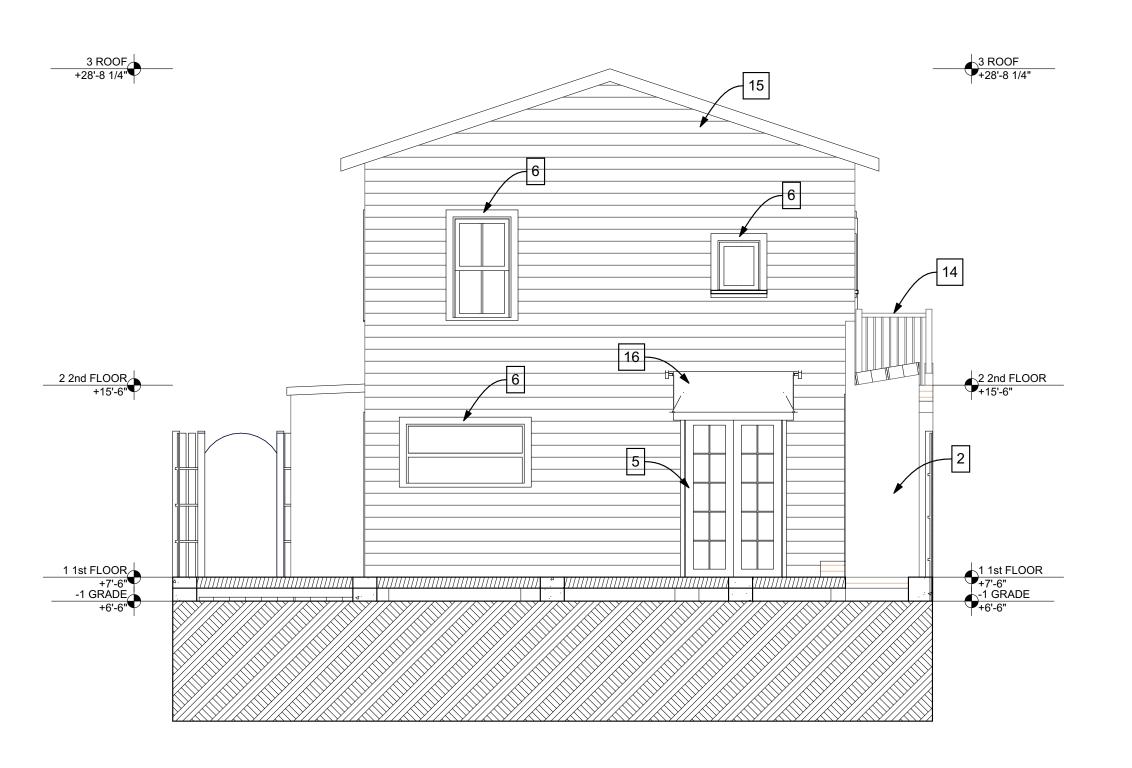






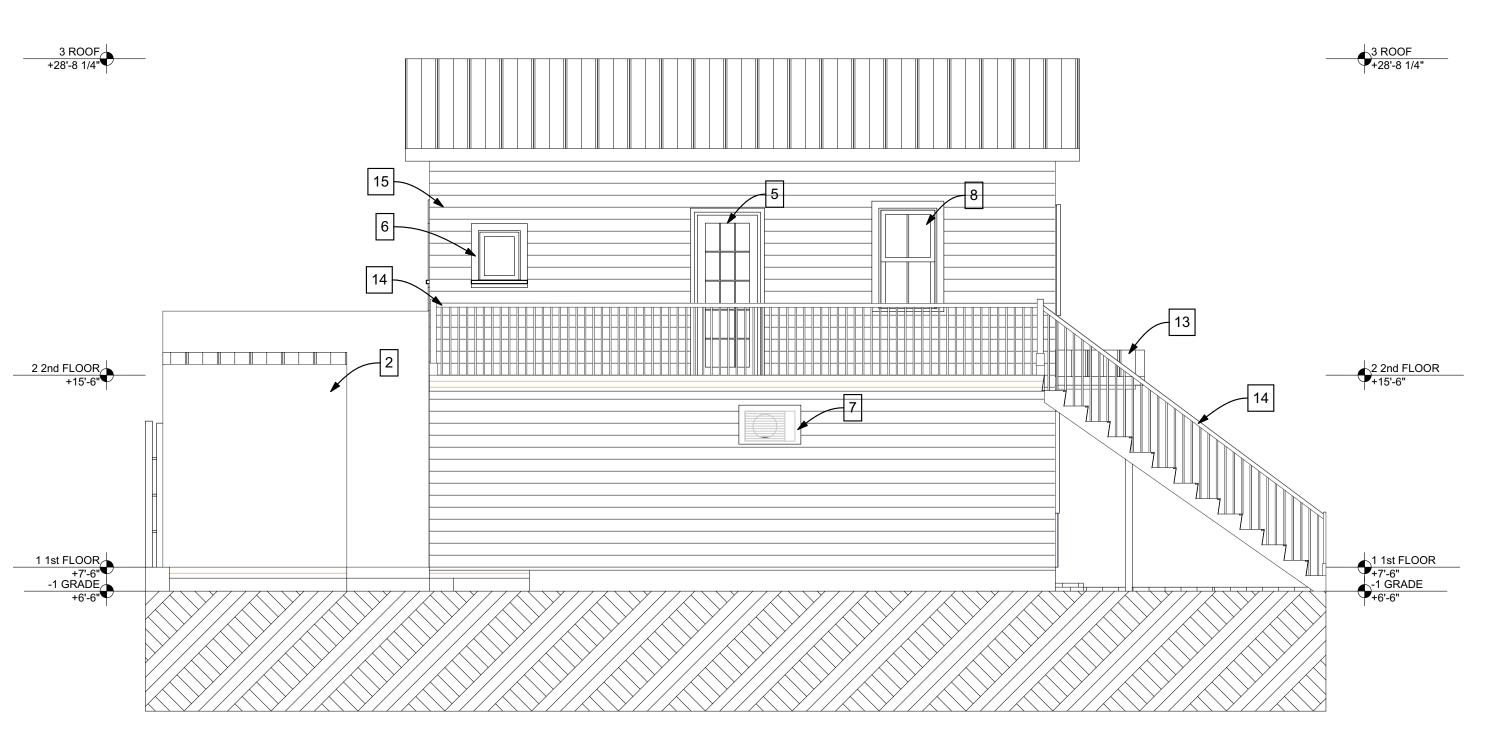
# **DEMO NOTES:**

- 1. REMOVE DECKING FOR LANDSCAPE BUFFER 2. REMOVE EXISTING SHED FOR LANDSCAPE BUFFER
- 3. CREATE OPENING (THAT PREVIOUSLY EXISTED) FOR WINDOW
- 4. REMOVE EXISTING CASEWORK AND FIXTURES
- 5. REMOVE DOOR
- 6. REMOVE WINDOW
- 7. REMOVE A/C UNIT AND FILL IN OPENING
- 8. REMOVE WINDOW & REPLACE WITH ALUMINUM, IMPACT RATED, SIMILAR STYLE
- 9. REPLACE WOOD EXTERIOR DOOR WITH WOOD, IMPACT RATED DOOR
- 10. REMOVE FLOORING TO REPAIR FOUNDATION
  11. REMOVE EXISTING SHUTTERS
  12. REMOVE BRICK
- 13. REMOVE EXISTING FRONT PORCH
- 14. REMOVE EXISTING EXTERIOR STAIR AND BALCONY
- 15. REMOVE EXISTING NOVELTY WOOD SIDING 16. REMOVE CANOPY OVER DOOR



NORTH ELEVATION - EXISTING

SCALE: 1/4" = 1'-0"





WEST ELEVATION - EXISTING

SCALE: 1/4" = 1'-0"



www.KorthCollaborativeDesign.com

# Heather Korth, Licensed Architect

FL License No: AR98012 CO License No: 00402981 1201 N. Williams St., Apt 3A Denver, CO 80218 Heather@KorthCollaborativeDesign.com

720.840.9578

# **MALONEY & MAYKUT** RENOVATION

**1319 ELIZABETH STREET KEY WEST, FL 33040** 

TIM MALONEY & ROBERT MAYKUT 703 SOUTH STREET

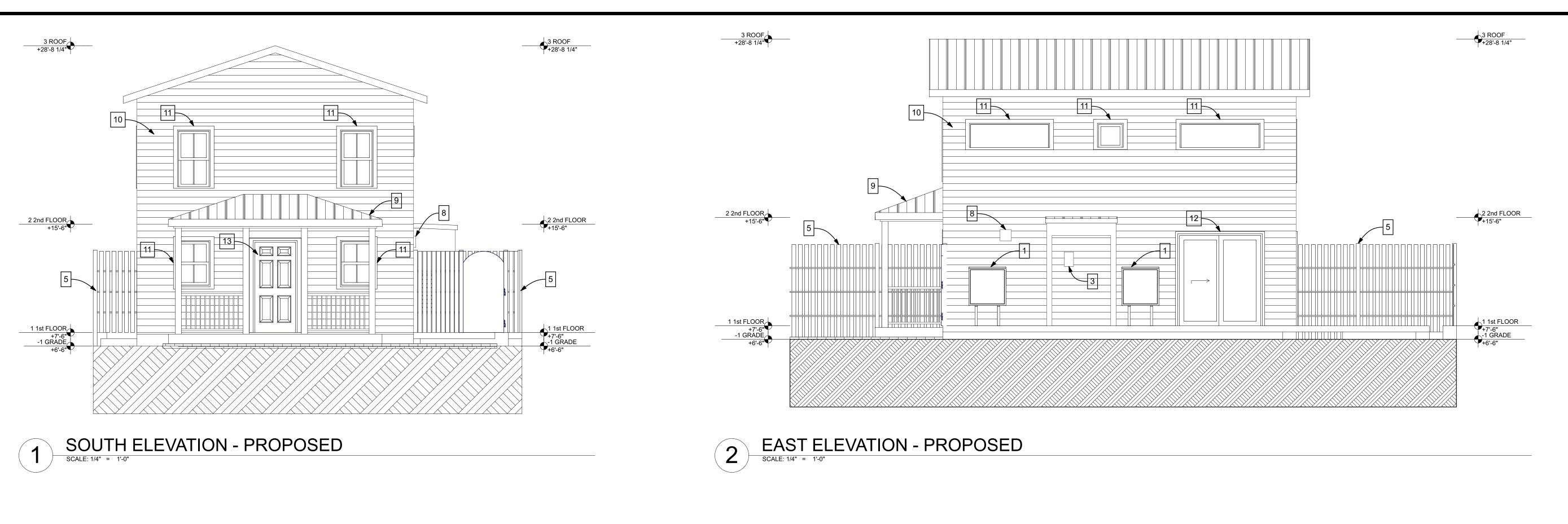
KEY WEST, FL 33040

**GENERAL CONTRACTOR:** REEF CONSTRUCTION PHONE: 305.744.2305



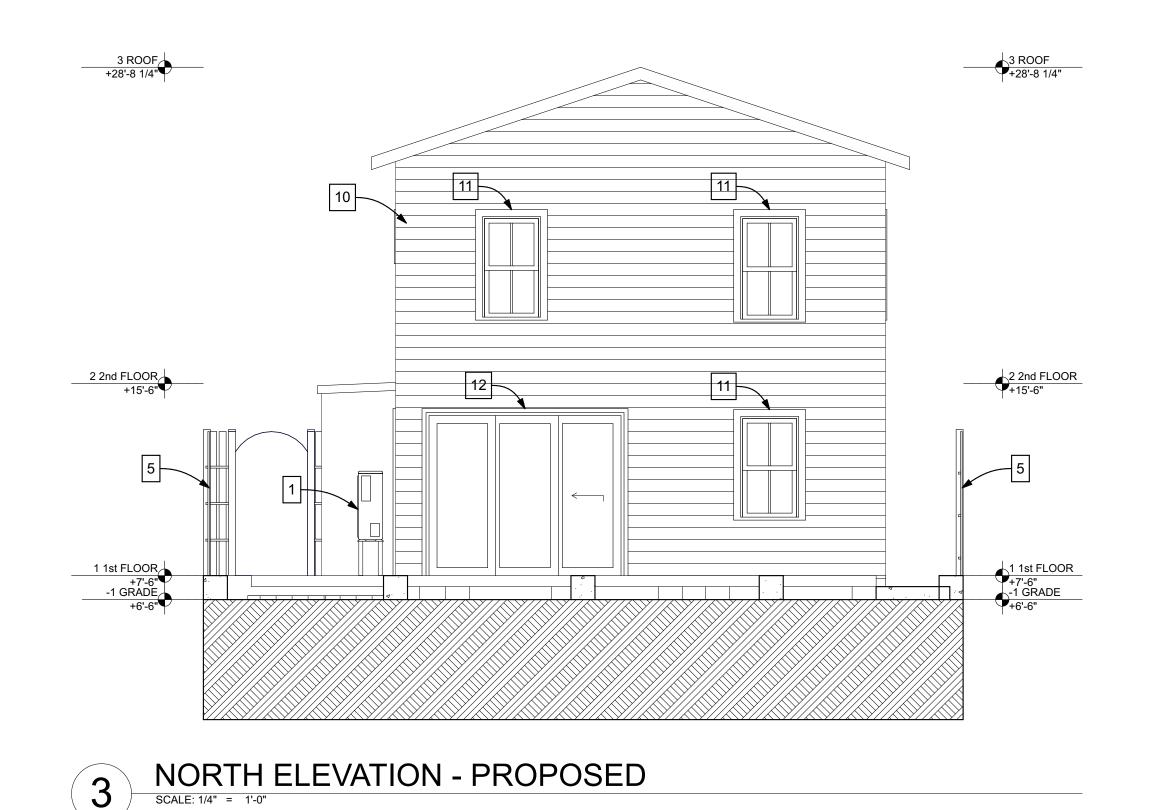
DATE	DESCRIPTION
5/23/22	HARC SUBMITTAL

**EXISTING ELEVATIONS** 



# NOTES:

- 1. NEW CONDENSER FOR DUCTED AC/HEAT PUMP SYSTEM
- 2. INTERIOR AIR HANDLER UNIT FOR DUCTED AC/HEAT PUMP SYSTEM
- 3. ELECTRIC HOT WATER HEATER
- 4. 12" COUNTER OVERHANG
- 5. EXISTING FENCE TO REMAIN
- 6. NEW SHOWER
- 7. REPAIR AND REPLACE FOUNDATION AS NEEDED8. EXHAUST VENT FOR RANGE HOOD
- 9. NEW FRONT PORCH, PRESSURE TREATED WOOD FRAME,
- V-CRIMP ROOF, BEAD BOARD CEILING
- 10. NEW 1" X 6" FIBER CEMENT SIDING, NOVELTY STYLE, PAINTED WHITE 11. NEW ALUMINUM, IMPACT RATED WINDOW
- 12. NEW ALUMINUM, IMPACTED RATED DOOR
- 13. NEW WOOD, IMPACT RATED DOOR 14. ACCESS DOOR TO UNDER STAIRS



WEST ELEVATION - PROPOSED

SCALE: 1/4" = 1'-0"



www.KorthCollaborativeDesign.com

# Heather Korth, Licensed Architect

FL License No: AR98012
CO License No: 00402981
1201 N. Williams St., Apt 3A
Denver, CO 80218
Heather@KorthCollaborativeDesign.com

720.840.9578


# MALONEY & MAYKUT

1319 ELIZABETH STREET KEY WEST, FL 33040

RENOVATION

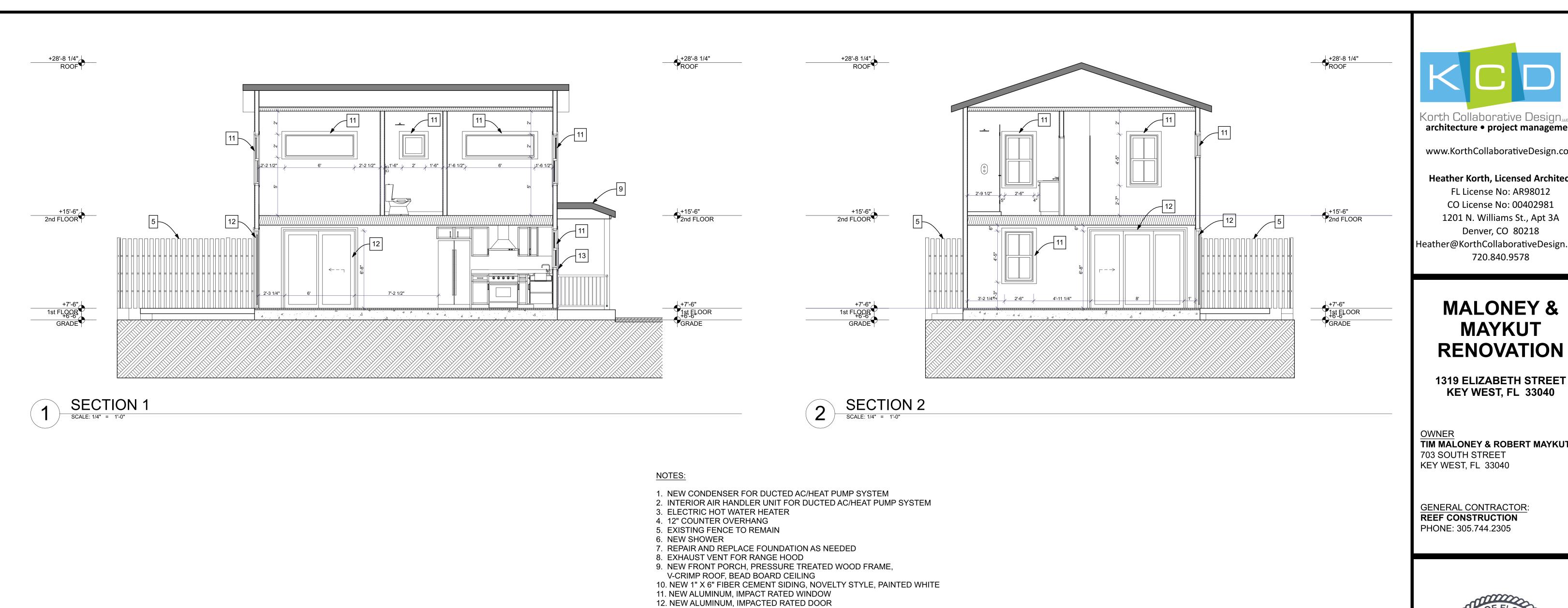
OWNER
TIM MALONEY & ROBERT MAYKUT
703 SOUTH STREET
KEY WEST, FL 33040

GENERAL CONTRACTOR: REEF CONSTRUCTION PHONE: 305.744.2305



DATE	DESCRIPTION
5/23/22	HARC SUBMITTAL
•	

PROPOSED ELEVATIONS





www.KorthCollaborativeDesign.com

# Heather Korth, Licensed Architect

FL License No: AR98012 CO License No: 00402981 1201 N. Williams St., Apt 3A Denver, CO 80218 Heather@KorthCollaborativeDesign.com

# **MALONEY &**

**MAYKUT** 

720.840.9578

1319 ELIZABETH STREET **KEY WEST, FL 33040** 

TIM MALONEY & ROBERT MAYKUT 703 SOUTH STREET KEY WEST, FL 33040

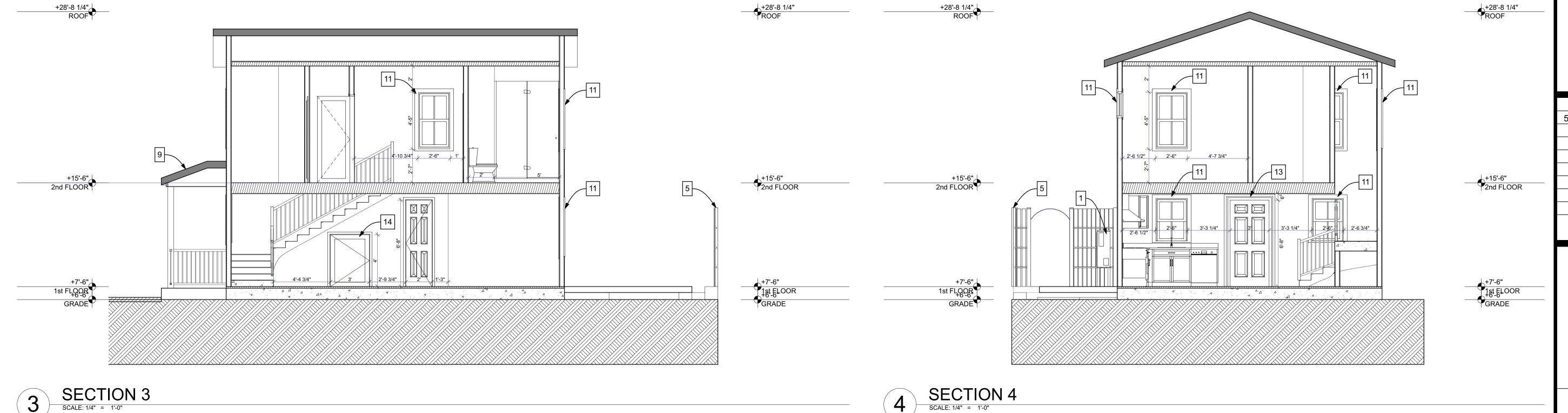
**GENERAL CONTRACTOR:** REEF CONSTRUCTION PHONE: 305.744.2305



DATE	DESCRIPTION
5/23/22	HARC SUBMITTAL
	•

SECTIONS

A-301



13. NEW WOOD, IMPACT RATED DOOR 14. ACCESS DOOR TO UNDER STAIRS

The Historic Architectural Review Commission will hold a virtual meeting at <u>5:00 p.m., June 28, 2022.</u> In order to view the live feed of the meeting, you can tune in to Comcast channel 77, AT&T Uverse channel 99, or type this link into your browser: http://keywestcity.granicus.com/MediaPlayer.php?publish\_id=1&embed=1

The purpose of the hearing will be to consider a request for:

# CONVERSION OF A DUPLEX, BUILT IN 1948, INTO A SINGLE-FAMILY HOME. DEMOLITION OF REAR SHED, EXTERIOR STAIRCASE AND FRONT PORTICO.

# **#1319 Elizabeth Street**

**Applicant – Heather Korth Application #H2022-0025** 

If you wish to see the application or have any questions, you may contact the Planning Department during regular office hours at 305-809-3975 or visit our website at <a href="https://www.citvofkeywest-fl.gov">www.citvofkeywest-fl.gov</a>.

THIS NOTICE CAN NOT BE REMOVED FROM THE SITE UNTIL HARC FINAL DETERMINATION

**ADA ASSISTANCE:** It is the policy of the City of Key West to comply with all requirements of the Americans with Disabilities Act (ADA). Please call the TTY number at 800-955-8771 or 800-955-8770 (Voice) or the ADA Coordinator at 305-809-3811 at least five business days in advance for sign language interpreters, assistive listening devices, or materials in accessible format.

# PROPERTY APPRAISER INFORMATION



### Disdaimer

The Monroe County Property Appraiser's office maintains data on property within the County solely for the purpose of fulfilling its responsibility to secure a just valuation for ad valorem tax purposes of all property within the County. The Monroe County Property Appraiser's office cannot guarantee its accuracy for any other purpose. Likewise, data provided regarding one tax year may not be applicable in prior or subsequent years. By requesting such data, you hereby understand and agree that the data is intended for ad valorem tax purposes only and should not be relied on for any other purpose.

By continuing into this site you assert that you have read and agree to the above statement.

# Summary

Parcel ID Account® 00038170-000000 1038911 Property ID Miliage Group 1038911

1319 ELIZABETH St, KEY WEST Location

KW KW INVESTMENT CO SUB PB1-88 PT LOT 3 SQR 18 TR 17 C1-516 OR431-633/34

COUNTY JUDGES DOCKET 11-103A & 1-73-75 OR590-372 OR819-34/35 OR856-162/163 OR552-1728R/5 OR1254-246POA OR1254-247/249 OR1475-2265 OR1587-1428/290/C OR1837-2462/630/C OR1971-1384/85 OR1971-1386/88O/C OR2296-1357/58O/C OR2406-2417/20O/C OR2406-2421/23 OR3147-1416

6131 Neighborhood

Property

MULTI-FAMILY DUPLEX (0802)

Subdivision Sec/Twp/Rng Affordable 06/68/25

Housing



### Owner

SUTHERLAND ADK HOLDINGS LLC

703 South St Key West FL 33040

# Valuation

	2021	2020	2019	2018
+ Market Improvement Value	\$199,466	\$203,899	\$161,789	\$164,005
+ Market Misc Value	<b>\$6,155</b>	\$6,202	\$6,250	\$6,297
+ Market Land Value	\$208,153	\$202,400	\$209,199	\$225,412
<ul> <li>Just Market Value</li> </ul>	\$413,774	\$412,501	\$377,238	\$395,714
= Total Assessed Value	\$413,774	\$412,501	\$377,238	\$395,714
- School Exempt Value	\$0	\$0	\$0	\$0
School Taxable Value	\$413,774	\$412.501	\$377.238	\$395.714

# Land

Land Use	Number of Units	Unit Type	Frontage	Depth	
MILITI DES DEV (DOOD).	152700	Source East	207	50	

# **Buildings**

**Building ID** ABOVE AVERAGE WOOD 2 STORY ELEV FOUNDATION 1948 rear Built Effective Year Built Foundation Roof Type Roof Coverage **Building Type** 2010 CONC BLOCK M.F.-R2/R2 Gross Sq Ft Finished Sq Ft 1040 2 Floor POOR 184 GABLE/HIP Flooring Type Heating Type Bedrooms SFT/HD WD Condition Perimeter NONE with 0% NONE Functional Obs Economic Obs Depreciation % **Pull Bathrooms** WALL BD/WD WAL Interior Walls

Code	Description	Sketch Area	Finished Area	Perimeter
OPX	EXC OPEN PORCH	20	0	0
FLA	FLOOR LIV AREA	1,040	1,040	0
OUU	OP PR UNFIN UL	54	0	0
ŞBF	UTIL FIN BLK	15	0	0
TOTAL		1,129	1,040	0

# Yard Items

Description	Year Bullt	Roll Year	Quantity	Units	Grade
WALLAIR COND	1981	1982	1	1UT	1
FENCES	1986	1987	1	121 SF	5
FENCES	1986	1987	1	48 SF	2
FENCES	1993	1994	1	300 SF	2
BRICK PATIO	1999	2000	1	250 SF	2
WOOD DECK	1990	1991	1	516 SF	2

# Sales

Sale Date	Sale Price	Instrument	Instrument Number	Deed Book	Deed Page	Sale Qualification	Vacant or Improved
1/5/2022	\$650,000	Warranty Deed	2355910	3147	1416	01 - Qualified	Improved
4/2/2009	\$0	Quit Claim Deed		2406	2417	11 - Unqualified	Improved
2/18/2009	\$300,000	Warranty Deed		2406	2421	02 - Qualified	Improved
1/23/2004	\$560,000	Warranty Deed		1971	1384	Q-Qualified	Improved
9/1/1997	\$230,000	Warranty Deed		1475	2265	Q-Qualified	Improved
4/1/1993	\$101,000	Warranty Deed		1254	247	Q - Qualified	Improved
8/1/1985	\$90,000	Warranty Deed		952	1728	U - Unqualified	Improved
6/1/1982	\$61,000	Warranty Deed		856	162	Q-Qualified	Improved
8/1/1980	\$50,000	Warranty Deed		819	34	Q - Qualified	Improved

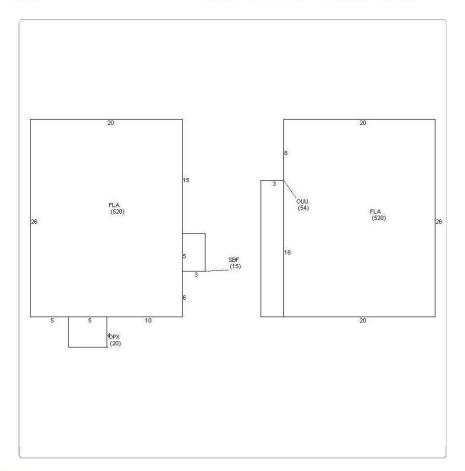
# **Permits**

Notes <b>♦</b>	Permit Type ◆	Amount <b>♦</b>	Date Completed ♦	Date Issued ♦	Number <b>♦</b>
V-CRIMP ROOF		\$4.000	11/2/1999	12/18/1998	9803796

# View Tax Info

View Taxes for this Parcel

Sketches (click to enlarge)



# **Photos**



# Мар



# **TRIM Notice**

2021 TRIM Notice (PDF)

# 2021 Notices Only

The Monroe County Property Appraiser's office maintains data on property within the County solely for the purpose of fulfilling its responsibility to secure a just valuation for ad valorem tax purposes of all property within the County. The Monroe County Property Appraiser's office cannot guarantee it saccuracy for any other purpose, Lifewise, data provided regarding one tax year may not be applicable in prior or subsequent years. By requesting such data, you hereby understand and agree that the



User Privacy Policy GD PR Privacy Notice

Last Data Upload: 6/13/2022, 2:18:29 AM

Vereion 2,3,200