

PRELIMINARY LANDSCAPE PLAN SCALE: 1" = 16'



andsca	ipe Plar	IL LIST					1					
L Key	New	Existing	Botanical Name	Common Name	Native Yes	Native No	Caliper	Height Installed	Height Maturity	Canopy	Quantity	Container
BST	Х		Bursera simaruba	Gumbo Limbo	х		2 1/2"	10-12'	60"		4	30 Gallon
BSTE		Х	Bursera simaruba	Gumbo Limbo	х				60"		1	NA
BSTE		Х	Bursera simaruba	Gumbo Limbo	х		24"		60"	35'	1	NA
CDTE		Х	Coccoloba diversifolia	Pigeon Plum	x				50'x35'		1	
CESTE		Х	Conocarpus erectus 'Sericesus'	Silver Buttonwood	Х				20'		2	NA
CoSTE		Х	Cordia sebestiana	Orange Geiger	х				15'	15'	1	NA
CRT	х		Clusia rosea	Signature Tree	х			8-10'	30'		2	25 Gallon
CUTE		х	Coccoloba uvifera	Seagrape	х				50'			
DRTE		х	Delonix regia	Royal Poinciana		Х	16"		40'	35'	1	NA
EATE		х	Eugenia axillaris	White Stopper	х				25'		2	
EFTE		х	Eugenia foetida	Spanish Stopper	х						1	
FATE		Х	Ficus auriculata	Strangler Fig								
GLTE		х	Gymnanthes lucida	Crabwood	х						2	NA
LSTE		х	Lysiloma sabicu	Sabicu		х			30'x25'		1	
MFT	Х		Myrcianthes fragrans	Simpson Stopper	Х		2"	9-10'	20'		2	25 Gallon
MFTE		х	Myrcianthes fragrans	Simpson Stopper	Х				20'x25'		1	
PGTE		Х	Pithecellobium guadalapense	Blackbead	x				20'		4	
PRT	х		Plumeria rubra	Red Plumeria		Х	3"	12'	35'	30'	1	Field Grown
PRTE		х	Plumeria rubra	Red Plumeria		х			20'		1	
SGT	х		Simarouba glauca	Paradise Tree	х		2 1/2"	12'	45'		1	30 Gallon
SGTE		Х	Simarouba glauca	Paradise Tree	х				45'		2	NA
SMaT	х	Relocated	Suriana maritima	Bay Cedar	х		2"	9-10'	20'		1	25 Gallon
THTE		х	Tabebuia heterophylla	Pink Tabebuia Tree		х			50'		3	
PALMS												
CARP	Х		Coccothrinax argentata	Silver Palm	х			6'	15'		6	15 Gallon
CMiPE		Х	Caryota mitis	Fishtail Palm		Х			25'		1	
CNP	Х		Cocos nucifera 'Green Malayan'	Green Malayan Coconut		Х		1' GW	80'		2	Field Grown
TRP	Х		Thrinax radiata	Florida Thatch Palm	Х			10'	20'		7	Field Grown
TMPR		x	Thrinax morrisii	Relocated Key's Thatch Palm		х		6-10'	20'		6	Field Grown
VMPE		Х	Veitchia merillii	Christmas Palm		Х					13	NA
WRPE		Х	Washingtonia robusta	Washington Palm		Х			100'		8	NA
L Key	New	Existing	Botanical Name	Common Name	Native Yes	Native No		Size			Quantity	Container
CBD	Х		Cordyline 'Baby Doll'	Baby Doll Ti Plant		Х		1-2'			3	3 Gallon
CC	Х		Capparis cynophallophora	Jamaican Caper		X		15-18" x 10-12"			47	3 Gallon
CEI	Х		Cordyline 'Electra'	Electra Ti Plant		Х		2-3'			12	3 Gallon
CER	Х		Codiaeum 'Eleanore Roosevelt'	Eleanore Roosevelt Croton		Х		24" Full			16	3 Gallon
CI	Х		Chrsobalanus icaco	Cocoplum	Х			24"x20"			48	3 Gallon
HPC	Х		Hamelia patens 'Compacta'	Dwarf Firebush	х			2' Full			35	3 Gallon
PH	Х		Philodendron 'Hope' TM	Hope Philodendron		х		24"X24"			55	3 Gallon
PN	Х		Psychotria nervosa	Wild Coffee	Х			24"			63	3 Gallon
ST	Х		Schefflera arborcola 'Trinette'	Variegated Schefflera		Х		24"x24"			49	3 Gallon
Td	Х		Tripsacum dactyloides	Fakahatchee	х			3' Full			40	3 Gallon
TF	Х		Tripsacum floridana	Florida Gama Grass	Х			2' Full			31	3 Gallon
GROUN		ΞR										
AE	х		Aspidistra elatior	Cast Iron Plant	х		Full				120	1 Gallon

Full

Full

Full

465 1 Gallon

36 1 Gallon

190 | 6" Pots

100 1 Gallon

NOTES:

LEG X

Watering – Plants shall be watered by hose soaking thoroughly each day for the first two weeks (14 calendar days) and every other day for the following two-week period. Water shall be clean & free of pesticides. At the end of this hose-soaking period, earth saucers shall be collapsed and mulch installed.

Liriope 'Evergreen Giant' Green Liriope

Nephrolepis cordifolia

Stachytarpheta

jamaicensis

Erect Swordfern

Blue Porterweed X

Red Pentas

Revisions:

As Creator of these drawings, Neitzel Design Group, Inc. has the exclusive right as per the copyright laws to make copies, to dipslay publicly, or make works derived from these drawings. These Drawings, as well original ideas or original portions of the drawings including but not limited to details and specifications cannot be used or copied without permission from Neitzel design Group, Inc.

Z

elopment

PRELIMINARY LANDSCAPE PLAN

SCALE 1" = 16'

DRAWN

KGC-14-08

DATE 09-23-14

SHEET:

1 of 1

STAFF REPORT

DATE: September 16, 2014

RE: 1521, 1523, 1525 Bertha St and 1512 Dennis St (compound) (permit application #7064)

FROM: Karen DeMaria, Urban Forestry Manager,

City of Key West

An application was received for Final Landscape Plan Approval with Tree removal for trees located on the above mentioned property due to the land being redevelopment.

The development includes the demolition of existing structures and the building of new structures in those same areas. Trees and shrubs not directly within the impact area will be protected from construction and demolition activities.

1. Staff Approvals: Transplantations

6 Keys Thatch Palms (tree #6, 43, 44, 48, 49, and 51)

2. Staff Approvals: 19 Palm tree removals

9 Coconut Palms (tree #4, 31, 32, 40, 50, 58, 62, 69, and 75) 10 Christmas Palms (tree #18, 19, 20, 23, 25, 27, 34, 37, 38, and 53)

3. Tree Commission: Tree removals (16 trees total)

- 1 Black Olive (tree #1)
- 1 Royal Poinciana (tree #2)
- 4 Gumbo Limbo (tree #3, 17, 33, and 41)
- 1 Shortleaf Fig (tree #15)
- 1 Green Buttonwood (tree #39)
- 1 Barbados Cherry (tree #16)
- 1 Frangipani (tree #47)
- 1 Silver Buttonwood (tree #52)
- 2 Pigeon Plum (tree# 71 and #80)
- 1 White Tabebuia (tree #77)
- 1 Horseflesh Mahogany (tree #81)

A. Tree #1: Black Olive (Bucidia beceras)





Diameter: 28 - 24 = 4"

Location: 70%

Species: 0% (on not protected tree list)

Condition: 70% (fair)

Total Average Value = 47%

Value x Diameter = 2 replacement

caliper inches

B. Tree #2: Royal Poinciana (Delonix regia)









Diameter: 32"

Location: 50% (possible foundation issues, large roots going under

building and ramp)

Species: 100% (on protected tree list)

Condition: 70% (far, lopsided canopy due to trimming form over roof)

Total Average Value = 73%

Value x Diameter = 23 replacement caliper inches

C. Tree #3: Gumbo Limbo (Bursera simaruba)



Diameter: 16" Location: 80%

Species: 100% (on protected tree

list)

Condition: 60% (fair, low,

codominant trunks)

Total Average Value = 80%

Value x Diameter = 12

replacement caliper inches



D. Tree #17: Gumbo Limbo (Bursera simaruba)



Diameter: 6" Location: 70%

Species: 100% (on protected tree list) Condition: 60% (fair, canopy crowded


by other trees)

Total Average Value = 76%

Value x Diameter = **4.5 replacement**

caliber inches





Diameter: 14" Location: 60%

Species: 100% (on protected tree list) Condition: 60% (fair, low multi trunked)

Total Average Value = 73%

Value x Diameter = 10 replacement caliper inches

F. Tree #41: Gumbo Limbo (Bursera simaruba)





Diameter: 12" Location: 60%

Species: 100% (on protected tree list)

Condition: 70% (fair)
Total Average Value = 76%

Value x Diameter = 9 replacement caliper inches

G. Tree #15: Shortleaf Fig (Ficus citrifolia)







Diameter: 46"

Location: 40% (fence/property line

root issues)

Species: 100% (on protected tree list) Condition: 50% (fair health, poor

structure)

Total Average Value = 63%

Value x Diameter = **28 replacement**

caliper inches



H. Tree #39: Green Buttonwood (Conocarpus erectus)








Diameter: 6" Location: 70%

Species: 100% (on protected tree list)

Condition: 50% (fair, strong trunk lean, structure poor)

Total Average Value = 73%

Value x Diameter = **4 replacement caliper inches**



Diameter: 8" Location: 80%

Species: 50% (not on protected or not protected tree list)

Condition: 70% (fair)

Total Average Value = 66%

Value x Diameter = **5 replacement caliper inches**

J. Tree #47: Pink Frangipani (Plumeria sp.)





Diameter: 6" Location: 80%

Species: 50% (not on protected or not protected tree list)

Condition: 70% (fair)

Total Average Value = 66%

Value x Diameter = 4 replacement caliper inches

K. Tree #52: Silver Buttonwood (Conocarpus erectus)



Diameter: 3.5" Location: 70%

Species: 100% (on protected or not protected tree list)

Condition: 60% (fair)

Total Average Value = 76%

Value x Diameter = **2.6 replacement caliper inches**



Diameter: 3" Location: 80%

Species: 100% (on the protected tree list)

Condition: 80% (good)
Total Average Value = 87%

Value x Diameter = **2.6 replacement caliper inches**

M. Tree #80: Pigeon Plum (Coccoloba diversifolia) Mahogany to

Paradise tree to remain

Diameter: 3" Location: 80%

Horseflesh

be removed

Species: 100% (on protected tree list)

Condition: 70% (fair)

Total Average Value = 83%

Value x Diameter = **2.5 replacement caliper inches**

N. Tree #77: White Tabebuia



Diameter: 4" Location: 80%

Species: 50% (not on protected or not protected tree list)

Condition: 80% (good)
Total Average Value = 70%

Value x Diameter = **2.8 replacement caliper inches**

O. Tree #81: Horeseflesh Mahognay



Diameter: 5" Location: 80%

Species: 50% (not on protected or not protected tree list)

Condition: 70% (fair)

Total Average Value = 66%

Value x Diameter = **3.3 replacement caliper inches**

Total tree removal replacement requirements (dicot trees):

115.3 caliper inches

Total tree removal replacements requirements (palm trees): 19 native palm trees plus 1 native palm tree (permit # 6300) = **20 native palms total**

- **4. Landscape Plan Required Replacements:** The applicant, A.H. of Monroe County, Inc, is requesting a reduction in required landscaping and required tree replacements (as per Sec 110-327 (7) (b) ii).
- **5. No Permit Required for removal:** Trees being removed that do not need a permit for removal include non-native palm trees less than 10 ft tall (Washingtonian, Triangle, Bismark, and Christmas palms), trees on the not protected tree list (Ficus benjamin tree, Areca, and Travelers Palms) and trees on the not protected tree list that are less than 24" diameter (Woman's Tongue and Tabebuia trees).
- **6. Staff Comments:** The landscape plan incorporates the planting of approximately 25.5 caliper inches of native trees (Gumbo Limbo, Autograph, Simpson Stopper, Plumeria, and Paradise trees), 13 native palm trees (Coccothrinax and thatch palms), and 193 native shrubs in 3-gallon containers (Jamaican caper, cocoplum, firebush, and wild coffee) onto the property. Several existing canopy trees currently growing on the property will remain.

It is recommended that the Final Landscape Plan with tree removals be approved.

PHOTOS OF THE PROPERTY:

Starting at the North corner of the compound along Dennis St.



Looking into pool area, no proposed impacts to vegetation in this area.



Looking adjacent to pool area, location of proposed new residential building. Tree # 16, #17, #18, and #19 are visible in this photo.



Looking south down Dennis St toward Venetia, adjacent to the pool area, at proposed location of new residential building. Tree #20 (Christmas Palm) and 21 (Areca Palm). Pigeon plum tree next to fence is tree #71.



Tree #69 Coconut Palm



Looking west into the property, adjacent to the pool area, at proposed location of new residential building. Tree #21 and #22 with canopy of tree # 17 and #18 in background.



Interior of property looking northeast toward Dennis St. Building to be removed and area redeveloped.



Interior of property looking southeast toward Dennis St. Royal Poinciana to remain and will be protected during demolition and development. Christmas palms in background to be removed.



Tree # 23, #24, #25, #26, #27, #28, #29



Two Christmas palms and one gumbo limbo to remain and be protected during demolition and development.



Looking south down the Dennis St fence lineinterior - at tree #72, #73, and #74.



Standing on Dennis St looking west at property and at tree #70 and #76.



Standing on Dennis St looking southwest toward Venetia, at property. Most of the trees along fence line will not be impacted from demolition and development. Proper tree protection measures will be required. Tree # 77, #77A, and #77B will be removed due to creation of a sidewalk.





Above photo, standing on Venetia looking east toward Dennis St and corner of property.

Standing on Venetia looking north down Dennis St property line area. None of these trees are to be impacted by the demolition or development including the large yellow tabebuia, white stopper shrubs, and Alexander palms.



Standing on Venetia looking north into the property. All of these buildings are to be demolished and redeveloped. Trees in this photo include #40, #41, #43, #44, #46, #47, and #45.



Standing on Venetia looking north into the property. All of these buildings are to be demolished and redeveloped. Trees in this photo include #33, #34, #35, #36, #37, #38, and #39.



Tree #50 to be removed.



Standing on Bertha St looking southeast toward Venetia. Tree #79 is seen in this photo.



Standing on Bertha St looking northeast at corner of property. Building to be demolished and redeveloped. Tree # 57, #24, #24, #15, #8, #9, #56, 7, and #6 are in this photo.



Looking down Bertha St property line area, interior side of fence.



Interior of property off Bertha St looking at tree # 3, #4, and #58.



Two tree trunks, one rootball, tree #4. Tree #3 in background. Trees are to be removed.



Interior of property off Bertha St tree #58 to be removed.



Interior of property, looking toward Bertha St at building to be demolished and vegetation to be removed. Tree #6, #7, #56, #8, and #9.



Close up of tree #8, Ficus benjamina.



Interior of property off Bertha St looking north at area to be impacted by demolition and redevelopment. Tree #10 and #11.

TREE ID	Species	рвн	City KW Tree Value	Required Replacement	Palm Height	Relocate or Remove	Sec 110 Status
1	Black Olive	28" 28-24= 4"	47%	2"		Remove	regulated= TC
2	Poinciana	32"	73%	23"		Remove	regulated = TC
3	Gumbo Limbo	16"	80%	12"		Remove	regulated = TC
4	Coconut Palm (double trunks)				<10 ft	Remove	regulated = SA
6	Keys Thatch				<10 ft	Relocate	regulated = SA
7	Washingtonian Palm				< 10 ft	Remove	NOT regulated
8	Ficus Benjamin	5"	NA	NA		Remove	NOT regulated
9	Christmas Tree Palm				<10 ft	Remove	NOT regulated
10	Woman's Tongue	10"	NA	NA		Remove	NOT regulated
11	Woman's Tongue	9"	NA	NA		Remove	NOT regulated
12	Christmas Tree Palm				<10 ft	Remove	NOT regulated
14	Christmas Tree Palm (double trunk)				<10 ft	Remove	NOT regulated
15	Ficus Citrofolia	46"	63%	28"		Remove	regulated = TC
16	Barbados Cherry	8"	66%	5"		Remove	regulated = TC
17	Gumbo Limbo	6"	76 %	4.5"		Remove	regulated = TC
18	Christmas Tree Palm				>10 ft	Remove	regulated = SA
19	Christmas Tree Palm				>10 ft	Remove	regulated = SA
20	Christmas Tree Palm				>10 ft	Remove	regulated = SA
21	Areca Palm				NA	Remove	NOT regulated
22	Bismark Palm				< 10 ft	Remove	NOT regulated
23	Christmas Tree Palm				>10 ft	Remove	regulated = SA
25	Christmas Tree Palm (double trunked)				>10 ft	Remove	regulated = SA
26	Areca Palm				NA	Remove	NOT regulated
27	Christmas Tree Palm (triple trunked)				>10 ft	Remove	regulated = SA
30	Triangle Palm				< 10 ft	Remove	NOT regulated
31	Coconut Palm				>10 ft	Remove	regulated = SA
32	Coconut Palm				>10 ft	Remove	regulated = SA
33	Gumbo Limbo	14"	73 %	10"		Remove	regulated = TC

TREE ID	Species	DBH	City KW Tree Value	Required Replacement	Palm Height	Relocate or Remove	Sec 110 Status
34	Christmas Tree Palm				>10 ft	Remove	regulated = SA
35	Tabebuia	11"	NA	NA		Remove	NOT regulated
37	Christmas Tree Palm				>10 ft	Remove	regulated = SA
38	Christmas Tree Palm (double trunked)				>10 ft	Remove	regulated = SA
39	Green Buttonwood	6"	73%	4"		Remove	regulated = TC
40	Coconut Palm				>10 ft	Remove	regulated = SA
41	Gumbo Limbo	12"	76%	9"		Remove	regulated = TC
42	Travelers Palm				NA	Remove	NOT regulated
43	Keys Thatch				<10 ft	Relocate	regulated = SA
44	Keys Thatch				<10 ft	Relocate	regulated = SA
45	Travelers Palm				NA	Remove	NOT regulated
46	Areca Palm				NA	Remove	NOT regulated
47	Frangipani	6"	66%	4"		Remove	regulated = TC
48	Keys Thatch				<10 ft	Relocate	regulated = SA
49	Keys Thatch				<10 ft	Relocate	regulated = SA
50	Coconut Palm				>10 ft	Remove	regulated = SA
51	Keys Thatch				<10 ft	Relocate	regulated = SA
52	Silver Buttonwood	9"	76 %	2.6"		Remove	regulated = TC
53	Christmas Tree Palm				>10 ft	Remove	regulated = SA
54	Bay Cedar	NA	NA	NA		Remove	NOT regulated-shrub
55	Non native Thatch Palm				<10 ft	Remove	NOT regulated
56	Christmas Tree Palm				<10 ft	Remove	NOT regulated
57	Christmas Tree Palm (triple trunked)				<10 ft	Remove	NOT regulated
58	Coconut Palm				<10 ft	Remove	regulated = SA
59	Christmas Tree Palm				<10 ft	Remove	NOT regulated
60	Christmas Tree Palm				<10 ft	Remove	Not regulated
61	Christmas Tree Palm				<10 ft	Remove	Not regulated
62	Coconut Palm				<10 ft	Remove	regulated = SA
63	Christmas Tree Palm				<10 ft	Remove	Not regulated
64	Schefflera/Umbrella tree	NA	NA	NA		Remove	NOT regulated
65	Christmas Tree Palm				<10 ft	Remove	NOT regulated

TREE ID	Species	DBH	City KW Tree Value	Required Replacement	Palm Height	Relocate or Remove	Sec 110 Status
66	Christmas Tree Palm				<10 ft	Remove	NOT regulated
67	Christmas Tree Palm				<10 ft	Remove	NOT regulated
68	Woman's Tongue	2"	NA	NA		Remove	NOT regulated
69	Coconut Palm				<10 ft	Remove	regulated = SA
70	Christmas Tree Palm				<10 ft	Remove	NOT Regulated
71	Pigeon Plum	3"	87%	2.6"		Remove	regulated = TC
72	Locust Berry	NA	NA	shrub		Remove	NOT Regulated
73	Red Stopper	NA	NA	shrub		Remove	NOT Regulated
74	Bulnesia	3"				Remove	NOT Regulated
75	Coconut Palm				<10 ft	Remove	regulated = SA
76	Christmas Tree Palm				<10 ft	Remove	NOT Regulated
77	White Tabebuia	4"	70%	2.8"		Remove	regulated = TC
77A	Simpson's Stopper	1"				Remove	NOT Regulated
77B	Simpson's Stopper	1.5"				Remove	NOT Regulated
78	Christmas Tree Palm				<10 ft	Remove	NOT Regulated
79	Frangipani	5"				REMAIN	
80	Pigeon Plum	3"	83%	2.5"		Remove	regulated = TC
81	Horseflesh Mahogany	5"	66%	3.3"		Remove	regulated = TC
	TOT		ΓΟΤΑLs	115.3"		Remove	
1017			O I ALS	3 110.0	6 Thatch Palms	Relocate	

05/05/14

Mr. Brendon Cunningham Senior Planner City of Key West 3140 Flagler Avenue Key West, FL 33040

Dear Mr. Cunningham,



This is a request for modification to the standards of this ordinance is hereby filed with the city planning office and shall be considered by the planning board after reviewing recommendations of the city planner or designated staff. The planning board shall render the final action.

This request is to waive the following landscape requirements of Sec. 108 so as to:

- 1. Protect and preserve the integrity of this vital community service.
- 2. The waiver will not have a significant adverse impact on the public interest, or on adjacent property.
- 3. The waiver or modification is not discriminatory, considering similar situations in the general area.
- 4. The development will provide an alternative landscape solution which will achieve the purposes of the requirement through clearly superior design.
- Strict application of the requirement will effectively deprive the owner and the community
 of reasonable use of the land for the intended purpose due to its unusual size, shape,
 and location.
- 6. The effect upon the owner is not outweighed by a valid public purpose in imposing the requirement in this case.
- 7. Strict application of the requirement would be technically impractical.

Specific Waivers/ Modifications:

Sec. 108-413. Requirements along street frontage.

To permit the street frontage landscaping as proposed on the attached plans.

Sec. 108-414. Requirements for interior areas.

To permit the interior parking lot landscaping as proposed on the attached plans.

Sec. 108-415. Perimeter landscape requirements.

To permit the perimeter landscaping as proposed on the attached plans.

Sec. 108-416. Other landscape requirements for nonvehicular use areas.

To permit the nonvehicular use area landscaping as proposed on the attached plans.

Sec. 108-450. Landscape screening.

To permit the landscape screening as proposed on the attached plans.

Sincerely,

Patrick Wright, Planner

Application

7064



Tree Permit Application

	Date: _ <u>V</u> 20 14
Please Clearly Print	All Information unless indicated otherwise.
() HEAVY MAINTENANCE () Branch Re Other/Explain NEED TO	Venetia St. Venetia St. SEE ATTICHED (V) Palm () Flowering (V) Fruit (V) Shade () Unsure th () Safety (X) Other/Explain below thon (X) Same Property () Other/Explain below emoval () Crown Cleaning/Thinning () Crown Reduction REMOVE / RELIGIATE FOR MENU DEVELORMENT E TRIANGLE / CHRISTMAS AND BISMARK
Property Owner Name Property Owner eMail Address Property Owner Mailing Address Property Owner Mailing City Property Owner Phone Number Property Owner Signature Representative Name Representative eMail Address	A H. of Monroe County Inc. scott. p@aidshelp.cc P.O. Box H374 Key West State FL Zip 33040 (305) 296-6196 Rick Milelli rmfellie meridian engineeringfikeys.com
Representative Mailing Address Representative Mailing City Representative Phone Number NOTE: A Tree Representation Authorization owner will be representing the owner at a Tree	201 FRONT ST STE 201 Key WEST State FL Zip 33040 (303) 293 - 3263 form must accompany this application if someone other than the e Commission meeting or picking up an issued Tree Permit. Tree Representation Authorization form attached () this area including cross/corner Street >>>>
	ntify tree(s) with colored tape
7.00	Transplant 4 Thatchpalms Remove 20 non-native palms
If this process requires blocking required. Piezse contact 305-809-	Move: 1. black olive 1-kyat formating. 4. bumbolimbo 1- Shortleaf Fig [- Barbados Chuy 1- brem Buttawows 1- Frangisani 1- Silver Buttawows of a City right-of-way, a separate ROW Permit is -3740.
Jpdated: 02/22/2014	Page 1



Tree Representation Authorization

discussed is necessary in order to Tree Representation Authorization	co expedite the resolution of your application. This on form must accompany the application if the property a someone else pick up the Tree Permit once issued.				
Please Clearly Print All Information unless Indicated otherwise.					
Tree Address	1521 1523, 1525 Bertha St. 4.1512 Dennis St. (compound				
Property Owner Name Property Owner eMail Address Property Owner Mailing Address Property Owner Mailing City Property Owner Phone Number Property Owner Signature	A.H. of Monroe County, Inc. Scott. p @ aidshelp.cc 12.0. Box 4374 Kry west State FL Zip 33040 (305) 296 - 6196 Eugest State PL Zip 33040				
Representative Name Representative eMail Address Representative Malling Address Representative Malling City Representative Phone Number	201 Front St ste 209 Key Libst State FL Zip 33040				
I Son Proceso , hearby authorize the above listed agent(s) to represent me in the matter of obtaining a Tree Permit from the City of Key West for my property at the tree address above listed. You may contact me at the telephone listed above					

Property Owner Signature

The forgoing instrument was acknowledged before me on this 6th day May 2014

By (Print name of Affiant) Scott. Pridgen who is personally known to me or has produced b known as identification and who did take an oath.

NOTARY PUBLIC

Sign Name: Kanle Kalays

___ Notary Public - State of Florida (seal)

Print Name: Kosalec K. Hoyes

My Commission Expires: Dec. 01 2017

is there is any questions or need access to my property.

Rosalee K. Har Cramiston & PP072 Expires: Doc, 01, 2 wey A. Stockhouse.

Updated: 02/22/2014



Scott P. Russell, CFA Property Appraiser Monroe County, Florida

Key West (305) 292-3420 Marathon (305) 289-2550 Plantation Key (305) 852-

Property Record Card - Maps are now launching the new map application version.

Alternate Key: 1063835 Parcel ID: 00063400-000000

Ownership Details

Mailing Address:

A.H. OF MONROE COUNTY INC PO BOX 4374 KEY WEST, FL 33041-4374

Property Details

PC Code: 74 - HOMES FOR THE AGED

Millage Group: 10KW Affordable

Housing: No

Township- 05-68-25

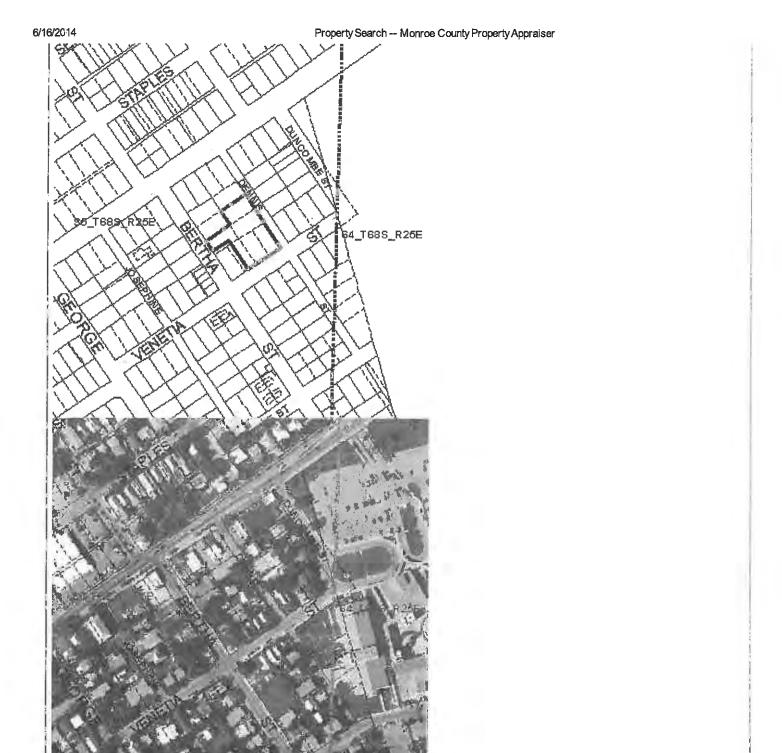
Range:

Property 1521 BERTHA ST KEY WEST Location: 1523 BERTHA ST KEY WEST 1525 BERTHA ST KEY WEST 1512 DENNIS ST KEY WEST

Legal KW DIAG PB1-13 PT LOT 2 & ALL LOTS 3 & 4 & 11 & PT LOT 12 & ALL LOT 14 SQR 6 TR 30 G26-184 G30-254/255 Description: G33-408/409 OR629-174 OR654-569 OR1138-1952/1953 OR1198-1899/1900(LG) OR1235-1857/61(RES NO 92-493)

(LG)

Click Map Image to open interactive viewer



Exemptions

Exemption	Amount
12 - NON-PROFIT	1,087,147.00

Land Details

Land Use Code	Frontage	Depth	Land Area
100D - COMMERCIAL DRY	0	0	26,050.00 SF

Internal Revenue Service District Director

Department of the Treasury

ORIG: AUG 1 4 1986

AIDS HELP, INC. 715 Windsor Lane Key West, FL 33040 Employer Identification Number: 59-2678740 Accounting Period Ending: December 31 Foundation Status Classification:

170(b)(l)(A)(v1) & 509(a)(l) Advance Ruling Period Editor Begins Marc 1986 & Ends December 31, 1990 Person is comment Alicia Foster/ss

Contact Telephone Number: (404) 331-4516

File Folder Number: 580070799

Dear Applicant:

Based on information supplied, and assuming your operations will be as stated in your application for recognition of exemption, we have determined you are exempt from Federal income tax under section 501(c)(3) of the Internal Revenue Code.

Because you are a newly created organization, we are not now making a final determination of your foundation status under section 509(a) of the Code. However, we have determined that you can reasonably be expected to be a publicly supported organization described in section 170(b)(1)(A)(vi) & 509(a)(1).

Accordingly, you will be treated as a publicly supported organization, and not as a private foundation, during an advance ruling period. This advance ruling period segins on the date of your inception and ends on the date shown above.

Within 90 days after the end of your advance ruling period, you must submit to us infermation needed to determine whether you have met the requirements of the applicable support test during the advance ruling period. If you establish that you have been a publicly supported organization, you will be classified as a section * 539(a)(1) or 509(a)(2) organization as long as you continue to meet the requirements of the applicable support test. If you do not meet the public support requirements during the advance ruling period, you will be classified as a private foundation for future periods. Also, if you are classified as a private foundation, you will be treated as a private foundation from the date of your inception for purposes of sections 507(d) and 4940.

Grantors and denors may rely on the determination that you are not a private feumdation until 90 days after the end of your advance ruling period. If you submit the required information within the 90 days, granters and denors may continue to rely on the advance determination until the Service makes a final determination of your foundation status. However, if notice that you will no longer be treated as a organization is published in the Internal Revenue section 509(a)(1) Bulletin, granters and denors may not rely on this determination after the date of such publication. Also, a granter or denor may not rely on this determination if he or she was in part responsible for, or was aware of, the act or failure to act that resulted in your loss of section status, or acquired knowledge 509(a)(1) that the Internal Revenue Service had given notice that you would be removed from classification as a section organization. 509(a)(1)

(avec)

If your sources of support, or your ourposes, character, or method of operation change, please let us know so we can consider the effect of the change on your exampt status and foundation status. Also, you should inform us of all changes in your name or address.

As of January 1, 1984, you are liable for taxes under the Federal Insurance Contributions Act (social security taxes) on remuneration of 3100 or more you pay to each of your employees during a calendar year. You are not liable for the tax imposed under the Federal Unemployment Tax Act (FUTA).

Organizations that are not private foundations are not subject to the excise taxes under Chapter 42 of the Code. However, you are not automatically exempt from other Federal excise taxes. If you have any questions about excise, employment, or other Federal taxes, please let us know.

Denors may deduct contributions to you as provided in section 170 of the Code. Bequests, legacies, devises, transfers, or gifts to you or for your use are deductible for Federal estate and gift tax purposes if they meet the applicable provisions of sections 2055, 2106, and 2522 of the Code.

You are required to file Form 990, Return of Organization Exempt from Income Tax, only if your gross receipts each year are normally more than \$25,000. If a return is required, it must be filed by the 15th day of the fifth month after the end of your annual accounting period. The law imposes a penalty of \$10 a day, up to a maximum of \$5,000, when a return is filed late, unless there is reasonable cause for the delay.

You are not required to file Federal income tax returns unless you are subject to the tax on unrelated business income under section 511 of the Code. If you are subject to this tax, you must file an income tax return on Form 990-T. Exampt Organization Business Income Tax Return. In this letter, we are not determining whether any of your present or proposed activities are unrelated trade or business as defined in section 513 of the Code.

You need an employer identification number even if you have no employees. If an employer identification number was not entered on your application, a number will be assigned to you and you will be advised of it. Please use that number on all returns you file and in all correspondence with the Internal Revenue Service.

Because this letter could help resolve any questions about your exempt status and founiation status, you should keep it in your permanent records.

If you have any questions, please contact the person whose name and telephone number are shown in the heading of this letter.

Sincerely yours,

District Director

INTERMAL REVENUE SERVICE
DISTRICT DIRECTOR
C - 1130
ATLANTA: GA 30301

Date: MAY 06 1991

AIDS HELP INC PO BOX 4374 KEY WEST, FL 33041 Employer Identification Number: 59-2678740
Contact Person: TERRI BRADLEY
Contact Telephone Number: (404) 331-0168

Our Letter Dated: August 14: 1986 Addendem Applies: No

__Dear Applicant:

This modifies our letter of the above date in which we stated that you would be treated as an organization which is not a private foundation until the expiration of your advance ruling period.

Your exempt status under section 501(a) of the Internal Revenue Code as an organization described in section 501(c)(3) is still in effect. Based on the information you submitted, we have determined that you are not a private foundation within the meaning of section 509(a) of the code because you are an organization of the type described in section 509(a)(1) and 170(b)(1)(A)(vi).

Grantors and contributors may rely on this determination unless the Internal Revenue Service publishes notice to the contrary. However, if you lose your section 509(a)(1) status, a grantor or contributor may not rely on this determination if he or she was in part responsible for, or was aware of, the act or failure to act, or the substantial or material change on the part of the organization that resulted in your loss of such status, or if he or she acquired knowledge that the Internal Revenue Service had given notice that you would no longer be classified as a section 509(a)(1) organization.

If we have indicated in the heading of this letter that an addenous applies, the addenous enclosed is an integral part of this letter.

Because this letter could help resolve any questions about your private foundation status: please keep it in your permanent records.

If you have any questions, please contact the person whose name and telephone number are shown above.

Aureleth Andles

Paul Williams District Director



OGDEN UT 84201-0046

In reply refer to: 0423373795 Apr. 23, 2009 LTR 252C E0 59-2678740 000000 00 000 00004022 BODC: TE

AH OF MONROE COUNTY INC PO BOX 4374 KEY WEST FL 33041-4374

.8900

Taxpayer Identification Number: 59-2678740

Dear Taxpayer:

Thank you for the inquiry dated Apr. 01, 2009.

We have changed the name on your account as requested. The number shown above is valid for use on all tax documents.

If you need forms, schedules, or publications, you may get them by visiting the IRS website at www.irs.gov or by calling toll-free at $1-800-TAX-FORM\ (1-800-829-3676)$.

If you have any questions, please call us toll free at 1-877-829-5500.

If you prefer, you may write to us at the address shown at the top of the first page of this letter.

Whenever you write, please include this letter and, in the spaces below, give us your telephone number with the hours we can reach you. Also, you may want to keep a copy of this letter for your records.

Telephone	Number	()	Hours
-----------	--------	---	---	-------

Sincerely yours,

Kim L. Tolsma

Dept. Manager, Code & Edit/Entity 3

Lin & tolom

Enclosure(s):
Copy of this letter