Historic Architectural Review Commission

Staff Report Item 12a

Meeting Date: October 28, 2014

Applicant: Brian Olson, Agent, and Elizabeth Chamberlain,

Owner

Application Number: H14-01-1609

Address: #1418 Pine Street

Description of Work: Renovation and maintenance of rear of contributing

house and installation of wooden deck.

Building Facts: The house located at 1418 Pine Street is listed as a

contributing resource. The single-story frame vernacular house was built in 1906 and first appears on the 1912 Sanborn map. The house has retained a similar footprint, with an extension in the rear that first served as a kitchen. The back portion has been modified over time, and the current rear shed is not

considered historic or contributing.

Ordinance and Guidelines Cited in Review:

Secretary of the Interior's Standards (pages 16-17),

specifically Standards 9 and 10.

Additions, alterations, and new construction (pages

36-38a).

Windows (pages 29-30), specifically 6.

Entrances, porches, and doors (pages 32-33),

specifically 11.

Staff Analysis

The Certificate of Appropriateness in review proposes the demolition of a non-historic portion in the rear, repairing and replacing siding, installing two wood French doors, a wood pass through window, and a deck. The proposed design only affects the rear of the house and will not be publicly visible. The new deck will be built only on the owner's property.

Consistency with Guidelines

It is staff's opinion that the proposed plans are consistent with the guidelines pertaining windows; doors; additions, alterations and new construction; and with the Secretary of the Interior's Standards and Guidelines for Rehabilitation. The changes will have no adverse effect on the historic house and its surroundings.

Application



CITY OF KEY WEST

BUILDING DEPARTMI CERTIFICATE OF APPROPR APPI		
OWNER'S NAME: ELIZABETH CHAMBERLAIN	DATE	9/30/2014
OWNER'S ADDRESS: 1418 PINE STREET	PHON	NE #: 305-619-0802
APPLICANT'S NAME: ELIZABETH CHAMBERLAIN	PHON	NE #: 305-619-0802
APPLICANT'S ADDRESS: 1418 PINE STREET		
ADDRESS OF CONSTRUCTION: 1418 PINE STREET		# OF UNITS 1
THERE WILL BE A FINAL INSPECTION REQUIRED DETAILED DESCRIPTION OF WORK:	D UNDER TH	IS PERMIT
Demo existing attached shed (55 sq. ft.) and deck (165 sq. ft.) at rear of houses at rear of house. Install (1) new wood pass through window. Install (aprox. 200 sq. ft.) replace and repair damaged siding (match existing) on	above grade p	t wood deck in back vard
Chapter 837.06 F.SFalse Official Statements — Whoever knowingly mowith the intent to mislead a public servant in the performance of his or hamisdemeanor of the second degree punishable as provided for in s. 775	ner official duty s 5.082 or 775.083	hall be guilty of
This application for Certificate of Appropriateness must precede applications for building permits, right of way permits, variances, and development review approvals. Applications must meet or exceed the requirements outlined by the Secretary of the Interior's Standards for Rehabilitation and Key West's Historic Architectural Guidelines.	TRE	uired Submittals VO SETS OF SCALED DRAWINGS OF FLOOR PLAN, SITE PLAN AND EXTERIOR ELEVATIONS (for new buildings and additions) EE REMOVAL PERMIT (if applicable) PHOTOGRAPHS OF EXISTING DING (repairs, rehabs, or expansions)
Once completed, the application shall be reviewed by staff for completeness and either approved or scheduled for presentation to the Historic Architectural Review Commission at the next available meeting. The applicant must be present at this meeting. The filing of this application does not ensure approval as submitted.	ILLUS" PROI	Completely
Applications that do not possess the required Submittals will be considered incomplete and will not be reviewed for appro-	Trans nualay: OK CHECK Val.	Staff Use Only 3, 28 Date: 7.3 53, 28 Staff Approval: 15:34:13
Date: 9-30-2014		- This castle area are


Applicant's Signature:

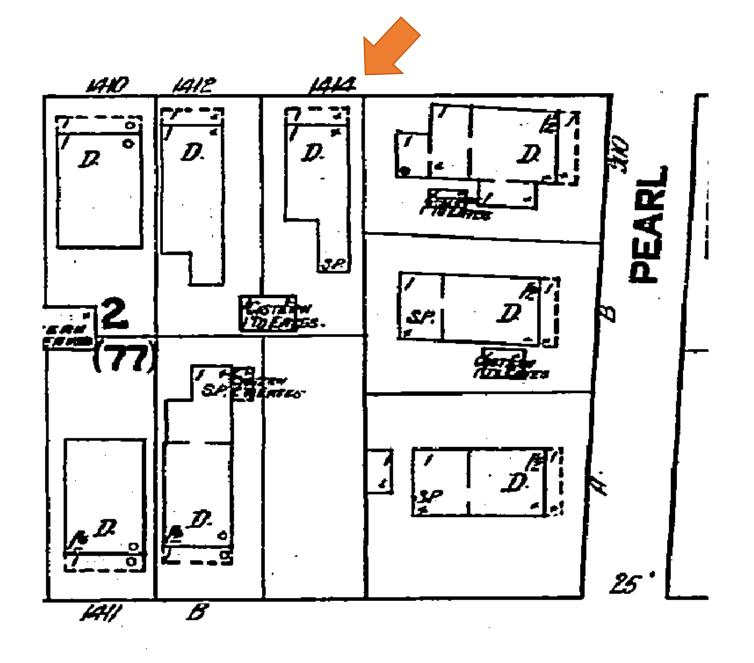
ELIZABETH CHAMBORIANH

Fee Due:\$

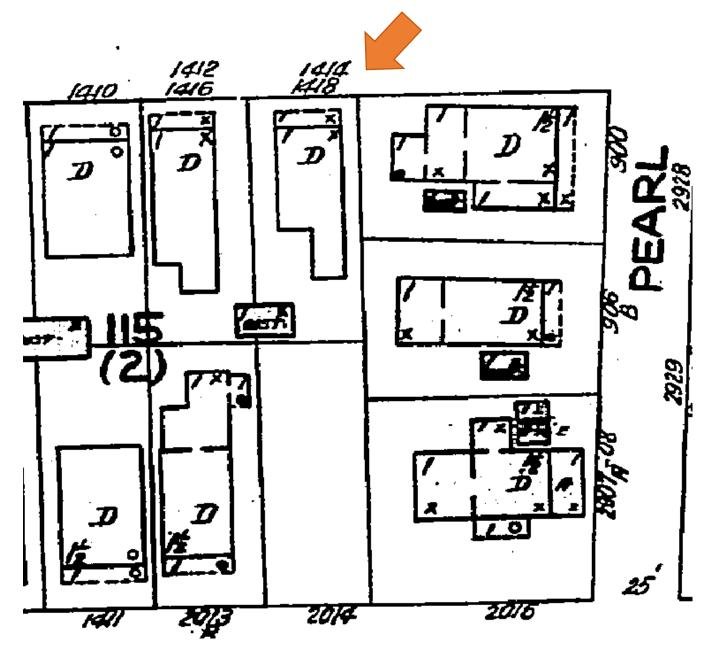
HISTORIC ARCHITECTURAL REVIEW COMMISSION USE ONLY

Approved	Denied	Deferred
Reason for Deferral of	or Denial:	
HARC Comments:	ed as contibutiva. I	Frame Vernacular
built in 1900 · Guidelines	Le. · U.S. Secretary	of the Interior's Standard
· Ordinance		
Limit of Work Approv	ved, Conditions of Approval and	/or Suggested
Date:		ic Architectural v Commission

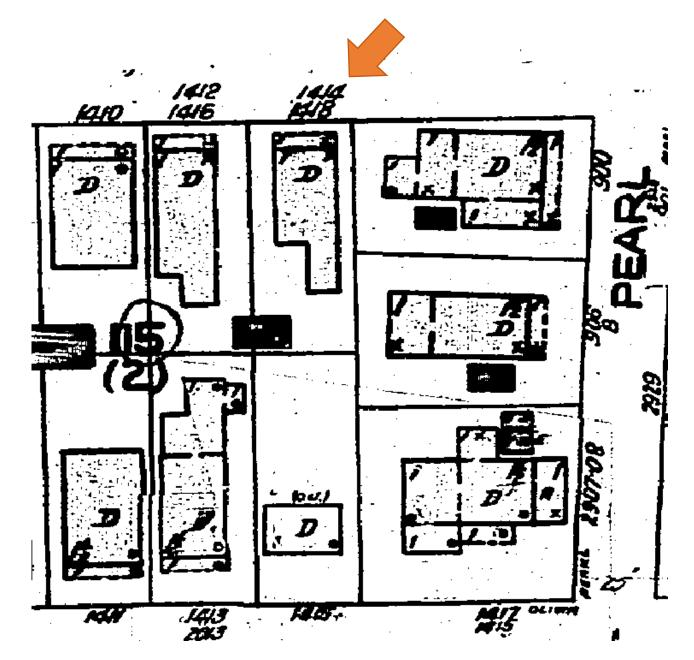




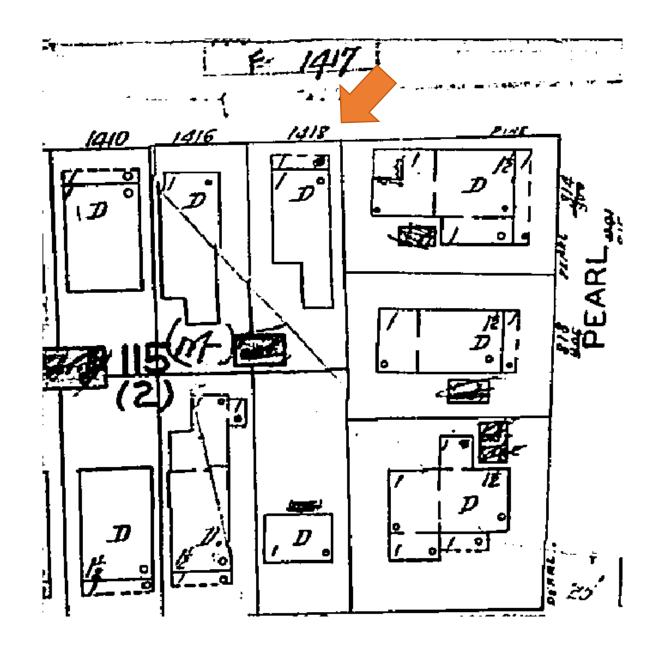
1912 Sanborn Map



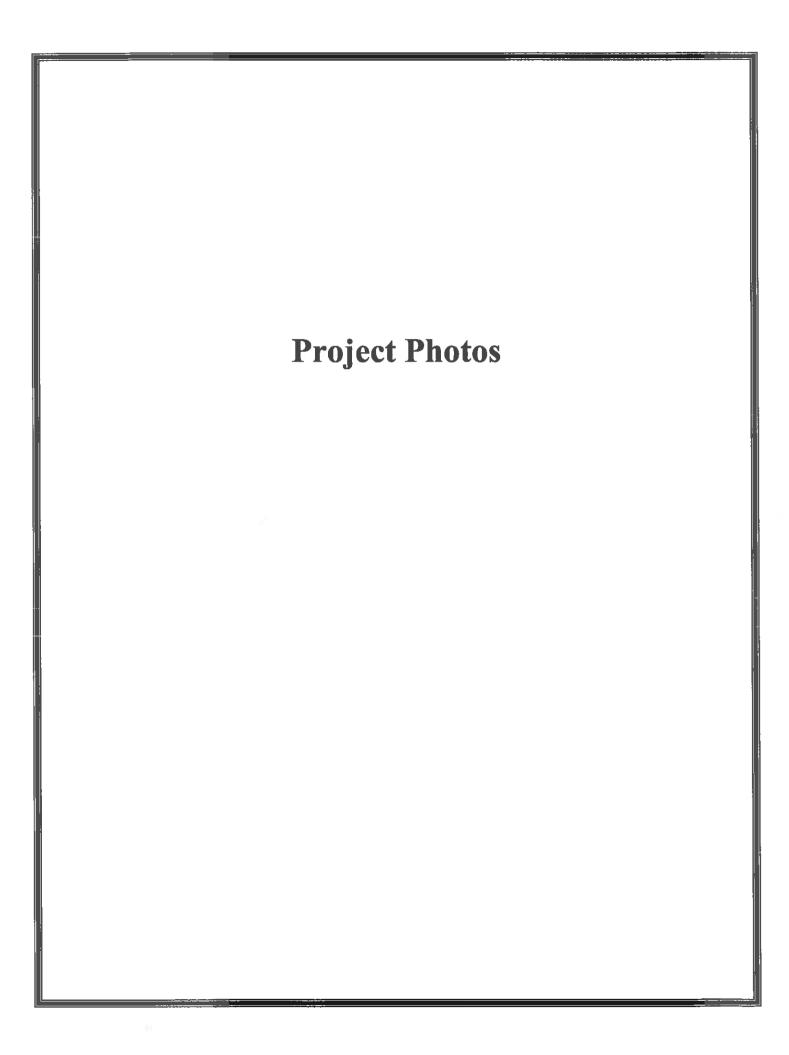
1926 Sanborn Map



1948 Sanborn Map



1962 Sanborn Map





1965 Property Appraiser's Photo of 1418 Pine Street.

Monroe County Public Library.



STREET VIEW



REAR OF HOUSE WITH ATTACHED SHED



REAR OF HOUSE WITH ATTACHED SHED



CERTIFIED TO: **ELIZABETH CHAMBERLAIN**

PROPERTY ADDRESS: 1418 PINE STREET KEY WEST, FLORIDA 33041

MAP OF **BOUNDARY SURVEY**

DATE OF FIELD WORK 4/22/14

LEGAL DESCRIPTION:

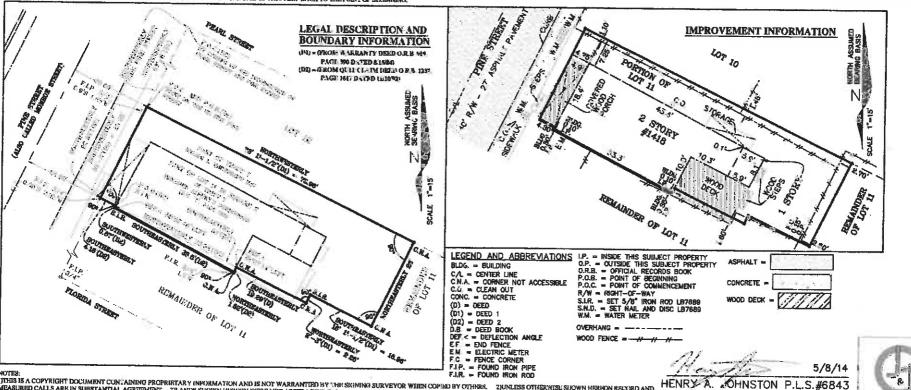
(D1) (FROM WARRANTY DEED O.R.B. 919, PAGE 390 DATED 8/15/84)

(DI) FROM WARRANT I DEED CLEEFTS, FAUS OU DATED STIPS OF DATE OF THE STIPS OF THE S DERECTION IN PERT, 11-34 INCHES; THENCE RUN AT RIGHT ANGLES IN A NORTHBASTERLY DIRECTION 23 (PERT, THENCE RUN AT RIGHT ANGLES IN A MORTHWASTERLY DIRECTION 73 (PERT, 11-34 INCHES) TO PINE STREET (ALSO CALLED MONROR STREET) TO TO POINT OF BEGINNING.

(D2) (FROM QUIT CLAIM DEED O.R.B. 1237, PAGE 1617 DATED 11/10/92)

ON YHR ISLAND OF KEY WEST AND KNOWN AS A PART OF LOT II, SQUARI 2 OF BUNDAMIN ALBURY'S SUBDIVISION OF A PART OF TRACT 7 RECORDED IN DEED BOOK "I", PAGE 389 OF THE PUBLIC RECORDS OF MUNROR COUNTY, FLORIDA; SAID PARCEL BRING FUNTHER DESCRIBED BY MUTTES AND BOUNDS AS

COMMENCE: AT THE INTERSECTION OF THE SWLY RIGHT OF WAY LINE OF PEARL STREET WITH THE SELY BLOST OF WAY LINE OF PINE STREET AND RUN THENGS IN A SWLY FREFTION ALGREST FROM THE SAID FINE STREET FOR A DISTANCE OF 92.92 FEET; TRENCE STLY AND AT COMMENDED AT THE RELEGION OF ALS PROPERTY WAS LARGED FRANCE OF ALS ARREST WITH THE SOLD AND ATRIGHT AND LIES FOR A DISTANCE OF ALS ARREST AND ATRIGHT AND ATRIGHT



NOTES:

1) THIS IS A COPYRIGHT DOCUMENT CONTAINING PROPRIETARY INFORMATION AND IS NOT WARRANTED BY "THE SKINING SURVEYOR WHEN COPIED BY CITHERS. ZHULESS OTHERWISE SHOWN HERION RECORD AND HERION SHOWN HERION WERE NOT ABSTRACTED FOR FASSIMENTS OR CITHER RECORDED INCLINERANCES NOT ON THE PLAY AND THE SHOWN HERION OF ABSTRACTED FOR FASSIMENTS OR CITHER RECORDED INCLINERANCES NOT ON THE PLAY AND THE SHOWN MAY MAY NOT BE SHOWN ON THIS SKIPCE — APERICE COWNESSHE IS NOT DEFERMINED BY UNDESTRICTED, FINCE LIPES AN TAKEN TO THE CENTER OF THE FENCH, FINCE LINES MAY MEANING A LOCATED POR THE SKIPCE LINES MAY MEANING A LOCATED POR THE SURVEY OND SUBSURFACE FOR THE PLAY AND THE SURVEY ON THIS SURVEY ON THE S

JOHNSTON & JOHNSTON LAND SURVEYING SERVICES LB/7889 7081 TAFT ST. #160 PHONE: 954-298-9516 WEB: WWW.LISURVEYING.COM



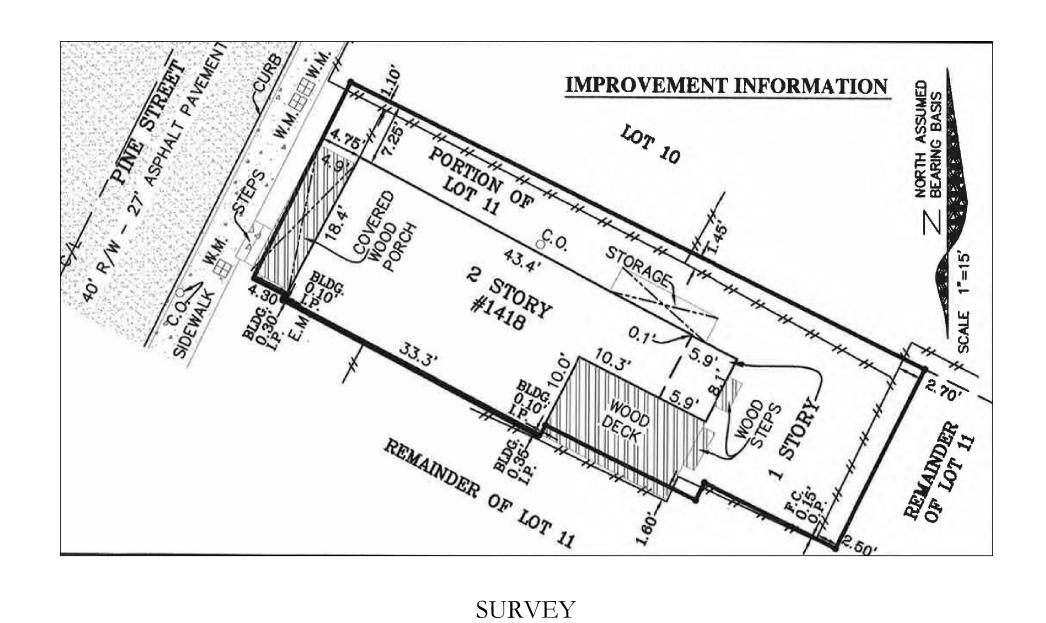
and Surveying Services in

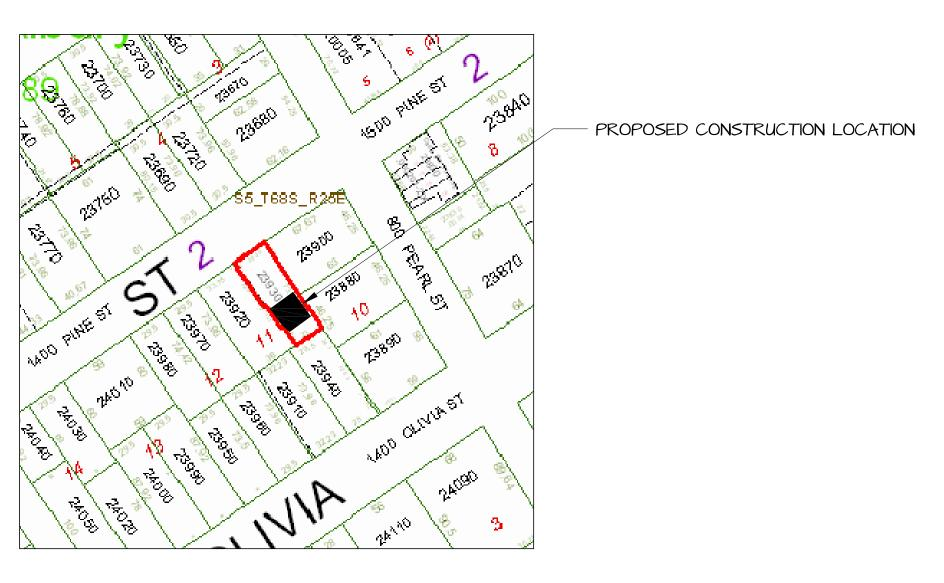
JOB#14-04-003

Proposed design

CHAMBERLAIN RESIDENCE RESIDENTIAL REMODEL / UPDATE

1418 PINE STREET KEY WEST, FLORIDA 33040





SITE LOCATION



EAST ELEVATION

NO. DESCRIPTION I C COVER - LOCATION, SURVEY, GENERAL NOTES 2 A-I EXISTING SITE PLAN, FLOOR PLAN, EXISTING ELEVATIONS 3 A-2 PROPOSED SITE PLAN, FLOOR PLAN, SCHEDULES 4 A-3 DEMO PLAN, NOTES 5 A-4 INTERIOR ELEVATIONS, NOTES, DETAILS 6 S-I FLOOR FRAMING PLAN, WALL FRAMING PLAN, NOTES 7 M-I MEP, NOTES, SPECS 8 SP NOTES, SPECS

GENERAL NOTES

All work shall comply with the Florida Building Code, latest edition, and all applicable laws, codes and ordinances of the city, county, and the state of Florida. In the city of Key West, applicable Codes forming the basis of this design and compliance requirements for the contractor include:

BUILDING: Florida Building Code, 2010

ELECTRICAL: National Electrical Code, 2010
PLUMBING: Florida Building Code (Plumbing), 2010
MECHANICAL: Florida Building Code (Mech.), 2010
GAS: LP Gas Code, 2010 edition (NFPA 58)

This project is designed in accordance with A.S.C.E. 7-10 to resist wind loads 180 mph (gusts) (Exposure C)

	Allowed	Existing	Proposed
Zoning HMDR			·
Flood AE			
Lot Size		1,866 S.F.	
Building Coverage	40% (746 S.F.)		
<i>J</i>		47% (880 S.F	F.)
			44% (823 S.F.)
impervisions	60% (1,120 S.F.)		
	1,,=== 1,,	48% (890 S.F.)	
		1070 (070 0.1 .)	57% (1,070 S.F.)
Setbacks			
Front	lO'	Oʻ	O' N.C.
Side	5'	Oʻ	O' N.C.
Side	5'	7.25'	7.25' N.C.
Rear	15'	18.9'	25.6'
Storm Drainage			

Florida Administrative Code
61G1-16.003 WHEN SEAL MAY BE AFFIXED. The personal seal, signature and date of the architect shall appear on all architectural documents to be filed for public record and shall be construced to obligate his partners of his corporation. A corporate seal alone is insufficient. Documents shall be signed personally and sealed by the responsible architecht. Final official record documents (not tracings, etc.) shall be so signed. The signing and sealing of the index sheet or sheets (if it identifies all parts) of drawings and sepcifications shall be considered adaquate. Without such index, all sheets and pages shall be so signed and sealed. An architecht or interior designer shall not affix, or permit to be affixed his seal or name to any plan, specifications, drawings, or other related document which was not prepared by him or under his responsible supervising control as provided in rule 61G1-23,FAC. An architecht or interior designer shall not use his seal or do an other act as an architecht or interior designer unless holding at the time a

certificate of registration and all required renewals thereof.

I PEACON LANE

ROWA

ARCHITECTURE

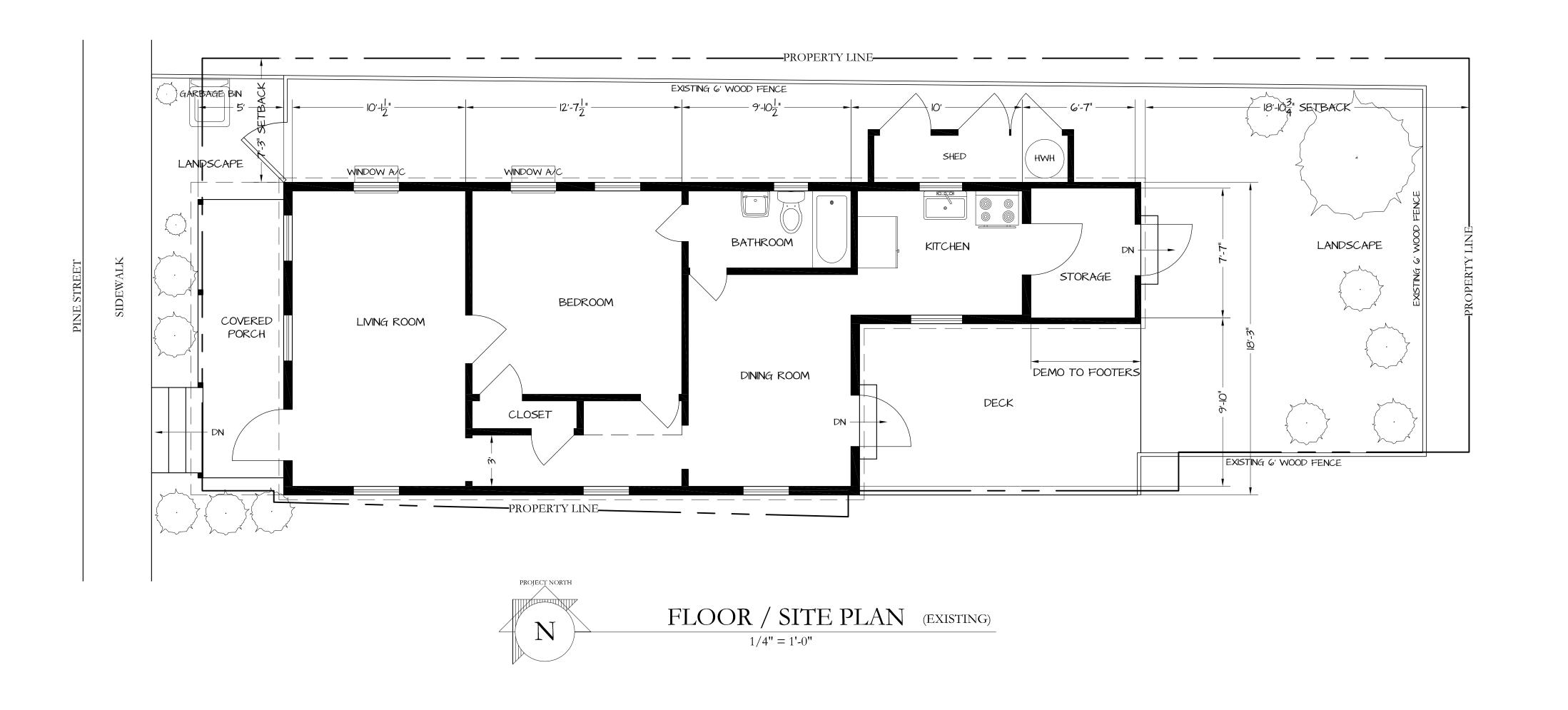
KEY WEST, FLORIDA

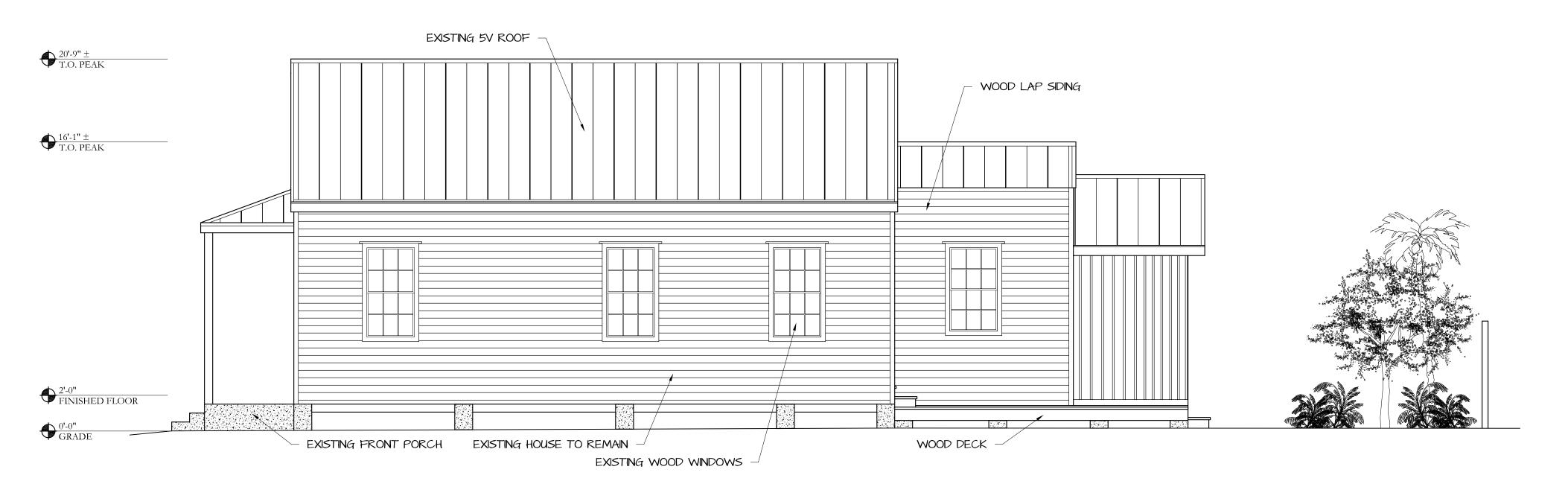
PROJECT NO

8/30/2014











EAST ELEVATION (EXISTING)

1/4" = 1'-0"

SOUTH ELEVATION (EXISTING)

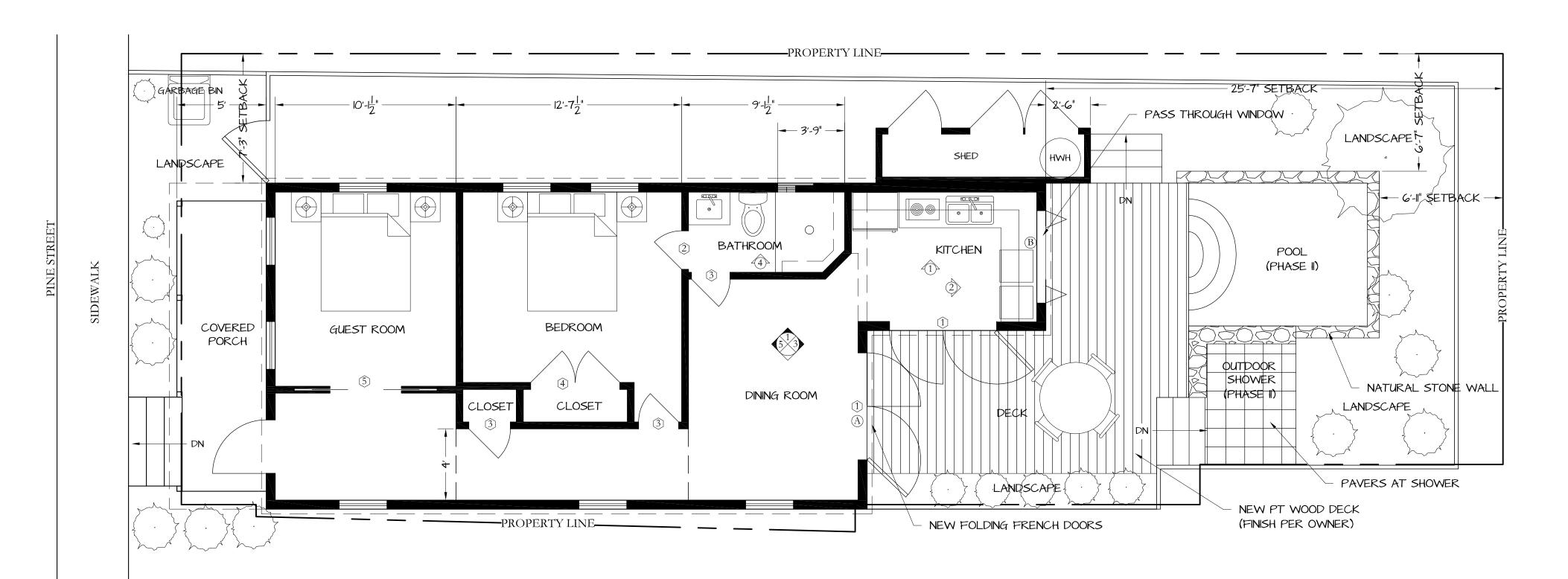
1/4" = 1'-0"

1/4" = 1'-0"

CONSTRUCTION PLAN GENERAL NOTES

I. Do not scale drawings, written dimensions govern. All partition locations shall be as shown on the partition plan. In case of conflict, verify with the owner or architect. 2. All new gypsum board partitions shall be taped and sanded smooth with no visible joints. Patch and repair surfaces to match adjacent or adjoining surfaces where required. All surfaces shall be aligned and sanded smooth.

- 3. All partitions are dimensioned From Finish face of gypsum board to finish face of gypsum board unless otherwise noted. All dimensions marked "Clear" or "clr" shall be maintained and shall allow for thicknesses of all wall finishes, U.N.O.
- 4. Dimensions noted "clear" or "clr" must be accurately maintained and shall not vary more than +/- 1/8" without instruction from architect and/or owner, as applicable.
- 5. Dimensions marked +/- mean a tolerance not greater nor smaller than 2 inches from indicated dimension, U.N.O. verify field dimensions exceeding tolerance with architect or owner.
- 6. All dimensions to the exterior window wall are to the inside face of sill, U.N.O.
- 7. Notify architect or owner of any discrepancies of conflicts in the locations of the new construction.
- 8. All exposed gypsum board edges to have metal edge trim work or equivalent. 9. All work shall be directed and installed, plumb, level, square, and true and in proper
- 10. Refer to cover sheet for additional notes, legends, symbols, abbreviations, and schedules.
- II. Refer to electrical power plans for locations of switched, outlets and the like. 12. Obtain approval from architect or owner, as applicable, prior to modifying
- building components, systems and items not identified prior to adjusting any and all other field conditions required to fit plans. 13. All existing and new floor penetrations for piping shall be fully blocked and sealed
- in accordance with the applicable building fire codes. 14. Trim the bottoms of the doors to clear the top of finished floor, as applicable,
- by ½" maximum, U.N.O., Verify slab conditions, trim each door to fit condition. Where rádical variations in floor elévation exist, doors shall be ordered with bottom stile sized to accommodate these undercut conditions.
- 15. Dimensions locating doors are to the inside of edge of jamb U.N.O.
- 16. All "wet walls" to receive concrete board or green board.

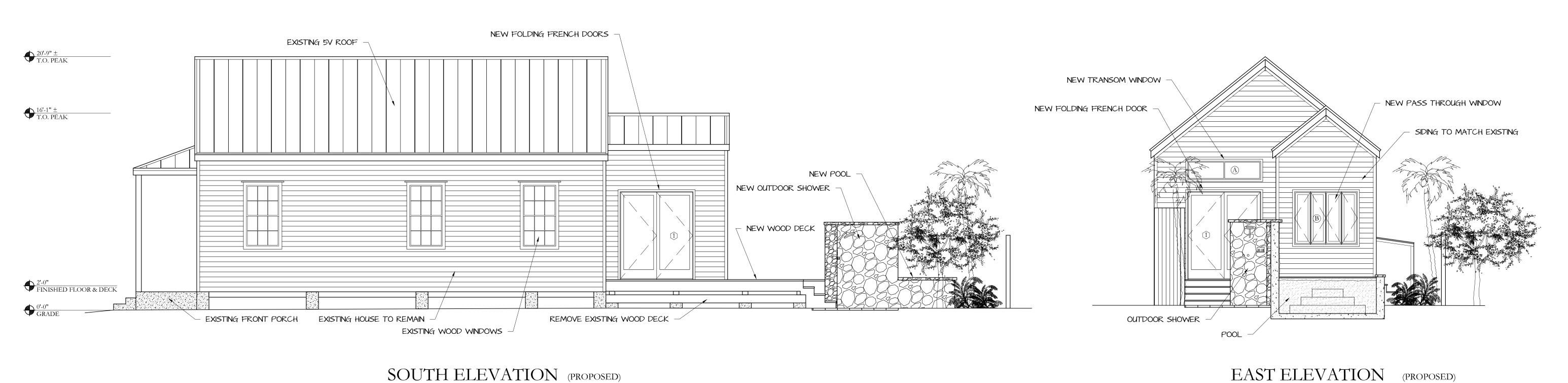




FLOOR / SITE PLAN (PROPOSED) 1/4" = 1'-0"

DOOR / WINDOW SCHEDULE

		,					
MK.	QTY.	DESCRIPTION	SIZE	FINISH	NOTES	ZONE	7-10 PRESSURES REQ.
A	1	TRANSOM WINDOW	18" H X 72" W	TBD	WOOD FIXED	5	10 SQ. FT +45.48 / -60.90
В	-	PASS THROUGH WINDOW	50" H X 62" W	TBD	WOOD BI FOLD	5	21.5 SQ. FT +43.22 / -56.37
1	2	DOUBLE FOLD WOOD FRENCH DOORS	84' H X 72" W	TBD	TYPE I V	5	42 SQ. FT +41.24 / -52.42
2	1	INTERIOR 6 PANEL	80" H X 26" W	TBD	TYPE I (SEE S-I)		
3	3	INTERIOR 6 PANEL	80" H X 28" W	TBD	TYPE I (SEE S-I)		
4	-	INTERIOR OUT SWING CLOSET	80" H X 60" W	TBD	TYPE II (SEE S-)	
5	1	INTERIOR DOUBLE POCKET DOORS	80" H X 48" W	TBD	TYPE III (SEE S	5-1)	



SOUTH ELEVATION (PROPOSED)

1/4" = 1'-0"

1418 PINE STREET

4 OF 8

EXTERIOR DEMOLITION NOTES

I. If Demolition commences prior to permit, GC shall obtain demo permits.

2. Furnish all labor and materials as required to complete demolition and removal of all items as indicated.

3. Provide strict control of job cleaning and prevent dust and debris from emanating from demolition area. Keep area clean. 4. If any questions arise as to the removal of any material, clarify the point in

question with the architect or owner before proceeding. 5. At completion of demolition work the construction areas shall be left in "broom

clean" condition. All debris and misc. material shall be moved to waste area provided by the contractor.

6. Debris removal must be performed in accordance with owner and building management requirements and procedures.

7. Carefully remove all existing light fixtures and lenses (where demolition is note) and store for future use. Before indicated reinstallation, inspect each fixture and repair or replace parts as required. All relocated fixtures shall be in full operating order. All tubes and/or ballasts not reused shall be disposed of in a proper manner. 8. Contractor shall be responsible for patching and/or repairing any damage caused by him or his subcontractors to existing construction. Refinish to match existing adjacent finish or as noted herein.

9. Existing plants to remain except where damage occurs due to demolition or noted otherwise. Replace or relocate where required.

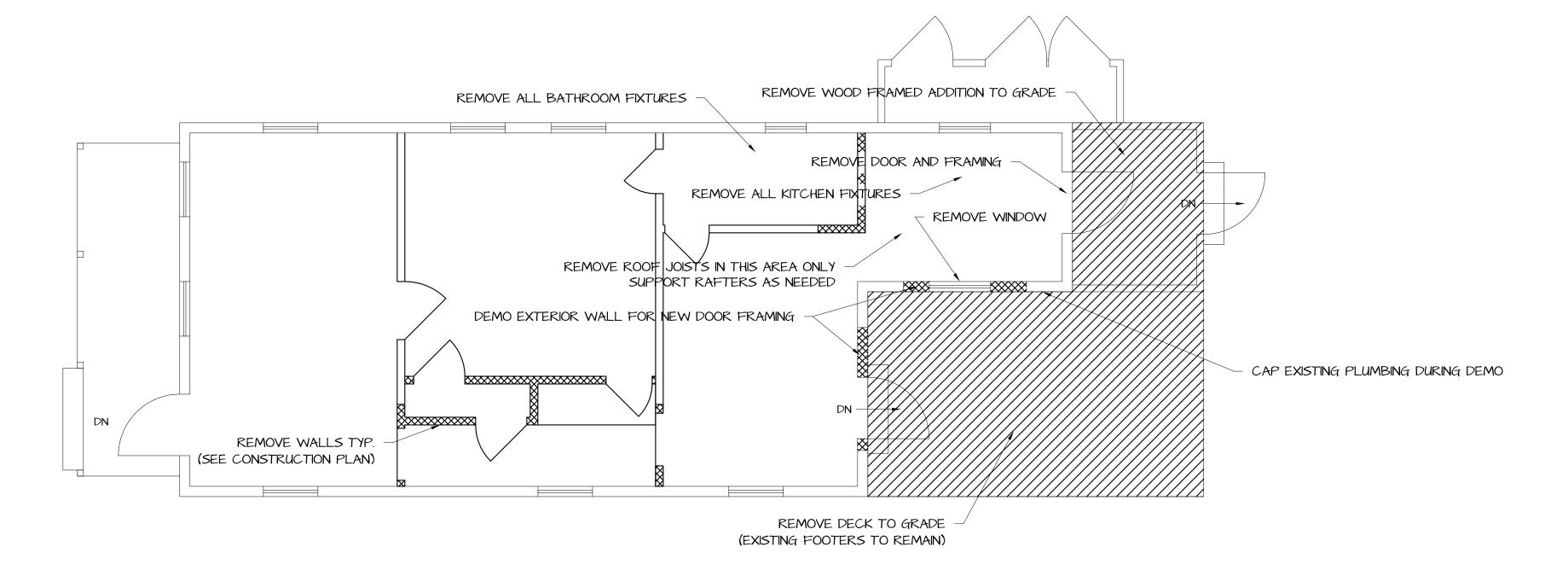
10. Removal of any equipment, cabling, switches, and conduit pertaining to

data/communications and telephone shall be verified with telephone companies or service owner data/communications representative as required to prevent new construction delays.

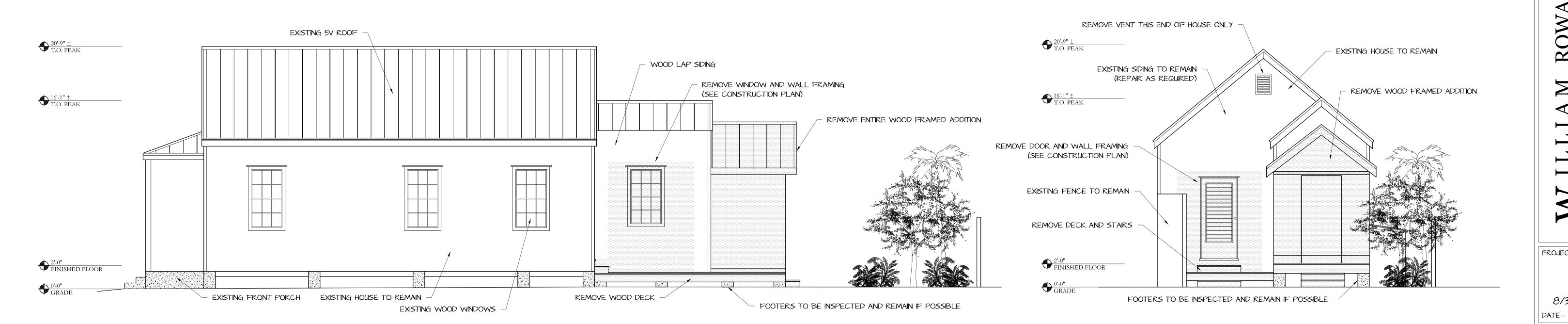
II. Demolition is not necessarily limited to what is shown on the drawings. The intent is to indicate the general scope of demolition required to complete the work in accordance with the contract drawings.

12. Contractor to coordinate with owner for reuse of existing millwork.

13. Demolition is limited to the rear and interior of house, no demo is to occur at the street side unless approved by HARC.







EAST ELEVATION 1/4" = 1'-0"



FRENCH DOOR WITH TRANSOM



PASS THROUGH WINDOW

Noticing

The Historic Architectural Review Commission will hold a special public hearing <u>at 5:30 p.m., October 28, 2014</u> <u>at Old City Hall, 510 Greene Street</u>, Key West, Florida. The purpose of the hearing will be to consider a request for:

RENOVATION AND MAINTENANCE OF REAR OF CONTRIBUTING HOUSE AND INSTALLATION OF WOODEN DECK. DEMOLITION OF NON-HISTORIC ADDITION OF CONTRIBUTING HOUSE.

FOR- #1418 PINE STREET


Applicant- Elizabeth Chamberlain/ Brian Olsen Application # H14-01-1609


If you wish to see the application or have any questions, you may visit the Planning Department during regular office hours at 3140 Flagler Avenue, call 809-3973 or visit our website at www.cityofkeywest-fl.gov.

THIS NOTICE CAN NOT BE REMOVED FROM THE SITE UNTIL HARC FINAL DETERMINATION

HARC POSTING AFFIDAVIT

STATE OF FLORIDA: COUNTY OF MONROE:
BEFORE ME, the undersigned authority, personally appeared Brian, who, first being duly sworn, on oath,
depose and says that the following statements are true and correct to the best of his/her knowledge and belief:
1. That a legal notice for Public Notice of Hearing of the Historic Architectural Review Commission (HARC) was placed on the following address:
This legal notice(s) contained an area of at least 8.5"x11".
The property was posted to notice a public hearing before the Key West Historic Architectural Review Commission to be held on 1008 , 2014 .
The legal notice(s) is/are clearly visible from the public street adjacent to the property.
The Certificate of Appropriateness number for this legal notice is $\underline{H14-01-160}$
2. A photograph of that legal notice posted in the property is attached hereto.
Date: October 22, 2014 Address: 12co um #158 City: Key west fl State, Zip: fl 32040
The forgoing instrument was acknowledged before me on this 22 day of 20 .
By (Print name of Affiant) Bright OISON who is personally known to me or has produced Personally Kroup. as identification and who did take an oath.
NOTARY PUBLIC Sign Name: Print Name: Notary Public - State of Florida (seal) My Commission Expires: Notary Public - State of Florida (seal) My Commission Expires: 1 29 10





Property Appraiser Information



Key West (305) 292-3420 Marathon (305) 289-2550 Plantation Key (305) 852-7130

Website tested on IE8, IE9, & The Key West office of the Property Appraiser will be closing of the Property Appraiser will be closed on the Property Appraiser will be closed Requires Adobe Flash 10.3 or Friday, October 24th at noon. higher

Property Record Card -

Maps are now launching the new map application version.

Alternate Key: 1024732 Parcel ID: 00023930-000000

Ownership Details

Mailing Address:

CHAMBERLAIN ELIZABETH 1418 PINE ST KEY WEST, FL 33040-7245

Property Details

PC Code: 01 - SINGLE FAMILY

Millage Group: 10KW Affordable No Housing:

Property 1418 PINE ST KEY WEST Location:

Legal Description: KW BENJ ALBURYS SUBD DIAGRAM I-389 PT LOT 11 SQR 2 TR 7 OR27-153/53 OR304-140/41 OR392-29/30

OR405-365 OR432-433/34 OR814-2137/2140 OR839-1415/16 OR919-389 OR919-390 OR1237-1617/19

OR2687-90/92

Click Map Image to open interactive viewer

10/24/2014 3:15 PM 1 of 5



Land Details

Land Use Code	Frontage	Depth	Land Area
010D - RESIDENTIAL DRY	25	74	1,866.00 SF

Building Summary

Number of Buildings: 1
Number of Commercial Buildings: 0
Total Living Area: 630
Year Built: 1928

Building 1 Details

Building Type R1 Condition G Quality Grade 450

Effective Age 19 Perimeter 126 Depreciation % 26

Year Built 1928 Special Arch 0 Grnd Floor Area 630

Functional Obs 0 Economic Obs 0

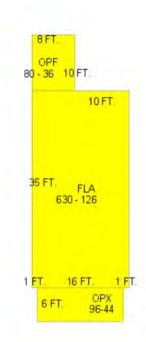
Inclusions: R1 includes 1 3-fixture bath and 1 kitchen.

Roof Type GABLE/HIP Roof Cover METAL Foundation WD CONC PADS
Heat 1 NONE Heat 2 NONE Bedrooms 1

Heat Src 1 NONE Heat Src 2 NONE

Extra Features:

2 Fix Bath	0	Vacuum	0
3 Fix Bath	0	Garbage Disposal	0
4 Fix Bath	0	Compactor	0
5 Fix Bath	0	Security	0
6 Fix Bath	0	Intercom	0
7 Fix Bath	0	Fireplaces	0
Extra Fix	0	Dishwasher	0



Sections:

Nbı	Туре	Ext Wall	# Stories	Year Built	Attic A/C	Basement %	Finished Basement %	Area
1	FLA	12:ABOVE AVERAGE WOOD	1	1928	N N	0.00	0.00	630
2	OPX		1	1928		0.00	0.00	96
3	OPF		1	1928				80

Misc Improvement Details

1								
'	FN2:FENCES	32 SF	0	0	1987	1988	2	30
2 UE	33:LC UTIL BLDG	24 SF	0	0	1987	1988	1	30

Appraiser Notes

2004 NOV 05: RESPONDING TO OWNER'S COMPLAINT OVER INCREASING TAXES, INSPECTION REVEALED THAT EVERYTHING IS IN LINE WITH THE NEIGHBORHOOD SALES - 10 SALES IN 2003 - BKC

Parcel Value History

Certified Roll Values.

View Taxes for this Parcel.

Roll Year	Total Bldg Value	Total Misc Improvement Value	Total Land Value	Total Just (Market) Value	Total Assessed Value	School Exempt Value	School Taxabl Value
2014	73,682	88	180,752	254,522	254,522	0	254,522
2013	64,957	88	219,029	284,074	265,526	0	284,074
2012	65,926	88	175,374	241,388	241,388	0	241,388
2011	65,926	88	161,979	227,993	227,993	0	227,993
2010	66,896	88	204,215	271,199	271,199	0	271,199
2009	74,577	88	310,407	385,072	385,072	0	385,072
2008	63,584	88	289,230	352,902	352,902	0	352,902
2007	66,206	88	317,220	383,514	383,514	0	383,514
2006	215,375	88	186,600	380,525	380,525	0	380,525
2005	219,598	94	130,620	350,312	350,312	0	350,312
2004	135,762	104	130,620	266,486	266,486	0	266,486
2003	135,762	110	57,846	193,718	193,718	0	193,718
2002	115,672	116	49,025	164,813	164,813	0	164,813
2001	97,974	126	49,025	147,125	147,125	0	147,125
2000	97,974	156	35,150	133,280	133,280	0	133,280
1999	87,968	174	34,595	122,737	122,737	0	122,737
1998	77,618	163	34,595	112,377	112,377	0	112,377
1997	74,384	163	31,450	105,998	105,998	0	105,998
1996	45,817	127	31,450	77,394	77,394	0	77,394
1995	33,150	96	31,450	64,696	64,696	0	64,696
1994	29,646	90	31,450	61,186	61,186	0	61,186
1993	29,237	0	31,450	60,687	60,687	0	60,687
1992	29,237	0	31,450	60,687	60,687	0	60,687
1991	29,237	0	31,450	60,687	60,687	0	60,687
1990	38,929	0	24,513	63,442	63,442	0	63,442
1989	35,390	0	24,050	59,440	59,440	0	59,440
1988	30,293	0	21,275	51,568	51,568	25,000	26,568
1987	29,924	0	12,673	42,597	42,597	25,000	17,597

1986	30,091	0	12,210	42,301	42,301	25,000	17,301
1985	29,206	0	7,530	36,736	36,736	25,000	11,736
1984	25,089	0	7,530	32,619	32,619	0	32,619
1983	25,089	0	7,530	32,619	32,619	0	32,619
1982	25,555	0	7,530	33,085	33,085	0	33,085

Parcel Sales History

NOTE: Sales do not generally show up in our computer system until about two to three months after the date of sale. If a recent sale does not show up in this list, please allow more time for the sale record to be processed. Thank you for your patience and understanding.

Sale Date	Official Records Book/Page	Price	Instrument	Qualification
5/29/2014	2687 / 90	405,000	WD	02
8/1/1984	919 / 390	63,000	WD	Q
9/1/1981	839 / 1415	48,500	WD	Q

This page has been visited 271,817 times.

Monroe County Monroe County Property Appraiser Scott P. Russell, CFA P.O. Box 1176 Key West, FL 33041-1176