STAFF REPORT


DATE: November 14, 2014


RE: 3217 Pearl Avenue (permit application #7150)


FROM: Karen DeMaria, Urban Forestry Manager, City of Key West

An application was received for the removal **of (1) Mahogany tree**. A site inspection was done on November 13, 2014 and documented the following:

Tree Species: Mahogany (Swietenia mahagoni)







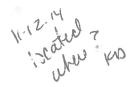




Diameter: 12.4" Location: 50% (branches on roof, major trim would impair tree structurally, wrong tree, wrong place) Species: 100% (on protected tree list) Condition: 70% (tree in good health, fair canopy structure) Total Average Value = 73 % Value x Diameter = **9 replacement caliper inches**

Recommendations: Recommend approval of the removal of (1) Mahogany tree located at 3217 Pearl Avenue, to be replaced with 9 caliper inches of FL#1 native dicot or fruit trees.

Application





Tree Permit Application

Date: <u>11- 10-14</u>

Please Clearly Print All Information unless indicated other

Tree Address 3217 PEARL AVE, KEY WEST Cross/Corner Street List Tree Name(s) and Quantity Species Type(s) check all that apply () Palm () Flowering () Fruit () Shade () Unsure Reason(s) for Application:

(X) REMOVE () Tree Health (X) Safety () Other/Explain below

() TRANSPLANT () New Location () Same Property () Other/Explain below

() HEAVY MAINTENANCE () Branch Removal () Crown Cleaning/Thinning () Crown Reduction

Other/Explain

Property Owner Signature

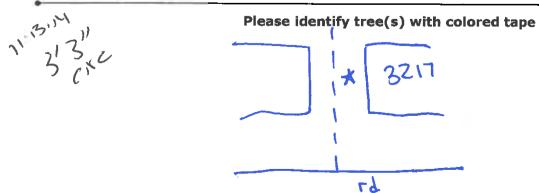
Representative Name Representative eMail Address Representative Mailing Address Representative Mailing City Representative Phone Number (____) ____-

Reason for Request TREE (S RIGHT NEXT TO THE TOWNHOUSE, ON TOP OF ROOF Property Owner Name FABIOLA AZUATE Property Owner eMail Address FABIOLAKW & YAHOO. CO M Property Owner Mailing Address 1801 VENETIA ST Property Owner Mailing City $\underline{\mathcal{L}EY}$ ($\underline{\mathcal{N}EST}$ State \underline{FL} Zip $\underline{3304}$ Property Owner Phone Number ($\underline{305}$), $\underline{942}$ - $\underline{6933}$ State Zip

NOTE: A Tree Representation Authorization form must accompany this application if someone other than the owner will be representing the owner at a Tree Commission meeting or picking up an issued Tree Permit.

Tree Representation Authorization form attached ()

<<<<< Sketch location of tree in this area including cross/corner Street >>>>>



If this process requires blocking of a City right-of-way, a separate ROW Permit is required. Please contact 305-809-3740.

Updated: 02/22/2014





Scott P. Russell, CFA Property Appraiser Monroe County, Florida

Key West (305) 292-3420 Marathon (305) 289-2550 Plantation Key (305) 852-7130

Property Record Card -Maps are now launching the new map application version.

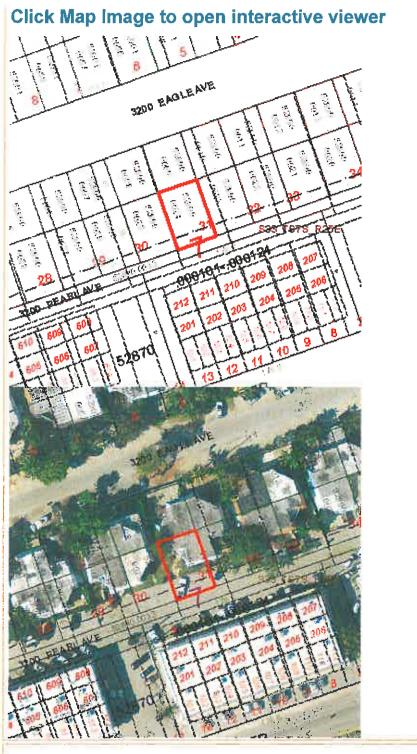
Alternate Key: 8748191 Parcel 1D: 00052890-002400

Ownership Details

Mailing Address: AZUAJE FABIOLA LIV TR DTD 9/11/2006 T/C 1801 VENETIA ST KEY WEST, FL 33040 All Owners: AZUAJE FABIOLA LIV TR DTD 9/11/2006 T/C, SMITH JASON R

Property Details

PC Code: 01 - SINGLE FAMILY Millage Group: 10KW Affordable Housing: No Section-Township Range: 33-67-25 Property Location: 3217 PEARL AVE KEY WEST Subdivision: Key West Foundation Co's Plat No 1 Legal Description: PT BLK 7 KW FOUNDATION CO'S PLAT NO 1 PB1-155 A/K/A UNIT 24 KEY WEST ESTATES OR1102-1006 OR2036-350/53F/J-NAME CHGE OR2280-2372/73



Land Details

Land Use Code	Frontage	Depth	Land Area
010D - RESIDENTIAL DRY	38	55	1,719.00 SF

Building Summary

Number of Buildings: 1 Number of Commercial Buildings: 0