## **STAFF REPORT**

DATE: January 28, 2015

**RE: 720 Duval Street (permit application #7240)** 

FROM: Karen DeMaria, Urban Forestry Manager,

City of Key West

An application was received for the removal of (1) Strangler Fig tree. A site inspection was done on January 28, 2015 and documented the following:

Tree Species: Strangler Fig (Ficus aurea)



Diameter: 12.4"

Location: 20% (growing in small area between two buildings, not planted,

impacting buildings, roofs)


Species: 100% (on protected tree list)


Condition: 60%

Total Average Value = 60%

Value x Diameter = **7.4 replacement caliper inches** 











Recommendations: Recommend approval of the removal of (1) Strangler Fig tree located at 720 Duval Street, to be replaced with 7.4 caliper inches of FL#1 native dicot or fruit tree.

# Application

1.21.15 coss to?) acress?

nud over ( Howing KD

couled ren king KD



7240

## **Tree Permit Application**

	Date: 1-20-2015
Please Clearly Print	All Information unless indicated otherwise.
Tree Address	720 Dural St
Cross/Corner Street	- Petronia St
List Tree Name(s) and Quantity	Strander Fla Flans
Species Type(s) check all that apply	() Palm () Flowering () Fruit (>) Shade () Unsure
Reason(s) for Application:	
REMOVE ( ) Tree Heal	th ( ) Safety ( ) Other/Explain below
( ) TRANSPLANT ( ) New Loca	tion ( ) Same Property ( ) Other/Explain below
	emoval ( ) Crown Cleaning/Thinning ( ) Crown Reduction
Other/Explain	
	as growing between the buildings and is
Reason for Request	damage.
Property Owner Name	Lang white
Property Owner eMail Address	
Property Owner Mailing Address	685 E- Lyng Lake
Property Owner Mailing City	Bloomfield State ML Zip 48304
Property Owner Phone Number	( <u>249</u> ) <u>644 - 5443</u>
Property Owner Signature	
Representative Name	Kanadh King
Representative eMail Address	700000000000000000000000000000000000000
Representative Mailing Address	1602-Land
Representative Mailing City	Ka wast State Fr Zip 33040
Representative Phone Number	(305) 296 - 8101
	form must accompany this application if someone other than the
owner will be representing the owner at a Tro	ee Commission meeting or picking up an issued Tree Permit.
	Tree Representation Authorization form attached ( )
<><< Sketch location of tree i	in this area including cross/corner Street >>>>
Bourson	entify tree(s) with colored tape
I St.	Stranger Fig 28
8 (complex > 24) >20	1 1 1 1 1 1 1 1 1 1 1 1 1 1 1 1 1 1 1
S. Com Dine	1 2 4
0 1 1 1	] Ag
5 (5t, 524) 720 Dunce	Ä
7	
Diales	

If this process requires blocking of a City right-of-way, a separate ROW Permit is required. Please contact 305-809-3740.

Updated: 02/22/2014 Page 1



# Tree Representation Authorization

Date: 12/29/14

	* /
Tree Representation Authorization	on meeting on the date when your request will be a expedite the resolution of your application. The form must accompany the application if the propert someone else pick up the Tree Permit once issued.
Please Clearly Print A	Il Information unless indicated otherwise.
Tree Address	720 Duvalo St.
Property Owner Name Property Owner eMail Address Property Owner Mailing Address Property Owner Mailing City Property Owner Phone Number Property Owner Signature	JUHITE COMMUNICATIONS  JUHNINGE DE SALESGAME. CANS  BEOMERON INIC STATE ME ZIP 40304  249 6494 5442
to recreasent me in the matter of obt	State Zip 330/2  [325/276 State Zip 330/2  [
is there is any questions or need acce	ss to my property.
Property Owner Signature	Suclitate
The forgoing instrument was acknowled	edges before me on this 29th day DEC 2014
By (Print name of Affant)  produced	who is personally known to me or has as identification and who did take an eath.
SIGN NAME: LOLETTA SINGLA	Notary Public - State of Florida (seal)

LORETTA SUNQUEST
NOTARY PUBLIC - STATE OF MICHIGAN
COUNTY OF OAKLAND
My Commission Expires May 22, 2018

No. 6 . 20 5 . 4

My Commission Expires: 05-30-308



# Scott P. Russell, CFA **Property Appraiser** Monroe County, Florida

Key West (305) 292-3420 Marathon (305) 289-2550 Plantation Key (305) 852-7130

**Property Record Card** -Maps are now launching the new map application version.

Alternate Key: 1016471 Parcel ID: 00016090-000000

#### Ownership Details

**Mailing Address:** 

WHITE COMMUNICATIONS INC

685 E LONG LAKE RD

BLOOMFIELD HILLS, MI 48304-2443

### **Property Details**

PC Code: 12 - STORE/OFF/RES OR COMBINATION

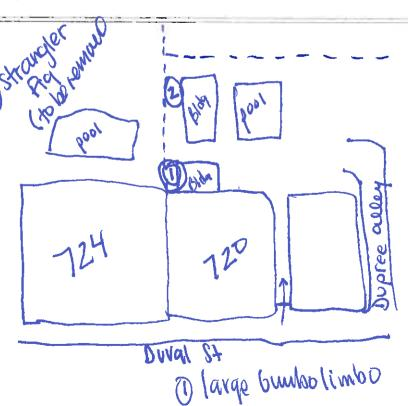
Millage Group: 11KW Affordable Housing: No Section-Township-

Range:

Property Location: 720 DUVAL ST KEY WEST

Legal Description: KW PT LOT 3 SQR 3 TR 4 OR305-152/153 OR667-877/878 PROBATE DOCKET #82-223 CASE #82-223-

CP-12 (OR918-2247R/S) OR938-2015





## **Land Details**

Land Use Code	Frontage	Depth	Land Area
100D - COMMERCIAL DRY	29	121	3,509.00 SF

## **Building Summary**

Number of Buildings: 1 Number of Commercial Buildings: 1

