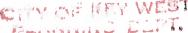


**City of Key West Planning Department** 3140 Flagler Avenue, Key West, FL 33040 (305) 809-3720

A: PPL1 2015



Development Plan & Conditional Use Application

# Applications will not be accepted unless complete

	Development Plan Major Minorx	Conditional Use	Historic District Yes NoX
Please	e print or type:		
1)	Site Address 3500 - 3600 N.	ROOSEVELT BLVD. KEY WE	EST, FL 33040
2)	Name of Applicant William P.	Horn Architect, P.A. and	or Trepanier
3)	Applicant is: Owner	Authorized Representative X (attached Authorization and Verification	& Associates, Inc.
4)	Address of Applicant 1421 FIRS KEY WEST,	FL 33040	
5)	Applicant's Phone # 305-293-89	983 Email 305-296-	8302
6)	-	TREPANIER.COM WPHORN@ac	ol.com
7)	Name of Owner, if different than abo	ve NILES SALES AND SERVIC	CE, INC.
8)	Address of Owner 3500 N. ROC	· · · · · · · · · · · · · · · · · · ·	
9)	Owner Phone #	Email	
10)	Zoning District of Parcel CG	RE# 00064960	·
11)	Is Subject Property located within the	e Historic District? Yes	No X
		HARC approval # <u>NA</u>	
	OR: Date of meeting NA		
12)	and uses, number of dwelling units, than one use, describe in detail the separate sheet if necessary).	nt and Use. Please be specific, list e parking, restaurant seats, vehicles p ne nature of each use (Give concis	proposed, etc. If there is more e description here and use a
		UCTION OF OUTSIDE CAR SAL	
		MENTS AND REPLACEMENT OF	VEHICULAR
	SERVICE AREAS WITH NEW V	EHICULAR SALES SHOWROOM.	
	tru. tru		

City of Key West Planning Department 3140 Flagler Avenue, Key West, FL 33040 (305) 809-3720



	Attach resolution(s). Open Space and Impervious ratio
4)	Are there any easements, deed restrictions or other encumbrances on the subject property?
	Yes No _X
	If Yes, describe and attach relevant documents.

- B. For Conditional Uses only, also include the Conditional Use Criteria required under Chapter 122,

  Article III. Sections 122-61 and 122-62 of the Land Development Regulations (see attached copy of
- Article III, Sections 122-61 and 122-62 of the Land Development Regulations (see attached copy of criteria).
- C. For Major Development Plans only, also provide the **Development Plan Submission Materials** required under Chapter 108, Article II, Division 7, Sections 108-226 through 108-248 of the Land Development Regulations (see attached copy of criteria) and any additional information as determined by the Planning Staff.

Please note, development plan and conditional use approvals are quasi-judicial hearings and it is improper to speak to a Planning Board member or City Commissioner about the project outside of the hearing.

# City of Key West Planning Department 3140 Flagler Avenue, Key West, FL 33040 (305) 809-3720



# Required Plans and Related Materials for both a Conditional Use and Minor/Major Development Plan

### Existing Conditions.

A) Recent Survey of the site by a licensed Surveyor showing all dimensions including distances from property lines, and including:

1) Size of site; 113,447 sf

2) Buildings, structures, and parking; Depicted on plans

3) FEMA Flood Zone: AE-9

4) Topography, See drainage plan

5) Easements; and

- 6) Location of Utility Lines (sewer, water, electric, cable) adjacent and extending into the site.
- B) Existing size, type and location of trees, hedges, and other features. See landscape plan
- C) Existing stormwater retention areas and drainage flows. See drainage plan
- D) A sketch showing adjacent land uses, buildings, and driveways.

# II. Proposed Development: Plans at 11" X 17" (10,000 Sq. ft. or less); 24" X 36" if site is over 10,000 sq. ft.

A) Site Plan to scale of with north arrow and dimensions by a licensed architect or engineer.

1) Buildings Depicted on plans

2) Setbacks Depicted on plans

3) Parking Depicted on plans

a. Number, location and size of automobile and bicycle spaces

b. Handicapped spaces

c. Curbs or wheel stops around landscaping

d. Type of pavement

4) Driveway dimensions and material Depicted on plans

5) Location of Utility Lines (sewer, water, electric, cable) adjacent and extending into the site.

6) Location of garbage and recycling Depicted on plans

- 7) Signs Depicted on plans
- 8) Lighting Depicted on plans
- 8) Project Statistics:
  - a. Zoning CG
  - b. Size of site 113,447 sf
  - c. Number of units (or units and Licenses) N/A
  - d. If non-residential, floor area & proposed floor area ratio See Development Analysis

e. Consumption area of restaurants & bars N/A

- f. Open space area and open space ratio See Development Analysis
- g. Impermeable surface area and impermeable surface ratio See Development Analysis
- h. Number of automobile and bicycle spaces required and proposed Depicted on plans

B) Building Elevations

1) Drawings of all building from every direction. If the project is in the Historic District please submit HARC approved site plans.

2) Height of building.

3) Finished floor elevations and bottom of first horizontal structure

4) Height of existing and proposed grades

- C) Drainage Plan: Existing & Proposed retention areas and calculations approved by the City Engineer. See one of the attached commercial and residential use Stormwater Retention Forms. See Development Analysis
- D) Landscape Plan: Size, type, location and number of plants to be removed, kept, and installed. The plan must be approved by the City Landscape Coordinator through a letter of approval. If the project is a Major Development Plan a landscape design prepared by a licensed Landscape Architect is required per Section 108-511(b) of the Land Development Regulations. See landscape plan ...

# City of Key West Planning Department 3140 Flagler Avenue, Key West, FL 33040 (305) 809-3720

III. <u>Solutions Statement</u>. Aspects of the design that address community issues including but not limited to water pollution from stormwater runoff, potable water conservation, waste disposal, recycling, energy conservation, affordable housing, and impacts on neighbors such as lighting, noise, traffic and parking.

# **Development Plan Submission Materials**

### Sec. 108-226. Scope.

A development plan, for the purposes of this division, shall include but not necessarily be limited to the requirements in this division. With the exception of sections 108-227 through 108-229, the city planner may waive or modify requirements, information and specific performance criteria for development plan review after rendering a finding in writing that such requirements:

(1) Are not necessary prior to development plan approval in order to protect the public interest or adjacent properties;

(2) Bear no relationship to the proposed project or its impacts; and

(3) Are found to be impractical based on the characteristics of the use, including the proposed **sc**ale, density/intensity, and anticipated impacts on the environment, public facilities and adjacent land uses.

### Sec. 108-227. Title block.

The development plan shall contain the following pertaining to the title block:

- (1) Name of development. Niles Sales and Service, Inc.
- (2) Name of owner/developer. Niles Sales and Service, Inc.

(3) Scale. Depicted on plans

(4) North arrow. Depicted on plans

(5) Preparation and revision date. Depicted on plans

(6) Location/street address of development. Depicted on plans

# Sec. 108-228. Identification of key persons.

The development plan shall contain the following pertaining to identification of key persons:

(1) Owner. Niles Sales and Service, Inc.

- (2) Owner's authorized agent. William P. Horn & Owen Trepanier
- (3) Engineer and architect. William P. Horn Architect, P.A.

(4) Surveyor. O'Flynn Surveyors

(5) Landscape architect and/or environmental consultant. Landwise Design- Ladd Roberts

(6) Others involved in the application. Trepanier & Associates, Inc.

(7) A verified statement showing each and every individual person having a legal and/or equitable ownership interest in the subject property, except publicly held corporations whose stock is traded on a nationally recognized stock exchange, in which case the names and addresses of the corporation and principal executive officers together with any majority stockholders will be sufficient.

#### Sec. 108-229. Project description.

Project description should be included on the site plan sheet. The development plan shall contain the following pertaining to the project description:

(1) Zoning (include any special districts). CG

(2) Project site size (acreage and/or square footage). Depicted on plans

(3) Legal description. Please see attached.

- (4) Building size. Depicted on plans
- (5) Floor area ratio, permitted and proposed. Depicted on plans
- (6) Lot coverage, permitted and proposed. Depicted on plans
- (7) Impervious surface. Depicted on plans
- (8) Pervious surface. Depicted on plans
- (9) Landscape areas. Depicted on plans

# City of Key West Planning Department 3140 Flagler Avenue, Key West, FL 33040 (305) 809-3720

- (10) Parking spaces, permitted and proposed. No change- Depicted on plans
- (11) Delineation of location of existing and proposed structures. Depicted on plans
- (12) Existing and proposed development type denoted by land use including density/intensity. No change
- (13) Setbacks. Depicted on plans

### Sec. 108-230. Other project information.

A general outline of the proposed development shall include the following criteria where applicable:

- (1) Proposed stages or phases of development or operation and facility utilization. N/A
- (2) Target dates for each phase. N/A
- (3) Expected date of completion. N/A
- (4) Proposed development plan for the site. Depicted on plans
- (5) A written description of characteristics of the proposed development (i.e., number and type of residential units; floor area by land use; number of tourist accommodations units; seating or parking capacities; number of hospital beds; any proposed outside facilities or areas to be used for storage, display, outside sales, waste disposal or similar use; and any other proposed uses). See Analysis
- (6) For planned unit developments, indicate design techniques (i.e., clustering, zero lot line, or other techniques) used to reduce public facility costs, reduce disturbance of natural resources, and preserve scenic quality of the site. N/A
- (7) Buildings and sitting specifications which shall be utilized to reduce damage potential and to comply with federal flood insurance regulations. N/A
- (8) Protection against encroachment together with proposed mitigation measures to be employed within environmentally sensitive areas, N/A

# Sec. 108-231. Residential developments. N/A

- (a) If the development includes residential units, the following characteristics shall be discussed in the written description:
  - (1) A breakdown of the proposed residential units by number of bedrooms: N/A
  - (2) Tenure (i.e., owner-occupied or rental); and N/A
  - (3) Structure type, such as single-family, duplex, multiple-family, mobile home. N/A
- (b) Refer to division 10 of article V of chapter 122 for information and legal instruments needed to satisfy the city's affordable housing requirements.

# Sec. 108-232. Intergovernmental coordination.

The development plan shall contain the following pertaining to intergovernmental coordination:

- (1) Provide proof of coordination with applicable local, regional, state and federal agencies, including but not limited to the following agencies that will be involved in the project:
  - a. South Florida Regional Planning Council (SFRPC).
  - b. City electric system (CES).
  - c. State department of environmental protection (DEP).
  - d. Army Corps of Engineers (ACOE).
  - e. South Florida Water Management District (SFWMD).
  - f. State department of transportation (DOT).
  - g. State department of community affairs (DCA).
  - h. Florida Keys Aqueduct Authority (FKAA).
  - i. State fish and wildlife conservation commission (F&GC).
  - i. The county.
- (2) Provide evidence that any necessary permit, lease or other permission from applicable local, regional, state and federal agencies has been obtained for any activity that will impact wetland communities or submerged land. N/A
- (3) When intergovernmental coordination efforts are incomplete, the applicant shall provide evidence of good faith efforts towards resolving intergovernmental coordination issues.

# **Project Analysis**

Niles Sales and Service Minor Development Plan



# Summary:

The project proposes to renovate a small portion of the existing Niles Sales and Service site in order to incorporate a new showroom the property. 2.717 square feet of existing vehicular service areas will be renovated into a new 4.531 square foot showroom for a net increase of approximately 1,814 square feet of gross floor area. Additional improvements in parking and landscaping are also proposed. An approximate 5,000 sf. of



exterior car sales area to the east of the renovated area is being replaced with new site improvements, including showroom ramps and landscaping. All on-site uses remain within the approved conditional use of "vehicular sales and service" and the proposed renovations result in no increase in overall intensity.

Variances are active on the property for landscaping, maximum building coverage and maximum impervious ratios<sup>1</sup>; no net change is proposed that will result in noncompliance with the existing variances. Neither is any increased demand on public facilities and/or infrastructure is expected; adequate public facilities' capacity exists to accommodate the impacts of the proposed renovation.

# Analysis:

The following is a complete analysis of the proposed project including development plan review and approval criteria.

<sup>&</sup>lt;sup>1</sup> Variance Resolution 07-411.

Existing development is depicted in attached surveys and plans, including:

Parking
 FEMA flood zones
 Existing vegetation
 Existing stormwater

Proposed development is depicted in attached plans prepared by licensed engineers and architects, including:

Utility locations
 Height of buildings

# Title block (Sec. 108-227)

Name of development: Niles Sales and Service

Owner/developer: Niles Sales and Service, Inc./ Jack Niles

Scale: "To-scale" Architectural and Engineering plans provided

Preparation and revision dates: As noted on plans

Location: 3500-3600 N Roosevelt Blvd

# Key persons and entities involved in this project are as follows:

Owner: Niles Sales and Service, Inc.

Authorized Agent(s): William P. Horn Architect & Trepanier & Associates, Inc.

Architect: William P. Horn Architect

Surveyor: O'Flynn Surveyors

Landscape Architect: Landwise Design- Ladd Roberts
Legal and Equitable Owners: Niles Sales and Service, Inc.

### **Solutions Statement:**

The project consists of a minor redevelopment plan working under an existing conditional use for vehicular sales and service. No new uses are proposed, only reconfiguration of sales and service areas. A slight increase (1,1814 sf.) in overall floor area ratio is proposed; less than the maximum permitted in the CG zoning district and is offset through replacement of approximately 5,000 sf of outside car sales area with site improvements (landscaping, cisterns & ramps). The scope of redevelopment works within existing site constraints to improve the overall function and layout of the site under the parameters of the existing land development regulations.

No increase or decrease in existing parking is proposed. Cisterns will be installed in conjunction with new landscaping. All proposed redevelopment will tie-in to existing stormwater management on- site.

# Site Data Table:

Site Data	Permitted/ Required	Existing	Proposed	Compliance
Zoning	CG	CG	No Change	Complies
F.A.R.	0.80	0.24 (27,663.4 sf)	0.26 (29,477.4)	Complies
Max Height	40'	28'8"	24'10"	Complies

Building Coverage <sup>2</sup>	40% (45,378.9 sf)	24.4% = 27,663.4 sf	26% = 29,477.4 sf	Complies
Impervious Area <sup>3</sup>	60% (68,068.4 sf)	90% = 102,097 sf	No change	Complies
Landscape Area⁴	20% min. (22,689.5 sf)	10%= 11,350 sf	No change	Complies
Open Space	20% min (22,689.5 sf)	10%= 11,350 sf	No change	Complies
Setbacks:				
Front	25' <sup>5</sup>	48.11'	No change	Complies
Side	15' <sup>6</sup>	71.10'	No change	Complies
Street Side	20'	64.8	No change	Complies
Rear	20''	7.9'	No change	Complies
Parking <sup>8</sup>	42	42	No change	Complies

# Other Project Information:

- The target date for commencement shall follow entitlement approvals as quickly as possible.
- Construction is targeted to begin within 6 months of this development approval and expected to be complete within 14 months of commencement.
- The proposed buildings will comply with all flood and FEMA-related requirements.

## Intergovernmental Coordination

Required intergovernmental coordination shall be handled within the DRC process.

#### Schedule and Process:

The following development approval schedule and process is anticipated:

	Step	Date
1.	Submit Application	04/01/15
2.	Development Review Committee (DRC) Meeting	04/23/15
3.	Tree Commission (conceptual approval)	05/12/15
4.	Planning Board Meeting	05/21/15
5.	Historical Architecture Review Committee (HARC)	05/26/15
6.	Tree Commission	06/09/15
7.	City Commission Meeting	07/07/15 <sup>9</sup>
8.	City Commission Appeal Period	30 days
9.	Florida Department of Economic Opportunity Appeal Period (45 days)	45 days

### Appearance, design, and compatibility (Section 108-234):

This development plan satisfies criteria established in Chapter 102; Articles III, IV and V of Chapter 108; Section 108-956; and Article II of Chapter 110 of the Key West City Code in the following manner:

<sup>&</sup>lt;sup>2</sup> Variance Resolution 07-411

Variance Resolution 07-411 )

<sup>&</sup>lt;sup>4</sup> Variance Resolution 07-411

<sup>&</sup>lt;sup>5</sup> minimum of 25 feet or as an alternative ten percent of lot depth for buildings up to 25 feet in height or 20 percent of lot depth for buildings over 25 feet in height; provided, however, the maximum setback shall be 50 feet.

<sup>6 15</sup> feet or ten percent of lot width up to a maximum of 20 feet, whichever is greater.

<sup>&</sup>lt;sup>7</sup> minimum of 25 feet or as an alternative ten percent of lot depth for buildings up to 25 feet in height or 20 percent of lot depth for buildings over 25 feet in height; provided, however, the maximum setback shall be 50 feet.

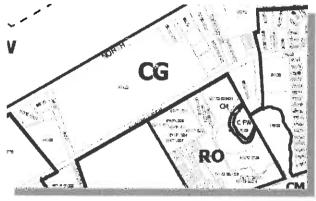
According to Section 108-572: 1 space per 300 square feet of gross floor area; 25% bicycles

<sup>&</sup>lt;sup>9</sup> Tentative

- Chapter 102 This property is not located within the Historic District
- Articles III, IV and V of Chapter 108 As demonstrated by the site plan, trip generation analysis, and the site data calculations, the project complies with the requirements of the Articles.
- Chapter 110 As demonstrated in this application, the proposed development complies with the resource protection requirements of Chapter 110.

## Site Location and Character of Use (Section 108-235):

- (a) Compliance. This development plan complies with the requirements set forth in the Key West City Code as they pertain to Concurrency Management, Outdoor Displays and Nuisances, Resource Protection, Signs, and Articles I and III to IX of Chapter 108 of the Key West City Code.
- (b) Vicinity Map.



- (c) Land Use Compatibility. The project site is located in the General Commercial District (CG) zoning district. The area is generally located along the North Roosevelt Corridor. The general commercial district (CG) is established to implement comprehensive plan policies for areas designated "CG" on the comprehensive plan future land use map. The CG district accommodates general commercial uses which including commercial retail, highway-oriented sales and services, other general commercial activities specified in section 122-1111 pertaining to land use by districts, customary accessory uses, and requisite community facilities. The general commercial district services the general commercial needs of residents and tourists which are not fulfilled in the historic area mixed use districts. Height restrictions shall ensure a more effective land use transition from adjacent and nearby single-family neighborhoods.
- (d) Historic and archeological resource protection. The site is not located within the Historic District. Any archeological resources will be protected as required.
- (e) Subdivision of Land. No subdivisions are anticipated.

Location and screening of mechanical equipment, utility hardware and waste storage areas (Section 108-279):

All mechanical equipment will be located appropriately and in compliance with Section 108-279.

Appearance of Site and Structures (Sec. 108-236):

Attached site plan complies with Sections 108-278 through 108-288 of the Key West City Code. (See below.)

### Site Plan (Sec. 108-237):

Site plan of proposed development drawn consistently with Sec. 108-237 is attached.

# Architectural Drawings (Sec. 108-238):

All architecture or engineering designs were prepared and sealed by a professional architect or engineer registered in the state pursuant to F.S. Ch. 471 and 481, respectively, consistent with the provisions of this Section.

### Site Amenities (Sec 108-239):

The attached site plan includes existing and proposed amenities.

# Site Survey (Sec 108-240):

Survey of the site is attached.

### Soil Survey (Sec 108-241):

Soil surveys are not anticipated as part of this project.

### Environmentally Sensitive Areas (Sec. 108-242):

No environmentally sensitive areas exist on this site.

# Land clearing, excavation and fill, tree protection, landscaping and irrigation plan (Sec. 108-243):

Some demolition of existing structures is proposed (see attached site plans) but no clearing is proposed as anticipated in Sec. 108-243. A landscape plan shall be approved consistent with code requirements.

# On-site and off-site parking and vehicular, bicycle, and pedestrian circulation (Sec. 108-244):

The code does not define parking for vehicular sales and related service. No increase or decrease in existing parking capacity is proposed as part of the redevelopment. The increase in building area of 1,814 sf. is not correlated with an increase in parking at this time; no increase in employment is expected and outdoor car sales area is being reduced commiserate with the net increase of 1,814 sf. For these reasons, only reconfiguration of existing parking is proposed.

#### Housing (Sec 108-245):

This project includes no residential development and therefore shall have no impact on hurricane evacuation.

#### Economic Resources (Sec 108-246):

Trepanier & Associates, Inc. has contacted the Monroe County Property Appraiser's office to seek assistance in estimating the average ad valorem tax yield from the proposed project.

#### Special Considerations (Sec 108-247):

The proposal complies with the goals, objectives and policies of the comprehensive plan and as demonstrated by this and the concurrency analysis there are no conflicts with the existing public facilities, such as wastewater treatment and transportation.

This project complies with all City land use plans, objectives and policies.

# Construction Management Plan and Inspection Schedule (Sec 108-248):

The proposed development is single-phase. Construction is proposed to progress steadily based on Key West LDRs, building codes, and funding. Construction is expected to commence as soon as possible.

# Truman Waterfront Port Facilities (Sec 108-249):

This project is not located at the Truman Waterfront Port

#### SITE PLAN

### Scope (Sec 108-276):

This site plan conforms to all applicable sections of land development regulations.

# Site Location and Character of Use (Sec. 108-277):

As depicted, the site has sufficient size, adequate specifications, and infrasturcture to accommodate the redevelopment.

# Appearance of Site and Structures (Sec. 108-278):

This application's redevelopment plan exhibits harmonious overall design characteristics in compliance with the performance standards stipulated in sections 108-278 through 108-288.

# Location and screening of mechanical equipment, utility hardware and waste storage areas (Section 108-279):

All mechanical equipment and utility hardware will be appropriately screened. All waste storage areas will be screened from adjacent properties.

# Front-end loaded refuse container requirements (Sec. 108-280):

Refuse and waste areas are depicted on the plans in compliance with this requirement.

#### Roll-off Compactor Container location requirements (Sec. 108-281):

Refuse and waste areas are depicted on the plans in compliance with this requirement.

### Utility lines (Section 108-282):

Utility lines shall comply with the requirements of Sec. 108-282.

# Commercial and manufacturing activities conducted in enclosed buildings (Section 108-283):

No changes to existing commercial use activities are proposed.

# Exterior Lighting (Section 108-284):

All proposed lighting shall be shielded and lighting sources shall be arranged to eliminate glare from roadways and streets and shall direct light away from properties lying outside the

district. Shielding of lighting elements shall be accomplished by using directional fixtures or opaque shades.

### Signs (Section 108-285):

Proposed signage will be harmonious with the design theme of the project, will be aesthetically pleasing and reinforce good principles and practices of design.

# Pedestrian sidewalks (Section 108-286):

No sidewalks affected.

# Loading docks (Section 108-287):

Improvements to the existing parking/ loading/ service area are proposed. The existing parking/ loading/ service area layout will be altered to better conform to the proposed design and the requirements of the land development regulations

### Storage Areas (Section 108-288):

No significant change in outdoor storage area is proposed.

# Land Clearing, Excavation, and Fill (Sec 108-289):

All land clearing will be in compliance to Sec. 108-289. Existing structures will be demolished and all debris cleared from site. Site will be graded and storm water improvements made in preparation for new construction.

# Open Space, Screening, Buffers and Landscaping (Article V and VI) of Chapter 108:

The project proposes modest improvements to the site as depicted in the plans. Variance Resolution 07-411 granted variances to maximum impervious area, maximum building coverage and landscape requirements.

# Off-street parking and loading (Article VII):

Improvements to the existing parking/ loading/ service area are proposed. The existing parking/ loading/ service area layout will be altered to better conform to the proposed design and the requirements of the land development regulations

# Storm water and Surface Water Management (Article VIII):

No significant changes to on-site drainage are proposed; impervious surface area is being maintained. The approved drainage plan associated with the approved conditional use and major development plan (Resolution 08-31) will remain suitable on-site and all redevelopment will be incorporated to maintain positive drainage and demonstrate compliance with the intent of Art. VIII.

# Flood Hazard Areas- Floodplain Management Ordinance (Section 34-122 through 34-149):

The proposed project is located in the AE-9 flood zone.

### **Utilities (Article IX):**

See Concurrency Analysis below.

#### **CONCURRENCY ANALYSIS:**

# Concurrency Facilities and Other Utilities or Services (Sec. 108-233):

The City's Comprehensive Plan directs the City to ensure that facilities and services needed to support development are available concurrent with the impacts of new development.

The following specific issues are outlined:

- 1. Potable Water
- 2. Sanitary Sewer
- 3. Solid Waste
- 4. Drainage
- 5. Roads/Trip Generation

The following concurrency analysis reflects the proposed renovation of Niles Sales and Service. The site has an existing floor area of 27,663.4 sq. ft. (0.635 acres) and a proposed floor area of 29,477.4 sq. ft (0.676 acres) on a lot size of 113,447.34 sq. ft. (2.6 acres)

**Potable Water.** Policy 4-1.1.2.C of the City of Key West Comprehensive Plan sets the level of service for potable water at 100 gal/ capita/day.

Existing capacity required (measured by floor area): 63.5 gal/day

The total capacity required for the use on 0.635 acres

100 gal/acres/day x 0.635 acres = 63.5 gal/day

Proposed capacity required (measured by floor area): 67.6 gal/day

The total capacity required for the use on 0.676 acres

100 gal/acres/day  $\times$  0.676 acres = 67.6 gal/day

Based on the level of service calculation prescribed in the Comprehensive Plan, there is no significant increase (4.1 gal/day) in proposed total capacity.

**Sanitary Sewer-** Policy 4-1.1.2.A of the City of Key West Comprehensive Plan sets the level of service for nonresidential sanitary sewer at 660 gal/acre/day.

Existing capacity required (measured by floor area): 419.1 gal/day

The total capacity required for the use on **0.635 acres** 

 $660 \text{ gal/acres/day} \times 0.635 \text{ acres} = 419.1 \text{ gal/day}$ 

Proposed capacity required (measured by floor area): 446.16 gal/day

The total capacity required for the use on **0.676 acres** 

660 gal/acres/day  $\times$  0.676 acres = 446.16 gal/day

Based on the level of service calculation prescribed in the Comprehensive Plan, there is no significant increase (27.06 gal/day) in the proposed total capacity.

**Solid Waste-** Projected demand generated by the development on the solid waste disposal system should demonstrate that sufficient capacity is available to accommodate projected solid waste disposal needs for all existing and approved development for a period of three (3) years.

Policy 4-1.1.2.D of the City of Key West Comprehensive Plan sets the level of service for nonresidential solid waste disposal at 6.37 lb/capita/day<sup>10</sup>.

Existing capacity required (measured by per capita employees): 343.98 gal/day

The total capacity required for the non-residential use on **54 employees**<sup>11</sup> 6.37 lb/capita/day x 54 employees = 343.98 gal/day

Proposed capacity required (measured by per capita employees): 343.98 gal/day

The total capacity required for the non-residential use on **54 employees** <sup>12</sup> 6.37 lb/capita/day x 54 employees = 343.98 gal/day

Based on the concurrency management calculation prescribed in the Comprehensive Plan, there is no significant increase of solid waste generated by this site.

**Drainage** - "Conceptual plan for accommodating storm water run-off and demonstrated evidence that the proposed drainage improvements shall accommodate storm water run-off without adversely impacting natural systems or the City's adopted level of service for storm drainage:"

An approved stormwater management plan exists for this site and no substantial deviation is proposed. The proposed renovations will tie into the existing drainage plan approved as part of Resolution 08-31. The site will meet the minimum requirements through best management practices.

**Roads/Trip Generation-** The following peak hour roadway level of service standards based on functional classification (for U.S. 1, the LOS shall be assessed based on a peak direction analysis of the highest 15 minute period of the 100th highest hourly volume of the year, or K100). For the purposes of calculating traffic generation we used the Institute of Transportation Engineer's 7th Edition Trip Generation Volumes.

Use		Weekday	Saturday	Sunday
<b>Vehicle Service</b> (Code 942)	Existing 2,717 sf.	7	43	7
	Proposed	0	0	0


<sup>&</sup>lt;sup>10</sup> For these calculations, we chose to use the number of employees to represent the "capita." Based on the Planner's Estimating Guide by Arthur C. Nelson (2004) which indicates 1 employee per 510 sq. ft. for community retail trade

 <sup>&</sup>lt;sup>14</sup> Based on employment density figures from pg. 43 of the Planner's Estimating Guide (Nelson, 2004)
 <sup>12</sup> Based on employment density figures from pg. 43 of the Planner's Estimating Guide (Nelson, 2004)

-	0 sf.			
Vehicles Sales (Code 841)	Existing 0 sf.	0	0	0
	Proposed 4,531 sf.	9	95	47
Vehicle Sales (Code 841) <sup>13</sup> Net Increase	1,814 sf.	+2 trips	+52	+40

The slight increase in trips is offset by the removal of approximately 5,000 square feet of outside car sales area that is being replaced with a showroom ramp and landscaping. This site is located on the US-1, North Roosevelt Blvd segment, a primary arterial not considered constrained according to City of Key West Comprehensive plan. The proposed redevelopment will not result in an inadequate level of service on North Roosevelt.

<sup>&</sup>lt;sup>13</sup> The ITE trip generation manuals calculate trips based on all uses of a car sales establishment and expressed in terms of Floor Area. The uses include offices, auto repair/ service, parts sales, tire sales, service centers, quick lubes, and other associated uses. In this case no floor area is proposed; the trips associated with the sales lot adjacent to his property have been statistically analyzed as a percentage of the trip generation and used to calculate trip generation in the above table, the analyst believes these numbers over-represent trip generation.



# City of Key West Planning Department



# Verification Form

(Where Authorized Representative is an entity)

Ι,	Owen	Trepa	nier	, in my capa	city as	President	
	1	wint name)				(print position; presider	it, managing member)
of	Tre	panier	& Asso	ciates, I	ng.		
-			print name	of entity serving	us luth	prized Representative)	
being the d	g duly seed), fo	worn, dep r the follo	ose and sa wing prope	y that I am the erty identified a	Authors the su	rized Representative of bject matter of this appl	the Owner (as appears o ication:
35	500-3	600 N 1	Rooseve	elt, Kay W	lest,	FI: 33040	
			transcript — — , , , , , , , , , , , , , , , , ,	Street Addr.	ss of sui	ject property	
appliant action	cation, ping De n or app	are true as apartment sporoval base	nd correct relies on a	to the best of any representati representation s	my kno ion her	wledge and belief. In	ed data which make up the event the City or the untrue or incorrect, any
Subse	cribed a	nd sworn t	o (or affiri	ned) before me	e on this	3-30 - 2019 date	by
Nai	ne of Au	thorized Re	presentativ	· — ·			
He'SI	he is ge	Sonally ki	nown to m	or has present	ted		as identification.
	of Ack	har o		VIW d or stamped	10 miles	RICHARD PUENTE Commission # FF 0 Expires March 2, 20	57969 18
	Cor	16 T ninission N	969 unber, if an	įv			


# City of Key West Planning Department



# **Verification Form**

(Where Authorized Representative is an entity)

I, WILLIAM P. HONN, in my capacity as PNINCIPAL OWNEY  (print name) (print position; president, managing member)  of WILLIAM P. HONN ANCIO HELT, P.A.  (print name of entity serving as Authorized Representative)
of WILLIAM P. HONY AN CONTROL P. N. (print name of entity serving as Authorized Representative)
being duly sworn, depose and say that I am the Authorized Representative of the Owner (as appears on the deed), for the following property identified as the subject matter of this application:
3500 N. ROOSEVELT BUVD.  Street Address of subject property
All of the answers to the above questions, drawings, plans and any other attached data which make up the application, are true and correct to the best of my knowledge and belief. In the event the City or the Planning Department relies on any representation herein which proves to be untrue or incorrect, any action or approval based on said representation shall be subject to revocation.
Signature of Authorized Representative
Subscribed and sworn to (or affirmed) before me on this 411/15 by  Name of Authorized Representative by
He/She is personally known to me or has presented as identification.  Notary's Signature and Seal
CARLENE SMITH Notary Public - State of Florida My Comm. Expires Feb 22, 2017 Commission # EE 861013 Bonded Through National Notary Assn.
Commission Number, if any



# City of Key West Planning Department



# **Authorization Form**

(Where Owner is a Business Entity)

Please complete this form if someone other than the owner is representing the property owner in this matter.
I,
Name of office (President, Managing Member)  authorize WILLIAM P. HORN ANNIMA PO + TOPPANIEN + 1550C.  Please Print Name of Representative
authorize WILLIAM P. JOHN ANCHHAY PO + TREPANJEN + ASSOC.  Please Print Name of Representative
to be the representative for this application and act on my/our behalf before the City of Key West.
Signature of person with authority to execute documents on behalf on entity owner
Subscribed and sworn to (or affirmed) before me on this APVI 1, 2015  Date
Name of person with authority to execute documents on behalf on entity owner
He/She is personally known to me or has presented as identification.
Notary's Signature and Seal  OC VD N M CAYVCY  Name of Acknowledger typed, printed or stamped  **FF 049138
Low Law - Inditions
#FF D49138  Commission Number, if any



# **Detail by Entity Name**

### Florida Profit Corporation

NILES SALES AND SERVICE, INC.

# **Filing Information**

 Document Number
 P02000038732

 FEI/EIN Number
 030427074

 Date Filed
 04/09/2002

State FL Status ACTIVE

## **Principal Address**

3500 N ROOSEVELT BLVD KEY WEST, FL 33040

Changed: 03/14/2004

### **Mailing Address**

3500 N ROOSEVELT BLVD KEY WEST, FL 33040

Changed: 01/27/2011

# Registered Agent Name & Address

EDEN, NATHAN ESQ 302 SOUTHARD ST # 205 KEY WEST, FL 33040

Name Changed: 04/04/2003

Address Changed: 01/05/2009

# Officer/Director Detail

#### Name & Address

Title P

STROM, LARRY O 3127 W. TENNESSEE STREET TALLAHASSEE, FL 32304

Title VS

NILES, JACK D 3500 N. ROOSEVELT BLVD. KEY WEST, FL 33040

Title T

<u>Copyright</u> © and <u>Privacy Policies</u>

State of Florida, Department of State


REVELL, HARRELL T 3127 W. TENNESSEE ST TALLAHASSEE, FL 32304

# Annual Reports

Report Year	Filed Date
2013	01/16/2013
2014	02/27/2014
2015	03/20/2015

# **Document Images**

03/20/2015 ANNUAL REPORT	View image in PDF format
02/27/2014 ANNUAL REPORT	View image in PDF format
01/16/2013 ANNUAL REPORT	View image in PDF format
03/15/2012 ANNUAL REPORT	View image in PDF format
01/27/2011 ANNUAL REPORT	View image in PDF format
02/15/2010 ANNUAL REPORT	View image in PDF format
01/05/2009 ANNUAL REPORT	View image in PDF format
02/15/2008 ANNUAL REPORT	View image in PDF format
04/10/2007 ANNUAL REPORT	View image in PDF format
01/17/2006 ANNUAL REPORT	View image in PDF format
03/02/2005 ANNUAL REPORT	View image in PDF format
03/14/2004 ANNUAL REPORT	View image in PDF format
04/04/2003 ANNUAL REPORT	View image in PDF format
04/09/2002 Domestic Profit	View image in PDF format



Doc# 1634435 03/26/2007 1:37PM Filed & Recorded in Official Records of MONROE COUNTY DANNY L. KOLHAGE

THIS INSTRUMENT PREPARED BY AND RETURN TO: John M. Spottswood, Jr. 500 Fleming St. Key West, Fl. 33040

Doc# 1634435 Bk# 2282 Pg# 665

# UNITY OF TITLE AGREEMENT

This Unity of Title Agreement ("Agreement") is made this <u>78</u> day of March, 2007, by Niles Sales and Service, Inc., a Florida corporation ("Niles").

# WITNESSETH:

WHEREAS, NILES is the owner of a parcel of real property more particularly described in Exhibit "B" attached hereto and made a part hereof.; and

WHEREAS, NILES has, concurrently with the recordation of this Agreement, Purchased the property from TIB Bank being more particularly described in Exhibit "A" attached hereto and made a part hereof; and

WHEREAS, the City of Key West in granting the approval for the subdivision of the property owned by TIB Bank, a copy of which is attached hereto, to sell Niles the property described on Exhibit A, has required that a unity of title be filed for parcels described on Exhibits A and B.

NOW, THEREFORE, for *Ten Dollars* (\$10.00) and in consideration of combining the two parcels described in Exhibits "A" and "B", which two parcels lie within the corporate limits of the City of Key West, Florida, NILES hereby agrees to restrict the use of the two parcels described in Exhibits "A" and "B" as more particularly set forth herein:

- 1) That the two parcels described in Exhibits "A" and "B" shall be considered as one plot and parcel of land, and that no portion of the two parcels shall be sold, transferred, devised or assigned separately, except in its entirety as one plot or parcel of land. Any further subdivision of the two parcels complies with the City of Key West Development Code.
- 2) NILES further agrees that this condition, restriction and limitation shall be deemed a covenant running with the land, and shall remain in full force and effect, and be binding upon NILES, its successors and assigns.

3) NILES further agrees that this instrument shall be recorded in the Public Records of Monroe County, Florida.

Signed, sealed, executed and acknowledged on this day of March, 2007.

Witnesses:

Owner:

Niles Sales and Service, Inc. a Florida corporation

Jack Ni

(corporate seal)

STATE OF FLORIDA } COUNTY OF COLLIER)

Subscribed and acknowledged before me on this \_\_\_\_ day of March, 2007, by Jack Niles, III as secretary of Niles Sales and Service, Inc., a Florida corporation, who is personally known to me or who has produced (type of identification) as identification and who did

not take an oath.

Public State of Florida My Commission Expires:

My Commission Number is:



19 March 2007

# THE CITY OF KEY WEST PLANNING DEPARMENT

P.O. Box 1409 Key West, Florida 33041-1409 gkenson@keywestcity.com Phone (305) 809-3728 Fax (305)809-3721

Doc# 1634435 Bk# 2282 Pg# 667

Adele V. Stones Stones & Cardenas 221 Simonton Street Key West, Florida 33040

Subject:

3618 North Roosevelt Boulevard

RE# 00066060-000000 and RE#00066070-000000

3600 North Roosevelt Boulevard

RE# 00066050-000000 and RE# 00066040-000000

#### Dear Ms. Stones:

This letter is in response to your request for a variance to the subdivision requirements for what is essentially lot line relocation between the parcels at 3600 North Roosevelt Boulevard and 3618 North Roosevelt Boulevard. After a review of your request it has been determined that the reconfiguration of the parcels meets the intent of a wavier of the subdivision regulations as outlined in Section 118-68 of the City Code, "Criteria for Consideration".

The result of the reconfiguration of the four lots will be two lots, one owned by TIB and the other parcel owned by Niles Sales and Service. Both lots will meet the minimum size and dimension requirements of Section 122-420. Please note that any expansion of the auto sales and service onto the newly acquired land will require an application for conditional use approval and development plan approval.

The conditions of the waiver are as follows:

- There shall be a Unity of Title, in a form acceptable to the City Attorney, filed with the Clerk of Monroe County for the two parcels at 3600 North Roosevelt Boulevard (Niles Sales and Service) and the remaining parcels at 3618 North Roosevelt Boulevard (TIB Bank) concurrent with the new deeds for the properties.
- 2. A signed and sealed survey for both properties showing the new configuration of the new lots shall be submitted to the City of Key West Planning Department along with copies of the recorded deeds and unities of title.
- 3. All appropriate approvals and permits shall be obtained prior to the expansion of the auto sales and service to the newly acquired property.

This letter will serve as your notice that your request for a subdivision waiver is conditionally granted.

Should you have any additional questions, please feel free to contact me.

Sincerely,

Gail E. Kenson, ACI Planning Director A parcel of land on the Island of Key West, Monroe County, a Florida and is part of Parcel No. 3, according to "Plat of Survey part of land formerly owned by Key West Improvement, Inc." as recorded in Plat Book 4 of Page 69, Monroe County Official Records and more particularly described as follows:

From the intersection of the West line of said Parcel No.3 and the Southerly Right-of-Way (curb) line of Roosevelt Bridge go North 86 degrees 20 minutes and 02 seconds East along said Southerly right-of-way (curb) line a distance of 66.89 feet, thence S 03 degrees 39 minutes 58 seconds E, a distance of 154.82 feet to a point, which point is the Point of Beginning; thence North 86 degrees 20 minutes 02 seconds East a distance of 200 feet to a point; thence South 03 degrees 39 minutes 58 seconds East a distance of 70 feet to a point; thence South 86 Degrees 20 minutes 02 seconds West a distance of 200 feet to a point; thence North 03 degrees 39 minutes 58 seconds West a distance of 200 feet to a point; thence North 03 degrees 39 minutes 58 seconds West a distance of 70 feet back to the Point of Beginning.

Less the Westerly 2.21 feet being portions fo the lands described in Quit Claim Deed recorded in Official Records Book 1584, page 330, public records, Monroe County, Florida.

Doc# 1634435 Bk# 2282 Pg# 669

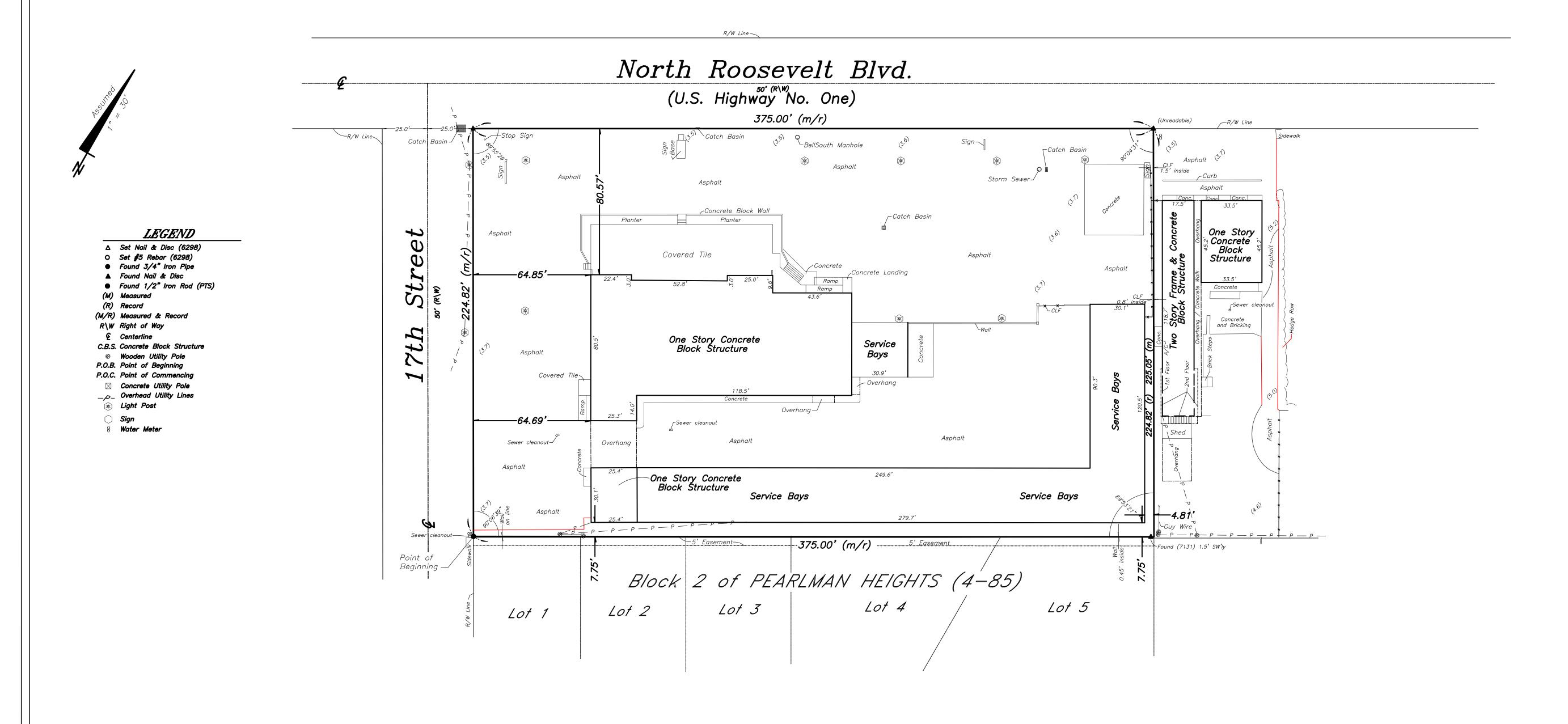
Doc# 1634435 Bk# 2282 Pg# 670

# Exhibit "B"

On the Island of Key West, according to the plat of PEARLMAN HEIGHTS, a subdivision as recorded in Plat Book 4, at Page 85, of the Public Records of Monroe County, Florida: Begin at the Northwest corner of Lot 1, Block 2 of said Subdivision; run thence in a Northerly direction along the Easterly line of 17<sup>th</sup> Street a distance of 224.82 feet to the Southerly right-of-way line of Roosevelt Boulevard; run thence at a right angle along the Southerly right-of-way line of Roosevelt Boulevard a distance of 375 feet; run thence at a right angle in a Southerly direction a distance of 224.82 feet to the Northeast corner of Lot 5, Block 2; run thence at a right angle in a Westerly direction a distance of 375 feet back to the Point of Beginning.

MONROE COUNTY OFFICIAL RECORDS





# NOTES:

- 1. The legal descriptions shown hereon were furnished by the client or their agent.
- 2. Underground foundations and utilities were not located. 3. All angles are 90° (Measured & Record) unless otherwise noted.
- 4. Street address: 3500 North Roosevelt Blvd., Key West, FL.
- 5. This survey is not valid without the signature and the original raised seal of a Florida licensed surveyor and mapper.
- 6. Lands shown hereon were not abstracted for rights-of-way, easements, ownership, or other instruments of record.
- 7. Date of fieldwork: June 16, 2005.
- 8. North Arrow assumed and based on the legal description.
- 9. Ownership of fences is undeterminable unless otherwise noted.
- 10. Adjoiners are not furnished.
- 11. Elevations are shown in parenthesis and refer to Mean Sea Level, N.G.V.D. 1929 Datum.

BOUNDARY SURVEY OF: On the Island of Key West, according to the plat of PEARLMAN HEIGHTS, a subdivision as recorded in Plat Book 4, at Page 85, of the Public Records of Monroe County, Florida: Begin at the Northwest corner of Lot 1, Block 2 of said Subdivision; run thence in a Northerly direction along the Easterly line of 17th Street a distance of 224.82 feet to the Southerly right-of-way line of Roosevelt Boulevard; run thence at a right angle and along the Southerly right-of-way line of Roosevelt Boulevard a distance of 375 feet; run thence at a right angle in a Southerly direction a distance of 224.82 feet to the Northeast corner of Lot 5, Block 2; run thence at a right angle in a Westerly direction a distance of 375 feet back to the Point of Beginning.

BOUNDARY SURVEY FOR: Niles Sales & Service;

J. LYNN O'FLYNN, INC.


J. Lynn O'Flynn, PSM Florida Reg. #6298

August 30, 2005

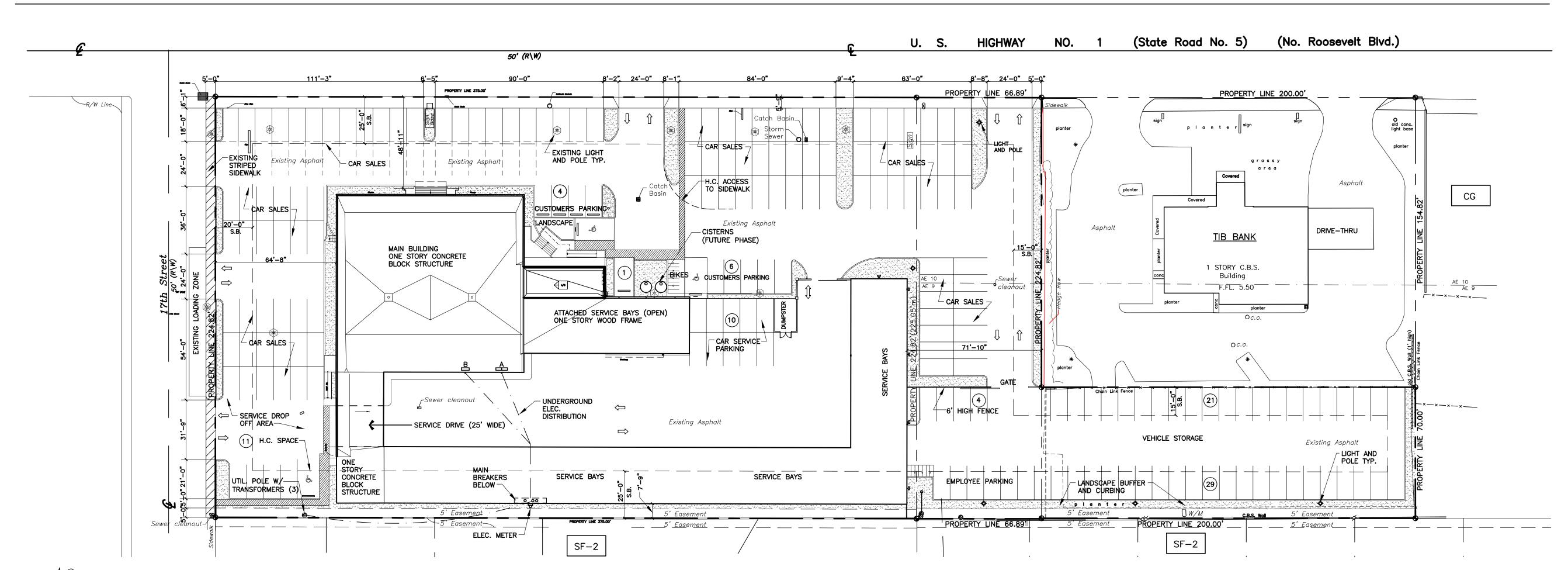
-.0.0.4.0.o.V.

Boundary S Niles Sal orth Roosev

Inc 0



20' concrete walkway



W E

# EXISTING SITE PLAN

ALL SITE INFORMATION OBTAINED FROM SURVEY BY <u>J. LYNN O'FLYNN,INC</u> ON <u>08-30-07</u>AND <u>FREDERICK H. HILDEBRANDT</u> ON <u>01-16-07</u>.

SCALE: 1"=30'-0"

BUILDING DATA	SITE DATA	LIST OF DRAWINGS
EXISTING BUILDINGS = 25,809 S.F. EXISTING BUILDING TO BE REMOVED = 2,717 S.F. NEW NISSAN BUILDING = 4,531 S.F. NET INCREASE IN S.F. = 1,814 S.F.  NEW BUILDING: FIRST FLOOR INTERIOR = 3,388 S.F. MEZZANINE INTERIOR = 847 S.F. COVERED AREA = 296 S.F.	ZONING DISTRICT : CG  FLOOD ZONE : EL. 9.0'  MAX. FAR : 0.8  MAX. HEIGHT : 40 FEET  SITE AREA : 113,447.34 S.F.  LOT COVERAGE : ALLOWABLE: 40% (45,378.9 S.F.)  : EXISTING: 24.4% (27,663.4 S.F.)  : PROPOSED: 26% (29,477.4 S.F.)  IMPERVIOUS AREA : ALLOWABLE: 60% (68,068.4 S.F.)  : EXISTING: 90% (102,097.34 S.F.)  : PROPOSED: 90% (102,097.34 S.F.)  : PROPOSED: 90% (102,097.34 S.F.)  : EXISTING: 10% (11,350 S.F.)  : EXISTING: 10% (11,350 S.F.)  SETBACKS  FRONT : ALLOWABLE: 25.0'  : EXISTING: 48.11'  : PROPOSED: 48.11'  STREET SIDE : ALLOWABLE: 20.0'  : EXISTING: 64.8'  : PROPOSED: 64.8'  EAST SIDE : ALLOWABLE: 15.0'  : EXISTING: 71.10'  : PROPOSED: 51.83'  REAR : ALLOWABLE: 25.0'  : EXISTING: 7.9'  : PROPOSED: 7.9'	A-1 SITE PLAN EX-1 EXISTING SITE PLAN A-2 FLOOR PLAN A-3 MEZZANINE PLAN A-4 ELEVATIONS A-5 ELEVATIONS A-6 RENDERING  L-1 LANDSCAPE PLAN

# WILLIAM P. HORN ARCHITECT, P.A.

915 EATON ST. KEY WEST, FLORIDA

33040

TEL. (305) 296-8302

FAX (305) 296-1033

LICENSE NO. AA 0003040

NEW NISSAN SHOWROOM NILES SALES AND SERVICE 3500 N. ROOSEVELT BLVD. KEY WEST, FL.

SEAL

THESE DRAWINGS MAY NOT BE REPRODUCED WITHOUT WRITTEN AUTHORIZATION BY WILLIAM P. HORN

DATE

04-01-15 DRC

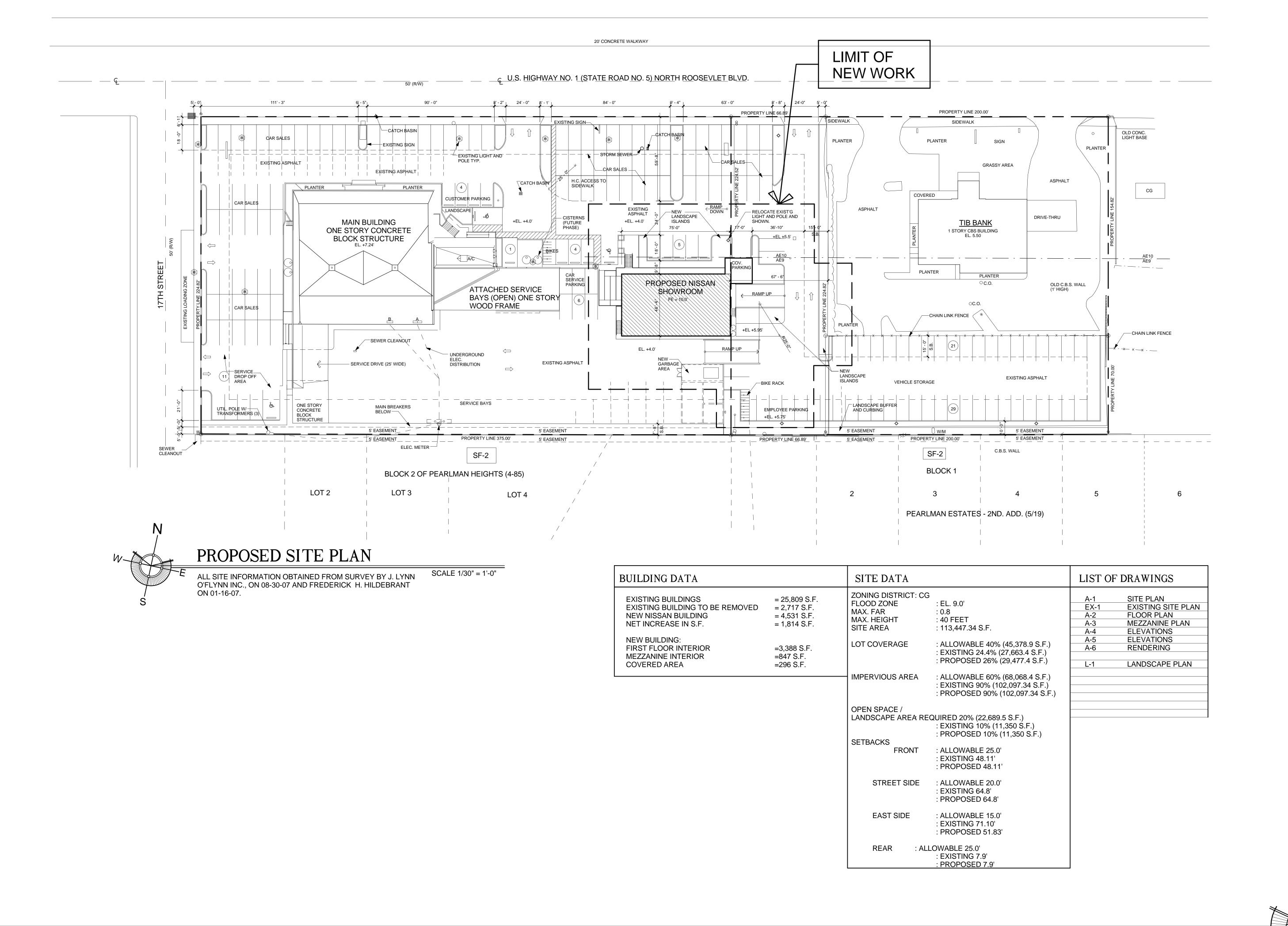
REVISIONS

DRAWN BY

PROJECT NUMBER

EMA

EX-1



NISSAN DEALERSHIP SHOWROOM

3500 N. ROOSEVELT BLVD. KEY WEST, FLORIDA WILLIAM P. HORN ARCHITECT, P.A.

915 EATON ST. KEY WEST, FLORIDA

33040

TEL. (305) 296-8302

FAX (305) 296-1033

LICENSE NO. AA 0003040

NISSAN DEALERSHIP SHOWROOM 3500 N. ROOSEVELT BLVD.

KEY WEST, FLORIDA

THESE DRAWINGS MAY NOT BE REPRODUCED WITHOUT WRITTEN AUTHORIZATION BY WILLIAM P. HORN

SEAL

DATE 04.01.2015 DRC

REVISIONS

DRAWN BY

PROJECT NUMBER

NUMBER 1504

OCE

WILLIAM P. HORN ARCHITECT, P.A.

915 EATON ST. KEY WEST, FLORIDA

33040

TEL. (305) 296-8302

FAX (305) 296-1033

LICENSE NO. AA 0003040

NISSAN DEALERSHIP SHOWROOM 3500 N. ROOSEVELT BLVD. KEY WEST, FLORIDA

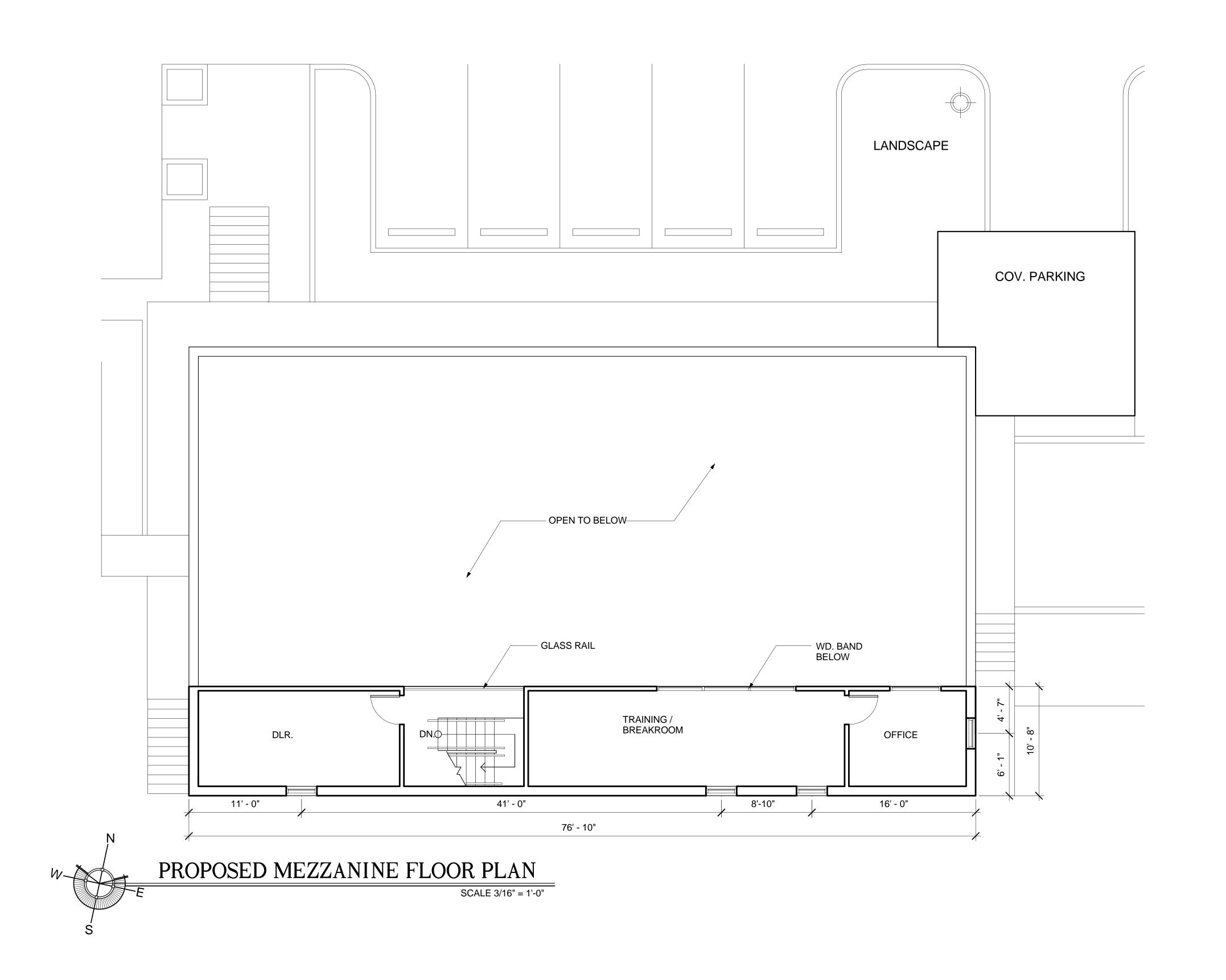
THESE DRAWINGS MAY NOT BE REPRODUCED WITHOUT WRITTEN AUTHORIZATION BY WILLIAM P. HORN

04.01.2015 DRC

REVISIONS

DRAWN BY OCE

PROJECT NUMBER



WILLIAM P. HORN ARCHITECT, P.A.

915 EATON ST. KEY WEST, FLORIDA

TEL. (305) 296-8302 FAX (305) 296-1033

33040

LICENSE NO. AA 0003040

NISSAN DEALERSHIP SHOWROOM 3500 N. ROOSEVELT BLVD. KEY WEST, FLORIDA

THESE DRAWINGS MAY NOT BE REPRODUCED WITHOUT WRITTEN AUTHORIZATION BY WILLIAM P. HORN

SEAL

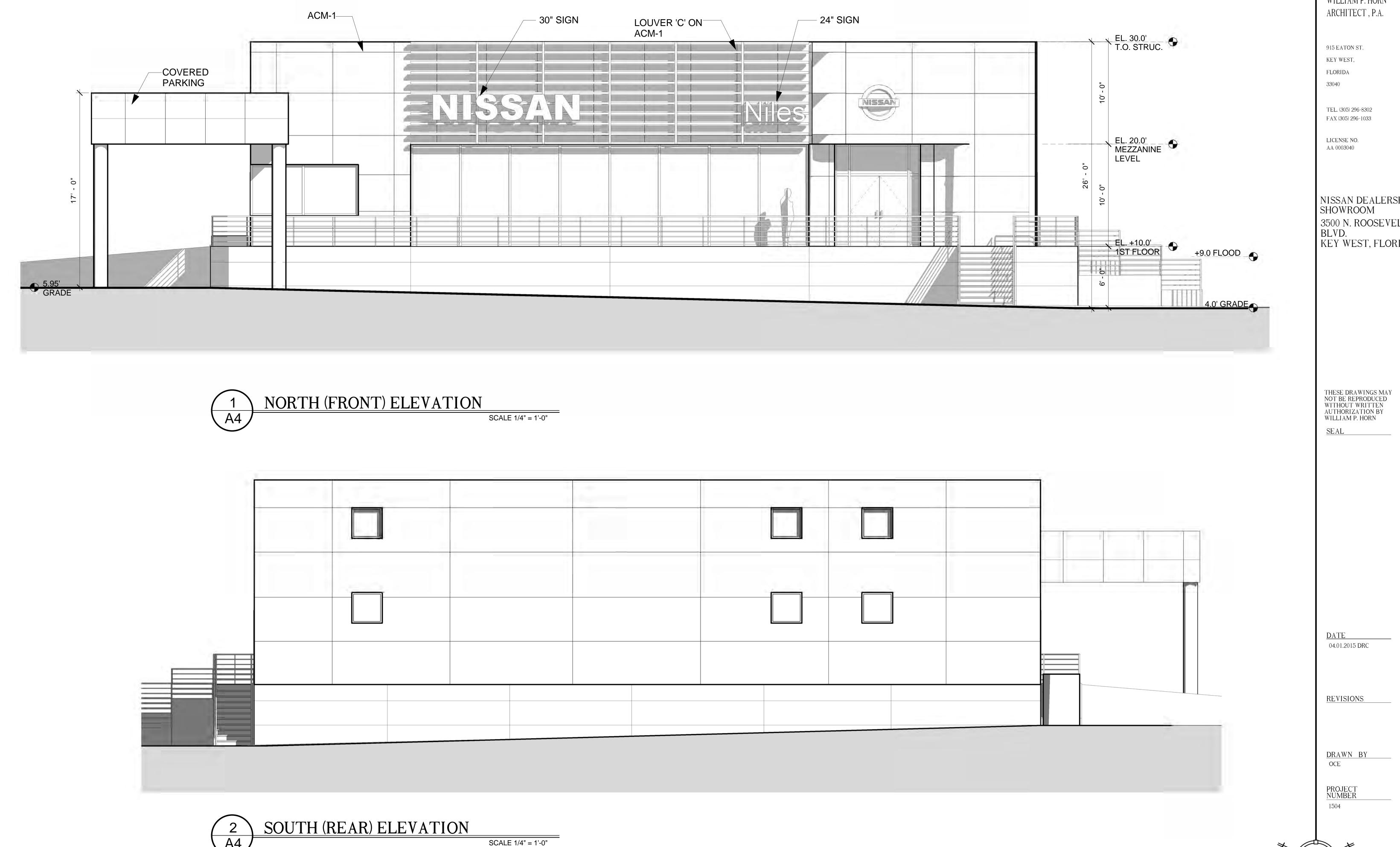
DATE 04.01.2015 DRC

REVISIONS

DRAWN BY OCE

> PROJECT NUMBER

1504

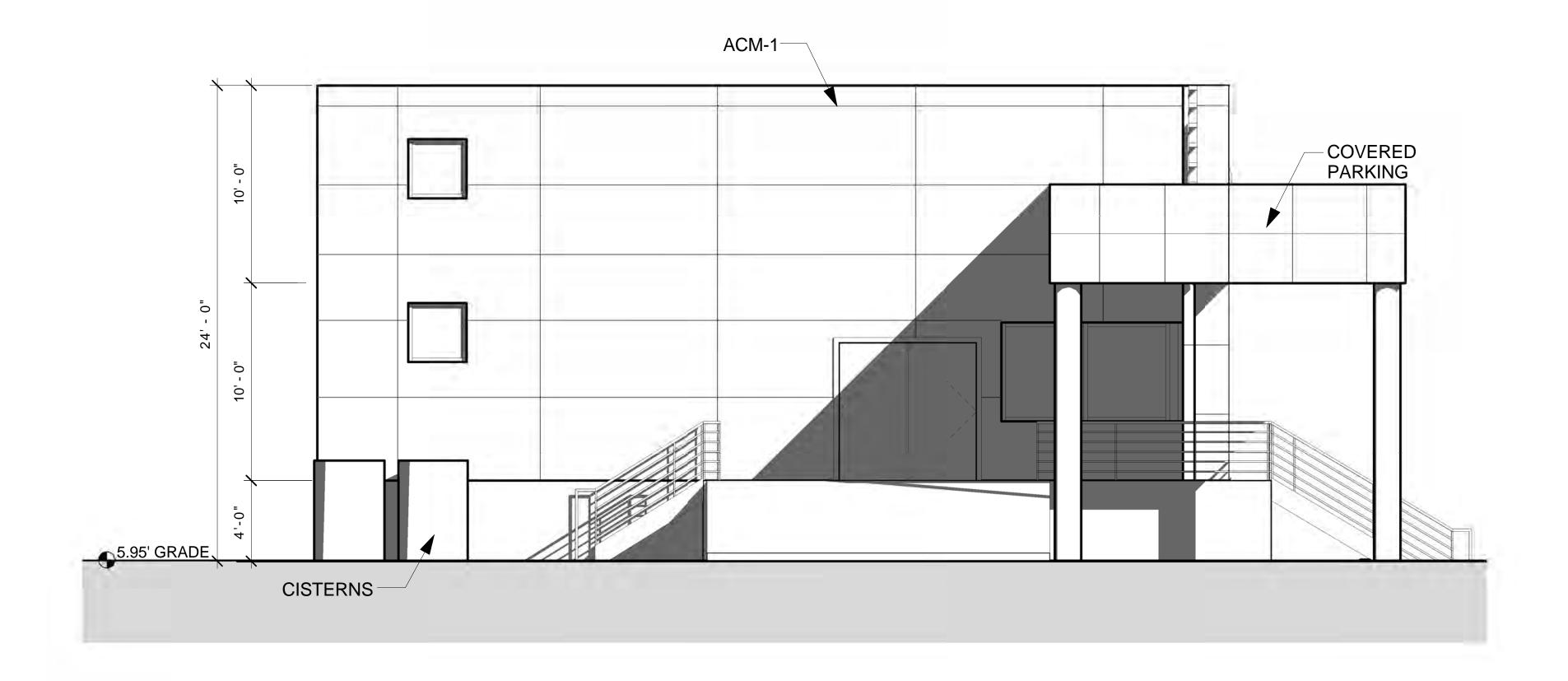


NISSAN DEALERSHIP SHOWROOM

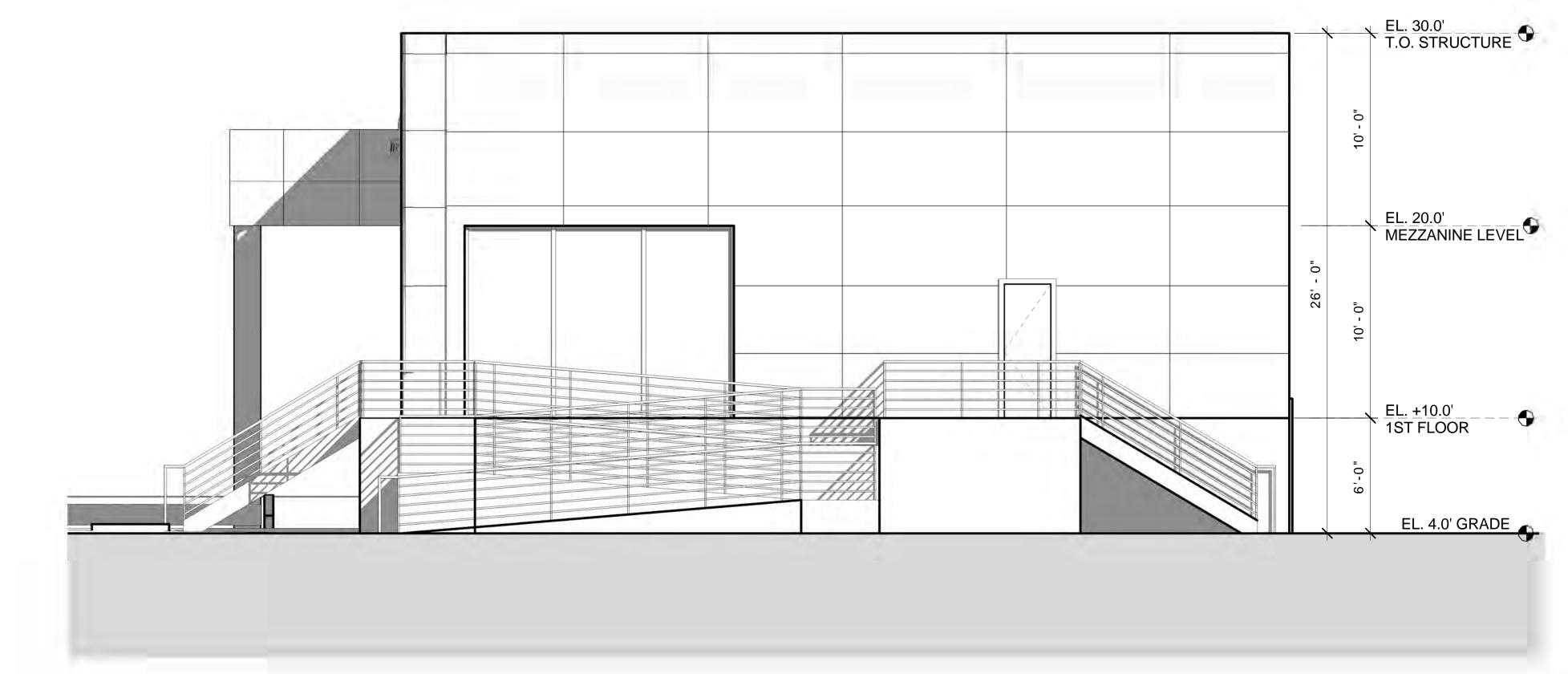
3500 N. ROOSEVELT BLVD. KEY WEST, FLORIDA

WILLIAM P. HORN

NISSAN DEALERSHIP SHOWROOM 3500 N. ROOSEVELT BLVD. KEY WEST, FLORIDA







SIDE (17TH STREET) ELEVATION

SCALE 1/4" = 1'-0"

WILLIAM P. HORN ARCHITECT , P.A.

915 EATON ST. KEY WEST, FLORIDA

33040

TEL. (305) 296-8302 FAX (305) 296-1033

> LICENSE NO. AA 0003040

NISSAN DEALERSHIP SHOWROOM 3500 N. ROOSEVELT BLVD. KEY WEST, FLORIDA

THESE DRAWINGS MAY
NOT BE REPRODUCED
WITHOUT WRITTEN
AUTHORIZATION BY
WILLIAM P. HORN

SEAL

DATE 04.01.2015 DRC

REVISIONS

DRAWN BY
OCE

PROJECT NUMBER

1504



FRONT RENDERING

N.T.S.

WILLIAM P. HORN ARCHITECT , P.A.

915 EATON ST. KEY WEST,

FLORIDA 33040

TEL. (305) 296-8302 FAX (305) 296-1033

LICENSE NO. AA 0003040

NEW NISSAN SHOWROOM NILES SALES AND SERVICE 3500 N. ROOSEVELT BLVD. KEY WEST, FL.

<u>SEAI</u>

THESE DRAWINGS MAY NOT BE REPRODUCED WITHOUT WRITTEN AUTHORIZATION BY WILLIAM P. HORN

DATE

04-01-15 DRC

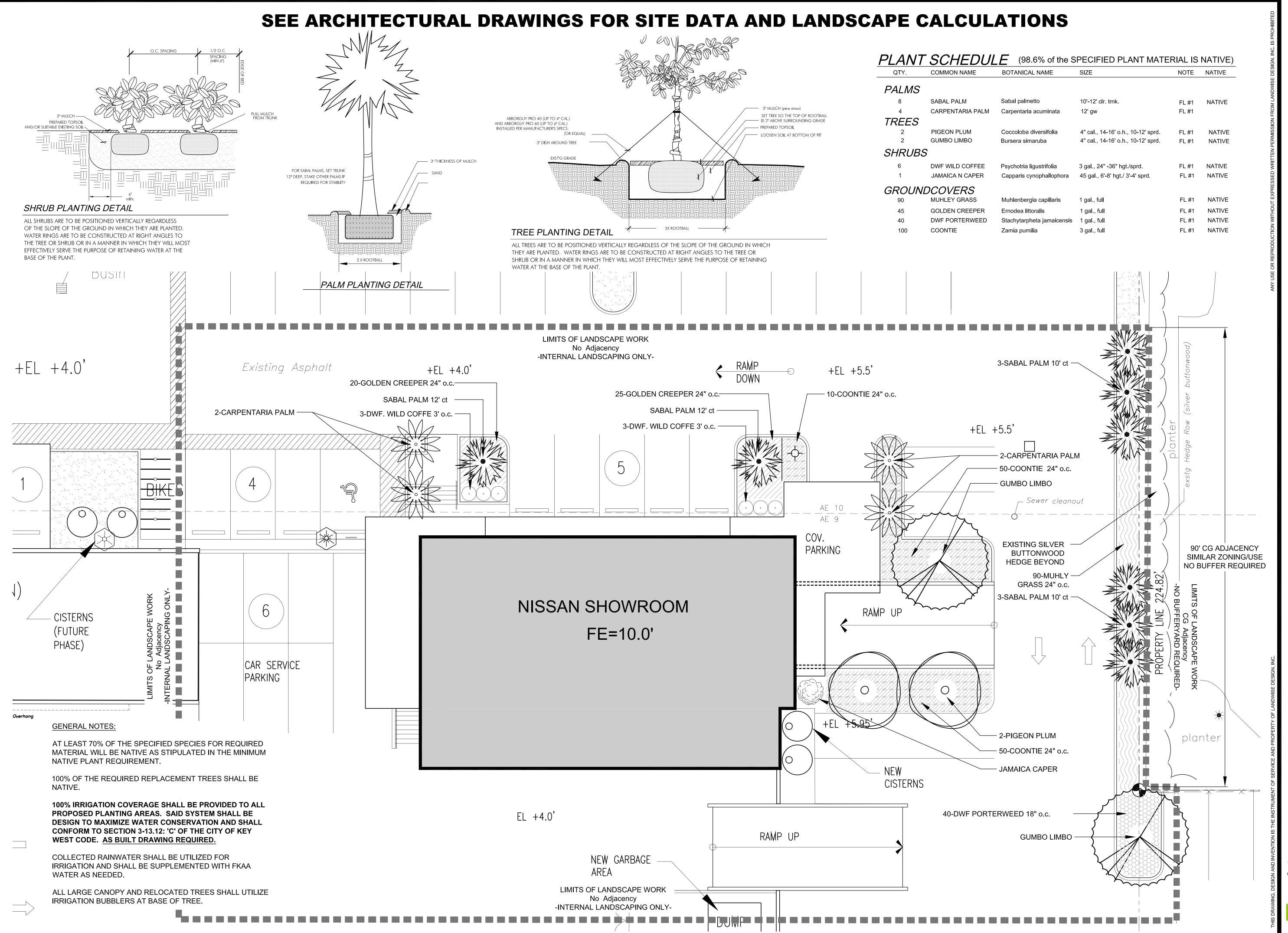
REVISIONS

DRAWN BY
BH
EMA

PROJECT NUMBER

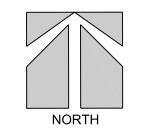
1504

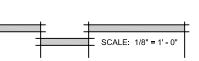
A-6



## **NILES NISSAN**

3500 NORTH ROOSEVELT BLVD. KEY WEST. FL 33040







ANDSCAPE PLAN

DATE 3.24.15

REV	ISIONS:				
No.	Date	Notes	S		
1.					
2.					
3.					
4.					
5.					
6.					
7.					

# **Construction Documents**

**DRC Submittal** 

SHEET NUMBER:

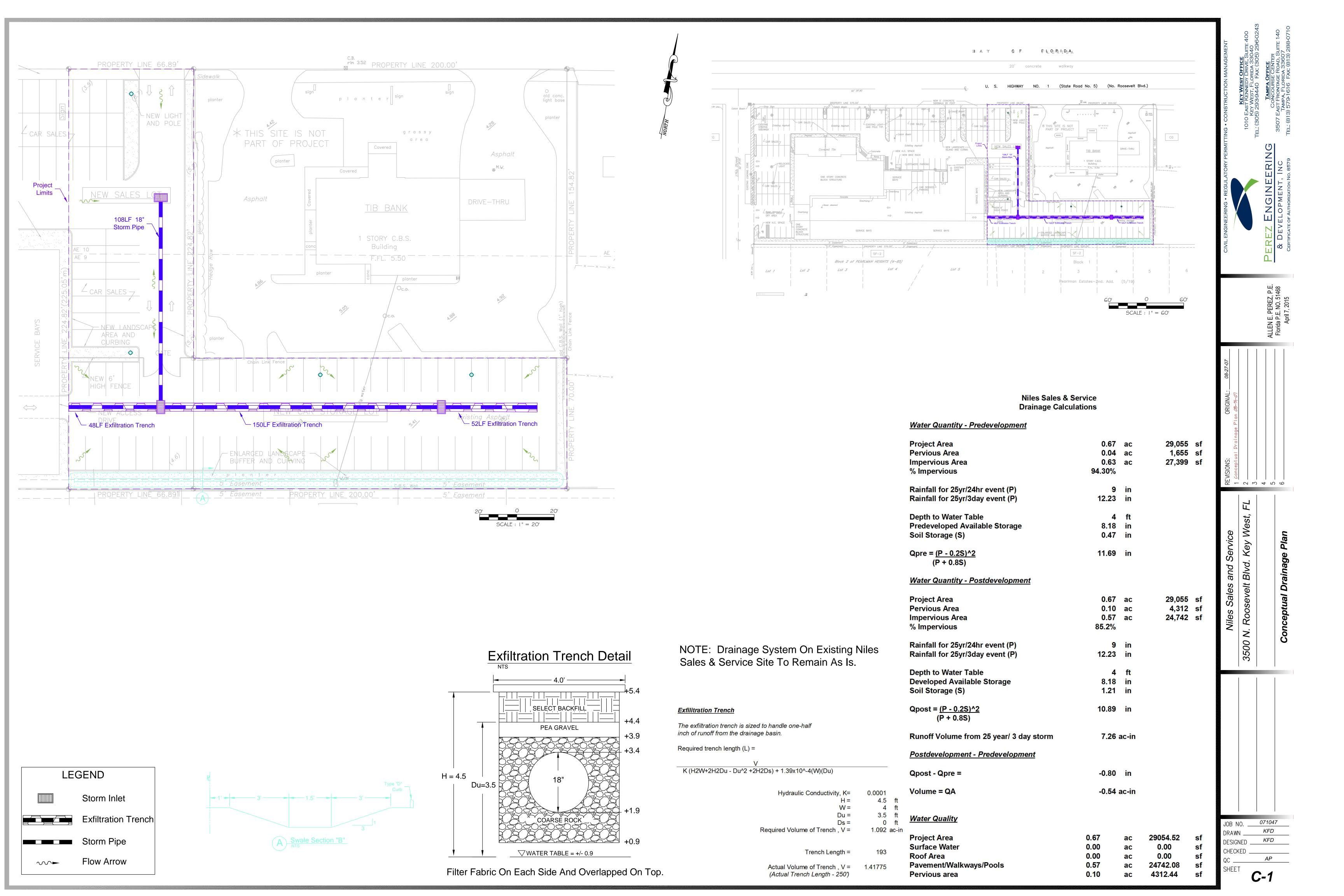
1\_1

JOB #: 14007 DRAWN BY: LBR

THIS DRAWING IS THE PROPERTY OF LANDWISE DESIGN, INC.
UNLESS OTHERWISE PROVIDED FOR BY CONTRACT, THE
CONTENTS OF THIS DRAWING ARE CONFIDENTIAL AND SHALL
NOT BE TRANSMITTED TO ANY OTHER PARTY EXCEPT AS
AGREED TO BY LANDWISE DESIGN, INC.

© Copyright 2015





#### **GENERAL NOTES**

- THE CONTRACTOR SHALL REVIEW ALL DRAWINGS AND SPECIFICATIONS AND ADVISE THE ENGINEER OF ANY CONFLICTS OF REPRESENTATION BETWEEN DRAWINGS AND/OR SPECIFICATIONS PRIOR TO COMMENCING WITH CONSTRUCTION.
- 2. THE CONTRACTOR SHALL FIELD-VERIFY EXISTING CONDITIONS PRIOR TO PERFORMING ANY WORK UNDER THIS CONTRACT AND NOTIFY THE ENGINEER IN WRITING OF ANY DIFFERENCES BEFORE COMMENCING WITH ANY CONSTRUCTION.
- HORIZONTAL COORDINATES ARE BASED ON FLORIDA STATE PLANE COORDINATE SYSTEM.
   VERTICAL ELEVATIONS ARE BASED ON NGVD 1929 DATUM.
- 4. THE LOCATIONS, SIZES, AND ELEVATIONS OF EXISTING UTILITIES AS SHOWN ARE APPROXIMATE. THE CONTRACTOR SHALL COORDINATE WITH THE ENGINEER TO OBTAIN ANY AVAILABLE RECORD DRAWINGS AND SHALL DETERMINE THE EXACT LOCATION AND ELEVATION IN THE FIELD. THE CONTRACTOR SHALL ANTICIPATE THAT SCANNING AND EXCAVATION USING LIGHT EQUIPMENT AND HAND METHODS WILL BE NECESSARY IN AREAS NEAR EXISTING UTILITIES AND STRUCTURES TO AVOID DAMAGING THESE FACILITIES. THE CONTRACTOR SHALL CONTACT BELLSOUTH, THE LOCAL TELEPHONE COMPANY AND COMCAST, THE LOCAL CABLE TV PROVIDER TO VERIFY THE LOCATION OF BURIED TELEPHONE AND CABLE TV UTILITIES. NONE HAVE BEEN INDICATED ON THE DRAWINGS. CALL 1-800-432-4770 BEFORE DIGGING OR TRENCHING OPERATIONS BEGIN. CONTRACTOR SHALL ALSO CONTACT KEYS ENERGY ENGINEERING OFFICE TO LOCATE SECONDARY ELECTRIC LINES.
- 5. THE CONTRACTOR SHALL DETERMINE THE EXACT LOCATION AND ELEVATION IN THE FIELD PRIOR TO INSTALLING ANY NEW WORK THAT CROSSES OR CONNECTS TO EXISTING UTILITY SYSTEMS. LOCATIONS OF NEW UTILITIES SHALL BE ADJUSTED IN A MANNER APPROVED BY THE ENGINEER TO AVOID CONFLICTS. DAMAGES TO UTILITIES RESULTING FROM THE CONTRACTOR'S OPERATIONS SHALL BE REPAIRED BY THE CONTRACTOR AT NO COST TO THE CLIENT.
- 6. ALL EXCAVATION, TRENCHING, SHEETING, SHORING AND BRACING SHALL BE INSTALLED AS REQUIRED IN ACCORDANCE WITH LOCAL, STATE, AND FEDERAL REGULATIONS, INCLUDING OSHA (29 CFR 1926).
- 7. ALL ITEMS INDICATED TO BE REMOVED OR DEMOLISHED SHALL BE REVIEWED WITH THE DEVELOPER TO DETERMINE IF THE ITEM IS TO BE PROPERTY OF THE CONTRACTOR. ALL ITMES SHALL BE REMOVED AND DISPOSED OF IN ACCORDANCE WITH ALL LOCAL, STATE, AND FEDERAL REGULATIONS, UNLESS OTHERWISE NOTED. NO SALVAGE VALUE IS EXPRESSED OR IMPLIED BY THESE CONTRACT DOCUMENTS FOR ANY ITEMS TO BE REMOVED OR DEMOLISHED.
- 8. THE CONTRACTOR SHALL BE RESPONSIBLE FOR THE SECURITY OF THE CONTRACTOR'S EQUIPMENT, MATERIALS, AND PERSONNEL, AND SHALL PROVIDE ADEQUATE BARRIERS TO PREVENT RISK TO OTHERS FROM THE CONTRACTOR'S ACTIVITIES.
- 9. WHERE ACTUAL DIMENSIONS AND SIZES ARE PROVIDED IN THE DRAWINGS, THEY SHALL TAKE PRECEDENCE OVER SCALED DIMENSIONS. LARGE SCALE DRAWINGS SHALL TAKE PRECEDENCE OVER SMALL SCALE DRAWINGS.
- 10. THE CONTRACTOR SHALL SEQUENCE HIS OPERATIONS SUCH THAT ORANGE MESH SAFETY FENCING IS PROVIDED ALONG ALL AREAS BEING TRENCHED AND NO TRENCH IS LEFT OPEN AT THE END OF THE WORK DAY.
- 11. NO CONNECTIONS FOR THE PURPOSE OF OBTAINING WATER SUPPLY DURING CONSTRUCTION SHALL BE MADE TO ANY FIRE HYDRANT OR BLOW-OFF STRUCTURE WITH OUT FIRST OBTAINING A CONSTRUCTION METER FROM THE FLORIDA KEYS AQUEDUCT AUTHORITY.
- 12. IF UNSATISFACTORY MATERIAL FOR ADEQUATE BEARING IS ENCOUNTERED AT THE NORMAL SUBGRADE, THE UNSATISFACTORY MATERIAL SHALL BE REMOVED AND REPLACED WITH SUITABLE FOUNDATION STABILIZATION MATERIAL AS SPECIFIED.
- 13. IN GENERAL, EXISTING STRUCTURES AND UTILITIES ARE NOTED AS EXISTING AND/OR SHOWN IN LIGHT LINE WEIGHT. NEW CONSTRUCTION IS SHOWN IN HEAVY LINE WEIGHT
- 14. ALL FIELD LAYOUT AND SURVEYING FOR CONSTRUCTION OF THIS PROJECT SHALL BE PROVIDED BY THE CONTRACTOR AT HIS EXPENSE, UNDER THE DIRECTION OF A FLORIDA LICENSED PROFESSIONAL LAND SURVEYOR.

#### **NEW CONSTRUCTION NOTES**

- IT IS THE CONTRACTOR'S RESPONSIBILITY DURING CONSTRUCTION OF NEW UTILITIES TO ANTICIPATE AND PLAN FOR CROSSINGS OF NEW AND EXISTING UTILITIES AND SUBSURFACE FEATURES. UTILITY LINES SHALL HAVE PRIORITIES AS FOLLOWS:

   A. GRAVITY SANITARY SEWER LINES SHALL BE CONSTRUCTED TO GRADES AS
  - INDICATED.

    B. ANY GRAVITY UTILITY DISCOVERED TO CONFLICT WITH GRADES FOR NEW SANITARY SEWER LINES SHALL BE IMMEDIATELY BROUGHT TO THE ATTENTION OF THE ENGINEER WITH POSSIBLE SOLUTIONS FOR HORIZONTAL AND VERTICAL
  - ADJUSTMENT.

    C. POTABLE WATER LINES, ELECTRICAL, COMMUNICATION, AND CABLE TV DISTRIBUTIONS WILL REQUIRE RELOCATION AS NECESSARY TO ACCOMMODATE NEW SANITARY SEWER LINES. THE CONTRACTOR SHALL DETERMINE, PRIOR TO INSTALLATION, THE METHOD BY WHICH THESE LINES SHALL BE REROUTED ABOVE OR BELOW NEW SANITARY SEWER LINES. THE CONTRACTOR SHALL REFER TO THE CONSTRUCTION DRAWINGS AND SPECIFICATIONS FOR SEPARATION REQUIREMENTS BETWEEN INDIVIDUAL UTILITY LINES, BOTH HORIZONTALLY AND THE CONTRACTOR SHALL INCLUDE IN THE VERTICALLY, AND SPECIAL TREATMENT REQUIREMENTS. BID PRICE ANY SPECIAL TREATMENT REQUIRED FOR UTILITY INSTALLATION, INCLUDING ADJUSTMENTS OF EXISTING UTILITIES.
- 2. THE CONTRACTOR SHALL ASSUME ADJUSTMENTS OF EXISTING UTILITIES WILL BE REQUIRED AT ALL UTILITY CROSSINGS SHOWN ON THE DRAWINGS, INCLUDING ALL UTILITIES OF UNKNOWN DEPTH INDICATED IN THE PROFILES. THIS INCLUDES LABOR, EQUIPMENT, AND MATERIALS, INCLUDING FITTINGS AND APPURTENANCES.
- 3. NEW SLABS SHALL BE GRADED TO POSITIVELY DRAIN WITHOUT ANY STORMWATER PONDING.
- 4. PROVIDE CONTRACTION JOINTS AT 12' O,C. MAX. JOINT PATTERNS IN PAVEMENTS AND SIDEWALKS SHALL BE GENERALLY SQUARE. AT CURBS PROVIDE FULL DEPTH EXPANSION JOINTS AT 100 FT. O.C. MAX, AND AT LOCATIONS WHERE STRAIGHT CURB RUNS CHAGE DIRECTIONS. AT SIDEWALKS PROVIDE WEAKENED PLANE CONTRACTION JOINTS NOT MORE THAN 5'=0" MAX. AND EXPANSION JOINTS AT 20-FT. O.C. MAX (TOOL ALL EDGES). INSTALL SELF-LEVELING SEALENT AT ALL ISOLATION/ EXPANSION JOINTS.

#### **EROSION CONTROL NOTES**

- 1. EROSION, SEDIMENT, AND TURBIDITY CONTROL MEASURES SHALL BE PROVIDED THROUGHOUT CONSTRUCTION. THE CONTRACTOR IS RESPONSIBLE FOR MAINTAINING AND REPAIRING ALL SLOPES AND SURFACES THROUGHOUT CONSTRUCTION AND UNTIL A STABLE SURFACE CONDITION EXISTS. THE CONTRACTOR SHALL MINIMIZE THE EXPOSED AREA AT ANY POINT DURING CONSTRUCTION AS MUCH AS PRACTICAL.
- 2. FILTER FABRIC SILT FENCE SHALL BE IN CONFORMANCE WITH SECTION 985, FDOT SPECIFICATION
- 3. CONTRACTOR SHALL INSTALL EROSION CONTROLS NOTED ON DRAWINGS AND APPLICABLE PERMITS, EROSION CONTROLS SHALL BE MAINTAINED UNTIL A PERMANENT STAND OF GRASS IS PLANTED ONSITE.
- 4. BALED HAY OR STRAW BARRIERS SHALL BE CONSTRUCTED AND MAINTAINED IN CONFORMANCE WITH FDOT INDEX NO. 103.
- SILT FENCE LOCATIONS SHOWN HEREON ARE FOR CLARITY ONLY AND SHOULD BE CONSTRUCTED WITHIN PROPERTY LINES.
- 6. PROVIDE EROSION CONTROL MEASURES CONSISTING OF STAKED SILT FENCES AND HAY BALES ALONG THE PROPOSED LIMITS OF CONSTRUCTION AS INDICATED ON THE DRAWINGS. PROVIDE ADDITIONAL MEASURES AS NECESSARY TO AVOID ADVERSE IMPACTS TO JURISDICTIONAL AREAS (WETLANDS OR WATER BODIES) AND OFF-SITE LANDS AND WATERBODIES. MAINTAIN THESE MEASURED DAILY UNTIL CONSTRUCTION ACCEPTANCE BY THE OWNER AND THEN REMOVE AND LEGALLY DISPOSE OF SAID MEASURES.
- 7. EROSION CONTROL SHALL MAINTAINED WITHIN CONSTRUCTION AREA BY QUICKLY STABILIZING DISTURBED AREA TO PREVENT THE RELEASE OF SEDIMENT. THIS SHALL BE ACCOMPLISHED USING GRASS COVER, HAY BALES AND OTHER MEANS ACCEPTABLE TO OWNER, ENGINEER AND REGULATORY AGENCIES.
- 8. DURING CONSTRUCTION, THE CONTRACTOR SHALL, AT THE REQUEST OF THE OWNER OR AS NECESSARY MODIFY, RELOCATE THE ENVIRO-FENCE AND/OR SILT FENCE TO ALLOW FOR ACCESS AND TO COMPLETE CONSTRUCTION. IT IS THE CONTRACTOR'S RESPONSIBILITY TO MAINTAIN ADEQUATE EROSION CONTROL AT ALL TIMES.
- 9. DURING CONSTRUCTION, THE CONTRACTOR WILL PROVIDE TEMPORARY SEEDING AND MULCHING FOR AREA THAT HAVE BEEN CLEARED AND NOT REWORKED WITHIN 7 CALENDAR DAYS DURING THE WET SEASON (APRIL THROUGH SEPTEMBER AND 14 CALENDAR DAYS DURING THE DRY SEASON (OCTOBER THROUGH MARCH). ALSO, ALL SIDE SLOPES SHALL BE SODDED OR SEEDED AND MULCHED WITHIN 7 DAYS DURING WET SEASON AND 14 DAYS DURING THE DRY SEASON.
- 10. ALL SURFACE WATER DISCHARGE FROM SITE, INCLUDING DEWATERING DISCHARGE SHALL MEET STATE WATER QUALITY STANDARDS (LESS THAN 29 NTU ABOVE BACKGROUND) PRIOR TO REACHING ANY WATERS OF THE STATE INCLUDING WETLAND.
- 11. IN THE EVENT THAT THE EROSION PREVENTION AND CONTROL DEVICES SHOWN IN THESE PLANS PROVE NOT TO BE EFFECTIVE. ALTERNATE METHODS FOR MAINTAINING STATE WATER QUALITY STANDARDS FOR DISCHARGE FROM THE CONSTRUCTION SITE WILL BE REQUIRED. ANY ALTERNATE EROSION PREVENTION AND CONTROL DEVICES MUST BE APPROVED BY MONROE COUNTY AND SFWMD COMPLIANCE PERSONNEL PRIOR TO PLACEMENT.

#### **LEGEND**

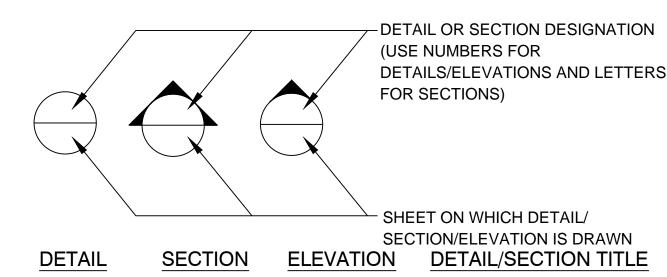
#### GENERAL

TL 1500 TAX LOT NUMBER

(5) KEY NOTE MARKER

9 (ON SITE PLAN) # OF PARKING SPACES

CONTRACTOR'S SURVEY REFERENCE



DETAIL REFERENCE BUBBLE

DETAIL TITLE BUBBLE SINGLE REFERENCE 3 SAMPLE DETAIL SCALE: NTS

BUBBLE SYMBOLS

REZ ENGINEERIN

ALLEN E. PEREZ, P.E. Florida P.E. NO. 51468 June 23. 2011

3500 N. ROOSEVELT BLVD KEY WEST, FL 33040

JOB NO. 111012

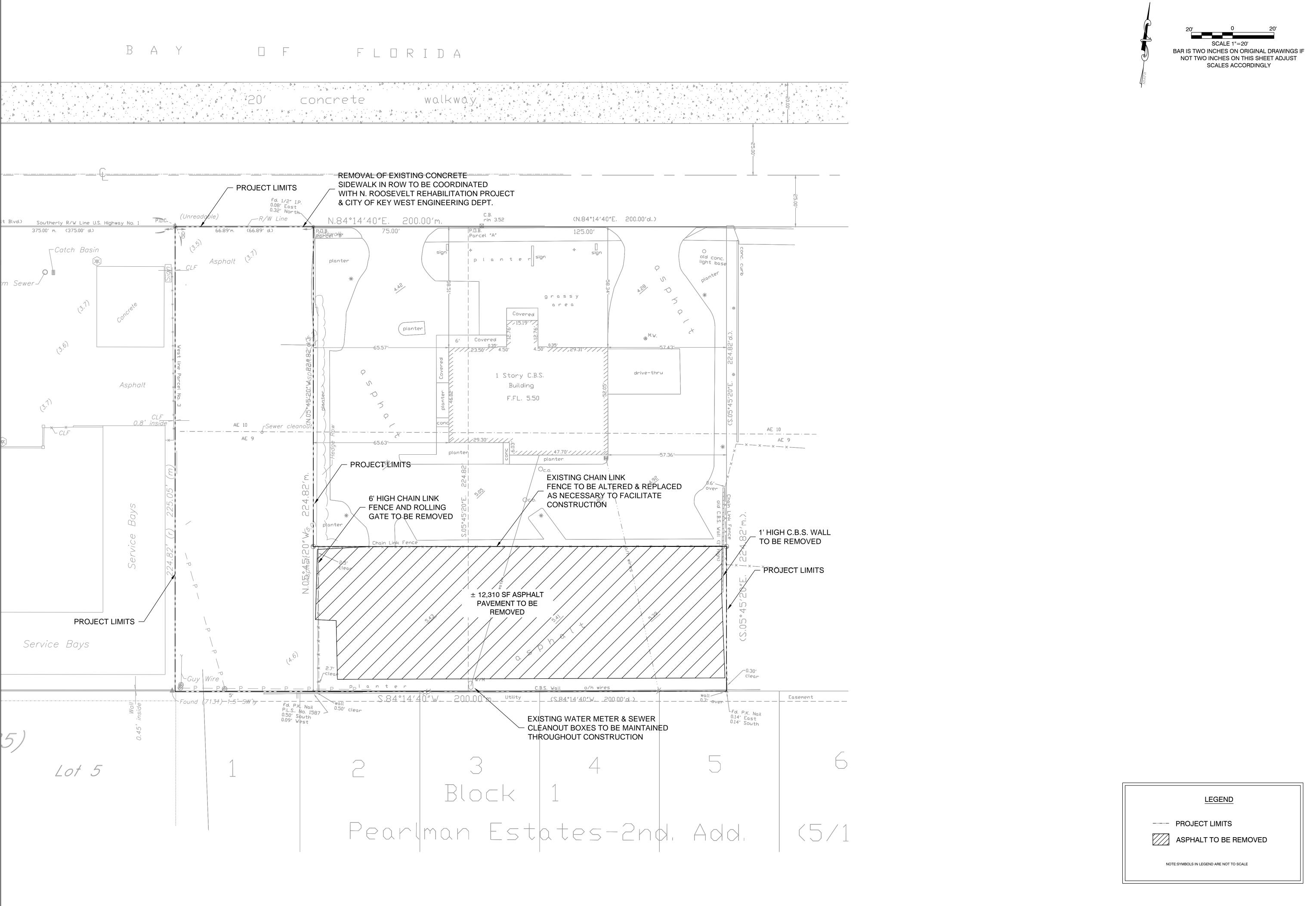
DRAWN RTM

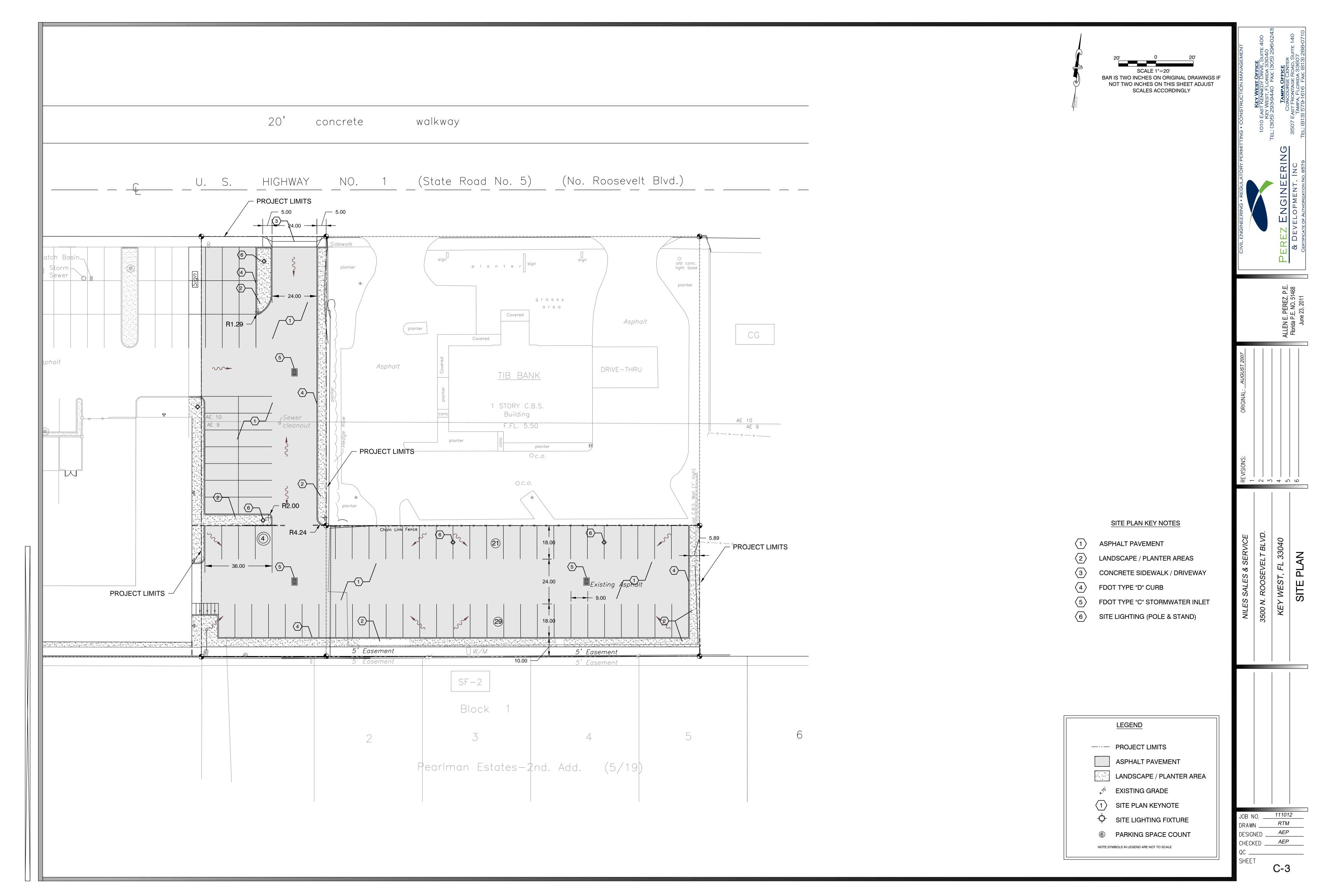
DESIGNED AEP

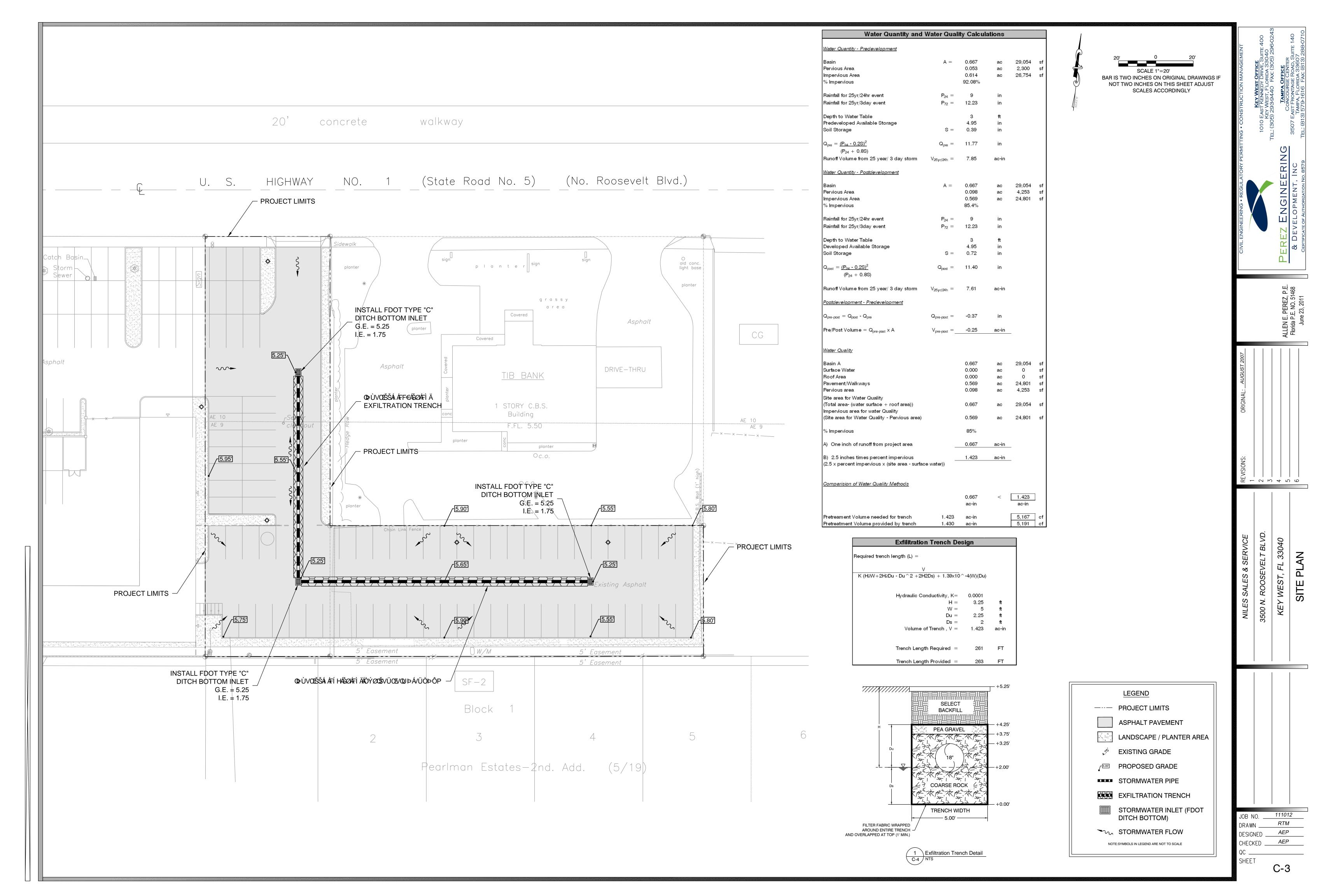
CHECKED AEP

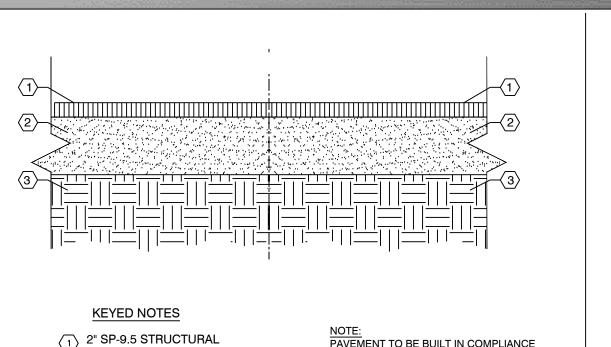
QC \_\_\_\_\_ SHEET

C-1









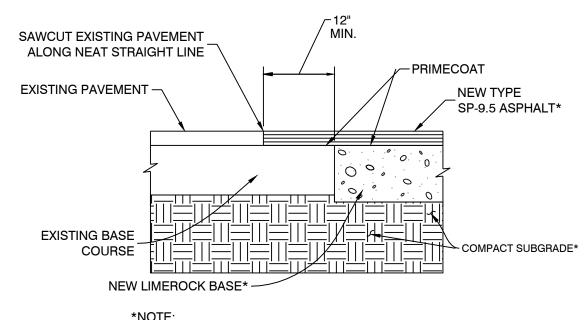
2" SP-9.5 STRUCTURAL
COURSE OVER PRIME COAT
(2) 6" MIN LIMEROCK BASECOURSE

COMPACTED TO 98% ASTM D-1557

NOTE:
PAVEMENT TO BE BUILT IN COMPLIANCE
WITH FDOT STANDARDS AND
SPECIFICATIONS.

8" SUBGRADE COMPACTED TO 95% OF ASTM D-1557.

1 Asphalt Pavement Detail C-5 NTS



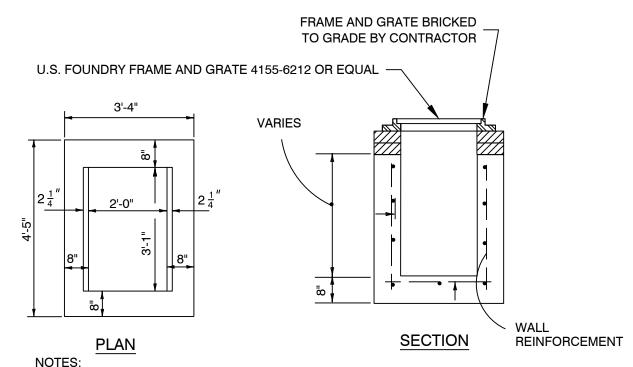
\*NOTE:

FOR MATERIAL DEPTHS AND TESTING REQUIREMENTS OF
NEW ASPHALT CONSTRUCTION, PLEASE REFER TO CIVIL
DETAIL # 1, SHEET C-7

Pavement Connection to Existing Surface

C-5

NTS




1. CONCRETE SHALL BE 4000 PSI AT 28 DAYS, TYPE II CEMENT

2. ALL REINFORCEMENT MAY BE WELDED WIRE AS PER ASTM C-478, #4 @ 12" O.C.E.W.

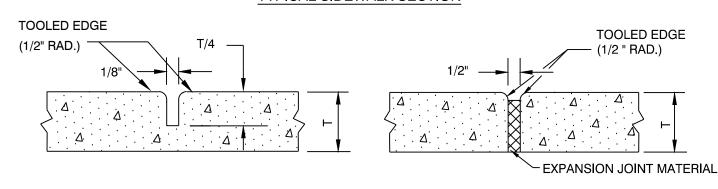
3. FRAME AND GRATE BRICKED TO GRADE BY CONTRACTOR.

4. BOTTOM INLETS SHALL BE USP PRODUCT NO. 3-3 OR EQUAL. 5. STRUCTURES TO BE SET ON COARSE AGGREGATE BEDDING

3 Type "C" Ditch Bottom Inlet
C-5 NTS



#### TYPICAL SIDEWALK SECTION



CONTRACTION JOINT


NOTES:

 PROVIDE EXPANSION JOINTS WHERE NEW SIDEWALKS ABUT STRUCTURES AND CONTRACTION JOINTS AT INTERVALS EQUAL TO SIDEWALK WIDTH.

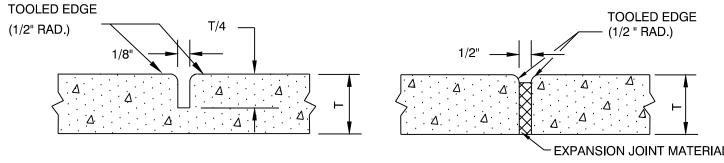
**EXPANSION JOINT** 

2. REPLACE CONCRETE SIDEWALKS AT SCORED JOINTS TO AVOID A PATCHED APPEARANCE. PROVIDE A 2" LEVELING COURSE BENEATH NEW SIDEWALK





## TYPICAL CONCRETE SECTION



## CONTRACTION JOINT

**EXPANSION JOINT** 

 MATERIALS AND CONSTRUCTION SHALL CONFORM TO THE REQUIREMENTS OF SECTION 350 OF FDOT SPECIFICATIONS.

 BASE MATERIAL: 8" CRUSHED LIMEROCK WITH A MIN. LBR OF 100 COMPACTED TO 98% OF THE MODIFIED PROCTOR MAX. DRY

 SUB-BASE: 12" STABILIZED WITH A MIN. LBR 40 COMPACTED TO 95% OF THE MODIFIED PROCTOR MAX. DRY DENSITY.

5

6" Concrete Pavement Detail

 $\left(\begin{array}{c} 3 \\ C_{-5} \end{array}\right)$  NT

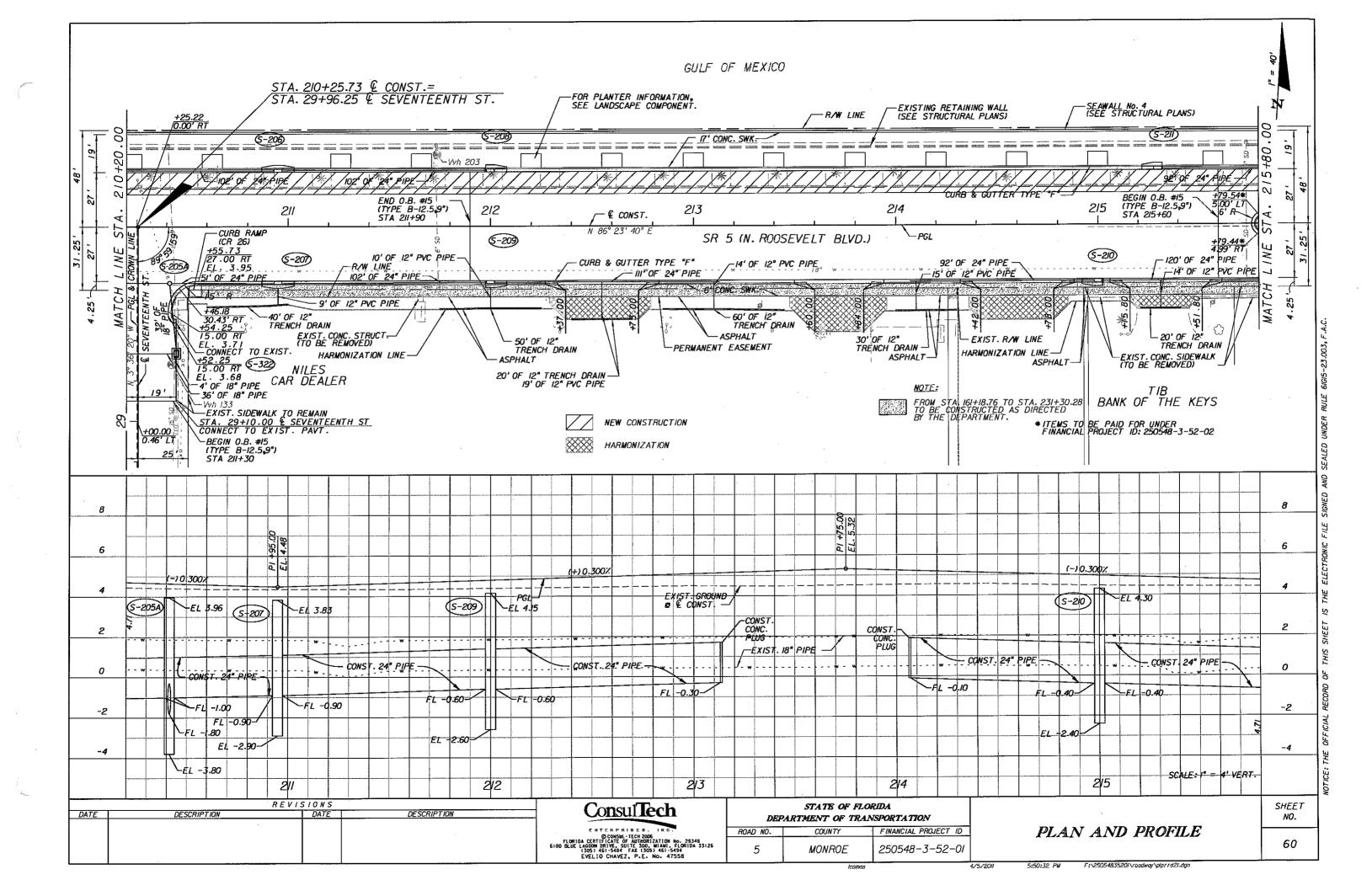
111012 RTM

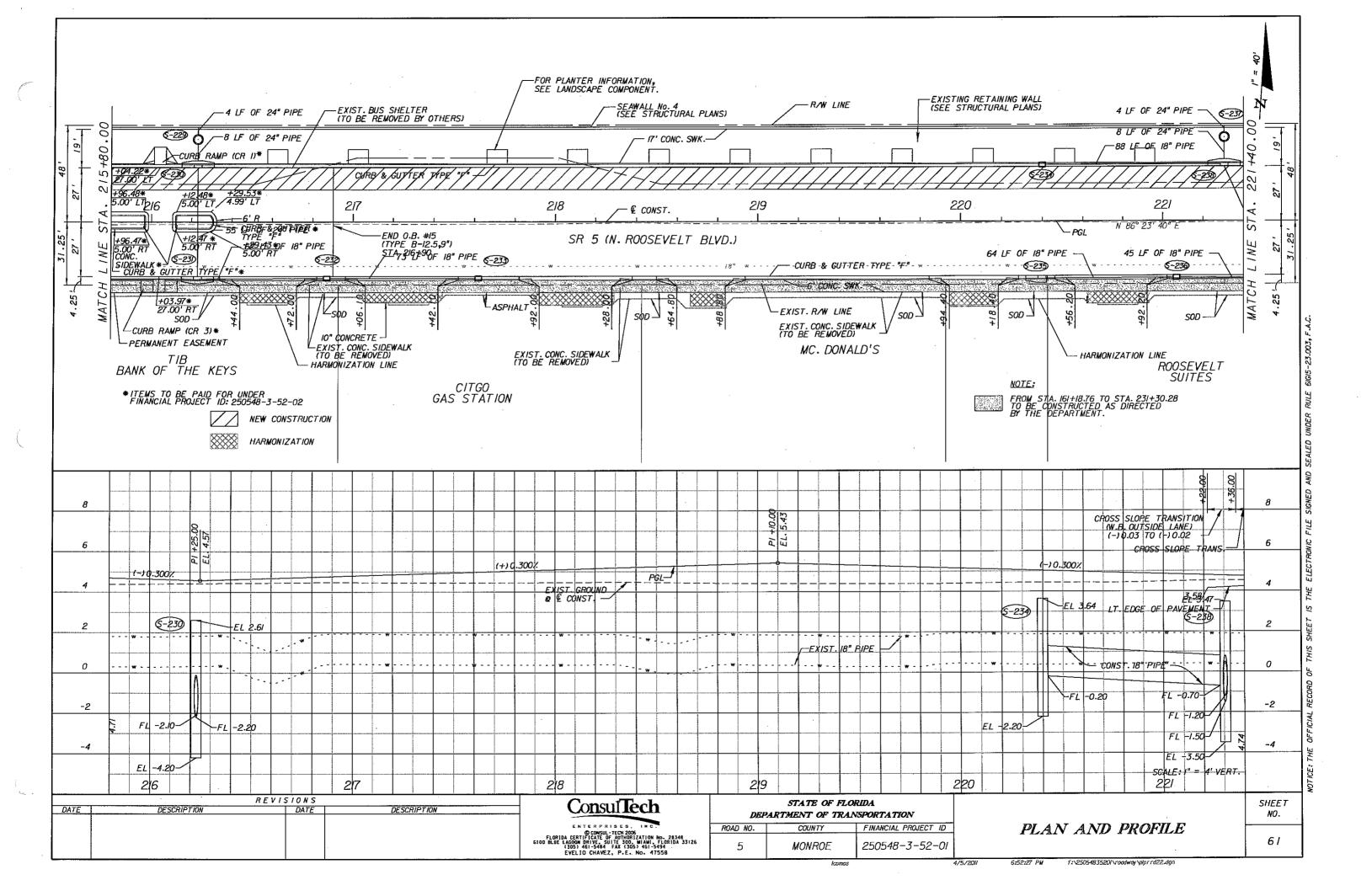
1 1 2 2 3 3 5 5 5 6


DESIGNED \_\_\_\_
CHECKED \_\_\_\_
QC \_\_\_\_
SHEET

DRAWN \_

C-









Key West (305) 292-3420 Marathon (305) 289-2550 Plantation Key (305) 852-7130

**Property Record Card -**

Website tested on IE8,

Maps are now launching the new map application version flash 10.3 or higher

Alternate Key: 1065480 Parcel ID: 00064960-000000

#### **Ownership Details**

Mailing Address:

NILES SALES AND SERVICE INC 3500 N ROOSEVELT BLVD KEY WEST, FL 33040-4295

#### **Property Details**

PC Code: 37 - AUTO DEALERS - NEW & USED

Millage <sub>10KW</sub> Group: Affordable No Housing: Section-

Township- 34-67-25

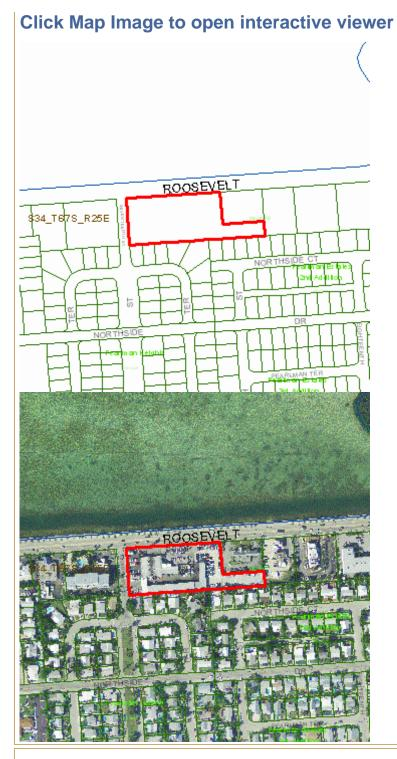
Range:

**Property** Location: 3500 N ROOSEVELT BLVD KEY WEST

Legal PT KW NO 4 A PARCEL OF LAND LYING S OF NORTH ROOSEVELT BOULEVARD AND PT PARCEL 3 KW 2 Description: SHEETS PB4-69 OR139-44/45 OR194-526/527 OR356-343/344 OR658-835/836 OR873-2054 OR997-1513/1514 OR1043-1035/1036 OR1113-1150/1151-C OR1113-1152Q/C OR1128-569 OR1161-231 OR1584-330/331Q/C

OR1589-1564/65Q/C OR1670-1737/38 OR1670-1739/40 OR1798-2040/42 OR2150-1577D/C OR2163-2258/59 OR2163-2264/65 OR2186-1106/07AFF OR2186-1110/12 OR2186-1113/15Q/C OR2282-657/658 OR2282-

665/670(AGREE) OR2410-2157/58



#### **Land Details**

Land Use Code	Frontage	Depth	Land Area
100H - COMMERCIAL HIGHWAY			112,063.60 SF

#### **Building Summary**

Number of Buildings: 1 Number of Commercial Buildings: 1 Total Living Area: 8245 Year Built: 1960

#### **Building 1 Details**

Building Type
Effective Age 15
Year Built 1960
Functional Obs 0

Condition G Perimeter 564 Special Arch 0 Economic Obs 0 Quality Grade 450 Depreciation % 19 Grnd Floor Area 8,245

Inclusions:

Roof Type Heat 1 Heat Src 1 Roof Cover Heat 2 Heat Src 2 Foundation Bedrooms 0

**Extra Features:** 

2 Fix Bath 6
3 Fix Bath 0
4 Fix Bath 0
5 Fix Bath 0
6 Fix Bath 0
7 Fix Bath 0
Extra Fix 6

 Vacuum
 0

 Garbage Disposal
 0

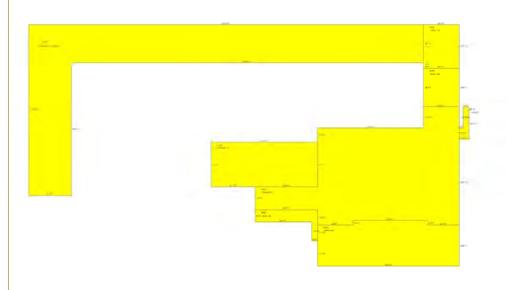
 Compactor
 0

 Security
 0

 Intercom
 0

 Fireplaces
 0

 Dishwasher
 0



#### Sections:

Nbr	Туре	Ext Wall	# Stories	Year Built	Attic A/C	Basement %	Finished Basement %	Area
1	FLA		1	1991				7,495
2	OPX		1	1991				2,959
3	OPU		1	1991				404
4	CPF		1	1991				2,250
5	OPU		1	1991				112
6	OPF		1	1991				650

7	FLA	1	1991	750
8	CPF	1	1991	9,954

#### Interior Finish:

Section Nbr	Interior Finish Nbr	Туре	Area %	Sprinkler	A/C
	5620	OFF BLDG-1 STY-B	75	N	Υ
	5621	WAREHOUSE/MARINA C	25	N	Ν
	5627	OFF BLDG-1 STY-B	100	N	Υ

#### **Exterior Wall:**

Interior Finish Nbr	Туре	Area %
1546	C.B.S.	100

#### **Misc Improvement Details**

Nbr	Туре	# Units	Length	Width	Year Built	Roll Year	Grade	Life
1	AP2:ASPHALT PAVING	58,535 SF	0	0	1969	1970	2	25
2	FN2:FENCES	679 SF	97	7	1969	1970	4	30
3	PT3:PATIO	364 SF	91	4	1994	1995	2	50
4	CL2:CH LINK FENCE	304 SF	76	4	1979	1980	1	30
5	CL2:CH LINK FENCE	135 SF	15	9	1979	1980	1	30
6	FN2:FENCES	1,875 SF	375	5	1967	1968	4	30
7	RW2:RETAINING WALL	200 SF	100	2	2003	2004	3	50
8	PT5:TILE PATIO	36 SF	9	4	2003	2004	3	50

#### **Appraiser Notes**

PER OR2593-819 Q/C 1628 SQ FT TO FDOT

FOR THE 2007 TAX ROLL RE 66050 AK 1068896 HAS BEEN COMBINED WITH THIS PARCEL AND ALSO THE 13,845 SQ FT PARCEL OF LAND WHICH WAS PURCHASED FROM TIB BANK FOR \$500,000 (WHICH CAME OUT OF RE 6606 AK 1068900 AND RE 6607 AK 1068918) HAS BEEN COMBINED WITH THIS PARCEL, DONE PER UNITY OF TITLE FILED IN OR2282-665/670

#### **Building Permits**

Bldg	Number	Date Issued	Date Completed	Amount	Description	Notes
1	12-0892	05/11/2012		10,288	Commercial	INSTALL 1-5 TON A/C SYSTEM W/ 10 DROPS & RELOCATE 3-5 TON CONDENSERS
1	12-0924	05/10/2012		27,000	Commercial	RENOVATION AS PER ATTACHED PLANS.
1	11-2200	09/15/2011		75,000	Commercial	REPAINT/STRIPE EXISTING/NEW ASPHALT. APPLY NEW ASPHALT TO APPROX. 10,000 S.F. INSTALL NEW CONRETE CURBS/PLATERS FOR LANDSCAPING. INSTALL NEW DRAINAGE SYSTEM ACCORDING TO SPECIFICATIONS ON PLANS.
1	11-2200	01/28/2013		75,000	Commercial	CLARIFICATION OF FRAMING ROOF HATCHES AND VENTS
1	12-0925	10/29/2012		136,915	Commercial	

						REVISION #1 - REMOVE 1600 SQ FT OF V-CRIMP ROOFING & SHEATHING AND REPLACE WITH NEW SHEATHING
1	12-0925	05/10/2012		133,915	Commercial	INSTALL 16,765 OF GAF TPO MEMBRANE ROOFING OVER TAPERED INSULATION
1	12-0923	05/10/2012		8,800	Commercial	ROUGH & TRIM 2 ADA RESTROOMS, REDUCE EXISTING WK, DROP 10 LAVS & WALL HUNG LAV. REPLACE EXISTING ROOF DRAINS 2-W CLOSETS ADA 1-W/ CLOSET REG. REPLACE 2-WALL HUNG LAV ADA 1-DROP IN LAV 2-ROOF DRAINS
1	12-922	05/10/2012		240,390	Commercial	CHANGE OF CONTRACTOR FROM NICK REEB CONSTRUCTION TO GARY THE CARPENTER* EXTERIOR/INTERIOR RENOVATION ACCORDING TO PLANS DATED 09/30/11. RENOVATIONS NILES SALES AND SERVICE BY ENGINEER/ARCHITECT WILLIAM P HORN
1	10-2869	08/27/2010		1,275	Commercial	INSTALL NEW CANVAS AWNING TO REPLACE EXISTING AWNING APPROX. 150 SQ FT AT FRONT OF BUILDING
1	10-2658	08/09/2010		2,200	Commercial	NEW PANELS FOR EXISTING SIGN PANE. REPLACE WITH CLIENTS NEW FACES, SIZE 225 SQ/FT, "NILES SALES & SERVICE".
1	10-0712	03/17/2010		1,000	Commercial	INSTALL BLOCKING IN GROUND ANCHOR EIGHT (8) FOR MOBILE STORAGE 24' X 8' ONLY
1	10-2134	07/02/2010		6,500	Commercial	1600 SQ/FT 16 SQS. GLASS FELT ROOF SYSTEM WITH ALUM. COATING
1	11-3009	08/18/2011		2,000	Commercial	INSTALL 2-40A 240V DISCONNECTORS FOR FUTURE BATTERY CHARGERS
1	11-4073	11/07/2011		8,000	Commercial	SITE LIGHT ONLY THERE ARE ELEVEN (11) LIGHTS ON SHEETS A-Z AND FIVE (5) LIGHTS ON SHEET E-1 AS PER PLANS.
1	11-2200	09/15/2011		75,000	Commercial	REPAINT/STRIPE EXISTING/NEW ASPHALT. APPLY NEW ASPHALT TO APPROX. 10,000 S.F. INSTALL NEW CONCRETE CURBS/PLATERS FOR LANDSCAPING. INSTALL NEW PARKING LOT LIGHTS. INSTALL NEW DRAINAGE SYSTEM ACCORDING TO SPECIFICATIONS ON PLANS.
1	12-0922	04/08/2013		140,390	Commercial	CLARIFICATION TO ENTRY TOWER BASE ONLY.
1	12-0922	04/30/2013		140,390	Commercial	#3 - CLARIFICATION OF ENGINEERING OF ACM PANELS ONLY
1	15-0239	01/28/2015		18,500	Commercial	REMOVE EXISTING BUILT UP ROOFING ON SERVICE AREA AND REPLACE WITH 60 SQ OF POLYGLASS SELF ADHEARING ROOF SYSTEM.
1	B941476	05/01/1994	11/01/1994	2,000	Commercial	RE-PAINT SERVICE BAYS
1	B952218	07/01/1995	12/01/1995	235,000	Commercial	DEMO 435SF & ADD 1090SF
1	P952469	08/01/1995	12/01/1995	24,255	Commercial	10/LAV,8/W.CLOSET,6/H.BIB
1	E952730	08/01/1995	12/01/1995	62,000	Commercial	ELECTRICAL
1	M952791	08/01/1995	12/01/1995	25,000	Commercial	2/5,1/4,1/3-1/2TONA/C UNT
1	A953138	09/01/1995	12/01/1995	5,000	Commercial	13 SQRS SGL PLY MEMBRANE
1	E954136	11/01/1995	12/01/1995	5,100	Commercial	INSTALL 2-35FT LT POLES
1	9601317	03/01/1996	03/01/1996	2,000	Commercial	AWNINGS
1	9604719	12/01/1996	08/01/1997	1,650	Commercial	AWNINGS
1	9701440	05/01/1997	08/01/1997	17,000	Commercial	INSTALL DRAINAGE WELL
1	9703191	09/01/1997	12/01/1997	2,400	Commercial	ROOF COATING
1	9800403	03/10/1998	12/08/1998	2,000	Commercial	SIGN
1	98-1246	02/23/1998	12/08/1998	5,000	Commercial	RESEAL PARKING AREA
1	98-2428	08/12/1998	12/08/1998	32,000	Commercial	EXPAND OFFICE AREA

1	98-2872	09/15/1998	12/08/1998	3,200	Commercial	ROOFING
1	98-3156	10/13/1998	12/08/1998	10,000	Commercial	ROOF REPAIR
1	99-3891	11/30/1999	12/22/1999	3,500	Commercial	STUCCO REPAIRS TO BLDG
1	98-3714	01/12/1998	11/14/1999	8,000	Commercial	ROOF
1	02-2727	10/16/2002	11/15/2002	6,000	Commercial	INSTALL FLAG POLE
	02-1714	06/26/2002	11/15/2002	6,000	Commercial	ROOFING
1	03-0146	01/17/2003	09/19/2003	2,000	Commercial	ADD RETAINING WALL
1	03-0367	09/05/2003	02/19/2003	500	Commercial	ATF INSTALL TENTS
1	03-1318	04/16/2003	09/19/2003	2,400	Commercial	POUR CONCRETE SLAB
1	05-0232	01/26/2005	12/31/2005	2,450	Commercial	CHANGE ONE 5-TON A/C
1	05-3850	09/07/2005	12/31/2005	17,500	Commercial	EMERGENCY ROOFING
1	06-1965	03/27/2006	08/07/2006	5,600	Commercial	REMOVE AND REPLACE 2-TON PKG ON ROOF
1	06-4974	08/24/2006	12/20/2006	40,355	Commercial	INSTALL 4400SF OF V-CRIMP ROOFING & COOLEY ROOFING
1	06-3104	05/22/2006	08/07/2006	6,000	Commercial	GLASS FELT ROLL ROOFING.

### **Parcel Value History**

Certified Roll Values.

#### View Taxes for this Parcel.

2014       1,212,692       60,360       861,791       2,134,843       2,134,843         2013       1,098,556       60,461       861,791       2,020,808       2,020,808         2012       1,098,556       60,562       874,311       2,033,429       2,033,429         2011       1,155,624       60,663       2,373,130       3,589,417       3,589,417         2010       1,155,624       60,764       2,701,350       3,917,738       3,917,738	0 0 0 0	2,134,843 2,020,808 2,033,429 3,589,417 3,917,738
2012     1,098,556     60,562     874,311     2,033,429     2,033,429       2011     1,155,624     60,663     2,373,130     3,589,417     3,589,417	0	2,033,429 3,589,417
<b>2011</b> 1,155,624 60,663 2,373,130 3,589,417 3,589,417	0	3,589,417
The state of the s		· · ·
<b>2010</b> 1 155 624 60 764 2 701 350 3 917 738 3 917 738	0	2 047 720
2,701,000 0,017,700 0,017,700		3,917,738
<b>2009</b> 1,212,692 60,866 3,223,157 4,047,044 4,047,044	0	4,047,044
<b>2008</b> 1,212,692 60,967 3,223,157 4,496,816 4,496,816	0	4,496,816
<b>2007</b> 980,897 61,033 3,342,533 4,384,463 4,384,463	0	4,384,463
<b>2006</b> 869,842 61,134 2,101,770 2,615,222 2,615,222	0	2,615,222
<b>2005</b> 1,216,141 61,236 1,681,416 2,958,793 2,958,793	0	2,958,793
<b>2004</b> 1,230,110 61,337 1,366,151 2,657,598 2,657,598	0	2,657,598
<b>2003</b> 1,230,110 59,253 1,366,151 2,655,514 2,655,514	0	2,655,514
<b>2002</b> 1,230,110 59,311 1,366,151 2,655,572 2,655,572	0	2,655,572
<b>2001</b> 1,230,110 59,370 1,176,991 2,466,471 2,466,471	0	2,466,471
<b>2000</b> 1,219,325 27,118 1,019,040 2,265,483 2,265,483	0	2,265,483
<b>1999</b> 1,219,325 27,136 1,019,040 2,265,501 2,265,501	0	2,265,501
<b>1998</b> 575,167 27,154 1,019,040 1,621,361 1,621,361	0	1,621,361
<b>1997</b> 575,167 27,173 1,019,040 1,621,380 1,621,380	0	1,621,380
<b>1996</b> 520,023 27,191 926,400 1,473,614 1,473,614	0	1,473,614
<b>1995</b> 473,134 25,756 926,400 1,425,290 1,425,290	0	1,425,290
<b>1994</b> 473,134 25,756 926,400 1,425,290 1,425,290	0	1,425,290
<b>1993</b> 473,134 25,756 926,400 1,425,290 1,425,290	0	1,425,290

1992	473,134	25,756	926,400	1,425,290	1,425,290	0	1,425,290
1991	564,871	25,756	1,176,000	1,766,627	1,766,627	0	1,766,627
1990	322,698	20,086	840,000	1,182,784	1,182,784	0	1,182,784
1989	322,698	20,086	840,000	1,182,784	1,182,784	0	1,182,784
1988	294,082	20,086	756,000	1,070,168	1,070,168	0	1,070,168
1987	289,858	20,086	428,400	738,344	738,344	0	738,344
1986	223,982	20,086	428,400	672,468	672,468	0	672,468
1985	220,111	20,086	371,250	611,447	611,447	0	611,447
1984	215,466	20,086	371,250	606,802	606,802	0	606,802
1983	217,519	20,086	371,250	608,855	608,855	0	608,855
1982	194,599	20,086	371,250	585,935	585,935	0	585,935

#### **Parcel Sales History**

NOTE: Sales do not generally show up in our computer system until about two to three months after the date of sale. If a recent sale does not show up in this list, please allow more time for the sale record to be processed. Thank you for your patience and understanding.

Sale Date	Official Records Book/Page	Price	Instrument	Qualification
4/28/2009	2410 / 2157	100	WD	<u>11</u>
3/23/2007	2282 / 657	500,000	WD	<u></u>
6/28/2002	1798 / 2040	3,800,000	WD	<u>Q</u>
2/1/1991	1161 / 231	1,675,000	WD	<u>Q</u>
12/1/1986	997 / 1513	950,000	WD	<u>Q</u>
2/1/1983	873 / 2054	600,000	WD	M

This page has been visited 190,315 times.

Monroe County Property Appraiser Scott P. Russell, CFA P.O. Box 1176 Key West, FL 33041-1176