## **STAFF REPORT**

DATE: April 28, 2015


RE: 700 Eaton and 704 Eaton Street(permit application #7376)


FROM: Karen DeMaria, Urban Forestry Manager,


City of Key West

An application was received for the removal of (1) Royal Poinciana tree located on the property line equally. A site inspection was done on April 13, 2015 and documented the following:

Tree Species: Royal Poinciana (Delonix regia):









View looking down into the main trunk—hollow with decay all the way down to ground.

Diameter: 37.6" Location: 60%

Species: 100% (on protected tree list)

Condition: 30% (heavy canopy with sprawling branches, major decay in

main trunk and hollow).


Total Average Value = 63%

Value x Diameter = 23.6 replacement caliper inches


Tree is located on the property line between 700 and 704 Eaton St, therefore, ownership is shared.

Additional Photos of Tree (June 23, 2015)









## Application

6-19.255 pagares5



Trim - Loyal	7465
remove	-7376
Remove Sp. Lima	- 7464
Data: 12/4	15

**Tree Permit Application** 

Please Clearly Print All Information unless indicated otherwise.

Tree Address 704 Eaten St.
Cross/Corner Street Eafan and Exitabeth
List Tree Name(s) and Quantity Spanish lime (1) and Royal Pointiana(2)
Species Type(s) check all that apply () Palm () Flowering () Fruit () Shade () Unsure
Reason(s) for Application:
() REMOVE () Tree Health () Safety () Other/Explain below
() TRANSPLANT () New Location () Same Property () Other/Explain below
( HEAVY MAINTENANCE ( Branch Removal ( Crown Cleaning/Thinning ( Crown Reduction
Other/Explain () Roy as Poinciana at front of property is in overhanging
wires lutilities and loses dancer for pedestrous/cais
Reason for Request @ Spanish lime at year preferry has extensive during lawy
O) Loyal Princisma in scoperty line has extensive mit delle
Property Owner Name 10 Klanules for leguest is all
Property Owner eMail Address   Kelleye delejricon
Property Owner Mailing Address Po Box 330
Property Owner Mailing City Mooresulle State No Zip 2815
Property Owner Phone Number (104) 199- 4800
Property Owner Signature "Keiler & Willer , Key west No Cicc
Representative Name Michael Figure or Nicholes Downs
Representative Mailing Address 1001 whitehead, kw, TL 37040/19244 Maske Thail, Sugal Caffee State FL Zip
Representative Phone Number (305) 320 - Joll
NOTE: A Tree People entation Authorization form must accompany this application if someone other than the
owner will be representing the owner at a Tree Commission meeting or picking up an issued free refinit.
ree Representation Authorization lotter attached ( )
<><< Sketch location of tree in this area including cross/corner Street >>>>
Please identify tree(s) with colored tape
I le a majatanami
of Royal Poinciane Smorth
Is to say Earn of & Layou Poinium the things
142m) / = 4

If this process requires blocking of a City right-of-way, a separate ROW Permit is required. Please contact 305-809-3740.

700 Easton Street

Updated: 02/22/2014

fli Flitabeth St.



## **Tree Representation Authorization**

	Date: 6.11.15	
discussed is necessary in order to Tree Representation Authorization owner is unable to attend or will have	on meeting on the date when your request will be expedite the resolution of your application. This form must accompany the application if the property someone else pick up the Tree Permit once issued.	
Please Clearly Print All Information unless indicated otherwise.		
	Moy Eaton St.	
Property Owner Name Property Owner eMail Address Property Owner Mailing Address Property Owner Mailing City Property Owner Phone Number Property Owner Signature	Mark Cort of Comments	
Representative Name Representative eMail Address Representative Mailing Address Representative Mailing City Representative Phone Number	mingram 2 K2m design. com / a caningtree company 2 grad com 1001 Whichead St, KW, FL BOHO / 19264 Arostatrais, Sugarlook State FL ZIP Key, FL BOH2  (305) 320 - 2011 / (305) 432 - 1764	
to represent me in the matter of obtaining a Tree Permit from the City of Key West for my property at the tree address above listed. You may contact me at the telephone listed above is there is any questions or need access to my property.		
Property Owner Signature	02 Mille	
The forgoing instrument was acknow	ledged before me on this day	
By (Print name of Affiant) Keyk	as identification and who did take an oath.	
NOTARY PUBLIC Sign Name:	Notary Public - State of Florida (seal)  WAYDE FOX  Notary Public - State of Florida  Notary Public - State of Florida  WayDe Fox  Notary Public - State of Florida	

Updated: 02/22/2014

WAYGE FOX Bonded Through National Notary Assn. Prepared by and Return to: Mendy Walden, an employee of First International Title, Inc. 3132 Northside Drive Suite 101, Bldg C Key West, FL 33040

File No.: 65416-13

## WARRANTY DEED

This indenture made on June 4th, 2015, by

Janice L. Isherwood, as Successor Trustee of the Theodore Ness Living Trust and an unmarried individual

whose address is: 523 Elizabeth Street, Key West, FL 33040 hereinafter called the "grantor".

to Key West NC, LLC a North Carolina Limited Liability Company

whose address is:

P.O. Box 330 Mooresville, NC 28115

hereinafter called the "grantee":

(Which terms "Grantor" and "Grantee shall include singular or plural, corporation or individual, and either sex, and shall include heirs, legal representatives, successors and assigns of the same)

**Witnesseth**, that the grantor, for and in consideration of the sum of Ten Dollars, (\$10.00) and other valuable considerations, receipt whereof is hereby acknowledged, hereby grants, bargains, sells, aliens, remises, releases, conveys and confirms unto the grantee, all that certain land situate in **Monroe** County, **Florida**, to-wit:

On the Island of Key West, and known on William A. Whitehead's map of said Island delineated in February, A.D. 1829 as a part of Lot Three (3) of Square Thirty-five (35). Commencing at a point on Eaton Street Fifty (50) feet and Three inches from Elizabeth Street, and runs on Eaton Street Northeasterly Fifty (50) feet and Three (3) inches; thence runs in a Southeasterly direction One Hundred Slxteen (116) feet; thence runs in a Southwesterly direction Fifty (50) feet and Three (3) inches; thence runs in a Northwesterly direction One Hundred and Sixteen (116) feet out to Eaton Street the Point of Beginning.

Parcel Identification Number: RE# 00006110-000000 / AK#1006335

**Subject to** all reservations, covenants, conditions, restrictions and easements of record and to all applicable zoning ordinances and/or restrictions imposed by governmental authorities, if any.

**Together** with all the tenements, hereditaments and appurtenances thereto belonging or in any way appertaining.

To Have and to Hold, the same in fee simple forever.

And the grantor hereby covenants with said grantee that the grantor is lawfully seized of said land in fee simple; that the grantor has good right and lawful authority to sell and convey said land; that the grantor hereby fully warrants the title to said land and will defend the same against the lawful claims of all persons whomsoever; and that said land is free of all encumbrances except taxes accruing subsequent to December 31st of 2014.

In Witness Whereof, the grantor has hereunto set their hand(s) and seal(s) the day and year first above written.

Theodore Ness Living Trust

Janice L. Isherwood, individually  By Ja	nice L. Isherwood, Successor Trustee		
Signed, sealed and delivered in our presence:			
	ss Signature Name: Jonathan Meyros		
State of FLORIDA			
County of Monroe			
The Foregoing Instrument Was Acknowledged before me on the day of June, 2015, by Janice L. Isherwood, as Successor Trustee of the Theodore Ness Living Trust and an unmarried individual who is/are personally known to me or who has/have produced the following as identification:			
25° 36° 2° 38° 210 NR 2° 38° 38° 38° 38° 38° 38° 38° 38° 38° 38	Notary Public rinted Name:		