STAFF REPORT


DATE: June 25, 2015


704 Eaton Street (permit application # T15-7464) RE:


FROM: Karen DeMaria, City of Key West Urban Forestry Manager

An application was received for the removal of (1) Spanish Lime tree. A site inspection was done on June 23, 2015 and documented the following:

Tree Species: Spanish Lime (Melicoccus bijugatus)





















Diameter: 57.6"

Location: 70% (growing in corner back yard-canopy involved with several

properties)

Species: 100% (on protected tree list)

Condition: 25% (very poor, 4 trunks, lots of decay in trunks and canopy. Looks like tree hit by lightning in the past. Heavy maintenance trim would

leave a structural unsafe tree) Total Average Value = 65%

Value x Diameter = 37.4 replacement caliper inches

Recommend approval of the removal of (1) Spanish Lime tree at 704 Eaton Street to be replaced with 37.4 caliper inches of FL#1 dicot trees from approved list.

Photo below taken one year ago of canopy of Spanish lime tree:

Application

6-19.25 100 aces5



Trim - 7465

Royal

Remove - 7376

Remove - 7464

Date: 619115

Tree Permit Application

Please Clearly Print All Information unless indicated otherwise.		
Tree Address Cross/Corner Street List Tree Name(s) and Quantity Species Type(s) check all that apply Reason(s) for Application: To 4 Entry 54. Eafon and Elizabeth Spanish Lime (1) and Royal Pointiana(2) () Palm () Flowering () Fruit () Shade () Unsure		
() REMOVE () Tree Health () Safety () Other/Explain below		
() TRANSPLANT () New Location () Same Property () Other/Explain below		
(HEAVY MAINTENANCE (Branch Removal (Crown Cleaning/Thinning (Crown Reduction		
Other/Explain DRoy ar Poinciana at front of property is in overhauging wives Jutilities and poses danger for predistrians / car's		
Reason for Request @ Spanish lime at near property has extensive damage decay		
Property Owner Name 10 Ce touce for 10 guest 20 ce		
Property Owner eMail Address Keliuse dalcir.com		
Property Owner Mailing Address Po Gok 330 Property Owner Mailing City Property Owner Mailing City Pooresul Co. State No. Zip 2815		
Description Diagno Blumbary (TAU) 799- 4800		
Property Owner Signature Kerley G. Wiler Key west No Cuc		
Representative Name Representative eMail Address Representative Mailing Address Representative Mailing City Representative Phone Number NOTE: A Tree Representation Authorization form must accompany this application if someone other than the owner will be representing the owner at a Tree Commission meeting or picking up an issued Tree Permit. Tree Representation Authorization form attached () <<<< Sketch location of tree in this area including cross/corner Street >>>>		
Please identify tree(s) with colored tape		
Henry waintowante demove spanish spanish for Easter & Layer Pointaine State Enter & Line Line Line 1. 18 18 18 18 18 18 18 18 18 18 18 18 18		
Frizabeth Street		
Mi trouver		

If this process requires blocking of a City right-of-way, a separate ROW Permit is required. Please contact 305-809-3740.

Updated: 02/22/2014



Tree Representation Authorization

	Date: 6.11.15
discussed is necessary in order to Tree Representation Authorization owner is unable to attend or will have	on meeting on the date when your request will be expedite the resolution of your application. This n form must accompany the application if the property someone else pick up the Tree Permit once issued.
Please Clearly Print A	Il Information unless indicated otherwise.
Tree Address	MO4 Eaton St.
Property Owner Name Property Owner eMail Address Property Owner Mailing Address Property Owner Mailing City Property Owner Phone Number Property Owner Signature	MENCETTE
	Midrael Ingram of Nitrolas Commany agrandor mingram a K2m design. com / a contribute company agrandor 1001 Whitehead St. Kw. FL 330to / 19264 Arostertrail Sugarlas State FL Zip Key, FL 33047 (305) 320 - 2011 / (305) +32-1764
property at the tree address above is there is any questions or need according to the property at the tree address above it	hearby authorize the above listed agent(s) training a Tree Permit from the City of Key West for my listed. You may contact me at the telephone listed above less to my property.
The forgoing instrument was acknow	ledged before me on this day
By (Print name of Affiant) Rely produced NGTARY PUBLIC Sign Name:	as Identification and who did take an oath. Notary Public - State of Florida (seal)

WAYNE FOX Notary Public - State of Florida My Comm. Expires Oct 20, 2015 Commission # 6E 139814 Bonded Through National Metary Assn

Updated: 02/22/2014

Prepared by and Return to: Mendy Walden, an employee of First International Title, Inc. 3132 Northside Drive Suite 101, Bldg C Key West, FL 33040

File No.: 65416-13

WARRANTY DEED

This indenture made on June 4th, 2015, by

Janice L. Isherwood, as Successor Trustee of the Theodore Ness Living Trust and an unmarried individual

whose address is:

523 Elizabeth Street, Key West, FL 33040

hereinafter called the "grantor".

to Key West NC, LLC a North Carolina Limited Liability Company

whose address is:

P.O. Box 330 Mooresville, NC 28115

hereinafter called the "grantee":

(Which terms "Grantor" and "Grantee shall include singular or plural, corporation or individual, and either sex, and shall include heirs, legal representatives, successors and assigns of the same)

Witnesseth, that the grantor, for and in consideration of the sum of Ten Dollars, (\$10.00) and other valuable considerations, receipt whereof is hereby acknowledged, hereby grants, bargains, sells, aliens, remises, releases, conveys and confirms unto the grantee, all that certain land situate in **Monroe** County, **Florida,** to-wit:

On the Island of Key West, and known on William A. Whitehead's map of said Island delineated in February, A.D. 1829 as a part of Lot Three (3) of Square Thirty-five (35). Commencing at a point on Eaton Street Fifty (50) feet and Three inches from Elizabeth Street, and runs on Eaton Street Northeasterly Fifty (50) feet and Three (3) inches; thence runs in a Southeasterly direction One Hundred Sixteen (116) feet; thence runs in a Southwesterly direction Fifty (50) feet and Three (3) inches; thence runs in a Northwesterly direction One Hundred and Sixteen (116) feet out to Eaton Street the Point of Beginning.

Parcel Identification Number: RE# 00006110-000000 / AK#1006335

Subject to all reservations, covenants, conditions, restrictions and easements of record and to all applicable zoning ordinances and/or restrictions imposed by governmental authorities, if any.

Together with all the tenements, hereditaments and appurtenances thereto belonging or in any way appertaining.

To Have and to Hold, the same in fee simple forever.

And the grantor hereby covenants with said grantee that the grantor is lawfully seized of said land in fee simple; that the grantor has good right and lawful authority to sell and convey said land; that the grantor hereby fully warrants the title to said land and will defend the same against the lawful claims of all persons whomsoever; and that said land is free of all encumbrances except taxes accruing subsequent to December 31st of 2014.

In Witness Whereof, the grantor has hereunto set their hand(s) and seal(s) the day and year first above written.

Theodore Ness Living Trust

Janice L. Isherwood, Individually	By Janice L. Isherwood, Successor Trustee
Witness Signature Print Name: ME 1, Jd a A WA I dem	Witness Signature Print Name: Jonathan Meyws
State of FLORIDA County of Monroe	

The Foregoing Instrument Was Acknowledged before me on the _____ day of June, 2015, by Janice L. Isherwood, as Successor Trustee of the Theodore Ness Living Trust and an unmarried individual who is/are personally known to me or who has/have produced the following as

identification: Drugs IILENSE

Notary Public Printed Name:

SEAL

My Commission ex