

Historic Architectural Review Commission Staff Report for Item 8

To: Chairman Bryan Green and Historic Architectural Review

Commission Members

From: Enid Torregrosa, MSHP

Historic Preservation Planner

Meeting Date: August 25, 2015

Applicant: City of Key West/ Bermello, Ajamil & Partners, Architects

Application Number: H15-01-1201

Address: Truman Waterfront Park-West end of Southard Street

Description of Work:

Modifications to Major Development Plan- New bathroom facilities and general park signage.

Site Facts:

Truman Waterfront is a site of approximately 32 acres located on the west side of the historic district. The land was transferred from the Navy to the City of Key West. A Memorandum of Agreement signed by the parts includes, among others, land use limitations, setbacks, State Park access as well as specific requirements for Navy vehicular accesses through the land. The HARC Commission approved the proposed Major Development Plan in February 24, 2014. The city is projecting phase one to start construction at the end of this year, beginning of next. On the first phase, roads and civil work will take place as well as the fountain, which requires bathrooms facilities.

Guidelines Cited in Review:

- Additions, alterations and new construction (pages 36-38a), specifically guidelines for new construction.
- Signage guidelines- our actual guidelines just address commercial signage.

Staff Analysis

The certificate of appropriateness in review proposes a one-story circle in footprint freestanding structure. The building has a flat roof and its structural elements are expressed in the facade. The building will raise 13'-4" from ground and will have a radius of 34'-4 5/8". The structure will be located between the proposed playground and interactive fountain. The structure will be made of concrete with smooth stucco finish. The structural elements of the building, roof, and tapered columns will be painted white while the walls will be painted light blue. The entrance to the building will have a flat overhang painted silver color and over it, 10" tall metal letters will be installed with copy *Restrooms*. In a future, the walls can serve as a canvas for art in public places.

The application also includes the review of proposed park signage including entrance signage, way finding, transit and rules/ ordinances signage. In general, signs are supported with aluminum posts that will have a red band, 2" wide- on the entry sign 2.5" wide, at two inches from the top portion of each post. Signs will be made of aluminum panel with the background painted navy blue, letter to be white in color. Each sign will contain the Waterfront Truman Park logo. Thirty signs are proposed in the entire park, including the entry sign.

Consistency with Cited Guidelines

After the review of the plans, it is staff's opinion that the proposed building conforms the guidelines pertaining new construction, specifically mass, scale, proportions and compatibility. The only existing building within proximity is building 103, which is a massive reinforced concrete structure of approximately 210 feet wide by 24 feet tall. The structure is contemporary in design, something that the guidelines promote. Other historic bathroom facilities in our city were design as sculptural elements with round footprint plans, one located at Higgs beach and the other on Smathers beach.

For the proposed signs it is staff's opinion that all proposed signs shall be reviewed as addition elements to the park and the scale, design and materials proposed for all of them, including the entrance monument sign, are appropriate for the proposed park. The design of the signs evoke the character of the historic naval site

.

APPLICATION

COMBINATION APPLICATION: FLOODPLAIN, CONSTRUCTION AND HARC

\$50.00 APPLICATION FEE NON-REFUNDABLE



City of Key West

3140 FLAGLER AVENUE KEY WEST, FLORIDA 33040 Phone: 305.809.3956

www.cityofkeywest-fl.gov

				_	
HARC PERMIT N	IUMBER	BUILDING PER	MIT NUMBER	HITIAL DATE	
15-01	1-1201	15-3	3229	0 اواھ	
FLOODPLAIN PE	ERMIT		·	REVISION #	
FLOOD ZONE	PANEL#	ELEV. L. FL.	SUBSTANTIAL	. IMPROVEMENT	
Zone X		9.5	YES	NO	_%

ADDRESS OF PROPOSED PROJECT:	Truman Waterfront Park - @ West End of Southard ST #OF UNITS									
RE # OR ALTERNATE KEY:		\ -								
NAME ON DEED:	City of Key West, F	lorida	PHONE NUMBER 305-809	-3962						
OWNER'S MAILING ADDRESS:	3132 Flagler Avenu	Je	EMAIL ibouquet@cityofkeywest-fl.gov							
	Key West, Florida :	33040	<u> </u>	<u> </u>						
CONTRACTOR COMPANY NAME:	To Be Determined		PHONE NUMBER	· ·						
CONTRACTOR'S CONTACT PERSON:	To Be Determined		EMAIL							
ARCHITECT / ENGINEER'S NAME:	Bermello Ajamil &	Partners, Inc	PHONE NUMBER 305-859	-2050						
ARCHITECT / ENGINEER'S ADDRESS:	2601 South Baysho	ore Drive	EMAIL sbakos@bermello							
	Suite 1000 Miami,	Florida 33133	_							
HARC: PROJECT LOCATED IN HISTORIC	DISTRICT OR IS CONTRIBUT	ING: X YESNO (SI	E PART C FOR HARC APP	LICATION.)						
CONTRACT PRICE FOR PROJECT OR ES	TIMATED TOTAL FOR MAT'L	, LABOR & PROFIT:	\$225,000							
FLORIDA STATUTE 837.06: WHOEVER KNOWINGLY PERFORMANCE OF HIS OR HER OFFICIAL DUTY S										
PROJECT TYPE:ONE OR TWO FAMILYMULTI-FAMILYCOMMERCIAL _X_NEWREMODELCHANGE OF USE / OCCUPANCYADDITION _X_SIGNAGEWITHIN FLOOD ZONEXX_DEMOLITION _X_SITE WORKINTERIOREXTERIORAFTER-THE-FACT										
DETAILED PROJECT DESCRIPTION INCLUDING QUANTITIES, SQUARE FOOTAGE ETC., Construction of an 849 square										
foot bathroom facility for Tru	foot bathroom facility for Truman Waterfront Park including the proposed interactive water-									
				feature. Improvements also include entrance, destination/directional and rules signage.						
I'VE OBTAINED ALL NECESSARY APPROVALS FRO	ALADOCOMITICALO COMETAGENOSE									
OWNER PRINT NAME:	M ASSOCIATIONS, GOV TAGENCIE	S AND OTHER PARTIES AS API QUALIFIER PRINT NAME:	PLICABLE TO COMPLETE THE DE	SCRIBED PROJECT:						
OWNER PRINT NAME: OWNER SIGNATURE: JKSOOL	M ASSOCIATIONS, GOV'T AGENCIE		PLICABLE TO COMPLETE THE DE	SCRIBED PROJECT:						
J.K. SCHOLL	M ASSOCIATIONS, GOV T AGENCIE	QUALIFIER PRINT NAME:	PLICABLE TO COMPLETE THE DE	SCRIBED PROJECT:						
OWNER SIGNATURE: JK SONOLL	N TO AND SCRIBED BEFORE ME	QUALIFIER PRINT NAME: QUALIFIER SIGNATURE: Notary Signature as to qualifier: STATE OF FLORIDA; COUNTY	PLICABLE TO COMPLETE THE DE							

PART B: SUPPLEMENTARY PROJECT DETAILS TO AVOID DELAYS / CALL-BACKS

PROPERTY STRUCTURES AFFECTED BY PROJECT: MAIN STRUCTURE ACCESSORY STRUCTURE _X_ SITE
ACCESSORY STRUCTURES: GARAGE / CARPORT DECK _X_FENCE OUTBUILDING / SHED
FENCE STRUCTURES: X 4 FT. 6 FT. SOLID X 6 FT. / TOP 2 FT. 50% OPEN
POOLS: INGROUND ABOVE GROUND SPA / HOT TUB PRIVATE _X_ PUBLIC
PUBLIC POOLS REQUIRE BD. OF HEALTH LICENSE APPLICATION AT TIME OF CITY APPLICATION.
PUBLIC POOLS REQUIRE BD. OF HEALTH LICENSE PRIOR TO RECEIVING THE CITY CERTIFICATE OF OCCUPANCY.
ROOFING: NEW ROOF-OVER TEAR-OFF REPAIR AWNING
5 V METAL ASPLT. SHGLS METAL SHGLS BLT. UP TPO OTHER
FLORIDA ACCESSIBILITY CODE: X 20% OF PROJECT FUNDS INVESTED IN ACCESSIBILITY FEATURES.
SIGNAGE: _26 # OF SINGLE FACE 6_ # OF DOUBLE FACE REPLACE SKIN ONLY BOULEVARD ZONE32 POLE WALL PROJECTING _1 AWNING HANGING WINDOW
SQ. FT. OF EACH SIGN FACE:
SUBCONTRACTORS / SPECIALTY CONTRACTORS SUPPLEMENTARY INFORMATION:
MECHANICAL: DUCTWORKCOMMERCIAL EXH. HOOD INTAKE / EXH. FANS LPG TANKS
A / C: COMPLETE SYSTEM AIR HANDLER CONDENSER MINI-SPLIT
ELECTRICAL: LIGHTING RECEPTACLES HOOK-UP EQUIPMENT LOW VOLTAGE
SERVICE: OVERHEAD UNDERGROUND 1 PHASE 3 PHASE AMPS
PLUMBING: ONE SEWER LATERAL PER BLDG INGROUND GREASE INTCPTRS LPG TANKS
RESTROOMS: MEN'S WOMEN'S UNISEX ACCESSIBLE
PART C: HARC APPLICATION FOR A CERTIFICATE OF APPROPRIATENESS APPLICATION FEES: PAINTING SINGLE FAMILY: \$10 STAFF APPROVAL: \$50 COMMISSION REVIEW \$100 PLEASE ATTACH APPROPRIATE VARIANCES / RESOLUTIONS FROM HARC, PLANNING BOARD OR TREE COMMISSION. ATTENTION: NO BUILDING PERMITS WILL BE ISSUED PRIOR TO HARC APPROVAL.
ATTENTION: NO BOILDING PERMITS WILL BE 1550ED PRIOR TO HARC APPROVAL.
PLEASE SEND ELECTRONIC SUBMISSIONS TO: harc@cityofkeywest-fl.gov
NDICATE TYPE OF CERTIFICATE. OF APPROPRIATENESS: X_GENERALDEMOLITION X_SIGNPAINTINGOTHER
ADDITIONAL INFORMATION:
PROJECT SPECIFICATIONS: PLEASE PROVIDE PHOTOS OF EXISTING CONDITIONS, PLANS, PRODUCT SAMPLES, TECHNICAL DATA
ARCHITECTURAL FEATURES TO BE ALTERED: ORIGINAL MATERIAL: PROPOSED MATERIAL:
here are no alternations - this is a new facility.
DEMOLITION: PLEASE FILL OUT THE HARC APPENDIX FOR PROPOSED DEMOLITION.
DEMOLITION OF HISTORIC STRUCTURES IS NOT ENCOURAGED BY THE HISTORIC ARCHITECTURAL REVIEW COMMISSION.
SIGNAGE: (SEE PART B) BUSINESS SIGN BRAND SIGN OTHER: N/A
RIGINESS LICENSE # JE FACADE MOLINITED SO ET DE FACADE N.I./ A

		SIGN SPECIFICATIONS				····
SIGN COPY:		PROPOSED MATERIALS:		SIGNS WITH ILLU 5 SIGNS V	MINATION: VILL BE	
SEE ATTACHED D	RAWINGS	SEE ATTACHED DR	!AWINGS	TYPE OF LTG.: UPLIGHTS		
				LTG. LINEAL FTG		
MAX. HGT. OF FONTS: SEE ATTACHED DF	RAWINGS	SEE ATTACHED DE	RAWINGS	COLOR AND TOT	AL LUMENS:	SEE EE-06
IF USING LIGHT FIXTURES PLE	ASE INDICATE HOW MANY: 10	INCLUDE SPEC. SHEET WIT	'H LOCATIONS AN	d colors. SE	EE EE-06	
OFFICIAL USE ONLY:	HARC S	TAFF OR COMMISSION REV	/IEW			
APPROVED N	OT APPROVEDDEFE	RRED FOR FUTURE CONSI	DERATION _	TABLED F	OR ADD'L. II	NFO.
HARC MEETING DATE:		HARC MEETING DATE:		HARC MEETING [DATE:	
REASONS OR CONDITIONS:					44.44	
	-		,			
STAFF REVIEW COMMENTS:	ark is not u	isked in our	1915			
	Guidelins	per nur c	onstu	otion,	addi	tions
	& mignax	,				
			·			
HARC PLANNER SIGNATURE AN	ID DATE:	HARC CHAIRPE	RSON SIGNATURE	AND DATE:		
PART D: S'	TATE OF FLORIDA (OFFICIAL NOTIFICA	TIONS AN	D WARNIN	IGS	
FLORIDA STATUTE 713.135: WA	ARNING TO OWNER: YOUR FAILUF PERTY. A NOTICE OF COMMENCE N. IF YOU INTEND TO OBTAIN FINA	RE TO RECORD A 'NOTICE OF CO	MMENCEMENT' M	AY RESULT IN YO	OUR PAYING TV COPY POSTED	ON THE JOB SITE
I AGREE THAT I WILL COMPLY N	OS ABATEMENT. AS OWNER / COI VITH THE PROVISIONS F. S. 469.0(IENTS OF THIS PERMIT APPLICAT	33 AND TO NOTIFY THE FLORIDA	D. E. P. OF MY INT	ENT TO DEMOLIS	SH / REMOVE A	ASBESTOS.
	ID IN THE PUBLIC RECORDS OF M ATHORITY, FLORIDA DEP OR OTH					
FEDERAL LAW REQUIRES LEAD	PAINT ABATEMENT PER THE ST	ANDARDS OF THE USDEP ON ST	RUCTURES BUILT	PRIOR TO 1978.		
OFFICIAL USE ONLY BY PLANS	EXAMINER OR CHIEF BUILDING O	FFICIAL:		10	CBO OR PL. EX	AM. APPROVAL:
HARC FEES:	BLDG. FEES:	FIRE MARSHAL FEE:	IMPACT FEES:	-		
		, it		 	DATE:	
					.	
				1		

PROJECT PHOTOS









TRUMAN WATERFRONT PARK

West of Fort Street and theTruman Annex Development,
North of Key West Naval Base
The City of Key West

HARC SUBMITTAL August 01, 2015

BATHROOM PAVILION





PREPARED FOR/OWNER: CITY OF KEY WEST, FL P. O. BOX 1409 3140 FLAGLER AVENUE Drawing Index:

A-0.0 Title Sheet

A-0.1 Not Used

A-0.2 Location Map (Existing Condition)

A-0.3 Existing Site Photos

A-00 Context Park Site Plan

A-01 Bathroom Pavilion Site Plan

A-02 Bathroom Pavilion Floor Plan

A-03 Bathroom Pavilion - North Elevation

A-04 Bathroom Pavilion - South Elevation

A-05 Bathroom Pavilion - East Elevation

A-06 Bathroom Pavilion - West Elevation

A-07 Bathroom Pavilion - Art-Wall Elevations

A-08 Bathroom Pavilion - Perspective View

A-09 Bathroom Pavilion - Perspective View

A-10 Bathroom Pavilion - Perspective View

A-11 Bathroom Pavilion - Perspective View





Architecture • Engineering • Planning Interior Design • Landscape Architecture 2601 South Bayshore Drive Suite 1000 Miami, Florida 33133 (305) 859-2050 Fax (305) 860-3700

PREPARED FOR/OWNER: CITY OF KEY WEST, FL P. O. BOX 1409 3140 FLAGLER AVENUE KEY WEST, FL 33041



PROJECT NAME: TRUMAN WATERFRONT PARK

PROJECT LOCATION/ADDRESS:
TRUMAN WATERFRONT PARK
WEST OF FORT STREET AND THE
TRUMAN ANNEX DEVELOPMENT,
NORTH OF KEY WEST NAVAL BASE

SUB-CONSULTANT INFORMATION:

PROFESSIONAL SEAL:



SUBMITTAL DESCRIPTION / MILESTONE:

HARC - Submittal Not for Construction AUGUST 01, 2015

Ī	RE	VI	S	Ю	N	S

_	

BA PROJECT NO.: 14041

SCALE:

CHECKED BY: CADD FILE:

DRAWING TITLE:

Location Map

A-0.2











Architecture • Engineering • Planning Interior Design • Landscape Architecture 2601 South Bayshore Drive Sulte 1000 Miami, Florida 33133 (305) 859-2050 Fax (305) 860-3700

PREPARED FOR/OWNER: CITY OF KEY WEST, FL P. O. BOX 1409 3140 FLAGLER AVENUE KEY WEST, FL 33041



PROJECT NAME:

TRUMAN WATERFRONT PARK

PROJECT LOCATION/ADDRESS:
TRUMAN WATERFRONT PARK
WEST OF FORT STREET AND THE
TRUMAN ANNEX DEVELOPMENT,
NORTH OF KEY WEST NAVAL BASE

SUB-CONSULTANT INFORMATION:

PROFESSIONAL SEAL:



SUBMITTAL DESCRIPTION / MILESTONE:

HARC - Submittal Not for Construction AUGUST 01, 2015

VI	SIONS:	
-		
_		
_		
-		
-		
_		

DRAWING SHEET INFORMATION

BA PROJECT NO.: 14041

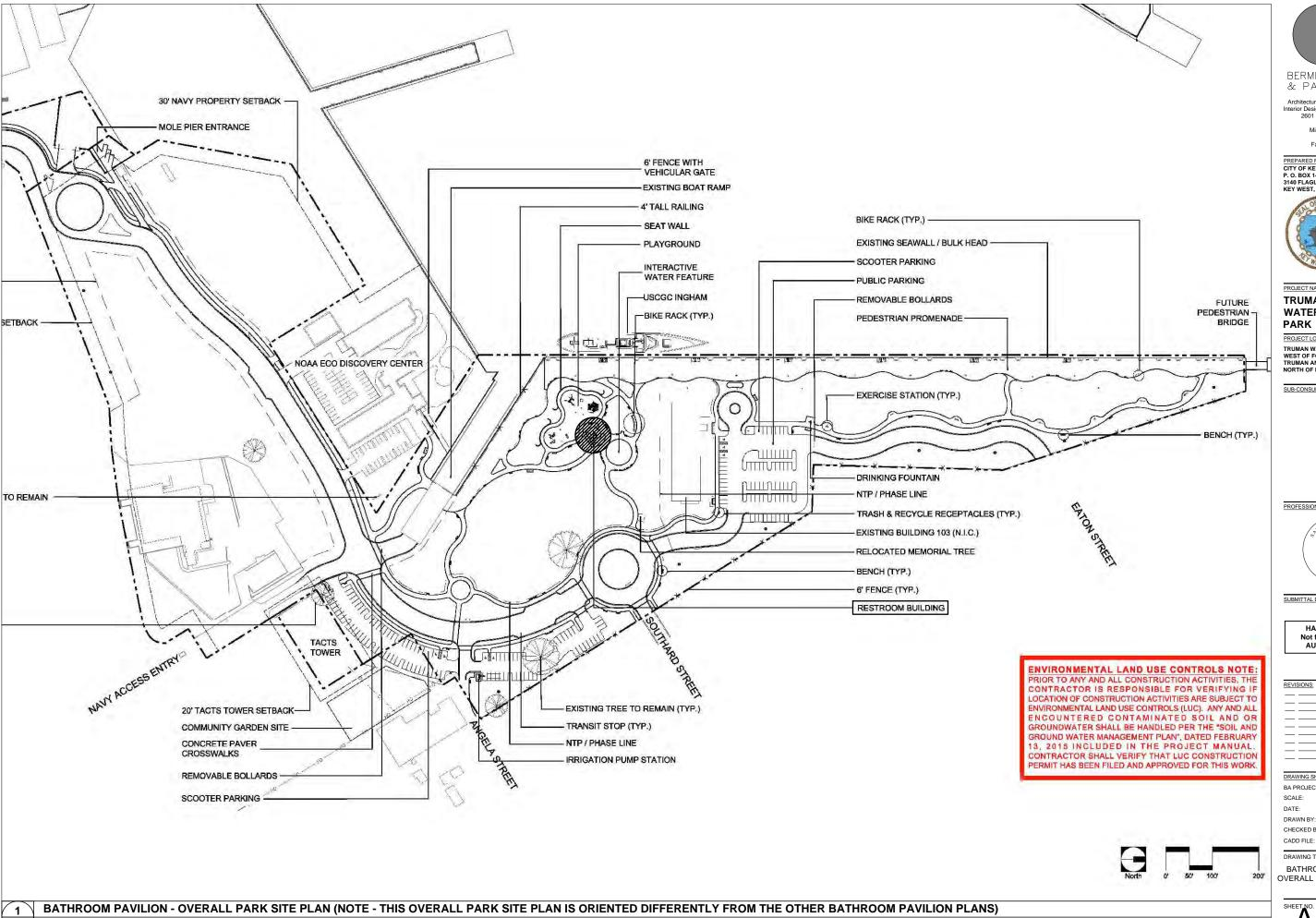
SCALE:

DATE: AUG 01, 2015

DRAWN BY: CHECKED BY: SB CADD FILE:

DRAWING TITLE:

EXISTING CONDITIONS





Architecture • Engineering • Planning
Interior Design • Landscape Architecture
2601 South Bayshore Drive
Suite 1000
Miami, Florida 33133
(305) 859-2050
Esy (305) 860-3270 Fax (305) 860-3700

PREPARED FOR/OWNER CITY OF KEY WEST, FL P. O. BOX 1409 3140 FLAGLER AVENUE KEY WEST, FL 33041



PROJECT NAME:

TRUMAN WATERFRONT PARK

PROJECT LOCATION/ADDRESS: TRUMAN WATERFRONT PARK
WEST OF FORT STREET AND THE
TRUMAN ANNEX DEVELOPMENT, NORTH OF KEY WEST NAVAL BASE

SUB-CONSULTANT INFORMATION:





SUBMITTAL DESCRIPTION / MILESTONE:

HARC - Submittal Not for Construction AUGUST 01, 2015

DRAWING SHEET INFORMATION

BA PROJECT NO.: 14041

MeG 01, 2015 CHECKED BY:

DRAWING TITLE:

BATHROOM PAVILION OVERALL PARK SITE PLAN



A-01 | SCALE: 1/16" = 1'-0" (@ 11" X 17")

ba

BERMELLO AJAMIL & PARTNERS•INC

Architecture • Engineering • Planning Interior Design • Landscape Architecture 2601 South Bayshore Drive Suite 1000 Miami, Florida 33133 (305) 859-2050 Fax (305) 860-3700

PREPARED FOR/OWNER: CITY OF KEY WEST, FL P. O. BOX 1409 3140 FLAGLER AVENUE KEY WEST, FL 33041



PROJECT NAME:

TRUMAN WATERFRONT PARK

PROJECT LOCATION/ADDRESS:
TRUMAN WATERFRONT PARK
WEST OF FORT STREET AND THE
TRUMAN ANNEX DEVLOPMENT,
NORTH OF KEY WEST NAVAL BASE

SUB-CONSULTANT INFORMATION:

PROFESSIONAL SEAL:



SUBMITTAL DESCRIPTION / MILESTONE:

HARC - Submittal Not for Construction AUGUST 01, 2015

REVISIONS:

DRAWING SHEET INFORMATION
BA PROJECT NO.: 14041

BA PROJECT NO.: 14041 SCALE:

DATE:

DRAWN BY: MS

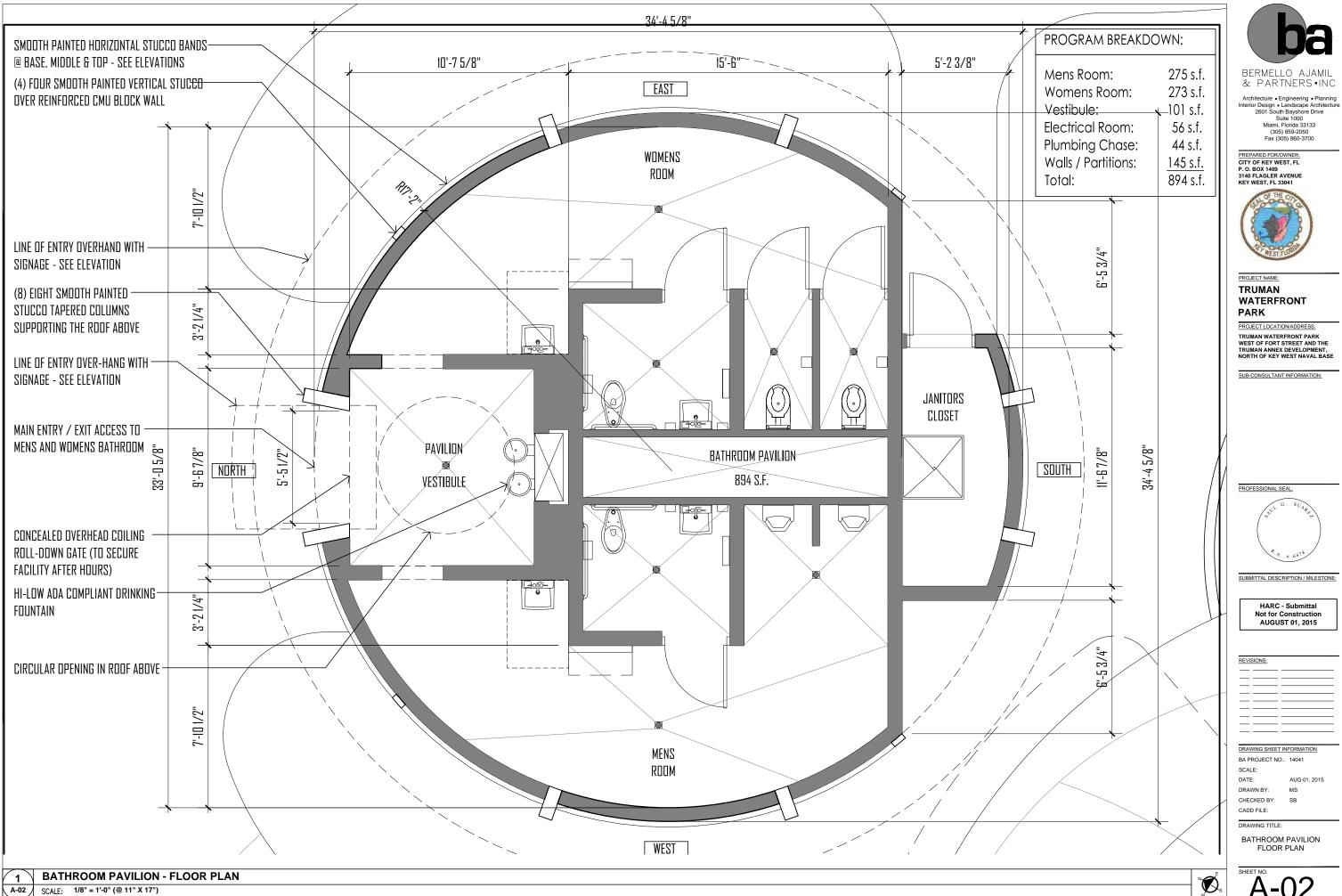
CHECKED BY: SB
CADD FILE:

DRAWING TITLE:

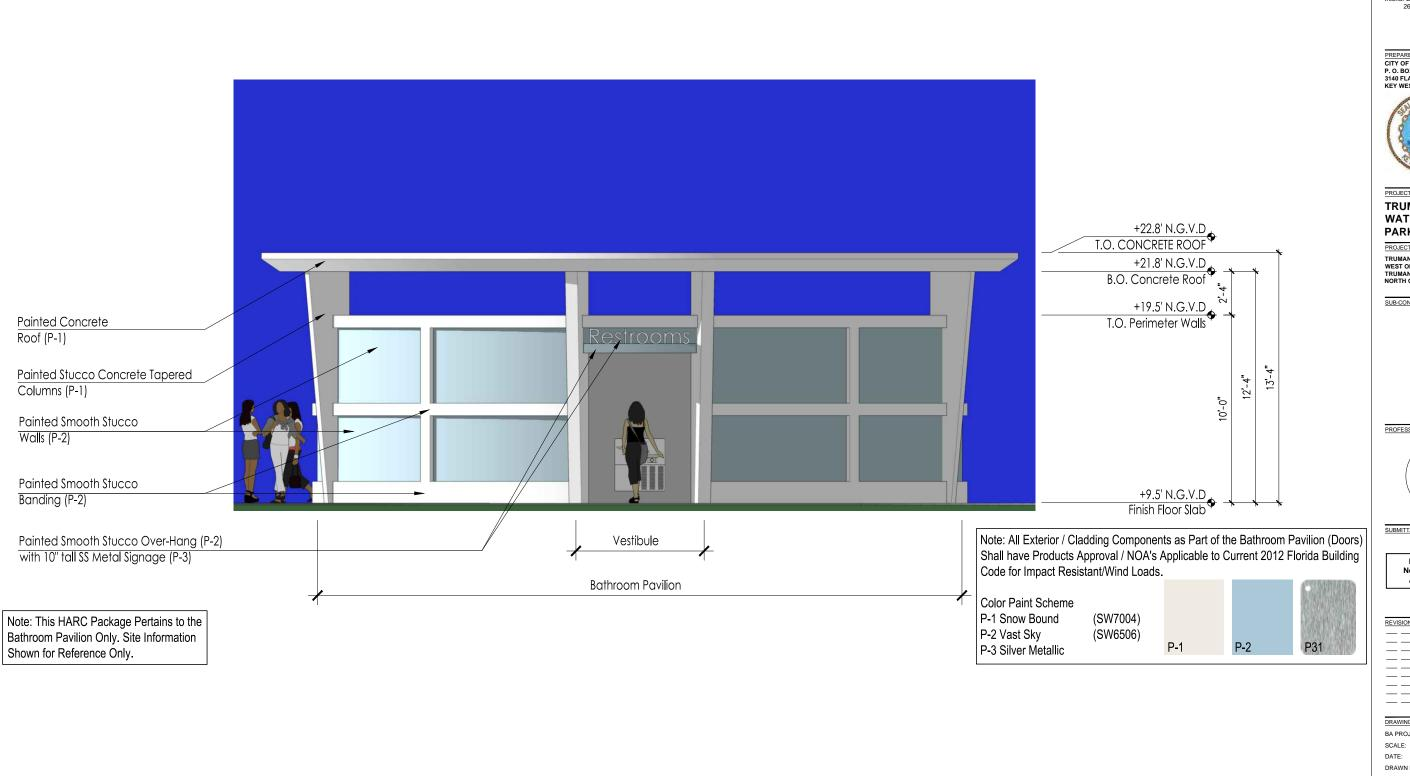
BATHROOM PAVILION SITE PLAN

SHEET NO.

A-01



BA PROJECT NO.: 14041





Architecture • Engineering • Planning Interior Design • Landscape Architecture 2601 South Bayshore Drive Suite 1000 Miami, Florida 33133 (305) 859-2050 Fax (305) 860-3700

PREPARED FOR/OWNER: CITY OF KEY WEST, FL P. O. BOX 1409 3140 FLAGLER AVENUE KEY WEST, FL 33041



TRUMAN WATERFRONT PARK

PROJECT LOCATION/ADDRESS: TRUMAN WATERFRONT PARK
WEST OF FORT STREET AND THE
TRUMAN ANNEX DEVELOPMENT,
NORTH OF KEY WEST NAVAL BASE

SUB-CONSULTANT INFORMATION:

PROFESSIONAL SEAL:



SUBMITTAL DESCRIPTION / MILESTONE:

HARC - Submittal Not for Construction AUGUST 01, 2015


AUG 01, 2015

BA PROJECT NO.: 14041

DATE: DRAWN BY:

CHECKED BY: CADD FILE:

BATHROOM PAVILION NORTH ELEVATION



Architecture • Engineering • Planning Interior Design • Landscape Architecture 2601 South Bayshore Drive Suite 1000 Miami, Florida 33133 (305) 859-2050 Fax (305) 860-3700

PREPARED FOR/OWNER: CITY OF KEY WEST, FL P. O. BOX 1409 3140 FLAGLER AVENUE KEY WEST, FL 33041



TRUMAN WATERFRONT PARK

PROJECT LOCATION/ADDRESS: TRUMAN WATERFRONT PARK
WEST OF FORT STREET AND THE
TRUMAN ANNEX DEVELOPMENT,
NORTH OF KEY WEST NAVAL BASE

SUB-CONSULTANT INFORMATION:

PROFESSIONAL SEAL:



SUBMITTAL DESCRIPTION / MILESTONE:

HARC - Submittal Not for Construction AUGUST 01, 2015

REVISIONS:	

BA PROJECT NO.: 14041

SCALE: DATE:

P31

Color Paint Scheme P-1 Snow Bound

P-2 Vast Sky

P-3 Silver Metallic

(SW7004)

(SW6506)

P-1

P-2

AUG 01, 2015 DRAWN BY:

CHECKED BY: CADD FILE:

BATHROOM PAVILION SOUTH ELEVATION

Note: This HARC Package Pertains to the

Bathroom Pavilion Only. Site Information

Shown for Reference Only.



ba

BERMELLO AJAMIL & PARTNERS•INC

Architecture • Engineering • Planning Interior Design • Landscape Architecture 2601 South Bayshore Drive Suite 1000 Miami, Florida 33133 (305) 859-2050 Fax (305) 860-3700

PREPARED FOR/OWNER: CITY OF KEY WEST, FL P. O. BOX 1409 3140 FLAGLER AVENUE KEY WEST, FL 33041



PROJECT NAM

TRUMAN WATERFRONT PARK

PROJECT LOCATION/ADDRESS:
TRUMAN WATERFRONT PARK
WEST OF FORT STREET AND THE
TRUMAN ANNEX DEVELOPMENT,
NORTH OF KEY WEST NAVAL BASE

SUB-CONSULTANT INFORMATION:

PROFESSIONAL SEAL:



SUBMITTAL DESCRIPTION / MILESTONE:

HARC - Submittal Not for Construction AUGUST 01, 2015

	REVISIO
- 1	

P31

P-1

P-3 Silver Metallic

P-2

REVISIONS:

DRAWING SHEET INFORMATION

BA PROJECT NO.: 14041

SCALE: DATE:

DATE: AUG 01, 2015 DRAWN BY: MS

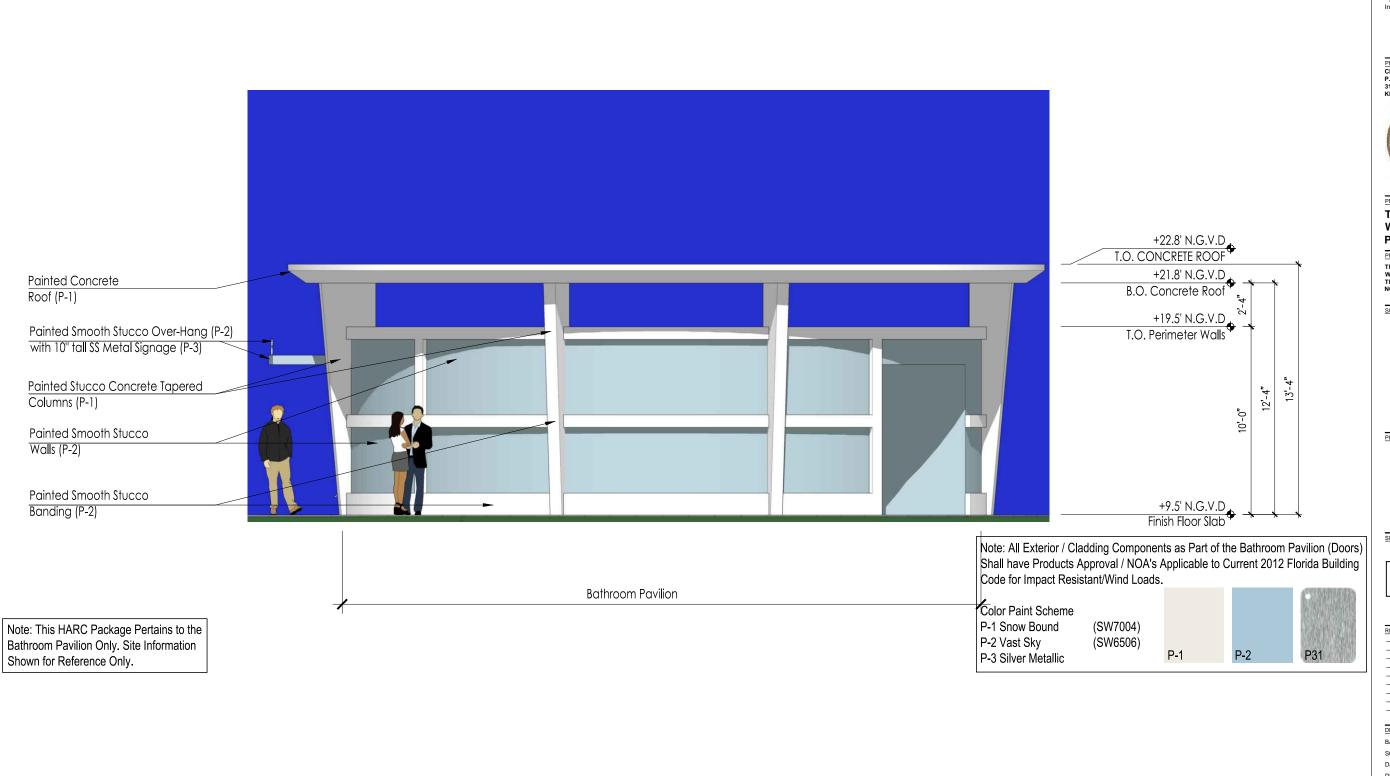
CHECKED BY: S

DRAWING TITLE:

BATHROOM PAVILION EAST ELEVATION

SHEET NO.

Shown for Reference Only.



ba

BERMELLO AJAMIL & PARTNERS•INC

Architecture • Engineering • Planning Interior Design • Landscape Architecture 2601 South Bayshore Drive Suite 1000 Miami, Florida 33133 (305) 859-2050 Fax (305) 860-3700

PREPARED FOR/OWNER: CITY OF KEY WEST, FL P. O. BOX 1409 3140 FLAGLER AVENUE KEY WEST, FL 33041



PROJECT NAME:

TRUMAN WATERFRONT PARK

PROJECT LOCATION/ADDRESS:
TRUMAN WATERFRONT PARK
WEST OF FORT STREET AND THE
TRUMAN ANNEX DEVELOPMENT,
NORTH OF KEY WEST NAVAL BASE

SUB-CONSULTANT INFORMATION:

PROFESSIONAL SEAL:



SUBMITTAL DESCRIPTION / MILESTONE:

HARC - Submittal Not for Construction AUGUST 01, 2015

REVISIONS:

AUG 01, 2015

DRAWING SHEET INFORMATI

BA PROJECT NO.: 14041

SCALE:

DATE: DRAWN BY:

CHECKED BY: S

DRAWING TITLE:

BATHROOM PAVILION WEST ELEVATION

SHEET NO.









THE FOLLOWING ELEVATIONS ARE EXAMPLES ILLUSTRATING THE OPPORTUNITY FOR THE EXTERIOR WALLS OF THE BATHROOM PAVILION TO BECOME A "CANVAS" FOR ART-WORK TO BE DISPLAYED WITHIN THE PARK. THE GRAPHICS SHOWN ARE NOT INTENDED TO BE SPECIFIC RECOMMENDED ART, RATHER EXAMPLES OF A WIDE RANGE OF ARTISTIC STYLES.

BATHROOM PAVILION - ART-WALL ELEVATIONS



BERMELLO AJAMIL & PARTNERS INC

PREPARED FOR/OWNER: CITY OF KEY WEST, FL P. O. BOX 1409 3140 FLAGLER AVENUE KEY WEST, FL 33041



PROJECT NAME: TRUMAN WATERFRONT PARK

TRUMAN WATERFRONT PARK
WEST OF FORT STREET AND THE
TRUMAN ANNEX DEVELOPMENT,
NORTH OF KEY WEST NAVAL BASE

SUB-CONSULTANT INFORMATION:





Not for Construction AUGUST 01, 2015

REVIS	SIONS:	
_		
_		
_		
_		
_		

SCALE:

DRAWN BY:

CHECKED BY: CADD FILE:

BATHROOM PAVILION "ART-WALL" ELEVATIONS

A-07





Architecture • Engineering • Planning Interior Design • Landscape Architecture 2601 South Bayshore Drive Suite 1000 Miami, Florida 33133 (305) 859-2050 Fax (305) 860-3700

PREPARED FOR/OWNER: CITY OF KEY WEST, FL P. O. BOX 1409 3140 FLAGLER AVENUE KEY WEST, FL 33041



PROJECT NAME:

TRUMAN WATERFRONT PARK

PROJECT LOCATION/ADDRESS:
TRUMAN WATERFRONT PARK
WEST OF FORT STREET AND THE
TRUMAN ANNEX DEVELOPMENT,
NORTH OF KEY WEST NAVAL BASE

SUB-CONSULTANT INFORMATION:

PROFESSIONAL SEAL:



SUBMITTAL DESCRIPTION / MILESTONE:

HARC - Submittal Not for Construction AUGUST 01, 2015

REVISIONS:

DRAWING SHEET INFORMATION

BA PROJECT NO.: 14041

SCALE:

DATE: AUG 01, 2
DRAWN BY: MS


CHECKED BY: SE

DRAWING TITLE:

BATHROOM PAVILION PERSPECTIVE VIEW

SHEET NO.

A-08





Architecture • Engineering • Planning Interior Design • Landscape Architecture 2601 South Bayshore Drive Suite 1000 Miami, Florida 33133 (305) 859-2050 Fax (305) 860-3700

PREPARED FOR/OWNER: CITY OF KEY WEST, FL P. O. BOX 1409 3140 FLAGLER AVENUE KEY WEST, FL 33041



PROJECT NAME:

TRUMAN WATERFRONT PARK

PROJECT LOCATION/ADDRESS: TRUMAN WATERFRONT PARK
WEST OF FORT STREET AND THE
TRUMAN ANNEX DEVELOPMENT,
NORTH OF KEY WEST NAVAL BASE

SUB-CONSULTANT INFORMATION:

PROFESSIONAL SEAL:



SUBMITTAL DESCRIPTION / MILESTONE:

HARC - Submittal Not for Construction AUGUST 01, 2015

ĸ	E.	V	৷১	IU	IN	১	

DRAWING SHEET INFORMATION


BA PROJECT NO.: 14041

SCALE:

AUG 01, 2015 DATE: DRAWN BY:

CHECKED BY: CADD FILE:

BATHROOM PAVILION PERSPECTIVE VIEW





Architecture • Engineering • Planning Interior Design • Landscape Architecture 2601 South Bayshore Drive Suite 1000 Miami, Florida 33133 (305) 859-2050 Fax (305) 860-3700

PREPARED FOR/OWNER:
CITY OF KEY WEST, FL
P. O. BOX 1409
3140 FLAGLER AVENUE
KEY WEST, FL 33041



PROJECT NAME:

TRUMAN WATERFRONT PARK

PROJECT LOCATION/ADDRESS:
TRUMAN WATERFRONT PARK
WEST OF FORT STREET AND THE
TRUMAN ANNEX DEVELOPMENT,
NORTH OF KEY WEST NAVAL BASE

SUB-CONSULTANT INFORMATION:

PROFESSIONAL SEAL:



SUBMITTAL DESCRIPTION / MILESTONE:

HARC - Submittal Not for Construction AUGUST 01, 2015

ĸ	E	V	15	IC	N	ঠ	

DRAWING SHEET INFORMATION
BA PROJECT NO.: 14041

SCALE:

DATE: AUG 01, 2015 DRAWN BY: MS

CHECKED BY: SB
CADD FILE:

DRAWING TITL

BATHROOM PAVILION PERSPECTIVE VIEW

CHEET NO

A-10





Architecture • Engineering • Planning Interior Design • Landscape Architecture 2601 South Bayshore Drive Suite 1000 Miami, Florida 33133 (305) 859-2050 Fax (305) 860-3700

PREPARED FOR/OWNER: CITY OF KEY WEST, FL P. O. BOX 1409 3140 FLAGLER AVENUE KEY WEST, FL 33041



PROJECT NAME:

TRUMAN WATERFRONT PARK

PROJECT LOCATION/ADDRESS: TRUMAN WATERFRONT PARK
WEST OF FORT STREET AND THE
TRUMAN ANNEX DEVELOPMENT,
NORTH OF KEY WEST NAVAL BASE

SUB-CONSULTANT INFORMATION:

PROFESSIONAL SEAL:



SUBMITTAL DESCRIPTION / MILESTONE:

HARC - Submittal Not for Construction AUGUST 01, 2015

REVISIO	NS:

DRAWING SHEET INFORMATION

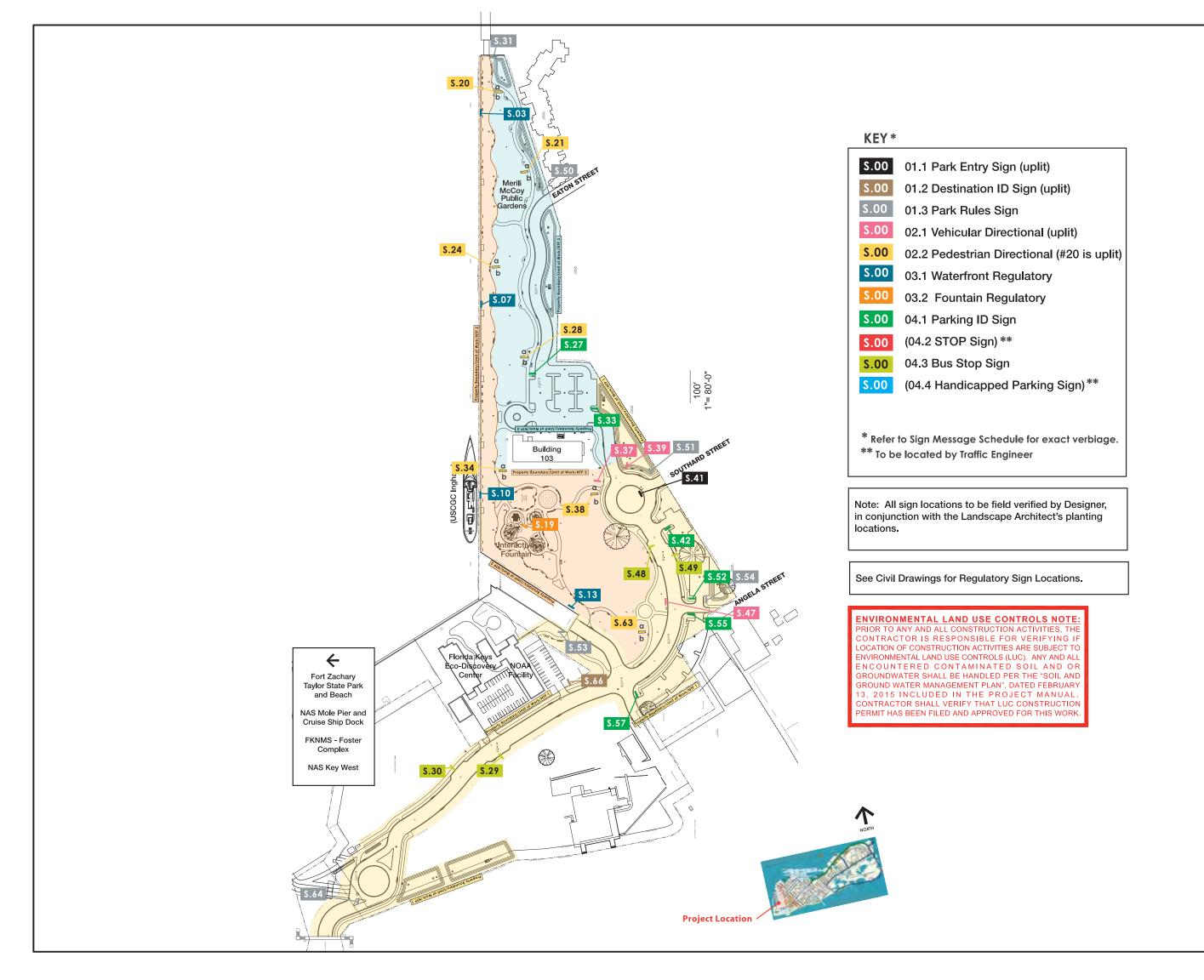
BA PROJECT NO.: 14041

SCALE: AUG 01, 2015 DATE:

DRAWN BY: CHECKED BY: CADD FILE:

BATHROOM PAVILION PERSPECTIVE VIEW







Architecture • Engineering • Planning Interior Design • Landscape Architecture 2601 South Bayshore Drive Suite 1000 Miami, Florida 33133 (305) 859-2050 Fax (305) 860-3700

PREPARED FOR/OWNER: CITY OF KEY WEST, FL P. O. BOX 1409 3140 FLAGLER AVENUE KEY WEST, FL 33041



PROJECT NAME

TRUMAN WATERFRONT PARK

PROJECT LOCATION/ADDRESS:

TRUMAN WATERFRONT PARK WEST OF FORT STREET AND THE TRUMAN ANNEX DEVELOPMENT, NORTH OF KEY WEST NAVAL BASE

SUB-CONSULTANT INFORMATION:



4649 ponce de leon blvd. suite 401 coral gables, florida 33146 305.669.2550

PROFESSIONAL SEAL:



NAME OF PROFESSIONAL FLORIDA REGISTERED DISCIPLINE LICENSE No.:

SUBMITTAL DESCRIPTION / MILESTONE

100% Design Documentation Drawings July 13, 2015

(EVI	SIUNS:	
_		
_		
_		
_		
_		
_		

DRAWING SHEET INFORMATION

 BA PROJECT NO:
 14041

 SCALE:
 as noted

 DATE:
 13 July, 2015

 DRAWN BY:
 cra

 CHECKED BY:
 -

DRAWING TITLE:


Wayfinding System: Sign Location Plan

SHEET N

WS-Loc. Plan



Concept 1 - Southard Street Roundabout





Architecture • Engineering • Planning Interior Design • Landscape Architectur 2601 South Bayshore Drive Suite 1000 Miami, Florida 33133 Fax (305) 860-3700

PREPARED FOR/OWNER CITY OF KEY WEST, FL



TRUMAN

WATERFRONT PARK

PROJECT LOCATION/ADDRESS:

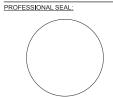
TRUMAN WATERFRONT PARK
WEST OF FORT STREET AND THE
TRUMAN ANNEX DEVELOPMENT,
NORTH OF KEY WEST NAVAL BASE

SUB-CONSULTANT INFORMATION:



tgadesign

4649 ponce de leon blvd. suite 401 coral gables, florida 33146



NAME OF PROFESSIONAL FLORIDA REGISTERED DISCIPLINE LICENSE No.:

SUBMITTAL DESCRIPTION / MILESTONE

100% Design Juy 13, 2015

DRAWING SHEET INFORMATION BA PROJECT NO.: 14041

13 July, 2015 cra

CHECKED BY:

Wayfinding System: Park Entrance Sign

WS-01.1

GENERAL NOTES: SIGN FABRICATOR TO PROVIDE A BARRIER OF BITUMINOUS COATING, PAINT, OR OTHER MEDIUM TO PREVENT GALVANIC ACTION FROM OCCURING DUE TO DISSIMILAR METALS COMING INTO CONTACT.


THE CORNERS OF ALL SIGNS MUST BE RADIUSED 1/8"

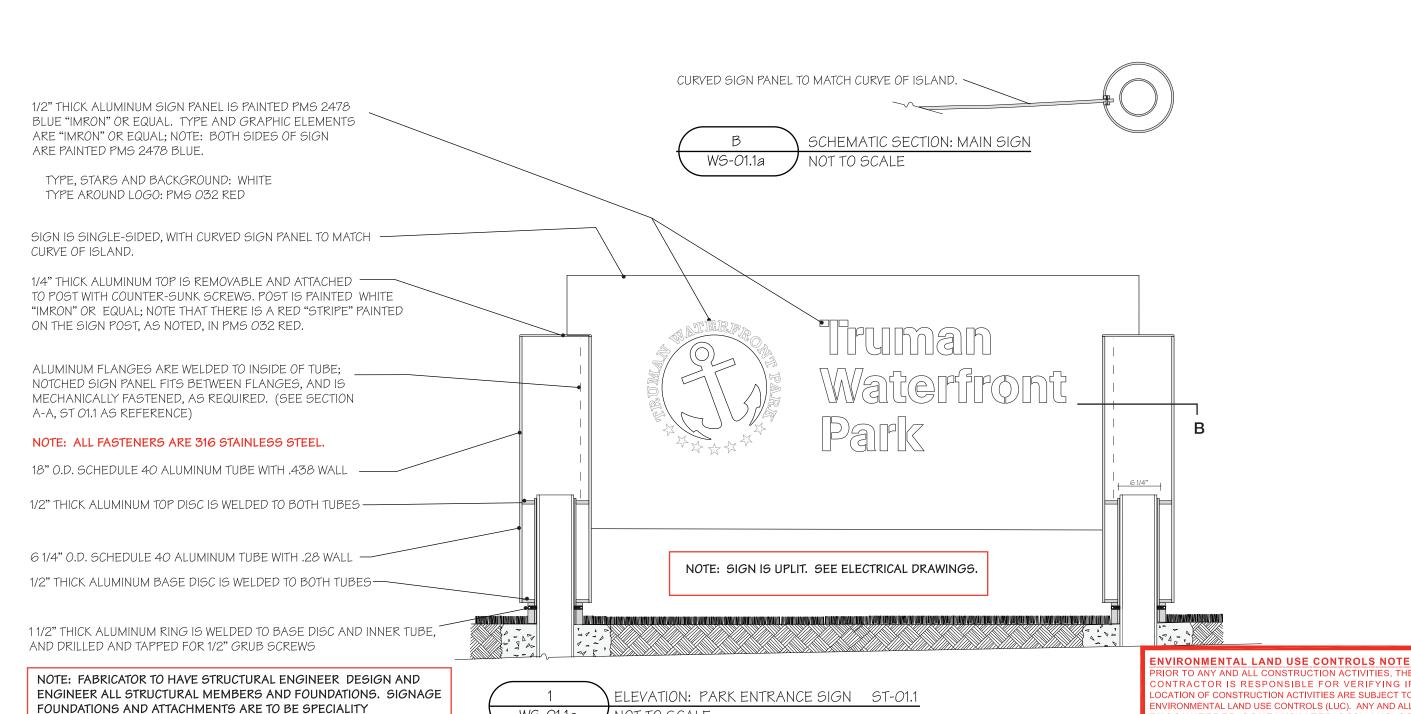
ENGINEERED ITEMS. CONTRACTOR, AS PART OF BID AND SERVICES,

SHALL PROVIDE ENGINEERED STRUCTURAL DESIGN, PER F.B.C., FOR

OF ALL ITEMS SHOWN.

ALL COMPONENTS, ATTACHMENTS, FOUNDATIONS AND INSTALLATION





NOT TO SCALE

WS-01.1a

ba

BERMELLO AJAMIL & PARTNERS'INC

Architecture • Engineering • Planning Interior Design • Landscape Architectur 2601 South Bayshore Drive Suite 1000 Miami, Florida 33133 (305) 859-2050 Fax (305) 860-3700

PREPARED FOR/OWNER: CITY OF KEY WEST, FL P. O. BOX 1409 3140 FLAGLER AVENUE KEY WEST, FL 33041



PROJECT NAM

TRUMAN WATERFRONT PARK

PROJECT LOCATION/ADDRESS:

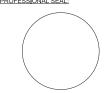
TRUMAN WATERFRONT PARK
WEST OF FORT STREET AND THE
TRUMAN ANNEX DEVELOPMENT,
NORTH OF KEY WEST NAVAL BASE

SUB-CONSULTANT INFORMATION:



4649 ponce de leon blvd. suite 401 coral gables, florida 33146 305.669.2550 www.tgadesign.com

PROFESSIONAL SEAL:



NAME OF PROFESSIONAL FLORIDA REGISTERED DISCIP

SUBMITTAL DESCRIPTION / MILESTONE

100% Design Documentation Drawings

July 13, 2015

DRAWING SHEET INFORMATION

BA PROJECT NO.: 14041

SCALE: as noted

DATE: 13 July, 2015

DRAWN BY: cra

CHECKED BY: --

REVISIONS

DRAWING TITLE:

Wayfinding System: Park Entrance Sign Details

SHEET NO.

ENCOUNTERED CONTAMINATED SOIL AND OF

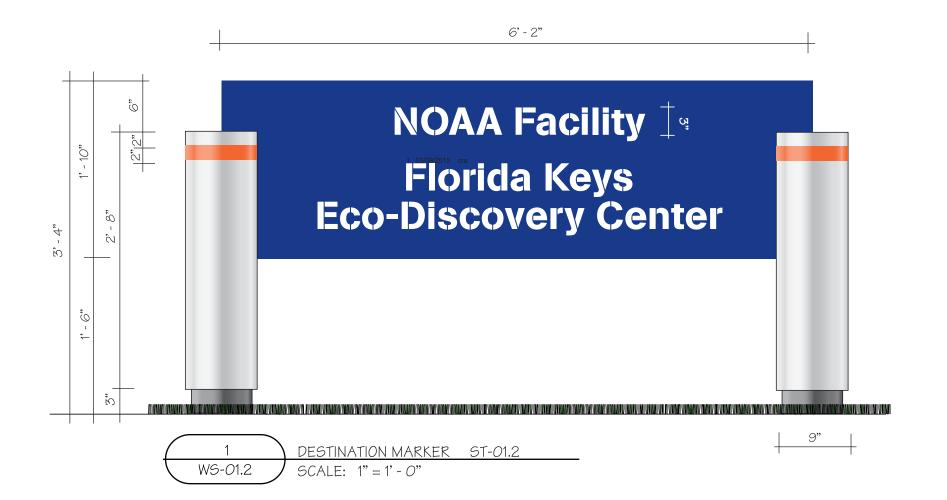
GROUNDWATER SHALL BE HANDLED PER THE "SOIL AND

GROUND WATER MANAGEMENT PLAN", DATED FEBRUARY 13. 2015 INCLUDED IN THE PROJECT MANUAL.

CONTRACTOR SHALL VERIFY THAT LUC CONSTRUCTION

PERMIT HAS BEEN FILED AND APPROVED FOR THIS WORK

WS-01.1a



BERMELLO AJAMII & PARTNERS · INC

Architecture • Engineering • Planning Interior Design • Landscape Architecture 2601 South Bayshore Drive Suite 1000 Miami, Florida 33133 (305) 859-2050 Fax (305) 860-3700

PREPARED FOR/OWNER: CITY OF KEY WEST, FL P. O. BOX 1409 3140 FLAGLER AVENUE KEY WEST, FL 33041



TRUMAN WATERFRONT PARK

PROJECT LOCATION/ADDRESS:

TRUMAN WATERFRONT PARK WEST OF FORT STREET AND THE TRUMAN ANNEX DEVELOPMENT, NORTH OF KEY WEST NAVAL BASE

SUB-CONSULTANT INFORMATION:



4649 ponce de leon blvd. suite 401 coral gables, florida 33146 305.669.2550

www.tgadesign.com

PROFESSIONAL SEAL:



SUBMITTAL DESCRIPTION / MILESTONE:

JuLY 13, 2015

REV	ISIONS:	
_		
_		
_		

DRAWING SHEET INFORMATION

BA PROJECT NO.: 14041 SCALE: as noted DATE: 13 July, 2015

CHECKED BY: --

DRAWING TITLE:

Wayfinding System: Destination Marker

ENVIRONMENTAL LAND USE CONTROLS NOTE: PRIOR TO ANY AND ALL CONSTRUCTION ACTIVITIES, THE CONTRACTOR IS RESPONSIBLE FOR VERIFYING IF

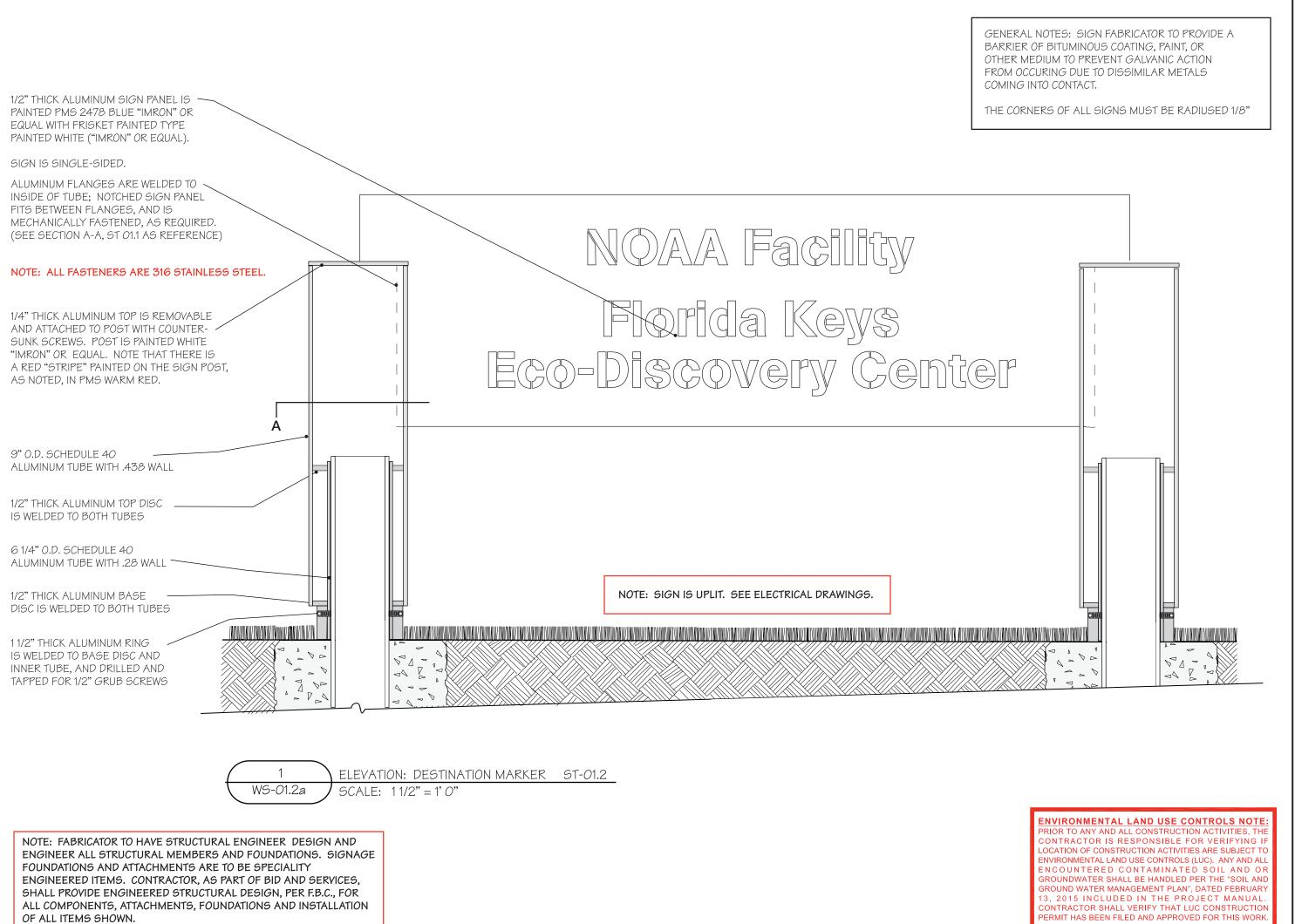
LOCATION OF CONSTRUCTION ACTIVITIES ARE SUBJECT TO NVIRONMENTAL LAND USE CONTROLS (LUC). ANY AND ALL

NCOUNTERED CONTAMINATED SOIL AND OR GROUNDWATER SHALL BE HANDLED PER THE "SOIL AND

GROUND WATER MANAGEMENT PLAN", DATED FEBRUARY

13, 2015 INCLUDED IN THE PROJECT MANUAL CONTRACTOR SHALL VERIFY THAT LUC CONSTRUCTION PERMIT HAS BEEN FILED AND APPROVED FOR THIS WORK

WS-01.2





BERMELLO AJAMIL & PARTNERS • INC

Architecture • Engineering • Planning

Interior Design • Landscape Architecture 2601 South Bayshore Drive Suite 1000 Miami, Florida 33133 (305) 859-2050 Fax (305) 860-3700

PREPARED FOR/OWNER: CITY OF KEY WEST, FL P. O. BOX 1409 3140 FLAGLER AVENUE



PROJECT NAME

TRUMAN WATERFRONT PARK

PROJECT LOCATION/ADDRESS:

TRUMAN WATERFRONT PARK
WEST OF FORT STREET AND THE
TRUMAN ANNEX DEVELOPMENT,
NORTH OF KEY WEST NAVAL BASE

SUB-CONSULTANT INFORMATION:



4649 ponce de leon blvd. suite 401 coral gables, florida 33146 305.669.2550 www.tgadesign.com

PROFESSIONAL SEAL:



NAME OF PROFESSIONAL FLORIDA REGISTERED DISCIPLINE LICENSE No.:

SUBMITTAL DESCRIPTION / MILESTONE:

100% Design ocumentation Drawin JuLY 13. 2015

-		
-		
-		

DRAWING SHEET INFORMATION

BA PROJECT NO.: 14041

SCALE: as noted

DATE: 13 July, 2015

DRAWN BY: cra

CHECKED BY: -


DRAWING TITLE:

Wayfinding System:
Destination Marker Details

SHEET

WS-01.2a

NOTE: FINAL VERBLAGE TO BE CONFIRMED; SIZE OF SIGN PANEL MAY CHANGE.





Welcome to the Park! Please abide by the following rules:

Park Hours: 7:00 am to 11:00 pm (Sec. 26-100)

No alcoholic beverages (Sec. 26-97)

No unleashed animals (Sec. 10-4)

No animals, leashed or unleashed, on any playing surfaces (Sec. 26-101)

All bicycles must be properly secured to designated bicycle racks when not in actual use (Sec. 26-101)

No camping (Sec. 62-4)

No lying on tables and/or benches (Sec. 26-101)

Diving or jumping, or causing another person to fall, dive or jump from any pier or quay is prohibited.

Climbing or walking, standing or sitting upon railings, walls, monuments, or upon any other public property that is not designed or designated for such purposes is prohibited.

Depositing trash, refuse, debris, or fishing line unless in a receptacle provided for such purpose is prohibited.

Skateboarding or rollerblading on any pier or quay surface that is not designed or designated for the purpose of foot or bicycle travel is prohibited.

Cutting bait or cleaning fish is discouraged on any surface of a pier or quay that is not designed or designated for such purpose.

Thank you for not smoking (Sec. 26-101)

WS-01.3

PARK REGULATORY SIGN PRELIMINARY VERBIAGE NOT TO SCALAE

ENVIRONMENTAL LAND USE CONTROLS NOTE OR TO ANY AND ALL CONSTRUCTION ACTIVITIES CONTRACTOR IS RESPONSIBLE FOR VERIFYING LOCATION OF CONSTRUCTION ACTIVITIES ARE SUBJECT T ENVIRONMENTAL LAND USE CONTROLS (LUC). ANY AND AL ENCOUNTERED CONTAMINATED SOIL AND O GROUNDWATER SHALL BE HANDLED PER THE "SOIL AN GROUND WATER MANAGEMENT PLAN", DATED FEBRUARY 13, 2015 INCLUDED IN THE PROJECT MANUAL CONTRACTOR SHALL VERIFY THAT LUC CONSTRUCTION PERMIT HAS BEEN FILED AND APPROVED FOR THIS WORL



BERMELLO AJAMIL & PARTNERS · INC

Architecture • Engineering • Planning 2601 South Bayshore Drive Suite 1000 Miami, Florida 33133 (305) 859-2050 Fax (305) 860-3700

PREPARED FOR/OWNER CITY OF KEY WEST, FL P. O. BOX 1409 3140 FLAGLER AVENUE KEY WEST, FL 33041



TRUMAN WATERFRONT PARK

PROJECT LOCATION/ADDRESS:

TRUMAN WATERFRONT PARK WEST OF FORT STREET AND THE TRUMAN ANNEX DEVELOPMENT, NORTH OF KEY WEST NAVAL BASE

SUB-CONSULTANT INFORMATION:



4649 ponce de leon blvd suite 401 coral gables, florida 33146 www.tgadesign.com

PROFESSIONAL SEAL:



NAME OF PROFESSIONAL FLORIDA REGISTERED DISCIPLINE LICENSE No.:

SUBMITTAL DESCRIPTION / MILESTONE:

100% Design Documentation Drawings

July 13, 2015

REVISIONS:				
_				
		-		
_				
_				

DRAWING SHEET INFORMATION BA PROJECT NO.: 14041

SCALE: DATE: 13 July, 2015

DRAWN BY: CHECKED BY: -

DRAWING TITLE:

Wayfinding System: Park Regulatory Sign

WS-01.3

1/4" THICK ALUMINUM SIGN PANEL PAINTED PMS 2478 BLUE "IMRON" OR EQUAL WITH FRISKET PAINTED TYPE AND GRAPHIC ELEMENTS "IMRON" OR EQUAL, AS NOTED BELOW. -

TYPE, STARS AND BACKGROUND: WHITE TYPE AROUND LOGO: PMS 032 RED



Welcome to the Parkl Please abide by the following rules:

Park Hours: 7:00 am to 11:00 pm (Sec. 26-100)

No alcoholic beverages (Sec. 26-97)

No unleashed animals (Sec. 10-4)

No animals, leashed or unleashed, on any playing surfaces (Sec. 26-101)

All bigycles must be properly secured to designated bicycle racks when not in actual use (Sec. 26-101)

............

No camping (Sec. 62-4)

No lying on tables and/or benches (Sec. 26-101)

Diving or jumping, or causing another person to fall, dive or jump from any pier or quay is prohibited.

Climbing or walking, standing or sitting upon railings, walls, monuments, or upon any other public property that is not designed or designated for such purposes is prohibited.

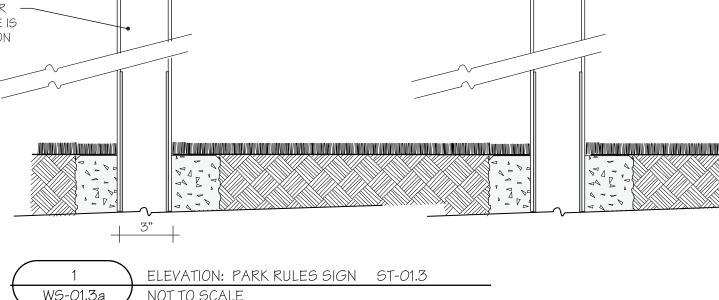
Depositing trash, refuse, debris, or fishing line unless in a receptacle provided for such purpose is prohibited.

Skateboarding or rollerblading on any pier or quay surface that is not designed or designated for the purpose of foot or bicycle travel is prohibited.

Cutting bait of cleaning fish is discouraged on any surface of a pier of quay that is not designed or designated for such purpose.

Thank you for not smoking (Sec. 26-101)

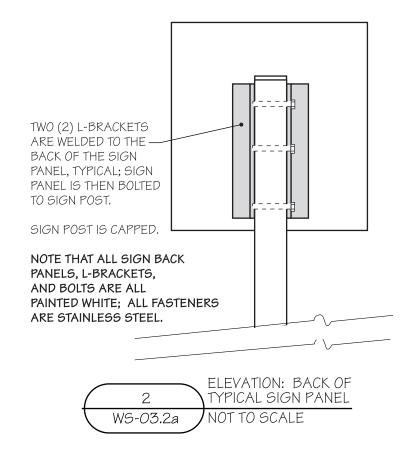
3" O.D. ALUMINUM TUBE. PAINTED WHITE "IMRON" OR EQUAL. NOTE THAT THERE IS A RED "STRIPE" PAINTED ON SIGN POST, AS NOTED, IN PMS 032 RED.



GENERAL NOTES: SIGN FABRICATOR TO PROVIDE A BARRIER OF BITUMINOUS COATING, PAINT, OR OTHER MEDIUM TO PREVENT GALVANIC ACTION FROM OCCURING DUE TO DISSIMILAR METALS COMING INTO CONTACT.

THE CORNERS OF ALL SIGNS MUST BE RADIUSED 1/8"

NOTE: ALL FASTENERS ARE 316 STAINLESS STEEL.



NOTE: FABRICATOR TO HAVE STRUCTURAL ENGINEER DESIGN AND ENGINEER ALL STRUCTURAL MEMBERS AND FOUNDATIONS. SIGNAGE FOUNDATIONS AND ATTACHMENTS ARE TO BE SPECIALITY ENGINEERED ITEMS. CONTRACTOR, AS PART OF BID AND SERVICES. SHALL PROVIDE ENGINEERED STRUCTURAL DESIGN, PER F.B.C., FOR ALL COMPONENTS, ATTACHMENTS, FOUNDATIONS AND INSTALLATION OF ALL ITEMS SHOWN.

FABRICATOR TO VERIFY NEED FOR BREAK-AWAY BASES.

ENVIRONMENTAL LAND USE CONTROLS NOTE: PRIOR TO ANY AND ALL CONSTRUCTION ACTIVITIES, THE CONTRACTOR IS RESPONSIBLE FOR VERIFYING IF LOCATION OF CONSTRUCTION ACTIVITIES ARE SUBJECT T NVIRONMENTAL LAND USE CONTROLS (LUC). ANY AND ALI NCOUNTERED CONTAMINATED SOIL AND OF ROUNDWATER SHALL BE HANDLED PER THE "SOIL AND GROUND WATER MANAGEMENT PLAN", DATED FEBRUARY 13, 2015 INCLUDED IN THE PROJECT MANUAL. CONTRACTOR SHALL VERIFY THAT LUC CONSTRUCTION ERMIT HAS BEEN FILED AND APPROVED FOR THIS WORK



Architecture • Engineering • Planning nterior Design • Landscape Architecture 2601 South Bayenere Drive Suite 1000 Miami, Florida 33133 (305) 859-2050 Fax (305) 860-3700

CITY OF KEY WEST, FL P. O. BOX 1409 3140 FLAGLER AVENUE KEY WEST, FL 33041



TRUMAN WATERFRONT PARK

PROJECT LOCATION/ADDRESS:

TRUMAN WATERFRONT PARK WEST OF FORT STREET AND THE TRUMAN ANNEX DEVELOPMENT. NORTH OF KEY WEST NAVAL BASE

SUB-CONSULTANT INFORMATION:



4649 ponce de leon blvd. suite 401 coral gables, florida 33146 305.669.2550 www.tgadesign.com

PROFESSIONAL SEAL:



NAME OF PROFESSIONAL FLORIDA REGISTERED DISCIPLINE LICENSE No.:

100% Design Documentation Drawings July 13, 2015

VISIONS:				
_				
_				
_				
_				
-				

DRAWING SHEET INFORMATION

BA PROJECT NO.: 14041 SCALE: as noted DATE: 13 July, 2015 DRAWN BY: CHECKED BY:

Wayfinding System: Park Regulatory Sign Details

WS-01.3a





Architecture • Engineering • Planning Interior Design • Landscape Architecture 2601 South Bayshore Drive Suite 1000 Miami, Florida 33133

Fax (305) 860-3700

PREPARED FOR/OWNER: CITY OF KEY WEST, FL P. O. BOX 1409 3140 FLAGLER AVENUE KEY WEST, FL 33041



TRUMAN WATERFRONT PARK

PROJECT LOCATION/ADDRESS:

TRUMAN WATERFRONT PARK WEST OF FORT STREET AND THE TRUMAN ANNEX DEVELOPMENT, NORTH OF KEY WEST NAVAL BASE

SUB-CONSULTANT INFORMATION:



4649 ponce de leon blvd. suite 401 coral gables, florida 33146 305.669.2550 www.tgadesign.com



SUBMITTAL DESCRIPTION / MILESTONE

July 13, 2015

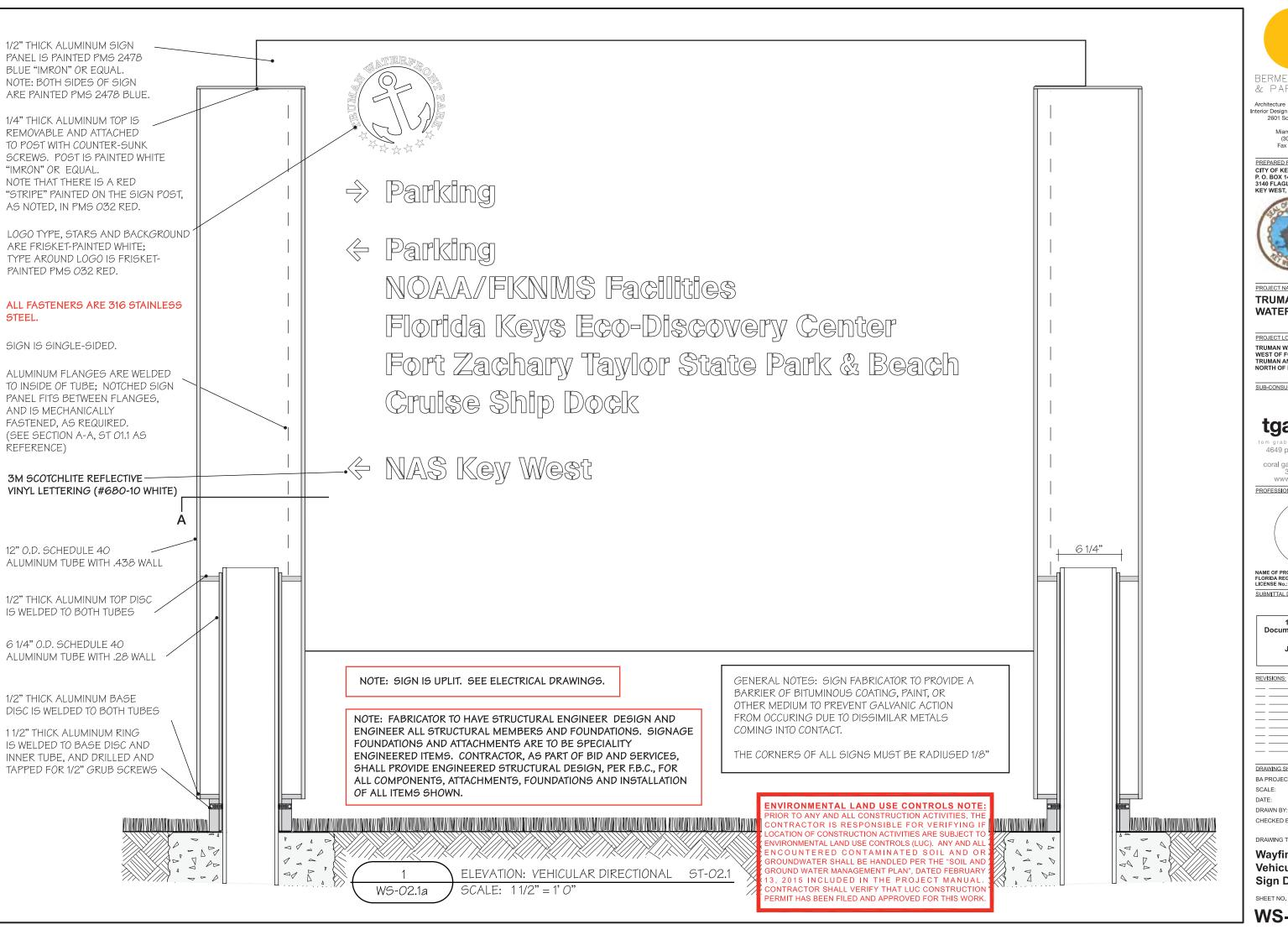
REVISIONS:				
_				
	$\overline{}$			
_				
_				

DRAWING SHEET INFORMATION

BA PROJECT NO.: 14041 SCALE: as noted DATE: 13 July, 2015 DRAWN BY: CHECKED BY:

Wayfinding System: **Vehicular Directional Sign**

WS-02.1





& PARTNERS · INC

Architecture • Engineering • Planning Interior Design • Landscape Architecture 2601 South Bayshore Drive Suite 1000 Miami, Florida 33133

PREPARED FOR/OWNER: CITY OF KEY WEST, FL 3140 FLAGLER AVENUE KEY WEST, FL 33041



TRUMAN WATERFRONT PARK

PROJECT LOCATION/ADDRESS:

TRUMAN WATERFRONT PARK NORTH OF KEY WEST NAVAL BASE

SUB-CONSULTANT INFORMATION:



tgadesign

suite 401 coral gables, florida 33146 305.669.2550 www.tgadesign.com

PROFESSIONAL SEAL



SUBMITTAL DESCRIPTION / MILESTONE

100% Design

DRAWING SHEET INFORMATION

BA PROJECT NO.: 14041 13 July, 2015

DRAWN BY: CHECKED BY:

Wayfinding System: Vehicular Directional Sign Details

WS-02.1a



ENVIRONMENTAL LAND USE CONTROLS NOTE: PRIOR TO ANY AND ALL CONSTRUCTION ACTIVITIES, THE CONTRACTOR IS RESPONSIBLE FOR VERIFYING IF LOCATION OF CONSTRUCTION ACTIVITIES ARE SUBJECT TO ENVIRONMENTAL LAND USE CONTROLS (LUC). ANY AND ALL ENCOUNTERED CONTAMINATED SOIL AND OR GROUNDWATER SHALL BE HANDLED PER THE "SOIL AND GROUND WATER MANAGEMENT PLAN", DATED FEBRUARY 13, 2015 INCLUDED IN THE PROJECT MANUAL CONTRACTOR SHALL VERIFY THAT LUC CONSTRUCTIO PERMIT HAS BEEN FILED AND APPROVED FOR THIS WORK



Architecture • Engineering • Planning Interior Design • Landscape Architecture 2601 South Bayshore Drive Suite 1000 Miami, Florida 33133

& PARTNERS · INC

Fax (305) 860-3700

PREPARED FOR/OWNER: CITY OF KEY WEST, FL P. O. BOX 1409 3140 FLAGLER AVENUE KEY WEST, FL 33041



TRUMAN **WATERFRONT PARK**

PROJECT LOCATION/ADDRESS:

TRUMAN WATERFRONT PARK
WEST OF FORT STREET AND THE
TRUMAN ANNEX DEVELOPMENT,
NORTH OF KEY WEST NAVAL BASE

SUB-CONSULTANT INFORMATION:



om graboski associates, ir 4649 ponce de leon blvd. suite 401 coral gables, florida 33146 305.669.2550 www.tgadesign.com

PROFESSIONAL SEAL:



NAME OF PROFESSIONAL FLORIDA REGISTERED DISCIPLINE LICENSE No.:

SUBMITTAL DESCRIPTION / MILESTONE:

100% Design Documentation Drawings

July 13, 2015

REVISIONS:	
-	
-	

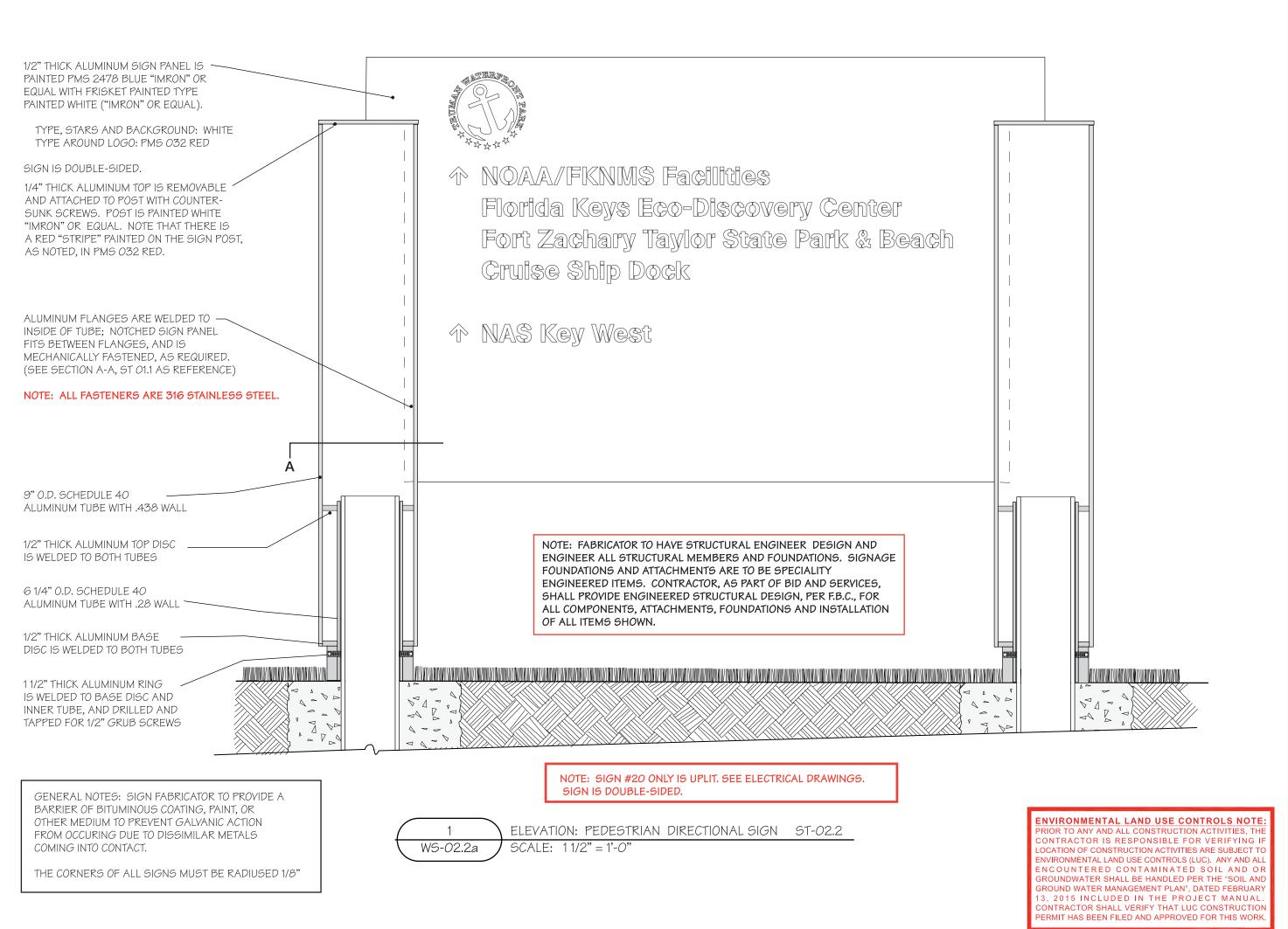
DRAWING SHEET INFORMATION BA PROJECT NO.: 14041

SCALE: as noted DATE: 13 July, 2015 DRAWN BY:

CHECKED BY:

Wayfinding System: **Pedestrian Directional Sign**

WS-02.2





BERMELLO AJAMI & PARTNERS · IN (

Architecture - Engineering - Hanning Interior Design - Landscape Architecture 2601 South Bayshore Drive Suite 1000 Miami, Florida 33133 (305) 859-2050 Fax (305) 860-3700

Architecture • Engineering • Planning

PREPARED FOR/OWNER:



TRUMAN WATERFRONT PARK

PROJECT LOCATION/ADDRESS:


TRUMAN WATERFRONT PARK
WEST OF FORT STREET AND THE
TRUMAN ANNEX DEVELOPMENT,
NORTH OF KEY WEST NAVAL BASE

SUB-CONSULTANT INFORMATION:



4649 ponce de leon blvd. suite 401 coral gables, florida 33146 305 669 2550 www.tgadesign.com

PROFESSIONAL SEAL:



NAME OF PROFESSIONAL FLORIDA REGISTERED DISCIPLINE LICENSE No.:

SUBMITTAL DESCRIPTION / MILESTONE 100% Design

JuLY 13, 2015

REVISIONS:

DRAWING SHEET INFORMATION

BA PROJECT NO.: 14041 DATE: 13 July, 2015 DRAWN BY: CHECKED BY:

Wayfinding System: Pedestrian Directional Sign Details

WS-02.2a



WS-03.1

WATERFRONT REGULATIONS SIGN ST-03.1

SCALE: 1" = 1' - 0"

1' - 0"



Welcome to the Waterfront! Please abide by the following rules:

No swimming or diving No unleashed animals No skateboards or roller blades No motorized vehicles No fish cleaning

WS-03.1

WATERFRONT REGULATIONS SIGN PRELIMINARY VERBIAGE SCALE: HALF SIZE

> ENVIRONMENTAL LAND USE CONTROLS NOTE RIOR TO ANY AND ALL CONSTRUCTION ACTIVITIES, THE ONTRACTOR IS RESPONSIBLE FOR VERIFYING I CATION OF CONSTRUCTION ACTIVITIES ARE SUBJECT T RONMENTAL LAND USE CONTROLS (LUC). ANY AND AL DUNDWATER SHALL BE HANDLED PER THE "SOIL AND OUND WATER MANAGEMENT PLAN" DATED FEBRUAR 3, 2015 INCLUDED IN THE PROJECT MANUAL ONTRACTOR SHALL VERIEV THAT LUC CONSTRUCTION ERMIT HAS BEEN FILED AND APPROVED FOR THIS WORK



BERMELLO AJAMI & PARTNERS · INC

Architecture • Engineering • Planning Interior Design • Landscape Architectur Suite 1000 Miami, Florida 33133 (305) 859-2050 Fax (305) 860-3700



TRUMAN WATERFRONT PARK

PROJECT LOCATION/ADDRESS:

TRUMAN WATERFRONT PARK WEST OF FORT STREET AND THE TRUMAN ANNEX DEVELOPMENT, NORTH OF KEY WEST NAVAL BASE

SUB-CONSULTANT INFORMATION:



4649 ponce de leon blvd suite 401 coral gables, florida 33146 305.669.2550 www.tgadesign.com

PROFESSIONAL SEAL:



NAME OF PROFESSIONAL FLORIDA REGISTERED DISCIPLINE LICENSE No.:

SUBMITTAL DESCRIPTION / MILESTONE

100% Design Documentation Drawing JuLY 13, 2015

REV	ISIONS:	
_		
_		

DRAWING SHEET INFORMATION

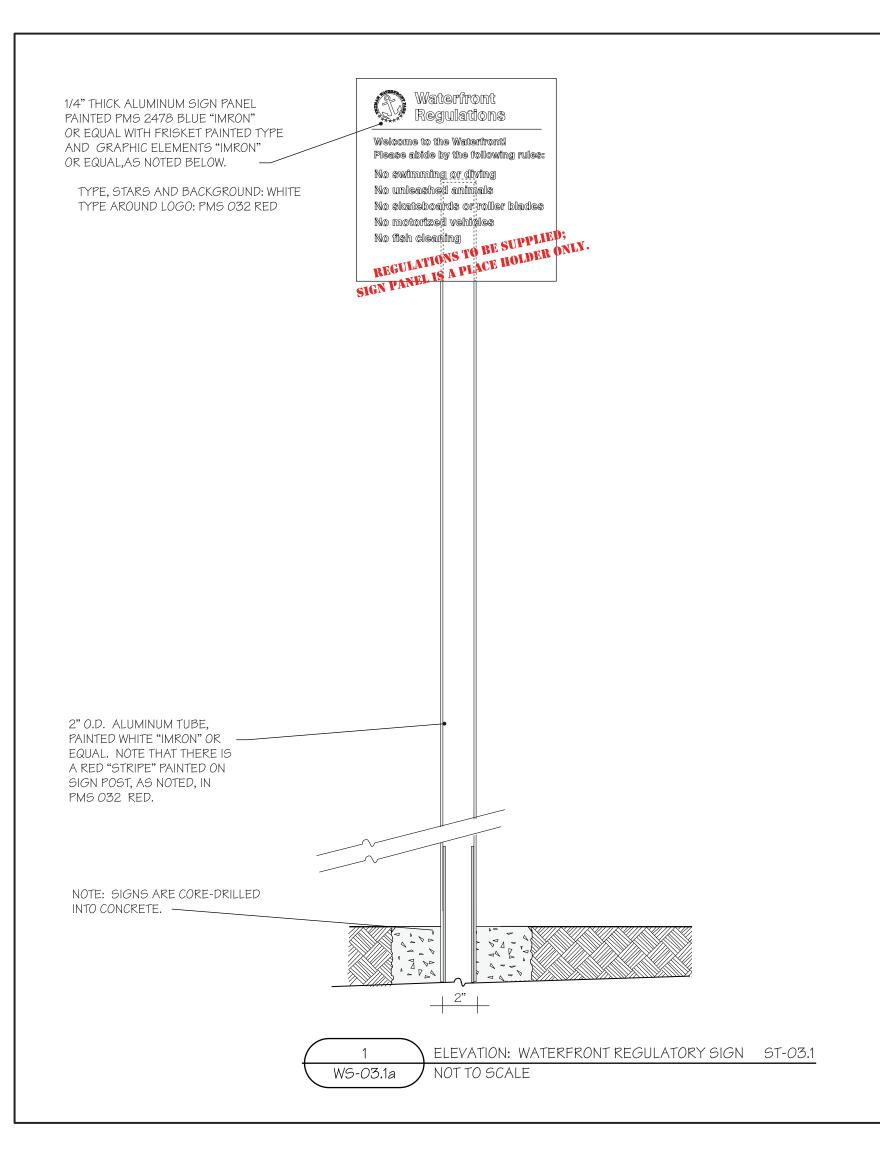
BA PROJECT NO.: 14041 SCALE: 13 July, 2015

DRAWN BY: CHECKED BY:

DRAWING TITLE:

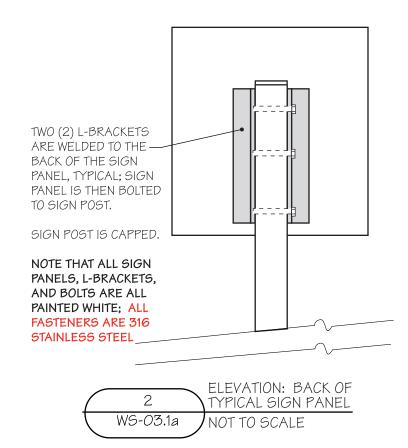
Waterfront Regulations Sign

WS-03.1



GENERAL NOTES: SIGN FABRICATOR TO PROVIDE A BARRIER OF BITUMINOUS COATING, PAINT, OR OTHER MEDIUM TO PREVENT GALVANIC ACTION FROM OCCURING DUE TO DISSIMILAR METALS COMING INTO CONTACT.

THE CORNERS OF ALL SIGNS MUST BE RADIUSED 1/8"



NOTE: FABRICATOR TO HAVE STRUCTURAL ENGINEER DESIGN AND ENGINEER ALL STRUCTURAL MEMBERS AND FOUNDATIONS. SIGNAGE FOUNDATIONS AND ATTACHMENTS ARE TO BE SPECIALITY ENGINEERED ITEMS. CONTRACTOR, AS PART OF BID AND SERVICES, SHALL PROVIDE ENGINEERED STRUCTURAL DESIGN, PER F.B.C., FOR ALL COMPONENTS, ATTACHMENTS, FOUNDATIONS AND INSTALLATION OF ALL ITEMS SHOWN.

> **ENVIRONMENTAL LAND USE CONTROLS NOTE:** PRIOR TO ANY AND ALL CONSTRUCTION ACTIVITIES, THE CONTRACTOR IS RESPONSIBLE FOR VERIFYING IF LOCATION OF CONSTRUCTION ACTIVITIES ARE SUBJECT TO ENVIRONMENTAL LAND USE CONTROLS (LUC). ANY AND ALL ENCOUNTERED CONTAMINATED SOIL AND OR ROUNDWATER SHALL BE HANDLED PER THE "SOIL AND GROUND WATER MANAGEMENT PLAN", DATED FEBRUARY 13, 2015 INCLUDED IN THE PROJECT MANUAL CONTRACTOR SHALL VERIFY THAT LUC CONSTRUCTION PERMIT HAS BEEN FILED AND APPROVED FOR THIS WORK



BERMELLO AJAMIL & PARTNERS · INC

Architecture • Engineering • Planning Interior Design • Landscape Architecture 2601 South Bayshore Drive Suite 1000 Miami, Florida 33133 (305) 859-2050 Fax (305) 860-3700

PREPARED FOR/OWNER: CITY OF KEY WEST, FL P. O. BOX 1409 3140 FLAGLER AVENUE KEY WEST, FL 33041



TRUMAN WATERFRONT PARK

PROJECT LOCATION/ADDRESS:

TRUMAN WATERFRONT PARK WEST OF FORT STREET AND THE TRUMAN ANNEX DEVELOPMENT, NORTH OF KEY WEST NAVAL BASE

SUB-CONSULTANT INFORMATION:



4649 ponce de leon blvd. suite 401 coral gables, florida 33146 305.669.2550 www.tgadesign.com

PROFESSIONAL SEAL:



NAME OF PROFESSIONAL FLORIDA REGISTERED DISCIPLINE LICENSE No.:

SUBMITTAL DESCRIPTION / MILESTONE:

100% Design Documentation Drawing

July 13, 2015

REV	ISIONS:	
		-
_		
_		

DRAWING SHEET INFORMATION BA PROJECT NO.: 14041

SCALE: DATE: 13 July, 2015 DRAWN BY: cra CHECKED BY: -


DRAWING TITLE:

Waterfront Regulations Sign Details

SHEET NO.

WS-03.1a

NOTE: FINAL VERBIAGE TO BE CONFIRMEN; STAR OF SIGN PANEL MAY CHANGE.





Enjoy the fountain! Please abide by the following rules:

Fountain Hours are XX:00 am to XX:00 pm

No glassware, food or beverages allowed

No animals, leashed or unleashed allowed

Shower before entering

Do not swallow the water

Persons with illness or nausea should not enter the fountain

The maximum number of waders allowed is XX.

WS-03.2

FOUNTAIN REGULATIONS SIGN PRELIMINARY VERBIAGE SCALE: QUARTER SIZE

ENVIRONMENTAL LAND USE CONTROLS NOTE ONTRACTOR IS RESPONSIBLE FOR VERIFYING I OCATION OF CONSTRUCTION ACTIVITIES ARE SUBJECT. , 2015 INCLUDED IN THE PROJECT MANUAL CONTRACTOR SHALL VERIEY THAT LUC CONSTRUCTION ERMIT HAS BEEN FILED AND APPROVED FOR THIS WOR



BERMELLO AJAMI & PARTNERS · IN

Architecture . Engineering . Planning



TRUMAN WATERFRONT PARK

PROJECT LOCATION/ADDRESS

TRUMAN WATERFRONT PARK WEST OF FORT STREET AND THE TRUMAN ANNEX DEVELOPMENT, NORTH OF KEY WEST NAVAL BASE

SUB-CONSULTANT INFORMATION:



suite 401 coral gables, florida 33146 305.669.2550 www.tgadesign.com

PROFESSIONAL SEAL:



NAME OF PROFESSIONAL FLORIDA REGISTERED DISCIPLINE LICENSE No.:

SUBMITTAL DESCRIPTION / MILESTONE

100% Design

July 13, 2015

REVISIONS:	

DRAWING SHEET INFORMATION BA PROJECT NO.: 14041 SCALE

13 July, 2015 DRAWN BY: CHECKED BY:

DRAWING TITLE:

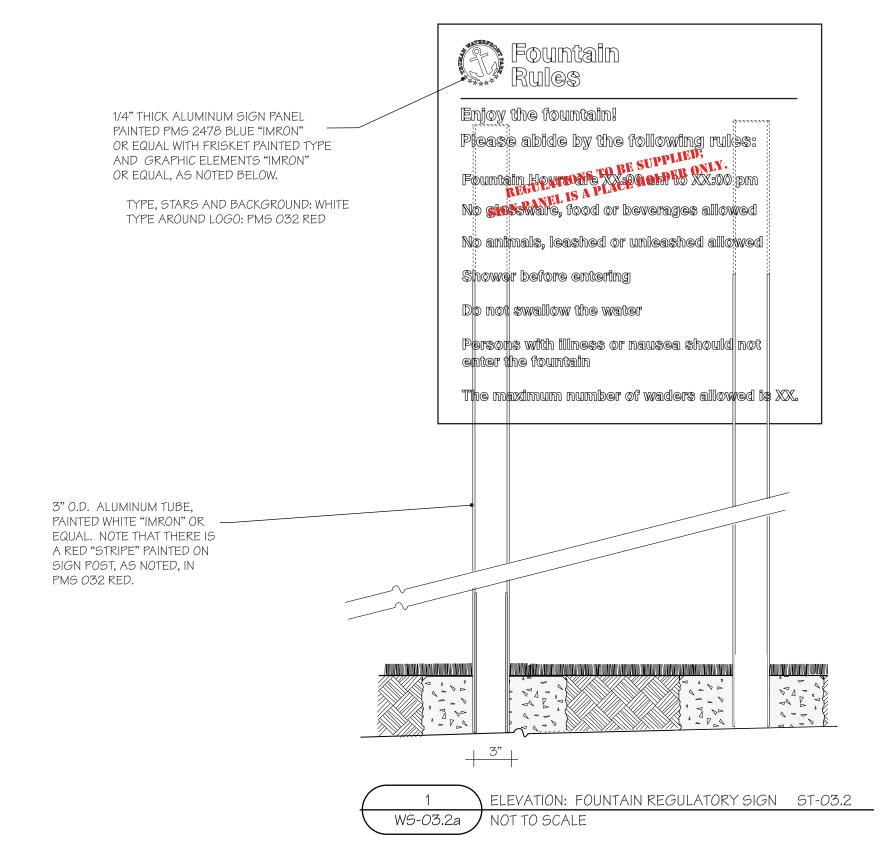
Fountain Regulations Sign

SHEET NO.

WS-03.2

GENERAL NOTES: SIGN FABRICATOR TO PROVIDE A BARRIER OF BITUMINOUS COATING, PAINT, OR OTHER MEDIUM TO PREVENT GALVANIC ACTION FROM OCCURING DUE TO DISSIMILAR METALS COMING INTO CONTACT.

THE CORNERS OF ALL SIGNS MUST BE RADIUSED 1/8"



TWO (2) L-BRACKETS ARE WELDED TO THE BACK OF THE SIGN PANEL, TYPICAL; SIGN PANEL IS THEN BOLTED TO SIGN POST. SIGN POST IS CAPPED. NOTE THAT ALL SIGN PANELS, L-BRACKETS, AND BOLTS ARE ALL PAINTED WHITE; ALL **FASTENERS ARE 316** STAINLESS STEEL. ELEVATION: BACK OF TYPICAL SIGN PANEL WS-03.2a NOT TO SCALE

> NOTE: FABRICATOR TO HAVE STRUCTURAL ENGINEER DESIGN AND ENGINEER ALL STRUCTURAL MEMBERS AND FOUNDATIONS. SIGNAGE FOUNDATIONS AND ATTACHMENTS ARE TO BE SPECIALITY ENGINEERED ITEMS. CONTRACTOR, AS PART OF BID AND SERVICES. SHALL PROVIDE ENGINEERED STRUCTURAL DESIGN, PER F.B.C., FOR ALL COMPONENTS, ATTACHMENTS, FOUNDATIONS AND INSTALLATION OF ALL ITEMS SHOWN.

FABRICATOR TO VERIFY NEED FOR BREAK-AWAY BASES.

ENVIRONMENTAL LAND USE CONTROLS NOTE: RIOR TO ANY AND ALL CONSTRUCTION ACTIVITIES, TH ONTRACTOR IS RESPONSIBLE FOR VERIFYING I OCATION OF CONSTRUCTION ACTIVITIES ARE SUBJECT TO ENVIRONMENTAL LAND USE CONTROLS (LUC). ANY AND ALL ENCOUNTERED CONTAMINATED SOIL AND OR GROUNDWATER SHALL BE HANDLED PER THE "SOIL AND GROUND WATER MANAGEMENT PLAN", DATED FEBRUARY 3, 2015 INCLUDED IN THE PROJECT MANUAL ONTRACTOR SHALL VERIFY THAT LUC CONSTRUCTION ERMIT HAS BEEN FILED AND APPROVED FOR THIS WORK



BERMELLO AJAMIL & PARTNERS · INC

Architecture • Engineering • Planning Interior Design • Landscape Architecture 2601 South Bayshore Drive Suite 1000 Miami, Florida 33133 (305) 859-2050 Fax (305) 860-3700

PREPARED FOR/OWNER: CITY OF KEY WEST, FL P. O. BOX 1409 3140 FLAGLER AVENUE KEY WEST, FL 33041



TRUMAN WATERFRONT PARK

PROJECT LOCATION/ADDRESS:

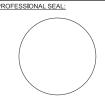
TRUMAN WATERFRONT PARK WEST OF FORT STREET AND THE TRUMAN ANNEX DEVELOPMENT, NORTH OF KEY WEST NAVAL BASE

SUB-CONSULTANT INFORMATION:



4649 ponce de leon blvd. suite 401 coral gables, florida 33146 305.669.2550 www.tgadesign.com

PROFESSIONAL SEAL:



NAME OF PROFESSIONAL FLORIDA REGISTERED DISCIPLINE LICENSE No.:

SUBMITTAL DESCRIPTION / MILESTONE:

100% Design
Documentation Drawings

July 13, 2015

REVISIONS:	

DRAWING SHEET INFORMATION BA PROJECT NO.: 14041

SCALE: DATE: 13 July, 2015

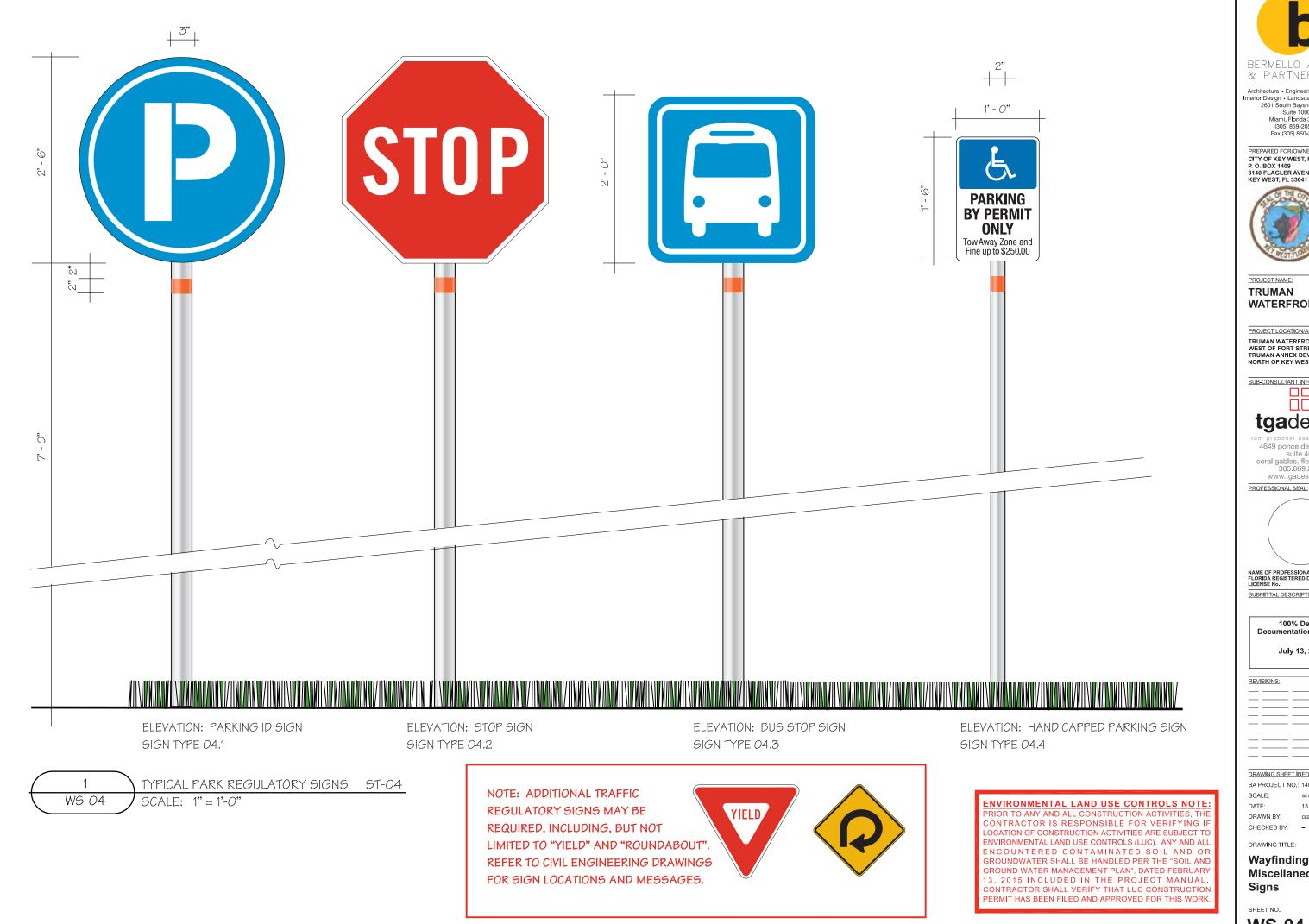
DRAWN BY: cra CHECKED BY: -

DRAWING TITLE:

Fountain Regulations Sign Details

SHEET NO.

WS-03.2a





BERMELLO AJAMIL & PARTNERS · INC

Architecture • Engineering • Planning Interior Design • Landscape Architecture 2601 South Bayshore Drive Suite 1000 Miami, Florida 33133 (305) 859-2050 Fax (305) 860-3700

PREPARED FOR/OWNER: CITY OF KEY WEST, FL P. O. BOX 1409 3140 FLAGLER AVENUE



TRUMAN WATERFRONT PARK

PROJECT LOCATION/ADDRESS:

TRUMAN WATERFRONT PARK
WEST OF FORT STREET AND THE
TRUMAN ANNEX DEVELOPMENT,
NORTH OF KEY WEST NAVAL BASE

SUB-CONSULTANT INFORMATION:



tom graboski associates, inc. 4649 ponce de leon blvd. suite 401 coral gables, florida 33146 305.669.2550 www.tgadesign.com

PROFESSIONAL SEAL:



NAME OF PROFESSIONAL FLORIDA REGISTERED DISCIPLINE LICENSE No.:

SUBMITTAL DESCRIPTION / MILESTONE:

100% Design Documentation Drawings

July 13, 2015

DRAWING SHEET INFORMATION

BA PROJECT NO.: 14041 SCALE: as noted DATE: 13 July, 2015

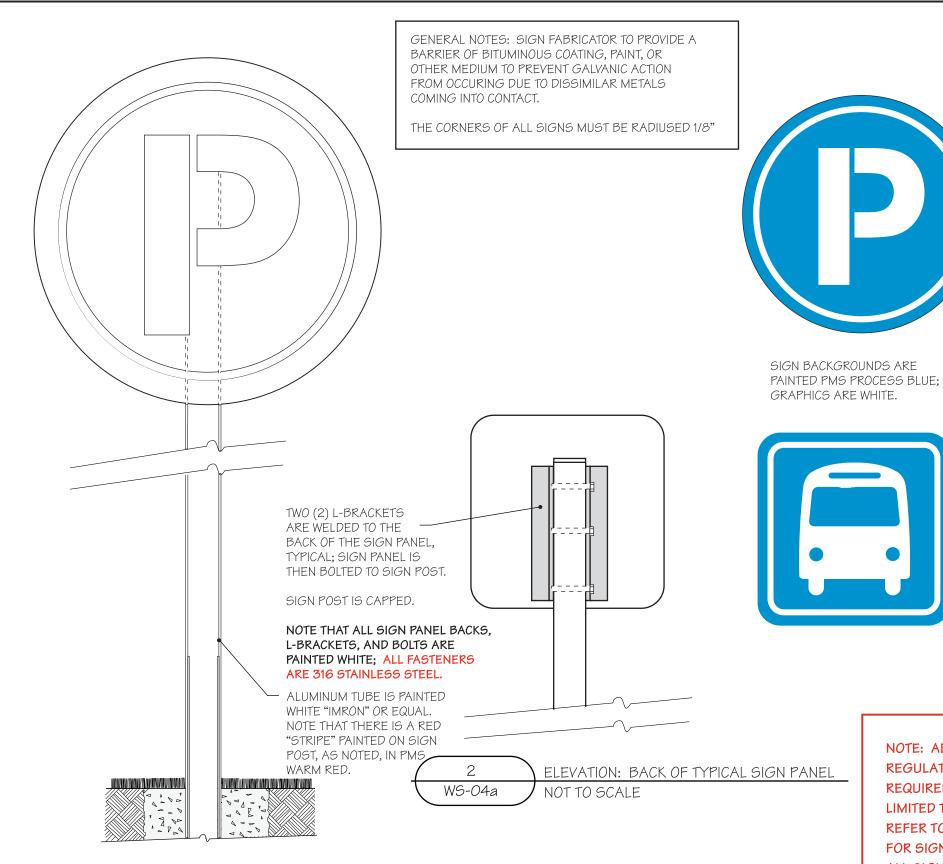
DRAWN BY: cra CHECKED BY: -

DRAWING TITLE:

Wayfinding System: Miscellaneous Regulatory

SHEET NO.

WS-04



NOTE THAT "STOP" SIGNS AND "HANDICAPPED PARKING" SIGNS ARE DOT STANDARD.

THESE SIGNS TO BE LOCATED BY TRAFFIC ENGINEER.



YIELD

NOTE: ADDITIONAL TRAFFIC
REGULATORY SIGNS MAY BE
REQUIRED, INCLUDING, BUT NOT
LIMITED TO "YIELD" AND "ROUNDABOUT".
REFER TO CIVIL ENGINEERING DRAWINGS
FOR SIGN LOCATIONS AND MESSAGES.
ALL SIGNS TO BE DOT STANDARD.



ELEVATION: TYPICAL PARK REGULATORY SIGNS ST-04 SCALE: 11/2" = 1'-0"

NOTE: FABRICATOR TO HAVE STRUCTURAL ENGINEER DESIGN AND ENGINEER ALL STRUCTURAL MEMBERS AND FOUNDATIONS. SIGNAGE FOUNDATIONS AND ATTACHMENTS ARE TO BE SPECIALITY ENGINEERED ITEMS. CONTRACTOR, AS PART OF BID AND SERVICES, SHALL PROVIDE ENGINEERED STRUCTURAL DESIGN, PER F.B.C., FOR ALL COMPONENTS, ATTACHMENTS, FOUNDATIONS AND INSTALLATION OF ALL ITEMS SHOWN.

FABRICATOR TO VERIFY NEED FOR BREAK-AWAY BASES.

WS-04a

ENVIRONMENTAL LAND USE CONTROLS NOTE: PRIOR TO ANY AND ALL CONSTRUCTION ACTIVITIES, THE CONTRACTOR IS RESPONSIBLE FOR VERIFYING IF LOCATION OF CONSTRUCTION ACTIVITIES ARE SUBJECT TO ENVIRONMENTAL LAND USE CONTROLS (LUC). ANY AND ALL ENCOUNTERED CONTAMINATED SOIL AND OR GROUNDWATER SHALL BE HANDLED PER THE "SOIL AND GROUND WATER MANAGEMENT PLAN", DATED FEBRUARY 13, 2015 INCLUDED IN THE PROJECT MANUAL. CONTRACTOR SHALL VERIFY THAT LUC CONSTRUCTION PERMIT HAS BEEN FILED AND APPROVED FOR THIS WORK.



BERMELLO AJAMIL & PARTNERS•INC

Architecture • Engineering • Planning Interior Design • Landscape Architecture 2601 South Bayshore Drive Suite 1000 Miami, Florida 33133 (305) 859-2050 Fax (305) 860-3700

PREPARED FOR/OWNER: CITY OF KEY WEST, FL P. O. BOX 1409 3140 FLAGLER AVENUE KEY WEST, FL 33041



PROJECT NAME

TRUMAN WATERFRONT PARK

PROJECT LOCATION/ADDRESS:

TRUMAN WATERFRONT PARK WEST OF FORT STREET AND THE TRUMAN ANNEX DEVELOPMENT, NORTH OF KEY WEST NAVAL BASE

SUB-CONSULTANT INFORMATION:



tgadesign

4649 ponce de leon blvd. suite 401 coral gables, florida 33146 305.669.2550 www.tgadesign.com

PROFESSIONAL SEAL:



NAME OF PROFESSIONAL FLORIDA REGISTERED DISCIPLINE LICENSE No.:

SUBMITTAL DESCRIPTION / MILESTONE:

100% Design Documentation Drawings July 13, 2015

REVISIONS:	

DRAWING SHEET INFORMATION
BA PROJECT NO.: 14041

SCALE: as noted

DATE: 13 July, 20

DRAWN BY: cra

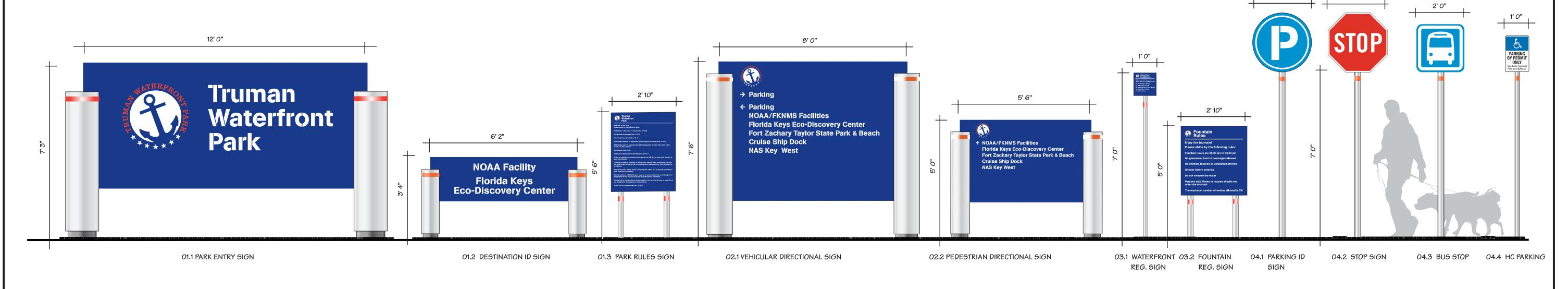
CHECKED BY: --

DRAWING TITLE:

Wayfinding System: Miscellaneous Regulatory Sign Details

SHEET NO.

WS-04a



ENVIRONMENTAL LAND USE CONTROLS NOTE PRIOR TO ANY AND ALL CONSTRUCTION ACTIVITIES, THE ONTRACTOR IS RESPONSIBLE FOR VERIFYIN LOCATION OF CONSTRUCTION ACTIVITIES ARE SUBJECT TO ENVIRONMENTAL LAND USE CONTROLS (LUC). ANY AND ALL ENCOUNTERED CONTAMINATED SOIL AND OR GROUNDWATER SHALL BE HANDLED PER THE "SOIL AND OR SROUND WATER MANAGEMENT PLAN", DATED FEBRUARY 3, 2015 INCLUDED IN THE PROJECT MANUAL. CONTRACTOR SHALL VERIFY THAT LUC CONSTRUCTION RMIT HAS BEEN FILED AND APPROVED FOR THIS WORK



BERMELLO AJAMIL & PARTNERS · INC

Architecture • Engineering • Planning Interior Design • Landscape Architecture 2601 South Bayshore Drive Suite 1000 Miami, Florida 33133 (305) 859-2050 Fax (305) 860-3700

PREPARED FOR/OWNER: CITY OF KEY WEST, FL P. O. BOX 1409 3140 FLAGLER AVENUE KEY WEST, FL 33041



PROJECT NAME:

TRUMAN WATERFRONT PARK

PROJECT LOCATION/ADDRESS: TRUMAN WATERFRONT PARK WEST OF FORT STREET AND THE

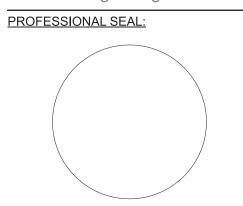
SUB-CONSULTANT INFORMATION:

TRUMAN ANNEX DEVELOPMENT, NORTH OF KEY WEST NAVAL BASE



tom graboski associates, inc. 4649 ponce de leon blvd. suite 401 coral gables, florida 33146 305.669.2550

www.tgadesign.com



NAME OF PROFESSIONAL FLORIDA REGISTERED DISCIPLINE

LICENSE No.: SUBMITTAL DESCRIPTION / MILESTONE:

100% Design **Documentation Drawings** July 13, 2015

REVI	SIONS:	
		-

DRAWING SHEET INFORMATION

BA PROJECT NO.: 14041 SCALE: Not to Scale

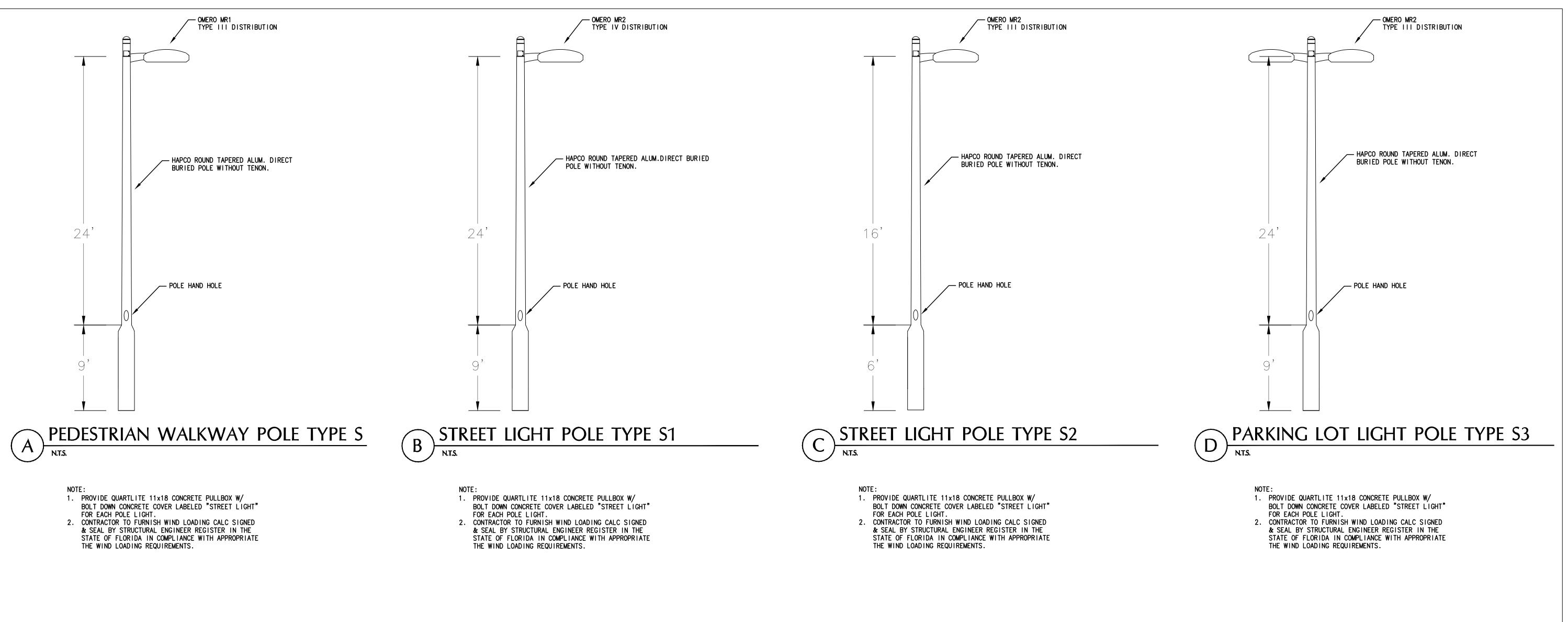
DATE: 13 July, 2015 cra

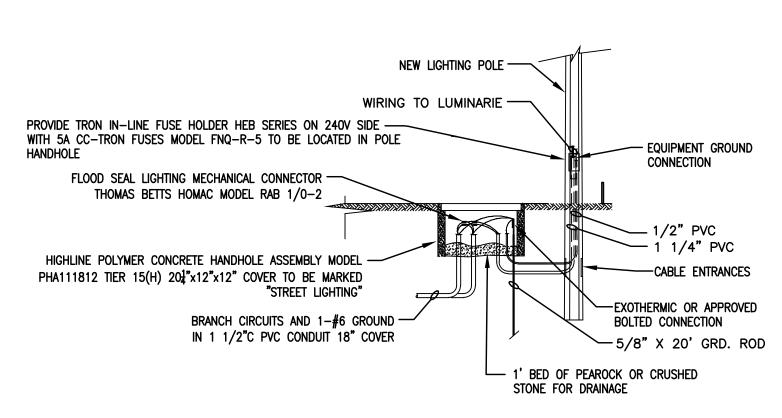
DRAWN BY: CHECKED BY: --

DRAWING TITLE: HIERARCHY OF SIGNS

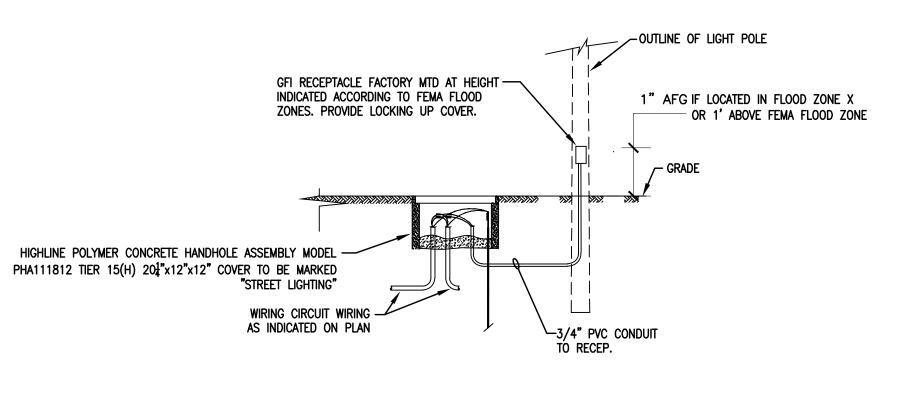
SHEET NO.

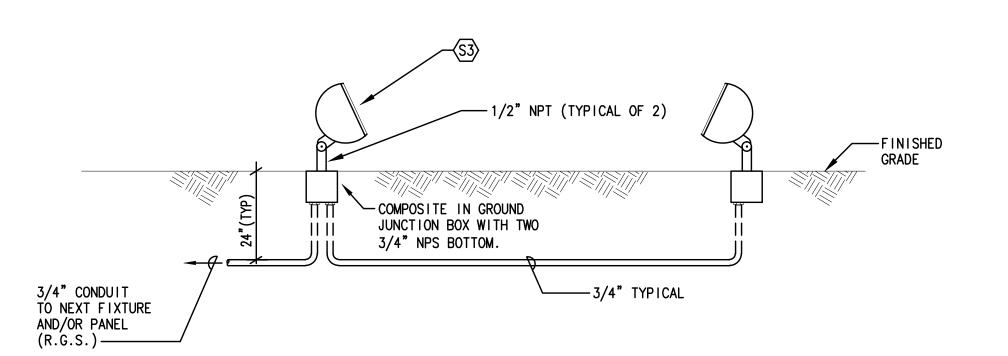
WS-HS











FLOOD LIGHTS DETAIL

LIGHT POLES WITH FACTORY MOUNTED RECEPTACLE

NOTE:
ONLY LIGHT POLES SHOWN WITH RECEPTACLE OUTLETS ON PLAN SHALL BE PROVIDED WITH FACTORY INSTALLED GFI/WR RECEPTACLES WITH LOCKING COVER.



BERMELLO AJAMIL & PARTNERS · INC

Architecture • Engineering • Planning Interior Design • Landscape Architecture 2601 South Bayshore Drive Suite 1000 Miami, Florida 33133 (305) 859-2050 Fax (305) 860-3700

PREPARED FOR/OWNER: CITY OF KEY WEST, FL P. O. BOX 1409 3140 FLAGLER AVENUE KEY WEST, FL 33041



PROJECT NAME:

TRUMAN WATERFRONT PARK

PROJECT LOCATION/ADDRESS: TRUMAN WATERFRONT PARK WEST OF FORT STREET AND THE TRUMAN ANNEX DEVELOPMENT, NORTH OF KEY WEST NAVAL BASE

SUB-CONSULTANT INFORMATION:

ENGINEERS

HUFSEY,NICOLAIDES,GARCIA & SUAREZ CONSULTING ENGINEERS 4800 S.W. 74th Court. Miami, Florida 33155 (305) 270-9935 Fax (305) 665-5891 HNGS # 14-0022 ☐ ENRIQUE J. SUAREZ, P.E. (MECHANICAL)

FL REG.#0015794

CARLOS GARCIA, P.E. (ELECTRICAL)
FL REG.#0014104

PROFESSIONAL SEAL ANTHONY A. SCHULZ, P.E.

SUBMITTAL DESCRIPTION / MILESTONE:

FL REG. #0060762

100% CONSTRUCTION Drawings July 13, 2015

REVIS	SIONS:		
		_	

DRAWING SHEET INFORMATION

BA PROJECT NO.: 12010 SCALE: AS NOTED DATE: SEPTEMBER 8, 2014 DRAWN BY: CGC CHECKED BY:

CADD FILE: X Truman Waterfront Base.dwg DRAWING TITLE:

LIGHTING POLE **DETAILS**

SHEET NO.

EE-06

The Historic Architectural Review Commission will hold a public hearing <u>at 5:30 p.m., August 25, 2015 at Old City Hall, 510 Greene Street</u>, Key West, Florida. The purpose of the hearing will be to consider a request for:

MODIFICATION TO MAJOR DEVELOPMENT PLAN- NEW BATHROOMS FACILITIES AND GENERAL PARK SIGNAGE FOR- WEST END OF SOUTHARD STREET TRUMAN WATERFRONT PARK

Applicant-City of Key West/Bermello Ajamil Application # H15-01-1201 If you wish to see the application or have any questions, you may visit the Planning Department during regular office hours at 3140 Flagler Avenue, call 305-809-3973 or visit our website at www.cityofkeywest-fl.gov

ADA ASSISTANCE: It is the policy of the City of Key West to comply with all requirements of the Americans with Disabilities Act (ADA). Please call the TTY number at 800-955-8771 or 800-955-8770 (Voice) or the ADA Coordinator at 305-809-3731 at least five business days in advance for sign language interpreters, assistive listening devices, or materials in accessible format.

THIS NOTICE CAN NOT BE REMOVED FROM THE SITE UNTIL HARC FINAL DETERMINATION



Public Meeting Notice

