

### Historic Architectural Review Commission Staff Report for Item 18a

То:	Chairman Bryan Green and Historic Architectural Review Commission Members
From:	Enid Torregrosa, MSHP Historic Preservation Planner
Meeting Date:	August 25, 2015
Applicant:	William P. Horn
Application Number:	H15-01-1204
Address:	#808 Whitehead Street

### **Description of Work:**

Demolition of rear wall and partial demolition of roof on non-historic addition. Demolition of shed.

### Site Facts:

The two-story frame vernacular house located at #808 Whitehead Street is a contributing resource to the historic district. The building, built circa 1890, used to have a one-story attached section on its back that was replaced, at some point in time, with a two-story full width addition. The 1962 Sanborn map as well as the circa 1965 photo from the Monroe County Library are evidence that the two-story addition on the back did not existed at that time. An aerial photo from 1975 depicts the existing building with a shed roof on its back. The building is undergoing renovations, including siding repairs and replacement and new foundations.

### **Ordinance Cited in Review:**

• Ordinance for demolition; Land Development Regulations Section 102-217, (2) for non-historic or non-contributing building or structure.

### **Staff Analysis**

The Certificate of Appropriateness in review proposes the partial demolition of a shed roof and back wall that are not historic in order to build a new two-story addition. The plan also includes the removal of a plastic non-historic shed located on the back of the property.

### **Consistency with Cited Ordinance**

It is staff's opinion that the request for demolition can be considered by the Commission since the elements in question will not be deemed contributing to the historic house in a near future. If approved this will be the first and only required reading.

## APPLICATION

COMBINATI	ON APPLICATION: FI	LOODPLAIN, CONS		NRC	
	A A A A A A A A A A A A A A A A A A A	HARC PERMIT NUMBER	BUILDING PERMIT NUMBER	INITIAL & DATE	
City of	of Key West	11 61-1204	6.3233	813123	
	GLER AVENUE	FLOODPLAIN PERMIT	N VLUS	REVISION #	
	ST, FLORIDA 33040				
Phone: 3	05.809.3956	FLOOD ZONE PANEL #	ELEV. L. FL. SUBSTANTIA		
www.city	<u>ofkeywest-fl.gov</u>		YES	NO%	
ADDRESS OF PROPOSED PROJECT:	808 WAHE	HEAD ST.		# OF UNITS	
RE # OR ALTERNATE KEY:	RE 1403				
NAME ON DEED:	OLD TOWN KEY	WEST DEVELOPMEN		94-4/42	
OWNER'S MAILING ADDRESS:	201 FRONT S	1.	EMAIL		
	KEY WEST,	FL.			
CONTRACTOR COMPANY NAME:			PHONE NUMBER		
CONTRACTOR'S CONTACT PERSON:			EMAIL	70	
ARCHITECT / ENGINEER'S NAME:	WILLIAM P.H.	AN ANLAHON, AN	PHONE NUMBER 305-2	96-8302 N	
ARCHITECT / ENGINEER'S ADDRESS	EMAIL				
	KEY WEST, A	EL.			
HARC: PROJECT LOCATED IN HISTO	RIC DISTRICT OR IS CONTRIE		SEE PART C FOR HARC AF	PPLICATION.)	
CONTRACT PRICE FOR PROJECT OR	ESTIMATED TOTAL FOR MA	T'L., LABOR & PROFIT:			
FLORIDA STATUTE 837.06: WHOEVER KNOWIN PERFORMANCE OF HIS OR HER OFFICIAL DU				5.082 OR 775.083.	
	AMILY MULTI-FAMILY		NEW REMODEL	20	
CHANGE OF US			WITHIN FLOOD ZONE		
	SITE WORKINTERI		AFTER-THE-FACT		
DETAILED PROJECT DESCRIPTION IN				· · · · · · · · · · · · · · · · · · ·	
REAN TWO STO	24 ADD 1410N	TO AN EXI.	STINL NESIO	CN LL	
SEC PLONS 1	FOR HANC SU	BM ITTOL		<u></u>	
I'VE OBTAINED ALL NECESSARY APPROVALS OWNER PRINT NAME:		NCIES AND OTHER PARTIES AS A QUALIFIER PRINT NAME:	APPLICABLE TO COMPLETE THE	DESCRIBED PROJECT:	
OWNER SIGNATURE:		QUALIFIER SIGNATURE:			
Notary Signature as to owner:		Notary Signature as to quality	NE KEYWALD Type: OC A/04/15 53 Receipt	brawer: 1 no: 31799	
TATE SECURIDA; COUNTY OF MONROE, SWORN TO AND SCRIBED BEFORE ME STATE OF FLORIDA; COUNTY OF MONROE SCRIBED BEFORE ME					
THIS DAY OF	THIS         DAY OF         1.00         2050.00           Trans number:         3066215           Trans number:         3066215				
Commis Expires	E/R.CURRYHILL sion # FF 097671 May 11, 2018	# FF 097671			
Personally known or produced	Troy Fain Insurance 800-385-7019	. Personally known or produced		as identification.	

### PART B: SUPPLEMENTARY PROJECT DETAILS TO AVOID DELAYS / CALL-BACKS

PROPERTY STRUCTURES AFFECTED BY PROJECT: MAIN STRUCTURE ACCESSORY STRUCTURE SITE
ACCESSORY STRUCTURES: GARAGE / CARPORT DECK FENCE OUTBUILDING / SHED
FENCE STRUCTURES: 4 FT 6 FT. SOLID 6 FT. / TOP 2 FT. 50% OPEN
POOLS:INGROUNDABOVE GROUNDSPA / HOT TUB PRIVATE PUBLIC
PUBLIC POOLS REQUIRE BD. OF HEALTH LICENSE APPLICATION AT TIME OF CITY APPLICATION.
PUBLIC POOLS REQUIRE BD. OF HEALTH LICENSE PRIOR TO RECEIVING THE CITY CERTIFICATE OF OCCUPANCY.
ROOFING: 🛛 🗙 NEW 📩 ROOF-OVER 🔄 TEAR-OFF 🔄 REPAIR 🔄 AWNING
📥 5 V METAL 🔄 ASPLT. SHGLS. 🔄 METAL SHGLS. 🔄 BLT. UP 🗡 TPO 🔔 OTHER
FLORIDA ACCESSIBILITY CODE: 20% OF PROJECT FUNDS INVESTED IN ACCESSIBILITY FEATURES.
SIGNAGE: # OF SINGLE FACE # OF DOUBLE FACE REPLACE SKIN ONLY BOULEVARD ZONE
POLEWALLPROJECTINGAWNINGHANGINGWINDOW
SQ. FT. OF EACH SIGN FACE:

SUBCONTRACTORS / SPECIALTY CONTRACTORS SUPPLEMENTARY INFORMATION:

MECHANICAL: \_\_\_\_DUCTWORK \_\_\_COMMERCIAL EXH. HOOD \_\_\_\_INTAKE / EXH. FANS \_\_\_\_ LPG TANKS A / C: \_\_\_\_COMPLETE SYSTEM \_\_\_\_AIR HANDLER \_\_\_CONDENSER \_\_\_\_MINI-SPLIT \_\_\_\_ELECTRICAL: \_\_\_LIGHTING \_\_\_RECEPTACLES \_\_\_HOOK-UP EQUIPMENT \_\_\_LOW VOLTAGE SERVICE: \_\_\_OVERHEAD \_\_\_UNDERGROUND \_\_\_1 PHASE \_\_\_\_3 PHASE \_\_\_\_\_AMPS \_\_\_\_PLUMBING: \_\_\_ONE SEWER LATERAL PER BLDG. \_\_\_\_INGROUND GREASE INTCPTRS. \_\_\_LPG TANKS RESTROOMS: \_\_\_\_MEN'S \_\_\_WOMEN'S \_\_\_UNISEX \_\_\_ACCESSIBLE

### PART C: HARC APPLICATION FOR A CERTIFICATE OF APPROPRIATENESS

APPLICATION FEES: PAINTING SINGLE FAMILY: \$10 STAFF APPROVAL: \$50 COMMISSION REVIEW \$100 PLEASE ATTACH APPROPRIATE VARIANCES / RESOLUTIONS FROM HARC, PLANNING BOARD OR TREE COMMISSION. ATTENTION: NO BUILDING PERMITS WILL BE ISSUED PRIOR TO HARC APPROVAL.

PLEASE SEND ELECTRONIC SUBMISSIONS TO: <u>harc@cityofkeywest-fl.gov</u> INDICATE TYPE OF CERTIFICATE. OF APPROPRIATENESS: \_\_\_\_GENERAL \_\_\_\_DEMOLITION \_\_\_SIGN \_\_\_PAINTING \_\_\_OTHER

ADDITIONAL INFORMATION:\_\_\_

PROJECT SPECIFICATIONS: PLEASE PROVIDE PHOTOS OF EXISTING CONDITIONS, PLANS, PRODUCT SAMPLES, TECHNICAL DATA				
ARCHITECTURAL FEATURES TO BE ALTERED:	ORIGINAL MATERIAL:	PROPOSED MATERIAL:		
HARL APPLICATION FOR	THE STORY ARD HIS	NAT NERA OF BUILDING		

DEMOLITION: PLEASE FILL OUT THE HARC APPENDIX FOR PROPOSED DEMOLITION.

DEMOLITION OF HISTORIC STRUCTURES	S IS NOT ENCOURAGE	ED BY THE HISTORI	CARCHINE	RAL REVIEW COM	MISSIGN
SIGNAGE: (SEE PART B) BUSINESS SIGN	BRAND SIGN	OTHER:	2015 pt	1001204 * BUILDING PERMITS-	-NEW
BUSINESS LICENSE #	IF FACADE MO	UNTED, SQ. FT. OF		1.00	\$100.00 3060216
			CK CHECK	14623	\$100.00
			Trans date:	8/03/15 Time:	17:03:07

	SIGN SPECIFICATIONS	
SIGN COPY:	PROPOSED MATERIALS:	SIGNS WITH ILLUMINATION:
		TYPE OF LTG.:
and and a second se		LTG. LINEAL FTG.:
MAX. HGT. OF FONTS:	······································	COLOR AND TOTAL LUMENS:
IF USING LIGHT FIXTURES PLEASE INDICATE HOW MAN	IY: INCLUDE SPEC. SHEET WITH LOC	ATIONS AND COLORS.
OFFICIAL USE ONLY:	ARC STAFF OR COMMISSION REVIEW	······
APPROVED NOT APPROVED	DEFERRED FOR FUTURE CONSIDERA	ATION TABLED FOR ADD'L. INFO.
HARC MEETING DATE:	HARC MEETING DATE:	HARC MEETING DATE:
REASONS OR CONDITIONS:		
STAFF REVIEW COMMENTS:	ind an initial	- -
HW9215	histed as antribut	Try.
	***************************************	

### PART D: STATE OF FLORIDA OFFICIAL NOTIFICATIONS AND WARNINGS

HARC PLANNER SIGNATURE AND DATE:

FLORIDA STATUTE 713.135: WARNING TO OWNER: YOUR FAILURE TO RECORD A 'NOTICE OF COMMENCEMENT' MAY RESULT IN YOUR PAYING TWICE FOR IMPROVEMENTS TO YOUR PROPERTY. A NOTICE OF COMMENCEMENT MUST BE RECORDED WITH THE COUNTY RECORDER AND A COPY POSTED ON THE JOB SITE BEFORE THE FIRST INSPECTION. IF YOU INTEND TO OBTAIN FINANCING CONSULT WITH YOUR LENDER OR AN ATTORNEY BEFORE RECORDING A NOTICE.

HARC CHAIRPERSON SIGNATURE AND DATE:

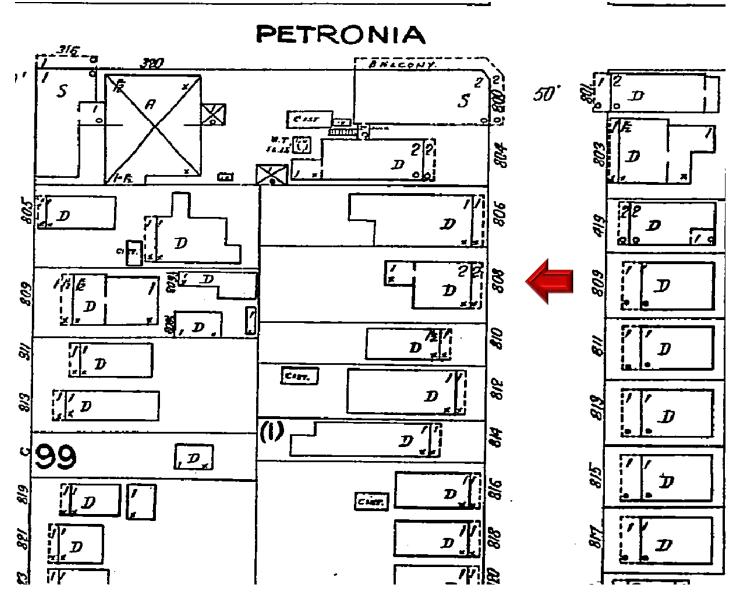
FLORIDA STATUTE 469: ABESTOS ABATEMENT. AS OWNER / CONTRACTOR / AGENT OF RECORD FOR THE CONSTRUCTION APPLIED FOR IN THIS APPLICATION, I AGREE THAT I WILL COMPLY WITH THE PROVISIONS F. S. 469.003 AND TO NOTIFY THE FLORIDA D. E. P. OF MY INTENT TO DEMOLISH / REMOVE ASBESTOS. IN ADDITION TO THE REQUIREMENTS OF THIS PERMIT APPLICATION, THERE MAY BE DEED RESTRICTIONS AND / OR ADDITIONAL RESTRICTIONS APPLICABLE TO THIS

PROPERTY THAT MAY BE FOUND IN THE PUBLIC RECORDS OF MONROE COUNTY AND THERE MAY BE ADDITIONAL PERMITS REQUIRED FROM OTHER GOVERNMENT ENTITIES SUCH AS AQUADUCT ATHORITY, FLORIDA DEP OR OTHER STATE AGENCIES; ARMY CORPS OF ENGINEERS OR OTHER FEDERAL AGENCIES.

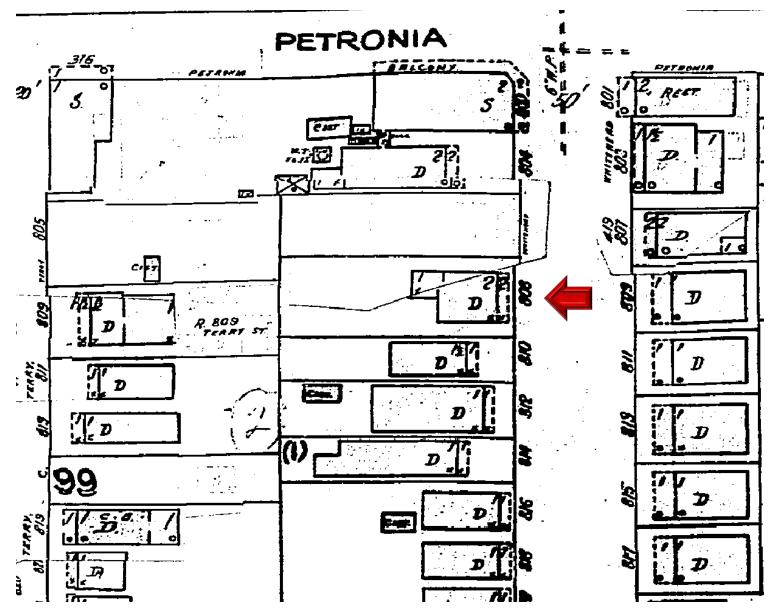
FEDERAL LAW REQUIRES LEAD PAINT ABATEMENT PER THE STANDARDS OF THE USDEP ON STRUCTURES BUILT PRIOR TO 1978.

OFFICIAL USE ONLY BY PLANS EXAMINER OR CHIEF BUILDING OFFICIAL:			CBO OR PL. EXAM. APPROVAL:	
HARC FEES:	BLDG. FEES:	FIRE MARSHAL FEE:	IMPACT FEES:	
				DATE:

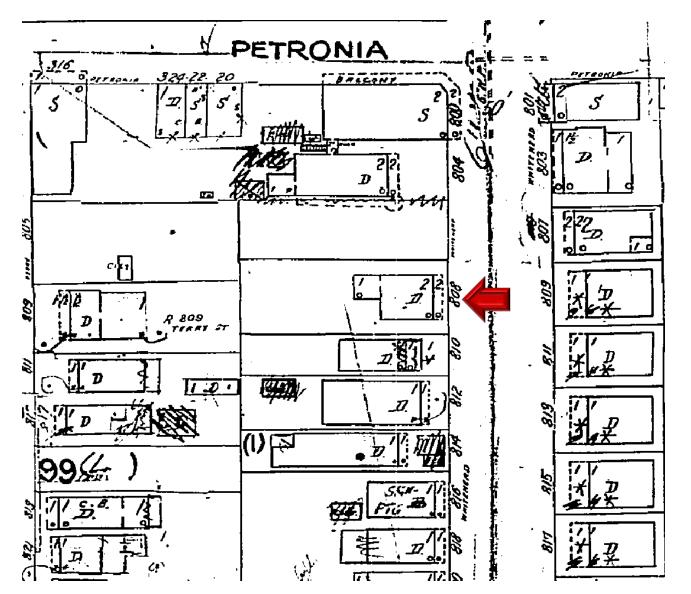
## SANBORN MAPS



#808 Whitehead Street 1926 Sanborn map



#808 Whitehead Street 1948 Sanborn map



#808 Whitehead Street 1962 Sanborn map

# PROJECT PHOTOS

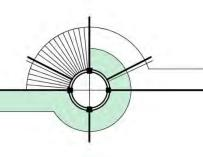


#808 Whitehead Street circa 1965. Monroe County Library



FRONT VIEW FROM WHITEHEAD ST.

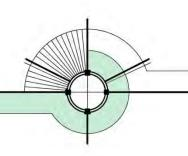
WILLIAM P. HORN ARCHITECT, PA.





**RIGHT SIDE VIEW FROM WHITEHEAD ST.** 

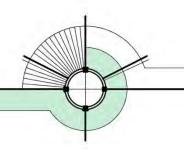
WILLIAM P. HORN ARCHITECT, PA.






### **RIGHT SIDE VIEW**


WILLIAM P. HORN ARCHITECT, PA.





### **REAR SIDE VIEW**

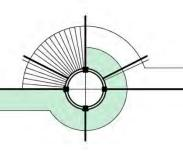
WILLIAM P. HORN ARCHITECT, PA.





### **LEFT SIDE VIEW**

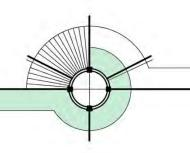
WILLIAM P. HORN ARCHITECT, PA.





### **DETERIORATION SIDING**


WILLIAM P. HORN ARCHITECT, PA.





### DETERIORATION OF REAR ADDITIONAL SIDING

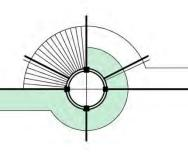
WILLIAM P. HORN ARCHITECT, PA.





**TOP VIEW** 

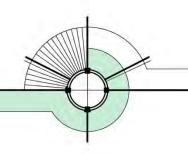
WILLIAM P. HORN ARCHITECT, PA.





### SURROUNDINGS

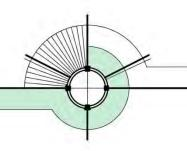
WILLIAM P. HORN ARCHITECT, PA.





REAR SHED TO BE REMOVED

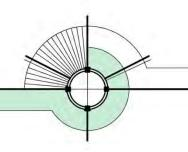
WILLIAM P. HORN ARCHITECT, PA.





### SURROUNDINGS


WILLIAM P. HORN ARCHITECT, PA.



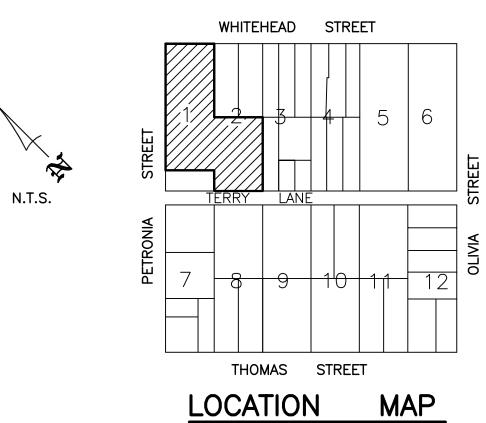


### SURROUNDINGS

WILLIAM P. HORN ARCHITECT, PA.



### SURVEY



Square 1, Tract 3, City of Key West

### LEGAL DESCRIPTION:

Parcel "A": (Parcel 1) 806 Whitehead Street On the Island of Key West, and designated on Charles W. Tift's map of said island as part of Lot No. 2 in the Subdivision of Square No. 1, in part of Tract 3 known as Simonton's Addition to the City of Key West; COMMENCING at a point on Whitehead Street, distant 63 feet from the corner of Petronia and Whitehead Sts. And run thence in a S.E.'ly direction 31 feet and 6 inches; thence at right angles in a S.W.'ly direction 96 feet; thence at right angles N.W.'ly 31 feet and 6 inches; thence at right angles N.E.'ly 96 feet to the place of beginning. ALSO

### Parcel "B" (Parcel 2) 802 Whitehead

In the City of Key West, Monroe County, Florida and is designated on Charles W. Tift's Map of said City as part of Lot 1 of Square 1 in Tract 3 of Simonton's Addition to the City of Key West and herein described more particularly by metes and bounds as follows: BEGIN at the intersection of the Southerly right of Way line of Petronia Street and the W'ly right of way boundary line of Whitehead Street for a Point of Beginning; thence Southerly along the said Westerly line of Whitehead Street 62.25 feet to a point; thence Westerly at right angles 96 feet to a point; thence Northerly at right angles 23.48 feet to a point; thence Easterly at right angles 5 feet to a point; thence Northerly at right angles 38.77 feet to a point on the said line of Petronia St.; thence at right angles in a Northeasterly direction 91 feet back to the Place of Beginning. ALSO

### Parcel "C": (Parcel 3) 318-324 Petronia Street

Part of Lot One (1) of Square One (1), Tract Three (3) of Simonton's addition to the City of Key West, Florida: COMMENCEING at the intersection of the Westerly right of way boundary line of Whitehead Street and the Southerly right of way boundary line of Petronia Street and run thence Westerly along the said line of Petronia 91 feet to the Point of Beginning of the Parcel herein being described: thence continue along the said line of Petronia Street 74' feet to a point; thence Southerly and at right angles 62.25 feet to a point; thence Easterly and at right angles 69 feet to a point; thence Northerly and at right angles 23.48 feet to a point; thence Easterly at right angles 5 feet to a point; thence Northerly at right angles 38.77 feet back to the Point of Beginning on Petronia Street. ALSO

### Parcel "D" (Parcel 4):

On the Island of Key West, as known on Charles W. Tift's map of the City of Key West, as Part of Square One (1) in Tract Three (3) and is part of Subdivision Two (2) in Square One (1), according to a diagram made of Portion of said Tract Three (3), which diagram is recorded in book "l" deeds page 421 Monroe County Records: COMMENCING AT A POINT ON AN Eighteen foot alley way, Sixty three (63) feet and four (4) inches distant from the corner of Petronia Street and said alley way and running thence along said alley way in a Southeasterly direction thirty-one feet and six inches, and extending back in a Northeasterly direction on both lines a distance of ninety—six (96) feet. ALSO

### Parcel "E" (Parcel 5): 804 Whitehead

In the City of Key West, Monroe County, Florida and is designated on Charles W. Tift's Map of said City as Part of Lot 1 of Square 1 in Tract 3 of Simonton's addition to the City of Key West and herein described more particularly be metes and bonds as follows: COMMENCE AT THE INTERSECTION OF THE Southerly right of way boundary of Petronia Street and the Westerly right of way boundary line of Whitehead St. 62.25 feet to the Point of Beginning; thence continue along the said Westerly line of Whitehead Street 0.75 feet to a point; thence Westerly at right angles 96 feet to a point; thence Northerly at right angles 0.75 feet to a point; thence Easterly at right angles 96 foot back to the Point of Beginning.

### AND

### Parcel "F" (Parcel 6):

On the Island of Key West, Monroe County, Florida and being a part of Lot 1 in Square 1 of a Subdivision of a part of the Estate of John W. Simonton Tract 3, Key West, Florida" as recorded in Deed Book 1 at Page 421 Public Records of Monroe County, Florida and being described more particularly as follows: Commence at the point of intersection of the Southerly line of Petronia Street with the Easterly line of Terry Lane; thence Southeasterly along the said line of Terry lane 63.34 feet to a point; thence Northeasterly at a right angle 27 feet to the Point of Beginning of the parcel of land herein described: thence Northwesterly at a right angle 1.09 feet to a point; thence Northeasterly at a right angle 69 feet to a poimnt; thence Southeasterly at a right angle 1.09 feet to a point; thence Southwesterly at a right angle 69 feet back to the Point of Beginning.

> SURVEYOR'S NOTES: 3.4 denotes existing elevation

Abbrevia	itions:
Sty. =	Story
R/W =	Right—of-
fd. =	Found
p. =	Plat
m. =	Measured
d. =	Deed
N.T.S.=	Not to So
o/h =	Overhead
u/g =	Undergro
F.FL.=	Finish Flo
conc.=	concrete
I.P. =	Iron Pipe
I.B. =	Iron Bar
C.B.S.=	Concrete

CERTIFICATION: I HEREBY CERTIFY that the attached BOUNDARY SURVEY is true and correct to the best of my knowledge and beleif; that it meets the minimum technical standards adopted by the Florida Board of Land Surveyors, Chapter 61G17-6, Florida Statute Section 472.027, and the American Land Title Association, and that there are no visible encroachments unless shown hereon.

FREDERICK H. HILDEBRANDT Professional Land Surveyor & Mapper No. 2749 Professional Engineer No. 36810 State of Florida

NOT VALID UNLESS EMBOSSED WITH RAISED SEAL & SIGNATURE

### AND

Parcel "H" 811 Terry Lane: On the Island of Key West is known as Part of Lot Three (3), in the Subdivision of Square One (1), in part of Tract Three (3), Commencing at a point on Whitehead Street One hundred Twenty six feet Four and One-half inches (126' 4"), in a South East direction from the corner of Whitehead and Petronia Streets; running thence at right angles in a SouthWest direction Ninety-six feet (96') to a point of beginning of Lot to be conveyed; running thence at right angles in a South East direction Twenty-one, (21'); then at right angles in a South West direction Ninety-six feet (96') to an alley known as Terry's Lane; thence in a North West direction along said alley Twenty-one feet (21'); thence at right angles in a North East direction Ninety-six feet (96') to the point of beginning.

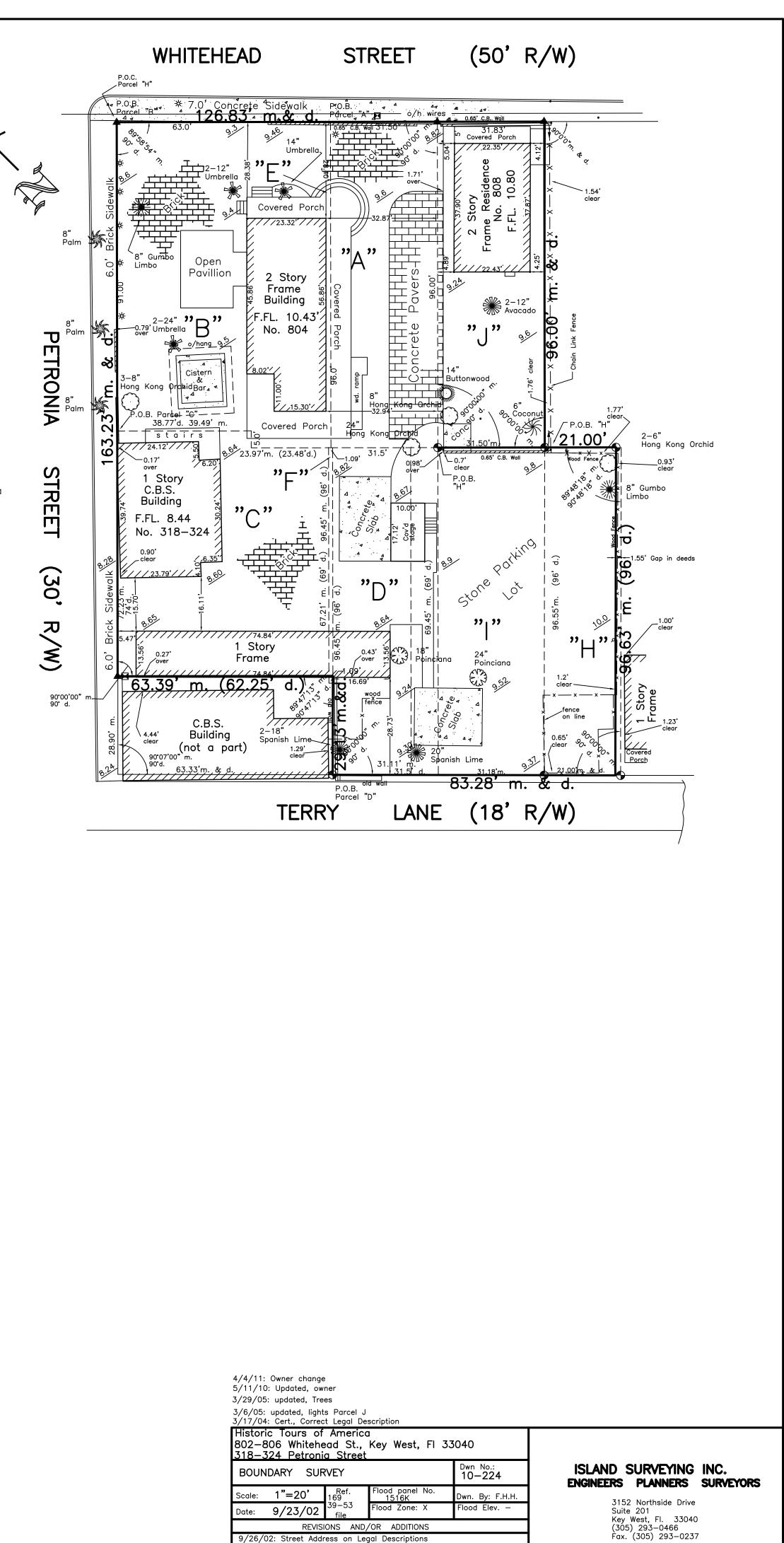
### AND Parcel "I" 809 Terry Lane

Part of Lot Two (2), in Square One (1) of Tract Three and also known as 809 Terry Lane, in the City of Key West, County of Monroe, State of Florida.

### Parcel J:

In the City of Key West and known and designated on Charles W. Tift's Map of said City part of Lots One (1) and Two (2) is Square One (1), of Tract Three of Simonton's Addition to the City of Key West, better described by metes and bounds as follows:

COMMENCING at the intersection of Petronia and Whitehead Streets and run in a Southeasterly direction alona Whitehead Street a distance of Ninety-four feet and Ten inches (94' 10") for a point of beginning from this point of beginning continue in a Southeasterly direction a distance of Thirty-one (31) feet and six (6) inches; thence, at right angles, run in a Southwesterly direction a distance of Ninety six (96) feet; thence at right angles , run in a Northwesterly direction a distance of Thirty-one (31) feet and Six (6) inches; thence, at right angles, run in a Northeasterly direction, a distance of Ninety six (96) feet back to the Point of Beginning.



11/26/02: Cert.

c/dwg/kw/blk61

3/13/04: Cert., Minor Changes

fhildeb1@bellsouth.net

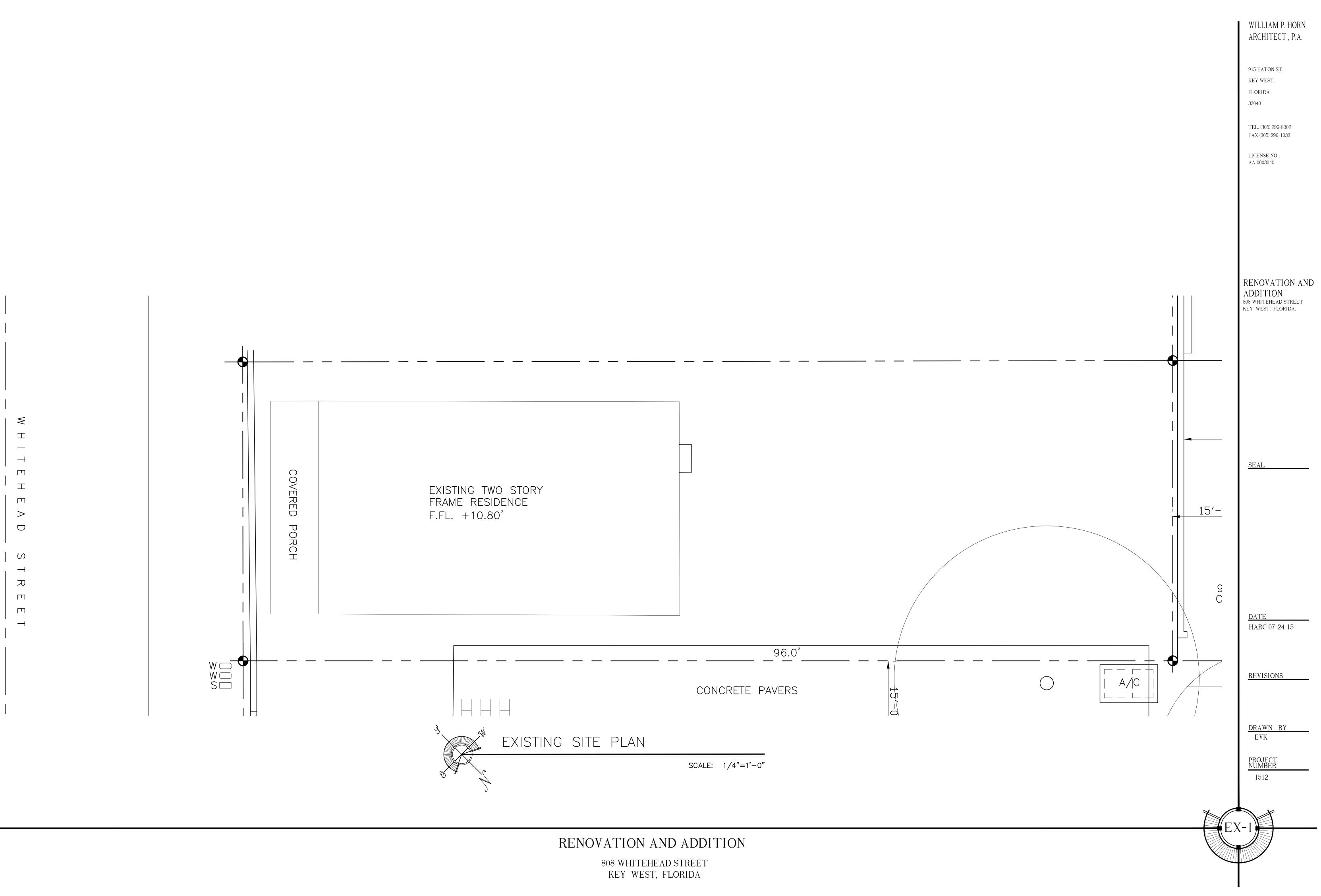
North arrow based on plat assumed median Reference Bearing: R/W Whitehead Street Elevations based on N.G.V.D. 1929 Datum Bench Mark No.: Basic Elevation: 14.324

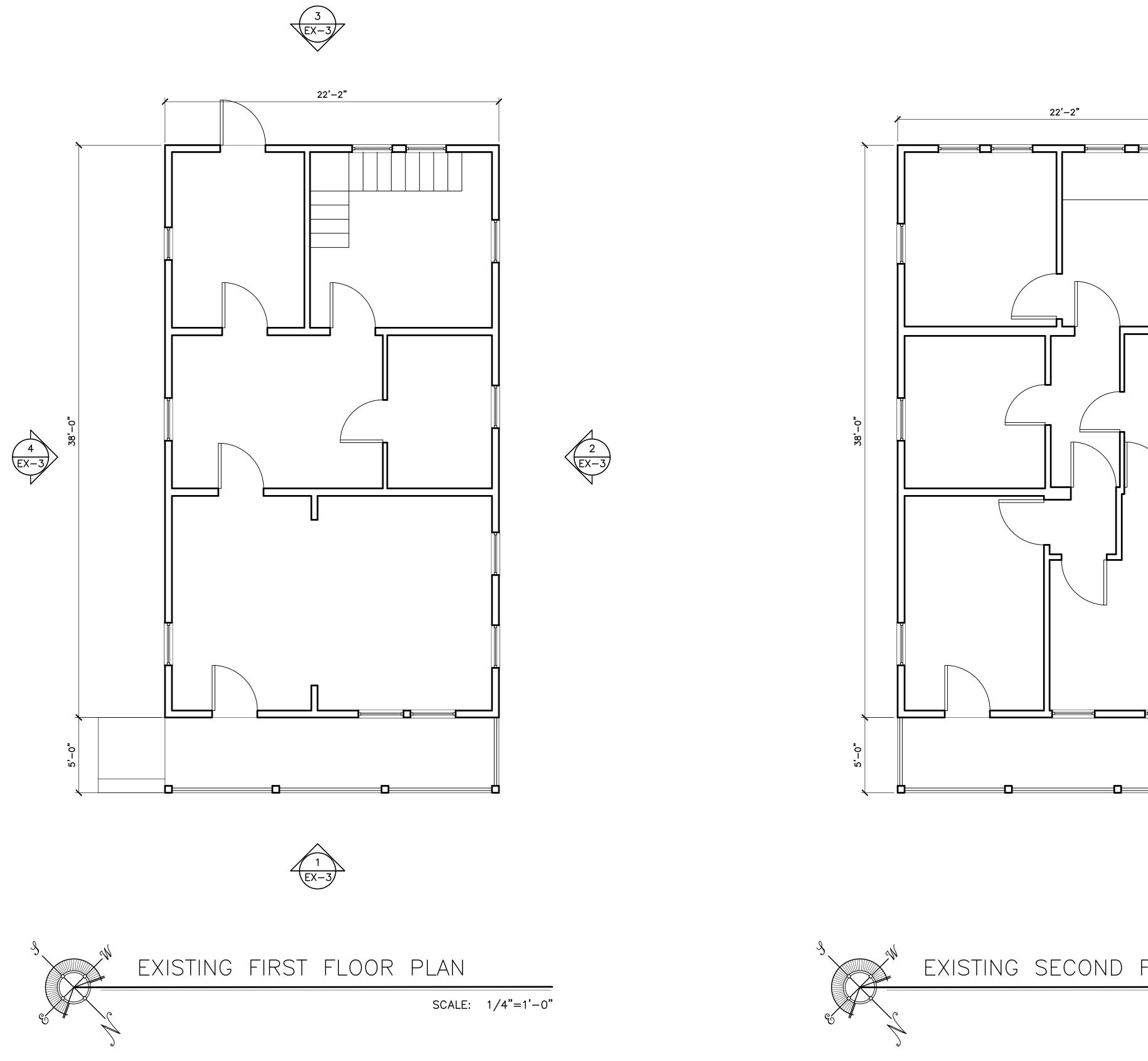
Monumentation: S = set 1/2" Iron Pipe, P.L.S. No. 2749 ▲ = Set P.K. Nail, P.L.S. No. 2749  $\Delta =$  Found P.K. Nail ●= Found 1/2" Iron Bar

 $\mathbb{Q}$  = Centerline

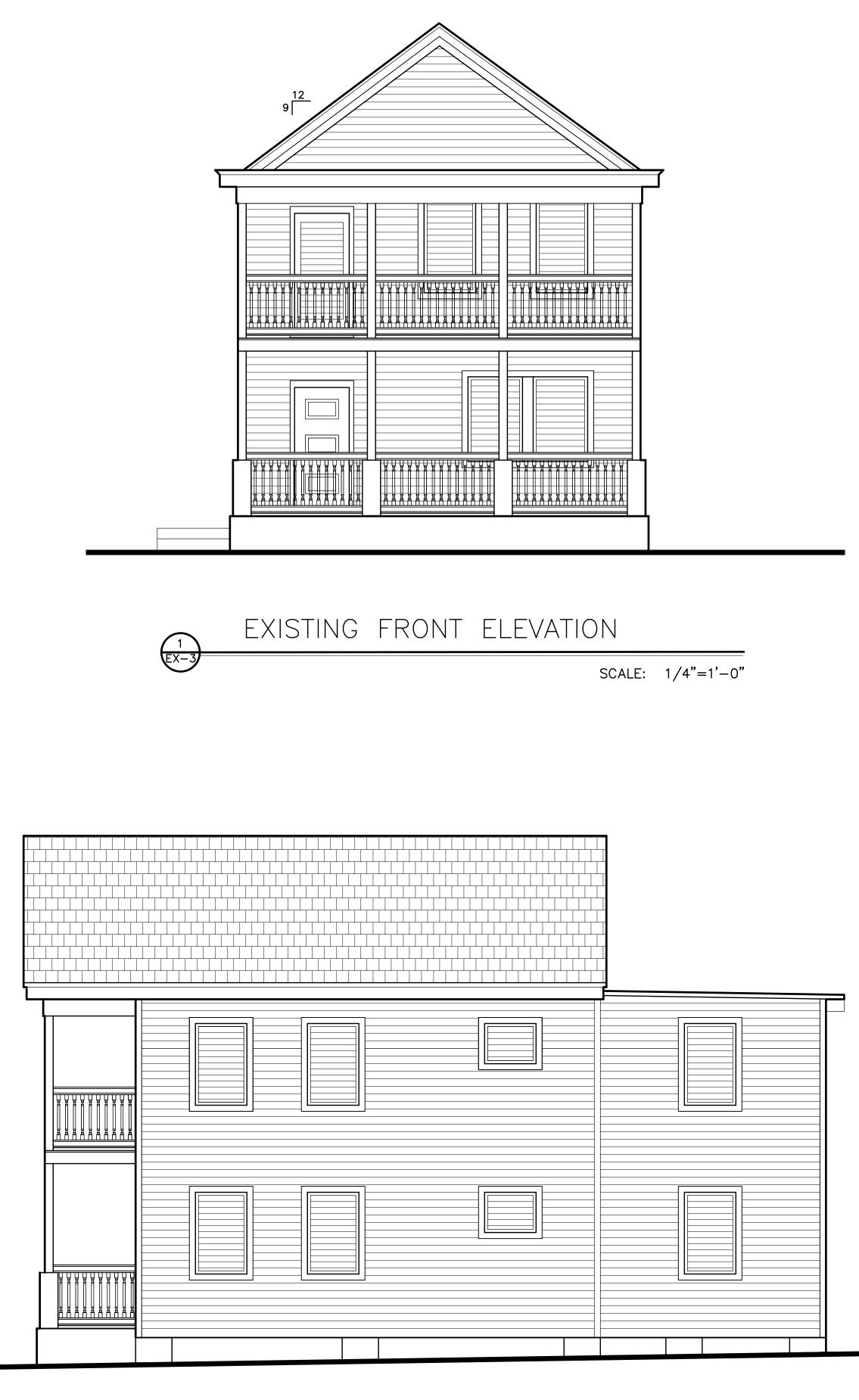
Elev. = Elevation cov'd.= Covered -Way B.M. = Bench Markwd. = Wood P.O.C.= Point of Commence w.m. = Water Meter P.O.B.= Point of Beginning Bal. = Balcony P.B. = Plat Book PI. = Planter pg. = page Hydt.= Fire Hydrant Scale Elec.= Electric F.W. = Fire WellTel. = Telephone A/C = Air Conditionerbund Ench.= Encroachment ■ = Concrete Utility Pole oor Elevation 0.L. = On Line C.L.F.= Chain Link Fence  $\leftarrow \sigma = Wood Utility Pole$ 🔘 = Water Meter with Guy wire 🛏 = Water Valve B.P.Z.= Backflow Prevention Valve Block Stucco Field Work performed on:5/4/10

# PROPOSED DESIGN






	WILLIAM P. HORN ARCHITECT , P.A.
	915 EATON ST. KEY WEST, FLORIDA 33040
	TEL. (305) 296-8302 FAX (305) 296-1033
	LICENSE NO. AA 0003040
	RENOVATION AND
	ADDITION 808 WHITEHEAD STREET KEY WEST, FLORIDA.
	SEAL
	<u>DATE</u> HARC 07-24-15
FLOOR PLAN	REVISIONS
SCALE: 1/4"=1'-0"	
	<u>DRAWN BY</u> EVK
	PROJECT NUMBER 1512
	EX-2




EXISTING SIDE ELEVATION

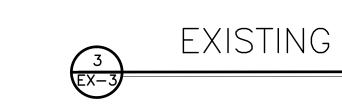
2 EX-3











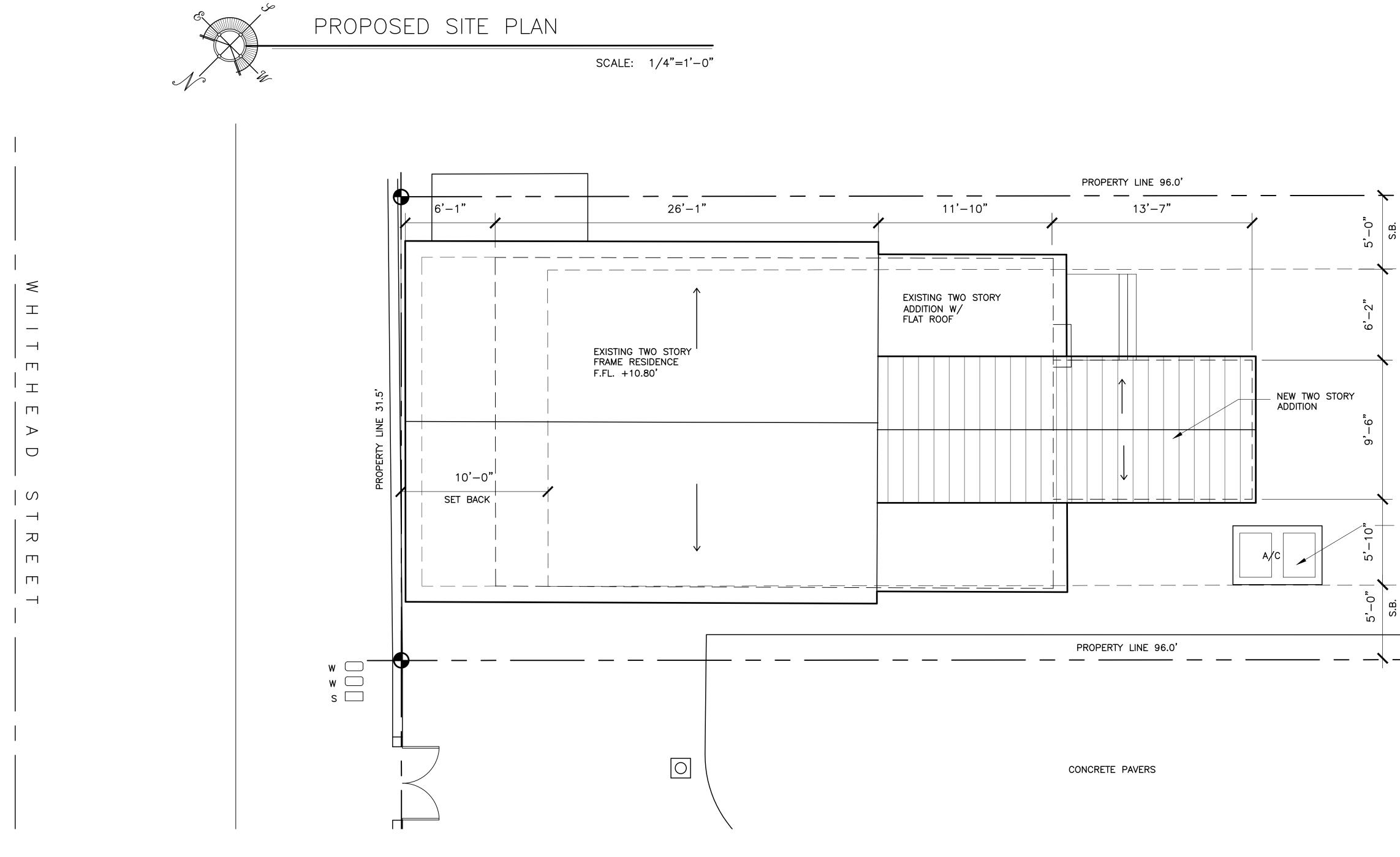




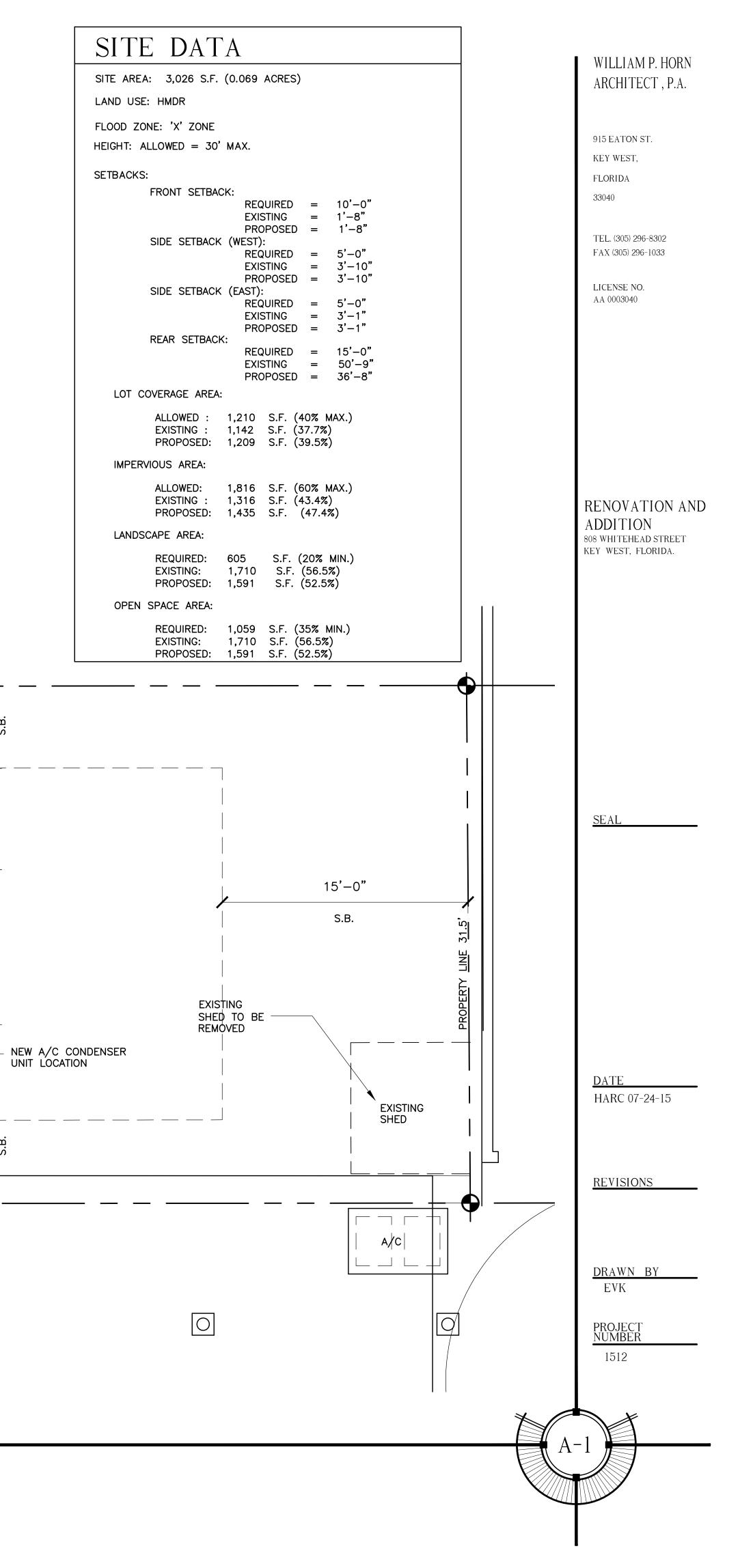
### RENOVATION AND ADDITION

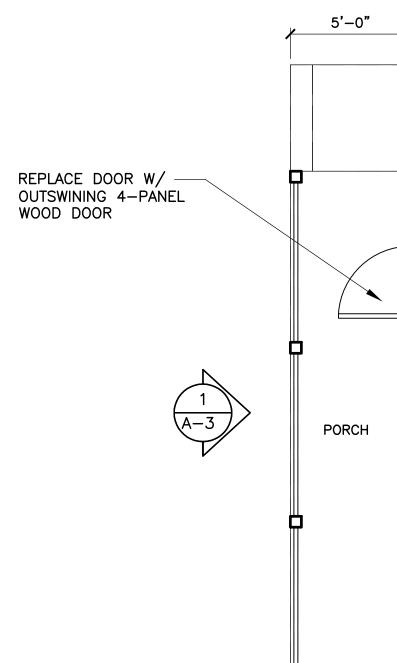
808 WHITEHEAD STREET KEY WEST, FLORIDA

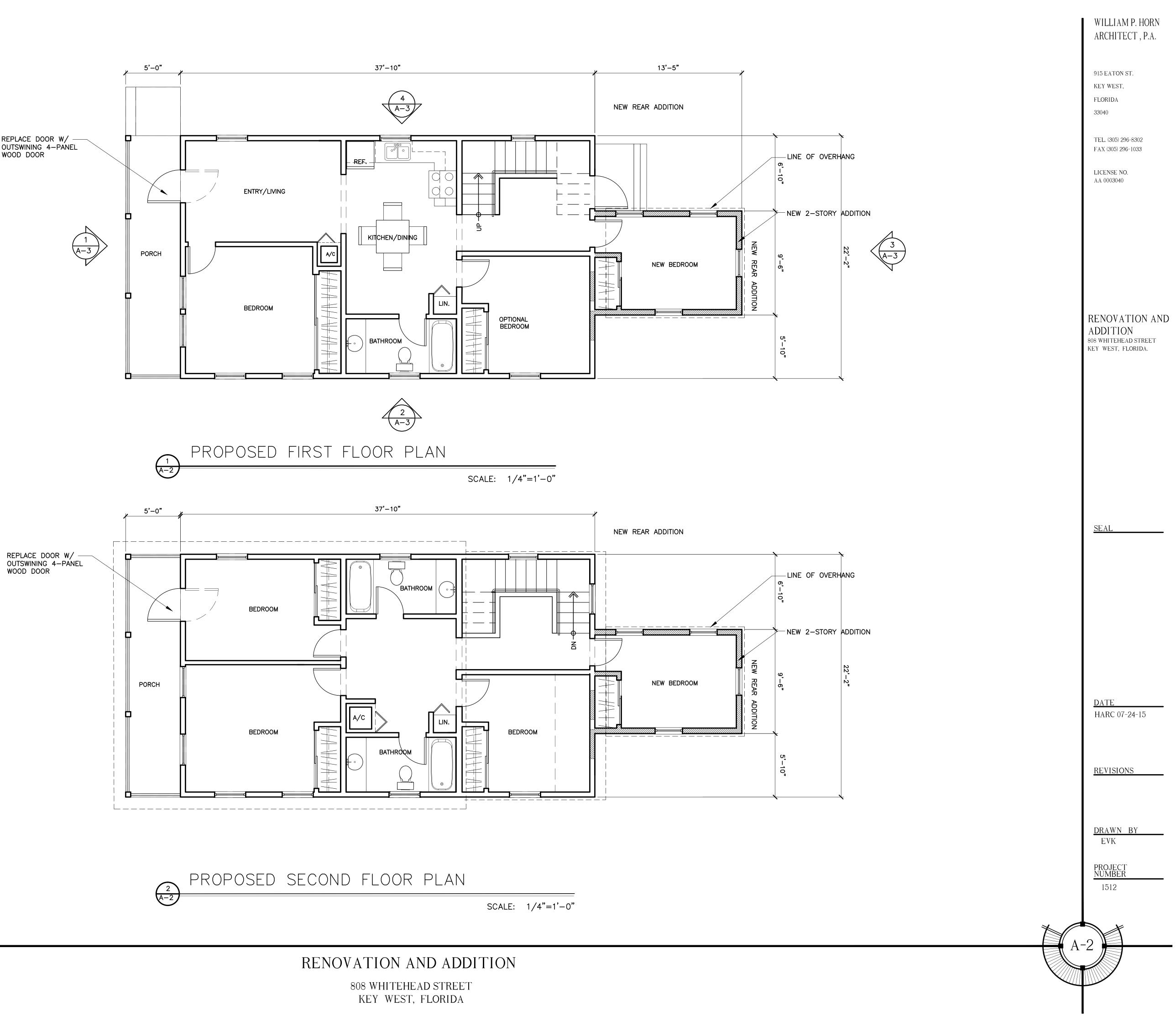
	WILLIAM P. HORN ARCHITECT , P.A. 915 EATON ST. KEY WEST, FLORIDA 33040 TEL. (305) 296-8302 FAX (305) 296-1033 LICENSE NO. AA 0003040
NG REAR ELEVATION SCALE: 1/4"=1'-0"	RENOVATION AND ADDITION 808 whitehead street key west, florida.
	SEAL
	DATE HARC 07-24-15 <u>REVISIONS</u>
NG SIDE ELEVATION scale: 1/4"=1'-0"	EVK PROJECT NUMBER 1512

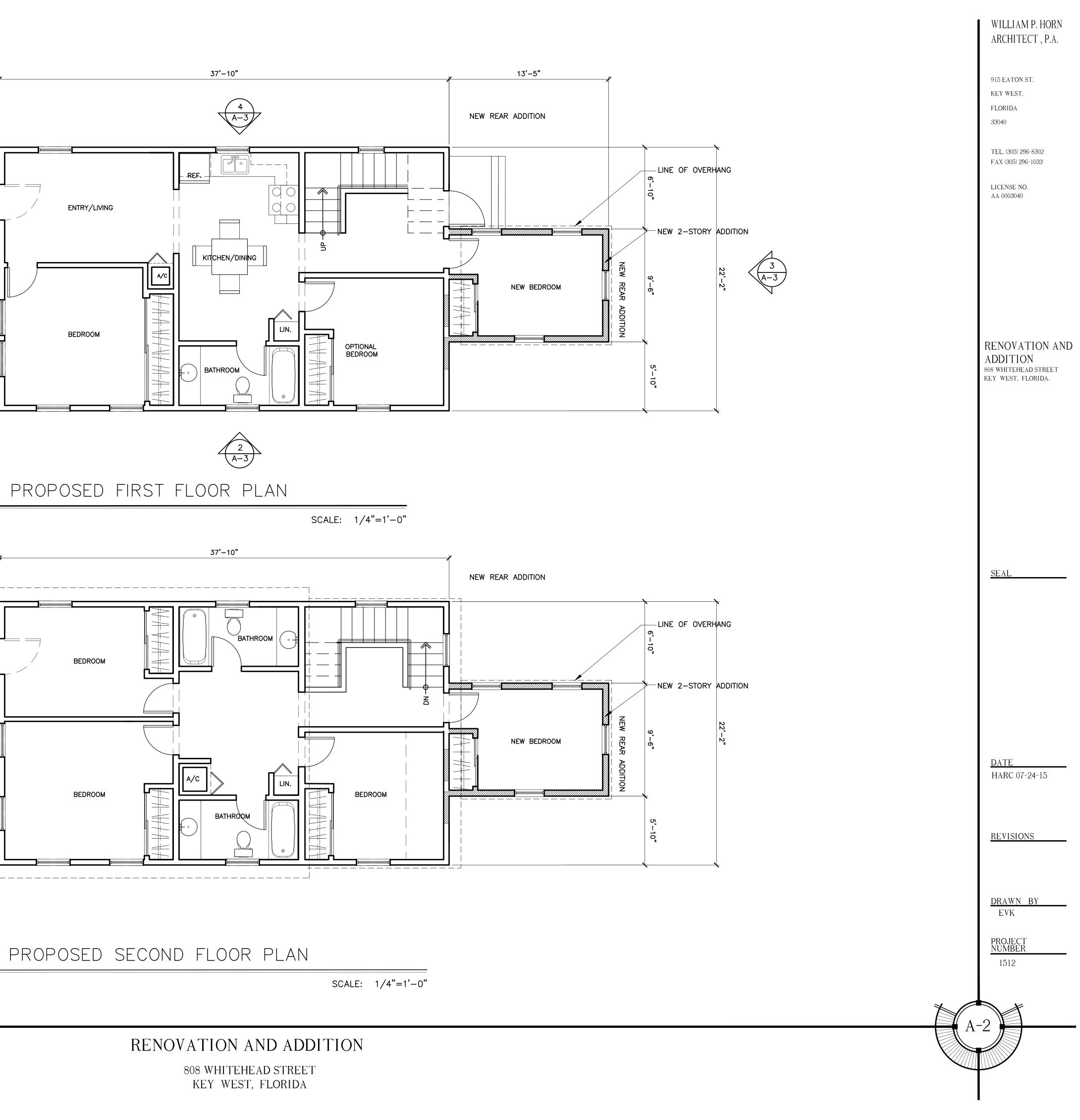


KEY WEST, FLORIDA











KEY WEST, FLORIDA

## NOTICING



The Historic Architectural Review Commission will hold a special public hearing <u>at 5:30 p.m., August 25, 2015</u> <u>at Old City Hall, 510 Greene Street</u>, Key West, Florida. The purpose of the hearing will be to consider a request for:

### REAR TWO-STORY ADDITION. DEMOLITION OF REAR WALL AND PARTIAL DEMOLITION OF ROOF ON NON-HISTORICADDITION.DEMOLITION OF SHED FOR- #808 WHITEHEAD STREET

Applicant- William P. Horn, ArchitectApplication # H15-01-1204If you wish to see the application or have any questions, you may visit the Planning Department during<br/>regular office hours at 3140 Flagler Avenue, call 809-3973 or visit our website at www.cityofkeywest-fl.gov.ADA ASSISTANCE: It is the policy of the City of Key West to comply with all requirements of the Americans<br/>with Disabilities Act (ADA). Please call the TTY number at 800-955-8771 or 800-955-8770 (Voice) or the ADA<br/>Coordinator at 305-809-3731 at least five business days in advance for sign language interpreters, assistive<br/>listening devices, or materials in accessible format.

THIS NOTICE CAN NOT BE REMOVED FROM THE SITE UNTIL HARC FINAL DETERMINATION

# PROPERTY APPRAISER INFORMATION

• <u>» Tax Collector</u>

### **Monroe County Cities**

- » City of Key West
- <u>» City of Marathon</u>
- <u>» City of Key Colony Beach</u>
- <u>» City of Layton</u>
- <u>» Islamorada, Village of Islands</u>

### First Time Home Buyer (IRS)

- » Cancellation of Debt Flyer (English)
- <u>» Cancellation of Debt Flyer (Spanish)</u>
- <u>» 1st Time Homebuyers Fact Sheet</u>
- <u>» 1st Time Homebuyers Basic Information</u>
- <u>» 1st Time Homebuyers Scenarios</u>
- <u>» 1st Time Homebuyers Q& A's</u>

### **IRS Links**

- » Make Work Pay Credit
- <u>» Energy Conservation Credit</u>

### **Other Links**

- <u>» FL Dept Rev Property Tax Oversight</u>
- <u>» Census Info</u>

### **Property Record Card -Maps are now launching the new map application version.**

Return to Search Results | Modify Search | New Search | Send Email to MCPA Regarding this Parcel | Estimate Taxes on this Parcel

Previous Record Alternate Key: 1014427 Parcel ID: 00014030-000000 Next Record

### **Ownership Details**

Mailing Address: OLD TOWN KEY WEST DEVELOPMENT LTD 201 FRONT ST STE 310 KEY WEST, FL 33040-8346

### **Property Details**

PC Code:	01 - SINGLE FAMILY
Millage Group	: 11KW
Affordable Housing:	No
Section- Township- Range:	06-68-25
Property Location:	808 WHITEHEAD ST KEY WEST
Legal Description:	KW PT LOTS 2 & 3 SQR 1 TR 3 XX-395 G22-421/425/429 G44-427/428 BOOK OF WILLS C-408/409 OR474-987/988 OR1532-1092/94 OR1978-2305/08Q/C(LG)

### Click Map Image to open interactive viewer



### Land Details

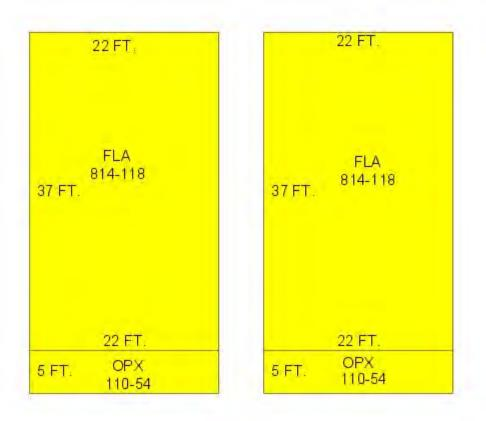
Land Use Code	Frontage	Depth	Land Area
010D - RESIDENTIAL DRY	33	96	3,055.68 SF

### **Building Summary**

Number of Buildings:	1
Number of Commercial Buildings:	0
Total Living Area:	1628
Year Built:	1939

### **Building 1 Details**

Building Type	R1	Condition	А	Quality Grade	550
Effective Age	49	Perimeter	236	Depreciation %	46
Year Built	1939	Special Arch	0	Grnd Floor Area	1,628
Functional Obs	0	Economic Obs	0		
Inclusions:	R1 includes 1 3	B-fixture bath and 1	kitchen.		
Roof Type	GABLE/HIP	Roof Cover	METAL	Foundation	WD CONC PADS
Heat 1	NONE	Heat 2	NONE	Bedrooms	4
Heat Src 1	NONE	Heat Src 2	NONE		
Extra Features:					
2 Fix Bath		0 Vacuum			0
3 Fix Bath		1 Garbage	Disposal		0
4 Fix Bath		0 Compact	or		0
5 Fix Bath		0 Security			0
6 Fix Bath		0 Intercom			0
7 Fix Bath		0 Fireplace	es		0
Extra Fix		0 Dishwasl	ner		0



Sections:						
Nbr Type	Ext Wall	#	Year	Attic A/C Basement	Finished Basement	Area

 $file:///K|/...St/808/HARC/New\% 20 back\% 20 addition/Property\% 20 Search\% 20--\% 20 Monroe\% 20 County\% 20 Property\% 20 Appraiser_htm.htm [8/18/2015 12:37:04 PM]$ 

		Stories	Built			%	%	
1 FLA	12:ABOVE AVERAGE WOOD	1	1938	N	N	0.00	0.00	814
2 OPX		1	1938			0.00	0.00	110
3 FLA	12:ABOVE AVERAGE WOOD	1	1938	N	N	0.00	0.00	814
4 OPX		1	1938			0.00	0.00	110

### **Appraiser Notes**

ACQUIRED FROM NEIGHBOR A .33' X 96' (31.68 SQ FT) STRIP OF LAND PER OR1978-2305/08Q/C. ADJUSTED LAND SIZE FOR THE 2004 TAX ROLL. LG 2011-01-28 MLS \$399,000 4/2 RENOVATION PROJECT ON CLASSIC CONCH HOME IN A GREAT LOCATION. COMPLETE GUTTING WILL BE NECCISSARY TO MAKE THIS DIAMOND SHINE AGAIN, BUT THE WORK WILL BE REWARDED WITH A BEAUTIFUL HOME IN OLD TOWN KEY WEST.

### **Building Permits**

Bldg	g Number	Date Issued	Date Completed	Amount	Description	Notes
	8-236	05/04/2008	3 04/24/2010	250,000		INTERIOR/EXTERIOR RENOVATION APPROX 1800SF HSE TO INCLUDE FOUNDATION, FLOORING APPROX 600SF DECK AND DRYWALL
	15-1848	05/29/2015	5	35,000		REPLACE EXISTING PIER OF FOUNDATION. INSTALL NEW FLOOR FRAMING ON 1ST STORY AND NEW FLOOR 3/4 PLYWOOD AS PER DRAWINGS. REPLACE ROTTED WOOD SIDING AROUND THE HOME APPROX. 750 SQ/FT PAINT WITH EXISTING COLOR. (WHITE SIDING), TRIM TO MATCH EXISTIG. ONLT TO REPLACE APPROX. 420 SQ/FT OF SIDING. PIERS TO REMAIN EXISTING HIEGHT OF 10-12" FROM GRADE.
1	9803127	10/13/1998	8 01/01/1999	7,000	Residential	NEW DOOR/ PAINTING ETC
1	9803127	10/26/1998	3 01/01/1999	7,000	Residential	UPDATE ELEC SERVICE
	04-3166	10/04/2004	11/23/2004	7,500		R&R POST, TRIM, ETC

### **Parcel Value History**

Certified Roll Values.

### View Taxes for this Parcel.

Roll Year	Total Bldg Value	Total Misc Improvement Value	Total Land Value	Total Just (Market) Value	Total Assessed Value	School Exempt Value	School Taxable Value
2014	128,260	0	175,740	304,000	304,000	0	304,000
2013	128,260	0	209,215	337,475	287,103	0	337,475
2012	130,592	0	130,411	261,003	261,003	0	261,003
2011	139,920	0	132,372	272,292	272,292	0	272,292
2010	195,887	0	146,065	341,952	341,952	0	341,952

```
file:///K|/...St/808/HARC/New\% 20 back\% 20 addition/Property\% 20 Search\% 20 --\% 20 Monroe\% 20 County\% 20 Property\% 20 Appraiser_htm.htm [8/18/2015 12:37:04 PM]
```

2009	220,386	0	194,754	415,140	415,140	0	415,140
2008	202,681	0	285,320	488,001	488,001	0	488,001
2007	266,514	0	360,570	627,084	627,084	0	627,084
2006	457,559	0	290,290	747,849	747,849	0	747,849
2005	397,877	0	229,176	627,053	627,053	0	627,053
2004	177,074	162	183,816	361,052	361,052	0	361,052
2003	183,885	162	72,576	256,623	256,623	0	256,623
2002	161,916	162	72,576	234,654	234,654	0	234,654
2001	156,693	162	72,576	229,431	229,431	0	229,431
2000	164,528	284	51,408	216,219	216,219	0	216,219
1999	121,498	194	51,408	173,100	173,100	0	173,100
1998	97,986	176	51,408	149,569	111,075	25,000	86,075
1997	90,448	162	45,360	135,970	109,219	25,000	84,219
1996	61,806	111	45,360	107,277	106,038	25,000	81,038
1995	61,806	111	45,360	107,277	103,452	25,000	78,452
1994	55,274	99	45,360	100,733	100,733	25,000	75,733
1993	54,201	0	45,360	99,561	99,561	25,000	74,561
1992	54,201	0	45,360	99,561	99,561	25,000	74,561
1991	54,201	0	45,360	99,561	99,561	25,000	74,561
1990	44,309	0	37,044	81,353	81,353	25,000	56,353
1989	36,618	0	36,288	72,906	72,906	25,000	47,906
1988	31,916	0	30,240	62,156	62,156	25,000	37,156
1987	31,513	0	23,587	55,100	55,100	25,000	30,100
1986	31,688	0	21,773	53,461	53,461	25,000	28,461
1985	30,701	0	12,503	43,204	43,204	25,000	18,204
1984	28,600	0	12,503	41,103	41,103	25,000	16,103
1983	28,600	0	12,503	41,103	41,103	25,000	16,103
1982	29,191	0	9,247	38,438	38,438	25,000	13,438

### **Parcel Sales History**

NOTE: Sales do not generally show up in our computer system until about two to three months after the date of sale. If a recent sale does not show up in this list, please allow more time for the sale record to be processed. Thank you for your patience and understanding.

Sale Date	<b>Official Records Book/Page</b>	Price	Instrument	Qualification
8/14/1998	1532 / 1092	222,500	WD	С
2/1/1971	474 / 987	11,000	00	Q

This page has been visited 205,904 times.

Monroe County Property Appraiser Scott P. Russell, CFA P.O. Box 1176 Key West, FL 33041-1176