

August 27, 2015

Mr. David B. Levin GRAYROBINSON, P.A. 333 S.E. 2<sup>nd</sup> Avenue, Suite 3200 Miami, Florida 33131

Mr. Carlos D. Lerman LERMAN & WHITEBROOK, P.A. 2611 Hollywood Boulevard Hollywood, Florida 33020

Mr. Barton W. Smith SMITH OROPEZA HAWKS, P.L. 138 Simonton Street Key West, Florida 33040

**RE: 816 Eaton Street, Key West, Florida 33040 AK# 1006009 (RE# 005780-000000)** 4 Lopez Lane, Key West, Florida 33040 AK# 1006025 (RE# 0005800-000000)

Dear Mr. Levin, Mr. Lerman and Mr. Smith,

In accordance with Section 118-169 of the City of Key West Land Development Regulations, the Planning Department has reviewed your March 10, 2015 request for a lot split at the above-referenced addresses. Lot splits are defined by Section 118-3 of the Land Development Regulations as being "any change in the lot lines or boundaries defining land configurations which does not increase the number of lots and requires no extension of off-site improvements."

According to the information submitted to the Planning Department, 816 Eaton Street and 4 Lopez Lane have resolved a boundary dispute concerning the two above referenced properties. As part of the proposed resolution there will be an exchanging of quit claim deeds. This will in effect have 816 Eaton Street conveying a small strip of land. The current land area is 3,872 square feet. The amount of square footage being transferred is less than 1.5 feet. The property of 4 Lopez Lane, is a Single Family Home with a current lot size of 4,361 square feet. The lot split is a trapezoidal strip that runs along the property boundary separating 816 Eaton Street and 4 Lopez Lane, and ranges between 1 to 3 inches wide and 44 feet long. The proposed new boundary will run along the south-easterly face of the Dickenson's newly constructed fence. The actual description of the property being conveyed is set forth as exhibit B. The Dickson's proposed property description set in exhibit A. the fence will act as the new property boundary line ( with the fence being completely on the Dickson's proposed new property).

Key to the Caribbean - average yearly temperature 77 ° Fahrenheit.



The surveys attached reflect the old boundary line, proposed new boundary line, revised survey including tree and tree detail and the neighbor's survey revised with new boundary line. Both properties are located in the HHDR zone, the Historic High Density Residential development. The proposed lot split will result in the reconfiguration of both property lines so as to eliminate property line encroachments. Please note that this lot split will not create any nonconformities. The neighbor's pool is still within allowed setback requirements. There are no obstructions within the side setbacks for both properties.

The property at 816 Eaton Street and 4 Lopez Lane received an approval for a Ficus tree removal permit on December 10, 2014 by the Tree Commission. Permit issuance for the tree removal will be issued once the property line has been settled and verified through the Planning Department's lot split determination process.


According to Section 118-169 of the Code, the deeds and official copies of the final plat, as prepared by a land surveyor in conformance with regulations identified in sections 118-256 through 118-260 reflecting the lot line adjustment, must be filed and recorded and provided to the Planning Department within 120 days of this approval.

Please do not hesitate to contact me at 305-809-3724, or <u>mleto@cityofkeywest-fl.gov</u> with any questions or concerns.

Melissa Paul-Leto Planner Analyst

Attachments: Attachment 1: Application Request and Exhibit B Attachment 2: Exhibit A Attachment 3: Surveys Attachment 4: Boundary Line agreement Attachment 5: Monroe County Property Search Information

CC: Thaddeus L. Cohen, Planning Director Larry Erskine, Chief Assistant City Attorney GEO Files, 816 Eaton / 4 Lopez Lane



GRAYROBINSON, P.A. 333 S.E. 2<sup>nd</sup> Avenue, Suite 3200 Miami, Florida 33131 Tel. 305-416-6880

LERMAN & WHITEBROOK, P.A. 2611Hollywood Boulevard Hollywood, Florida 33020 Tel. 954-922-2811

March 9, 2015

RECEIVED

## SENT VIA FEDEX DELIVERY

MAR 1 0 2015

## City of Key West, Planning Department Attention: Venetia Flowers 3140 Flagler Avenue Key West, Florida 33040-4602

## CITY OF KEY WEST PLANNING DEPT.

Re: Joint Lot Split Application Property: 816 Eaton Street, AK # 1006009, RE# 00005780-000000 Property: 4 Lopez Lane, AK # 1006025, RE # 00005800-000000

Dear Ms. Venetia Flowers:

GrayRobinson, P.A. represents the owners of the property located at 816 Eaton Street, Stephen M. Dickson and his wife, Janice E. Dickson (the "Dicksons"), with respect to this joint lot split application. Enclosed you will find executed authorization forms appointing GrayRobinson, P.A. (and attorneys David B. Levin and Susan Cardenas) as the Dicksons' representative for purposes of applying for the below requested lot split.

Lerman & Whitebrook, P.A. represents the owners of the adjacent property located at 4 Lopez Lane, Eric Dickstein and Ronit Berdugo (the "Dicksteins"), with respect to this joint lot split application. Enclosed you will find an executed authorization form appointing Lerman & Whitebrook, P.A. (and attorney Carlos Lerman) as the Dicksteins' representative for purposes of applying for the below requested lot split.

We have also enclosed is our firm check # 404334 for \$650.00 representing the necessary filing and processing fees.

The Dicksons and the Dicksteins have resolved a boundary dispute concerning the two above referenced properties. As part of the proposed resolution, the parties will be exchanging quit claim deeds, which will have the net effect of the Dicksons conveying a small strip of land (approximately 1 inch by 44 feet) to the Dicksteins, and will create a new boundary line separating the properties. A copy of the parties' draft Boundary Line Agreement is enclosed, which contains the current legal description of the Dicksons' property and the proposed new legal description of the Dicksons' property. We have also enclosed a survey performed by Lynn O'Flynn of the Dicksons' current property, and a separate survey depicting and describing the new proposed legal description. The proposed Boundary Line Agreement will be recorded in the Public Records of Monroe County, Florida, upon the approval of this Lot Split Application.

City of Key West, Planning Department Attn: Venetia Flowers March, 2015 Page 2 of 2

new proposed legal description. The proposed Boundary Line Agreement will be recorded in the Public Records of Monroe County, Florida, upon the approval of this Lot Split Application.

Both the Dicksons and the Dicksteins are desirous to create the new boundary line separating their respective properties, and wish to submit to the City of Key West Planning Department this joint application for Lot Split, so that the City will recognize the agreed upon boundary line as being authorized and accepted by the City. Please review and the enclosed materials and advise what additional information is needed to process this application. We are hopeful that this matter can be conclusively determined by March 26, 2015.

Sincerely,

GrayRobinson, P.A. Attorneys for the Dicksons

David B. Levin, Esq. Email: <u>david.levin@gray-robinson.com</u>

w/ Encl.

cc: Neil P. Linden, Esq. Stephen & Janice Dickson Eric & Ronit Berdugo Sincerely,

Lerman & Whitebook, P.A. Attorneys for the Dicksteins

Carlos D. Lerman, Esq. Email: <u>carlos@lwlawfla.com</u>



MAR 1 0 2015

# CITY OF KEY WEST PLANNING DEPT.

This instrument prepared by and return to:

David B. Levin, Esq. GrayRobinson, P.A. 1221 Brickell Avenue, Suite 1600 Miami, Florida 33131

Property Appraiser's Parcel ID Numbers:

Portion of: 00005800 Portion of: 00005780

## BOUNDARY LINE AGREEMENT

THIS BOUNDARY LINE AGREEMENT (the "Agreement") is made effective this day of \_\_\_\_\_\_\_, 2014, by and between **STEPHEN DICKSON and JANICE DICKSON, his wife (the "Dicksons"),** whose address is 816 Eaton Street, Key West, Florida 33040 and **ERIC DICKSTEIN, a single man, and RONIT BERDUGO, a single woman, as tenants in common (the "Dicksteins"),** whose address is 4 Lopez Lane, Key West, Florida 33040. Collectively, the Dicksons and the Dicksteins are referred to as the "Parties".

## <u>RECITALS</u>:

1. The Dicksons are the owners of the real property located at 816 Eaton Street, Key West, Florida 33040, and claim fee simple title to the property legally described in that Warranty Deed recorded in Official Records Book 2623, Page 1376 of the Public Records of Monroe County, Florida (the "Dickson Property").

2. The Dicksteins are the owners of the real property located at 4 Lopez Lane, Key West, Florida 33040, and claim fee simple title to the property legally described in that Warranty Deed recorded in Official Records Book 2092, Page 33, as well as to the property described in that Quit Claim Deed recorded in Official Records Book 2095, Page 1294, all of the Public Records of Monroe County, Florida (collectively referred to as the "Dickstein Property").

3. There is an overlap between the Dickson Property and the Dickstein Property (the "Overlapping Parcel"), which has resulted in a dispute as to the true and

correct location of the boundary separating the Dickson Property and the Dickstein Property (the "Boundary Dispute").

4. The Parties have reached an agreement to establish a new boundary line between the Dickson Property and the Dickstein Property, which will remove any overlap between their respective properties, and otherwise resolve the Boundary Dispute.

5. In furtherance of the resolution of the Boundary Dispute, the Parties desire to enter into this Boundary Line Agreement (the "Agreement") for the purpose of establishing the agreed upon boundary line between the Dickson Property and the Dickstein Property, and to remove the apparent overlap in the legal descriptions of the properties from the Public Records of Monroe County, Florida.

NOW, THEREFORE, for \$10.00 and other good and valuable consideration, the receipt and sufficiency of which are hereby duly acknowledged, the Parties do hereby agree as follows:

1. <u>Recitals</u>. The Recitals are true and correct and form a material part of this Agreement.

2. <u>Boundary Line</u>. By virtue of the execution of this Agreement, the Parties agree that:

(a) The Dicksons are the owners of the property legally described in Exhibit "A" attached hereto; and

(b) The Dicksteins are the owners of the property legally described in that Warranty Deed recorded in Official Records Book 2092, Page 33 of the Public Records of Monroe County, Florida, *and* the property legally described in Exhibit "B".

3. <u>Survey</u>. A survey reflecting the Dicksons newly created and legally described property (Exhibit "A") is attached hereto as Exhibit "C". The survey also legally describes that portion of the Overlapping Property to be exclusively owned by the Dicksteins.

4. <u>Conveyances</u>.

(a) The Dicksteins, for and in consideration of the sum TEN and NO/100 DOLLARS (\$10.00) and other good and valuable consideration to the Dicksteins in hand paid by the Dicksons, the receipt whereof is hereby acknowledged, do hereby remise, release, and quitclaim to the Dicksons, and the Dicksons' heirs and assigns forever, all the right, title, interest, claim and demand which the Dicksteins have in and to the land described in Exhibit "A", situate, lying and being in Monroe County, Florida.

To Have and to Hold, the same together with all and singular appurtenances thereto belonging or in anywise appertaining, and all the estate, right, title, interest, lien, equity, and claim whatsoever of the Dicksteins, either in law or equity, for the use, benefit and profit of the Dicksons forever.

(b) The Dicksons, for and in consideration of the sum TEN and NO/100 DOLLARS (\$10.00) and other good and valuable consideration to the Dicksons in hand paid by the Dicksteins, the receipt whereof is hereby acknowledged, does hereby remise, release, and quitclaim to the Dicksteins, and the Dicksteins' heirs and assigns forever, all the right, title, interest, claim and demand which the Dicksons have in and to the land described in Exhibit "B", situate, lying and being in Monroe County, Florida.

To Have and to Hold, the same together with all and singular appurtenances thereto belonging or in anywise appertaining, and all the estate, right, title, interest, lien, equity, and claim whatsoever of the Dicksons, either in law or equity, for the use, benefit and profit of the Dicksteins forever.

5. <u>Tree Removal</u>. Reference is hereby made to that certain ficus tree that straddles the newly created boundary line between the Dickson Property and the Dickstein Property (the "Tree"). Notwithstanding the location of the Tree (inclusive of its foliage and subterranean roots), both Parties agree and consent to the removal of the Tree. The Dicksteins, on behalf on themselves and their tenants-in-possession of the Dickstein Property, provide their express consent and approval to the City of Key West Tree Commission for the Tree to be removed. However, the Dicksteins make no warranties, guarantees, or representations regarding the Dicksons' ability to obtain the necessary approvals from the Key West Tree Commission to remove the Tree. Any administrative costs shall be the Dicksons sole responsibility, in addition to the cost of physically removing the Tree. Neither the Dicksteins, nor their tenants-in-possession, shall interfere in any respects with the Tree removal process.

6. <u>Real Property Taxes</u>. The Parties to this Agreement may petition the Monroe County Tax Assessor and Property Appraiser to reassess their properties, such that the Dicksons shall only be responsible for the payment of real property taxes on the land described in Exhibit "A".

7. <u>Specific Release</u>. Except as otherwise set forth in this Agreement, in consideration of Paragraph 4 herein and for other good and valuable consideration, the Parties hereby remise, release, acquit, satisfy, and forever discharge each other, and the Parties' past, present and future assigns of and from all manner of action and actions, cause and causes of action, suits, debts, dues, sums of money, accounts, reckonings, bonds, bills, specialties, covenants, contracts, controversies, agreements, promises, variances, trespasses, damages, judgments, executions, claims, and demands whatsoever, in law or in equity (collectively "Released Claims"), which the

Parties ever had, now have, or may have against each other, for, upon, or by reason of any matter, cause, or thing whatsoever, from the beginning of the world to the Effective Date of this Agreement, specifically relating to, arising out of, or in any way stemming from the Boundary Dispute with the exception of the Parties' obligations under this Agreement.

## 8. <u>Miscellaneous</u>.

(a) <u>Future Documents</u>. At any time in the future, if any future documents are necessary to effectuate the intent of this Agreement, the parties agree to reasonably cooperate with each other in executing such documents.

(b) <u>Applicable Law</u>. This Agreement shall be construed, controlled, and interpreted according to the laws of the State of Florida.

(c) <u>Severability</u>. This Agreement is declared by the parties to be severable.

(d) <u>Entire Agreement; Modification</u>. This instrument constitutes the entire agreement between the parties and supersedes any previous discussions, understandings, and agreements. Modifications to and waivers of the provisions herein may be made only by the parties hereto and their successors and assigns, and only in writing.

(e) <u>Attorney's Fees</u>. Upon any breach or default of this Agreement, the nonprevailing party agrees to pay all costs of interpretation, enforcement, or collection, including, without limitation, attorney's fees, paralegal's fees, mediator's fees, investigator's fees, collection fees, or court costs, incurred by the prevailing party, and in addition to all costs, disbursements and allowances provided by law, at pre-trial, trial and appellate levels.

(f) <u>Recording</u>. This Agreement shall be recorded in the Public Records of Monroe County, Florida, at the expense of the Dicksons.

IN WITNESS WHEREOF, the parties have executed this Agreement on the date indicated above.

[THE PARTIES' SIGNATURES APPEAR ON THE FOLLOWING PAGES]

Signed and acknowledged in the presence	of:
WITNESSES:	STEPHEN DICKSON
Print name:	By:
Print name:	
WITNESSES:	JANICE DICKSON
Print name:	Ву:
Print name:	
STATE OF	
COUNTY OF	
The foregoing instrument was acknowledge , 2014, by Stephen Dickso known to me or have produced identification.	on and Janice Dickson, who are personally
Expires: AFFIX NOTARY STAMP No.:	Signature of Notary Public (Print Notary Name) My Commission Commission

Signed and acknowledged in the presence of	of:
WITNESSES:	ERIC DICKSTEIN
Print name:	Ву:
Print name:	
WITNESSES:	RONIT BERDUGO
Print name:	Ву:
Print name:	
STATE OF FLORIDA	
COUNTY OF	
The foregoing instrument was acknow , 2014, by Eric Dickstein at to me or have produced	nd Ronit Berdugo who are personally known
Every	Signature of Notary Public (Print Notary Name) My Commission
Expires: AFFIX NOTARY STAMP No.:	Commission

## EXHIBIT "A"

## New Legal Description of the Dickson Property, to be Conveyed by the Dicksteins

On the Island of Key West known as William A. Whitehead's map delineated in February A.D. 1829 as part of Lot Two (2) in Square Thirty-four (34) and described as follows: Commencing at a point on Eaton Street distance One Hundred Fifty-Seven (157) feet from the corner of Eaton and Margaret Streets and running thence along Eaton Street in a Southwesterly direction Forty-four (44) feet; thence at right angles in a Southeasterly direction Eighty-eight (88) feet; thence at right angles and in a Northeasterly direction Forty-four (44) feet; thence at right angles in a Northwesterly direction Eighty-eight (88) feet to the Point of Beginning. And also:

On the Island of Key West known as William A. Whitehead's map delineated in February A.D. 1829, as part of Lot Two (2) in Square Thirty-four (34) and described as follows: Commencing at a point on Eaton Street, distance One Hundred Fifty-Seven (157) feet from the corner of Eaton and Margaret Streets, and running thence parallel to Margaret Street in a Southeasterly direction 88.8 feet; thence at right angles in a Northeasterly direction 4.7 feet; thence at right angles in a Northwesterly direction 88.8 feet to a point of Eaton Street; thence at right angles in a Southwesterly direction 4.7 feet back to the Point of Beginning.


#### Less and Except:


A parcel of land on the Island of Key West, known on William A. Whitehead's map of said Island delineated in February A.D. 1829 as a part of Lot Two (2) in Square Thirty-four (34), said parcel being more particularly described by metes and bounds as follows: COMMENCE at the intersection of the Southwesterly right of way line Margaret Street with the Southeasterly right of way line of Eaton Street and run thence Southwesterly along the Southeasterly right of way line of the said Eaton Street for a distance of 201.00 feet to a point; thence Southeasterly and at right angles for a distance of 87.90 feet to the Point of Beginning; thence continue Southeasterly along the previously mentioned course for a distance of 0.10 feet; thence Northeasterly and at right angles for a distance of 44.00 feet; thence Northwesterly and at right angles for a distance of 0.30 feet; thence Southwesterly with a deflection angle of 90°15'38" to the left for a distance of 44.00 feet back to the Point of Beginning.

## EXHIBIT "B"

## Legal Description of that Portion of the Overlapping Property to be Conveyed by the Dicksons to the Dicksteins

A parcel of land on the Island of Key West, known on William A. Whitehead's map of said Island delineated in February A.D. 1829 as a part of Lot Two (2) in Square Thirty-four (34), said parcel being more particularly described by metes and bounds as follows: COMMENCE at the intersection of the Southwesterly right of way line Margaret Street with the Southeasterly right of way line of Eaton Street and run thence Southwesterly along the Southeasterly right of way line of the said Eaton Street for a distance of 201.00 feet to a point; thence Southeasterly and at right angles for a distance of 87.90 feet to the Point of Beginning; thence continue Southeasterly along the previously mentioned course for a distance of 0.10 feet; thence Northeasterly and at right angles for a distance of 44.00 feet; thence Northwesterly and at right angles for a distance of 44.00 feet; with a deflection angle of 90°15'38" to the left for a distance of 44.00 feet back to the Point of Beginning.







# Authorization Form

(Individual or Joint Owner)

Please complete this form if someone other than the owner is representing the property owner in this matter.

I, _	Eric Dickstein & Ronit Berdugo	authorize
Please Print Name(s) of Owner(s) as appears on the deed In addition to Carlos Lerman of Lerman & Whitebook, P.A.		
	the law firm of Smith, Oropeza, Hawks (all attorneys in this firm)	
	Please Print Name of Representative	
to t	be the representative for this application and act on my/our behalf before the City of Key We	
	Signature of Owner Signature of Joint/Co-owner if applicable	1
Sub	oscribed and sworn to (or affirmed) before me on this	
	Date Eric Distribution at 1 P is Real	
by _	Eric Oick stein and Ronit Berdugu Name of Owner	
	nume of Owner	
He/	She is personally known to me or has presentedas ider	ntification.
	Sin	

(407) 398-0153

GREGORY OROPEZA MY COMMISSION #FF136307 EXPIRES July 1, 2018 FloridaNotaryService.com

Notary's Signature and Seal

Name of Acknowledger typed, printed or stamped

Commission Number, if any



## Authorization Form (Individual or Joint Owner)

Please complete this form if someone other than the owner is representing the property owner in this matter.

01 I, authorize Please Print Name(s) of Owner(s) as appears on the deed in addition to Dprid B. Levin D. Baker, Donetson, Bearman, ( Hanks ( the law 100rac Please Print Name of Representative to be the representative for this application and act on my/our behalf before the City of Key West. Signature of Joint/Co-owner if applicable Signature of Owner Subscribed and sworn to (or affirmed) before me on this Date Name of Owner He/She is personally known to me or has presented <u>beorging</u>) yivers <u>License</u> as identification. Notary's Signature and Seut **NOTARY PUBLIC** Fulton County State of Georgia Acknowledger typed, printed or stamped Name of

Commission Number, if any



Authorization Form (Individual or Joint Owner)

Please complete this form if someone other than the owner is representing the property owner in this matter.

L Enc Dicketein and Ronit Bardugo Please Print Namels) of Owner(s) as appears on the decid authorize Carlos Leraian Flease Print Name of Reprosentative to be the representative for this application and act on my/our behalf before the City of Key Wost. Signature of Owner Signature of Joint/Co-owner if applicable Subscribed and sworn to (or affirmed) before me on this by ERIC DICKSTEN / CONIT FERDUGO MCESTER He/She is personally known to me or has presented Persorally known for as identification. SANDRA JEAN GUY MY COMMISSION #FF075483 Notary's Signature and Seal EXPIRES December 17, 2017 (407) 398-0153 Florida Notary Service.com Name of Acknowledger typed, printed or stamp Commission Number. if any



Authorization Form

(Individual or Joint Owner)

Please complete this form if someone other than the owner is representing the property owner in this matter.

Please Print Nome(2) of Own	nerss as appears on the deed
GrayRobinson, P.A., David B. Leven, Esg., and Susan Ca	activias, Eaq
Phease Print Name	nf Representative
to be the representative for this application and act on	my/our behalf before the City of Key West.
Starrad. V.	
Asymptote of Owner	Signature of Joint Co-owner if applicable.
Subscribed and sworn to (or affirmed) before me on t	his Date
	LAUAT
Name of	( Charman
	1.11
terShe is personally known to me or has presented	Drubers Licen Se_ as identification
Derviel DiAtine	
Value Activity OTAAnge prime Lor scamped 8 AUBLIC 5 4/21/18	

K/FORMS/Applications/Venification and Authorization/Authorization, Form-Indexidual docu




Authorization Form (Individual or Joint Owner)

Please complete this form if someone other than the owner is representing the property owner in this matter.

I, Stephen M. Dickson and Janice E. Dickom authorize Please Prim Name(s) of Owner(s) as appears on the deed Gray Robinson, P.A. David Levin Esg and Susan Cardenas Es Please Print Name of Representative to be the representative for this application and act on my/our benalt before the City of Key West. Signalufe of Joint Co-owner if applicable Signature of Uwner Subscribed and sworn to (or affirmed) before no on this 13 Feb wary 2015 by Janice E. Dickson Name of Owner He/She is personally known to me or has presented <u>Georgia DL</u> as identification. Elen at the Januce Dickson's signature only ELLEN G MORTON Ellen G. Morton Name of Acknowledger typed, printed or stamped MY COMMISSION # FF 136996 EXPIRES: June 25, 2018 boaded Thru Budgel Notary Services FF 136 3916 Commission Number, if any County of Brenard State of Honda On this 13 day of Februars: 2015 Januer : Dickspu personally appeared before me, and proved to me through salislactory e-idence of identification, which were CA TIL to be the person whose name is signed on the preceding or ttached document in my presence. Notary Public Ellen G. Nierto My Commission Expires\_ 25 .) une

K: BORMS Applications Verban on and Authorization Authorization. Form bull adual does



Prepared by and return to:

Law Office of Diane T. Covan 1901 Fogarty Avenue Suite 1 Key West, FL 33040 305-293-1118 File Number: 04-86 Will Call No.: Dock 1501523 03/09/2005 11:07AM Filed & Recorded in Official Records of MONROE COUNTY DANNY L. KOLHAGE

DEED DOC STAMP CL: FP \$5,600.00

Doc# 1501523 Bk# 2092 Pg# 33

[Space Above This Line For Recording Data]

# Warranty Deed

This Warranty Deed made this 28th day of February, 2005 between Michael Bullock and Sandy Pape, husband and wife, and John Bullock, by Michael Bullock, Attorney in Fact (POA) whose post office address is 3718 Flagler Avenue, Key West, FL 33040, grantor, and Eric Dickstein, a single man, and Ronit Berdugo, a single woman, as tenants in common whose post office address is 1009 Packer Street, Key West, FL 33040, grantee:

(Whenever used herein the terms "grantor" and "grantee" include all the parties to this instrument and the heirs, legal representatives, and assigns of individuals, and the successors and assigns of corporations, trusts and trustees)

Witnesseth, that said grantor, for and in consideration of the sum of TEN AND NO/100 DOLLARS (\$10.00) and other good and valuable considerations to said grantor in hand paid by said grantee, the receipt whereof is hereby acknowledged, has granted, bargained, and sold to the said grantee, and grantee's heirs and assigns forever, the following described land, situate, lying and being in Monroe County, Florida to-wit:

Part of Lot 2, in Square 34, according to the Plan or Plat of William A. Whitehead delineated in February 1829. Commencing at a point on the line dividing Lots 2 and 3 of the same square, 88 feet distant from the line of Eaton Street and running thence on the line first aforesaid 88 feet Southeasterly, thence on the line dividing Lots 1 and 2 of the same square 44 feet Northeasterly, thence at right angles 88 feet Northwesterly, thence to the place of beginning. Said lot being 44 feet by 88 feet.

Parcel Identification Number: 00005800-0000001010101

Together with all the tenements, hereditaments and appurtenances thereto belonging or in anywise appertaining.

To Have and to Hold, the same in fee simple forever.

And the grantor hereby covenants with said grantee that the grantor is lawfully seized of said land in fee simple; that the grantor has good right and lawful authority to sell and convey said land; that the grantor hereby fully warrants the title to said land and will defend the same against the lawful claims of all persons whomsoever; and that said land is free of all encumbrances, except taxes accruing subsequent to **December 31, 2004**.

In Witness Whereof, grantor has hereunto set grantor's hand and seal the day and year first above written.

Signed, sealed and delivered in our presence:

itness Name: Mari Kai n. Thoe Witness Name: Mar itness Name: ATANE Hai Witness Name: itness Name: DIANE Witness Name:

(Seal) Michael Bullock

(Scal)

MICHE "Bual John Bullock

### Doc# 1501523 Bk# 2092 Pg# 34

State of Florida County of Monroe

The foregoing instrument was acknowledged before me this 28th day of February, 2005 by Michael Bullock, Sandy Pape, and John Bullock, by Michael Bullock, Attorney in Fact (POA) who [\_] are personally known or [X] have produced a driver's license as identification.

[Notary Seal]

Hane Tolbert Covan Commission # DD078044 Expires Dec. 12, 2005 Bonded Thra Hantic Bonding Co., Inc.

U Notary Public

Printed Name: Diane Tolbert Covan

My Commission Expires: 12/12/05

MONROE COUNTY OFFICIAL RECORDS This instrument prepared by: Robert Wayne Pittman STEEL HECTOR & DAVIS LLP 309 Whitehead Street Key West, Florida 33040

έ.

Grantees' Social Security Nos.: (Michael Gallagher). Parcel I.D. No.: 00005790-000000 MONROE COUNTY OFFICIAL RECORDS

FILE #1102422 BK#1554 PG#2194

RCD Jan 07 1999 03:06PM DANNY L KOLHAGE, CLERK

Space apprend for recording

### QUIT CLAIM DEED

#### THIS INDENTURE

Wherever used herein, the term "party" shall include the heirs, personal representatives, successors and/or assigns of the respective parties hereto; the use of the singular numbers shall include the phural, and the plural, the singular, the use of any gamder; and, if used, the term "note" shall include all the notes herein described if more than one.

Made this 1st day of June A.D. 1998

BETWREN MICHAEL GALLAGHER and WAYNE KING, party of the first part, and JOHN BULLOCH, PEGGIE BULLOCH, MICHAEL BULLOCH, and SANDY PAPE, party of the second part.

#### WITNESSETH

That the said party of the first part, for and in consideration of the sum of Ten and No/100 (\$10.00) Dollars, in hand paid by the said party of the second part, the receipt whereof is hereby acknowledged, has remised, released and quitclaimed, and by these presents does remise, release and quitclaim unto the said party of the second part all the right, title, interest, claim and demand which the said party of the first part has in and to the following described lot, piece or parcel of land, situate lying and being in the County of Monroe, State of Florida, to wit:

A parcel of land on the Island of Key West and known on William A. Whitehead's map of said Island delineated in February, A.D. 1829, as a part of Lot Two (2), in Square Thirty-four (34); said parcel being more particularly described by metes and bounds as follows:

COMMENCE at the intersection of the SW'ly right of way line of Margaret Street with the NW'ly right of way line Lopez Lane, said land being eight feet and eight inches wide, and run thence SW'ly along the NW'ly right of way line of the said Lopez Lane for a distance of 148.64 feet to an existing chain link fence, said point being the Point of Beginning; thence NW'ly and at right angles along said fence for a distance of 9.45 to a fence corner; thence W'ly with a deflection angle of 55°40' to the left and along said fence for a distance of 6.83 feet to a fence corner; thence NW'ly and along said fence for a distance of 74.98 feet to the NW'ly boundary line of the above mentioned Parcel A; thence SW'ly and along the said NW'ly boundary line for a distance of 2.5 feet to the NW'ly corner of the said Parcel A; thence SE'ly and at right angles for a distance of 88.0 feet; thence NE'ly and at right angles for a distance of 8.36 feet back to the Point of Beginning.

TO HAVE AND TO HOLD the same, together with all and singular the appurtenances thereunto belonging or in anyway appertaining, and all the estate, right, title, interest and claim whatsoever of the said party of the first part, either in law or equity, to the only proper use, benefit and behoof of the said party of the second part.

1 of 2

In Witness Whereof, the said party of the first part has hereunto set his hand and seal the day and year first above written.

Signed, Sealed and Delivered In Our Presence: (as to both parties) 7 S. KAREN CABANAS Print Name: MICHAEL G GHER Print Name: DREATH BALDWIN \_L.S. WAYNE KING STATE OF Florida



) )SS

)

eat Haven Jiden RY PUBLIC - State of Florida loop Hansen 1 Key Print Name

\\wpdocs\king&g~1\quitclm.wpd

COUNTY OF Monide

5. 44

FILE #1102422 BE#1554 PG#2195

MONROR COUNTY OFFICIAL RECORDS

2 of 2

NONROB COUNTY OFFICIAL RECORDS

Return to and Prepared by: Steven B. Esquinaldo. Esquire Steven B. Esquinaldo, P.A. 3706 N. Roosevelt Blvd., Suite I Key West, Florida 33040

Grantor's Tax ID #: Parcel Identification: AK# JOO 6025 

 PILE #1 4 4 6 0 9 1

 BK#2 0 0 7
 PG#0 3

 RCD May 24 2004
 09:14AM

 DANNY L KOLHAGE, CLERK

 DEED DOC STAMPE
 0.70

 05/24/2004
 08 05

# Quitclaim Deed

THIS INDENTURE made this <u>http://</u>day of May, 2004, between JOHN BULLOCK, an unremarried widower over the age of 18 years, whose mailing address is 3718 Flagler Avenue, Monroe County, Florida 33040, hereinafter referred to as "Grantor," and JOHN BULLOCK, an unremarried widower over the age of 18 years, whose mailing address is 3718 Flagler Avenue, Monroe County, Florida 33040, and MICHAEL BULLOCK, and SANDY PAPE, Husband and Wife, whose mailing address is 3718 Flagler Avenue, Monroe County, Florida 33040, each as to an undivided one-half (½) interest as joint tenants with rights of survivorship, hereinafter collectively referred to as "Grantes,"

WITNESSETH, that Grantor, for and in consideration of the sum of Ten and No/100 Dollars (\$10.00), and other good and valuable consideration, to him in hand paid by the Grantees, the receipt whereof is hereby acknowledged, has granted, bargained, and sold to the Grantees, their heirs and assigns forever, each as to an undivided one-half (½) interest as joint tenants with rights of survivorship, the following described land, situate lying and being in the County of Monroe, State of Florida, to wit:

#### SEE ATTACHED EXHIBIT "1" FOR LEGAL DESCRIPTION

This document was prepared without benefit of title search or abstract examination and is based solely on facts provided by any of the parties or their agents.

TO HAVE AND TO HOLD with all the rights, privileges, and appurtenances thereunto belonging or in any way appertaining, and all the estate, right, title, interest, lien, equity and claim whatsoever of the Grantor, either in law or equity, to the only proper use, benefit and behoof of the said party of the second part forever as joint tenants, with right of survivorship, their heirs, personal representatives, executors and assigns forever: it being the intention of the parties to this conveyance, that (unless the joint tenancy hereby created is severed or terminated during the joint lives of the grantees herein) in the event one Grantee herein survives the other, the entire interest in fee simple shall pass to the surviving Grantee, and if one does not survive the other, then the heirs and assigns of the Grantees herein shall take as tenants in common. It is the intent of the Grantor herein that Grantees, MICHAEL BULLOCK and SANDY PAPE, husband and wife, hold their undivided one-half (½) interest as a joint tenant acquired herein as <u>husband and wife</u> to one another, and that the Grantee, JOHN BULLOCK, hold his undivided one-half (½) interest as a joint tenant, as an unremarried widower over the age of 18 years.

IN WITNESS WHEREOF, the Grantor has hereunto set his hand and seal the day and year first above written.

Signed, sealed, and delivered in the presence of:

Stores B Equivally Witness) Jeannie CWise (Jeannine CHise (Witness)

John J. Bullock

STATE OF FLORIDA ) COUNTY OF MONROE ) 11/2 day of May, 2004, by JOHN BULLOCK, - The foregoing instrument was acknowledged before me this \_ who is personally known to me or (\_\_) who has produced Ster & Commen OC289740 (Print, type, or stamp commisse and affix official seal) ed name STA

det.

### TRACT III

On the Island of Key West and known on William A. Mhitehead's map of said Island delineated in February 1829, as a part of Lot Two [2], in Square Thirty-faur. (34). COMMENCING at the point of intersection of the kesterly right-of-way line of an alley known as Lopge. Lane, said alley being eight feet and eight inches wide, and run thence Southwesterly along the Northerly right-of-way line of the said alley 140.64 fuet to a chain link fence, said point being the Point of Baginning of the parcal of land herein described; thence continue Southwesterly along the least described; thence continue Southwesterly along the least described ine 8.36 feet to a point on the Southwesterly at right angles B9 feet to a point on the Southwesterly face of a wood fence; thence Mortheasterly along the said wood fence 2.31 feet to the beginning of a chain link fence; thence at rinkt angles Southeasterly along the said chain link fence 1.5 feet to a fence corner; thence bearing to the left and Southeasterly along the said chain link fence 10 feet to a fence corner; thence bearing tickt and Southeasterly along the said chain link fence 10 feet to a fence corner; thence bearing tickt and Southeasterly along the said chain link fence 10 feet to a fence corner; thence bearing tickt and Southeasterly along the said chain link fence 10 feet to a fence corner; thence bearing tickt and Southeasterly along the said chain link fence 10 feet to a fence corner; thence bearing tickt and Southeasterly along the said chain link fence 10 feet to a fence corner; thence bearing tickt and Southeasterly along the said chain link fence 10 feet to a fence corner; thence bearing tickt and Southeasterly along the said chain link fence 10 feet back to the Point fer

#### MID ALSO TRACT TV.

14

11

(On the Island of Key West and known on William A. Whitehuad moments is said Island delineated in February 1829, as part of Lot Iwo (2) in Squara Thirty Foud (34). COMMENCING at the point of intergaction of the (34). COMMENCING at the point of interpaction at the dividing line between the said Lot Two (1), and Lot Three (3) with the Southerly Tight-ofway fline of Eaton Street; thence North-asterly alone the said cright-of-way line 44 feet to a point; thence Southeasterly at right andles 87 feet to a wood fence said point being the failt of Beginning of the parcel of land herein described; thence continue Southeasterly along the last said line 1.0 feet to a point; thence Bortheasterly at right andles 43 feet to a point; thence Bortheasterly at right andles 43 feet to a wood fence; thence Eortheasterly along the said wood fence 43 feet back to the Paint of Beginning.

> MONROE COUNTY OFFICIAL RECORDS

a comercial feet

### EXHIBIT "1"

Deck 1501523 03/09/2005 11:07AH Filed & Recorded in Official Records of MONROE COUNTY DANNY L. KOLHAGE

\$5.600.00

Prepared by and return to:

Law Office of Diane T. Covan 1901 Fogarty Avenue Suite I Key West, FL 33040 305-293-1118 File Number: 04-86 Will Call No.: DEED DOC STAMP CL: FP Doct 1501523 Bkt 2092 Pg# 33

[Space Above This Line For Recording Data]\_

### Warranty Deed

This Warranty Deed made this 28th day of February, 2005 between Michael Bullock and Sandy Pape, husband and wife, and John Bullock, by Michael Bullock, Attorney in Fact (POA) whose post office address is 3718 Flagler Avenue, Key West, FL 33040, grantor, and Eric Dickstein, a single man, and Ronit Berdugo, a single woman, as tenants in common whose post office address is 1009 Packer Street, Key West, FL 33040, grantee:

(Whenever used herein the terms "grantor" and "grantee" include all the parties to this instrument and the heirs, legal representatives, and assigns of individuals, and the successors and assigns of corporations, trusts and trustees)

Witnesseth, that said grantor, for and in consideration of the sum of TEN AND NO/100 DOLLARS (\$10.00) and other good and valuable considerations to said grantor in hand paid by said grantee, the receipt whereof is hereby acknowledged, has granted, bargained, and sold to the said grantee, and grantee's heirs and assigns forever, the following described land, situate, lying and being in Monroe County, Florida to-wit:

Part of Lot 2, in Square 34, according to the Plan or Plat of William A. Whitehead delineated in February 1829. Commencing at a point on the line dividing Lots 2 and 3 of the same square, 88 feet distant from the line of Eaton Street and running thence on the line first aforesaid 88 feet Southeasterly, thence on the line dividing Lots 1 and 2 of the same square 44 feet Northeasterly, thence at right angles 88 feet Northwesterly, thence to the place of beginning. Said lot being 44 feet by 88 feet.

Parcel Identification Number: 00005800-0000001010101

Together with all the tenements, hereditaments and appurtenances thereto belonging or in anywise appertaining.

To Have and to Hold, the same in fee simple forever.

And the grantor hereby covenants with said grantee that the grantor is lawfully seized of said land in fee simple; that the grantor has good right and lawful authority to sell and convey said land; that the grantor hereby fully warrants the title to said land and will defend the same against the lawful claims of all persons whomsoever; and that said land is free of all encumbrances, except taxes accruing subsequent to December 31, 2004.

In Witness Whereof, grantor has hereunto set grantor's hand and seal the day and year first above written.

Signed, sealed and delivered in our presence: ir ess Name: DI AME Covan Kair Joben Mary Witness Name Mary Kay Tobin

Vler. 7 M ness Name: DIANE T. COVA

Mary Hay Joben Witness Name: Mary Kay Tobin

in Name: DIANE T. ColAn

Witness Ware Mary Kay Tabin

6 (Seal) Michael Builock

WHYBULal SYMIUME \_(Seal) John Bullock Buck

DoubleTime

# Doc# 1501523 Bk# 2092 Pg# 34

# State of Florida County of Monroe

The foregoing instrument was acknowledged before me this 28th day of February, 2005 by Michael Bullock, Sandy Pape, and John Bullock, by Michael Bullock, Attorney in Fact (POA) who [\_] are personally known or [X] have produced a driver's license as identification.

Printed Name:

[Notary Seal]

Cer-Notary Public Д

ane Tolbert Covan commission # DD078044 Expires Dec. 12, 2005 Bonded Thra 'lantic Bonding Co., Inc.

Diane Tolbert Covan My Commission Expires: 12/12/05

MONROE COUNTY OFFICIAL RECORDS

Warranty Deed - Page 2

DoubleTimee

DocH 1503978 03/21/2005 1:32PM Filed & Recorded in Official Records of MONROE COUNTY DANNY L. KOLHAGE

DEED DOC STAMP CL: JD

\$0.70

Prepared by and return to:

Law Office of Diane T. Covan 1901 Fogarty Avenue Suite 1 Key West, FL 33040 305-293-1118 File Number: 04-86

Doc# 1503978 Bk# 2095 Pg# 1294

[Space Above This Line For Recording Data]

## Quit Claim Deed

This Quit Claim Deed made this 28th day of February, 2005 between Michael Bullock and Sandy Pape, husband and wife, and John Bullock, by Michael Bullock, Attorney in Fact (POA) whose post office address is 3718 Flagler Avenue, Key West, FL 33040, grantor, and Eric Dickstein, a single man, and Ronit Berdugo, a single woman, as tenants in common whose post office address is 4 Lopez Lane, Key West, FL 33040, grantee:

(Whenever used herein the terms "grantor" and "grantee" include all the parties to this instrument and the heirs, legal representatives, and assigns of individuals, and the successors and assigns of corporations, trusts and trustees)

Witnesseth, that said grantor, for and in consideration of the sum TEN AND NO/100 DOLLARS (\$10.00) and other good and valuable consideration to said grantor in hand paid by said grantee, the receipt whereof is hereby acknowledged, does hereby remise, release, and quitclaim to the said grantee, and grantee's heirs and assigns forever, all the right, title, interest, claim and demand which grantor has in and to the following described land, situate, lying and being in Monroe County, Florida to-wit:

See, Exhibit "A", attached hereto and made a part hereof by reference.

To Have and to Hold, the same together with all and singular the appurtenances thereto belonging or in anywise appertaining, and all the estate, right, title, interest, lien, equity and claim whatsoever of grantors, either in law or equity, for the use, benefit and profit of the said grantee forever.

In Witness Whereof, grantor has hereunto set grantor's hand and seal the day and year first above written.

DoubleTimes

Doc# 1503978 Bk# 2095 Pg# 1295

Signed, sealed and delivered in our presence:

Mary Kay John Witness Name: Mary Kay Tobin Ant Ten- Witness Name: Drane T. Covan	Ī
Mary Kay Joben Witness Name: Mary Kay Tobin Munder Com Windess Name: DI anc. T. Covan	ŝ
Mary Kay Joben Witness Name: Mary Kay Tobin Witness Name: Orane T. Covan	2 L

N	 (Seal)
Michael Bullock	

(Seal) Sandy Pape

John Bullock by Michael Bullock, attorney in fact

State of Florida County of Monroe

The foregoing instrument was acknowledged before me this 28th day of February, 2005 by Michael Bullock and Sandy Pape, who are personally known or [37] have produced a driver's license as identification

[Notary Seal]

And Covery Public 6 Diane T. Coyan Printed Name:

12/12/05

Diane Tolbert Covan Commission # DD078044 Expires Dec. 12, 2005 Bonded Thru Atlantic Bonding Co., Inc. My Commission Expires:

Quit Claim Deed - Page 2

DoubleTimes

Doc# 1503978 Bk# 2095 Pg# 1296

### EXHIBIT "A" 📧

On the Island of Key West and known on William A. Whitehead's map of said Island delineated in February 1829, as a part of Lot Two (2), in Square Thirty-Four (34). COMMENCING at the point of intersection of the Westerly right-of-way line of Margaret Street and the Northerly right-of-way line of an alley known as Lopez Lane, said alley being eight feet and eight inches wide, and run thence Southwesterly along the Northerly right-of-way line of the said alley 148.64 feet to a chain link fence, said point being the Point of Beginning of the parcel of land herein described; thence continue Southwesterly along the last described line 8.36 feet to a point; thence Northwesterly along the said wood fence 2.33 feet to the beginning of a chain link fence; thence at right angles Southeasterly along the said chain link fence 1.5 feet to a fence corner; thence bearing to the left and Southeasterly along the said chain link fence 10 feet to a fence corner; thence bearing right and Southeasterly along the said chain link fence 10 feet to a fence corner; thence bearing right and Southeasterly along the said chain link fence 10 feet to a fence corner; thence bearing right and Southeasterly along the said chain link fence 10 feet to a fence corner; thence bearing right and Southeasterly along the said chain link fence 10 feet to a fence corner; thence bearing right and Southeasterly along the said chain link fence 10 feet to a fence corner; thence bearing right and Southeasterly along the said chain link fence 10 feet to a fence corner; thence bearing right and Southeasterly along the said chain link fence 10 feet to a fence corner; thence bearing right and Southeasterly along the said chain link fence 10 feet to a fence corner; thence bearing right and Southeasterly along the said chain link fence 86.20 feet back to the Point of Beginning.

#### and also

On the Island of Key West and known on William A. Whitehead's map of said Island delineated in February 1829, as part of Lot Two (2) in Square Thirty-Four (34). COMMENCING at the point of intersection of the dividing line between the said Lot Two (2) and Lot Three (3) with the Southerly right-of-way line of Eaton Street; thence Northeasterly along the said right-of-way line 44 feet to a point; thence Southeasterly at right angles 87 feet to a wood fence said point being the Point of Beginning of the parcel of land herein described; thence continue Southeasterly along the last said line 1.0 feet to a point; thence Southwesterly at right angles 43 feet to a point; thence Northwesterly at right angles 4.0 feet to a wood fence; thence Northeasterly along the said wood fence 43 feet back to the Point of Beginning.

MONROE COUNTY OFFICIAL RECORDS

Doc# 1928882 04/17/2013 10:11AM Filed & Recorded in Official Records of MONROE COUNTY AMY HEAVILIN

Prepared by and Return to Mendy Walden, an employee of First International Title, Inc. 3132 Northside Drive Suite 101, Bldg C Key West, FL 33040 File No.: 30454-13 1, 300, 000, 000

04/17/2013 10:11AM DEED DOC STAMP CL; DS

\$9,100.00

#### WARRANTY DEED Doc# 1928882 Bk# 2623 Pg# 1376

This indenture made or	n April 5, 2013, by	Evelyn G. Brown, married	
whose address is: called the "grantor",	5620 Pinckney Avenue,	Myrtle Beach, SC 29577	hereinafter

to Stephen M. Dickson and Janice E. Dickson, husband and wife

whose address is: <u>1103 North Highland Avenue</u>, NE, Atlanta, GA hereinafter called the "grantee": 30306

(Which terms "Grantor" and "Grantee shall include singular or plural, corporation or individual, and either sex, and shall include heirs, legal representatives, successors and assigns of the same)

**Witnesseth**, that the grantor, for and in consideration of the sum of Ten Dollars, (\$10.00) and other valuable considerations, receipt whereof is hereby acknowledged, hereby grants, bargains, sells, aliens, remises, releases, conveys and confirms unto the grantee, all that certain land situate in Monroe County, **Florida**, to-wit:

On the Island of Key West known as William A. Whitehead's map delineated in February A.D. 1829 as part of Lot Two (2) in Square Thirty-four (34) and described as follows: Commencing at a point on Eaton Street distance One Hundred Fifty-Seven (157) feet from the corner of Eaton and Margaret Streets and running thence along Eaton Street in a Southwesterly direction Forty-four (44) feet; thence at right angles in a Southeasterly direction Eighty-eight (88) feet; thence et right angles and in a Northeasterly direction Forty-four (44) feet; thence at right angles in a Northwesterly direction Eighty-eight (88) feet to the Point of Beginning.

#### And Also:

On the Island of Key West known as William A. Whitehead's map delineated in February A.D. 1829, as part of Lot Two (2) in Square Thirty-four (34) and described as follows: Commencing at a point on Eaton Street, distance One Hundred Fifty-seven (157) feet from the corner of Eaton and Margaret Streets, and running thence parallel to Margaret Street in a Southeasterly direction 88.8 feet; thence at right angles in a Northeasterly direction 4.7 feet; thence at right angles in a Northwesterly direction 4.7 feet to a point of Eaton Street; thence at right angles in a Southwesterly direction 4.7 feet back to the Point of Beginning.

Along with an Easement as follows:

On the Island of Key West, and also known as William A. Whitehaed's map of said Island delineated in February A.D. 1829, as part of Lot 3, Square 34, described as follows:

Beginning at a point on the Southeasterly side of Eaton Street distant 196.00 feet from the corner of Eaton Street and William Street, and running thence along Eaton Street in a Northeasterly direction a distance of 5.00 feet; thence at right angles in a Southeasterly direction a distance of 37.66 feet; thence at right angles in a Southeasterly direction a distance of 5.00 feet; thence at right angles in a Northwesterly direction a distance of 5.00 feet; thence at right angles in a Northwesterly direction a distance of 5.00 feet; thence at right angles in a Northwesterly direction a distance of 37.66 feet back to the Point of Beginning.

Doc# 1928882 Bk# 2523 Pg# 1377

Parcel Identification Number: RE: 0000578000000066825 / AK #1006009

The land is not the homestead of the Grantor under the laws and Constitution of the State of Florida and neither the Grantor nor any person(s) for whose support the Grantor is responsible reside on or adjacent to the land.

**Subject to** all reservations, covenants, conditions, restrictions and easements of record and to all applicable zoning ordinances and/or restrictions imposed by governmental authorities, if any.

**Together** with all the tenements, hereditaments and appurtenances thereto belonging or in any way appertaining.

To Have and to Hold, the same in fee simple forever.

And the grantor hereby covenants with said grantee that the grantor is lawfully seized of said land in fee simple; that the grantor has good right and lawful authority to sell and convey said land; that the grantor hereby fully warrants the title to said land and will defend the same against the lawful claims of all persons whomsoever; and that said land is free of all encumbrances except taxes accruing subsequent to December 31st of 2012.

**In Witness Whereof**, the grantor has hereunto set their hand(s) and seal(s) the day and year first above written.

Evelya\_G. Brown

Signed, sealed and delivere our presence: **Witness Signature** Print Nan

**Witness Signature** 

Print Name: PAMELA J. FUHRY

Doc# 1928882 Bk# 2623 Pg# 1378

State of SOUTH CAROLINA

County of Horry

.

The Foregoing Instrument Was Acknowledged before me on \_\_\_\_\_\_ day of April, 2013,

by Evelyn G. Brown, married who is/are personally known to me or who has/have produced a valid SC UCHSC 002S12129 as identification.

duley


**Notary Public** 

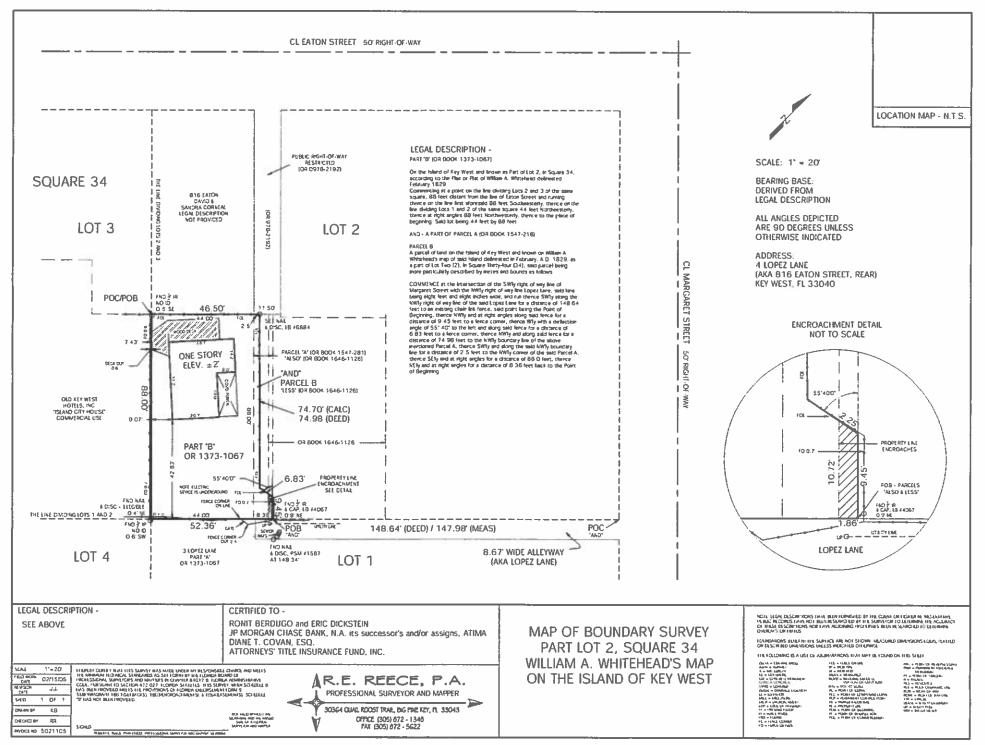
My Commission Expires:

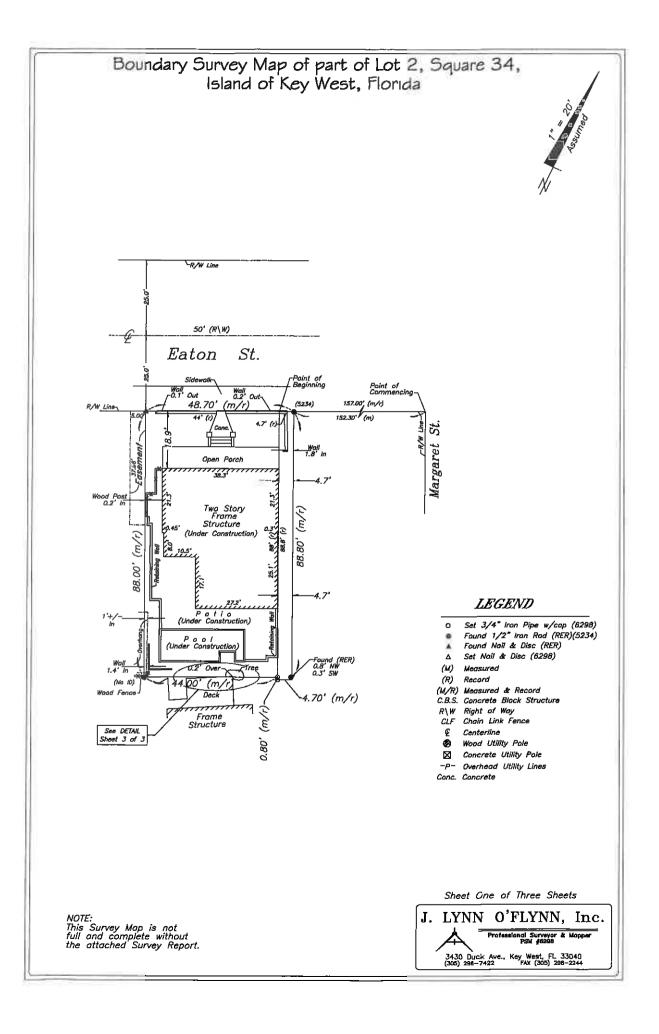
My Commission Expires February 15, 2017

en fan it staar in s Staar in staa 

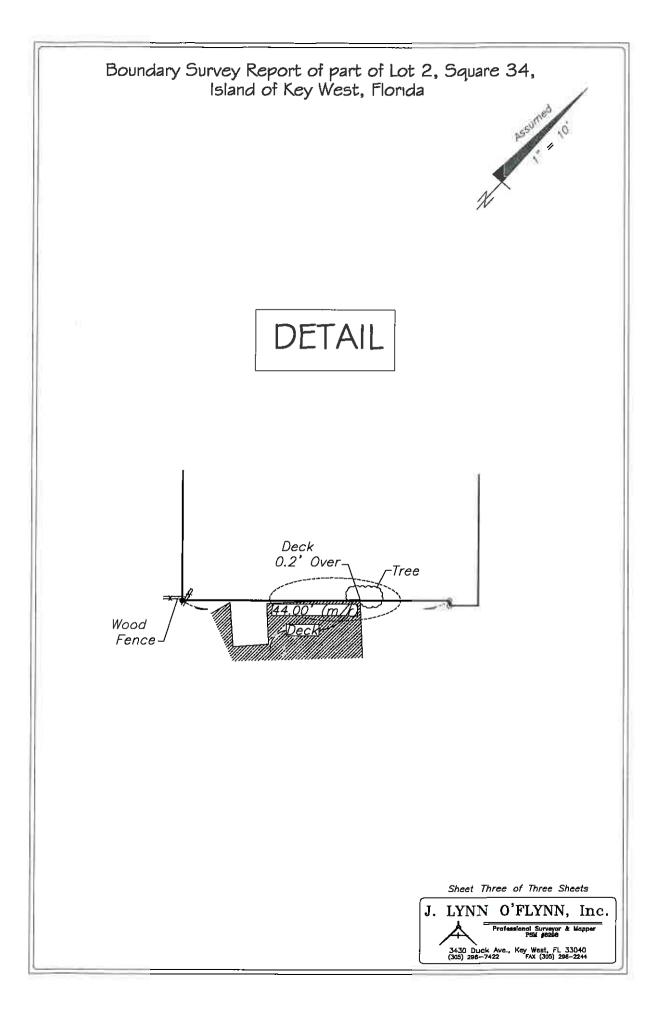
MONROE COUNTY OFFICIAL RECORDS







## Boundary Survey Report of part of Lot 2, Square 34, Island of Key West, Florida NOTES: 1. The legal description shown hereon was furnished by the client or their egent. 2. Underground foundations and utilities were not located. 3. All angles are 90° (Measured & Record) unless otherwise noted. 4. Street address: 816 Eaton Street, Key West, FL. 5. This survey is not valid without the signature and the original raised seal of a Florida licensed surveyor and mapper. 6. Lands shown hereon were not abstracted for rights-of-way, casements, ownership, or other instruments of record. 7. North Arrow is assumed and based on the legal description. 8. Date of field work: January 27, 2014. 9. Ownership of fences is undeterminable, unless otherwise noted. 10. Adjoiners are not furnished. 11. The Survey Report is not full and complete without the attached Survey Map. BOUNDARY SURVEY OF: On the Island of Key West known as William 🗼 Whitehead's map delineated in February A.D. 1829 as part of Lot Two (2) in Square Thirty-four (34) and described as follows: Commencing at a point on Eaton Street distance One Hundred Fifty-Seven (157) feet from the corner of Eaton and Margaret Streets and running thence along Eaton Street in a Southwesterly direction Forty-four (44) feet; thence at right angles in a Southeasterly direction Eighty-eight (88) feet; thence at right angles and in a Northeasterly direction Forty-four (44) feet; thence at right angles in a Northwesterly direction Eighty-eight (88) feet to the Point of Beginning. And also: On the Island of Key West known as William A. Whitehead's map delineated in February A.D. 1829, as part of Lot Two (2) in Square Thirty-four (34) and described as follows: Commencing at a point on Eaton Street, distance One Hundred Fifty-Seven (157) feet from the corner of Eaton and Margaret Streets, and running thence parallel to Margaret Street in a Southeasterly direction 88.8 feet; thence at right angles in a Northeasterly direction 4.7 feet; thence at right angles in a Northwesterly direction 88.8 feet to a point of Eaton Street; thence at right angles in a Southwesterly direction 4.7 feet back to the Point of Beginning. Along with an Easement as follows: (Easement Not Surveyed - shown for graphical purposes only) On the Island of Key West, and also known as William A. Whitehead's map of said Island delineated in February A.D. 1829, as part of Lot 3, Square 34, described as follows: Beginning at a point on the Southeasterly side of Eaton Street distant 196.00 feet from the corner of Eaton Street and William Street, and running thence along Eaton Street in a Northeasterly direction a distance of 5.00 feet; thence at right angles in a Southeasterly direction a distance of 57.66 feet; thence at right angles in a Southwesterly direction a distance of 5.00 feet; thence at right angles in a Northwesterly direction a distance of 37.66 feet back to the Point of Beginning. BOUNDARY SURVEY FOR: Stephen M. & Janice E. Dickson; J. LYNN O'FLYNN, INC. THIS SURVEY IS NOT J. Lynn O'Flynn, PSM ASSIGNABLE Florida Reg. #6298 January 31, 2014 Sheet Two of Three Sheets Revised 6/5/14 to add tree location Revised 6/17/14 to add DETAIL sheet J. LYNN O'FLYNN, Inc. Professional Surveyor & Mapper PSM #6298 3430 Duck Ave., Key West, FL 33040 (305) 298-7422 FAX (305) 296-2244



## EXHIBIT "C"

# Survey of the Dickson Property and the Newly Created Boundary Line Separating the Dickstein Property

[Survey is contained on the following two pages]

