

### Historic Architectural Review Commission Staff Report for Item 13b

**To:** Chairman Bryan Green and Historic Architectural Review

**Commission Members** 

**From:** Enid Torregrosa, MSHP

Historic Preservation Planner

Meeting Date: September 29, 2015

**Applicant:** Michael B. Ingram, Architect

**Application Number:** H15-01-1370

Address: #845 Galveston Lane

### **Description of Work**

Demolition of rear lean-to addition on contributing house.

### **Site Facts**

The building in review is an eyebrow house listed as a contributing resource. The house pre-dates 1892 and shows many signs of decay due to many years of neglect. In the 1970's the front porch was altered by the installation of concrete floors and the back portion of the roof was altered to accommodate a full second floor. Also at that time a historic half-width back one- story attached structure was demolished and replaced by a full width addition. The house is in need of restoration and stabilization.

### **Ordinance Cited on Review**

• Section 102-217 (2), demolition for non-contributing and non-historic structures of the Land Development Regulations.

### **Staff Analysis**

The Certificate of Appropriateness in review is for the demolition of a non-historic onestory addition located on the back of an eyebrow house. The Sanborn maps that are part of the report can be used as evidence of the changes the house went through between its early years of existence and today's condition; the existing back addition is not historic nor is original to the house.

### **Consistency with the Ordinance**

It is staff's opinion that the proposed demolition will be for a non-historic portion of the house that cannot be considered contributing on a near future. Staff recommends to the Commission the consideration of such request as it is consistent with the ordinance for demolitions of non-historic and non-contributing structures. If approved, this will be the only reading for demolition. The submitted plans include the proposed development for the back portion of the site.

## APPLICATION

COMBINATION APPLICATION: FLOODPLAIN, CONSTRUCTION AND HARC \$50.00 APPLICATION FEE NON-REFUNDABLE



City of Key West

3140 FLAGLER AVENUE KEY WEST, FLORIDA 33040 Phone: 305.809.3956

Www.dtyofkeywest-fl.gov

CONTRACTOR OF COLUMN	STATEMENT OF THE PARTY OF THE P	and the second	The state of the s		
HARC PERMIT		BUILDING PER	MIT NUMBER	813	Hu
FLOODPLAIN P	ERMIT		ries de la companya d	REVISION #	#
FLOOD ZONE	PANEL#	ELEV. L. FL.	SUBSTANTIAL	IMPROVEMEN	VT
1		41.00	YES	NO	%

	and the same of th	perior per a l'in	A TROUGHT THE STATE OF THE STAT	
ADDRESS OF PROPOSED PROJECT:	845 GALVESTON	LANE		# OF UNITS
RE # OR ALTERNATE KEY:	00019210-00	00000		
NAME ON DEED:	EVELYN DIANG HUF		PHONE NUMBER	
OWNER'S MAILING ADDRESS:	PACKLEY ESTATE T		EMAIL	
	N. L.			
CONTRACTOR COMPANY NAME:	N.A.		PHONE NUMBER	W. 100
CONTRACTOR'S CONTACT PERSON:	N.A.		EMAIL	
ARCHITECT / ENGINEER'S NAME:	MICHAEL B. ING	2AM	PHONE NUMBER 305.3	20.0211
ARCHITECT / ENGINEER'S ADDRESS:	1001 WHITEHEAD	STREET # 101	EMAIL MBINGRAMAR	
	KEY CUEST, FL.		GMAIL, COM	
HARC: PROJECT LOCATED IN HISTORIC	C DISTRICT OR IS CONTRIB	UTING: <u>V</u> YES <u> </u>	EE PART C FOR HARC AP	PLICATION.)
CONTRACT PRICE FOR PROJECT OR ES	STIMATED TOTAL FOR MAT	"L., LABOR & PROFIT:	450,000	
FLORIDA STATUTE 837.06: WHOEVER KNOWINGL PERFORMANCE OF HIS OR HER OFFICIAL DUTY S			T TO MISLEAD A PUBLIC SERVAN	
PROJECT TYPE: VONE OR TWO FAN	ALLY MULTIFAMUY	COMMERCIAL I	NEW V REMODEL	
CHANGE OF USE /			WITHIN FLOOD ZONE	'×'
DEMOLITION _V	SITE WORK VINTERIO	OR VEXTERIOR	AFTER-THE-FACT	
DETAILED PROJECT DESCRIPTION INCI	LUDING QUANTITIES, SQUA	RE FOOTAGE ETC.,	CONPLETE FEMORELI	J6 OF
"PHEBROW" HOUSE PLUS ONE	STORY APOITION; F	OUNDATION I SIDEIN		
MEP, SITE WORK, FENCE,			_	
LOTGITE - 5000 S.F.			)	<u> </u>
I'VE OBTAINED ALL NECESSARY APPROVALS FR	OM ASSOCIATIONS, GOV'T AGEN		PPLICABLE TO COMPLETE THE D	ESCRIBED PROJECT:
OWNER PRINT NAME:		QUALIFIER PRINT NAME:	NCHABLE WERN	4
OWNER SIGNATURE:		QUALIFIER SIGNATURE:	Incharl Daga	lu ~
Notary Signature as to owner:		Notary Signature as to qualifier		
STATE OF FLORIDA; COUNTY OF MONROE, SWOF		l a la company de la company d	Y OF MONROE, SWORN TO AND	SCRIBED BEFORE ME
THIS DAY OF	20	THIS DAY OF	Jers _	20
	(	De	GERZALE R. CURRYHILL Commission # EF 097671 Expires May 11, 2018 Bonded Thru Troy Fain Insurance 800-335-7019	Hui
Personally known or produced	as identification.	Personally known or produced		as identification.

DAPP Fee! CH

12608/14479

### PART B:

### SUPPLEMENTARY PROJECT DETAILS TO AVOID DELAYS / CALL-BACKS

PROPERTY STRUCTURES AFFECTED BY PROJECT:	✓ MAIN STRUCTUREACCE	SSORY STRUCTURESITE
FENCE STRUCTURES:4 FT4 POOLS:INGROUND ABOVE PUBLIC POOLS REQUIRE BD. OF HEALTH LICEN PUBLIC POOLS REQUIRE BD. OF HEALTH LICEN	RAGE / CARPORT DECKFENC 6 FT. SOLID 6 FT. / TOP 2 FT. 50% ( GROUND SPA / HOT TUB PRI NSE APPLICATION AT TIME OF CITY APPLICATION NSE PRIOR TO RECEIVING THE CITY CERTIFICAT ER TEAR-OFF REPAIR A	OPEN VATEPUBLIC N. E OF OCCUPANCY.
5 V METAL ASS	PLT. SHGLS METAL SHGLS I	BLT. UP TPO OTHER
N.A. SIGNAGE: 20 N.A. SIGNAGE: # OF SINGLE FACE POLE WALL SQ. FT. OF EACH SIGN FA	# OF DOUBLE FACE REPLA PROJECTING AWNING H	CE SKIN ONLY BOULEVARD ZONE
SUBCONTRACTORS / SPECIALTY CONTRACTORS SI		
A / C:COMPLETE SY ELECTRICAL:LIGHTING _ SERVICE:OVERHEAD PLUMBING:ONE SEWER LA	TERAL PER BLDG INGROUND GRE WOMEN'S UNISEX ACCES ON FOR A CERTIFICATE OF \$10	NSERMINI-SPLIT PMENTLOW VOLTAGE3 PHASEAOOAMPS (FITTINGTE) EASE INTCPTRSLPG TANKS SSIBLE  APPROPRIATENESS COMMISSION REVIEW \$100
PLEASE SEND ELECTRONIC SUBMISSIONS TO: hard	Ocityofkeywest-fl.gov	
INDICATE TYPE OF CERTIFICATE. OF APPROPRIATE		SIGNPAINTINGOTHER
ADDITIONAL INFORMATION: HISTORIC GIRVO	UPE TO BE STRIPPED TO ALL	ON FRAME/STRUCTURAL REPAIR
PROJECT SPECIFICATIONS: PLEASE PROVIDE PHOT		PRODUCT SAMPLES, TECHNICAL DATA
ARCHITECTURAL FEATURES TO BE ALTERED:	ORIGINAL MATERIAL:	PROPOSED MATERIAL:
HISTORIC WINDOWS REPLACEMENT	PENOVED & REPLACED WY ALUMINIUM	WOOD TRUE-LITE ! KOLBE
NEW ADDITION		CGI IMPACT RATED
GIANG HISTORICE TO SEE	PEPLACED W) NON HISTORIC	WOOD CLASSONEDS-A" EXPOSURE
~ NOV \$ 58 505	1000000 10000 -	COMENTITIONS CLAPBOARD (4")
DEMOLITION: PLEASE FILL OUT THE HARC APPEND	X FOR PROPOSED DEMOLITION.	F BARD & BATTEN 16"SPACE.
DEMOLITION OF HISTORIC STRUCTURES IS NO		CHITECTURAL REVIEW COMMISSION
	RAND SIGNOTHER:	OIN EO OUAL REVIEW OOKSHOOM
# # # # # # # # # # # # # # # # # # #	IF FAÇADE MOUNTED, SQ. FT. OF FAÇ	ADE

		SIGN SPECIFICATIONS	
SIGN COPY:		PROPOSED MATERIALS:	SIGNS WITH ILLUMINATION:
	N.A.		TYPE OF LTG.:
			LTG. LINEAL FTG.:
MAX. HGT. OF FONTS:			COLOR AND TOTAL LUMENS;
IF USING LIGHT FIXTURE	S PLEASE INDICATE HOW MANY	: INCLUDE SPEC. SHEET WIT	H LOCATIONS AND COLORS.
OFFICIAL USE ONLY	7: H/	ARC STAFF OR COMMISSION REV	IEW
		_DEFERRED FOR FUTURE CONSI	
HARC MEETING DATE:		HARC MEETING DATE:	HARC MEETING DATE:
REASONS OR CONDITION	NS:		
STAFF REVIEW COMMEN	TS: Imped. in line	led an enchibeti	rg, Eyelmow house built 1933
6		additions / altern	
		rdemotition.	The state of the s
•	renvance fo	raumonion.	
HARC PLANNER SIGNATU	JRE AND DATE:	HARC CHAIRPE	RSON SIGNATURE AND DATE:
IMPROVEMENTS TO YOU	35: WARNING TO OWNER: YOUR R PROPERTY. A NOTICE OF CON	MMENCEMENT MUST BE RECORDED WITH	TIONS AND WARNINGS  MMENCEMENT' MAY RESULT IN YOUR PAYING TWICE FOR  I THE COUNTY RECORDER AND A COPY POSTED ON THE JOB SITE  NDER OR AN ATTORNEY BEFORE RECORDING A NOTICE.
AGREE THAT I WILL COI	MPLY WITH THE PROVISIONS F.	S. 469,003 AND TO NOTIFY THE FLORIDA	FOR THE CONSTRUCTION APPLIED FOR IN THIS APPLICATION, D. E. P. OF MY INTENT TO DEMOLISH / REMOVE ASBESTOS. RICTIONS AND / OR ADDITIONAL RESTRICTIONS APPLICABLE TO THIS
	FOLING ALTUE BURLES DECOR	DS OF MONDOE COUNTY AND THERE MA	
			Y BE ADDITIONAL PERMITS REQUIRED FROM OTHER GOVERNMENT RPS OF ENGINEERS OR OTHER FEDERAL AGENCIES.
ENTITIES SUCH AS AQUA	DUCT ATHORITY, FLORIDA DEP		RPS OF ENGINEERS OR OTHER FEDERAL AGENCIES.
ENTITIES SUCH AS AQUA	ADUCT ATHORITY, FLORIDA DEP S LEAD PAINT ABATEMENT PER	OR OTHER STATE AGENCIES; ARMY CO	RPS OF ENGINEERS OR OTHER FEDERAL AGE <b>NCIES.</b> RUCTURES BUILT PRIOR TO 1978.
ENTITIES SUCH AS AQUA	DUCT ATHORITY, FLORIDA DEP	OR OTHER STATE AGENCIES; ARMY CO	RPS OF ENGINEERS OR OTHER FEDERAL AGE <b>NCIES.</b>

### CITY OF KEY WEST

### CERTIFICATE OF APPROPRIATENESS APENDIX FOR DEMOLITIONS



APPLICATION NUMBER H- - -

This document applies only to those properties located within the City of Key West Historic Zoning Districts, properties outside the historic zoning districts which are listed as contributing in the Historic Architectural Survey and or properties listed in the National Register of Historic Places.

Applications must meet or exceed the requirements outlined by the Secretary of the Interior's Standards for Rehabilitation and Guidelines for Rehabilitation and the Key West's Historic Architectural Guidelines. Once submitted, the application shall be reviewed by staff for completeness and scheduled for presentation to the Historic Architectural Review Commission for the next available meeting, unless the demolition request is for a *bona fide* Code Compliance case, in which case staff may review and approve the demolition request. The applicant must be present at this meeting. Any person that makes changes to an approved Certificate of Appropriateness must submit a new application with such modifications.

The filing of this application does not ensure approval as submitted. Applications that do not possess the required submittals or documentation will be considered incomplete and will not be reviewed for approval.

### CRITERIA FOR DEMOLITIONS

Before any Certificate of Appropriateness may be issued for a demolition request, the Historic Architectural Review Commission must find that the following requirements are met (please review and comment on each criterion that applies);

(1) If the subject of the application is a contributing or historic building or structure, then it should not be demolished unless its condition is irrevocably compromised by extreme deterioration or it does not meet

any of	the following criteria:
(a)	The existing condition of the building or structure is irrevocably compromised by extreme deterioration.  FEMOVAL & REPLACEMENT OF FRONT 6-0" POOF & COLUMN'S  REMOVAL OF "SALT BOX" LEAN TO ALLOWING APPOTION &
	PEPLACENENT.
	NOTE: ENTIRE STRUCTURE HAS BEEN MODIFIED & COMPROMISED
OR THAT THE BU	STRUCTURALLY, FERVIREING FULL PEINFORCEMENT AFTER TILDING OR STRUCTURE; "PISCOVERY" FLASTE.
(a) 1	Embodies no distinctive characteristics of a type, period, or method of construction of aesthetic or historic significance in the city and is not a significant and distinguishable building entity whose components may lack individual distinction.
(b)	Is not specifically associated with events that have made a significant contribution to local, state, or national history.

(c)	Has no significant character, interest, or value as part of the development, heritage, or cultura characteristics of the city, state or nation, and is not associated with the life of a person significant in the past.
(d)	Is not the site of a historic event with a significant effect upon society.
(e)	Does not exemplify the cultural, political, economic, social, or historic heritage of the city.  N.A.
(f)	Does not portray the environment in an era of history characterized by a distinctive architectura style.  1930 BUILD OF BIEBROW GYLE HOUSE. STYLE IS  UNIQUE TO KEY WEST
(g)	If a part of or related to a square, park, or other distinctive area, nevertheless should not be developed or preserved according to a plan based on the area's historic, cultural, natural, or architectural motif.
	N.A.
(h)	Does not have a unique location or singular physical characteristic which represents an established and familiar visual feature of its neighborhood or of the city, and does no exemplify the best remaining architectural type in a neighborhood.  HOUSE FACES GALVESTON LANE WHICH IS BUT 12!  WIDE. IT IS A SIGNIFICANT FEATURE AS OTHER.  STRUCTURES ARE SHALLER OR FACE AWAY FROM LANE.
(i)	Has not yielded, and is not likely to yield, information important in history.  N.A.

### CITY OF KEY WEST CERTIFICATE OF APPROPRIATENESS APENDIX FOR DEMOLITIONS APPLICATION NUMBER H-\_\_-\_-



(2) For a contributing historic or noncontributing building or structure, a complete construction plan site is approved by the Historic Architectural Review Commission.  (a) A complete construction plan for the site is included in this application; APPROVAL.  Yes Number of pages and date on plans	
site is approved by the Historic Architectural Review Commission.  (a) A complete construction plan for the site is included in this application:	
A COO MANA	
	<u></u>
✓ No Reason CONSTRUCTION DOONHANTS TO BE DEVELOPED	
The following criteria will also be reviewed by the Historic Architectural Review Commission for proposed demolitic Commission shall not issue a Certificate of Appropriateness that would result in the following conditions (please and comment on each criterion that applies);	ons. The review
(1) Removing buildings or structures that are important in defining the overall historic character of a or neighborhood so that the character is diminished.	a district
(2) Removing historic buildings or structures and thus destroying the historic relationship between but or structures and open space; and	ouildings
(3) Removing an historic building or structure in a complex; or removing a building facade; or removing a significant later addition that is important in defining the historic character of a site or the surrounding or neighborhood.	noving a
(4) Removing buildings or structures that would otherwise qualify as contributing.	
NIA .	

Nothing in this application is intended to alter the authority of the Building Official to condemn for demolition dangerous buildings, as provided in Section 102-218 of the Land Development Regulations and Chapter 14 of the Code of Ordinances.

receiving a Certificate of Appropriateness, I re proceeding with the work outlined above and	hat the work shall conform to all applicable laws of this jurisdiction. By alize that this project will require a Building Permit, approval <b>PRIOR to</b> that there will be a final inspection required under this application. I also tertificate of Appropriateness must be submitted for review.
the state of the s	, , , , , , , , , , , , , , , , , , ,
Michael Digahi Represent PROPERTY OWNER'S SIGNATURE:	DATE AND PRINT NAME:  MICHAEL. B. INERAM.
PROPERTY OWNER'S SIGNATURE:	DATE AND PRINT NAME:
void 5 The state of the state o	MICHAEL, D. INEPTIVI.
	OFFICE USE ONLY
BU	JILDING DESCRIPTION:
	leListed in the NRHPYear
Reviewed by Staff on Notice of hearing posted  First reading meeting date  Second Reading meeting date  TWO YEAR EXPIRATION DATE	Staff Comments

### City of Key West Planning Department



### **Verification Form**

(Where Authorized Representative is an individual)

I, MARKEL B. WERM being duly sworn, depose and say that I am the Authorized
Representative of the Owner (as appears on the deed), for the following property identified as the subject
matter of this application:
845 GALVESTON LANE
Street address of subject property
All of the answers to the above questions, drawings, plans and any other attached data which make up the application, are true and correct to the best of my knowledge and belief. In the event the City or the Planning Department relies on any representation herein which proves to be untrue or incorrect, any action or approval based on said representation shall be subject to revocation.
Subscribed and arrests (a. 65 m. 1) 1 5 m. 11: 18/03/2015
Subscribed and sworn to (or affirmed) before me on this $\frac{08/03/2015}{datb}$ by
MICHAEL B. INGRAM  Name of Authorized Representative
He/She is personally known to me or has presented as identification.
STACY L. GIBSON Commission # FF 170806 Expires October 22, 2018 Bonded Thru Troy Fain Insurance 800-385-7019
TACY L. 6/150N/ Name of Acknowledger typed, printed or stamped
FF 170804  Commission Number, if any

MONROE COUNTY OFFICIAL RECORDS

FILE #1335728 BK#1835 PG#246

This Document Prepared By and Return to:

Evelyn Diane Murphy 845 Galveston Lane Key West, Florida 33040

RCD Nov 25 2002 69:15AH DANNY L KOLHAGE, CLERK

Parcel ID Number: 000192100000010101/1019895

DEED DOC STANDS 0.70 11/25/2002 DEP CLK

### Quitclaim Deed

This Quitelaim Deed, Made this 20th day of November, 2002 A.D. Between Sylvester Murphy, Sr., a single man, of the County of Monroe, State of Florida, grantor, and Sylvester Murphy, Sr., a single man, and Evelyn Diane Murphy, a single woman, as joint tenants with full rights of survivorship, whose address is: 845 Galveston Lane, Key West Florida 33040, the County of Monroe, State of Florida, grantees.

Witnesseth that the GRANTOR, for and in consideration of the sum of -Ten Dollars (\$10.00)-DOLLARS. and other good and valuable consideration to GRANTOR in hand paid by Grantoc, the receipt whereof is hereby acknowledged, has granted, bargained and quitelaimed to the said GRANTEE and GRANTEE'S being, successors and assigns forever, the following described land, sinuse, lying and being in the County of Monroe State of Florida

On the Island of Key West, known and described as part of Tract Five (5) according to William A. Whitehead's plan of said Island, but better known and described by reference to diagram of said tract of land laid over into lost by B Windsoe Smith, and recorded in Book "B" Page 733, of Monroe County, Florida Records, as Lot No 36; said Lot commencing at a point Fifty (50) feet from Olivia Street on a alleyway parallel with Elizabeth Street and running thence along said alleyway Fifty (50) feet in a Northwesterly direction and extending back at right angles therewith a Northwesterly direction one hundred (100) feet.

THIS DOCUMENT WAS PREPARED WITHOUT BENEFIT OF TITL SEARCH OR AEISTRACT OF TITLE EXAMINATION AND ID BASED ON FACTS FROVIDED BY EITHER OF THE PARTIES.

\*\*\*This deed is being re-executed and re-recorded in order to correct that prior deed between the parties filed in Official Records Book 1718, Page 311, wherein said deed transferred all of Sylvester Murphy Sr.'s interest to Evelyn Diane Murphy in lieu of transferring interest to both Sylvester and Evelyn as joint tenants with full rights of survivorship.

To Have and to Hold the same together with all and singular the appurtuances thereunto belonging or in anywise appartaining, and all the estate, right, title, interest, iten, equity and claim whatsoever of granter, either in law or equity, for the use, bestellt and profit of the said grantee forever.

In Witness whereof, the granter has hereunio set band and seal the day and year first above written

Sylvester Murphy, Sr.

STATE OF FLORIDA

COUNTY OF MONROE

The foregoing instrument was acknowledged before me this 2 disy of November, 2002, by Sylvester Murphy, Sr, who is personally known to the or who has produced a Florida driver's license as identification and did water an

My commission expires:

MONROE COUNTY OFFICIAL RECORDS

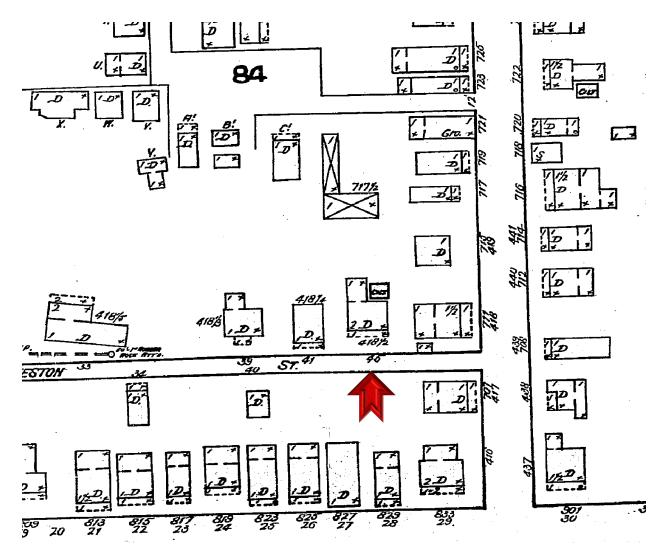


### THE CITY OF KEY WEST

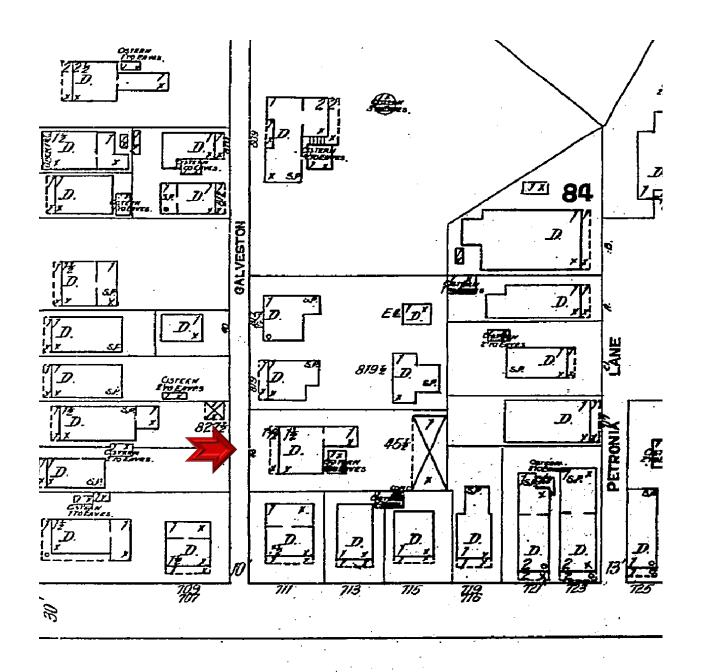
### Building Department P.O.Box 1409, Key West, FL 33040

### Homeowner Agent Authorization Letter

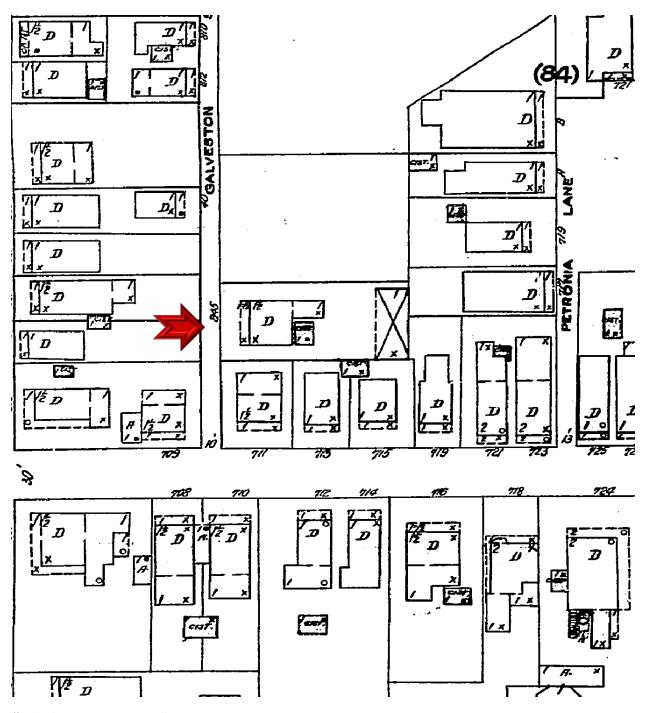
Property Address: 845 Galveston Lane, Key West, FL 33040
Homeowner Name: Evelyn Diane Murphy
Agent Name(s):
I, Evelyn Diano Murphy, hereby authorize the above listed agent(s) to sign Hondeowner name
for permits for, for the calendar year ending project name/address, or unlimited
December 31, 2015.
The undersigned understands the liabilities involved in the granting of this authority and accepts full responsibility (thus holding the City of Key West harmless) for any and all of the actions of the agent(s) named related to the acquisition of permits for the contracting company listed above.
Further the homeowner acknowledges all rules and restrictions set forth in the disclosure statement pursuant to Florida Statute 489.103(7).  Signature of Homeowner
State of Florida County of Monroe
Subscribed and sworn to before me this 19th day of August, 2015.
Notary Public (seal)
Patricia A. Eables Notary Public State of Florida Patricia A Eables My Commission EE 172967 Expires 02/26/2016



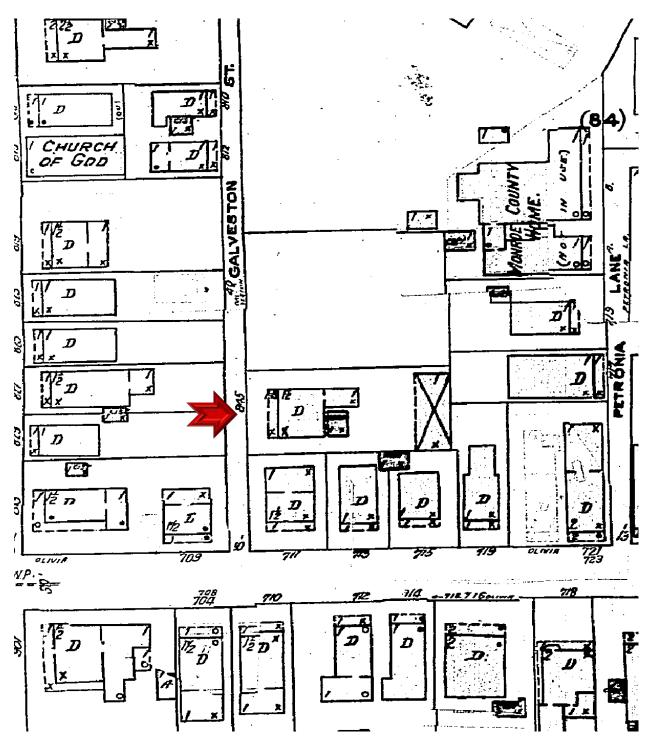
#845 Galveston Lane Sanborn map 1892



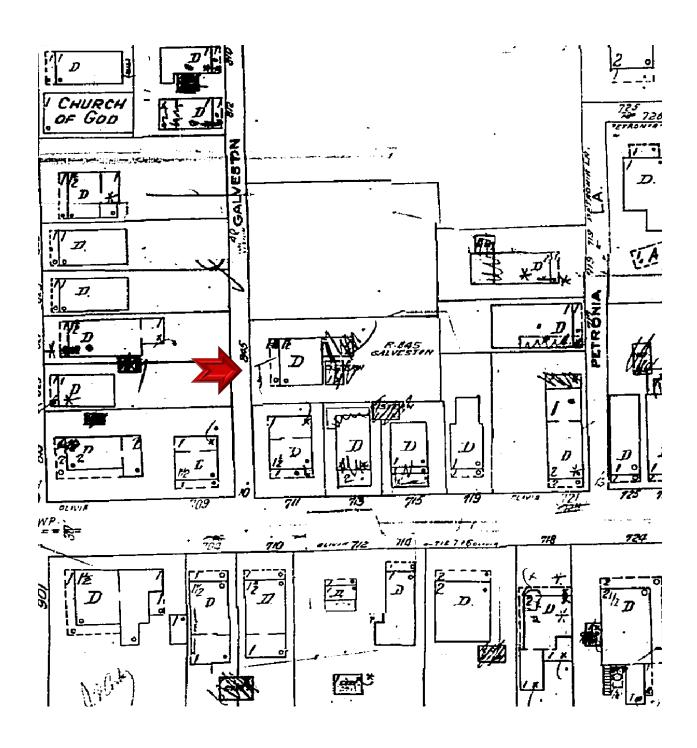
#845 Galveston Lane Sanborn map 1912



#845 Galveston Lane Sanborn map 1926



#845 Galveston Lane Sanborn map 1948



#845 Galveston Lane Sanborn map 1962

# PROJECT PHOTOS



#845 Galveston Lane circa 1965. Monroe County Library






























I.S. DEPARTMENT OF HOMELAND SECURITY EDERAL EMERGENCY MANAGEMENT AGENCY lational Flood Insurance Program

### **ELEVATION CERTIFICATE**

Important: Read the instructions on pages 1-9.

OMB No. 1660-0008

Expiration Date: July 31, 2015

	SECTION	ON A - PROPER	RTY INFORMA	TION	FOR INSUL	WAS COME	ANY USE 1
A1. Building Owner's Name Wayne Larse	n & Michael Ingram				Policy Num	ber / / /	
A2. Building Street Address (including Apt. 845 Galveston Lane	, Unit, Suite, and/or Bk	ig. No.) or P.O. Ro	oute and Box No.		Company N	AIC Number.	
City Key West		State FL	ZIP Code 33	040	and the second second second second		
A3. Property Description (Lot and Block No KW Lot 36 of TR 5; RE# 00019210-000000	imbers, Tax Parcel Nu )	mber, Legal Descr	iption, etc.)				<del>ledite bereitige, up generalis</del>
<ul> <li>A4. Building Use (e.g., Residential, Non-Roads. Latitude/Longitude: Lat. N 24 33 14.8</li> <li>A6. Attach at least 2 photographs of the board. Building Diagram Number 5</li> <li>A8. For a building with a crawlspace or end of crawlspace or end of crawlspace or end of permanent flood opening or enclosure(s) within 1.0 foot above. Total net area of flood openings?</li> </ul>	Long. Willding if the Certificate closure(s): aclosure(s) Note the crawlspace adjacent grade Note the Control of the Control o	81 47 50.4	A9. For a buah Squable (a) Squab (b) Num with c) Tota	Horizontal Datum: ince. are footage of attac aber of permanent to in 1.0 foot above at il net area of flood open	thed garage thed garage flood openir djacent grac openings in	: NA ngs in the attac de NA	sq ft ched garage sq in
SEC	TION B - FLOOD IN	ISURANCE RA	TE MAP (FIRM	) INFORMATIO	٧		,
B1. NFIP Community Name & Community I City of Key West 120168		2. County Name Ionroe			B3. State Florida		
B4. Map/Panel Number B5. Suffix K	B6. FIRM Index Dat 02/18/2005	Effective/F	M Panel Levised Date 8/2005	B8. Flood Zone(s) X		e Flood Eleva use base floo NA	
☐ FIS Profile ☐ FIRM  11. Indicate elevation datum used for BFE  12. Is the building located in a Coastal Bar Designation Date: N/A	*****	1929	Otherwise Protect			Yes ⊠	No
			<del></del>				
<ol> <li>Building elevations are based on:         <ul> <li>A new Elevation Certificate will be requ</li> </ul> </li> <li>Elevations – Zones A1–A30, AE, AH, A below according to the building diagram Benchmark Utilized: <u>PIDAA0019 Elevation datum</u> used for the elevation datum used for building elevations must</li> </ol>	(with BFE), VE, V1–V3 specified in Item A7. In Ion 7.21' evations in Items a) the	of the building is of 0, V (with BFE), A n Puerto Rico only Vertical Datum: ∫ pugh h) below. ☑	R, AR/A, AR/AE, , enter meters. NGVD-1929	, AR/A1-A30, AR/A NAVD 1988 ☐ OI	AH, AR/AO.	*	
a) Top of bottom floor (including baseme	ent orandenaca orana	lanura flanci	9.2			rement used.	
b) Top of the next higher floor	an, Gewispace, or end	iosure noor/	<u>8.3</u> <u>NA</u>			☐ meters ☐ meters	
c) Bottom of the icwest horizontal struct	ural member (V Zones	only)	<u>NA</u>			meters	
d) Attached garage (top of slab)     e) Lowest elevation of machinery or equ     (Describe type of equipment and loca		uilding	<u>NA</u> 6.8			☐ meters ☐ meters	
f) Lowest adjacent (finished) grade next	· ·		<u>5.2</u>		⊠ feet	☐ meters	
g) Highest adjacent (finished) grade nex			<u>5.7</u>			meters	
h) Lowest adjacent grade at lowest elev-	ation of deck of stairs, i	ncluding structura	support NA		☐ feet	meters	
SECTION	ON D - SURVEYOR	, ENGINEER, O	R ARCHITECT	CERTIFICATIO	N	-	
This certification is to be signed and sealed information. I certify that the information on I understand that any false statement may I important the comments are provided in the Check here if attachments.	this Certificate represe be punishable by fine of on back of form. V	nts my best efforts r imprisonment un	to interpret the der 18 U.S. Code ongitude in Section	data available. e, Section 1001. on A provided by a		TELYTON FLAC	
Certifier's Name Robert E. Reece	and the second s	Lic	ense Number 56	32		STATE	
Title Professional Si veyor & Mapoer	Company Name Re	ece & White Lan	d Surveying, Inc	Me Control		LS #59	32
Address 127 du Road Cuita B	City Big Pine Key			de 33043		08-10-2	015
Signatu	Gate - 63/10/2015	Tel	ephone 305-87	2-1348		Silver	5 6 1 1 1 1 1 1 1 1 1 1 1 1 1 1 1 1 1 1
						二二年五年 新選別 4	• 1

IMPORTANT: In these spaces, copy the corr	esponding information fr	om Section A		FOR INSURANCE CO	MPANY USE
Building Street Address (including Apt., Unit, Suite, ar 845 Galveston Lane	nd/or Bldg. No.) or P.O. Route	and Box No.		Policy Number:	
City Key West	State FL	ZIP Code 3	3040	Company NAIC Number	er.
SECTION D - SURVE	OR, ENGINEER, OR ARC	HITECT CER	TIFICATION (C	ONTINUED)	<u> </u>
Copy both sides of this Elevation Certificate for (1) co					
Comments A5. Hand Held Device; C2. e) Bottom of	of water heater located at the	rear of the hor	ne. A/C are wind	ow units.	a da
Signature d	Da	ite 08/10/2015			
SECTION E - BUILDING ELEVATION INFO	RMATION (SURVEY NO	REQUIRED)	FOR ZONE AO	AND ZONE A (WITH	HOUT BFE)
For Zones AO and A (without BFE), complete Items E and C. For Items E1–E4, use natural grade, if availab E1. Provide elevation information for the following a grade (HAG) and the lowest adjacent grade (LA a) Top of bottom floor (including basement, craw b) Top of bottom floor (including basement, craw cleavation C2.b in the diagrams) of the building included by the buildi	nd check the appropriate boxe G).  Vispace, or enclosure) is vispace, or enclosure) is compared in Section in Se	s to show wheth  A Items 8 and/o meters above or below	er the elevation is feet  meters [ feet meters [ feet meters [ or 9 (see pages 8- ove or below the w the HAG. meters all accordance with the	ters.  above or below the hig  above or below the  above or below the  structions, the ne  he HAG.	hest adjacent e HAG. ne LAG. ext higher floor
ordinance? Yes No Unknown. Th	e local official must certify this				
he property owner or owner's authorized representat	ive who completes Sections A	, B, and E for Zo	ne A (without a Fi	EMA-issued or commun	ity-issued BFE
1 Zone AO must sign here. The statements in Section	is A, B, and E are correct to th	e best of my kno	owledge.		
roperty Owner's or Owner's Authorized Representati	is A, B, and E are correct to th	e best of my kno	owledge. State	ZIP Code	
roperty Owner's or Owner's Authorized Representational divises	is A, B, and E are correct to the ve's Name	e best of my kno	owledge.		
roperty Owner's or Owner's Authorized Representational ddress	is A, B, and E are correct to the ve's Name  City	e best of my kno	wledge. State	ione	ere if attachme
roperty Owner's or Owner's Authorized Representational differences of the statements in Section of the statement of the statemen	is A, B, and E are correct to the ve's Name  City  Date	e best of my kno	wledge. State Teleph	ione	ere if attachme
roperty Owner's or Owner's Authorized Representation ddress  ignature  omments  SECTIO	ns A, B, and E are correct to the ve's Name  City  Date  ON G - COMMUNITY INFO administer the coromunity's flor	PRMATION (O	State Teleph PTIONAL)	Check he	2.0(0-5)
roperty Owner's or Owner's Authorized Representation didress  gnature  Discal official who is authorized by law or ordinance to his Elevation Certificate. Complete the applicable items is authorized by law to certify elevation inform.  A community official completed Section E for a complete of the process of the complete of the comp	DNG - COMMUNITY INFO administer the community's floo (s) and sign below. Check the nother documentation that has be ation. (Indicate the source and a building located in Zone A (w	DRMATION (O DODDAIN MANAGEM DO	PTIONAL)  nent ordinance called in Items 98—G1 sealed by a licensylation data in the ssued or communication.	n complete Sections A, E 0. In Puerto Rico only, e sed surveyor, engineer, Comments area below.)	B, C (or E), and enter meters. or architect w
section and the statements in Section reperty Owner's or Owner's Authorized Representation and the section and	DNG - COMMUNITY INFO administer the community's flor (s) and sign below. Check the nother documentation that has be ation. (Indicate the source and a building located in Zone A (wo	PRMATION (O odplain manager neasurement use need and date of the elevithout a FEMA-bain management	PTIONAL)  nent ordinance called in Items G8—G1 sealed by a licensylation data in the saued or community purposes.	n complete Sections A, E 0. In Puerto Rico only, e sed surveyor, engineer, Comments area below.)	B, C (or E), and onter meters. or architect will be AO.
SECTION  SEC	DNG - COMMUNITY INFO administer the community's flor (s) and sign below. Check the nother documentation that has be ation. (Indicate the source and a building located in Zone A (worrowided for community floodplating in the source and struction Substantial sent) of the building:  Ing site:	DRMATION (O odplain managemensurement use deep signed and did date of the elevithout a FEMA-baim management GS. Date	PTIONAL)  nent ordinance called in Items G8—G1 sealed by a licensylation data in the saued or community purposes.	Check had complete Sections A, E of the Complete Sections A, E of	B, C (or E), and onter meters. or architect w. a AO.
SECTION  SEC	DNG - COMMUNITY INFO administer the community's floo (s) and sign below. Check the nother documentation that has be ation. (Indicate the source and a building located in Zone A (worrowided for community floodplated) mit Issued struction  Substantial ent) of the building: and site:	DRMATION (O odplain management use other signed and d date of the elevithout a FEMA-baim management GS. Date temprovement feet feet feet	PTIONAL)  nent ordinance cand in Items G8—G1 sealed by a licensylation data in the ssued or communit purposes.  Certificate Of Confirmation in the sealed or community purposes.  If meters in meters in meters in the sealed in the sealed or community purposes.	Check had complete Sections A, E of the Complete Sections are a below.)  Comments area below.)	B, C (or E), and enter meters, or architect w be AO.
roperty Owner's or Owner's Authorized Representation address  ignature  comments  SECTIC  e local official who is authorized by law or ordinance to this Elevation Certificate. Complete the applicable items is authorized by law to certify elevation inform.  A community official completed Section E for a community official completed Sec	DNG - COMMUNITY INFO administer the community's floo (s) and sign below. Check the nother documentation that has be ation. (Indicate the source and a building located in Zone A (worrowided for community floodplies mit Issued struction  Substantial ent) of the building: and site:	DRMATION (O DRMATION (O DODPIAIN management use Deen signed and of date of the elevithout a FEMA- Dain management GS. Date Improvement Geet Geet Title	PTIONAL)  nent ordinance cand in Items G8—G1 sealed by a licensylation data in the ssued or communit purposes.  Certificate Of Confirmation in the sealed or community purposes.  If meters in meters in meters in the sealed in the sealed or community purposes.	Check had complete Sections A, E of the Complete Sections are a below.)  Comments area below.)	B, C (or E), and onter meters. or architect w. a AO.

# Building Photographs See Instructions for Item A6.

IMPORTANT: In these spaces, copy the corresponding information from Section A.

Building Street Address (including Apt., Unit, Suite, and/or Bldg. No.) or P.O. Route and Box No.

Policy Number:

FOR INSURANCE COMPANY USE

845 Galveston Lane


City Key West

State FL

ZIP Code 33040

Company NAIC Number:

If using the Elevation Certificate to obtain NFIP flood insurance, affix at least 2 building photographs below according to the instructions for Item A6, Identify all photographs with date taken; "Front View" and "Rear View"; and, if required, "Right Side View" and "Left Side View." When applicable, photographs must show the foundation with representative examples of the flood openings or vents, as indicated in Section A8. If submitting more photographs than will fit on this page, use the Continuation Page.



Right Side View

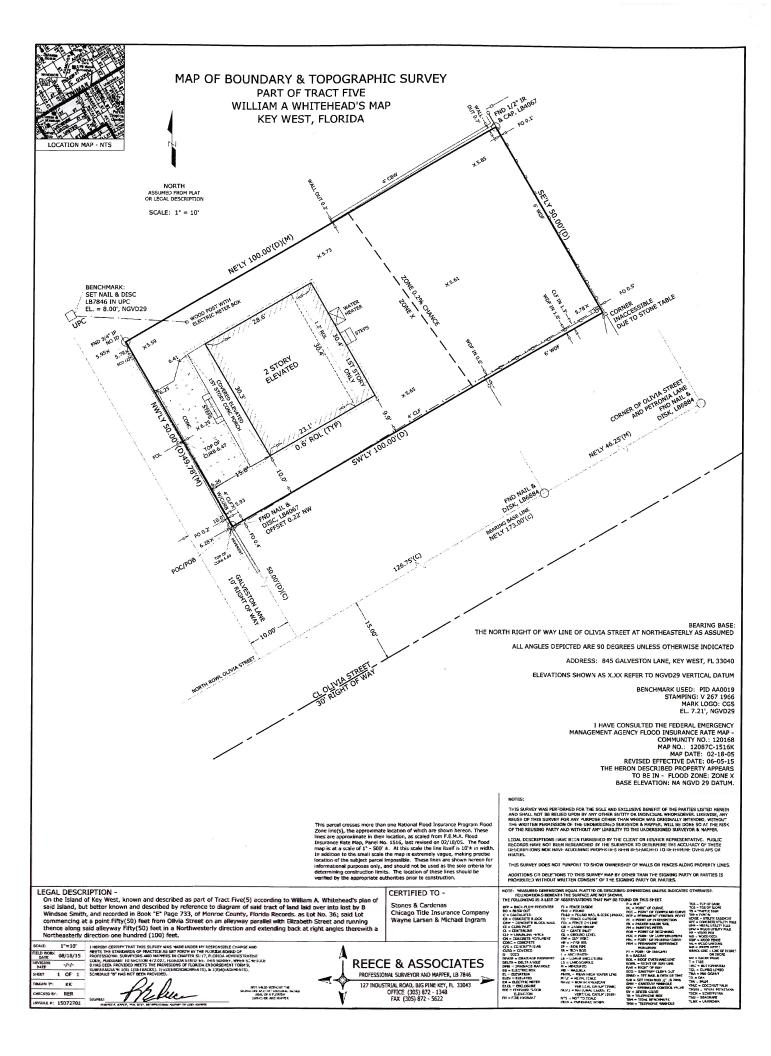


Left Side View from Rear

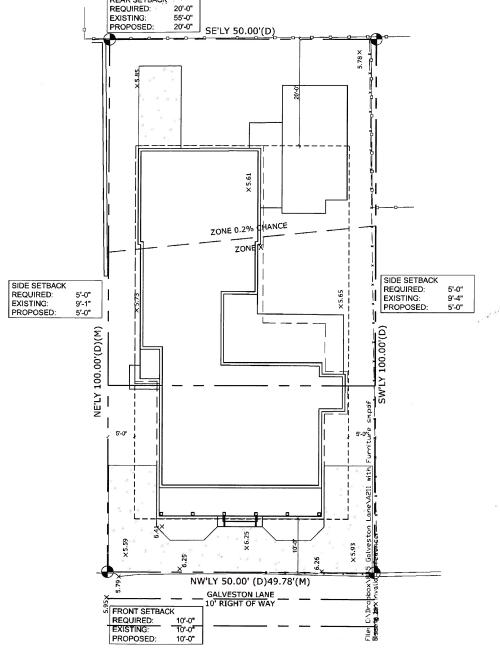


Rear View





	SIT	TE DATA TABLE							
845 Galveston Lane									
	CODE REQUIREMENT	EXISTING (*A)	PROPOSED	VARIANCE REQUESTED					
ZONING			y Residential District (HHDR)						
FLOOD ZONE			ZONE X						
SIZE OF SITE	4,000 SF MIN	5,000 SF	5,000 SF	NONE					
MINIMUM LOT WIDTH	40'-0"	50'-0"	50'-0"	NONE					
MINIMUM LOT DEPTH	90'-0"	100'-0"	100'-0"	NONE					
HEIGHT	30'-0"	27'-0"	27'-0"	NONE					
SETBACK 1: FRONT	10'-0"	10'-0"	10'-0"	NONE					
SETBACK 2: SIDE	5'-0"	9'-4"	5'-0"	NONE					
SETBACK 3: REAR	20'-0"	55'-0"	20'-0"	NONE					
SETBACK 4: SIDE	5' 0"	9' 1"	5' 0"	NONE					
FLOOR AREA RATIO	1.0 MAX (5,000 SQ FT)	0.31 (1,528 SQ FT)	0.44 (2,216 SQ FT)	NONE					
BUILDING COVERAGE	50% MAX (2,500 SQ FT)	22% (1,094 SQ FT)	42% (2,088 SQ FT)	NONE					
IMPERVIOUS SURFACE	60% MIN (3,000 SQ FT	28% (1,382 SQ FT)	58% (2,882 SQ FT)	NONE					
OPEN SPACE LANDSCAPING	35% MIN (1,750 SQ FT)	72% (3,618 SQ FT)	35% (1,758 SQ FT)	NONE					
FLOOR AREA									
FIRST FLOOR		864 SQ FT	1,554 SQ FT						
SECOND FLOOR		662 SQ FT	662 SQ FT						
FLOOR AREA TOTAL		1,528 SQ FT	2,216 SQ FT						

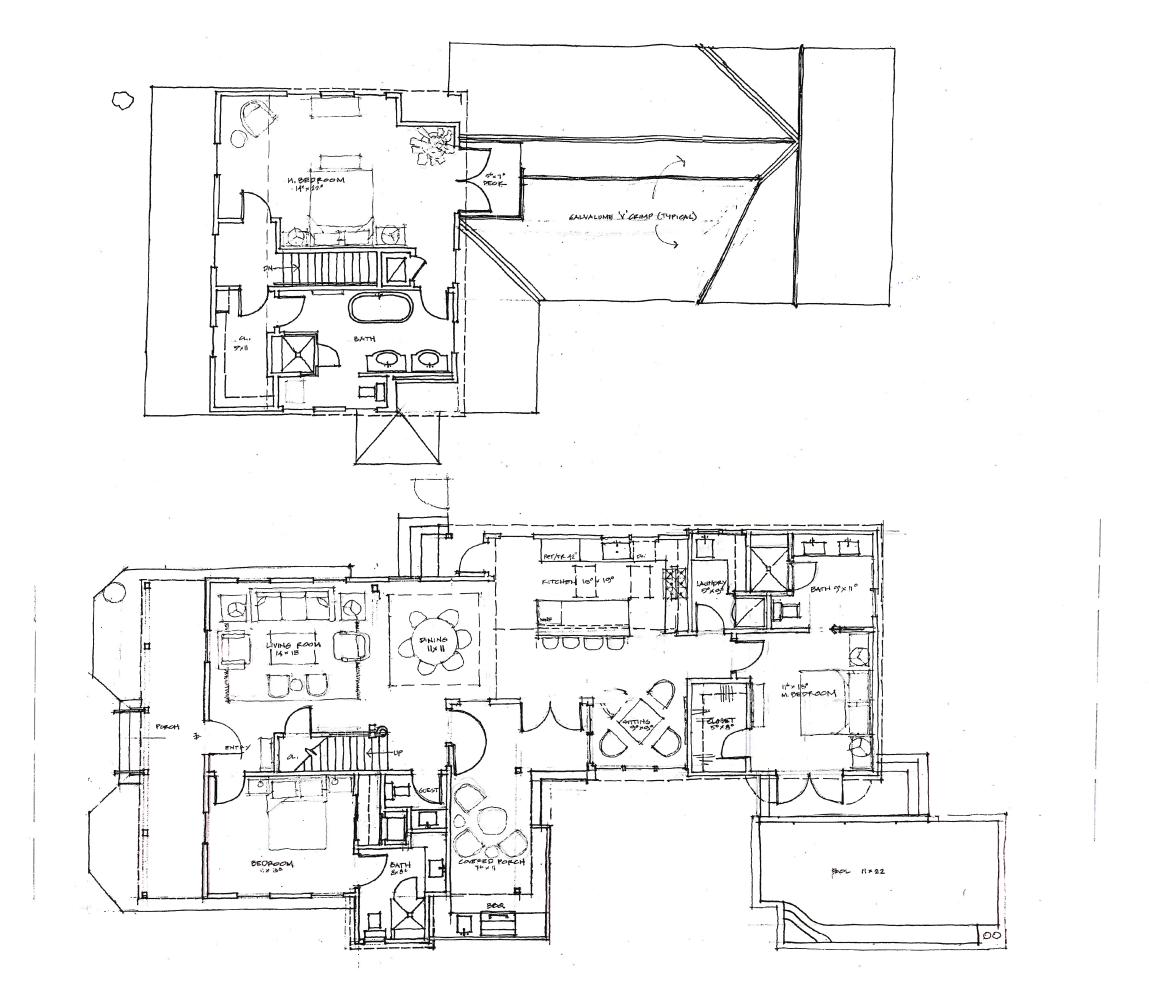




PROPOSED SITE PLAN

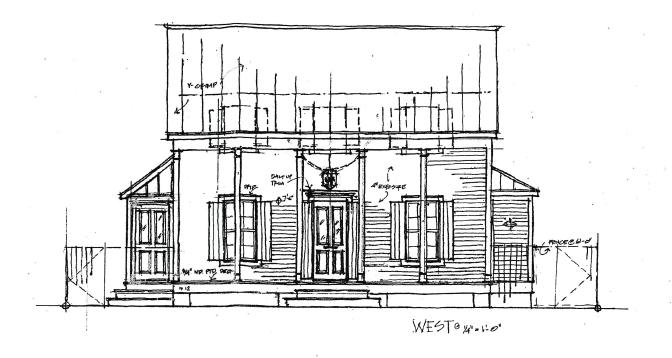
SCALE: 1/8"=1'-0"

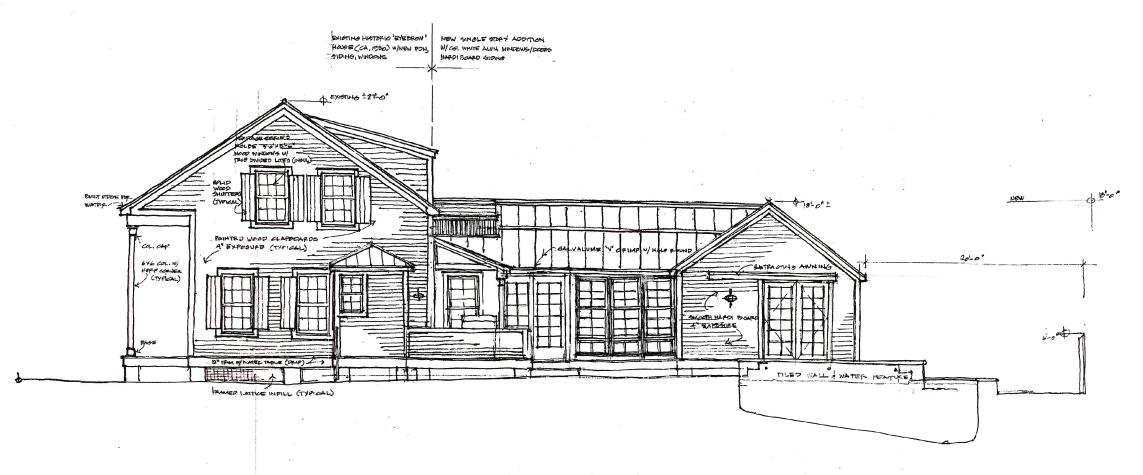
M.B. Ingram 845 Galveston

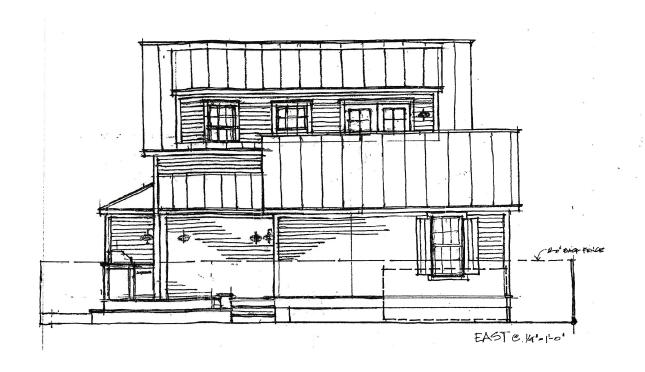


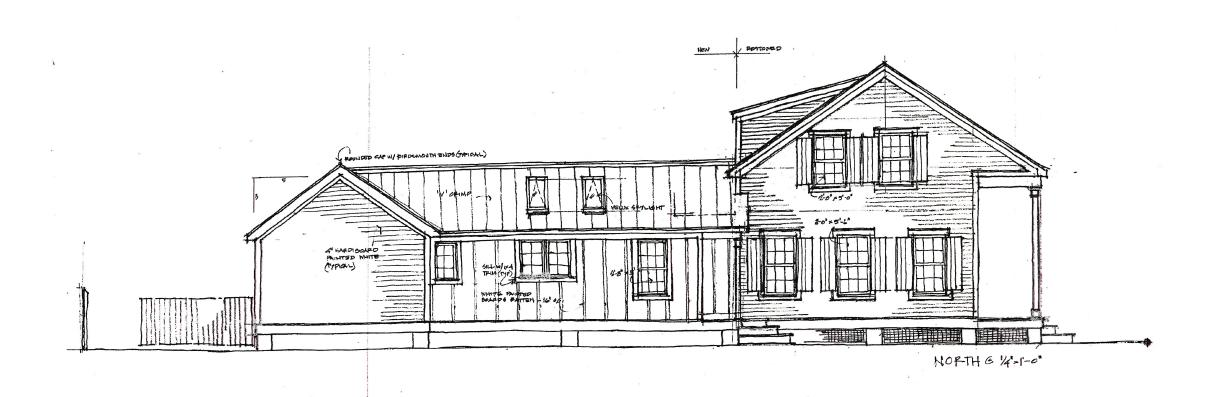


M.B. Ingram 845 Galveston

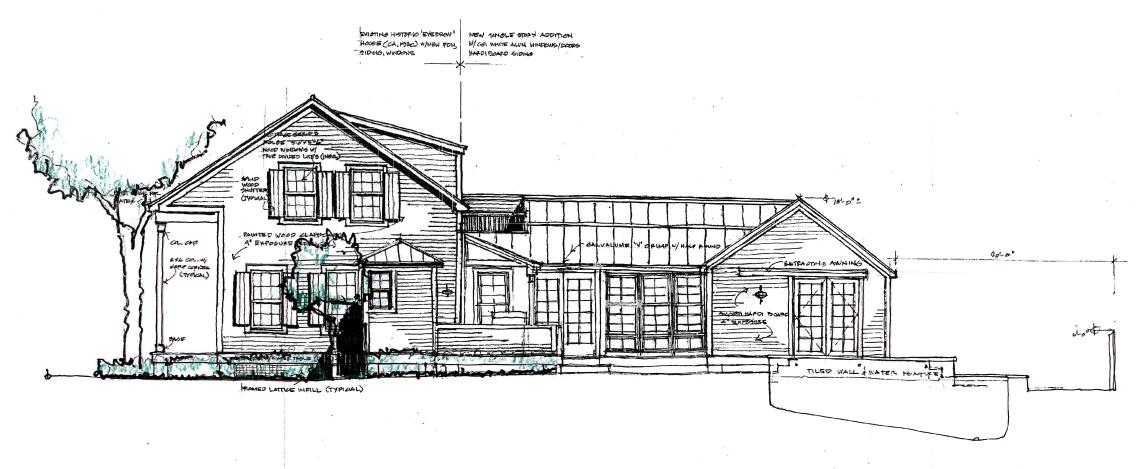

















ur full spectrum of brilliant colors and natural-looking textures provides plenty of options for designing a classic house in any style.



rdiePlank® Lap Siding

### SELECT CEDARMILL





natural cedar look has a soft texture that mimics wood.

**GN ADVICE:** A great choice for historic homes, mountain ets, woodsy retreats and ranch houses

Download Product Catalog

HardiePlank® Lap Siding

## SMOOTH

4" EXPROPE


You can't go wrong with this simple, clean look.

**DESIGN ADVICE:** Try it on ranches or breezy coastal homes

CAWESTON - NEW SECTION

WOOD - RESTORATION STEPTION









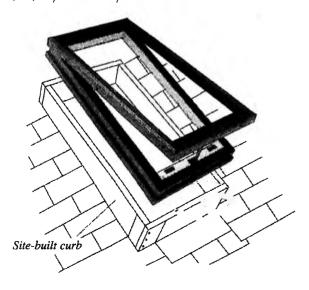
# Introducing the new VELUX Venting Curb Mounted Skylights

# **VCE Electric Venting Skylight**




### **EASY-TO-INSTALL DESIGN**

- Designed for simple and weathertight installation on site-built curbs
- Pre-installed operator eliminates any interior attachments
- Factory applied gaskets seal out wind and water
- VCE electric venting curb mounted skylight has all electronics and rain sensors pre-installed and operates by remote control
- 20/10/5 year warranty




# **VCM Manual Venting Skylight**



# ENERGY EFFICIENT AND DURABLE CONSTRUCTION

- Low-E<sup>2</sup>, insulated glass reduces heat gain and loss, fading and condensation by 50% when compared to clear glass and plastics
- Interior wood frame insulates and strengthens the unit and has a white maintenance-free finish
- Rugged VELUX operator opens wide for maximum ventilation
- For use on roof pitches from 15°-60°







KOLBE STORY

**PLANNING** 

WINDOWS & DOORS

INS

Windows

Doors

Options

Divided Lites

**Finishes** 

**Wood Species** 

Trim & Accessories

Hardware

Glass

Scree

### Divided Lites

Divide the light that enters through your windows and doors by creating unique configurations with various widths, colors and profiles of divided lite bars. Some divided lites can replicate historically-accurate designs. Others are beautiful while remaining unobtrusive, for windows that are easy to clean.

### Performance Divided Lites

Kolbe's performance divided lite (PDL) glazing system gives the appearance of true divided lites without sacrificing energy efficiency. Divided life bars are adhered to the exterior and interior of the glass, with aesthetically pleasing spacer bars installed between the glass panes, to create the illusion of true divided lites.

### True Divided Lites

GALVESTON - PESTOPATION SECTION Kolbe's true divided lites (TDL) are constructed by placing wood muntin bars in between individual panes of insulating glass to create

separate panes of glass. This traditional style is often used in historical restorations or historically accurate recreations.


True divided lites are only available for Heritage Series wood windows.

### Grilles-In-the-Airspace

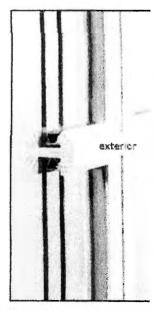
Grilles-in-the-Airspace (GIA) are constructed by sealing aluminum bars between two panes of insulating glass, which creates the look of divided panes while leaving the glass easy to clean.

### Removable Grilles

Removable grilles are built with a fully surrounded frame and bars that interlock at the joints for stability. By applying grilles to the window's interior using an exclusive hidden clip system on most



Performance Divided L



True Divided Lites





**COLOR AND DESIGN** 

WHY HARDIE?

PRODUCTS

START YOUR PROJECT PRODUCT SUPPORT

HardiePlank® Lap Siding SMOOTH



Primed for Paint

More ColorPlus® Technology colors are available near you...

Request a Sample

Download Product Catalog

# HARDIEPLANK® LAP SIDING

Warranty & Install Info

Traditional and timeless. Sleek and strong. HardiePlank® lap siding is not just our best-selling product—it's the most popular brand of siding in America, protecting and beautifying more homes from coast to coast. All styles are Engineered for Climate® and come primed, or with baked-on ColorPlus® Technology.

> PURE WHITE TRIM OFF WHITE BEDY OF HOUSE



### 360 SINGLE HUNG WINDOW

Industry leading single hung with design pressures up to +100/-210 PSF, available up to 42x120 or 54x96, Ogee glazing beads and muntins and standard stainless steel assembly screws.

GALVESTON- WILL PESTORATION SECTION



Laminated glass (insulated laminated glass available)

Extruded glazing bead

Captured bottom rail design

Reservoir sill

3 5/8"

### ava kibb linisi.

White, Bronze, Bone White Kynar or equivalent, Class I Clear Anodized, Aspen Wood Grain Finishes, Custom Colors

### Standard Olass Coler

Clear, Gray, Dark Gray (Turtle Code), Bronze, Solexia Green, Azuria Blue, White Interlayer, Mist (Pattern 62), Rain

### if her type

- 5/16" Laminated
- 7/16" Laminated
- 13/16" Insulated Laminated

### Calaca Conting

Energy Efficient LoB Coatings

### Standard Hardware

- Pair of CGI egress self closing locks (sill mounted). Note: one lock used on windows 28" wide or less
- · Pair of concealed balances
- CGI Patented Carrier Slide System

### Smeshad housans

- Extruded screen frame with Super-View\* screen with fiberglass mesh
- · Edruded snap on glazing beads
- · Stainless steel assembly screws
- Double and triple Weatherstripping
- Standard 12 PSF water sill
- · Balance covers and screen pocket covers

### Depthornal H

- Small missile impact resistant option
- 15 PSF waterbair adapter
- Sweep lock, keeper, and lift/pull (available for 5/16" glass only)
- · Clipless mullions
- Oriel/Proview (uneven size vent available)
- Extruded double applied 1" colonial muntins (in standard or custom grids) with Ogee glazing beads only (not applicable with insulated glass)
- Muntin grids inside insulated glass (GBGs)

### EVERYWHERE QUALITY BEAUTY and STRENGTH MATTER





Tests have proven that many of our products withstand winds of nearly 300 MPH.

CGI windows and doors exude quality without compromise. As the premier manufacturer of impact resistant windows and doors, our products offer superior strength, energy efficiency and beauty. Every detail reflects our commitment to exceptional quality, from our strong commercial-grade aluminum frames to impact resistant glass

The Historic Architectural Review Commission will hold a public hearing <u>at 5:30 p.m., September 29, 2015 at Old City Hall, 510 Greene Street</u>, Key West, Florida. The purpose of the hearing will be to consider a request for:

RENOVATIONS AND ONE STORY ADDITION TO EYEBROW HOUSE. SITE WORK. DEMOLITION OF REAR LEAN-TO ADDITION ON CONTRIBUTING HOUSE.

FOR- #845 GALVESTON LANE

Applicant- Michael Ingram, Architect Application # H15-01-1370

If you wish to see the application or have any questions, you may visit the Planning Department during regular office hours at 3140 Flagler Avenue, call 305-809-3973 or visit our website at <a href="https://www.cityofkeywest-fl.gov">www.cityofkeywest-fl.gov</a>

**ADA ASSISTANCE:** It is the policy of the City of Key West to comply with all requirements of the Americans with Disabilities Act (ADA). Please call the TTY number at 800-955-8771 or 800-955-8770 (Voice) or the ADA Coordinator at 305-809-3731 at least five business days in advance for sign language interpreters, assistive listening devices, or materials in accessible format.

THIS NOTICE CAN NOT BE REMOVED FROM THE SITE UNTIL HARC FINAL DETERMINATION

### HARC POSTING AFFIDAVIT

### STATE OF FLORIDA: COUNTY OF MONROE:

**BEFORE ME**, the undersigned authority, personally appeared **Michael B. Ingram**, who, first being duly sworn, on oath, depose and says that the following statements are true and correct to the best of his/her knowledge and belief:

 That a legal notice for Public Notice of Hearing of the Historic Architectural Review Commission (HARC) was placed on the following address:
 845 Galveston Lane on the 22<sup>nd</sup> day of September 2015.

This legal notice(s) contained an area of at least 8.5"x11".

The property was posted to notice a public hearing before the Key West Historic Architectural Review Commission to be held on **September 29, 2015**.

The legal notice(s) is/are clearly visible from the public street adjacent to the property.

The Certificate of Appropriateness number for this legal notice is **H15-01-1370**.

Signed Name of Affiant:

estemper (32,2015

2. A photograph of that legal notice posted in the property is attached hereto.

Address: 1001 Whitehead #101 City: Keg West At.
State, Zip:
and
The forgoing instrument was acknowledged before me on this 22 day of
Pertember 2015.
By (Print name of Affiant) MICHAEL B. INGRAM who
is personally known to me or has produced
as identification and who did take an oath.
CARLES AND A CONTRACT OF THE C
NOTARY PUBLIC A Colombia
Sign Name: Lach Cilson
Print Name: STACY L.O GIBSON
Notary Public - State of Florida (seal)
My Commission Expires: Notation 22, 20/8 STACY L. GIBSON





# PROPERTY APPRAISER INFORMATION

» Tax Collector

### **Monroe County Cities**

- » City of Key West
- » City of Marathon
- » City of Key Colony Beach
- » City of Layton
- » Islamorada, Village of Islands

### First Time Home Buyer (IRS)

- » Cancellation of Debt Flyer (English)
- » Cancellation of Debt Flyer (Spanish)
- » 1st Time Homebuyers Fact Sheet
- » 1st Time Homebuyers Basic Information
- » 1st Time Homebuyers Scenarios
- » 1st Time Homebuyers Q& A's

### **IRS Links**

- » Make Work Pay Credit
- » Energy Conservation Credit

### Other Links

- » FL Dept Rev Property Tax Oversight
- » Census Info

### **Property Record Card -**

Maps are now launching the new map application version.

Return to Search Results | Modify Search | New Search | Send Email to MCPA Regarding this Parcel | Estimate Taxes on this Parcel

Previous Record Alternate Key: 1019895 Parcel ID: 00019210-000000 Next Record

### **Ownership Details**

Mailing Address: MURPHY EVELYN DIANE 845 GALVESTON LN KEY WEST, FL 33040-6409 All Owners:

MURPHY EVELYN DIANE , MURPHY ODESSA ESTATE T/C

### **Property Details**

Property Search -- Monroe County Property Appraiser

PC Code: 01 - SINGLE FAMILY

Millage

10KW

Group: Affordable

No

Housing:

Section-

06-68-25 Township-

Range:

Property

845 GALVESTON LN KEY WEST

Location:

KW LOT 36 OF TR 5 OR195-542/44 OR237-394/95 CASE-83-65-CA-13-31 OR888-169/70F/J

Legal OR950-1983D/C OR1002-1935/36E OR1297-1595D/C OR1395-817/19ORD OR1718-311 OR1835-Description: 0R930-1963D/C OR1662 1967-1968 OR2490-583D/C OR2757-1074 OR2759-608ORD

### Click Map Image to open interactive viewer



### **Exemptions**

Exemption	Amount
35 - DISABILITY 500 CIVILIAN	500.00
44 - ADDL HOMESTEAD	25,000.00
37 - SPECIAL HOMESTEAD	25,000.00

### **Land Details**

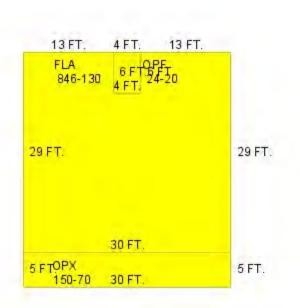
Land Use Code	Frontage	Depth	Land Area
01LN - SFR LANE	50	100	5,000.00 SF

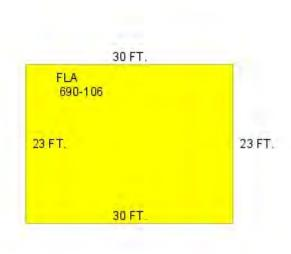
### **Building Summary**

Number of Buildings: 1
Number of Commercial Buildings: 0
Total Living Area: 1536
Year Built: 1933

### **Building 1 Details**

Building Type Effective Age Year Built Functional Obs	R1 49 1933 0	Condition Perimeter Special Arch Economic Obs	A 236 0 0	Quality Grade Depreciation % Grnd Floor Area	550 46 1,536
Inclusions:	R1 includes 1 3	-fixture bath and 1	kitchen.		
Roof Type	GABLE/HIP	Roof Cover	<b>METAL</b>	Foundation	WD CONC PADS
Heat 1	NONE	Heat 2	NONE	Bedrooms	3
Heat Src 1	NONE	Heat Src 2	NONE		
Extra Features:					
2 Fix Bath		0 Vacuum			0
3 Fix Bath		0 Garbage l	Disposal		0
4 Fix Bath		0 Compacto	or		0
5 Fix Bath		0 Security			0
6 Fix Bath		0 Intercom			0
7 Fix Bath		0 Fireplaces	S		0
Extra Fix		0 Dishwash	er		0





### Sections:

Nbr Type	Ext Wall	# Stories	Year Built	Attic	A/C	Basement %	Finished Basement %	Area
1 FLA	12:ABOVE AVERAGE WOOD	1	1932	N	N	0.00	0.00	846
2 OPX	12:ABOVE AVERAGE WOOD	1	1932	N	N	0.00	0.00	150
3 OPF	12:ABOVE AVERAGE WOOD	1	1932	N	N	0.00	0.00	24
4 FLA	12:ABOVE AVERAGE WOOD	1	1932	N	N	0.00	0.00	690

### **Misc Improvement Details**

Nbr	Type	# Units	Length	Width	Year Built	Roll Year	Grade	Life
1	CL2:CH LINK FENCE	260 SF	0	0	1964	1965	1	30
2	PT4:PATIO	40 SF	8	5	1974	1975	4	50

### **Appraiser Notes**

2002	CUT	OUT.	DONE
------	-----	------	------

### **Building Permits**

Bldg	g Number	Date Issued	Date Completed	Amount	Description	Notes
	05-1184	04/13/2005	5 04/05/2007	5,000		REPLACE DRYWALL & WOOD IN FLOORING, STUDS, MIS DOWN & UP
	05-1436	05/05/2005	5 04/27/2007	1,000		REPLACE 1000 LN FT OF SIDING
	07-2527	05/24/2007	05/13/2009	1,000		UPGRADE #05-1436
	07-2873	06/12/2007	06/01/2009	1,000		INSTALL TEMP SVC AN REBUILD NEW SVC UP TO 200 AMP AND REWIRE 1200SF
1	05-0738	03/21/2005	03/13/2007	500	Residential	REPAIR ROOF
2	07-2161	05/07/2007	05/07/2007	500	Residential	INSTALL NEW 100 AMP FUSE BOX

### **Parcel Value History**

Certified Roll Values.

View Taxes for this Parcel.

Roll Year	Total Bldg Value	8		Total Just (Market) Value	Total Assessed Value	School School Exempt Value Taxable Value		
2015	119,815	457	597,537	717,809	409,661	25,500	384,161	
2014	121,276	342	497,948	619,566	406,410	25,500	380,910	
2013	121,276	342	568,242	689,860	400,404	25,500	374,904	
2012	123,481	342	494,455	618,278	393,711	25,500	368,211	
2011	125,686	342	451,320	577,348	382,244	25,000	357,244	
2010	136,711	342	477,860	614,913	399,644	25,500	374,145	
2009	150,232	342	566,352	716,926	448,227	25,500	422,727	
2008	136,575	342	695,000	831,917	505,633	25,500	480,133	
2007	222,044	322	875,000	1,097,366	635,745	25,500	610,245	
2006	305,509	322	475,000	780,831	475,355	25,500	449,855	
2005	305,509	322	380,000	685,831	425,381	25,500	399,881	
2004	173,717	330	355,000	529,047	292,723	25,500	267,223	
2003	167,283	338	190,000	357,621	206,484	25,500	180,984	
2002	179,920	346	117,500	297,766	175,908	25,500	150,408	
2001	143,450	354	117,500	261,304	173,138	25,500	147,638	
2000	143,450	661	87,500	231,610	157,054	25,500	131,554	
1999	117,191	552	87,500	205,243	142,786	25,500	117,286	
1998	97,254	468	87,500	185,222	140,538	25,500	115,038	
1997	87,343	188	77,500	165,031	138,189	25,500	112,689	
1996	56,543	122	77,500	134,165	134,165	25,500	108,665	
1995	56,543	0	77,500	134,043	131,524	25,500	106,024	
1994	50,567	0	77,500	128,067	128,067	25,500	102,567	
1993	49,731	0	77,500	127,231	127,231	25,500	101,731	
1992	49,731	0	77,500	127,231	127,231	25,500	101,731	
1991	49,731	0	77,500	127,231	127,231	25,000	102,231	

1990	36,627	0	62,500	99,127	99,127	25,000	74,127
1989	30,270	0	61,250	91,520	91,520	25,000	66,520
1988	27,162	0	53,750	80,912	80,912	25,000	55,912
1987	22,156	0	25,000	47,156	47,156	25,000	22,156
1986	22,242	0	24,000	46,242	46,242	25,000	21,242
1985	21,778	0	16,250	38,028	38,028	25,000	13,028
1984	20,807	0	16,250	37,057	37,057	25,000	12,057
1983	20,807	0	16,250	37,057	37,057	25,000	12,057
1982	21,075	0	14,050	35,125	35,125	25,000	10,125

### **Parcel Sales History**

NOTE: Sales do not generally show up in our computer system until about two to three months after the date of sale. If a recent sale does not show up in this list, please allow more time for the sale record to be processed. Thank you for your patience and understanding.

Sale Date	Official Records Book/Page	Price	Instrument	Qualification
8/24/2015	2759 / 608	0	ORDER	11

This page has been visited 393,274 times.

Monroe County Property Appraiser Scott P. Russell, CFA P.O. Box 1176 Key West, FL 33041-1176