STAFF REPORT

DATE: October 26, 2015

RE: 417 Elizabeth Street Rear (permit application # T15-7621)


FROM: Karen DeMaria, City of Key West Urban Forestry Manager

An application was received for the removal **of (1) Mahogany tree**. A site inspection was done on October 15, 2015 and documented the following:


1. Tree Species: Mahogany (Swietenia mahagoni)




Tree to be removed















Diameter: 19.4" Location: 80% Species: 100% (on protected tree list) Condition: 30% (poor-lots of decay) Total Average Value = 70% Value x Diameter = 13.5 replacement caliper inches

Recommendation: Recommend approval of the removal of one (1) Mahogany tree at 417 Elizabeth Street Rear to be replaced with 13.5 caliper inches of dicot or fruit trees from approved list, FL#1, to be planted onsite.

Application

DEGELVE DOCT 8 2015 Tree Permit Application Date: 10-5-15
Please Clearly Print All Information unless indicated otherwise.
Tree Address ⁴ /7(1/) (<u>LUZ ABETM</u> (<u>Eupos</u> <u>RUSSEL Lo</u>) List Tree Name(s) and Quantity Figure 1 Species Type(s) check all that apply Property Comer Street Max Dec Address <u>Max Dec Address</u> Property Owner Mailing Address <u>Max Dec E DAP</u> Max Dec Address <u>Max Dec Address</u> Property Owner Mailing Address <u>Max Dec Box Dec E DAP</u> Max Dec E DAP <u>Suback J Live C Du</u> Max Dec E DAP <u>Dax Dec E DAP Max Dec E DAP <u>Dax Dec E DAP </u></u>
Representative Phone Number (100 3 304 1001 + 2010
NOTE: A Tree Representation Authorization form must accompany this application if someone other than the owner will be representing the owner at a Tree Commission meeting or picking up an issued Tree Permit.
The Dicking up an issued Tree Permit.
Please identify tree(s) with colored tape
EN OF MANDERNY
Generaliz RUSSELLN
If this process requires blocking of a City right-of-way, a separate ROW Permit is
Updated: 02/22/2014 Page 1

e e en contra e



Tree Representation Authorization

Attendance at the Tree Commission meeting on the date when your request will be discussed is necessary in order to expedite the resolution of your application. This Tree Representation Authorization form must accompany the application if the property owner is unable to attend or will have someone else pick up the Tree Permit once issued.

Please Clearly Print All Information unless indicated otherwise.

417 FELIZABETH (RUSSEL LAD

Property Owner Name Property Owner eMail Address Property Owner Mailing Address Property Owner Mailing City Property Owner Phone Number Property Owner Signature

Representative Name Representative eMail Address Representative Mailing Address Representative Mailing City Representative Phone Number (305) 304- (58)

RICK BI	Accom
RN BASCO	M@LIVE, COM
LOS KEYES	ROAD
SUNAPEE	State <u>UH</u> zip <u>03782</u>
(603) 504 -	3026 Bascom
LARRIE	BUSLOFE / LEAPING LIZAL
2011年1月1日日的1月1日(1月11日) 1月11日日日日日日日日日日日日日日日日日日日日日日日日日日日日日	BYBUOD. COM
UID A.IC	이야 한 귀엽 이렇게 가지만 것이 같은 것은 것을 알려서 있는 것 같아. 것은 것은 것은 것은 것은 것은 것은 것을 했다.

Date: 10-5-15

KET WEST State EL Zip 53041

VI BLARD BASCOM _, hearby authorize the above listed agent(s) to represent me in the matter of obtaining a Tree Permit from the City of Key West for my property at the tree address above listed. You may contact me at the telephone listed above is there is any questions or need access to my property.

Property Owner Signature

Sorran

The forgoing instrument was acknowledged before me on this and day October 2015

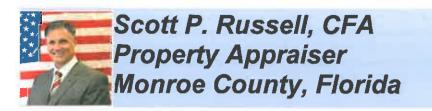
Tree Address

By (Print name of Affiant) Kithaud Al. Bascom who is personally known to me or has produced as identification and who did take an oath.

NOTARY PUBL NH Slan Name: Notary Public - State of Florida (seal) Print Name: PSISE My Commission Expires:

Updated: 02/22/2014

ect.



Key West (305) 292-3420 Marathon (305) 289-2550 Plantation Key (305) 852-7130

Property Record Card -Maps are now launching the new map application version.

Alternate Key: 1006416 Parcel ID: 00006190-000000

Ownership Details

Mailing Address: BASCOM RICHARD N 2008 REVOCABLE TRUST 8/17/2008 105 KEYES RD SUNAPEE, NH 03782-3304

Property Details

PC Code: 01 - SINGLE FAMILY Millage Group: 10KW Affordable Housing: No Section-Township-Range: 06-68-25 Property Location: 417 ELIZABETH ST REAR: KEY WEST Legal Description: KW PT LOT 4 SQR 35 OR168-423-424 OR183-81 OR1494-663/64ORD OR2394-2003/05 OR2399-345/48C OR2743-107/08

All Owners:

BASCOM RICHARD N 2008 REVOCABLE TRUST 8/17/2008, KENNEDY

JEANNE F REVOCABLE TRUST 8/17/2008 T/C

Click Map Image to open interactive viewer



Land Details

Land Use Code	Frontage	Depth	Land Area
01LN - SFR LANE	0	0	11,200.00 SF

Building Summary

Number of Buildings: 1 Number of Commercial Buildings: 0 Total Living Area: 1464 Year Built: 1948

Building 1 Details

	Building Type	R1	Condition	Α	Quality Grade 500	
	Effective Age	20	Perimeter	170	Depreciation % 27	
	Year Built	1948	Special Arch	0	Grnd Floor Area 1,464	
	Functional Obs	0	Economic Obs	0		
Inclusions: R1 includes 1 3-fixture bath and 1 kitchen.						
Roof Type IRR/CUSTOM		Roof Cover	METAL	Foundation WD CONC P	ADS	
Heat 1 NONE		Heat 2	NONE	Bedrooms 3		
	Heat Src 1	NONE	Heat Src 2	NONE		
	Extra Features:					
		2 Fix Bath	0		Vacuum	0
		3 Fix Bath	1		Garbage Disposal	0
		4 Fix Bath	0		Compactor	0
		5 Fix Bath	0		Security	0
		6 Fix Bath	0		Intercom	0
		7 Fix Bath	0		Fireplaces	0
		Extra Fix	0		Dishwasher	0
			-			