

MEMORANDUM

Date:

09/14/2015

To:

Director Thaddeus Cohen

From:

Lori Thompson

CC:

Mr. Ashish Soni, Esq. Mr. Owen Trepanier

Re:

716-718 South Street

Res. No. 15-090 & Res. No. 15-092

Development Plan Approval Extension Petition

TREPANIER



&ASSOCIATES INC LAND USE PLANNING DEVELOPMENT CONSULTANTS

Please consider this memo our petition to extend Resolution 15-090, a Major Development Plan Approval, and Resolution 15-092, a variance to maximum height, for the above referenced project at 716-718 South Street pursuant to Sec. 108-203 (b)ⁱ. The Development Plan became effective on May 14, 2015 concurrent with the expiration of the DEO appeal period.

This one-year extension to the expiration of the development approval will allow the owners to plan accordingly over the next year, securing funds for increasing construction costs and establishing an efficient construction timeline which will also minimize the impact on the neighborhood. Key West Code Sec. 108-203(b) permits an initial 12-month extension and subsequent extensions if fully noticed in accordance with division 2 of article VIII of chapter 90^{il}.

We thank you in advance for your consideration in this matter.

Respectfully

Lori L. Thompson

Sec. 108-203. Expiration, transferability and extension.

⁽b) If the property receiving development plan approval shall be sold, transferred, leased, or the ownership thereof changes in any way whatsoever, the development plan approval shall be transferable. A development plan approval may be extended only one time for 12 months by a favorable vote by the body that granted the original approval, if

Application Fee: \$1,150.00 / After-the-Fact: \$2,150.00

(includes \$100.00 advertising/noticing fee and \$50.00 fire review fee)

Please complete this application and attach all required documents. This will help staff process your request quickly and obtain necessary information without delay. If you have any questions, please call 305-809-3720.

PROPERTY DESCRIPTION: Site Address: 716 - 718 South Street	
	_Real Estate (RE) #:
Property located within the Historic District?	
APPLICANT: ☐ Owner ☒ Authorn Name: ☐ Trepanier & Associates, Inc.	rized Representative
Mailing Address: 402 Appelrouth Lane	
City: Key West	State:FL Zip:33040
City: Key West Home/Mobile Phone: O	ffice: 305-293-8983 Fax: 305-293-8748
Email: lori@owentrepanier.com	
PROPERTY OWNER: (if different than above) Name: South Street Hospitality, LLC Mailing Address: 830 Truman Avenue City: Key West	State:FLZip:33040
Home/Mobile Phone:	ffice: Fax:
Email: ashishuf@yahoo.com	
	d, and Use: Amendment to Major development ldings (21 units) with one building
List and describe the specific variance(s) being reque Eight feet needed to allow for ADA a	ccess (elevator shaft) to green roof.
Three feet previously approved for e	ntire roof structure.
If yes, please describe and attach relevant documents:	
	allow for an ADA-accessible van parking

City	$\circ f$	Kov	Wost.		Applia	ation	for	V/a	riar	100
CILV	UΙ	VEA	AAGST	_	ADDIIC	aliui	1 101	Vd	Hal	ILE

Will any work be within the dripline (canopy) of any tree on or off the property? If yes, provide date of landscape approval, and attach a copy of such approval.	□ Yes	⊠ No
Is this variance request for habitable space pursuant to Section 122-1078?	□ Yes	⊠ No

Please fill out the relevant Site Data in the table below. For Building Coverage, Impervious Surface, Open Space and F.A.R. provide square footages and percentages.

Site Data Table								
	Code Requirement	Existing	Proposed	Variance Request				
Zoning	HRO							
Flood Zone	X - AE 6							
Size of Site	13,743.6 sf							
Height	30 feet	33 ft	38 ft	8 ft				
Front Setback								
Side Setback								
Side Setback								
Street Side Setback								
Rear Setback								
F.A.R								
Building Coverage								
Impervious Surface								
Parking								
Handicap Parking								
Bicycle Parking		·						
Open Space/ Landscaping								
Number and type of units								
Consumption Area or								
Number of seats								

This application is reviewed pursuant to Section 90-391 through 90-397 of the City of Key West Land Development Regulations (LDRs). The City's LDRs can be found in the Code of Ordinances online at http://www.municode.com/Library/FL/Key_West under Subpart B.

^{*}Please note, variances are reviewed as quasi-judicial hearings, and it is improper for the owner or applicant to speak to a Planning Board member or City Commissioner about the hearing.

Standards for Considering Variances

Before any variance may be granted, the Planning Board and/or Board of Adjustment must find all of the following requirements are met:

1. Existence of special conditions or circumstances. That special conditions and circumstances exist which are peculiar to the land, structure or building involved and which are not applicable to other land, structures or buildings in the same zoning district.

Special Conditions exist that are peculiar to the land, structure and building. This property is currently over dense and out of compliance with the code's dimensional regulations. The proposed project will bring it into better compliance.

2. Conditions not created by applicant. That the special conditions and circumstances do not result from the action or negligence of the applicant.

Conditions were not created by the applicant. The applicant is seeking approval to bring the property further into compliance with the code.

3. Special privileges not conferred. That granting the variance(s) requested will not confer upon the applicant any special privileges denied by the land development regulations to other lands, buildings or structures in the same zoning district.

No special privileges will be conferred by the granting of this variance. The variance will allow for access of the green roof garden by people who need an elevator.

4. Hardship conditions exist. That literal interpretation of the provisions of the land development regulations would deprive the applicant of rights commonly enjoyed by other properties in this same zoning district under the terms of this ordinance and would work unnecessary and undue hardship on the applicant.

<u>Hardship conditions exist.</u> If the variance is not granted, the green roof garden will not be accessible to those unable to use stairs.

5. Only minimum variance(s) granted. That the variance(s) granted is/are the minimum variance(s) that will make possible the reasonable use of the land, building or structure.

This variance is to allow only the portion of the structure related to the ADA access to exceed height.

City of Key West • Application for Variance

6.	Not injurious to the public welfare. That granting of the variance(s) will be in harmony with the general
	intent and purpose of the land development regulations and that such variances will not be injurious to the
	area involved or otherwise detrimental to the public interest or welfare.

Access	to	the	green	roof	garden	will	not	be	injurious	to	the	public	
welfare	€.												

7. Existing nonconforming uses of other property shall not be considered as the basis for approval. That no other nonconforming use of neighboring lands, structures, or buildings in the same district, and that no other permitted use of lands, structures or buildings in other districts shall be considered grounds for the issuance of a variance.


No	other	existing	nonconforming	uses	are	considered	as	the	basis	for
apr	proval.	•								

The Planning Board and/or Board of Adjustment shall make factual findings regarding the following:

- That the standards established in Section 90-395 have been met by the applicant for a variance.
- That the applicant has demonstrated a "good neighbor policy" by contacting or attempting to contact all noticed property owners who have objected to the variance application, and by addressing the objections expressed by these neighbors. Please describe how you have addressed the "good neighbor policy."

REQUIRED SUBMITTALS: All of the following must be submitted in order to have a complete application. Please submit one paper copy and one electronic copy of all materials.

- ☑ Correct application fee. Check may be payable to "City of Key West."
- ☑ Notarized verification form signed by property owner or the authorized representative.
- ☑ Notarized authorization form signed by property owner, if applicant is not the owner.
- ☑ Copy of recorded warranty deed
- ☑ Property record card
- ☑ Site plan (plans MUST be signed and sealed by an Engineer or Architect)
- ☑ Floor plans



City of Key West Planning Department



Authorization Form

(Where Owner is a Business Entity)

Please complete this form if someone other than the owner is representing the property owner in this matter.

I, Vasantla	al Soni		as
Please P	Print Name of person with authority to execute a	locumer	nts on behalf of entity
Manag	ing Member	of	South Street Hospitality, LLC
Nan	me of office (President, Managing Member)	-	Name of owner from deed
authorize	Owen Trepanier/ Trepanier & Associates	s, Inc	
	Please Print Nan	ne of Re	presentative
to be the re	presentative for this application and act on	my/our	behalf before the City of Key West.
	Signature of person with authority to execu	ite docu	ments on behalf on entity owner
Vasant Name of A	and sworn to (or affirmed) before me on the fall son in the fa		aDriverLiansas identification.
Lisa	ary's Signature and Seal Month of the LISA M. MCCARTHY Notary Public - State of Florida My Comm. Expires Jun 27, 2015 Commission # EE 106776 Impostion North Decoupt National Notary Assn.		

City of Key West Planning Department



Authorization Form

(Where Owner is a Business Entity)

Please complete this form if someone other than the owner is representing the property owner in this matter.

I, Hansa Soni

as

I, Hansa S	oni		as
Please Pr	rint Name of person with authority to execute o	documer	nts on behalf of entity
Managi	ng Member	of	South Street Hospitality, LLC
Nan	ne of office (President, Managing Member)		Name of owner from deed
authorize	Owen Trepanier/ Trepanier & Associates	s, Inc	
_	Please Print Nat	ne of Re	presentative
to be the rep	Signature of person with authority to execu		
Subscribed a	and sworn to (or affirmed) before me on th	is Ap	12014 by date
Hansa Soi	ni .		
Name of A	Authorized Representative		
He She is pe	ersonally known to me or has presented <u>H</u>	orida	Driverhicense as identification.

Notary's Signature and Seal


Am of Acknowledger typed, privated of stamped Lisa M. McCart Hor stamped

Notary Public - State of Florida

My Comm. Expires Jun 27, 2015

Commission # EE 106776

Padded Through Matternal Notary Asso.




City of Key West Planning Department



Verification Form

(Where Authorized Representative is an entity)

I, Owen repartet my capacity as	President
(print name)	(print position; president, managing member)
of Trepanier & Associa	Lac Tac
(print name of entity serving as Auth	Parizad Representative)
(print name of entity serving as Auth	orizea Representative)
being duly sworn, depose and say that I am the Authorhe deed), for the following property identified as the su	
716-718 Sout	bject property
All of the answers to the above questions, drawings, pla application, are true and correct to the best of my kn Planning Department relies on any representation her action or approval based on said representation shall be	owledge and belief. In the event the City or the rein which proves to be untrue or incorrect, any
Signature of Authorized Representative	
Signature of Authorized Representative	(1) 1 2011
Subscribed and sworn to (or affirmed) before me on this	s (Apr. 2014 by
Dulen J. Trenmore	date
Owen J. Trepanier. Name of Authorized Representative	
And of Manorized Representative	
He She is personally known to me or has presented	as identification.
Fichael Full Notary's Signature and Seal	RICHARD PUENTE
Richard Poents	Commission # FF 067969 Expires March 2, 2018 Bonded Thru Troy Fain Insurance 800-385-7019
Name of Acknowledger typed, printed or stamped	27.
FF 067969	
Commission Number, if any	



42 901,000 W

Doc# 1956035 10/31/2013 1:58PN Filed & Recorded in Official Records of MONROE COUNTY AMY HEAVILIN

Prepared by and return to: Susan Mary Cardenas Attorney at Law Stones & Cardenas 221 Simonton Street Key West, FL 33040 305-294-0252

10/31/2013 1:58PM DEED DOC STAMP CL: Krys

\$20,300.00

File Number: 13-278-Ganton

[Space Above This Line For Recording Data]

Doc# 1956035 Bk# 2656 Pg# 1908

Warranty Deed

This Warranty Deed made this 31st day of October, 2013 between Denise Ganton, a married woman whose post office address is 2140 Robinson Road, Jackson, MI 49203, grantor, and South Street Hospitality, LLC, a Florida limited liability company whose post office address is 830 Truman Avenue, Key West, FL 33040, grantee:

(Whenever used herein the terms "grantor" and "grantee" include all the parties to this instrument and the heirs, legal representatives, and assigns of individuals, and the successors and assigns of corporations, trusts and trustees)

Witnesseth, that said grantor, for and in consideration of the sum of TEN AND NO/100 DOLLARS (\$10.00) and other good and valuable considerations to said grantor in hand paid by said grantee, the receipt whereof is hereby acknowledged, has granted, bargained, and sold to the said grantee, and grantee's heirs and assigns forever, the following described land, situate, lying and being in Monroe County, Florida to-wit:

Lots 1 and 2, of Square 15, Tract 17, as per plat recorded in Plat Book 1, Page 69, of the Public Records of Monroe County, Florida, platted by the Key West Investment Company, which said property was formerly known as: On the Island of Key West, and known on William A. Whitehead's Map of said Island, delineated in February A.D. 1829 as Part of Lot 4, of Tract 17, but better described as Lots 10 and 11, according to PIERCE and WHITE'S DIAGRAM of said Lot 4, Tract 17, recorded in Book N of Deeds, on Page 613, Monroe County, Florida Records. Said property is more particularly described as follows:

Commencing at the Southernmost corner of the Intersection of South and William Streets; thence proceed along South Street in a Southwesterly direction 100 feet; thence at right angles proceed in a Southeasterly direction 104 feet; thence at right angles proceed in a Northeasterly direction 100 feet to the Westerly line of William street; thence proceed at right angles in a Northwesterly direction along William Street 104 feet to the Place of Beginning.

AND

A parcel of land on the Island of Key West, said parcel being the NE'ly 32.15 feet of Lot 3 in Block 15 of Key West Investment Co's Subdivision as recorded in Plat Book 1 at Page 69 of the Public Records of Monroe County, Florida; and said parcel being more particularly described as follows:

COMMENCE at the intersection of the SW'ly right-of-way line (ROWL) of William Street with the SE'ly ROWL of South Street and run thence SW'ly along the ROWL of the said South Street for a distance of 100.00 feet to the Point of Beginning the parcel of land being described herein, thence continue SW'ly along the SE'ly ROWL of the said South Street for a distance of 32.15 feet; thence SE'ly and at right angles for a distance of 104.00 feet; thence NE'ly and at right angles for a distance of 32.15 feet; thence NW'ly and at right angles for a distance of 104.00 feet back to the Point of Beginning.

Parcel Identification Number: 00037880-000100 / 00036870-000000

Subject to taxes for 2013 and subsequent years; covenants, conditions, restrictions, easements, reservations and limitations of record, if any.

THE PROPERTY CONVEYED HEREIN IS NEITHER THE DOMICILE NOR THE HOMESTEAD OF THE GRANTOR HEREIN, NOR GRANTOR'S SPOUSE, NOR ANY OF GRANTOR'S IMMEDIATE HOUSEHOLD, AS DEFINED BY THE LAWS OF THE STATE OF FLORIDA. GRANTOR RESIDES AT THE ADDRESS SHOWN ABOVE.

Together with all the tenements, hereditaments and appurtenances thereto belonging or in anywise appertaining.

To Have and to Hold, the same in fee simple forever.

And the grantor hereby covenants with said grantee that the grantor is lawfully seized of said land in fee simple; that the grantor has good right and lawful authority to sell and convey said land; that the grantor hereby fully warrants the title to said land and will defend the same against the lawful claims of all persons whomsoever; and that said land is free of all encumbrances, except taxes accruing subsequent to December 31, 2012.

In Witness Whereof, grantor has hereunto set grantor's hand and seal the day and year first above written.

Signed, sealed and delivered in our presence:	
Witness Name: AMELIA Geindall	Denise Ganton (Seal)
a. Stail.	Denise Gamon
Witness Name: JON A. NOWINSKI	Doc# 1956035 Bk# 2656 Pg# 1909
State of Muhican County of AcYs	
The foregoing instrument was acknowledged before me this personally known or [X] has produced a driver's license as iden	day of October, 2013 by Denise Ganton, who is ntification.
[Notary Seal]	Notary Public Printed Name: Quel Fisher
	My Commission Expires: 11 8 3019
Notary Public Action No. 8, 2010	

MONROE COUNTY OFFICIAL RECORDS


EXHIBIT A

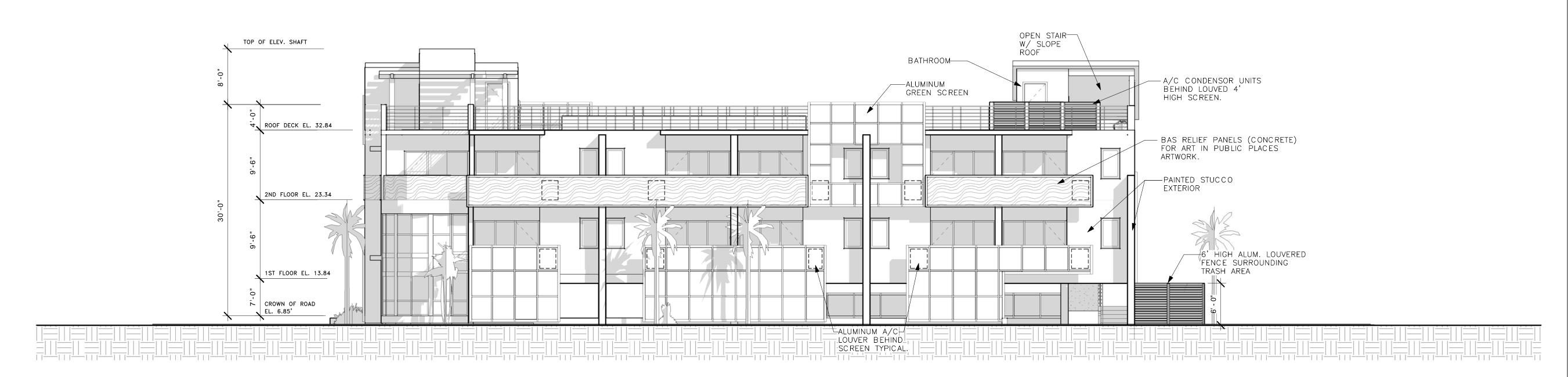
On the Island of Key West, and known as a part Lot One (1) and Two (2), of Square Fifteen (15), Tract Seventeen (17), as per plat recorded in Plat Book One (1), Page Sixty Nine (69) of the public records of Monroe County, Florida. COMMENCE at the intersection of the SW'ly right of way line of William Street with the SE'ly right of way line of South Street and run thence SE'ly along the SW'ly right of way line of the said William Street for a distance of 10.00 feet to the Point of Beginning; thence continue SE'ly along the SW'ly right of way line of the said Williams Street for a distance of 25.00 feet; thence at right angles in a NE'ly direction for a distance of 16.00 feet; thence at right angles in a NW'ly direction for a distance of 25.00 feet; thence at right angles in a SW'ly direction for a distance of 16.00 feet back to the Point of Beginning.

EXHIBIT B

On the Island of Key West, and known as a part Lot One (1) and Two (2), of Square Fifteen (15), Tract Seventeen (17), as per plat recorded in Plat Book One (1), Page Sixty Nine (69) of the public records of Monroe County, Florida. COMMENCE at the intersection of the SW'ly right of way line of William Street with the SE'ly right of way line of South Street and run thence SE'ly along the SW'ly right of way line of the said William Street for a distance of 10.00 feet to the Point of Beginning; thence continue SE'ly along the SW'ly right of way line of the said Williams Street for a distance of 25.00 feet; thence at right angles in a SW'ly direction for a distance of 1.00 feet; thence at right angles in a NE'ly direction for a distance of 1.00 feet back to the Point of Beginning.

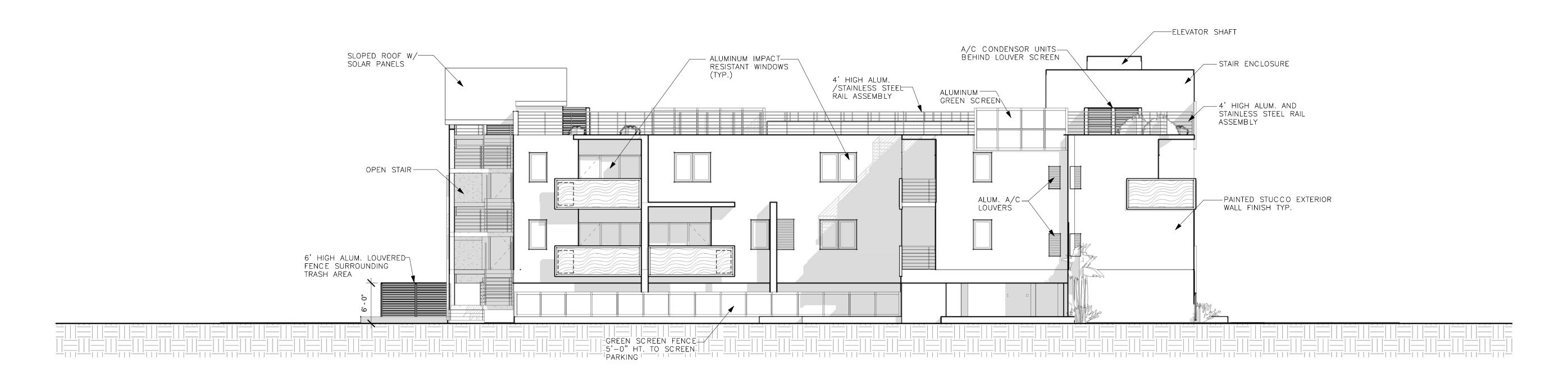
MONROE COUNTY OFFICIAL RECORDS





NORTH WEST ELEVATION-SOUTH ST. SIDE

1/8" = 1'-0"



SOUTH EAST ELEVATION - GARDEN SIDE

1/8" = 1'-0"

WILLIAM P. HORN ARCHITECT , P.A.

915 EATON ST. KEY WEST,

FLORIDA 33040

TEL. (305) 296-8302 FAX (305) 296-1033

LICENSE NO. AA 0003040

TWO OCEAN INN 716-718 SOUTH STEET

THESE DRAWINGS MAY NOT BE REPRODUCED WITHOUT WRITTEN AUTHORIZATION BY WILLIAM P. HORN

SLAL

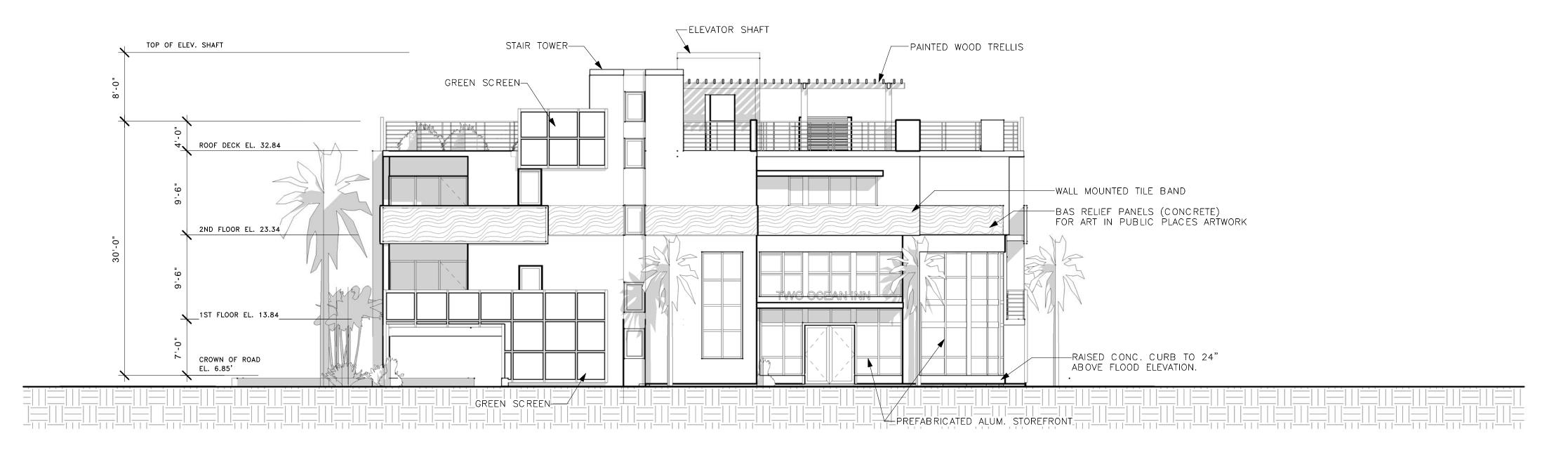
<u>DATE</u> 3-21-14 DRC

5-12-14 PL. BD. 8-25-14 HARC

REVISIONS

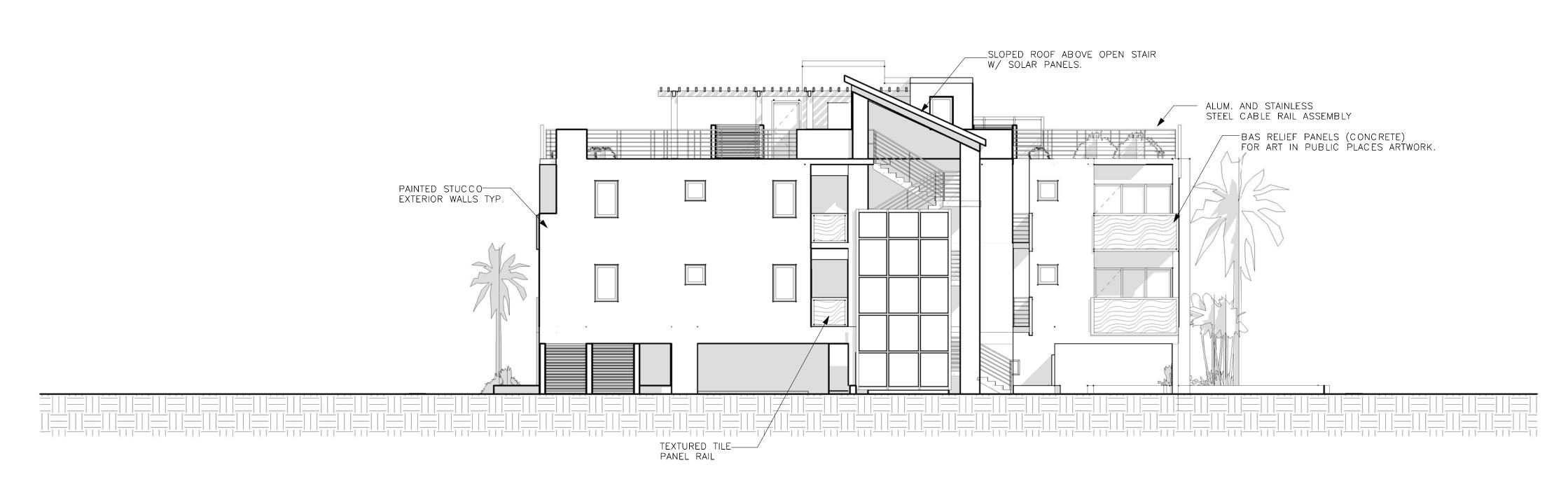
DRAWN BY

PROJECT NUMBER



NORTH EAST ELEVATION -WILLIAM ST. SIDE

1/8" = 1'-0"



SOUTH WEST ELEVATION

1/8" = 1'-0"

WILLIAM P. HORN ARCHITECT, P.A.

915 EATON ST. KEY WEST,

FLORIDA 33040

TEL. (305) 296-8302 FAX (305) 296-1033

LICENSE NO. AA 0003040

TWO OCEAN INN 716-718 SOUTH STEET

THESE DRAWINGS MAY NOT BE REPRODUCED WITHOUT WRITTEN AUTHORIZATION BY WILLIAM P. HORN

SEAL

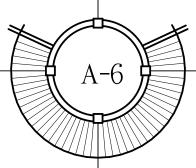
<u>DATE</u> 3-21-14 DRC 5-12-14 PL. BD.

REVISIONS

8-25-14 HARC

DRAWN BY

PROJECT NUMBER

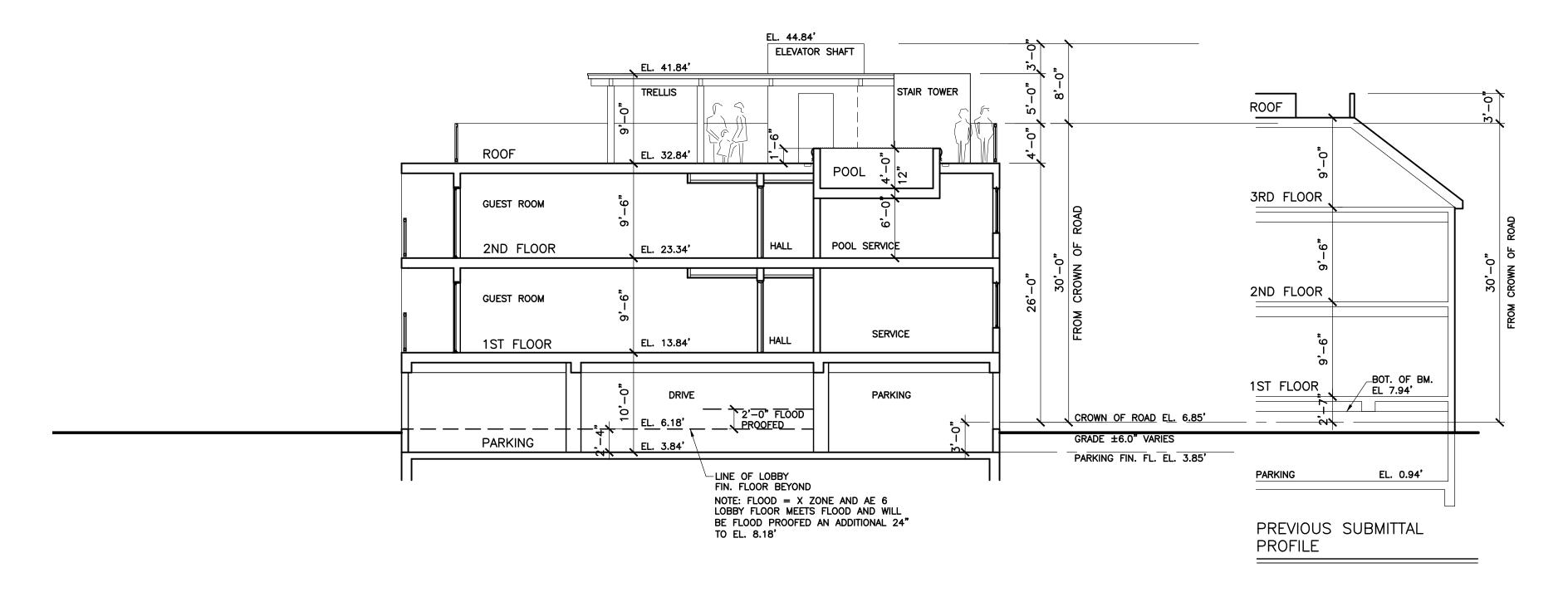


WILLIAM P. HORN ARCHITECT , P.A.

915 EATON ST.
KEY WEST,
FLORIDA
33040

TEL. (305) 296-8302 FAX (305) 296-1033

LICENSE NO. AA 0003040



TWO OCEAN INN - 716, 718 SOUTH STREET

CONCEPTUAL SECTION

SCALE: 1/8"=1'-0"

TWO OCEAN INN 716-718 SOUTH STREET KEY WEST, FL.

SEAL

THESE DRAWINGS MAY NOT BE REPRODUCED WITHOUT WRITTEN AUTHORIZATION BY WILLIAM P. HORN

3-21-14 DRC 5-12-14 PL. BD.

REVISIONS

DRAWN BY
OE
FH

PROJECT NUMBER

A-7


KEY WEST, FLORIDA

















DRC Minutes/Comments

Development Review Committee Minutes April 24, 2014 FINAL

7. Height Variance – 716-718 South Street - (RE # 00036870-000000; AK # 1037681) – A request for variance to maximum height in order to accommodate non-habitable hardware and utility structures as part of the reconstruction of 17 transient residential dwelling units on property located within the Historic Residential / Office (HRO) Zoning District pursuant to Sections 90-395, 122-930(3) and 122-1149 of the Land Development Regulations of the Code of Ordinances of the City of Key West, Florida.

Mr. Bond gave members an overview of the height variance request.

The applicant, William Horn, Architect, gave members an overview of the height variance request.

DRC Member Comments:

ART IN PUBLIC PLACES:

No comments.

BUILDING OFFICIAL:

No comments

POLICE DEPARTMENT:

No comments.

HARC PLANNER:

Ms. Torregrosa stated that the application needs original plans. She disclosed that she met with the applicants.

PLANNING DIRECTOR:

No comments

ENGINEERING:

Ms. Ignaffo asked to please indicate how roof drains will be connected to stormwater management system and indicate how garage pump will operate, considering the depth of the water table in the exfiltration trench catch basin. Please estimate the volume of trash and recycle material to be produced for this proposed project, and provide dimensions for the quantity of solid waste material to be produced. Ensure trash and recycling area will be sufficient to meet the demands of this proposed development. Please show the clear zone sight distance at the intersection of South Street and William Street, noting unobstructed cross visibility shall be between 30 inches and six feet above the sidewalk grade.

TRANSPORTATION:

Mr. Whitaker stated that Key West transit will be able to travel safely during construction.

FIRE DEPARTMENT:

Mr. Barroso needs more information regarding the life safety plan.

URBAN FORESTRY MANAGER:

See major development plan comments.

KEYS ENERGY:



UTILITY BOARD OF THE CITY OF KEY WEST

April 23, 2014

Mr. Don Craig City of Key West PO Box 1409 Key West, Florida 33040

RE: DEVELOPMENT REVIEW COMMITTEE

KEYS ENERGY SERVICES COMMENTS MEETING OF April 24, 2014

Dear Mr. Don Craig:

Keys Energy Services (KEYS) received the Development Review Committee Agenda for April 24, 2014. KEYS has reviewed the items that will be discussed at the City's Development Review Committee meeting.

Below are KEYS' comments:

1. LOCATION: 1112 Sou

1112 Southard Street - Variance

COMMENT: KEYS has no objections to the variance request, however the

customer will need to get in contact with KEYS about upgrading their

riser to avoid possible code violations.

LOCATION:

1404 Olivia Street - Variance

COMMENT:

KEYS has no objections to the variance request.

LOCATION:

808 Olivia Street - Variance

COMMENT:

KEYS has no objections to the variance request.

4. LOCATION:

900 Packer Street - Variance

COMMENT:

KEYS has no objections to the variance request.

LOCATION:

500 Duval Street - Variance

COMMENT:

KEYS has no objections to the variance request.

6. LOCATION:

716-718 South Street – Major Development Plan

COMMENT:

KEYS has no objections to the major development plan. KEYS recommends the installation of underground high voltage distribution facilities to a pad mount transformer. KEYS will need a full set of plans and a completed project review form. Applicant is to coordinate with KEYS about the location of underground facilities

and other requirements.

7. LOCATION: COMMENT:

716-718 South Street – Height Variance

KEYS has no objections to the height variance request.

8. LOCATION: 2323 Staples Avenue – Variance

COMMENT: KEYS has no objections to the variance request.

LOCATION: 1516 Dennis Street – Transient License Transfer
 COMMENT: KEYS has no objections to transient license transfer.

Thank you for giving KEYS the opportunity to participate in the City's review process. If you have any questions, please call me at 295.1055.

Sincerely,

Matthew Alfonso

Supervisor of Engineering

Matthew.Alfonso@KeysEnergy.com

atthew & your

MA/mpd

Copied via electronic mail:

L. Tejeda, General Manager & CEO

J. Wetzler, Asst. General Manager & CFO

D. Finigan, Director of Engineering & Control

A. Tejeda, Director of Customer Services

File: PLI-132



THE CITY OF KEY WEST

Post Office Box 1409 Key West, FL 33041-1409 (305) 809-3700

Engineering Services Comments Development Review Committee April 24, 2014

2323 Staples Avenue
Detached Habitable Space Variance
No comments.

1112 Southard Street

Rear and Side-yard Setback Variance

Direct roof gutter downspouts back onto property.

Solid waste and recycle storage area shall be provided and/or maintained.

1404 Olivia Street

Impervious Surface, Rear and Side-yard Setback Variance

Direct roof gutter downspouts back into swale.

808 Olivia Street

Impervious Surface Variance

Install and direct roof gutter downspouts back onto property.

900 Packer Street

Impervious Surface, Front and Side-yard Setback Variance

- 1. Property record card lists two addresses for this property; 846 Olivia Street and 900 Packer Street. Pursuant to Sec. 66-87, business tax is required for rental property. Please contact the Building Department to make an appointment to confirm second unit has been removed.
- 2. Pursuant to Sec. 108-452, clear zone sight distances at the intersection of right-of-ways shall be measured 30ft along each property line. Existing landscaping, located in the Packer Street right-of-way conflicts with Sec. 108-452.

500 Duval Street Side-yard Setback Variance

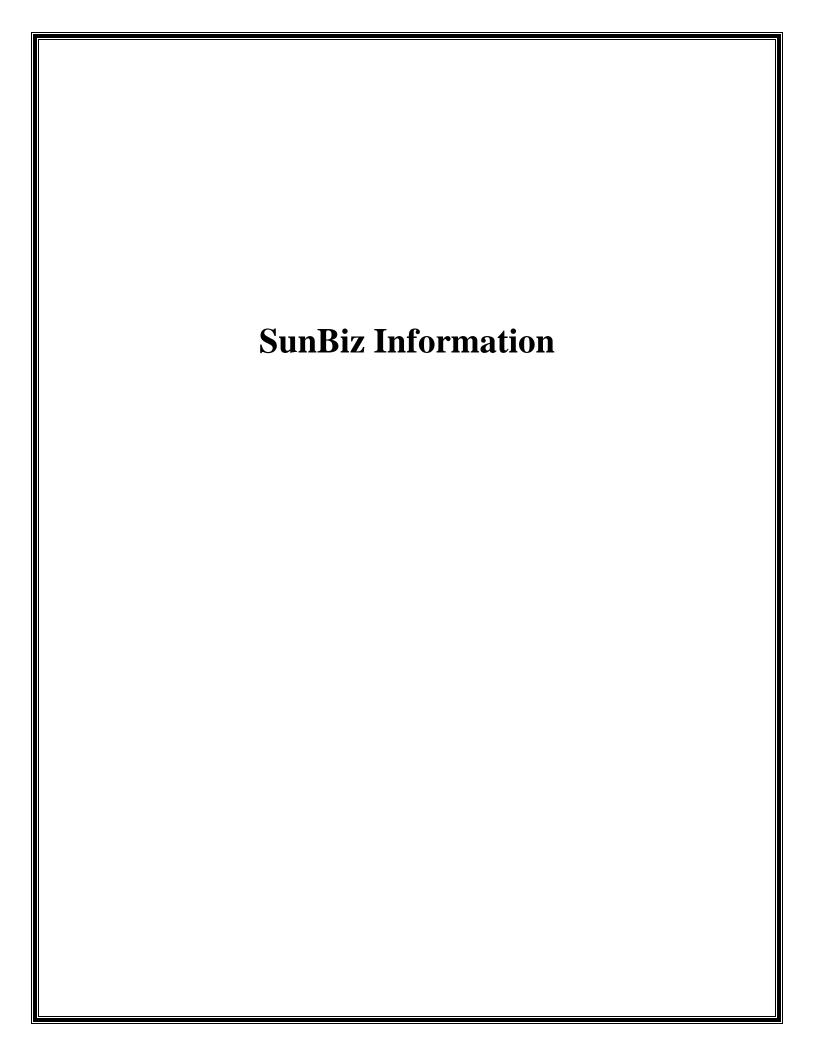
No comments.

716-718 South Street

Major Development Plan and Maximum Height Variance

- 1. Please indicate how roof drains will be connected to stormwater management system.
- 2. Please indicate how garage pump will operate, considering the depth of the water table in the exfiltration trench catchbasin.
- 3. Please estimate the volume of trash and recycle material to be produced for this proposed project, and provide dimensions for the quantity of solid waste material to be produced. Ensure trash and recycling area will be sufficient to meet the demands of this proposed development.
- 4. Please show the clear zone sight distance at the intersection of South Street and William Street, noting unobstructed cross visibility shall be between 30 inches and six feet above the sidewalk grade.

1516 Dennis Street to 1124 Duval Street Transient License Transfer rev. 04.10.2014 No comments.



Page 1 of 2 Detail by Entity Name

FLORIDA DEPARTMENT OF STATE Division of Corporations



Detail by Entity Name

Florida Limited Liability Company

SOUTH STREET HOSPITALITY, LLC.

Filing Information

Document Number L13000124834 FEI/EIN Number 46-3579496 Date Filed 09/04/2013

State FL

Status **ACTIVE**

Principal Address

830 TRUMAN AVENUE KEY WEST, FL 33040

Mailing Address

830 TRUMAN AVENUE KEY WEST, FL 33040

Registered Agent Name & Address

SONI, VASANTLAL 1301 ASHBY STREET KEY WEST, FL 33040

Authorized Person(s) Detail

Name & Address

Title MGRM

SONI, VASANTLAL 1301 ASHBY STREET KEY WEST, FL 33040

Title MGRM

SONI, HANSA 1301 ASHBY STREET KEY WEST, FL 33040

Annual Reports

Report Year Filed Date 2014 02/01/2014 Detail by Entity Name Page 2 of 2

Document Images

02/01/2014 -- ANNUAL REPORT

View image in PDF format

09/04/2013 -- Florida Limited Liability

View image in PDF format

 $\underline{\texttt{Frs}\,|\,\texttt{ulj}\,\texttt{kw}}\texttt{L}\,\,\#\texttt{dqg}\#\underline{\texttt{Sulydf}\,|\,\#\texttt{Srdf}\, \texttt{lhv}}$

Vwdwh#ri#Iarulgd/#Ghsduwphqw#ri#Vwdwh

Property Appraiser Record Card



Key West (305) 292-3420 Marathon (305) 289-2550 Plantation Key (305) 852-7130

Property Record Card -

Website tested on IE8, IE9, & Firefox. Requires Adobe Flash 10.3 or higher

Maps are now launching the new map application version.

Alternate Key: 1037681 Parcel ID: 00036870-000000

Ownership Details

Mailing Address:

SOUTH STREET HOSPITALITY LLC 830 TRUMAN AVE KEY WEST, FL 33040-6426

Property Details

PC Code: 39 - HOTELS, MOTELS

Millage Group: 10KW Affordable No Housing: Section-

Township- 05-68-25

Range:

Property 718 SOUTH ST KEY WEST Location:

Legal KW INVESTMENT CO SUB PB1-69 PT LT 3 SQR 15 TR 17 AND KW WHITE AND PIERCE DIAGRAM N-613 LOTS 10 & 11 SQR Description: 4 TR 17 OR53-405/06 OR171-294/95 OR471-633-634 OR655-249 OR746-171/72 OR752-1262/64 OR881-77 OR1007-699/700

OR1007-701/02 OR1121-759/60 OR1162-280/81 OR1410-1439/40 OR1663-707/08 OR2106-2411/13 OR2366-2352/58(RES NO

08-107) OR2656-1908/09

Click Map Image to open interactive viewer



Land Details

Land Use Code	Frontage	Depth	Land Area
100D - COMMERCIAL DRY			13,743.00 SF

Building Summary

Number of Buildings: 4 Number of Commercial Buildings: 4 Total Living Area: 7270 Year Built: 1948

Building 1 Details

Building TypeCondition AQuality Grade 350Effective Age 19Perimeter 134Depreciation % 23Year Built 1948Special Arch 0Grnd Floor Area 898Functional Obs 0Economic Obs 0

Inclusions:

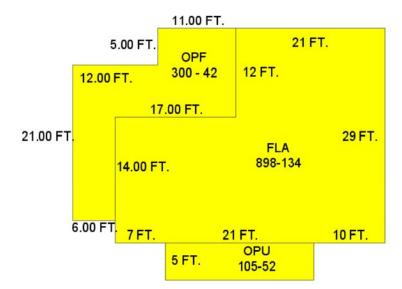
 Roof Type
 Roof Cover
 Foundation

 Heat 1
 Heat 2
 Bedrooms 0

 Heat Src 1
 Heat Src 2

Extra Features:

2 Fix Bath Vacuum 0 0 3 Fix Bath Garbage Disposal 0 4 Fix Bath Compactor 0 5 Fix Bath Security 0 6 Fix Bath 0 Intercom 0 7 Fix Bath 0 Fireplaces 0 Extra Fix Dishwasher 0



Nbr	Туре	Ext Wall	# Stories	Year Built	Attic A/C	Basement %	Finished Basement %	Area
1	OPU		1	1990				105
2	FLA		1	1990				898

3 <u>OPF</u> 1 1990	300
---------------------	-----

Section Nbr	Interior Finish Nbr	Type	Area %	Sprinkler	A/C
	4702	HOTEL/MOTEL C	100	N	N

Exterior Wall:

Interior Finish Nbr	Type	Area %
1263	C.B.S.	100

Building 2 Details

Building Type Condition A Quality Grade 350

Effective Age 19 Perimeter 184 Depreciation % 23

Year Built 1948 Special Arch 0 Grnd Floor Area 1,048

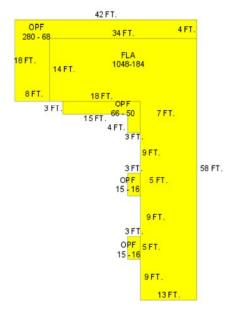
Functional Obs 0 Economic Obs 0

Inclusions:

Roof Type Roof Cover Foundation
Heat 1 Heat 2 Bedrooms 0
Heat Src 1 Heat Src 2

Extra Features:

2 Fix Bath 0 Vacuum 0 3 Fix Bath 0 Garbage Disposal 0 4 Fix Bath 0 Compactor 0 5 Fix Bath 0 Security 0 6 Fix Bath Intercom 0 7 Fix Bath 0 Fireplaces 0 Dishwasher 0 Extra Fix 12



Nbr	Туре	Ext Wall	# Stories	Year Built	Attic A/C	Basement %	Finished Basement %	Area
1	FLA		1	1990				1,048
2	OPF		1	1990				280

3	OPF	1	1990	66
4	OPF	1	1990	15
5	OPF	1	1990	15

Section Nbr	Interior Finish Nbr	Type	Area %	Sprinkler	A/C
	4704	HOTEL/MOTEL C	100	N	N

Exterior Wall:

Interior Finish Nbr	Туре	Area %
1264	C.B.S.	100

Building 3 Details

Building Type
Effective Age 19
Year Built 1948
Functional Obs 0

Condition A Perimeter 240 Special Arch 0 Economic Obs 0 Quality Grade 350 Depreciation % 23 Grnd Floor Area 2,304

Inclusions:


Roof Type Heat 1 Heat Src 1 Roof Cover Heat 2 Heat Src 2 Foundation Bedrooms 0

Extra Features:



Garbage Disposal 0
Compactor 0
Security 0
Intercom 0
Fireplaces 0
Dishwasher 0

Vacuum 0



ĺ	Nbr	Туре	Ext Wall	# Stories	Year Built	Attic A/C	Basement %	Finished Basement %	Area

1	OPF	1	1990	445
2	FLA	1	1990	2,304
3	OPF	1	1990	480
4	SBF	1	1990	180

Section Nbr	Interior Finish Nbr	Туре	Area %	Sprinkler	A/C
	4707	HOTEL/MOTEL C	100	N	N

Exterior Wall:

Interior Finish Nbr	Туре	Area %
1265	C.B.S.	100

Building 4 Details	Buil	ding	4 D	etails
---------------------------	------	------	-----	--------

Building Type Condition A **Quality Grade 350** Effective Age 19 Perimeter 376 **Depreciation % 23** Year Built 1963 Special Arch 0 Grnd Floor Area 3,020

Functional Obs 0 Economic Obs 0

Inclusions:

Roof Type Roof Cover Foundation Heat 1 Heat 2 Bedrooms 0 Heat Src 1 Heat Src 2

Extra Features:

2 Fix Bath 0 Vacuum 0 Garbage Disposal 0 3 Fix Bath 0 4 Fix Bath 0 Compactor 0 5 Fix Bath 0 Security 0 6 Fix Bath 0 Intercom 0 7 Fix Bath Fireplaces 0 Dishwasher 0

Extra Fix 24

Nbr	Type	Ext Wall	# Stories	Year Built	Attic A/C	Basement %	Finished Basement %	Area
0	FLA		1	1963				1,458
0	FLA		1	1963				1,562
0	OUF		1	1963				55
0	OUF		1	1963				280
0	OUF		1	1963				128
0	SBF		1	1963				100

Section Nbr	Interior Finish Nbr	Туре	Area %	Sprinkler	A/C
		HOTEL/MOTEL B	100	N	Υ
		HOTEL/MOTEL B	100	N	Υ

Exterior Wall:

Interior Finish Nbr	Туре	Area %
	C.B.S.	50
	CUSTOM	50

Misc Improvement Details

Nbr	Туре	# Units	Length	Width	Year Built	Roll Year	Grade	Life
1	FN2:FENCES	222 SF	37	6	1988	1989	2	30
2	AC2:WALL AIR COND	6 UT	0	0	1983	1984	1	20
3	UB3:LC UTIL BLDG	20 SF	5	4	1981	1982	1	30

Appraiser Notes

 ${\tt OR2366-2352/2358(RES\ NO\ 08-107)\ EASEMENT\ FOR\ ADA\ ACCESSIBLE\ PARKING\ SPACE\ ON\ CITY\ OF\ KEY\ WEST'S\ RIGHT\ OF\ WAY}$

BLDG #3 HAS THE OFFICE AND IS LEFT OF #1

2004-07-27-ASKING \$4,500,000 FROM THE KW CITIZEN FOR MOTEL & YOUTH HOSTEL AND 21 TRANSIENT LICENSES. FOUR BUILDS TOTAL 7300SF ON A 13,744SF CORNER LOT.-SKI

BLDG #1 IS RIGHT OF OFFICE

AK 8785682 (RE 00037880-000100) IS NOW COMBINED WITH THIS PARCEL DONE FOR ASSESSMENT PURPOSES, COMPLETED FOR THE 2014 TAX ROLL. (1/16/2014 SCJ)

BLDG #2 IS DIRECTLY BEHIND #1

Building Permits

Bldg	Number	Date Issued	Date Completed	Amount	Description	Notes
	E950172	01/01/1995	09/01/1995	800		MINIMUM ELECTRIC
	E950983	03/01/1995	09/01/1995	1,000		LIGHT FIXTURES
	9604076	10/01/1996	12/01/1996	3,600		ROOF
	03-4068	12/02/2003	12/31/2003	2,000		ELECTRICAL UPGRADE
	04-0217	01/29/2004	10/22/2004	5,500		200 AMP + POLE

Parcel Value History

Certified Roll Values.

View Taxes for this Parcel.

Roll Year	Total Bldg Value	Total Misc Improvement Value	Total Land Value	Total Just (Market) Value	Total Assessed Value	School Exempt Value	School Taxable Value
2014	915,397	1,307	714,250	2,169,956	2,169,956	0	2,169,956
2013	512,423	1,307	636,513	1,906,050	1,906,050	0	1,906,050
2012	512,423	1,307	636,513	2,131,469	1,797,791	0	2,131,469
2011	539,042	1,307	1,094,007	1,634,356	1,634,356	0	1,634,356
2010	539,042	1,307	1,144,000	1,684,349	1,684,349	0	1,684,349
2009	565,662	1,307	1,344,200	1,911,169	1,911,169	0	1,911,169
2008	565,662	1,307	1,768,000	1,849,601	1,849,601	0	1,849,601
2007	454,566	1,307	1,768,000	1,849,601	1,849,601	0	1,849,601
2006	465,262	1,330	936,000	1,644,879	1,644,879	0	1,644,879
2005	465,262	1,361	676,000	1,424,913	1,424,913	0	1,424,913
2004	464,309	1,385	520,000	1,424,913	1,424,913	0	1,424,913
2003	464,309	1,408	228,800	1,424,913	1,424,913	0	1,424,913
2002	464,309	1,439	228,800	1,357,060	1,357,060	0	1,357,060
2001	464,309	1,462	228,800	1,357,060	1,357,060	0	1,357,060
2000	464,309	1,162	215,800	1,357,060	1,357,060	0	1,357,060
1999	501,193	1,176	215,800	952,262	952,262	0	952,262
1998	334,130	1,186	215,800	791,173	791,173	0	791,173
1997	334,130	1,196	195,000	650,058	650,058	0	650,058
1996	246,801	1,210	195,000	605,196	605,196	0	605,196
1995	246,801	1,340	195,000	605,196	605,196	0	605,196
1994	246,801	1,470	195,000	601,354	601,354	0	601,354
1993	246,801	1,603	195,000	631,074	631,074	0	631,074
1992	246,801	1,734	195,000	631,074	631,074	0	631,074
1991	246,801	1,864	195,000	631,074	631,074	0	631,074
1990	213,396	0	158,600	631,074	631,074	0	631,074
1989	213,396	0	156,000	631,074	631,074	0	631,074
1988	64,754	0	65,000	129,754	129,754	0	129,754
1987	63,650	0	42,307	105,957	105,957	0	105,957
1986	63,598	0	40,435	104,033	104,033	0	104,033
1985	62,281	0	23,660	85,941	85,941	0	85,941
1984	61,153	0	23,660	84,813	84,813	0	84,813
1983	61,153	0	23,660	84,813	84,813	0	84,813
1982	57,321	0	22,932	80,253	80,253	0	80,253

Parcel Sales History

NOTE: Sales do not generally show up in our computer system until about two to three months after the date of sale. If a recent sale does not show up in this list, please allow more time for the sale record to be processed. Thank you for your patience and understanding.

Sale Date	Official Records Book/Page	Price	Instrument	Qualification
10/29/2013	2656 / 1908	2,900,000	WD	02
4/21/2005	2106 / 2411	4,190,000	WD	<u>M</u>
11/20/2000	1663 / 0707	452,900	WD	M
2/1/1990	1121 / 759	655,000	WD	Q
3/1/1987	1007 / 701	275,000	WD	<u>M</u>
5/1/1983	881 / 77	180,000	WD	M

This page has been visited 258,537 times.

Monroe County Monroe County Property Appraiser Scott P. Russell, CFA P.O. Box 1176 Key West, FL 33041-1176