

Historic Architectural Review Commission Staff Report for Item 13b

To: Chairman Bryan Green and Historic Architectural Review

Commission Members

From: Enid Torregrosa, MSHP

Historic Preservation Planner

Meeting Date: February 23, 2016

Applicant: Michael B. Ingram, Architect

Application Number: H16-01-0164

Address: #504 Angela Street

Description of Work:

Partial demolition of first floor front wall.

Building Facts:

The building is question is a non-contributing resource. The building, built in 1954, is a two-story concrete block structure. Built as a commercial facility, the building historically has been a showroom and a warehouse. The front façade of the building has changed drastically from its original design, including the addition of a canopy. The circa 1965 photograph depicts a first floor main façade with full glass storefronts with a central entry door. Interestingly the 1962 Sanborn map states on the building "roof of steel joists and curtain walls".

The Planning Board will consider an application for conditional use for a bar. For this request, the applicant wants the commission also to consider the building for retail use. The design for the canopy and signage is not included on this application because part of it is located over city's right-of-way, which requires an easement from the City Commission.

Ordinances Cited in Review:

• Ordinance for demolition of non-historic and non-contributing building or structure, Sections 102-217 (2) and Section 102-218 (b) 1 through 4.

Staff Analysis

The proposed design includes the demolition of non-historic infill to a historic wall in order to accommodate new full glass panels towards the left side of the façade. The plan also includes the demolition of portion of the entryway in order to create an alcove as the new entrance to the building. The actual façade has been infilled with concrete block in order to change the configuration of the original fenestrations; therefore, the proposed demolition is for a non-historic portion of the façade.

Consistency with Cited Ordinances

Section 102-218 (b) requires the following criteria when reviewing demolitions: The historic architectural review commission shall not issue permits that would result in:

- (1) Removing buildings or structures that are important in defining the overall historic character of a district or neighborhood so that the character is diminished;
 - It is staff's opinion that the removal of portion of the front facade will not jeopardize the historic character of the neighborhood.
- (2) Removing historic buildings or structures and thus destroying the historic relationship between buildings or structures and open space;
 - The proposed demolition includes just partial demolition of the facade.
- (3) Removing an historic building or structure in a complex; or removing a building facade; or removing a significant later addition that is important in defining the historic character of a site or the surrounding district or neighborhood.
 - The actual façade configuration is not the original one nor it defines any historic character of the site to which is located.
- (4) Removing buildings or structures that would otherwise qualify as contributing, as set forth in section 102-62(3).
 - It is staff's opinion that the existing façade configuration cannot qualify to be a contributing to the building in a near future.

It is staff's opinion that the Commission can consider the proposed demolition since it complies with the cited Land Development Regulations. If the request is approved this review will be the only public meeting required for this action.

APPLICATION

COMBINATION APPLICATION: FLOODPLAIN, CONSTRUCTION AND HARC

\$50.00 APPLICATION FEE NON-REFUNDABLE



City of Key West

3140 FLAGLER AVENUE **KEY WEST, FLORIDA 33040**

Phone: 305.809.3956

HARC PERMIT NUMBER		BUILDING PER	WIT NUMBER	NITIAL & DATE	
FLOODPLAIN F	ERMIT			REVISION #	
FLOOD ZONE	PANEL#	ELEV. L. FL.	SUBSTANTIAL	IMPROVEMENT NO	%

W.W.	M.CHYOTKeywest-11.gov			YESNO%
ADDRESS OF PROPOSED PROJ	ECT: 504 ANGEL	A STREET		# OF UNITS
RE#OR ALTERNATE KEY:	00015720-0	000000		
NAME ON DEED: MEADOR	DEL & MICHAEL INGRAM	A / AS PERESUNATI	PHONE NUMBER	305.320.0211
OWNER'S MAILING ADDRESS:	1001 WHITEHEN	LO STREET # 101	EMAIL MBIN	NOPAMARCHITECT®
	KEY WEST, PH	OFIDA 3304		GMAIL COM
CONTRACTOR COMPANY NAME			PHONE NUMBER	
CONTRACTOR'S CONTACT PER	SON:		EMAIL	
ARCHITECT / ENGINEER'S NAME	MICHAEL INGRA	×M	PHONE NUMBER	
ARCHITECT / ENGINEER'S ADDR		D STREET # 101	EMAIL	
HARC: PROJECT LOCATED IN H	STORIC DISTRICT OR IS CONTRI	BUTING: YES XNO	(SEE PART C FO	R HARC APPLICATION.)
CONTRACT PRICE FOR PROJEC	T OR ESTIMATED TOTAL FOR MA	T'L., LABOR & PROFIT:	150.000	
FLORIDA STATUTE 837.06; WHOEVER KN			ENT TO MISLEAD A PL	
PERFORMANCE OF HIS OR HER OFFICIA				
PROJECT TYPE: ONE OR T\			_ NEWX REM	
	F USE / OCCUPANCY ADDI			
DEMOLITIO			_AFTER-THE-FA	СТ
DETAILED PROJECT DESCRIPTION	ON INCLUDING QUANTITIES, SQU	ARE FOOTAGE ETC.,	BUILDOUT	OF EXISTING SPACE
TO INCLUDE HON I	NTERIOR ROOMS, TOI	LETS, FEMODEL	OF EXIST	NO RETAIL
PAINTING OF EVETER				
GHADOWEST FENCIN	16, PAINT BUILDING	s & Fencing w	JHITE .	•
I'VE OBTAINED ALL NECESSARY APPROLOWNER PRINT NAME:	ALS FROM ASSOCIATIONS, GOV'T AGEN	ICIES AND OTHER PARTIES AS	APPLICABLE TO COM	PLETE THE DESCRIBED PROJECT:
MIKAPOR	DEL MAR LLC	QUALIFIER PRINT NAME:	MICHAEL	B. WERANI.
OWNER SIGNATURE:		QUALIFIER SIGNATURE:	Unchar	
Notary Signature as to owner:		Notary Signature as to qualif	ier:	O
STATE OF FLORIDA; COUNTY OF MONRO THISDAY OF		STATE OF FLORIDA; COUNTHISDAY	NTY OF MONROE, SWO	ORN TO AND SCRIBED BEFORE ME
Personally known or produced	as identification.	Personally known or produced		as identification.

PART B: SUPPLEMENTARY PROJECT DETAILS TO AVOID DELAYS / CALL-BACKS

PROPERTY STRUCTURES AFFECTED BY PROJECT	: MAIN STRUCTURE ACCES	SORY STRUCTURE SITE
	RAGE / CARPORT DECK FENCE	
	6 FT. SOLID 6 FT. / TOP 2 FT. 50% O	
POOLS: INGROUND ABOVE	GROUND SPA / HOT TUB PRIV	ATE PUBLIC
PUBLIC POOLS REQUIRE BD. OF HEALTH LICE	NSE APPLICATION AT TIME OF CITY APPLICATION NSE PRIOR TO RECEIVING THE CITY CERTIFICATE	
	ERTEAR-OFFREPAIRXAV	
	PLT. SHGLS METAL SHGLS B	
FLORIDA ACCESSIBILITY CODE: 20	0% OF PROJECT FUNDS INVESTED IN AC	CESSIDII ITV EEATI DES
	# OF DOUBLE FACE REPLACE	
POLE WALL	PROJECTING AWNING HA	ANGING WINDOW
SQ. FT. OF EACH SIGN FA		
SUBCONTRACTORS / SPECIALTY CONTRACTORS S	UPPLEMENTARY INFORMATION:	
	COMMERCIAL EXH. HOOD INT	AKE / EXH. FANS I PG TANKS
	STEM AIR HANDLER CONDEN	
	RECEPTACLES HOOK-UP EQUIP	
	UNDERGROUND 1 PHASE	
	TERAL PER BLDG INGROUND GREA	
	WOMEN'S UNISEX ACCES	
PART C: HARC APPLICATI	ON FOR A CERTIFICATE OF A	APPROPRIATENESS
APPLICATION FEES: PAINTING SINGLE FAMILY:		
PLEASE ATTACH APPROPRIATE VARIANCES / RESOL		
ATTENTION: NO BUILDING PERMITS WILL BE ISSUED		ON THEE OCIMINIOSION.
PLEASE SEND ELECTRONIC SUBMISSIONS TO: hard		
INDICATE TYPE OF CERTIFICATE. OF APPROPRIATE	NESS:GENERALDEMOLITION _	SIGNPAINTINGOTHER
ADDITIONAL INFORMATION:		
PROJECT SPECIFICATIONS: PLEASE PROVIDE PHOTO	OS OF EXISTING C ONDITIONS , PLANS, PI	RODUCT SAMPLES, TECHNICAL DATA
JARCHITECTURAL FEATURES TO BE ALTERED:		PROPOSED MATERIAL:
	CO III A CO III	GLASS W/ALUM FRAMES
CANOTI O PROBLEM		GLAGS-CLEAR
CONCRETE BLOCKISTIVICO & STOPEFFONT	E ENTRY & EAST	MODIFY OPENING-LARGER
CONTRACTE BLOCK - ENGST		OPENING/GLASSE DOOR.
SHADOW BOX PENCING (RECONFIG	PE.) WOOD PAN	WOOD, PAINTED.
DEMOLITION: PLEASE FILL OUT THE HARC APPENDIX	FOR PROPOSED DEMOLITION.	
DEMOLITION OF HISTORIC STRUCTURES IS NO	TENCOURAGED BY THE HISTORIC ARCH	ITECTURAL REVIEW COMMISSION.
SIGNAGE: (SEE PART B) BUSINESS SIGN BF	RAND SIGN OTHER:	
BUSINESS LICENSE #	F FAÇADE MOUNTED, SQ. FT. OF FAÇAD	E

		SIGN SPEC	IFICATIONS			
SIGN COPY:		PROPOSED M			SIGNS WITH I	LLUMINATION:
			······································		TYPE OF LTG	
			 -		LTG. LINEAL	
					LIG. LINEAL	- IG.:
MAX. HGT. OF FONTS:	·				COLOR AND 1	OTAL LUMENS:
IF USING LIGHT FIXTURES PLE	ASE INDICATE HOW M	ANY: INCLUDE	SPEC. SHEET WIT	H LOCATIONS A	ND COLORS.	
OFFICIAL USE ONLY:		HARC STAFF OR COM	MISSION REV	TEW		
	NOT APPROVED				TADIED	FOR ADDIL INCO
<u>-</u>	IOI AFFROYED			DEKAHUN		
HARC MEETING DATE:		HARC MEETIN	G DATE:		HARC MEETIN	G DATE:
REASONS OR CONDITIONS:			·	· · ·	-J	· · · · · · · · · · · · · · · · · · ·
	<u>,</u>					
STAFF REVIEW COMMENTS:						
	· · · · · · · · · · · · · · · · · · ·				· <u></u>	
						
HARC PLANNER SIGNATURE AN	ID DATE:		HARC CHAIRPE	RSON SIGNATUI	RE AND DATE:	
DADID. C'	*****	DIDA OFFICIAL	L'ATICIA A			ist a with way.
		RIDA OFFICIAL				
FLORIDA STATUTE 713.135: WA						
MPROVEMENTS TO YOUR PRO BEFORE THE FIRST INSPECTION						A COPY POSTED ON THE JOB SITE
FLORIDA STATUTE 469: ABESTO AGREE THAT I WILL COMPLY V						•
						LISH / REMOVE ASBESTOS. RESTRICTIONS APPLICABLE TO THIS
						UIRED FROM OTHER GOVERNMENT
INTITIES SUCH AS AQUADUCT						
EDERAL LAW REQUIRES LEAD	PAINT ABATEMENT P	ER THE STANDARDS OF TH	E USDEP ON STI	RUCTURES BUIL	T PRIOR TO 197	3.
FFICIAL USE ONLY BY PLANS	EXAMINER OR CHIEF E	BUILDING OFFICIAL:	- -			CBO OR PL. EXAM. APPROVAL:
ARC FEES:	BLDG. FEES:	FIRE MARSHAL	FEE:	IMPACT FEES:		OBO OILI E. EZONIII. J. 1.1.0 T
	1					
						DATE:
	i	1				

Enid Torregrosa

From: mbingramarchitect@gmail.com

Sent: Thursday, February 11, 2016 11:36 AM

To:Enid TorregrosaSubject:504 Angela

Dear Enid,

This will confirm our telephone call this morning 2/11/16 regarding annotations to the submission for HARC approval of the project at 504 Angela Street.

I have agreed that the proposed movable glass at Angela Street is subject to approval of the use as a bar in accordance with submission to the city. Should the conditional use application be denied, the glass will be full panel FIXED GLASS.

Additionally, the existing canopy ,which is 1.26' over the property line, is causation for HARC to not consider improvements to the canopy as submitted and will require resubmission after process for an easement is completed. I understand that you do not feel it appropriate to make the granting of an easement as a condition for approval – avoiding another complete round of submissions . I will respect this judgement.

Thank you for your assistance.

Michael B. Ingram Applicant

Sent from Mail for Windows 10

CITY OF KEY WEST

CERTIFICATE OF APPROPRIATENESS APENDIX FOR DEMOLITIONS



APPLICATION NUMBER H-__-_-

This document applies only to those properties located within the City of Key West Historic Zoning Districts, properties outside the historic zoning districts which are listed as contributing in the Historic Architectural Survey and or properties listed in the National Register of Historic Places.

Applications must meet or exceed the requirements outlined by the Secretary of the Interior's Standards for Rehabilitation and Guidelines for Rehabilitation and the Key West's Historic Architectural Guidelines. Once submitted, the application shall be reviewed by staff for completeness and scheduled for presentation to the Historic Architectural Review Commission for the next available meeting, unless the demolition request is for a bona fide Code Compliance case, in which case staff may review and approve the demolition request. The applicant must be present at this meeting. Any person that makes changes to an approved Certificate of Appropriateness must submit a new application with such modifications.

The filing of this application does not ensure approval as submitted. Applications that do not possess the required submittals or documentation will be considered incomplete and will not be reviewed for approval.

CRITERIA FOR DEMOLITIONS

Before any Certificate of Appropriateness may be issued for a demolition request, the Historic Architectural Review Commission must find that the following requirements are met (please review and comment on each criterion that applies);

demoli	subject of the application is a contributing or historic building or structure, then it should not be shed unless its condition is irrevocably compromised by extreme deterioration or it does not meet the following criteria:
(a)	The existing condition of the building or structure is irrevocably compromised by extreme deterioration. **POILDING BY NOT CONTRIBOTION**
OR THAT THE BU	ILDING OR STRUCTURE;
(a)	Embodies no distinctive characteristics of a type, period, or method of construction of aesthetic or historic significance in the city and is not a significant and distinguishable building entity whose components may lack individual distinction. PUILDING B CONCRETE BLOCK WAREHOUSE SETTAIL THAT MODIFICATIONS HAVE OCCUPTED OVER BUILDING'S LIFESTANCE
(b)	Is not specifically associated with events that have made a significant contribution to local, state, or national history. NO SIGNIFICANT EVENTS LOCKIY, GRATE OR NATIONALLY HAVE ALURED AT SITE BUILDING HAS NO PERSONAGE ACCOUNTED.

(6)	characteristics of the city, state or nation, and is not associated with the life of a person significant in the past.
	NODE OF THE APPONE CHITERIA APPLIESTO SITE
	SP BITLPING.
(d)	Is not the site of a historic event with a significant effect upon society.
	NO HIGTORIC EVENT IS ASSOCIATED WITH BUILDING.
(e)	Does not exemplify the cultural, political, economic, social, or historic heritage of the city.
	THERE IS NO CULTURAL, POLITICAL, ECONOMIC, SOCIAL OF HISTORIC HERITAGE ALGOLIATED WITH GITE.
	GOLFE OF HISTORY HERITAGE ALBOLATED WITH
(f)	Does not portray the environment in an era of history characterized by a distinctive architectural style.
	THEFE IS NO BULL ROUMENTAL OF HISTORIC OF ARCHITECTURAL STOLLS OF SIGNIFICANCES
(g)	If a part of or related to a square, park, or other distinctive area, nevertheless should not be developed or preserved according to a plan based on the area's historic, cultural, natural, or architectural motif.
	NOT APPRICAPLE TO PROJECT.
h)	Does not have a unique location or singular physical characteristic which represents an established and familiar visual feature of its neighborhood or of the city, and does not exemplify the best remaining architectural type in a neighborhood.
	BUILDING IS NOT UNIQUE OF SIGNIFICANT
1	ACHITECTURALLY
(i)	Has not yielded, and is not likely to yield, information important in history.
_	IT (BUILDING) WILL YIELD NOTHING INTRAFTANT
	TO HISTORY.

CITY OF KEY WEST CERTIFICATE OF APPROPRIATENESS APENDIX FOR DEMOLITIONS

APPLICATION NUMBER H-_ - -



 	
	(2) For a contributing historic or noncontributing building or structure, a complete construction plan for the site is approved by the Historic Architectural Review Commission.
	(a) A complete construction plan for the site is included in this application
	Yes Number of pages and date on plans
Commission s	No Reason DESIGN TO THE APPROVED PRICE TO INVESTIGATION APPROVED TO INVESTIGATION OF THE PROPERTY OF THE PROPE
	(1) Removing buildings or structures that are important in defining the overall historic character of a district or neighborhood so that the character is diminished. DESTING FULL DING FEMALES
	(2) Removing historic buildings or structures and thus destroying the historic relationship between buildings or structures and open space; and PULLIUM ATMANYS \$ 15 NON-HISTORYC
AND	(3) Removing an historic building or structure in a complex; or removing a building facade; or removing a significant later addition that is important in defining the historic character of a site or the surrounding district or neighborhood. FACASE MODIFICATIONS HODIPY APPROVED OF THE SUCCESSION OF
	(4) Removing buildings or structures that would otherwise qualify as contributing.

Nothing in this application is intended to alter the authority of the Building Official to condemn for demolition dangerous buildings, as provided in Section 102-218 of the Land Development Regulations and Chapter 14 of the Code of Ordinances.

receiving a Certification proceeding with t	ficate of Appropt t he work outlin e	riateness, I realize e d above and that t	he work skall conform to all applicable laws of this jurisdiction. By that this project will require a Building Permit, approval PRIOR to there will be a final inspection required under this application. I also icate of Appropriateness must be submitted for review.
PROPERTY OWNER'S	SIGNATURE:		DATE AND PRINT NAME:
			FICE USE ONLY
		BUILD	ING DESCRIPTION:
			Listed in the NRHP Year
Not listed	Year built	Commen	its
Reviewed by S Notice of hearing First reading meeting	ng posted		Staff Comments
Second Reading med TWO YEAR EXPI			

City of Key West Planning Department



Authorization Form

(Where Owner is a Business Entity)

Please complete this form if someone other than the owner is representing the property owner in this matter.
I, Sam G. Dickson Please Print Name of person with authority to execute documents on behalf of entity as
Name of office (President, Manuging Member) Name of owner from deed authorize Michael 3. Ingran Please Print Name of Representative
Please Print Name of Representative to be the representative for this application and act on my/our behalf before the City of Key West.
Signuture of person with authority to execute documents on behalf on entity owner
Subscribed and sworn to (or affirmed) before me on this 12 th day of January, 2014 by Sam G. Diefe Jon. Name of person with authority to execute documents on behalf on entity owner
He/She is personally known to me er has presented as identification.
Notary's Signature and Seal
Name of Acknowledger typed, printed or stamped Value of Acknowledger typed, printed or stamped Value of Acknowledger typed, printed or stamped
Commission Number, if any

market is anyone were the control of the control of

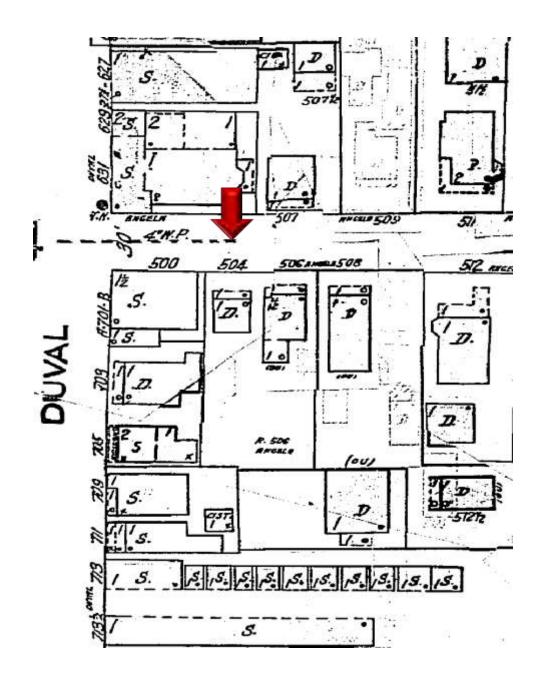
City of Key West Planning Department



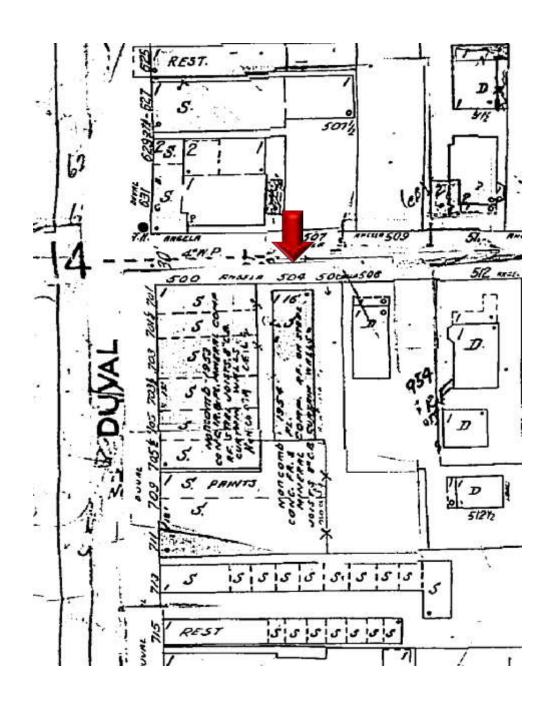
Verification Form

(Where Authorized Representative is an individual)

Representative of the Owner (as appears on the matter of this application:	luly sworn, depose and say that I am the Authorized he deed), for the following property identified as the subject
504 ANDRA STREET, KEY WE Street add	टर dress of subject property
application, are true and correct to the best (wings, plans and any other attached data which make up the of my knowledge and belief. In the event the City or the tation herein which proves to be untrue or incorrect, any a shall be subject to revocation.
Signature of Authorized Representative	
Subscribed and sworn to (or affirmed) before m MICHAEL B. INGIAM. Name of Authorized Representative	date by
He/She is personally known to me or has presen	nted as identification.
Notary's Signature and Seal FACY L. GISSON Name of Acknowledger typed, printed or stamped	STACY L. GIBSON Commission # FF 170806 Expires October 22, 2018 Bonded Thru Troy Fain Insurance 800-365-7019
# FF 170806	
Commission Number, if any	



#504 Angela Street Sanborn map 1948



#504 Angela Street Sanborn map 1962

PROJECT PHOTOS



#504 Angela Street circa 1965. Monroe County Library

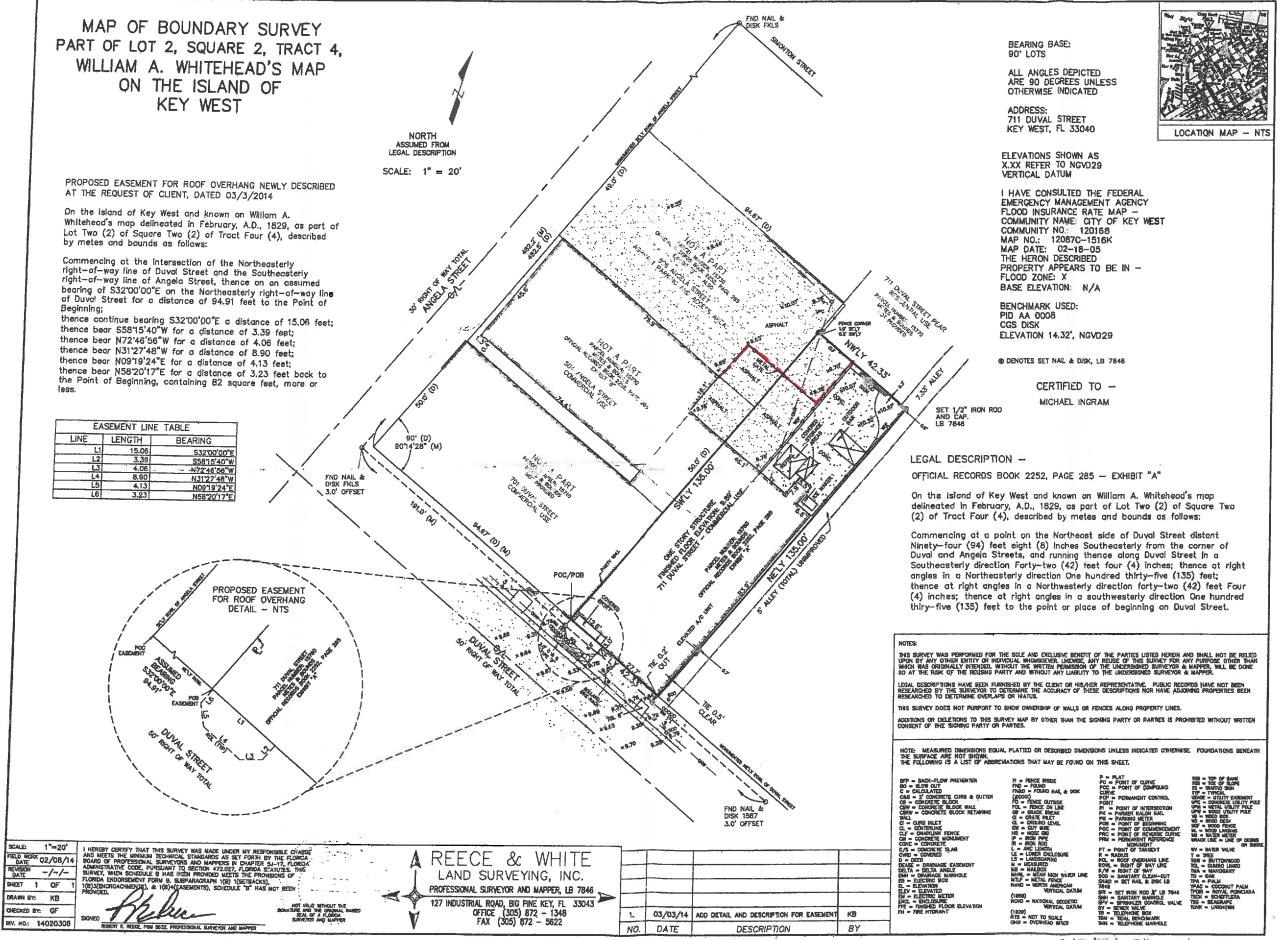


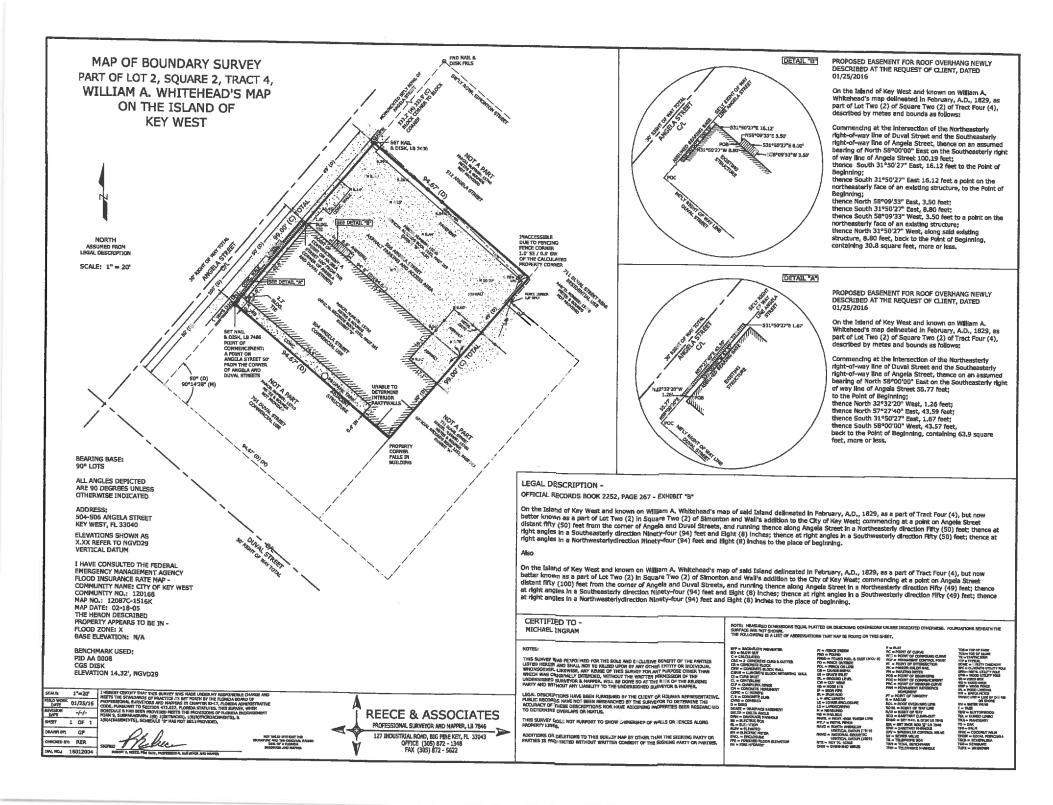












FORD WASAN CUTT HOOFUGUO PAPHING PODD 504 ANGO-A 1007 THE MATTEN RETAIL CONTINUED ON PAGE N OLD CITY LINE NORTH LINE TR. DE NE angela SIREET 20° ANDS DOUGLAS GULFSTREAM ARWAYS INC JOYCE H. GULFSTREAM GULFSTREAM AJPWAYS Svt. 701 WHITEHEAD STREET, INC. RE 597. LLI LLI REIS71 BEIS72 /BEIS75 LLJ KENNETH WESCHLER REI574 REI57 LL) LL7 RE1598 ALFRED WHITEHEAD 25 DARIO PEREZ ESTATE CERVANTES REI570-001 25 25 DEVELOPMENT LTD GULFSTREAM GRACE NADMI WHITE AIRWAYS RE 1577 105 OLD TOWN KEY WEST DEVELOPMENT 3 AEI 607 REI 608 RE 1605 LTD. REIGOO FRIEDERIKE "RICK!" TA) TP B OLD TOWN KEY WEST DEVELOPMENT REIGO'S RE 1578-**REI570** REIGOG RE 1569 8 7 #E (59)-800800 -6.76 & 10.05 | N.35 | 10.05 | 34.65 NARGARET L. REI587 WHITE ROBERT S. BACON JR. REIGIO REIGIS ELOISE E FORBES JUDITH H. DAVIDSON 42.80 RE 1593 CORP. JOHN J. DEMATTEIS & N REIGH MEISEO N NO. E. PE 1622 Z ZAMBITO ENTERPRISES, DEBRA S. FLYNN PAGE RE1622-000100 INC. ON PAGE LYNN H. KEPHART V° KÊI580 94.61'
- RE 1614-000100
730 DUVAL ST. INV. REI581 RE1582 RE1589 REIS26 CONTINUED DAVID E. 4 CONTINUED REL 3 ZAIRA BLENDA/ID GORDON RE1892 REISSS wir REISSA RE(693 RE1654 NELLIE DAYIS VILLIERS ESQUINALDO OHDINA DELGADO HENRY ESQUINALDO-RE 1710 JOHN SCHNEIDER RE1700 REITOT DENNIS A. REI658 24 ROCER W. AKERS BEAVER REI6SS PAUL P. & LISA V. 19.75 BEIMBD L. REIC94 R/S REIG47 SRYDER NI-RE 1707-000100 SOUTHEAST FLORID HORTENCIA S. PEREZ L/E HENERALDON FICADAL JA.

MENERALDON FICADAL JA.

MAL RELEASE

MARCERDES DE LA PARE WALTER GOLDSTEIN, TRUSTEE ELVIRA V. SAWYER RE1708 DOROTHY **ुत्रश्रु**\$97 REI723 RE1657 MARSHALL RE1708-001 RE|655 Œ WALTER GOLDSTEIN, TR. ENILY B.HEPBUR SAINT PETER'S PROTESTANT EPISCOPAL CHURCH MANUEL E.B. ANITA STELLA RIMAS JEAN - CLAUDE LUCAS CHARLES DIXON & RE1689 REI690 227 RE 1723-001 ELVIRA V. SAWYER ROBERT TURNER RE1723 [©] BELGG7 RE1718 RE1723-002 12.75 LLI ISABEL LAWRENCE R. DION LINDA K, CONDON JOHN WESLEY REDDICK LEVI KLADD LEVI K. LADO HERNANDEZ TO WARK ORGENO KAY A. MªMILLIN REIG79 REITIC CHARLES & BOUETTE TO MENDIA RE 1713 Œ RE1682 REIGES RE1680 ; 41"-8" -=== BENNARD STEPHEN E.PLA ETUX LAWRENCE.R. DION \equiv REIGES REIGTI

ARGARET E.

WILLIAMS

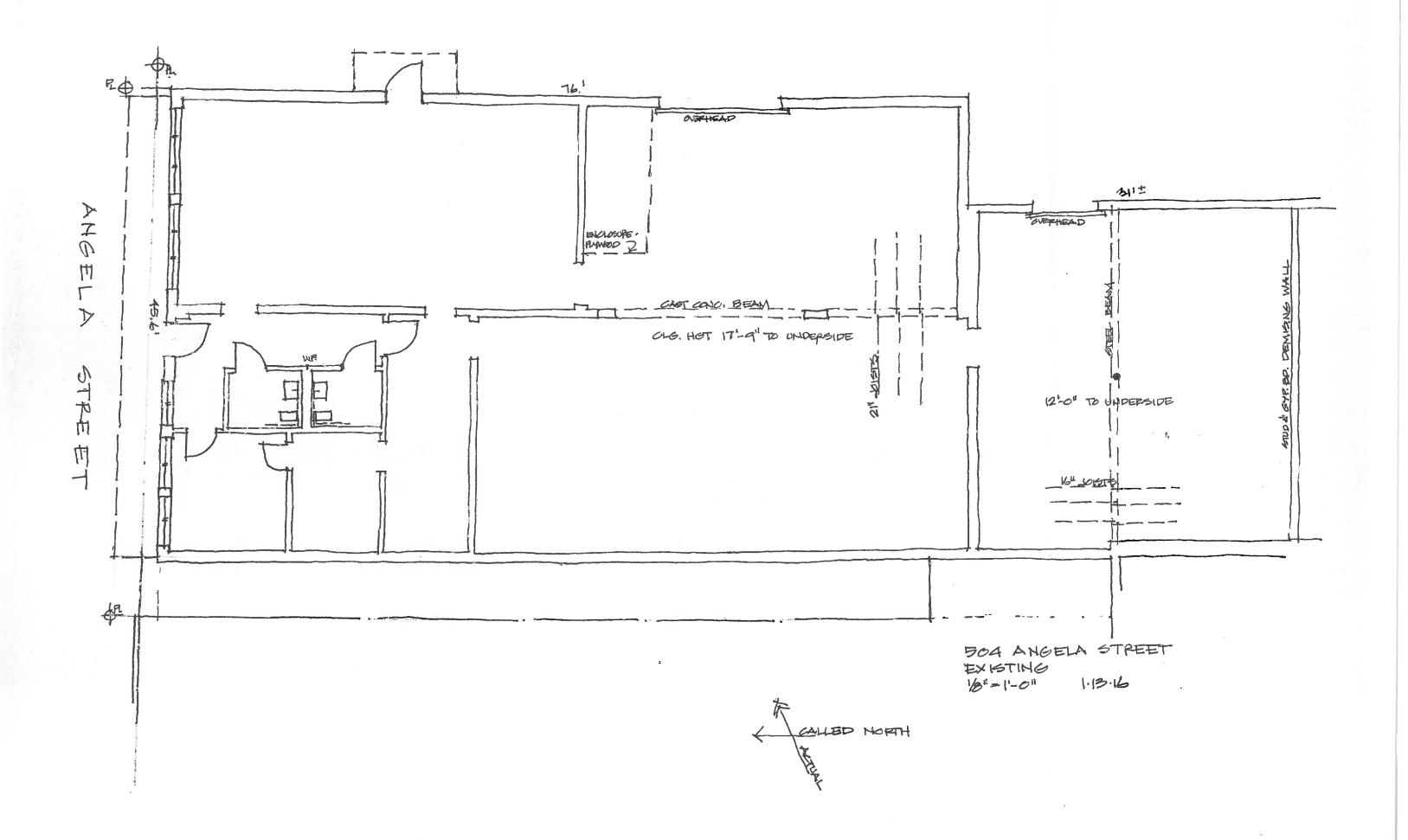
L/E

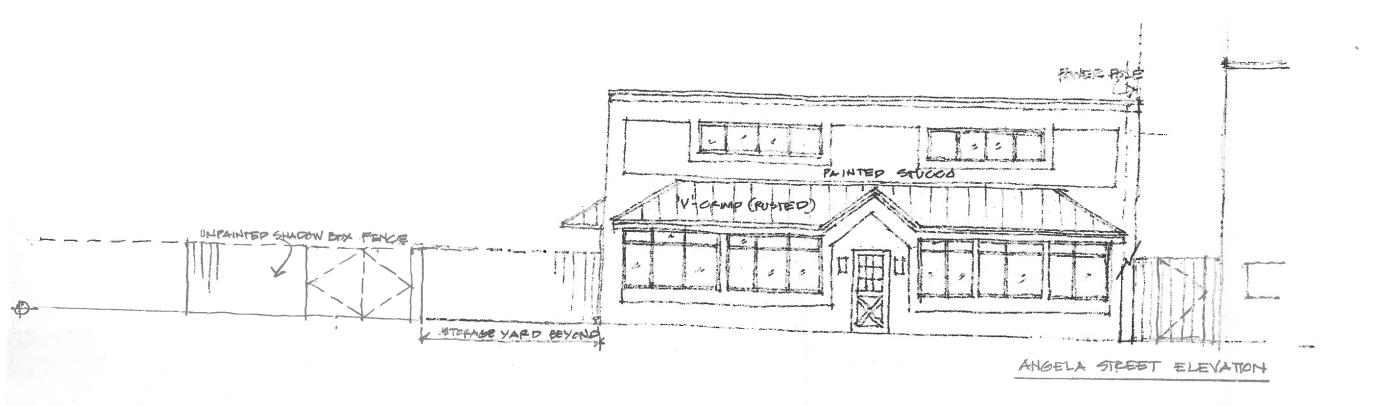
WALLIAMS

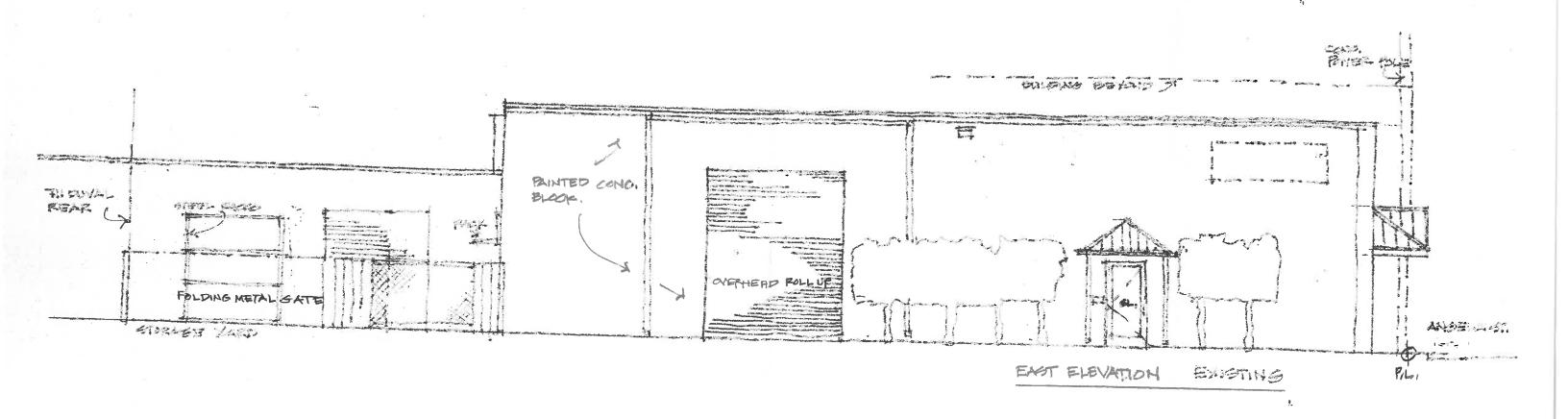
REIGT2 MANUEL V. ALCOBER ETUX ₹? R. GRAMES ELDA REITIS REITIT REI722 **REI720** REI683 \$<u>\$</u> STREE BO' 50' ON PAGE NO. 27 EXISTING USES SCALE IT- 50' DRAWN BY EL NOEL

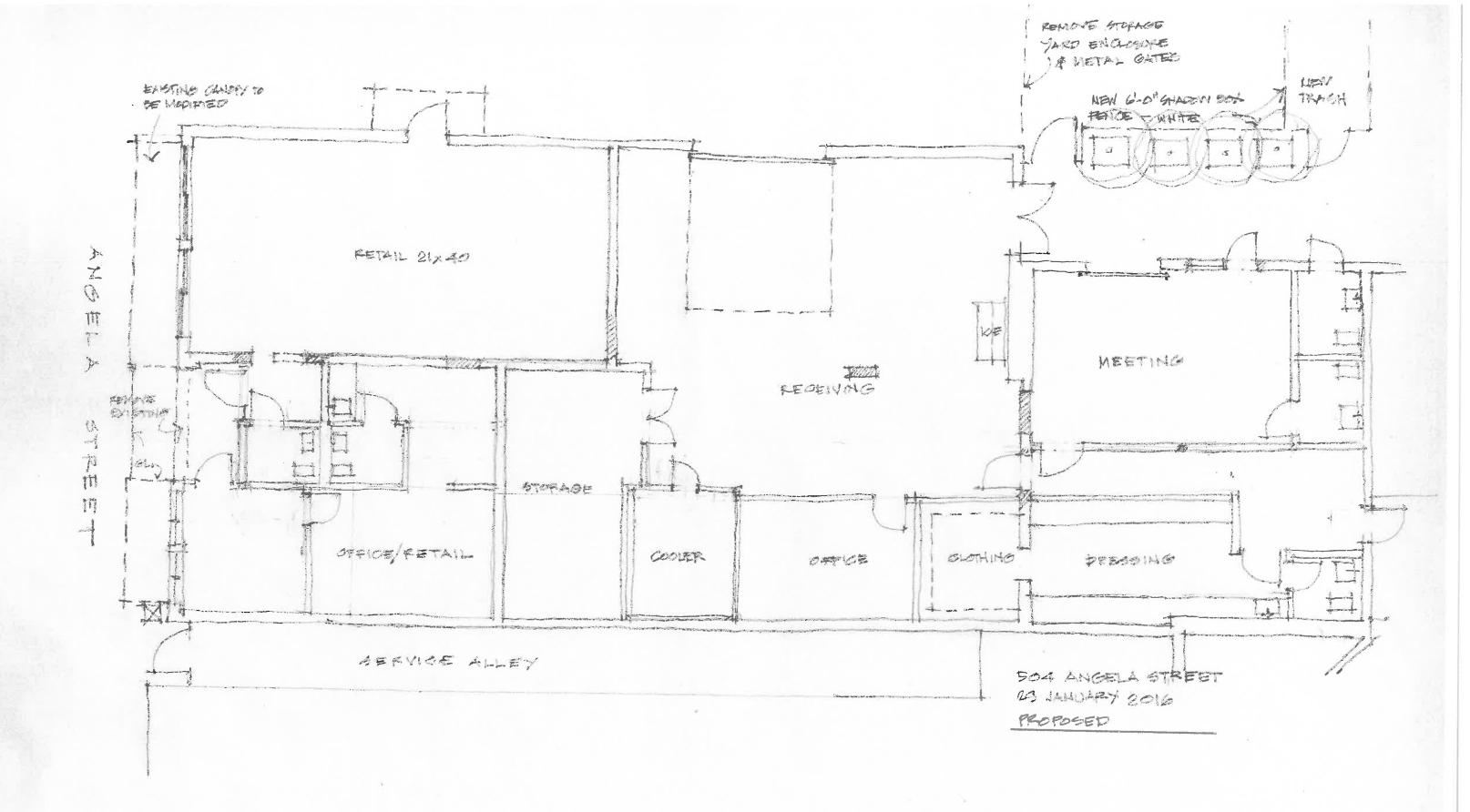
1

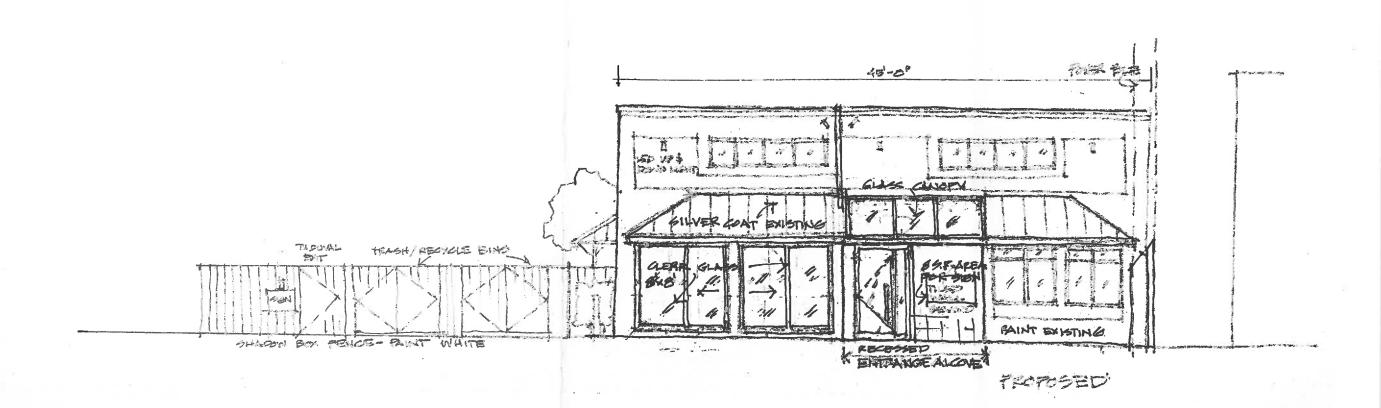
UPDATED FEBRUARY 19

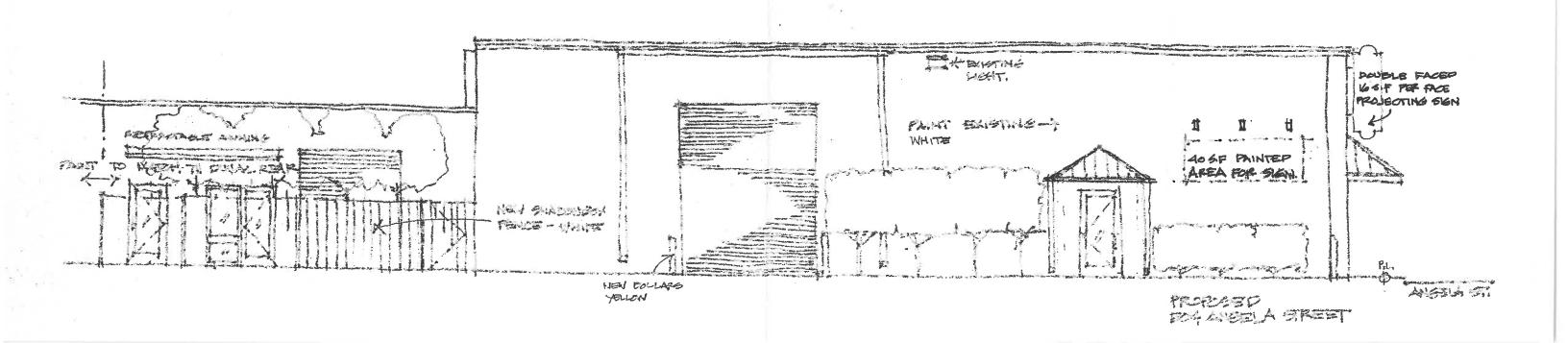


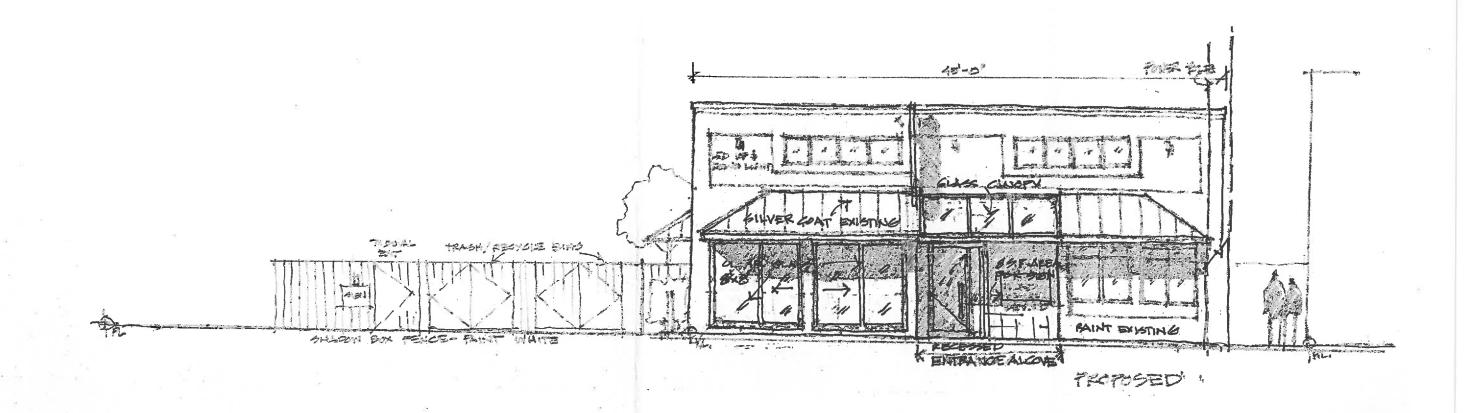


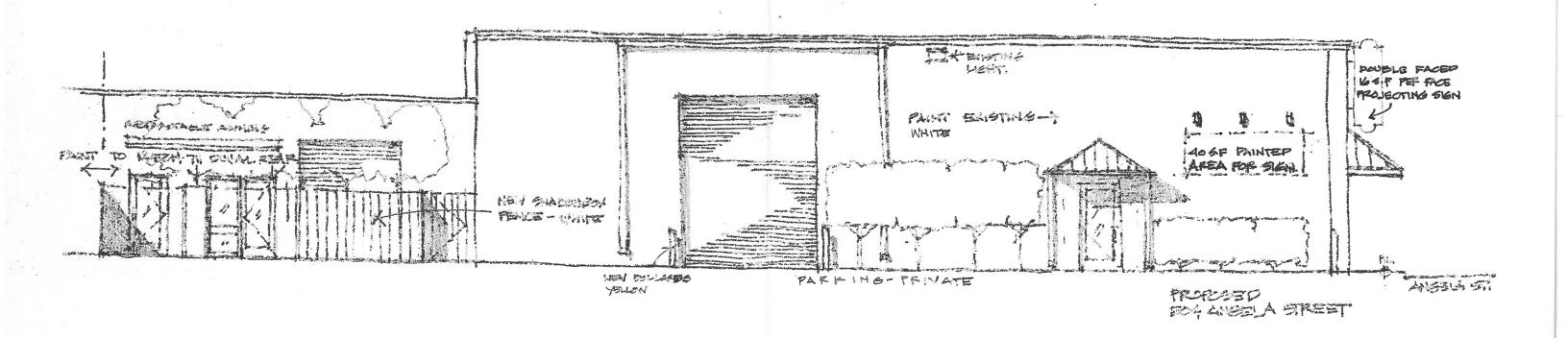












The Historic Architectural Review Commission will hold a public hearing <u>at 5:30 p.m.</u>, February 23, 2016 at Old City Hall, 510 Greene Street, Key West, Florida. The purpose of the hearing will be to consider a request for:

CHANGES TO FRONT FAÇADE OF COMMERCIAL BUILDING INCLUDING FENESTRATIONS, ENTRYWAY CONFIGURATION. PAINT BUILDING AND FENCE WHITE. CANOPY AND SIGN NOT INCLUDED IN THIS APPLICATION. PARTIAL DEMOLITION OF FIRST FLOOR FRONT WALL.

FOR-#504 ANGELA STREET

Applicant - Michael Ingram, Architect

Application #H16-01-0164

If you wish to see the application or have any questions, you may visit the Planning Department during regular office hours at 3140 Flagler Avenue, call 305-809-3973 or visit our website at www.citvofkevwest-fl.gov.

THIS NOTICE CAN NOT BE REMOVED FROM THE SITE UNTIL HARC FINAL DETERMINATION

ADA ASSISTANCE: It is the policy of the City of Key West to comply with all requirements of the Americans with Disabilities Act (ADA). Please call the TTY number at 800-955-8771 or 800-955-8770 (Voice) or the ADA Coordinator at 305-809-3731 at least five business days in advance for sign language interpreters, assistive listening devices, or materials in accessible format.

HARC POSTING AFFIDAVIT

STATE OF FLORIDA: COUNTY OF MONROE:

BEFORE ME, the undersigned authority, personally appeared **Michael B. Ingram**, who, first being duly sworn, on oath, depose and says that the following statements are true and correct to the best of his/her knowledge and belief:

1. That a legal notice for Public Notice of Hearing of the Historic Architectural Review Commission (HARC) was placed on the following address: **504 Angela Street** on the **16th** day of **February**, **2016**.

This legal notice(s) contained an area of at least 8.5"x11".

The property was posted to notice a public hearing before the Key West Historic Architectural Review Commission to be held on **February 23, 2016**.

The legal notice(s) is/are clearly visible from the public street adjacent to the property.

The Certificate of Appropriateness number for this legal notice is **H16-01-0164**.

2. A photograph of that legal notice posted in the property is attached hereto.

Signed Name of Affiant:
Date: 2.16.16 Address: 160/ Whitehad 16/ City: Key hrest State, Zip: Fl. 35646
Al.

The forgoing instrument was acknowledged before me on this //e day of the day)f
By (Print name of Affiant) MICHAEL & INGRAM	who
is personally known to me or has producedas identification and who did take an oath.	

Sign Name: MACY LO 61150N

Commission # FF 170806 Expires October 22, 2018 Bonded Thru Troy Fain Issurance 200-385

STACY L. GIBSON

Notary Public - State of Florida (seal)
My Commission Expires: Live 12, 2018



PROPERTY APPRAISER INFORMATION

» Tax Collector

Monroe County Cities

- » City of Key West
- » City of Marathon
- » City of Key Colony Beach
- » City of Layton
- » Islamorada, Village of Islands

First Time Home Buyer (IRS)

- » Cancellation of Debt Flyer (English)
- » Cancellation of Debt Flyer (Spanish)
- » 1st Time Homebuyers Fact Sheet
- » 1st Time Homebuyers Basic Information
- » 1st Time Homebuyers Scenarios
- » 1st Time Homebuyers O& A's

IRS Links

- » Make Work Pay Credit
- » Energy Conservation Credit

Other Links

- » FL Dept Rev Property Tax Oversight
- » Census Info

Property Record Card -

Maps are now launching the new map application version.

Return to Search Results | Modify Search | New Search | Send Email to MCPA Regarding this Parcel | Estimate Taxes on this Parcel

Previous Record Alternate Key: 1016098 Parcel ID: 00015720-000000 Next Record

Ownership Details

Mailing Address:
PEREZ ROSA LEE DEC OF TRUST 12/8/1997
C/O BICK ROSE
3746 PAULA AVE
KEY WEST, FL 33040-4417

Property Details

PC Code: 11 - STORES ONE STORY

Millage Group: 10KW

Affordable

Housing: No

Section-

Township- 06-68-25

Range:


Property

Location: 504 ANGELA ST KEY WEST

Legal KW PT LOT 2 SQR 2 TR 4 G41-90/92 G9-377 ORDERS OF CHAMBERS CO JUDGE I-223

Description: OR1191-133D/C OR2236-1641/43ORD OR2252-265/67

Click Map Image to open interactive viewer



Land Details

Land Use Code	Frontage	Depth	Land Area
100D - COMMERCIAL DRY	50	95	4,733.00 SF

Building Summary

Number of Buildings: 1
Number of Commercial Buildings: 1
Total Living Area: 3930
Year Built: 1958

Building 1 Details

Building Type


0 11						
Effective Age	21	Perim	eter	282	Depreciation %	26
Year Built	1958	Specia	al Arch	0	Grnd Floor Area	3,930
Functional Obs	0	Econo	omic Obs	0		
Inclusions:						
Roof Type		Roof (Cover		Foundation	
Heat 1		Heat 2	2		Bedrooms	0
Heat Src 1		Heat S	Src 2			
Extra Features:						
2 Fix Bath		0	Vacuum			0
3 Fix Bath		0	Garbage Disposal			0
4 Fix Bath		0	Compactor			0
5 Fix Bath		0	Security			0
6 Fix Bath		0	Intercom			0
7 Fix Bath		0	Fireplaces			0
Extra Fix		2	Dishwasher			0

Quality Grade

A

400

Condition



Sections:

Nbr	Type	Ext Wall	# Stories	Year Built	Attic A/C	Basement %	Finished Basement %	Area
1	FLA		1	1993				3,930

Interior Finish:

Section Nbr	Interior Finish Nbr	Type	Area %	Sprinkler	A/C
	2793	1 STY STORE-A	20	N	Y
	2794	WAREHOUSE/MARINA B	80	N	N

Exterior Wall:

Interior Finish Nbr	Type	Area %
737	C.B.S.	100

Misc Improvement Details

Nbr	Type	# Units	Length	Width	Year Built	Roll Year	Grade	Life
1	AP2:ASPHALT PAVING	4,610 SF	0	0	1957	1958	2	25
2	CL2:CH LINK FENCE	878 SF	0	0	1957	1958	1	30
3	FN2:FENCES	300 SF	50	6	2000	2001	2	30

Appraiser Notes

2007-04-05 AK 1016101 IS PARKING LOT FOR THIS PARCEL.DKRAUSE

Building Permits

Klda Number		mber Date Date Issued Completed		Amount Description	Notes
1	9604490 1	1/01/1996	12/01/1996	1,000	ELECTRIC
2	9604307 1	1/01/1996	04/01/1997	60,000 Commercial	RENOVATIONS
3	97001960	1/01/1997	04/01/1997	3,500	PLUMBING
4	97013180	4/01/1997	04/01/1997	1,500	SECURITY ALARM
5	01027130	7/27/2001	08/24/2001	20,000 Commercial	NEW VICTORIAN SHINGLE ROO
6	05-3340 0	08/08/2005	06/30/2006	1,900	REPAIR APPROX 30SF OF SPALDING&ROIEL GARAGE DOOR

Parcel Value History

Certified Roll Values.

View Taxes for this Parcel.

Roll Year	Total Bldg Value	Total Misc Improvement Value	Total Land Value	Total Just (Market) Value	Total Assessed Value	School Exempt Value	School e Taxable Value
2015	319,828	5,347	286,280	611,455	611,455	0	611,455
2014	319,828	4,902	286,280	611,010	611,010	0	611,010
2013	319,828	4,933	286,280	611,041	611,041	0	611,041
2012	319,828	4,965	286,280	611,073	611,073	0	611,073
2011	336,442	5,007	286,280	627,729	627,729	0	627,729

2010	336,442	5,038	263,907	605,387	605,387	0	605,387
2009	353,057	5,070	542,169	900,296	900,296	0	900,296
2008	353,057	5,112	657,253	980,817	980,817	0	980,817
2007	226,431	5,076	709,950	980,817	980,817	0	980,817
2006	231,759	5,108	331,310	978,456	978,456	0	978,456
2005	231,759	5,150	298,179	535,088	535,088	0	535,088
2004	234,418	5,181	231,917	471,516	471,516	0	471,516
2003	234,418	5,213	114,775	354,406	354,406	0	354,406
2002	234,418	5,255	114,775	354,448	354,448	0	354,448
2001	234,418	5,286	114,775	354,479	354,479	0	354,479
2000	250,655	2,362	104,126	357,143	357,143	0	357,143
1999	194,353	2,362	104,126	300,841	300,841	0	300,841
1998	194,353	2,362	104,126	300,841	300,841	0	300,841
1997	203,819	2,362	94,660	300,841	300,841	0	300,841
1996	203,819	2,362	94,660	300,841	300,841	0	300,841
1995	203,819	2,362	94,660	300,841	300,841	0	300,841
1994	203,819	2,362	94,660	300,841	300,841	0	300,841
1993	206,181	0	94,660	300,841	300,841	0	300,841
1992	206,181	0	94,660	300,841	300,841	0	300,841
1991	206,181	0	94,660	300,841	300,841	0	300,841
1990	223,930	0	76,911	300,841	300,841	0	300,841
1989	225,113	0	75,728	300,841	300,841	0	300,841
1988	193,982	0	66,262	260,244	260,244	0	260,244
1987	214,619	0	40,940	255,559	255,559	0	255,559
1986	202,688	0	39,757	242,445	242,445	0	242,445
1985	198,424	0	39,757	238,181	238,181	0	238,181
1984	101,082	0	39,757	140,839	140,839	0	140,839
1983	101,082	0	22,325	123,407	123,407	0	123,407
1982	84,595	0	18,145	102,740	102,740	0	102,740

Parcel Sales History

NOTE: Sales do not generally show up in our computer system until about two to three months after the date of sale. If a recent sale does not show up in this list, please allow more time for the sale record to be processed. Thank you for your patience and understanding.

There are no sales to display for this parcel.

This page has been visited 130,748 times.

Monroe County Property Appraiser Scott P. Russell, CFA P.O. Box 1176 Key West, FL 33041-1176