

Historic Architectural Review Commission Staff Report for Item 12a

To: Chairman Bryan Green and Historic Architectural Review

Commission Members

From: Enid Torregrosa, MSHP

Historic Preservation Planner

Meeting Date: February 23, 2016

Applicant: Michael B. Ingram, Architect

Application Number: H15-01-1864

Address: #311 Elizabeth Street

Description of Work:

New exterior staircase and deck over rear addition.

Building Facts:

The building is question is a contributing resource to the historic district. The structure, built circa 1884 as a two story single family home. Today it houses two apartments. The first Sanborn maps depict the house as rectangular in footprint, with an attached rear addition towards the south. A cistern located on the north. The 1948 Sanborn map shows no rear addition and the 1962 Sanborn map depicts a rear addition built over the cistern, with a similar footprint of what exists today. An aerial photo from 1968 shows a one-story structure attached to the back of the building with a gable roof, very similar to how the structure looks today.

Although the rear addition may have non-historic exterior materials, for the purposes of this review staff considers the rear volume as historic; the footprint as well as the roof configuration still looks similar as what is depicted in the 1962 Sanborn map and 1968 aerial photograph.

Guidelines and Ordinance Cited on Review:

• Secretary of The Interior's Standards and Guidelines for Rehabilitation (pages 16-23), specifically Standards 1, 2, 4, 9 and 10.

- Roofing (page 26), specifically guideline 4.
- Widow's walks and roof decks (page 28a), specifically first paragraph and guideline 1.
- Additions, alterations and new construction (pages 36-38a), specifically all guidelines on page 37, and guidelines 1, 2, 3, 4, and 8 of page 38a.

Staff Analysis

The Certificate of Appropriateness in review is for a new wood exterior staircase to give second egress access to an attic currently used as an apartment. By Florida Building Code a commercial structure with a third floor requires a second means of egress. Although the proposed stair will be on the rear of the building, the design includes the partial removal of an existing gable roof in order to create a roof deck to give access to the third floor.

The design proposes the complete change of the back portion of a contributing building by the partial removal of a gable roof, converting that roof it into a deck, creating a landing deck and porch on the attic level, and connecting both decks with a new stair.

Consistency with Guidelines

It is staff's opinion that the proposed design does not comply with many of the cited guidelines. The proposed plan will change the configuration of a gable roof to a flat roof deck, which is contrary to the guidelines. The addition of a deck/ porch on the rear of an attic of a contributing house will alter the form and mass of that portion of the contributing building. A deck roof over one-story building is not a traditional form of roof nor is the replacement of an existing gable to a flat roof an appropriate design solution to a historic structure. The proposed design will create permanent changes to the historic fabric that cannot be reversible; their construction will destroy essential forms and integrity of the historic property.

APPLICATION

Sent To Fire 12/09/15.

COMBINATION APPLICATION: FLOODPLAIN, CONSTRUCTION AND HARC

\$50.00 APPLICATION FEE NON-REFUNDABLE



onally known or produced

City of Key West

HARC PERMIT I	NUMBER	BUILDING PER	MIT NUMBER	INITIAL & DATE	
15-01-	-1864	15-1	1977		
FLOODPLAIN P	ERMIT		<u>-</u>	REVISION #	
FLOOD ZONE	PANEL#	ELEV. L. FL.	SUBSTANTIAL	IMPROVEMENT	
			YES	NO	%

		FLORIDA 33040	FLOODPLAIN F	PERMIT			REVISION #	
	Phone: 305		FLOOD ZONE	PANEL#	ELEV. L. FL.	SUBSTANTIA	L IMPROVEMENT	_
WEST, IVE		keywest-fl.gov				YES	NO	_%_
ADDRESS OF PROPOSED	PROJECT:	311 ELIZARGETH	GREET		. ().		# OF UNITS 3	
RE # OR ALTERNATE KEY	′ :	ALT KEY! !	·	圖	#			
NAME ON DEED:		ARHEY LL	·	Ji (RHONE NUME	BER		
OWNER'S MAILING ADDRI	ESS:	34 W. ORK	1565 50R		\$ C-2717 CHE			
		TAPPON S			34001	- 54.44	***	
CONTRACTOR COMPANY	NAME:	海州地 多川		E.	PHONE NUMB	BER	* <u>-</u>	
CONTRACTOR'S CONTAC	T PERSON:	MICHAEL GA		2	EMAIL	LAKALERE	egnal, coi	× ;
ARCHITECT / ENGINEER'S	NAME:	MUHATU B.			PHONE NUMB	CD (320.0211	
ARCHITECT / ENGINEER'S	ADDRESS:	1001 WHITE		5 -	EMAIL F-1871	NER MUNK	CHITECTES	was if the
		KEY WEST,	PL. 330	40			'Corn	\exists
HARC: PROJECT LOCATE	D IN HISTORIC	DISTRICT OR IS CONT	RIBUTING: V	ESNO (SEE PART C	OR HARC AF	PPLICATION.)	
							•	
CONTRACT PRICE FOR PR	ROJECT OR ES	TIMATED TOTAL FOR	MAT'L., LABOR &	PROFIT:	A5,000	7		$\neg \circ$
FLORIDA STATUTE 837.06: WHO	EVER KNOWINGL'	Y MAKES A FALSE STATEME	NT IN WRITING AND	WITH THE INTE	NT TO MISLEAD	A PUBLIC SER V A		
FLORIDA STATUTE 837.06: WHOPERFORMANCE OF HIS OR HER	EVER KNOWINGL' OFFICIAL DUTY S	Y MAKES A FALSE STATEME HALL BE GUILTY OF A MISD	NT IN WRITING AND N	WITH THE INTE	NT TO MISLEAD A	A PUBLIC SER V A ER SECTION 779		
FLORIDA STATUTE 837.06: WHOSE PERFORMANCE OF HIS OR HER PROJECT TYPE: ONE	EVER KNOWINGL' OFFICIAL DUTY S E OR TWO FAM	Y MAKES A FALSE STATEME HALL BE GUILTY OF A MISDI HILY MULTI-FAMI	NT IN WRITING AND I	WITH THE INTE ECOND DEGRE RCIAL	NT TO MISLEAD A E PUNISHABLE P	A PUBLIC SERVA ER SECTION 775 REMODEL		
FLORIDA STATUTE 837.06: WHO PERFORMANCE OF HIS OR HER PROJECT TYPE: ONE CHAI	EVER KNOWINGL' OFFICIAL DUTY S	Y MAKES A FALSE STATEME HALL BE GUILTY OF A MISD HILY MULTI-FAMII OCCUPANCY AD	EMEANOR OF THE SELLY COMME	WITH THE INTE	NT TO MISLEAD A	A PUBLIC SERVA ER SECTION 775 REMODEL OD ZONE		
FLORIDA STATUTE 837.06: WHO PERFORMANCE OF HIS OR HER PROJECT TYPE: ONE CHAI	EVER KNOWINGL' OFFICIAL DUTY S OR TWO FAM NGE OF USE / OLITION	Y MAKES A FALSE STATEME HALL BE GUILTY OF A MISDI SILY MULTI-FAMI OCCUPANCY AD SITE WORKINTE	EMEANOR OF THE SE LYCOMME DITIONSIG ERIOREXT	WITH THE INTE ECOND DEGRE RCIAL GNAGE ERIOR	NT TO MISLEAD A E PUNISHABLE P NEW F WITHIN FLO AFTER-THE-	A PUBLIC SERVA ER SECTION 77! REMODEL OD ZONE FACT		
FLORIDA STATUTE 837.06: WHORE PERFORMANCE OF HIS OR HER PROJECT TYPE: ONE CHAI DEMO	EVER KNOWINGL' OFFICIAL DUTY S OR TWO FAM NGE OF USE / OLITION CRIPTION INCL	Y MAKES A FALSE STATEME HALL BE GUILTY OF A MISDI IILY MULTI-FAMII OCCUPANCY AD SITE WORK INTE UDING QUANTITIES, SO	ENT IN WRITING AND NEMEANOR OF THE SELLY COMMENTED SIGNATURE FOOTAGE	WITH THE INTE ECOND DEGRE RCIAL BNAGE ERIOR E ETC.,	NT TO MISLEAD E PUNISHABLE P NEW F WITHIN FLO AFTER-THE-	A PUBLIC SERVA ER SECTION 77! REMODEL OD ZONE FACT	5.082 OR 775.083.	
PROJECT TYPE: ONE CHAILED PROJECT DESC	EVER KNOWINGL' OFFICIAL DUTY S OR TWO FAM NGE OF USE / OLITION CRIPTION INCL	Y MAKES A FALSE STATEME HALL BE GUILTY OF A MISDI IILY MULTI-FAMII OCCUPANCY AD SITE WORKINTE UDING QUANTITIES, SO COMPAN (5) 50	EMEANOR OF THE SE LY _/COMME DITION SIGN ERIOR _/EXT QUARE FOOTAGE 132 55 2	WITH THE INTE ECOND DEGRE RCIAL GNAGE ERIOR E ETC.,	NT TO MISLEAD OF PUNISHABLE PORTER-THE-	A PUBLIC SERVA ER SECTION 77! REMODEL OD ZONE FACT ATERIAR ISTINA	5.082 OR 775.083.	
PROJECT TYPE: ONE CHAI DETAILED PROJECT DESC	EVER KNOWINGL' OFFICIAL DUTY S E OR TWO FAM NGE OF USE / OLITION CRIPTION INCL TURE TO	Y MAKES A FALSE STATEME HALL BE GUILTY OF A MISDI IILY MULTI-FAMI OCCUPANCY AD SITE WORKINTE UDING QUANTITIES, SO COMPLY (5/ 5/ (+ 5/6 ROOF DECE	EMEANOR OF THE SE LYCOMMEI DITION SIGN ERIOREXT QUARE FOOTAGI TO FLOOR E 132 55 } TO AUCT	WITH THE INTE ECOND DEGRE RCIAL GNAGE ERIOR E ETC.,	NT TO MISLEAD A E PUNISHABLE P NEW R WITHIN FLO AFTER-THE- ADD F FOR EX	A PUBLIC SERVA ER SECTION 77! REMODEL OD ZONE FACT *TECHOR 19TINZ \$ UTINZ	5.082 OR 775.083. STAR TO TRANSLEA	
PROJECT TYPE: ONE CHAI DEMO DETAILED PROJECT DESC	EVER KNOWINGL' OFFICIAL DUTY S E OR TWO FAM NGE OF USE / OLITION CRIPTION INCL TURE TO	Y MAKES A FALSE STATEME HALL BE GUILTY OF A MISDI IILY MULTI-FAMII OCCUPANCY AD SITE WORK INTE UDING QUANTITIES, SO COMPLY (5/ 5/ AOD 357 LE	EMEANOR OF THE SE LYCOMMEI DITION SIGN ERIOREXT QUARE FOOTAGE TO PLOOR E TO	WITH THE INTE ECOND DEGRE RCIAL GNAGE ERIOR E ETC., W SUNTA	NT TO MISLEAD OF E PUNISHABLE POR STATES	REMODEL OD ZONE FACT TO PLUE COMPLETE THE	STATION OF DESCRIBED PROJECT	
PROJECT TYPE:ONECHAIDEMO DETAILED PROJECT DESC LINT, MODIFY EXISTING SCARE IVE OBTAINED ALL NECESSARY	EVER KNOWINGL' OFFICIAL DUTY S E OR TWO FAM NGE OF USE / OLITION CRIPTION INCL TURE TO	Y MAKES A FALSE STATEME HALL BE GUILTY OF A MISDI IILY MULTI-FAMII OCCUPANCY AD SITE WORK INTE UDING QUANTITIES, SO COMPLY (5/ 5/ AOD 357 LE	EMEANOR OF THE SE LYCOMMEI DITION SIGN ERIOREXT QUARE FOOTAGE TO FLOOR E TO FLOOR E TO FLOOR E TO FLOOR E QUALIFIER I QUALIFIER I	WITH THE INTE ECOND DEGRE RCIAL GNAGE ERIOR E ETC., W SONTG FOR GR	NEW FUNISHABLE POR STEEL	REMODEL OD ZONE FACT TO PLUE COMPLETE THE	STATION OF DESCRIBED PROJECT	
PROJECT TYPE: ONE CHAI DEMO DETAILED PROJECT DESC IVE OBTAINED ALL NECESSARY OWNER PRINT NAME: OWNER SIGNATURE OWNER: Notary Signature as to owner.	EVER KNOWINGL' OFFICIAL DUTY S E OR TWO FAM NGE OF USE / OLITION CRIPTION INCL TURE TO	Y MAKES A FALSE STATEME HALL BE GUILTY OF A MISDI IILY MULTI-FAMII OCCUPANCY AD SITE WORK INTE UDING QUANTITIES, SO COMPLY (5/ 5/ AOD 357 LE	EMEANOR OF THE SE LY COMMEI DITION SIGN ERIOR EXT QUARE FOOTAGI COMMEI C	WITH THE INTE ECOND DEGRE RCIAL GNAGE ERIOR E ETC., R PARTIES AS A PRINT NAME:	NEW F _ WITHIN FLO _AFTER-THE ADD F _ FOR EX APPLICABLE TO C _ MICHAE _ Mucha	REMODEL OD ZONE FACT TO PLUE COMPLETE THE	STATION OF DESCRIBED PROJECT	
PROJECT TYPE:ONECHAIDEMO DETAILED PROJECT DESC IVE OBTAINED ALL NECESSARY OWNER SIGNATURE OWNER SIGNATURE OWNER SIGNATURE OWNER SIGNATURE OWNER SIGNATURE STATE OF FLORIDA; COUNTY OF	EVER KNOWINGL' OFFICIAL DUTY S E OR TWO FAM NGE OF USE / OLITION CRIPTION INCL TO EX 1971/1	Y MAKES A FALSE STATEME HALL BE GUILTY OF A MISDI ILLY MULTI-FAMI OCCUPANCY AD SITE WORKINTE UDING QUANTITIES, SO COMPLY (17) 3.7 COMPLY (17) 3	EMEANOR OF THE SE LY COMME DITION SIG ERIOR EXT QUARE FOOTAGI GENCIES AND OTHER QUALIFIER Notary Signa EME STATE OF F	WITH THE INTE ECOND DEGRE RCIAL GNAGE ERIOR E ETC., R PARTIES AS PRINT NAME: SIGNATURE: sture as to qualification of the company of the com	NEW FUNISHABLE PER PUNISHABLE POR PUNISHABLE TO PUT	EMODEL OD ZONE FACT TO PLUE COMPLETE THE CO	SCRIBED BEFORE	
PROJECT TYPE:ONECHAIDEMO DETAILED PROJECT DESC IVE OBTAINED ALL NECESSARY OWNER SIGNATURE OWNER SIGNATURE OWNER SIGNATURE OWNER SIGNATURE OWNER SIGNATURE STATE OF FLORIDA; COUNTY OF	EVER KNOWINGL' OFFICIAL DUTY S E OR TWO FAM NGE OF USE / OLITION CRIPTION INCL TO EX 1971/1	Y MAKES A FALSE STATEME HALL BE GUILTY OF A MISDI IILY MULTI-FAMI OCCUPANCY AD SITE WORK INTE UDING QUANTITIES, SO COMPLY (5/ 5/ AOD 357 LE DM ASSOCIATIONS, GOVT A	EMEANOR OF THE SE LY COMMEI DITION SIGN ERIOR EXT QUARE FOOTAGI GENCIES AND OTHER QUALIFIER Notary Signa	WITH THE INTE ECOND DEGRE RCIAL GNAGE ERIOR E ETC., R PARTIES AS PRINT NAME: SIGNATURE: sture as to qualification of the county of the count	NEW F PUNISHABLE P NEW F WITHIN FLO AFTER-THE- APPLICABLE TO MICHAE TY OF MONROE OF JECCE TY OF MONROE OF JECCE	REMODEL OD ZONE FACT TO HUZE COMPLETE THE C	STATION OF BESCRIBED PROJECTION AND AND AND AND AND AND AND AND AND AN	
PROJECT TYPE:ONECHAIDEMO DETAILED PROJECT DESC IVE OBTAINED ALL NECESSARY OWNER SIGNATURE OWNER SI	EVER KNOWINGL' OFFICIAL DUTY S E OR TWO FAM NGE OF USE / OLITION CRIPTION INCL TO EX 1971/1	Y MAKES A FALSE STATEME HALL BE GUILTY OF A MISDI ILLY MULTI-FAMI OCCUPANCY AD SITE WORKINTE UDING QUANTITIES, SO COMPLY (17) 3.7 COMPLY (17) 3	EMEANOR OF THE SE LY COMME DITION SIG ERIOR EXT QUARE FOOTAGI GENCIES AND OTHER QUALIFIER Notary Signa EME STATE OF F	WITH THE INTE ECOND DEGRE RCIAL GNAGE ERIOR E ETC., R PARTIES AS PRINT NAME: SIGNATURE: sture as to qualification of the company of the com	NEW FUNISHABLE PER PUNISHABLE POR PUNISHABLE TO PUT	REMODEL OD ZONE FACT STILLS COMPLETE THE SWORN TO ANI SON FF 170806	SCRIBED BEFORE	

as identification. Personally known or produced

as identification.

PART B: SUPPLEMENTARY PROJECT DETAILS TO AVOID DELAYS / CALL-BACKS

PROPERTY STRUCTURES AFFECTED BY PROJECT: MAIN STRUCTURE ACCESSORY STRUCTURE SITE
ACCESSORY STRUCTURES:GARAGE / CARPORTDECKFENCEOUTBUILDING / SHED FENCE STRUCTURES:4 FT6 FT. SOLID6 FT. / TOP 2 FT. 50% OPEN POOLS:INGROUNDABOVE GROUNDSPA / HOT TUBPRIVATEPUBLIC PUBLIC POOLS REQUIRE BD. OF HEALTH LICENSE APPLICATION AT TIME OF CITY APPLICATION. PUBLIC POOLS REQUIRE BD. OF HEALTH LICENSE PRIOR TO RECEIVING THE CITY CERTIFICATE OF OCCUPANCY. ROOFING:NEWROOF-OVER/ TEAR-OFFREPAIRAWNING
SUBCONTRACTORS / SPECIALTY CONTRACTORS SUPPLEMENTARY INFORMATION:
ATTENTION: NO BUILDING PERMITS WILL BE ISSUED PRIOR TO HARC APPROVAL.
PLEASE SEND ELECTRONIC SUBMISSIONS TO: harc@cityofkeywest-fl.gov NDICATE TYPE OF CERTIFICATE. OF APPROPRIATENESS:GENERALDEMOLITIONSIGNPAINTINGOTHER
ADDITIONAL INFORMATION:
PROJECT SPECIFICATIONS: PLEASE PROVIDE PHOTOS OF EXISTING CONDITIONS, PLANS, PRODUCT SAMPLES, TECHNICAL DATA ARCHITECTURAL FEATURES TO BE ALTERED: IORIGINAL MATERIAL: IPROPOSED MATERIAL:
ARCHITECTURAL FEATURES TO BE ALTERED: ORIGINAL MATERIAL: PROPOSED MATERIAL:
LOW FROM POOP ON BUISTING 1872 S. F. GALVELUM V'CRILLP LIEUREN UNDER DECKING
DEMOLITION: PLEASE FILL OUT THE HARC APPENDIX FOR PROPOSED DEMOLITION.
DEMOLITION OF HISTORIC STRUCTURES IS NOT ENCOURAGED BY THE HISTORIC ARCHITECTURAL REVIEW COMMISSION.
SIGNAGE: (SEE PART B) BUSINESS SIGN BRAND SIGN OTHER:
BUSINESS LICENSE # IF FAÇADE MOUNTED, SQ. FT. OF FAÇADE

		SIGN SPECI	FICATIONS		
SIGN COPY:	· · · · · · · · · · · · · · · · · · ·	PROPOSED MA	ATERIALS:	SIGNS WITH	ILLUMINATION:
				TYPE OF LTO	D.:
				LTG. LINEAL	FTG.:
MAX. HGT. OF FONTS:				COLOR AND	TOTAL LUMENS:
IF USING LIGHT FIXTURES PL	EASE INDICATE HOW MAN	NY: INCLUDE S	SPEC. SHEET WITH I	LOCATIONS AND COLORS.	
OFFICIAL USE ONLY:	ŀ	HARC STAFF OR COM	MISSION REVIE	w	
APPROVED	NOT APPROVED	DEFERRED FOR F	UTURE CONSIDE	RATIONTABLE	D FOR ADD'L. INFO.
HARC MEETING DATE:		HARC MEETING	G DATE:	HARC MEETI	NG DATE:
REASONS OR CONDITIONS:					<u> </u>
	-				
			·		
STAFF REVIEW COMMENTS:	Ma 's a state of			'la lata - la	ilt en 1884. S. Ordermance
	TIMIN HOUS	e isuspa	an cont	MINERTY, DU	C Ordenseuse
GUIALANS	POT AGAINT	1005 / 100 Pi	ng, reas	MCKS, SOI	5. Dreatranec
for the	MOUTION.	<u></u>	1		
HARC PLANNER SIGNATURE A	AND DATE:		HARC CHAIRPERS	SON SIGNATURE AND DATE:	
PART D:	STATE OF FLOR	RIDA OFFICIAL	NOTIFICAT	IONS AND WAR	NINGS
FLORIDA STATUTE 713.135: VIMPROVEMENTS TO YOUR PR BEFORE THE FIRST INSPECTI	OPERTY. A NOTICE OF CO	OMMENCEMENT MUST BE	RECORDED WITH T	HE COUNTY RECORDER AN	D A COPY POSTED ON THE JOB SITE
FLORIDA STATUTE 469: ABES	TOS ABATEMENT. AS OW WITH THE PROVISIONS F	/NER / CONTRACTOR / AG F. S. 469.003 AND TO NOTI	ENT OF RECORD FO	OR THE CONSTRUCTION AP E. P. OF MY INTENT TO DEM	PLIED FOR IN THIS APPLICATION,
PROPERTY THAT MAY BE FOU					EQUIRED FROM OTHER GOVERN MENT R FEDERAL AGENCIES.
FEDERAL LAW REQUIRES LEA	AD PAINT ABATEMENT PE	R THE STANDARDS OF T	HE USDEP ON STRU	JCTURES BUILT PRIOR TO 1	978.
OFFICIAL USE ONLY BY PLAN	S EXAMINER OR CHIEF BU	UILDING OFFICIAL:			CBO OR PL. EXAM. APPROVAL:
HARC FEES:	BLDG. FEES:	FIRE MARSHAL	. FEE:	IPACT FEES:	
					DATE:

Oper: KEYWBLD Type: OC Draver: 1
Date: 12/09/15 53 Receipt no: 5604
2015 1001864
PT * SUILDING PERMITS-NEW
1.00 \$50.00
Trans number: 3073723
VM VISA/MASTERC \$100.00

Trans date: 12/09/15

Time: 15:19:20

CITY OF KEY WEST CERTIFICATE OF APPROPRIATENESS APENDIX FOR DEMOLITIONS



APPLICATION NUMBER H-15 - 04 1864

This document applies only to those properties located within the City of Key West Historic Zoning Districts, properties outside the historic zoning districts which are listed as contributing in the Historic Architectural Survey and or properties listed in the National Register of Historic Places.

Applications must meet or exceed the requirements outlined by the Secretary of the Interior's Standards for Rehabilitation and Guidelines for Rehabilitation and the Key West's Historic Architectural Guidelines. Once submitted, the application shall be reviewed by staff for completeness and scheduled for presentation to the Historic Architectural Review Commission for the next available meeting, unless the demolition request is for a *bona fide* Code Compliance case, in which case staff may review and approve the demolition request. The applicant must be present at this meeting. Any person that makes changes to an approved Certificate of Appropriateness must submit a new application with such modifications.

The filing of this application does not ensure approval as submitted. Applications that do not possess the required submittals or documentation will be considered incomplete and will not be reviewed for approval.

CRITERIA FOR DEMOLITIONS

Before any Certificate of Appropriateness may be issued for a demolition request, the Historic Architectural Review Commission must find that the following requirements are met (please review and comment on each criterion that applies);

` /	The existing condition of the building or structure is irrevocably compromised by exdeterioration.
	CUPPENT ROOP STRUCTURE IS NEWLY MODIFIED (2015
	AND IS IN GOOD REPAIR.

(1) If the subject of the application is a contributing or historic building or structure, then it should not be demolished unless its condition is irrevocably compromised by extreme deterioration or it does not meet

OR THAT THE BUILDING OR STRUCTURE:

any of the following criteria:

(a)	Embodies no distinctive characteristics of a type, period, or method of construction of aesthetic or historic significance in the city and is not a significant and distinguishable building entity whose components may lack individual distinction.					
	BUILDING & POOP IS CONTEMPORARY & IS OF					
	NO HISTORIC SIGNIFICANCE, & IS NOT DISTINCTIVE					
(b)	ARCHITECTURALLY OR HISTORICALLY.					
	Is not specifically associated with events that have made a significant contribution to local, state, or national history.					
	THERE IS NO ASSOCIATION WITH EVENT THAT ARE					
	SIGNIPICANTI					

(c)	Has no significant character, interest, or value as part of the development, heritage, or cultural characteristics of the city, state or nation, and is not associated with the life of a person significant in the past.					
	THORE IS NO CHARACTER, INTEREST OF VALUE TO THE CUPY.					
	STATE OF NATION WHICH MAY BE ASSOCIATED WITH THE STRUCTOR					
	BEING CONGIDERED,					
(d)	Is not the site of a historic event with a significant effect upon society.					
(4)	is not the site of a historic event with a significant effect upon society.					
	THE SUE HAS NO SIGNIFICANCE HISTORICALLY,					
(e)	Does not exemplify the cultural, political, economic, social, or historic heritage of the city.					
	PONTICAL OF WILTURAL VALUE,					
	PONTICAL OF WITHAL VALUE,					
(f)	Does not portray the environment in an era of history characterized by a distinctive architectural style.					
	PROPERTY IS NEWLY CONSTRUCTED & DOES NOT REPLECT ANY					
	ARCHITECTURAL STYLE.					
(g)	If a part of or related to a square, park, or other distinctive area, nevertheless should not be developed or preserved according to a plan based on the area's historic, cultural, natural, or architectural motif.					
	NOT PART OF PARK, AREA OF GREN GRACE,					
(h)	Does not have a unique location or singular physical characteristic which represents an established and familiar visual feature of its neighborhood or of the city, and does not exemplify the best remaining architectural type in a neighborhood.					
	HEA OF BULDWIG IS HIDDEN FROM PUBLIC WOW & DOES NOT HAVE VISUAL VALUE OF CONTRIBUTE TO ITS NEICHBORHOUD					
	LOT HAVE VISUAL VALUE OF CONTRIBUTE TO ITS VEICHBORHOOD					
G)	Hes not yielded and is not likely to yield information in a start in history					
(i)	Has not yielded, and is not likely to yield, information important in history.					
	BUTHOUSE 15 CONTEMPORARY & 15 NOT HISTORIE,					

CITY OF KEY WEST CERTIFICATE OF APPROPRIATENESS APENDIX FOR DEMOLITIONS

APPLICATION NUMBER H-___-



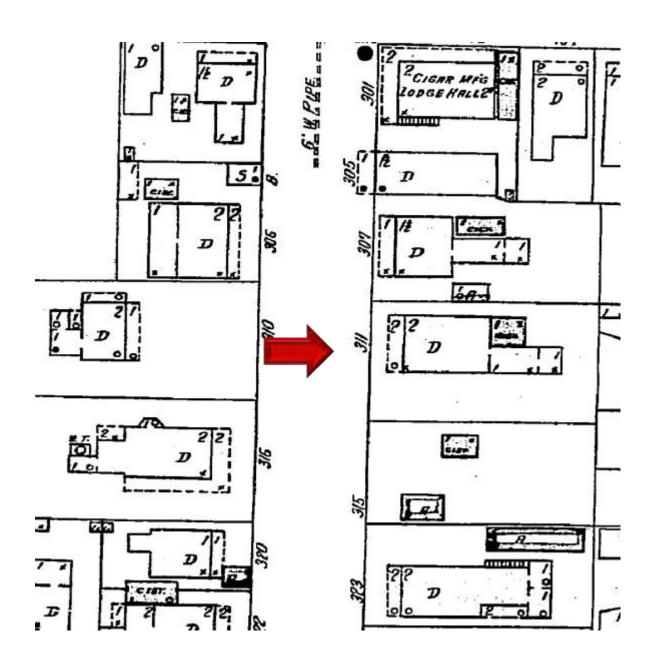
(2) For a contributing historic or noncontributing building or structure, a complete construction plan for the site is approved by the Historic Architectural Review Commission. (a) A complete construction plan for the site is included in this application Yes Number of pages and date on plans ____No Reason____ The following criteria will also be reviewed by the Historic Architectural Review Commission for proposed demolitions. The Commission shall not issue a Certificate of Appropriateness that would result in the following conditions (please review and comment on each criterion that applies): (1) Removing buildings or structures that are important in defining the overall historic character of a district or neighborhood so that the character is diminished. FOMOVER OF POOF AREA WILL NOT DANNINGH GHARAGER OF AREA PUT WILL ALLOW LIFE / SAFETY REQUIREMENTS TO BE MET (2) Removing historic buildings or structures and thus destroying the historic relationship between buildings or structures and open space; and NO STRUCTURE IS TOBE REMOTED; ROOF MODIFICATION IS MINIMOM AND (3) Removing an historic building or structure in a complex; or removing a building facade; or removing a significant later addition that is important in defining the historic character of a site or the surrounding district or neighborhood. NO HISTORIC BULLANG IS TO BE REMOVED OF MODIFIED (4) Removing buildings or structures that would otherwise qualify as contributing. PULLOUNG GREGION & NOT CONTENTING,

Nothing in this application is intended to alter the authority of the Building Official to condemn for demolition dangerous buildings, as provided in Section 102-218 of the Land Development Regulations and Chapter 14 of the Code of Ordinances.

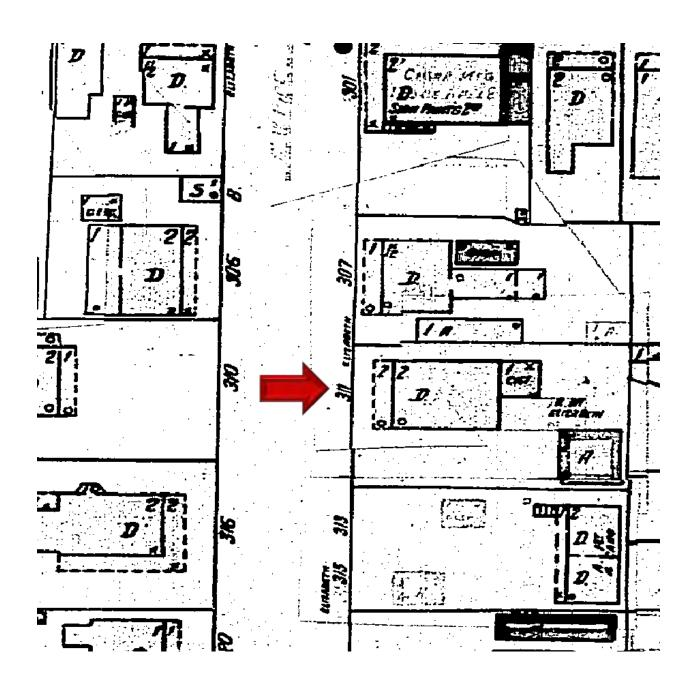
I hereby certify I am the owner of reco receiving a Certificate of Appropriaten proceeding with the work outlined abounderstand that any changes to an app	ess, I realize that t ove and that there	this project will require a Building will be a final inspection required	g Permit, approval PRIOR to under this application. I also
PROPERTY OWNER'S SIGNATURE:	·	DATE AND PRINT NAME:	
	OFFICE	USE ONLY	
	BUILDING	DESCRIPTION:	
Contributing Year built	Style	Listed in the NRHP	Year
Not listed Year built	Comments		
Reviewed by Staff on Notice of hearing posted First reading meeting date Second Reading meeting date TWO YEAR EXPIRATION DATE		Comments	

Niaha el Blacker Rome Sentative
I, Michael B. Ingram in my capacity as Representative (print passition; president, managing member)
of Salley LLC (print name of entity serving as Authorized Representative)
being duly sworn, depose and say that I am the Authorized Representative of the Owner (as appears on the deed), for the following property identified as the subject matter of this application:
311 Elizabeth Street Key West, FL Street Address of subject property
All of the answers to the above questions, drawings, plans and any other attached data which make up the application, are true and correct to the best of my knowledge and belief. In the event the City or the Planning Department relies on any representation herein which proves to be untrue or incorrect, any action approval based on said representation shall be subject to revocation.
Signature of Authorized Representative
Subscribed and sworn to (or affirmed) before me on this $\frac{12/9/2015}{12015}$ by
Name of Authorized Representative
He/She is personally known to me or has presented as identification.
Kach Cilco- Nodry's Signature and Seal
Name of Acknowledger typed, printed or stamped STACY L. GIBSON Commission # FF 170806 Expires October 22, 2018 Paged I'm Toy Fain Insurance 800-385-7019
N. Ok best. Dougen une
FF# 170806
Commission Number, if any

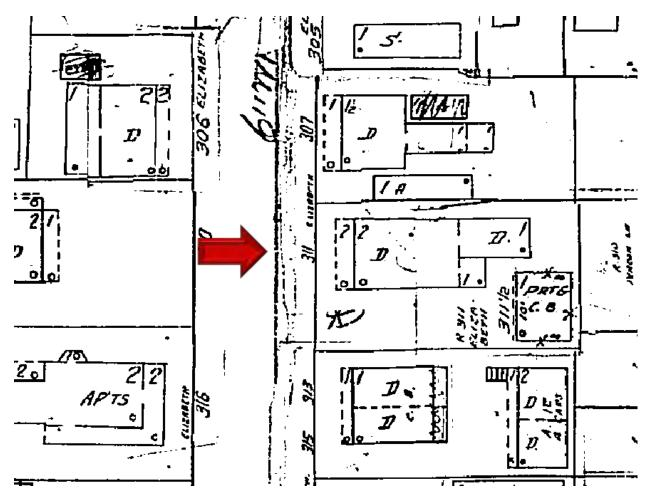
Expires January 14, 2018



#311 Elizabeth Street Sanborn Map 1926



#311 Elizabeth Street Sanborn Map 1948



#311 Elizabeth Street Sanborn Map 1962

PROJECT PHOTOS



311 Elizabeth Street circa 1965. Monroe County Library



Aerial Photograph 1968. Notice back one story attached structure with gable roof.



Google earth

feet ______10 meters 4



























PROPOSED DESIGN

JAABETH STREET

THIRD FLOOR EGRESS RENOVATION
311 ELIZABETH STREET, KEY WEST, FLORIDA 33040



PERMIT SUBMISSION

JANUARY 7, 2016

Project: 311 Elizabeth Street

SCOPE OF WORK

THIS PROJECT INCLUDES THE ADDITION OF A THIRD FLOOR EXTERIOR STAIR FOR LIFE SAFETY EGRESS WITH ADJACENT DECK AND RELOCATED HVAC EQUIPMENT AND EXPANSION OF SECOND FLOOR DECK TO CREATE PATH OF EGRESS TO GRADE.

GENERAL NOTES

- I. ALL CONSTRUCTION SHALL CONFIRM TO THE 2014 FLORIDA BUILDING CODE AND ALL APPLICABLE CODES IN THE CITY OF KEY WEST.
- DRAWINGS SHOW TYPICAL AND CERTAIN SPECIFIC CONDITIONS ONLY. FOR DETAILS NOT SPECIFICALLY SHOWN, PROVIDE DETAILS SIMILAR TO THOSE SHOWN.
- Leverify all existing conditions, dimensions, and elevations before starting work. Notify the architect of any discrepancy.
- NOTIFY THE ARCHITECT OF CONDITIONS ENCOUNTERED IN THE FILED CONTRARY TO THOSE SHOWN ON THE CONTRACT DOCUMENTS.
- 5. THE CONTRACTOR IS SOLELY RESPONSIBLE FOR THE DESIGN, ADEQUACY, AND SAFETY OF ERECTION BRACING, SHORING, TEMPORARY SUPPORTS, ETC.
- . COORDINATE THE CONTRACT DOCUMENTS WITH MECHANICAL, PLUMING, ELECTRIC, AND CIVIL DRAWINGS.
- . COORDINATE AND VERIFY FLOOR AND ROOF OPENING SIZES AND LOCATIONS WITH ARCHITECTURAL, MECHANICAL, PLUMBING, AND ELECTRICAL DRAWINGS.

As D Milens Source Der (**) Ocean Key Resort & Spa Schooner Whatf Bar Schooner What

BULDING CODE REVIEW

2014 Florida Building Code, Residential

Ultimate Wind Speed
180 mph
Nominal Wind Speed
139 mph
Wind Exposure - D

Ultimate Wind Speed and Factored Wind Speed per ASCE 7-10

	Floor and	l Roof Live Loads				
	Attics:	20 psf w/ storage, 1	20 psf w/ storage, 10 psf w/o storage			
	Habitable Attics, Bedrooms:	30 psf				
	Public Rooms & Corridors:	100 psf				
	Roofs:	20 psf				
	Wind	l Design Data				
	Ultimate Wind Speed:		180 mph			
	Nominal Wind Speed:		139 mph			
	Risk Category:		II			
	Wind Exposure:		D			
	Enclosure Classification:		Enclosed			
	Internal Pressure Coefficient:		0.18 +/-			
	Components and Cladding Design	Pressures:				
	Roofing Zone 1:	+88.5 psf max.,	-96.8 psf min.			
	Roofing Zone 2:	+88.5 psf max.,	-113.2 psf min.			
	Roofing Zone 3:		-113.2 psf min.			
	Roofing at 2	Zone 2 Overhangs:	-164.0 psf min.			
	Roofing at 2	Zone 3 Overhangs:	-164.0 psf min.			
	Stucco, Cladding, Doors & Windo	ows:				
U	Zone 4:	+96.8 psf max.,	-104.9 psf min.			
	Zone 5:	+96.8 psf max.,	-129.5 psf min.			
	End Zone Width:		3.00 ft.			
	The Ultimate Wind Speed was used to determine the above Component and Cladding Design Pressures.					
	All exterior glazed openings shall be protected from wind-borne debris as per Section 1609.1.2 of the 2014 FBC.					
	The site of this building is not subject to special topographic wind effects as per Section 1609.1.1.1 of the 2014 FBC.					
	Geotechnical Information					
	Design Soil Load-Bearing Capacit	ty:	2,000 psf			
	Flood	d Design Data				
	Flood Zone:		X			
This table was created using Windland Calculator Plus software (2014 Florida Ruilding C						

INDEX OF DRAWINGS

- AO.1 Cover Sheet
- A0.2 Door Schedule & General Notes
- A1.1 Site Plan
- A2.1 Partial Floor Plans and Detail Section
- A3.1 Partial Exterior Elevations

311 Elizabeth

COVER SHEET

M.B. Ingram January7,2016

A0.1

WNDOW AND DOOR PRESSURE TABLE

OPENING NUMBER

ULTIMATE PRESSURE

0.6 FACTORED LOAD COMBINATION PRESSURE

+92.5 psf, -100.6 psf

+55.5 psf, -60.4 psf

Ultimate Wind Speed - 180 mph | Nominal Wind Speed - 139 mph | Wind Exposure - D Ultimate Wind Speed and Factored Wind Speed per ASCE 7-10

STRUCTURAL NOTES


- 1. THE WORK DEPICTED ON THESE DRAWINGS IS DESIGNED TO COMPLY WITH THE 2014 FLORIDA BUILDING CODE AND ASCE 7-10. THE BUILDING IS DESIGNED TO WITHSTAND THE PRESSURES ASSOCIATED WITH 180 MPH WIND LOADS IN ACCORDANCE WITH ASCE 7-10; EXPOSURE D
- LOADS: FLOOR LL = 40 PSF; ROOF LL = 20 PSF; FRAMING DL = 15 PSF; DECK LL = 60 PSF; SEE TABLE FOR WIND LOADS.
- 2. ARCHITECT'S WRITTEN APPROVAL MUST BE SECURED FOR ALL STRUCTURAL SUBSTITUTIONS AND/OR MODIFICATIONS.
- 3. THE CONTRACTOR SHALL VERIFY ALL OPENINGS THROUGH FLOORS. ROOFS AND WALLS WITH MECHANICAL AND ELECTRICAL CONTRACTORS. RESPECTIVE CONTRACTORS SHALL PROVIDE ALL HANGERS. CONNECTORS. ETC AND APPROVAL
- 4. PROVIDE TEMPORARY BRACING AND SUPPORT NECESSARY TO WITHSTAND ALL CONSTRUCTION AND WIND LOADS UNTIL ALL FIELD CONNECTIONS ARE COMPLETED AND SHEAR WALLS AND DECKS ARE IN PLACE.
- 5. PROVIDE SHOP AND ERECTION DRAWINGS FOR ALL REINFORCING, PRECAST CONCRETE, STRUCTURAL STEEL, LAMINATED FRAMING MEMBERS AND METAL DECKING AND VERIFY/COORDINATE EXISTING AND PROPOSED DIMENSIONS PRIOR TO
- 6. ALL PRECAST CONCRETE. STRUCTURAL STEEL AND OTHER MAJOR STRUCTURAL SHOP DRAWINGS SUBMITTED SHALL INCLUDE CALCULATIONS AND BEAR THE SEAL OF A FLORIDA PROFESSIONAL ENGINEER.
- 7. WATERPROOFING, VAPOR BARRIERS, WATERSTOPS, ETC SHALL BE PROVIDED AS INDICATED

WOOD AND FRAMING NOTES

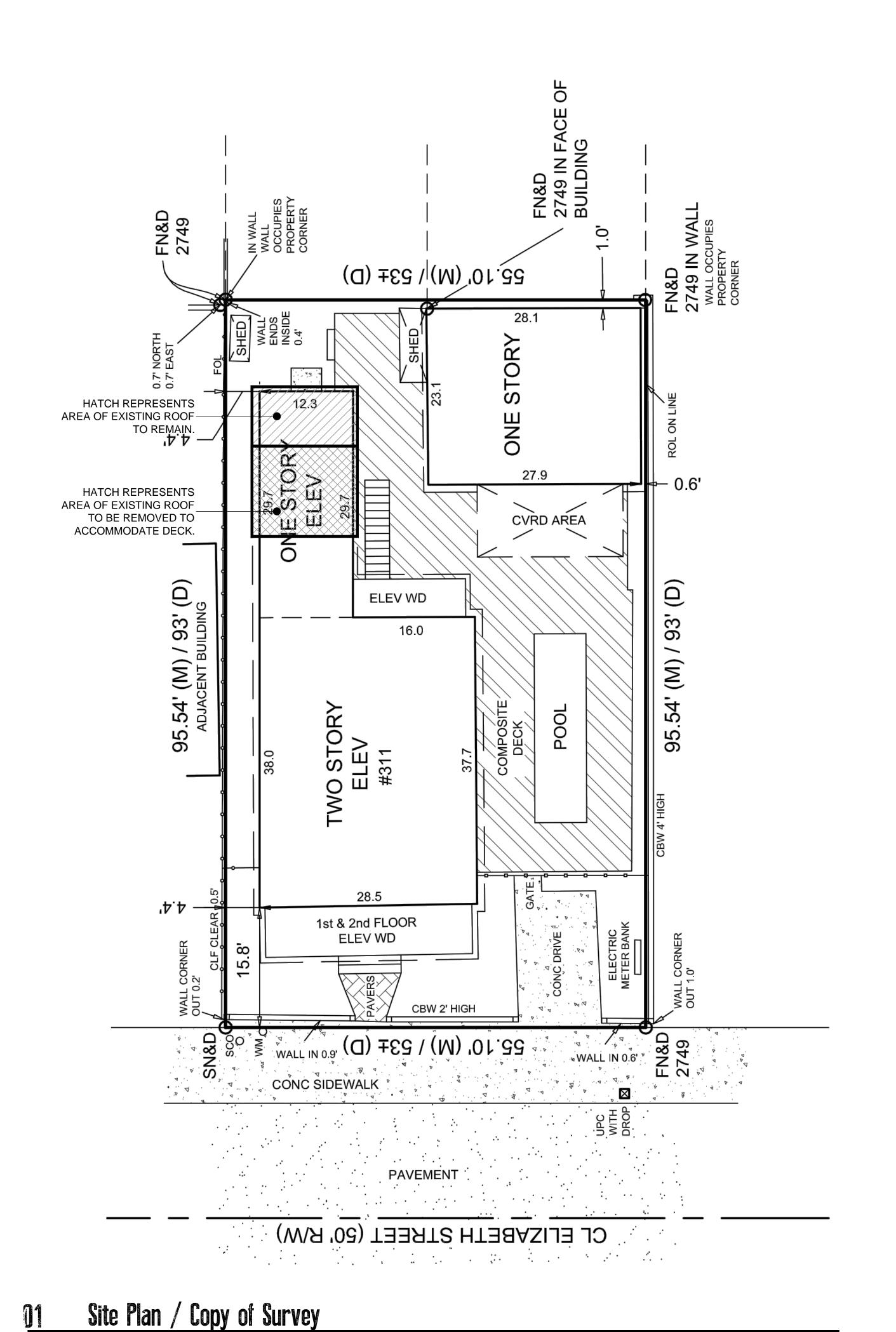
- 1. EXCEPT WHERE NOTED OTHERWISE, ALL FRAMING LUMBER SHALL BE SOUTHERN PINE, MC 19%, No. 2 dense, as graded by the southern pine inspection bureau.
- 2. ALL TIMBER CONSTRUCTION SHALL CONFORM TO THE LATEST EDITION AITC
- 3. ALL WOOD WITHIN 24" OF GROUND SHALL BE PRESSURE TREATED WITH CHEMICALS TO PROTECT FROM INSECTS AND DECAY. ALLOW TO DRY AFTER TREATMENT. PROVIDE CONNECTORS AND FASTENERS COMPATIBLE WITH PRESSURE TREATED WOOD FRAMING. PROVIDE SEPARATION BARRIER SUCH AS BUILDING PAPER FOR NON-COMPATIBLE COMPONENTS SUCH AS ALUMINUM WINDOW FRAMES.
- 4. ALL WOOD CONNECTIONS SHALL HAVE SIMPSON STRONG-TIE CO. OR EQUAL CONNECTORS. ALL CONNECTORS SHALL BE INSTALLED WITH MANUFACTURER RECOMMENDED FASTENERS BEFORE LOADING.
- 5. CUTTING AND NOTCHING OF FLOOR JOISTS SHALL CONFORM TO THE FOLLOWING:
- A. NOTCH DEPTH IN THE TOP OR BOTTOM OF THE JOISTS AND BEAMS SHALL NOT EXCEED ONE-SIXTH OF THE DEPTH OF THE MEMBER AND SHALL NOT BE LOCATED IN THE MIDDLE ONE-THIRD OF THE SPAN. (INCLUDING BIRDS MOUTH
- B. NOTCH DEPTH AT THE ENDS OF THE MEMBER SHALL NOT EXCEED ONE-FOURTH THE DEPTH OF THE MEMBER.
- C. THE TENSION SIDE OF BEAMS. JOISTS AND RAFTERS OF FOUR INCHES OR GREATER NOMINAL THICKNESS SHALL NOT BE NOTCHED. EXCEPT AT ENDS OF MEMBERS.
- D. HOLES BORED OR CUT INTO JOISTS SHALL NOT BE CLOSER THAN TWO INCHES TO THE TOP OF BOTTOM OF THE JOISTS. THE DIAMETER OF THE HOLE SHALL NOT EXCEED ONE-THIRD THE MEMBER DEPTH.
- 6. HOLES BORED IN BEARING WALL STUDS SHALL NOT EXCEED ONE-THIRD OF STUD.
- 7. PROVIDE BLOCKING BETWEEN ALL JOISTS 2 X 6 OR GREATER AT INTERVALS NOT TO EXCEED 8 FEET AND AT ALL SUPPORTS.
- 8. PROVIDE SOLID BLOCKING AT MID HEIGHT ON CENTER BETWEEN STUDS. (MINIMUM)
- 9. ALL WALL STUDS SHALL BE SPF NO. 2 DENSE GRADE OR BETTER.
- 10. SEE PLANS FOR WALL STUD SIZE AND SPACING.
- 11. ALL STUD BEARING WALLS SHALL BE PROVIDED WITH 2 CONTINUOUS TOP PLATES AND CONTINUOUS BOTTOM PLATES WITH A MINIMUM OF ONE ROW OF HORIZONTAL BRIDGING AT MID-HEIGHT OF WALL UNLESS NOTED OTHERWISE. SPLICES OF TOP PLATE SHALL OCCUR OVER STUD. SPLICES SHALL BE STAGGERED A MINIMUM OF FOUR FEET.
- 12. ALL LINTEL'S OVER ALL FRAMED OPENINGS SHALL BE AS SHOWN BELOW, UNLESS NOTED OTHERWISE.
- (2) -2×6 for interior openings up to 4'-0". (3) 2 x 6 for exterior openings up to 4'-0"
- (2) 2 X 8 FOR INTERIOR OPENINGS UP TO 6'-0", (3) 2 X 8 FOR EXTERIOR OPENINGS UP TO 6'-0"
- (2) -2×10 for interior openings up to 8'-0", (3) 2 x 10 for exterior openings up to 8'-0"
- (2) 2 x 12 FOR INTERIOR OPENINGS UP TO 10'-0", (3) 2 x 12 FOR EXTERIOR OPENINGS UP TO 10'-0"
- 13. EXTERIOR WALL STUDS SHALL BE STRAPPED TO ROOF TRUSSES OR RAFTERS WITH SIMPSON CONNECTORS OR EQUAL. PROVIDE 3 STUDS (MIN.) FOR GIRDER TRUSS AND BEAM BEARING POINTS.
- 14. WHERE WOOD JOISTS/BEAMS ETC. FRAME INTO OTHER MEMBERS INSTALL SIMPSON "LUS" SERIES GALVANIZED JOIST HANGERS.
- 15. PLYWOOD DECKING SHALL BE IN ACCORDANCE WITH RECOMMENDATIONS OF THE AMERICAN PLYWOOD ASSOCIATION (APA). PLYWOOD SHEATHING SHALL BE APA STRUCTURAL I, IDENTIFIED WITH APA GRADE-TRADEMARK AND SHALL MEET THE REQUIREMENTS OF US PRODUCT STANDARD PSI OR APA PRP-108. ALL PLYWOOD WITH AN EDGE EXPOSED TO THE EXTERIOR SHALL BE EXTERIOR GRADE. FLOOR DECKING SHALL BE $\frac{3}{4}$ " minimum and glued and fastened to floor FRAMING. ROOF DECKING SHALL BE 3/4" MINIMUM AND NAILED WITH 8D RING SHANK NAILS @ 6" IN THE FIELD AND 4" ALONG THE EDGES.
- 16. FINISH CARPENTRY SHALL INCLUDE TRIM, FRAMES, PANELING AND CABINETRY. PROFILES AND PLASTIC LAMINATE ARE TO BE AS SELECTED BY THE OWNER OR NOTED ON THE DRAWINGS. CABINETS SHALL BE CUSTOM OR PREMIUM GRADES AS NOTED OR DETERMINED BY THE OWNER. PARTICLE OR PRESS BOARD SHALL NOT BE USED. SELECT GRADE SOUTHERN YELLOW PINE SHALL BE USED AS A QUALITY STANDARD FOR TRIM, FRAMES AND BASE UNLESS OTHERWISE NOTED. ALL WORK SHALL BE PERFORMED BY SKILLED FINISH CARPENTERS.

GENERAL NOTES


- ALL CONSTRUCTION SHALL CONFIRM TO THE 2014 FLORIDA BUILDING CODE AND ALL APPLICABLE CODES IN THE CITY OF KEY WEST.
- DRAWINGS SHOW TYPICAL AND CERTAIN SPECIFIC CONDITIONS ONLY. FOR DETAILS NOT SPECIFICALLY SHOWN. PROVIDE DETAILS SIMILAR TO THOSE SHOWN.
- VERIFY ALL EXISTING CONDITIONS, DIMENSIONS, AND ELEVATIONS BEFORE STARTING WORK. NOTIFY THE ARCHITECT OF ANY DISCREPANCY.
- NOTIFY THE ARCHITECT OF CONDITIONS ENCOUNTERED IN THE FILED CONTRARY TO THOSE SHOWN ON THE CONTRACT DOCUMENTS.
- THE CONTRACTOR IS SOLELY RESPONSIBLE FOR THE DESIGN, ADEQUACY, AND SAFETY OF ERECTION BRACING, SHORING, TEMPORARY SUPPORTS, ETC.
- COORDINATE THE CONTRACT DOCUMENTS WITH MECHANICAL, PLUMING, ELECTRIC, AND CIVIL DRAWINGS.
- COORDINATE AND VERIFY FLOOR AND ROOF OPENING SIZES AND LOCATIONS WITH ARCHITECTURAL, MECHANICAL, PLUMBING, AND ELECTRICAL DRAWINGS.



311 Elizabeth DOOR **SCHEDULE & GENERAL NOTES** M.B. Ingram January 7, 2016



1/8" = 1'-0"

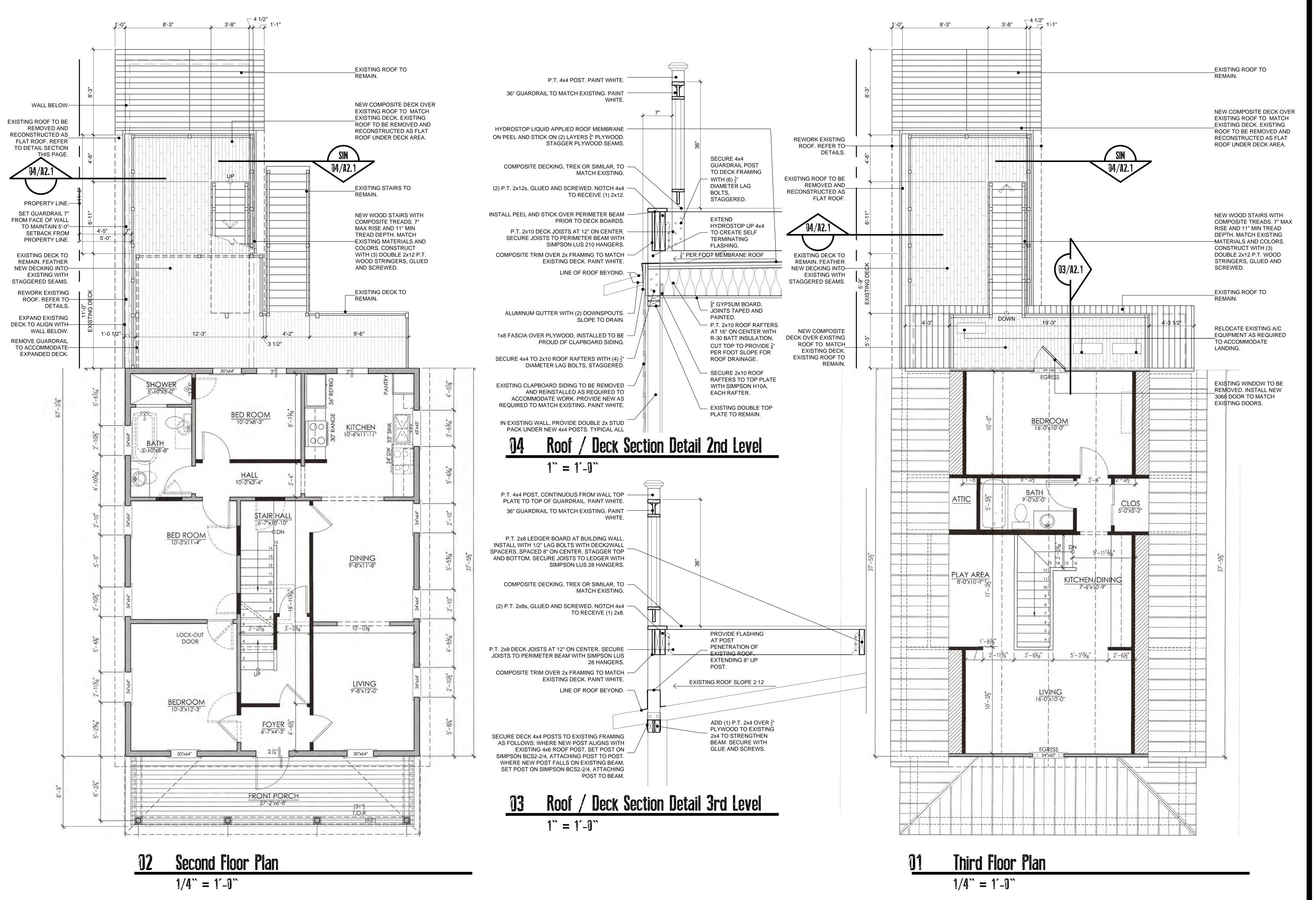



311 Elizabeth

SITE PLAN

M.B. Ingram January7,2016

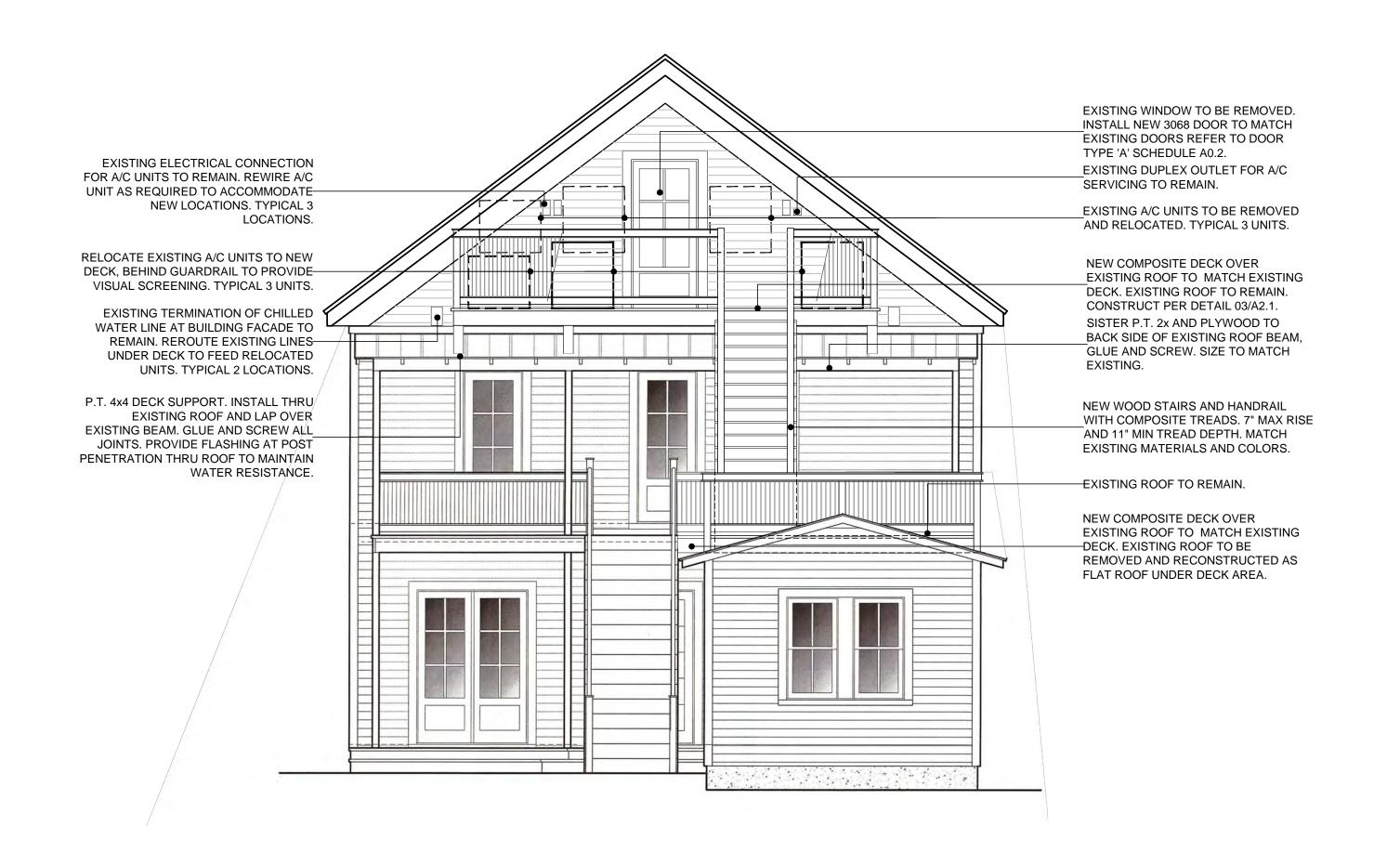
A11



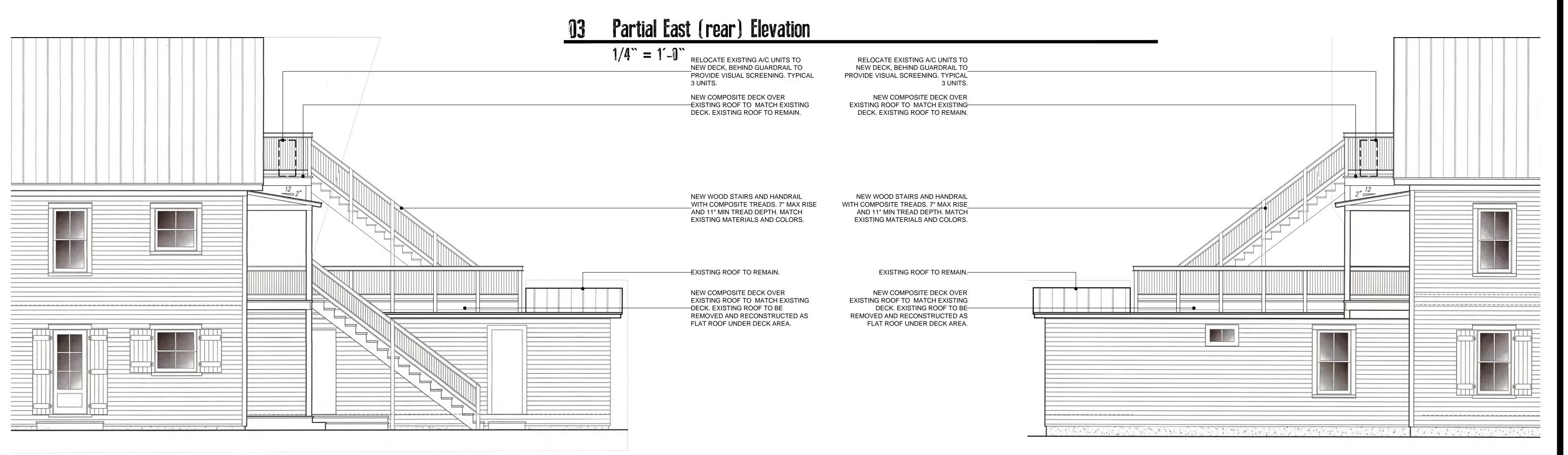


311 Elizabeth
PARTIAL FLOOR
PLANS AND
DETAIL
SECTION
M.B. Ingram
January7,2016

A2.1







311 Elizabeth

PARTIAL EXTERIOR ELEVATIONS

M.B. Ingram January7,2016

lary 7, 2016

O2 Partial South (side) Elevation

Partial North (side) Elevation

1/4" = 1'-0"

The Historic Architectural Review Commission will hold a public hearing <u>at 5:30 p.m., February 23, 2016 at Old City Hall, 510 Greene Street</u>, Key West, Florida. The purpose of the hearing will be to consider a request for:

NEW EXTERIOR STAIRCASE AND DECK OVER REAR ADDITION. PARTIAL DEMOLITION OF REAR ADDITION ROOF.

FOR-#311 ELIZABETH STREET

Applicant - Michael Ingram, Architect

Application #H15-01-1864

If you wish to see the application or have any questions, you may visit the Planning Department during regular office hours at 3140 Flagler Avenue, call 305-809-3973 or visit our website at www.citvofkevwest-fl.gov.

THIS NOTICE CAN NOT BE REMOVED FROM THE SITE UNTIL HARC FINAL DETERMINATION

ADA ASSISTANCE: It is the policy of the City of Key West to comply with all requirements of the Americans with Disabilities Act (ADA). Please call the TTY number at 800-955-8771 or 800-955-8770 (Voice) or the ADA Coordinator at 305-809-3731 at least five business days in advance for sign language interpreters, assistive listening devices, or materials in accessible format.







PROPERTY APPRAISER INFORMATION

» Tax Collector

Monroe County Cities

- » City of Key West
- » City of Marathon
- » City of Key Colony Beach
- » City of Layton
- » Islamorada, Village of Islands

First Time Home Buyer (IRS)

- » Cancellation of Debt Flyer (English)
- » Cancellation of Debt Flyer (Spanish)
- » 1st Time Homebuyers Fact Sheet
- » 1st Time Homebuyers Basic Information
- » 1st Time Homebuyers Scenarios
- » 1st Time Homebuyers O& A's

IRS Links

- » Make Work Pay Credit
- » Energy Conservation Credit

Other Links

- » FL Dept Rev Property Tax Oversight
- » Census Info

Property Record Card -

Maps are now launching the new map application version.

Return to Search Results | Modify Search | New Search | Send Email to MCPA Regarding this Parcel | Estimate Taxes on this Parcel

Previous Record Alternate Key: 1003841 Parcel ID: 00003680-000000 Next Record

Ownership Details

Mailing Address: SALLEY LLC 34 W ORANGE ST TARPON SPRINGS, FL 34689-3444

Property Details

08 - MULTI FAMILY LESS THAN 10UNITS PC Code:

Millage Group:

10KW

Affordable

No Housing:

Section-

Township-06-68-25

Range:

Property

311 ELIZABETH ST KEY WEST

Location:

KW PT LOT 3 SQR 22 H3-30 H3-30 OR860-1315D/C OR875-2370/73 OR877-1217 OR1052-1541 Legal

OR1052-1766 OR1412-1472/73R/S OR2634-1628/29 OR2634-1630/31 OR2675-168LET/ADM Description:

OR2695-512/14 OR2695-515/16

Click Map Image to open interactive viewer



Land Details

Land Use Code	Frontage	Depth	Land Area
0800 - MULTI FAMILY	57	93	4,991.00 SF

Building Summary

Number of Buildings: 2 Number of Commercial Buildings: 0 Total Living Area: 3132

Year Built: 1953

Building 1 Details

Building Type	R2	Condition	G	Quality Grade	650
Effective Age	4	Perimeter	324	Depreciation %	2
Year Built	1953	Special Arch	0	Grnd Floor Area	2,488

Functional Obs Economic Obs 0 1

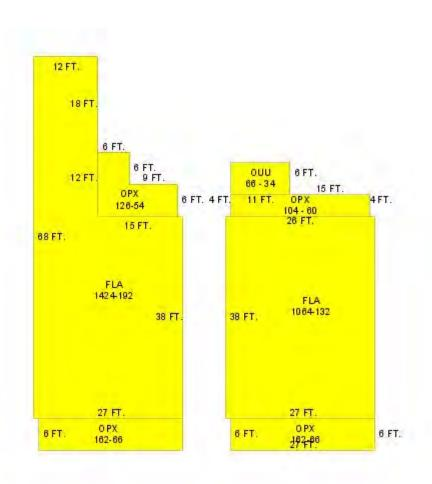
Inclusions: R2 includes 2 3-fixture baths and 2 kitchens.

Roof Type GABLE/HIP Roof Cover **METAL** Foundation WD CONC PADS Heat 1 Heat 2 **NONE** NONE Bedrooms 6 Heat Src 1 **NONE** Heat Src 2 **NONE**

Extra Features:

2 Fix Bath 0 Vacuum 0 0 3 Fix Bath Garbage Disposal 0 4 Fix Bath 0 Compactor 0

5 Fix Bath	0	Security	0
6 Fix Bath	0	Intercom	0
7 Fix Bath	0	Fireplaces	0
Extra Fix	0	Dishwasher	0



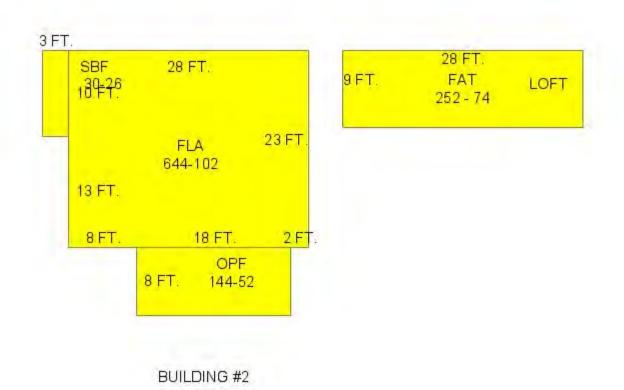
Sections:

Nbr Type		Ext Wall # Year A		Attic	A/C	Basement %	Finished Basement %	Area	
0	OUU		1	2007					66
1	FLA	12:ABOVE AVERAGE WOOD	1	1988	N	Y	0.00	0.00	1,424
2	OPX		1	1988			0.00	0.00	162
3	OPX		1	1988			0.00	0.00	126
4	OPX		1	1988			0.00	0.00	104
5	FLA	12:ABOVE AVERAGE WOOD	1	1988	N	Y	0.00	0.00	1,064
6	OPX		1	1988			0.00	0.00	162

Building 2 Details

Building Type R1 Condition G Quality Grade 450

Effective Age	4	Perimeter	102	Depreciation %	2
Year Built	1953	Special Arch	0	Grnd Floor Area	644
Functional Obs	0	Economic Obs	0		
Inclusions:	R1 includes 1 3-	fixture bath and 1 ki	tchen.		
Roof Type	GABLE/HIP	Roof Cover	METAL	Foundation	CONCR FTR
Heat 1	NONE	Heat 2	NONE	Bedrooms	1
Heat Src 1	NONE	Heat Src 2	NONE		
Extra Features:					
2 Fix Bath		0 Vacuum			0
3 Fix Bath		0 Garbage Dis	posal		0
4 Fix Bath		0 Compactor			0
5 Fix Bath		0 Security			0
6 Fix Bath		0 Intercom			0
7 Fix Bath		0 Fireplaces			0
Extra Fix		0 Dishwasher			0



Sections:

Nbr	Type	Ext Wall	# Stories	Year Built	Attic A/C	Basement %	Finished Basement %	Area
0	FAT		1	1988				252

1	FLA	5:C.B.S.	1	1988	N	Y	0.00	0.00	644
2	SBF	5:C.B.S.	1	1988	N	N	0.00	0.00	30
3	OPF	5:C.B.S.	1	1988			0.00	0.00	144

Misc Improvement Details

Nbr	Type	# Units	Length	Width	Year Built	Roll Year	Grade	Life
1	PO4:RES POOL	175 SF	25	7	1985	1986	5	50
2	WD2:WOOD DECK	1,075 SF	0	0	1985	1986	2	40
3	FN2:FENCES	132 SF	22	6	1985	1986	2	30
4	FN2:FENCES	123 SF	41	3	1979	1980	4	30
6	PT3:PATIO	180 SF	18	10	1977	1978	2	50
7	PT5:TILE PATIO	60 SF	10	6	2001	2002	3	50

Appraiser Notes

TPP AK-8905106. 2002-12-27 (421) 2 TRANSIENT RENTAL UNITS
2005-02-04 IS BEING LISTED FOR \$1995,000. HAS A LICENSED GUES THOUSESKI
2012-04-17 WWW.KEYWESTPALMCOURT.COM
2015-01-15 FIELD CHECK CONFIRMS PARCEL REMAINS UNDER INTERIOR REHAB OF MAIN
HOUSE.QG/EFF AGE ADJUSTED FOR 2015.DKRAUSE
PALM COURT

Building Permits

Bldg	Number	Date Issued	Date Completed	Amount	Description	Notes
	14-5581	12/10/2014		280,000		REMOLDEL HOUSE INSTALL 22 WINDOWS. NEW KITCHEN CABINETS BATHROOM FINISHES, DRYWALL, DOORS AND TRIM
	15-0332	02/02/2015		20,000		REWIRE BUILDING AND BUILD 3 GANG METER INSTALL 2- 200 AMP PANELS
	15-0277	02/03/2015		17,500		INSTALL PLUMBING FOR 3 TOILETS, 2 SHOWERS, 2 TUBS, 3 KITCHEN SINKS, 3 DISHWASHERS AND 3 WATER HEATERS
	15-0299	02/06/2015		3,400		R & R 320 SF PARKING AREA WITH PAVERS
1	97-0001	01/01/1997	07/01/1997	1,185	Residential	FIRE ALARM
2	00-1662	06/19/2000	07/17/2000	8,000	Residential	15 SQS METAL SHINGLES
3	02-2820	10/15/2002	11/23/2002	2,000	Residential	REROOF SHED
4	07-0581	02/08/2007	06/29/2007	1,200	Residential	REPLACE PORCH DECKING ON 2ND.FLOOR

Parcel Value History

Certified Roll Values.

View Taxes for this Parcel.

Roll Total Bldg Total Misc Total Land Total Just	otal School School	
--	--------------------	--

Year	Value	Improvement Value	Value	(Market) Value	Assessed Value	Exempt Value	Taxable Value
2015	164,155	16,150	521,719	702,024	702,024	0	702,024
2014	430,289	16,455	560,719	1,007,463	750,441	25,000	801,324
2013	434,966	16,822	506,662	958,450	695,274	25,000	766,932
2012	439,644	17,187	433,432	890,263	644,602	25,000	719,786
2011	451,641	17,552	200,022	669,215	596,266	25,000	571,267
2010	456,445	17,919	142,238	616,602	559,685	25,000	534,685
2009	506,868	18,703	393,987	919,558	752,429	25,000	727,430
2008	465,589	19,350	526,900	1,011,839	812,257	25,000	787,257
2007	570,948	17,498	869,385	1,457,831	1,097,650	25,000	1,072,650
2006	831,194	18,080	500,555	1,349,829	1,023,789	25,000	998,789
2005	745,943	18,802	447,865	1,212,610	930,333	25,000	905,333
2004	567,128	19,384	368,830	955,342	759,357	25,000	734,357
2003	546,124	20,121	184,415	750,660	623,733	25,000	598,733
2002	552,358	20,719	179,146	752,223	621,566	25,000	596,566
2001	473,572	20,874	179,146	673,592	567,806	25,000	542,806
2000	460,661	21,549	100,111	582,320	504,693	25,000	479,693
1999	435,068	21,037	25,028	481,134	435,604	25,000	410,604
1998	281,514	13,558	96,739	391,811	375,609	25,000	350,609
1997	237,927	12,247	89,573	339,747	339,747	25,000	314,747
1996	212,268	11,679	89,573	313,520	304,921	25,000	279,921
1995	200,838	11,413	89,573	301,824	295,257	25,000	270,257
1994	179,611	10,495	89,573	279,679	279,679	25,000	254,679
1993	179,611	10,825	89,573	280,009	280,009	25,000	255,009
1992	211,868	11,103	89,573	312,544	312,544	25,000	287,544
1991	252,745	11,438	101,428	365,611	365,611	25,000	340,611
1990	248,403	11,722	101,428	361,553	361,553	25,000	336,553
1989	225,821	10,952	100,111	336,884	336,884	25,000	311,884
1988	177,354	8,751	100,111	286,216	286,216	25,000	261,216
1987	154,023	8,987	45,535	208,545	208,545	25,000	183,545
1986	111,743	0	44,007	155,750	155,750	25,000	130,750
1985	108,636	0	23,059	131,695	131,695	25,000	106,695
1984	102,600	0	23,059	125,659	125,659	25,000	100,659
1983	102,600	0	23,059	125,659	125,659	25,000	100,659
1982	102,199	0	23,059	125,258	125,258	25,000	100,258

Parcel Sales History

NOTE: Sales do not generally show up in our computer system until about two to three months after the date of sale. If a recent sale does not show up in this list, please allow more time for the sale record to be processed. Thank you for your patience and understanding.

Sale Date	Official Records Book/Page	Price	Instrument	Qualification
7/18/2014	2695 / 512	1,695,000	WD	03
7/18/2014	2695 / 515	0	WD	11
6/6/2013	2634 / 1628	100	WD	11

Property Search -- Monroe County Property Appraiser

6/6/2013	2634 / 1630	100	WD	11
7/1/1996	1412 / 1472	515,000	WD	U
4/1/1988	1052 / 1766	330,000	WD	Q
4/1/1983	877 / 1217	120,000	WD	Q

This page has been visited 127,834 times.

Monroe County Property Appraiser Scott P. Russell, CFA P.O. Box 1176 Key West, FL 33041-1176