

Staff Report for Item 3b

To: Chairman Bryan Green and Historic Architectural Review

Commission Members

From: Kelly Perkins, MHP

HARC Assistant Planner

Meeting Date: March 22, 2016

Applicant: David Knoll

Application Number: H15-01-1665

Address: #702 Pearl Street

Description of Work:

Partial demolition of side and rear additions with no build back.

Site Facts:

The single story frame vernacular house at 702 Pearl Street is listed as a contributing resource in the survey and was constructed sometime around 1920. By 1965, the house's one-story front porch was enclosed. After 1965, the house had a garage constructed on the north side, which also was enclosed.

Ordinances Cited in Review:

Sec. 102-217 (2): Demolition of non-historic or non-contributing buildings.

Sec. 102-218 (b): Criteria for demolitions.

Staff Analysis

This Certificate of Appropriateness proposes the demolition of a non-historic rear addition and partial demolition of the side garage addition.

Staff believes the demolition will not result in the following items:

(1) The demolition will not diminish the overall historic character of a district or

- (2) Nor will it destroy the historic relationship between buildings or structures and open.
- (3) This demolition will not affect the front building façade. Instead, the demolition will improve the front building façade.
- (4) Staff does not believe elements that are proposed to be demolished will qualify as contributing as set forth in Sec. 1021-62(3).

Therefore this application can be considered for demolition. As these items are not historic, only one reading is required for demolition.

APPLICATION

APPLICATION: HARC ONLY \$50.00 APPLICATION FEE NON-REFUNDABLE



City of Key West

3140 FLAGLER AVENUE KEY WEST, FLORIDA 33040

Phone: 305.809.3956

www.cityofkeywest-fl.gov

HARC PERMIT N	IUMBER	BUILDING PERM	ATT NUMBER	INITIAL & DAT	Ε/
1111	n 1 1/1		انصأيان	2 241	0
11115-1) — <i> </i>	, 41 5 = 9	7474	I X	1.00
1100	/		114		ALLY
FLOODPLAIN P	ERMIT			REVISION #	
FLOOD ZONE	PANEL#	ELEV. L.FL.	SUBSTANTIAL	IMPROVEMENT	
1			YES	NO	%

The state of the s		THE RESERVE OF THE PARTY OF THE	
ADDRESS OF PROPOSED PROJECT:	702 PEARL ST.		# OF UNITS 1
RE#ORALTERNATEKEY:	00023330-000000		
NAME ON DEED:	ESTELLE SCHARF		PHONE NUMBER 973-809-9190
OWNER'S MAILING ADDRESS:	11 WILLOWBROOK DR	•	EMAIL ELLENOWMUSIC@GMAIL.COM
	CALDWELL, NJ 07006-4	D -	
CONTRACTOR COMPANY NAME:	N/A	DE TRWIS	PHONE NUMBER
CONTRACTOR'S CONTACT PERSON:	N/A	FFR 2 / 2010	EARIL
ARCHITECT'S NAME:	DAVID KNOLL	BV:	PHONE NUMBER 305-745-8617
ARCHITECT'S ADDRESS:	19581 MAYAN STREET		EMAIL david@davidknollarch.com
AROUNTED TO ADDICEOU.	SUGARLOAF KEY, FL.	33042	
HARC: PROJECTLOCATEDINHISTORI	C DISTRICT OR IS CONTRIRI	ITING: Y YES NO/SI	EE PART C FOR HARC APPLICATION.)
CONTRACTPRICE FOR PROJECTORE			N/A
FLORIDA STATUTE 837.06: WHOEVER KNOWING			
PERFORMANCE OF HIS OR HER OFFICIAL DUTY	STALL BE GUILT TO PAMISDEMEA	NOR OF THE SECOND DEGREE FO	UNIONABLE PERSECTION // 3.002 OK // 3.003.
PROJECT TYPE: X ONE OR TWO FAMIL			EW X REMODEL
-	OCCUPANCY X ADDITION		IIN FLOOD ZONE AE6
X DEMOLITION	X SITE WORK X INTER		
DETAILED PROJECT DESCRIPTION INC	·		
DEMOLITION OF NON-HISTORIC THE PLOS AND EXTERIOR DENIC			ENCE TO INCLUDE NEW CINICHES, DOODS
INTERIOR AND EXTERIOR RENO AND WINDOWS, SIDING, ROOFIN	VATION OF AN EXISTING 2,11 IG, PAVING, FENCING, DECKI	NG AND AIR CONDITIONING	ENCE TO INCLUDE NEW FINISHES, DOORS ;
34			
IVE OBTAINED ALL NECESSARY APPROVALS FI	ROMASSOCIATIONS, GOVTAGENO		LICABLE TO COMPLETE THE DESCRIBED PROJECT:
ARCHITEAT PRINTIANT DAVID KNOCL		QUALIFIER PRINT NAME:	
ARCHITECT SIGNATURE:		QUALIFIER SIGNATURE:	
Notary Signature as to ARCHITECT:		Notary Signature as to qualifier:	
STATE OF FLORIDA; COUNTY OF MONROE, SWO	ORN TO AND SCRIBED BEFORE ME		YOF MONROE, SWORN TO AND SCRIBED BEFORE ME
THISDAY OF	,20	THISDAYOF	,20
Personally known or produced	as identification.	Personally known or produced	as identification.

Prict 10/26/15

PARTB:

SUPPLEMENTARY PROJECT DETAILS TO AVOID DELAYS/CALL-BACKS

PROPERTY STRUCTURES AFFECTED BY PROJECT:_	X MAIN STRUCTUREACCESS	DRY STRUCTUREX SITE
ACCESSORY STRUCTURES:X GAF	RAGE / CARPORTX DECKX FENCE	OUTBUILDING/SHED
FENCE STRUCTURES:X3FT6		
POOLS:INGROUNDABOVE G	ROUNDSPA /HOTTUBPRIVA	TEPUBLIC
PUBLIC POOLS REQUIRE BD. OF HEALTH LICENSI PUBLIC POOLS REQUIRE BD. OF HEALTH LICENSI		EOCCUDANCY
ROOFING: X NEW ROOF-OVER		
X 5 V METAL ASPI	T. SHGLSBL	T.UP TPO OTHER
FLORIDA ACCESSIBILITY CODE:20%	OF PROJECT FUNDS INVESTED IN ACCI	ESSIBILITY FEATURES.
SIGNAGE: # OFSINGLE FACE	#OF DOUBLE FACE REPLACE	SKINONLY BOULEVARD ZONE
POLEWALL_	PROJECTINGAWNINGHAM	IGINGWINDOW
SQ. FT. OF EACH SIGN FAC	E: (
SUBCONTRACTORS / SPECIALTY CONTRACTORS SUF		
	COMMERCIAL EXH. HOODINTA	
	STEMAIR HANDLERCONDENS	
ELECTRICAL:LIGHTING		
	UNDERGROUND1 PHASE	
PLUMBING:ONE SEWER LAT		
RESTROOMS:MEN'S_	WOMEN'SUNISEXACCES	SIBLE
PARTC: HARCAPPLICATION	ONFORACERTIFICATEOFA	PPROPRIATENESS
APPLICATION FEES: PAINTING SINGLE FAMILY: \$	10 STAFF APPROVAL: \$50 C	OMMISSION REVIEW \$100
PLEASE ATTACH APPROPRIATE VARIANCES / RESOLU	TIONS FROM HARC, PLANNING BOARD O	R TREE COMMISSION.
ATTENTION: NO BUILDING PERMITS WILL BE ISSUED	PRIOR TO HARCAPPROVAL.	
PLEASE SEND ELECTRONIC SUBMISSIONS TO: harco	Roitvofkevayest fl. gov	
INDICATE TYPE OF CERTIFICATE. OF APPROPRIATE		SIGN X PAINTING OTHER
ADDITIONAL INFORMATION:		
PROJECT SPECIFICATIONS: PLEASE PROVIDE PHOTO	S OF EXISTING CONDITIONS, PLANS, PR	RODUCT SAMPLES. TECHNICAL DATA
ARCHITECTURAL FEATURES TO BE ALTERED:		PROPOSED MATERIAL:
WINDOWS AND DOORS	ALUMINUM AND WOOD	WOOD
SIDING	WOOD	WOOD
DECKING	WOOD	WOOD
ROOFING	GALVANIZED METAL	GALVANIZED METAL
DEMOLITION: PLEASEFILLOUTTHEHARCAPPENDIX	FOR PROPOSED DEMOLITION.	
DEMOLITION OF HISTORIC STRUCTURES IS NO	FENCOURAGED BY THE HISTORIC ARC	HITECTURAL REVIEW COMMISSION.
SIGNAGE:(SEEPARTB)BUSINESS SIGNBF	RAND SIGNOTHER:	
Discinere i icense #	EEACADE MOUNTED SO ET OFFACAT	ne

Paid 10/20/15

		SIGN SPECIF	ICATIONS	
SIGNCOPY:		PROPOSED MAT		SIGNS WITH ILLUMINATION:
				TYPE OF LTG.:
				LTG. LINEAL FTG.:
MAX. HGT. OF FONTS:				COLORAND TOTAL LUMENS:
IF USING LIGHT FIXTURES P	LEASEINDICATEHOWMAN	IY: INCLUDESF	PEC. SHEET WITH LOCATION	is and colors.
OFFICIAL USE ONLY:		HARC STAFF OR COMN	ISSION REVIEW	
	_			NTABLED FOR ADD'L. INFO.
HARCMEETINGDATE:	<u></u>	HARCMEETING		HARCMEETING DATE:
REASONS OR CONDITIONS:				
STAFF REVIEW COMMENTS	:			
			, <u>, , , , , , , , , , , , , , , , , , </u>	
HARC PLANNER SIGNATUR	EANDDATE:		HARC CHAIRPERSON SIGN	ATUREAND DATE:
PARTD:	STATEOFFLO	RIDA OFFICIAL I	AOTIFICATIONS	ANDWARNINGS
				EMENT MAYRESULTINYOUR PAYING TWICE FOR
				NTY RECORDER AND A COPY POSTED ON THE JOB SITE
BEFORE THE FIRST INSPEC	CTION. IF YOU INTEND TO OF	STAIN FINANCING CONSULT	I WITH YOUR LENDER OR AN	NATTORNEY BEFORE RECORDING A NOTICE.
FLORIDA STATUTE 469: AB	ESTOS ABATEMENT. AS OV	NNER/CONTRACTOR/AGE	ENT OF RECORD FOR THE CO	ONSTRUCTION APPLIED FOR IN THIS APPLICATION,
				NY INTENT TO DEMOLISH / REMOVE ASBESTOS.
				ND/OR ADDITIONAL RESTRICTIONS APPLICABLE TO THIS
				IONAL PERMITS REQUIRED FROM OTHER GOVERNMENT GINEERS OR OTHER FEDERAL AGENCIES.
FEDERAL LAW REQUIRES I				
Flat by the large of the same	ALCOHOL PRINTER COMMENTS			
OFFICIAL USE ONLY BY PLA	INS EXAMINER OR CHIEF BI	JILDING OFFICIAL:		CBO OR PL. EXAM. APPROVAL:
HARC FEES:	BLDG. FEES:	FIREMARSHALI	FEE: IMPACT FE	ES:
			1	DATE:

CITY OF KEY WEST CERTIFICATE OF APPROPRIATENESS APENDIX FOR DEMOLITIONS



APPLICATION NUMBER H-___-_

This document applies only to those properties located within the City of Key West Historic Zoning Districts, properties outside the historic zoning districts which are listed as contributing in the Historic Architectural Survey and or properties listed in the National Register of Historic Places.

Applications must meet or exceed the requirements outlined by the Secretary of the Interior's Standards for Rehabilitation and Guidelines for Rehabilitation and the Key West's Historic Architectural Guidelines. Once submitted, the application shall be reviewed by staff for completeness and scheduled for presentation to the Historic Architectural Review Commission for the next available meeting, unless the demolition request is for a *bona fide* Code Compliance case, in which case staff may review and approve the demolition request. The applicant must be present at this meeting. Any person that makes changes to an approved Certificate of Appropriateness must submit a new application with such modifications.

The filing of this application does not ensure approval as submitted. Applications that do not possess the required submittals or documentation will be considered incomplete and will not be reviewed for approval.

CRITERIA FOR DEMOLITIONS

Before any Certificate of Appropriateness may be issued for a demolition request, the Historic Architectural Review Commission must find that the following requirements are met (please review and comment on each criterion that applies);

- (1) If the subject of the application is a contributing or historic building or structure, then it should not be demolished unless its condition is irrevocably compromised by extreme deterioration or it does not meet any of the following criteria:
 - (a) The existing condition of the building or structure is irrevocably compromised by extreme deterioration.
 - PORTIONS WHICH ARE REQUESTED TO BE DEMOLISHED ARE NON-HISTORIC AND/OR EXTREMELY DETERIORATED (SEE PHOTOS)

OR THAT THE BUILDING OR STRUCTURE;

- (a) Embodies no distinctive characteristics of a type, period, or method of construction of aesthetic or historic significance in the city and is not a significant and distinguishable building entity whose components may lack individual distinction.
- (b) Is not specifically associated with events that have made a significant contribution to local, state, or national history
- (c) Has no significant character, interest, or value as part of the development, heritage, or cultural characteristics of the city, state or nation, and is not associated with the life of a person significant in the past.
- (d) Is not the site of a historic event with a significant effect upon society.

- (e) Does not exemplify the cultural, political, economic, social, or historic heritage of the city.
- (f) Does not portray the environment in an era of history characterized by a distinctive architectural style.
- (g) If a part of or related to a square, park, or other distinctive area, nevertheless should not be developed or preserved according to a plan based on the area's historic, cultural, natural, or architectural motif.
- (h) Does not have a unique location or singular physical characteristic which represents an established and familiar visual feature of its neighborhood or of the city, and does not exemplify the best remaining architectural type in a neighborhood.
- (i) Has not yielded, and is not likely to yield, information important in history.

CITY OF KEY WEST CERTIFICATE OF APPROPRIATENESS APENDIX FOR DEMOLITIONS



APPLICATION NUMBER H-___-_

	2) For a contributing historic or noncontributing building or structure, a complete construction plan for the ite is approved by the Historic Architectural Review Commission.
	(a) A complete construction plan for the site is included in this application
	XYes Number of pages and date on plans: 5 / 2/29/16No Reason
Commission sh	criteria will also be reviewed by the Historic Architectural Review Commission for proposed demolitions. The nall not issue a Certificate of Appropriateness that would result in the following conditions (please review on each criterion that applies);
	(1) Removing buildings or structures that are important in defining the overall historic character of a district or neighborhood so that the character is diminished. THE PORTIONS WHICH ARE REQUESTED TO BE REMOVED ARE RECENT ADDITIONS AND ARE NON-HISTORIC AND THEIR REMOVAL WOULD NOT DIMINISH THE HISTORIC CHARACTER OF THE DISTRICT OR NEIGHBORHOOD.
	(2) Removing historic buildings or structures and thus destroying the historic relationship between buildings or structures and open space; and NOT APPLICABLE
AND	(3) Removing an historic building or structure in a complex; or removing a building facade; or removing a significant later addition that is important in defining the historic character of a site or the surrounding distric or neighborhood. NOT APPLICABLE
	(4) Removing buildings or structures that would otherwise qualify as contributing. NOT APPLICABLE

Nothing in this application is intended to alter the authority of the Building Official to condemn for demolition dangerous buildings, as provided in Section 102-218 of the Land Development Regulations and Chapter 14 of the Code of Ordinances.

receiving a Certificate of Appropriates proceeding with the work outlined ab	ness, I realize the ove and that the	work shall conform to all applicable laws of this jurisdiction. By at this project will require a Building Permit, approval PRIOR to re will be a final inspection required under this application. I also the of Appropriateness must be submitted for review.
PROPERTY OWNER'S SIGNATURE:	Rung	10/26/15 Estelle Scharf DATE AND PRINT NAME:
	OFFIC	CE USE ONLY
	BUILDIN	NG DESCRIPTION:
		Listed in the NRHPYear
Not listed Year built	Comments	
Reviewed by Staff on Notice of hearing posted First reading meeting date Second Reading meeting date TWO YEAR EXPIRATION DATE		taff Comments

NOTE EDIT

3 / 10 / 16

Re: 1702 Pearl St. - Air condition condenser location

Enid and Kelly:

When speaking with Kelly recently about your issue concerning the condenser location, I told her that I would speak with the owner about the matter. I have spoken with them and we thoroughly discussed all the options we were able to conceive of regarding alternate locations of this equipment to the current location on the rear of the garage roof as shown in my drawings.

Because the lot is substandard, the building drastically crowds the rear property line and leaves very little area for outdoor activities and foliage. That and the condition by Planning that such equipment cannot be any closer to the side and rear property lines than 5'-0" leaves no real desirable alternative. I would ask you to look closely at the drawings to verify these conditions.

Furthermore, I am convinced that the proposed location on the garage roof, well outside the side yard building setback line and at the extreme rear of garage would render the equipment not viewable from the street. A visit to the site would verify this. The height at the lowest end of the roof is 9'-6" and it slopes to higher at the house.

The owner has authorized me to schedule a meeting with you to go over all the parameters of this situation. Please schedule a day and time that is convenient for you to look more closely at this.

Please call me if you have any questions or concerns about this matter.

Sincerely,

David Knoll, Architect

Kelly Perkins

From: Patrick Wright

Sent: Monday, February 29, 2016 4:05 PM

To: david@davidknollarch.com

Cc: Kelly Perkins **Subject:** RE: 702 Pearl St.

David,

Per Sec. 122-1184:

Air conditioning and heating units in residential districts.

In all residential districts, the exhaust or mechanical part of any air conditioning or heating unit, other than window units, shall not be placed or installed within five feet of any side or rear property line. No air conditioning or heating unit shall be placed or installed in a front yard. Where feasible, air conditioning units should be baffled for noise.

As mentioned in the staff report given the 5 foot setback requirement for AC units it is clear that an alternative location on the ground could be considered. If the re-design moves the railings out of the setback and the proposed second story is not in the required side yard setback, planning staff has no issues. Please coordinate with HARC staff moving forward.

Patrick Wright, Planner II

City of Key West Planning Department 3140 Flagler Avenue Key West, Florida 33040-4602 P 305.809.3778 | F 305.809.3978 www.cityofkeywest-fl.gov

From: david@davidknollarch.com [mailto:david@davidknollarch.com]

Sent: Monday, February 29, 2016 8:52 AM

To: Patrick Wright <pwright@cityofkeywest-fl.gov>

Cc: John Malles <mallesj@comcast.net>

Subject: 702 Pearl St.

Hi Patrick,

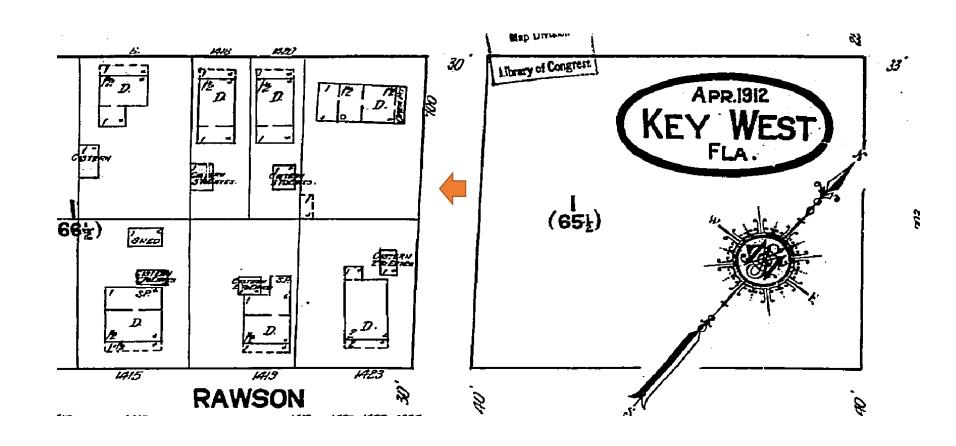
I have informed the owner of this property that there is no area that is outside the building setback area where air conditioning equipment can be located due to the crowding of the site by the home, except on the roof of the existing non-historic garage. Can you verify for the owner's benefit that air conditioning equipment cannot be located in the building setback area? I have redesigned the rail enclosure for the equipment so that there is no "compounding of a non-conformance" there and eliminated the upper level addition per the owner's request. Therefore, I request that you pull the variance application for the project and I will be submitting it for the March 24th HARC Board meeting.

I'd enjoy hearing more about your adventures in the Virgin Islands. I am currently making plans for my second visit to Dominica, the "tropical jewel of the Caribbean".

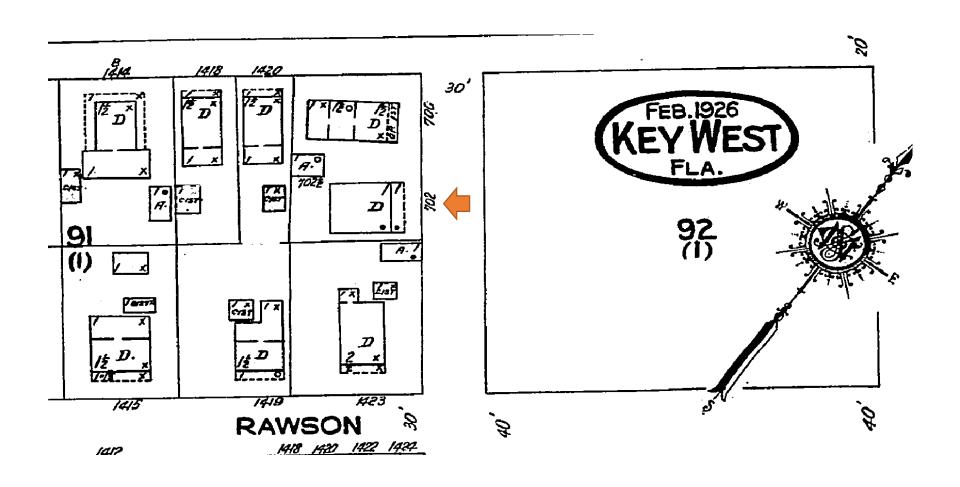
Thanks,

DAVID KNOLL, ARCHITECT ARCHITECTURE AND GARDEN DESIGN


1 9 5 8 1 M A Y A N S T. S U G A R L O A F, F L. 3 3 0 4 2 3 0 5 - 7 4 5 - 8 6 1 7 <u>www.davidknollarch.com</u> <u>facebook.com/KnollArchitect</u>



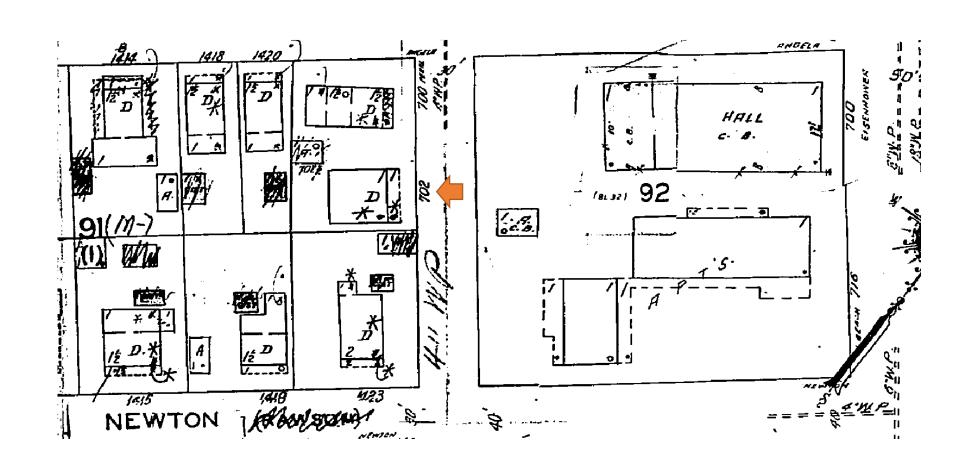
1912 Sanborn Map



1926 Sanborn Map



1948 Sanborn Map



1962 Sanborn Map

PROJECT PHOTOS




Property Appraiser's Photo, c. 1965. Monroe County Public Library.




1920s Aerial Photo. Monroe County Public Library.





Close-up of 1920s Aerial Photo. Monroe County Public Library.






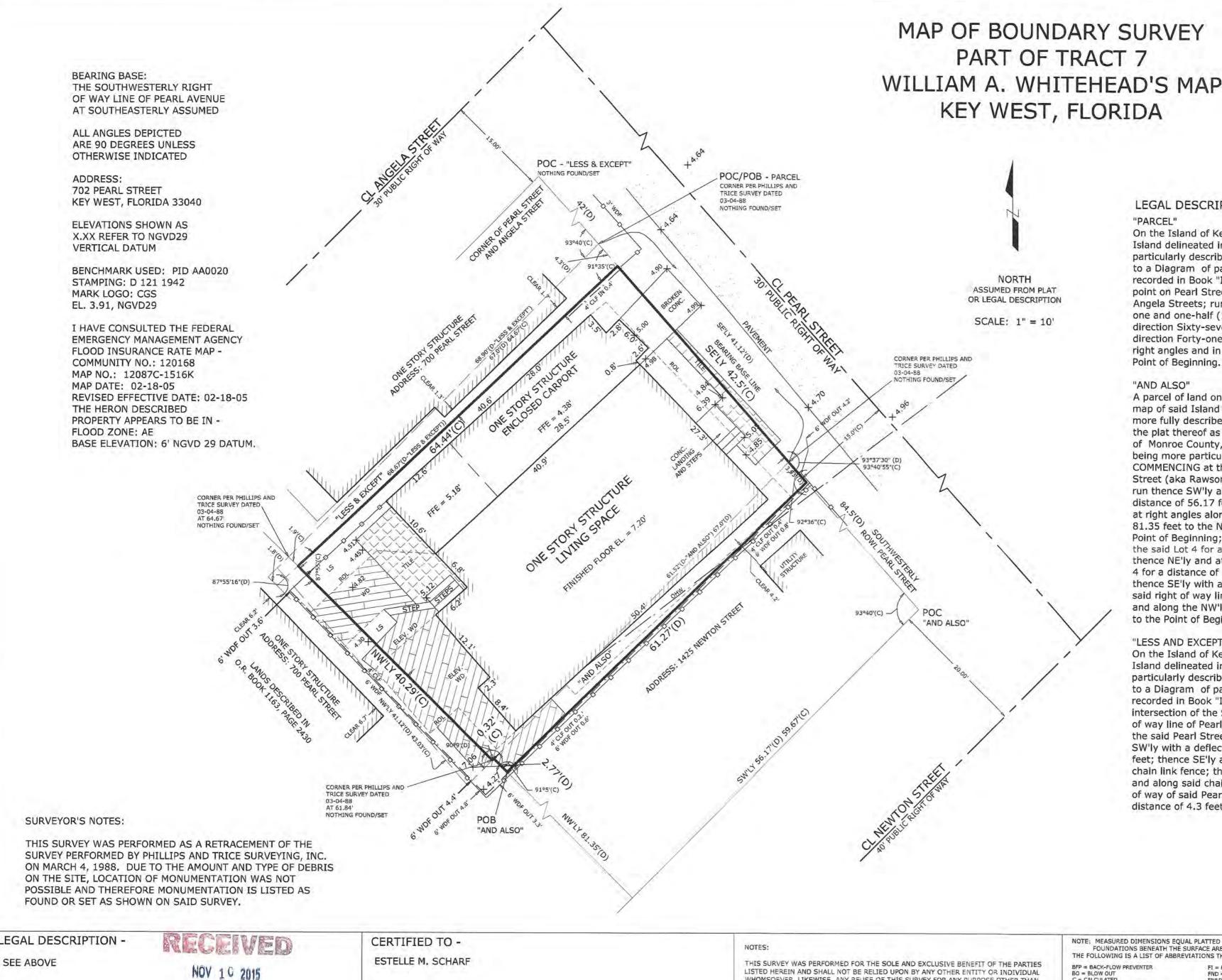












LOCATION MAP - NTS

LEGAL DESCRIPTION -

On the Island of Key West, and known as William A. Whitehead's map of said Island delineated in February, A.D., 1829, as part of Tract Seven(7) but more particularly described as a part of Lot Three(3), of Square One(1), according to a Diagram of part of said Tract Seven(7), by Benjamin Albury, Sr., and recorded in Book "I", page 389, Monroe County Records; COMMENCING at a point on Pearl Street, distant Forty-two (42) feet from the corner of Pearl and Angela Streets; running in a Southeasterly direction Forty-one (41)feet and one and one-half (1-1/2) inches; thence at right angles in Southwesterly direction Sixty-seven (67) feet; thence at right angles and in a Northwesterly direction Forty-one (41) feet and one and one-half (1-1/2) inches; thence at right angles and in a Northeasterly direction Sixty-seven (67) feet back to the Point of Beginning.

"AND ALSO"

A parcel of land on the Island of Key West, according to W.A. Whitehead's map of said Island as delineated in 1829, as part of Tract Seven(7) which is more fully described in a diagram made by Benjamin Albury, Sr., according to the plat thereof as recorded in Deed Book "I", page 389, of the Public Records of Monroe County, Florida as part of Lot Four(4) on said diagram, said parcel being more particularly described as follows:

COMMENCING at the intersection of the NW'ly right of way line of Newton Street (aka Rawson Street) with the SW'ly right of way line of Pearl Street and run thence SW'ly along the NW'ly right of way line of said Newton Street for a distance of 56.17 feet, to the SW'ly corner of the said Lot 4; thence NW'ly and at right angles along the SW'ly boundary line of the said Lot 4 for a distance of 81.35 feet to the NW'ly face of an existing wood fence, said point being the Point of Beginning; thence continue NW'ly along the SW'ly boundary line of the said Lot 4 for a distance of 2.77 feet to the NW'ly corner of said Lot 4; thence NE'ly and at right angles along the NW'ly boundary line of the said Lot 4 for a distance of 61.52 feet to the SW'ly right of way line of Pearl Street; thence SE'ly with a deflection angle of 93°37'30" to the right and along the said right of way line of Pearl Street for a distance of 3.93 feet; thence SW'ly and along the NW'ly face of said wood fence for a distance of 61.27 feet back to the Point of Beginning.

"LESS AND EXCEPT"

On the Island of Key West, and known as William A. Whitehead's map of said Island delineated in February, A.D., 1829, as part of Tract Seven(7) but more particularly described as a part of Lot Three(3), of Square One(1), according to a Diagram of part of said Tract Seven(7), by Benjamin Albury, Sr., and recorded in Book "I", page 389, Monroe County Records; COMMENCING at the intersection of the SE'ly right of way line of Angela Street with the SW'ly right of way line of Pearl Street and run SE'ly along the SW'ly right of way line of the said Pearl Street for a distance of 42 feet to the Point of Beginning; thence SW'ly with a deflection angle of 86°18'02" to the right for a distance of 68.90 feet; thence SE'ly and at right angles for a distance of 1.8 feet to an existing chain link fence; thence NE'ly with a deflection angle of 87°55'16" to the left and along said chain link fence for a distance of 68.67 feet to the SW'ly right of way of said Pearl Street; thence NW'ly and along the said Pearl Street for a distance of 4.3 feet back to the Point of Beginning.

LEGAL DESCRIPTION -

CITY OF KEY WEST

PLANNING DEPT. I HEREBY CERTIFY THAT THIS SURVEY WAS MADE UNDER MY RESPONSIBLE CHARGE AND

FIELD WORK 04/27/15 DATE -/-/-DATE 1 OF SHEET DRAWN BY: GF/KK

CHECKED BY: RER

NVOICE #: 15040706

SCALE:

1"=10" MEETS THE STANDARDS OF PRACTICE AS SET FORTH BY THE FLORIDA BOARD OF PROFESSIONAL SURVEYORS AND MAPFERS IN CHAPTER 5J-17, FLORIDA ADMINISTRATIVE CODE, PURSUANT TO SECTION 472,027, FLORIDA STATUTES, THIS SURVEY, WHEN SCHEDULE B HAS BEEN PROVIDED MEETS THE PROVISIONS OF FLORIDA ENDORSEMENT FORM 9, SUBPARAGRAPH 1(B) 1(SETBACKS), 1(B)3(ENCROACHMENTS), & 1(B)4(EASEMENTS), SCHEDULE "B" HAS NOT BEEN PROVIDE

> SIGNED ROBERT E. REECE, PSM 5632, PROFESSIONAL SURVEYOR AND MAPPEL

NOT VALID WITHOUT THE NATURE AND THE ORIGINAL RAISED SEAL OF A FLORIDA SURVEYOR AND MAPPER



127 INDUSTRIAL ROAD, BIG PINE KEY, FL 33043 OFFICE (305) 872 - 1348 FAX (305) 872 - 5622

WHOMSOEVER, LIKEWISE, ANY REUSE OF THIS SURVEY FOR ANY PURPOSE OTHER THAN WHICH WAS ORIGINALLY INTENDED, WITHOUT THE WRITTEN PERMISSION OF THE UNDERSIGNED SURVEYOR & MAPPER, WILL BE DONE SO AT THE RISK OF THE REUSING PARTY AND WITHOUT ANY LIABILITY TO THE UNDERSIGNED SURVEYOR & MAPPER.

LEGAL DESCRIPTIONS HAVE BEEN FURNISHED BY THE CLIENT OR HIS/HER REPRESENTATIVE, PUBLIC RECORDS HAVE NOT BEEN RESEARCHED BY THE SURVEYOR TO DETERMINE THE ACCURACY OF THESE DESCRIPTIONS NOR HAVE ADJOINING PROPERTIES BEEN RESEARCHED TO DETERMINE OVERLAPS OR HIATUS.

ADDITIONS OR DELETIONS TO THIS SURVEY MAP BY OTHER THAN THE SIGNING PARTY OR PARTIES IS PROHIBITED WITHOUT WRITTEN CONSENT OF THE SIGNING PARTY OR PARTIES. NOTE: MEASURED DIMENSIONS EQUAL PLATTED OR DESCRIBED DIMENSIONS UNLESS INDICATED OTHERWISE.

FI = FENCE INSIDE

FO = FENCE OUTSIDE

THE FOLLOWING IS A LIST OF ABBREVIATIONS THAT MAY BE FOUND ON THIS SHEET. BFP = BACK-FLOW PREVENTER BO = BLOW OUT C = CALCULATED

C&G = 2' CONCRETE CURB & GUTTER CB = CONCRETE BLOCK CBW = CONCRETE BLOCK WALL
CBRW = CONCRETE BLOCK RETAINING WALL CI = CURB INLET

CL = CENTERLINE CLF = CHAINLINK FENCE CM = CONCRETE MONUMENT CONC = CONCRETE C/S = CONCRETE SLAB CVRD = COVERED

D = DEED

DEASE = DRAINAGE EASEMENT

DELTA = DELTA ANGLE

ELEV = ELEVATED

EM = ELECTRIC METER

DMH = DRAINAGE MANHOLE

ENCL = ENCLOSURE FFE = FINISHED FLOOR ELEVATION FH = FIRE HYDRANT

THIS SURVEY DOES NOT PURPORT TO SHOW OWNERSHIP OF WALLS OR FENCES ALONG

GI = GRATE INLET GL = GROUND LEVEL GW = GUY WIRE HB = HOSE BIB IR = IRON ROD L = ARC LENGTH LE = LOWER ENCLOSURE LS = LANDSCAPING M = MEASURED MB = MAILBOX MHWL = MEAN HIGH WATER LINE MTLF = METAL FENCE NAVD = NORTH AMERICAN VERTICAL DATUM (1988)
NGVD = NATIONAL GEODETIC
VERTICAL DATUM (1929)
NTS = NOT TO SCALE

OHW = OVERHEAD WIRES

PC = POINT OF CURVE FND = FOUND FN&D = FOUND NAIL & DISK (#XXXX) PCC = POINT OF COMPOUND CURVE PCP = PERMANENT CONTROL POINT PI = POINT OF INTERSECTION PK = PARKER KALON NAIL PM = PARKING METER
POB = POINT OF BEGINNING MONUMENT PT = POINT OF TANGENT R = RADIUS

POC = POINT OF COMMENCEMENT PRC = POINT OF REVERSE CURVE ROL = ROOF OVERHANG LINE ROWL = RIGHT OF WAY LINE R/W = RIGHT OF WAY SCO = SANITARY CLEAN-OUT SN&D = SET NAIL & DISK LB 7846 SIR = SET IRON ROD 1/2" LB 7846 SMH = SANITARY MANHOLE SPV = SPRINKLER CONTROL VALVE SV = SEWER VALVE TMH = TELEPHONE MANHOLE

TS = TRAFFIC SIGN
TYP = TYPICAL
UPASE = UTILITY FASEMENT
UPC = CONCRETE UTILITY POLE
UPM = METAL UTILITY POLE
UPW = WOOD UTILITY POLE
VB = VIDEO BOX
WD = WOOD DECK
WDF = WOOD FENCE
WL = WOOD LANDING
WM = WATER METER
WRACK LINE = LINE OF DEBRIS
ON SHORE
WY = WATER VALVE
T = TREE
TBW = BUTTONWOOD
TGL = GUMBO LIMBO TGL = GUMBO LIMBO TMA = MAHOGANY TO = OAK TPA = PALM YPAC = COCONUT PALM TPOIN = ROYAL POINCIANA TSCH = SCHEFFLERA TSG = SEAGRAPE TUNK = UNKNOWN

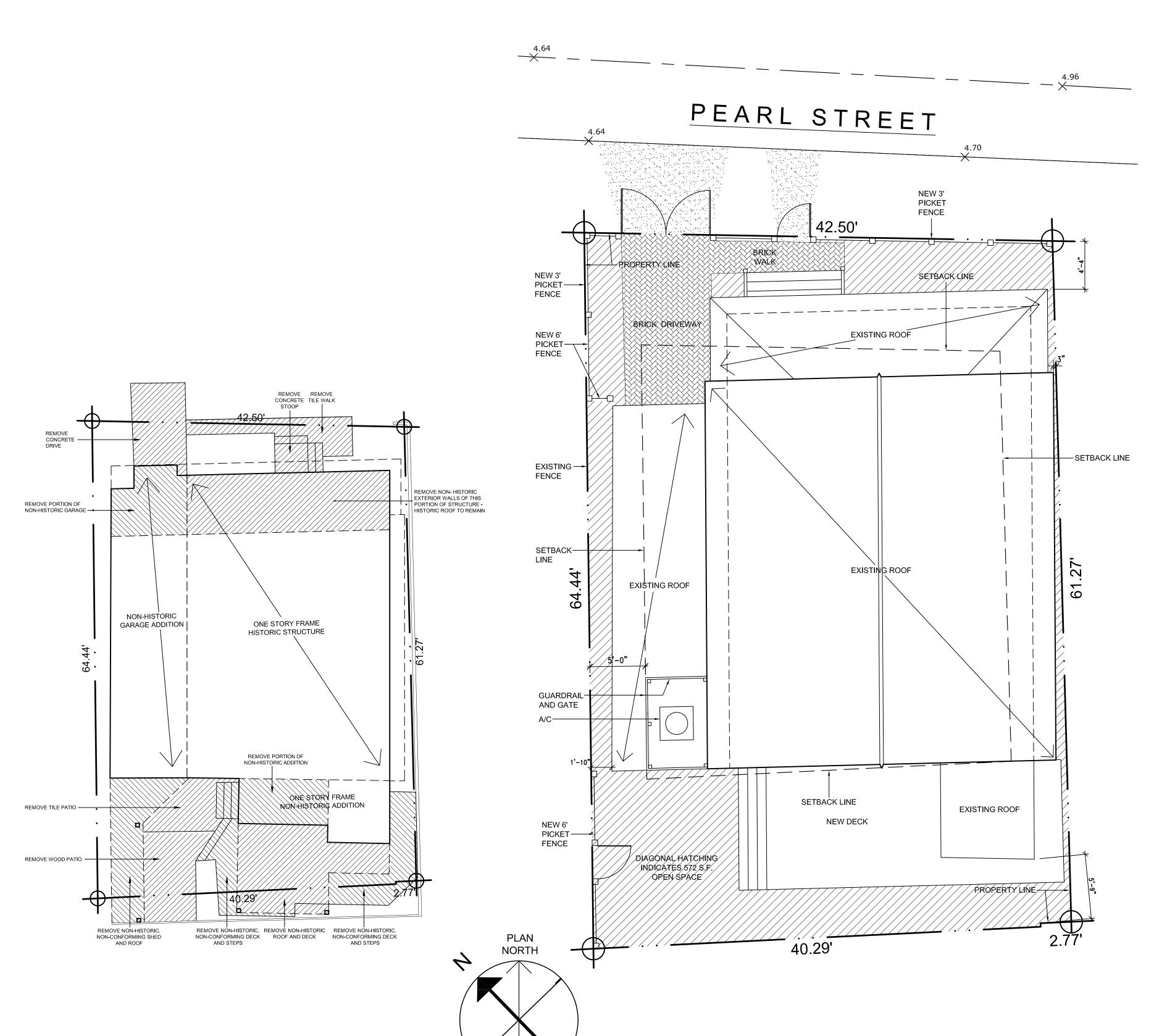
TOB = TOP OF BANK TOS = TOE OF SLOPE

TS = TRAFFIC SIGN

RENOVATION AND ADDITIONS FOR:

702 PEARL STREET

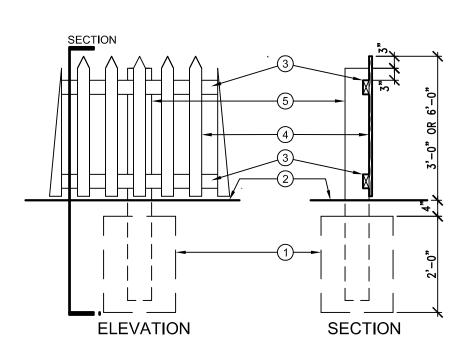
KEY WEST, FLORIDA



PROPOSED SITE PLAN
3/16" = 1'-0"

FENCE NOTES

- 1. 18" DIAMETER CONCRETE FOOTING
- 3. P.T. 2X4 RAIL LET INTO POST
- P.T. 1X3 WOOD PICKETS SPACED 3½"
 P.T. 6X6 POST 6'-0" O.C. MAXIMUM



FENCE

SITE DATA			
1. LAND USE DISTRICT:	HMDR - HISTORIC MEDIUM I	DENSITY RESIDENTIAL	
2. FLOOD ZONE: AE6 N	GVD / BUILDING FLOOR ELE	VATION: 7.2' NGVD	
3. <u>LOT AREA</u> : 2,681 S.F.			
4. <u>SETBACKS</u> :	REQUIRED	EXISTING	PROPOSED
FRONT	10.0'	4.3'	NO CHANGE
SIDE	5.0'	.25' + .8'	NO CHANGE
REAR	15.0'	5.6'	NO CHANGE
5. <u>LOT COVERAGE:</u>	REQUIRED	EXISTING	PROPOSED
BUILDING	40% MAX.	2,111 S.F. (79%)	1,672 S.F. (62%)
IMP. SURFACE	60% MAX.	2,080 S.F. (78%)	1,744 S.F. (65%)
OPEN SPACE	35% MIN.	287 S.F. (11%)	572 S.F. (22%)
6. PROPOSED STORMW THE WORK DEPICTED		DECREASE STORMWATER RU	JNOFF

DEMOLITION PLAN

1/8" = 1'-0"

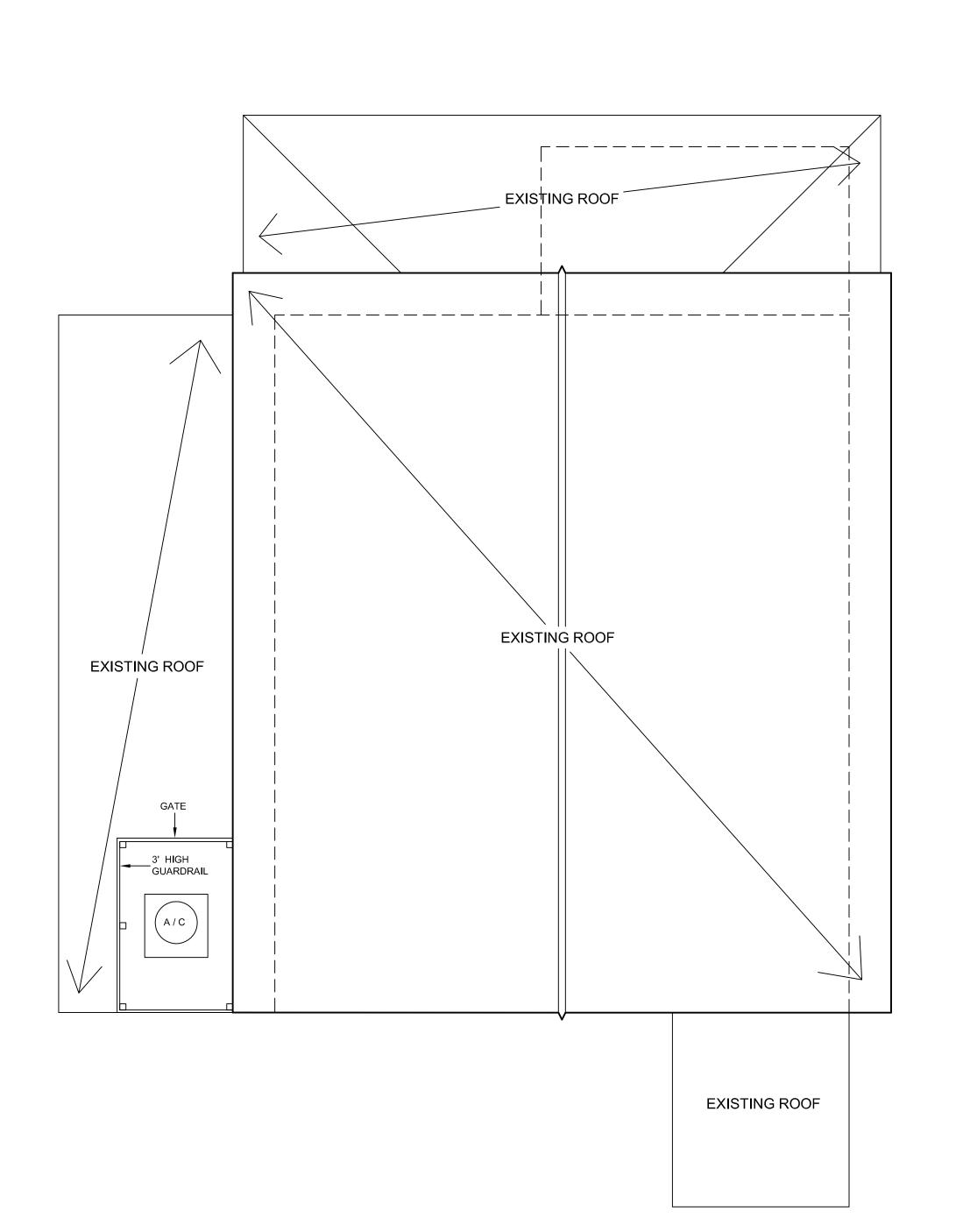
REVISIONS
DATE

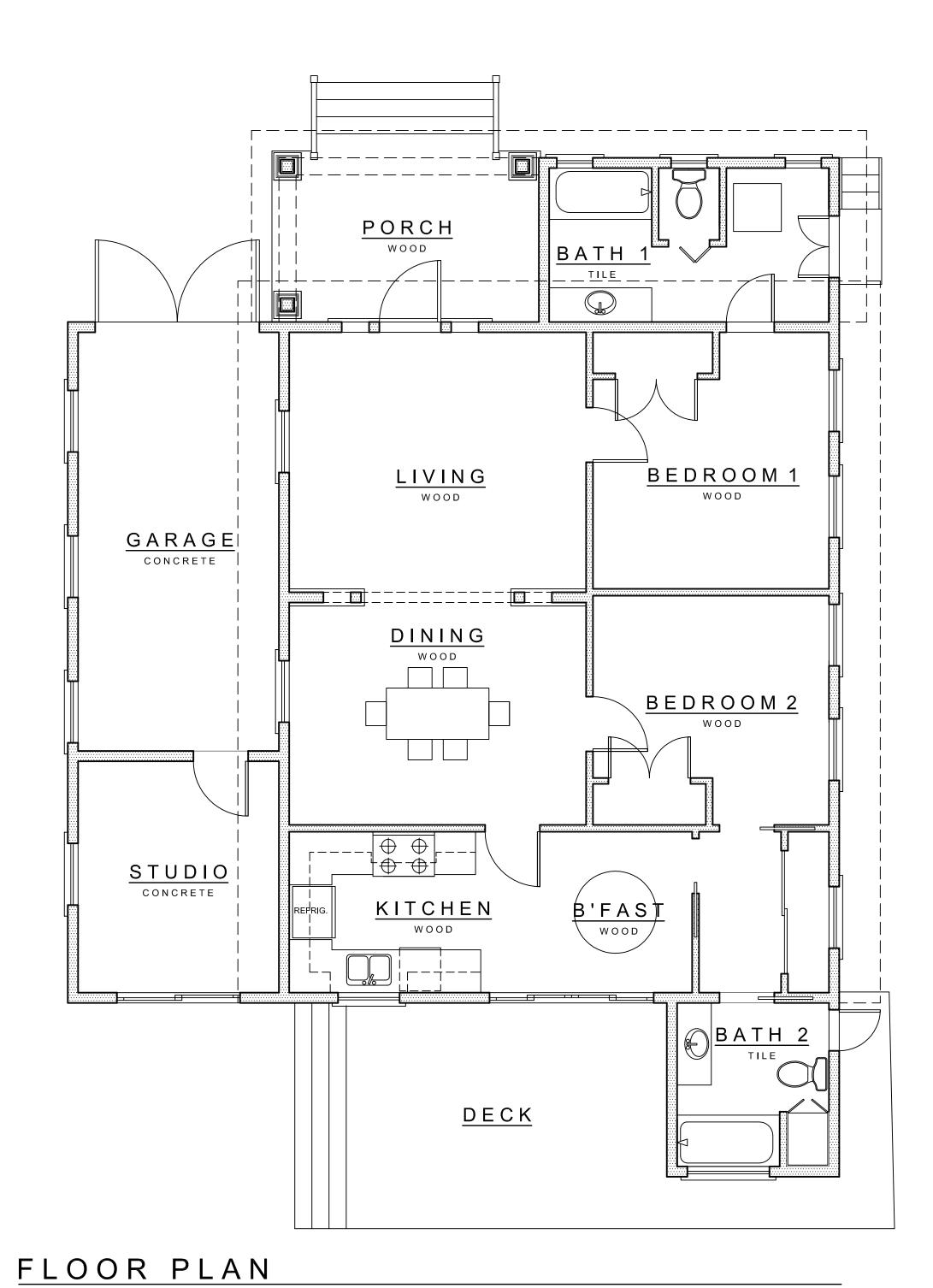
DATE

PEARL STR

DATE OF ISSUE:

2 / 29 / 16





ROOF PLAN

PROPOSED PLANS

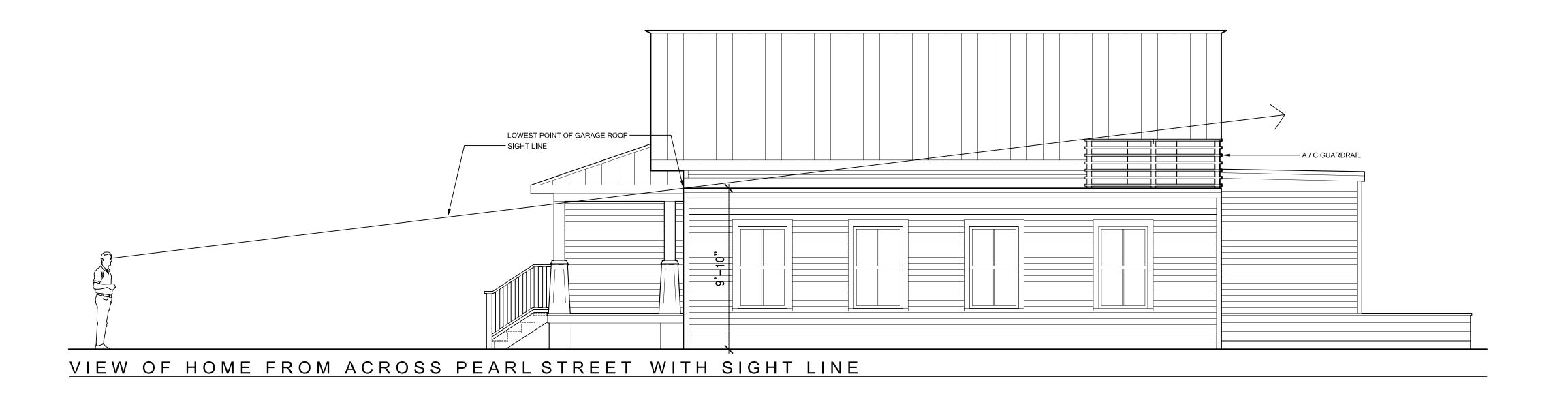
REVISIONS

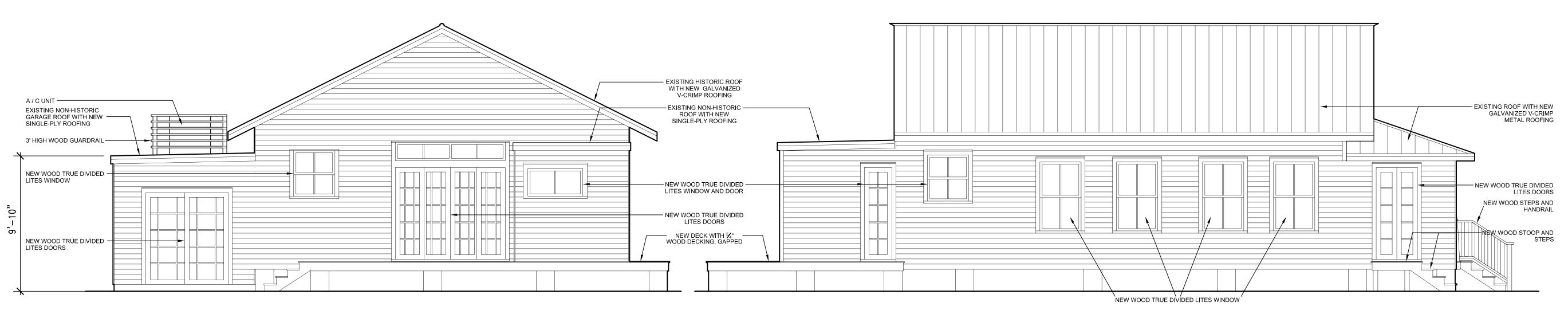
O. DATE

RENOVATION AND ADDITIONS FO

DATE OF ISSUE:

2 / 29 / 16



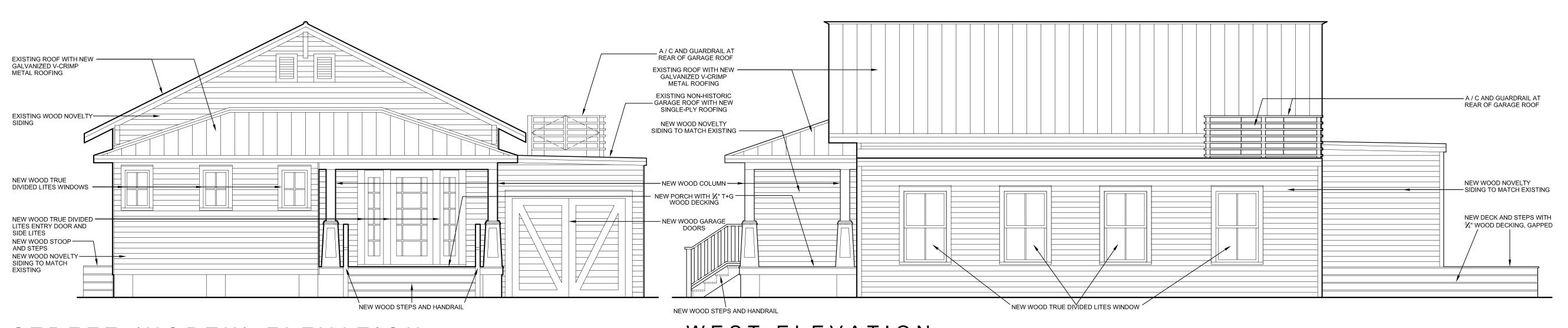


REAR (SOUTH) ELEVATION

EAST ELEVATION

ALL NEW WINDOWS AND DOORS ARE TO RECEIVE <u>ASTRO GUARD</u> FABRIC SHUTTERS

THE ENTIRE HOUSE IS TO BE PAINTED



STREET (NORTH) ELEVATION

WEST ELEVATION

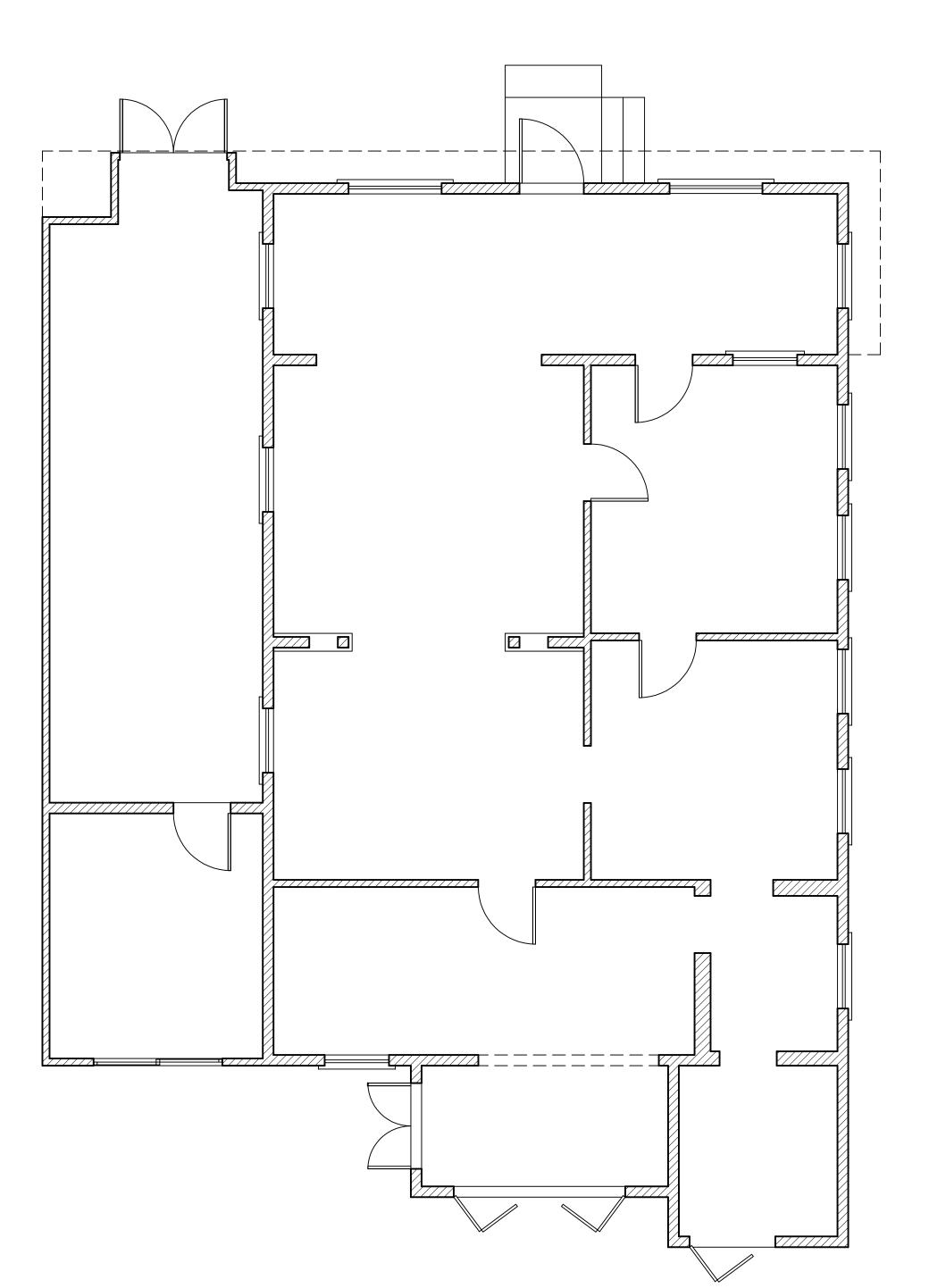
1/4" = 1'-0"

PROPOSED BUILDING ELEVATIONS

DATE OF ISSUE:

2 / 29 / 16

PEARL STREE



PLAN NORTH E 1/

EXISTING FLOOR PLAN

REVISIONS
NO. DATE

DATE OF ISSUE:

10/26/15

RENOVATION AND ADDITIONS FOR:

KEY WEST FIORIDA

RENOVATION AND ADDITIONS FOR

PEARL ST

EXISTING NON-HISTORIC
ADDITION


EXISTING GALWANIDA

AL OUSE WINDOW

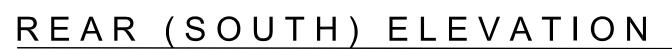
EXISTING WOOD MINDOW

EXISTING WOOD MODELTY
SIDING
EXISTING SON HISTORIC
DECK
STOOP AND STEPS

EAST ELEVATION









STREET (NORTH) ELEVATION

The Historic Architectural Review Commission will hold a public hearing <u>at 5:30 p.m., March 22, 2016 at Old City</u> <u>Hall, 510 Greene Street</u>, Key West, Florida. The purpose of the hearing will be to consider a request for:

RENOVATIONS TO HOUSE, INCLUDING NEW REPLACEMENT WOOD WINDOWS, NEW FRONT FAÇADE CONFIGURATION, RELOCATION OF A/C OVER ROOF WITH GUARDRAIL, AND SITE IMPROVEMENTS. PARTIAL DEMOLITION OF SIDE AND REAR ADDITIONS WITH NO BUILD BACK.

FOR- #702 PEARL STREET

Applicant – David Knoll

Application #H15-01-1665

If you wish to see the application or have any questions, you may visit the Planning Department during regular office hours at 3140 Flagler Avenue, call 305-809-3975 or visit our website at www.cityofkeywest-fl.gov.

THIS NOTICE CAN NOT BE REMOVED FROM THE SITE UNTIL HARC FINAL DETERMINATION

ADA ASSISTANCE: It is the policy of the City of Key West to comply with all requirements of the Americans with Disabilities Act (ADA). Please call the TTY number at 800-955-8771 or 800-955-8770 (Voice) or the ADA Coordinator at 305-809-3731 at least five business days in advance for sign language interpreters, assistive listening devices, or materials in accessible format.

PROPERTY APPRAISER INFORMATION



Key West (305) 292-3420 Marathon (305) 289-2550 Plantation Key (305) 852-7130

Property Record Card - Maps are now launching the new map application version.

Alternate Key: 1024121 Parcel ID: 00023330-000000

Ownership Details

Mailing Address:

SCHARF ESTELLE M 11 WILLOWBROOK DR CALDWELL, NJ 07006-4401

Property Details

PC Code: 01 - SINGLE FAMILY

Millage Group: 10KW

Affordable
Housing:

Section-05-68-25

Township-Range:

Property 702 PEARL ST KEY WEST **Location**:

Legal KW BENJ ALBURYS SUBD DIAGRAM I-389 PT LOT 3 AND PT LOT 4 SQR 1 TR 7G32-473/474 OR481-51/52

Description: OR1357-1720D/C OR1357-1721 OR1449- 1396Q/C OR1454-496/498Q/C OR2348-1445/58F/J OR2424-568/69ORD

OR2684-1266C/T

Click Map Image to open interactive viewer

1 of 5 3/16/2016 11:35 AM



Land Details

Land Use Code	Frontage	Depth	Land Area
010D - RESIDENTIAL DRY	0	0	2,961.00 SF

Building Summary

Number of Buildings: 1 Number of Commercial Buildings: 0 Total Living Area: 1176

Year Built: 1943

2 of 5

Building 1 Details

Building TypeR1ConditionAQuality Grade450Effective Age28Perimeter140Depreciation % 34Year Built1943Special Arch0Grnd Floor Area1,176Functional Obs0Economic Obs0

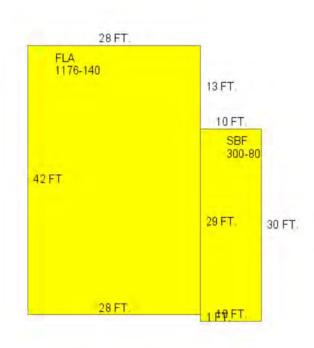
Inclusions: R1 includes 1 3-fixture bath and 1 kitchen.

Roof Type GABLE/HIP Roof Cover METAL Foundation CONC BLOCK
Heat 1 NONE Heat 2 NONE Bedrooms 2

Heat Src 1 NONE Heat Src 2 NONE

Extra Features:

0	Vacuum	n	2 Fix Bath
0	Garbage Disposal	h	3 Fix Bath
0	Compactor	h	4 Fix Bath
0	Security	h	5 Fix Bath
0	Intercom	h	6 Fix Bath
0	Fireplaces	h	7 Fix Bath
0	Dishwasher	x	Extra Fix



Sections:

Nk	r Type	Ext Wall	# Stories	Year Built	Attic	A/C	Basement %	Finished Basement %	Area
1	FLA	12:ABOVE AVERAGE WOOD	1	1993	N	N	0.00	0.00	1,176
2	SBF	12:ABOVE AVERAGE WOOD	1	1993	N	N	0.00	0.00	300

Misc Improvement Details

Nbr	Туре	# Units	Length	Width	Year Built	Roll Year	Grade	Life
							•	

3 of 5 3/16/2016 11:35 AM

1 UB2:UTILITY BLDG 104 SF 0 0 1979 1980 1

Appraiser Notes

2008-04-21 MLS \$675,000 2/1 THIS HOME HAS SO MUCH TO OFFER FOR SOMEONE NOT AFRAID OF SOME WORK. THE HOME HAS TALL CEILINGS, ORIGINAL DADE COUNTY PINE, HARD WOOD FLOORS, FINISHED UTILITY SPACE THAT COULD BE A WONDERFUL WORKSHOP OR CONVERT INTO CAR STORAGE. THERE ARE FRENCH DOORS IN THE REAR OF THE HOME THAT OPEN ONTO A DECK THAT WOULD BE GREAT FOR ENTERTAINING. ALSO, YOU HAVE AN OUTDOOR SHOWER AND HOT TUB WHICH ALSO NEEDS TLC. POSSIBILITIES ARE ENDLESS! THIS IS A POTENTIAL SHORT SALE WHICH WILL REQUIRE LENDER APPROVAL.

Building Permits

Bldg	Number	Date Issued	Date Completed	Amount	Description	Notes
1	00/0171	01/25/2000		220	Residential	PICKET FENCE

Parcel Value History

Certified Roll Values.

View Taxes for this Parcel.

Roll Year	Total Bldg Value	Total Misc Improvement Value	Total Land Value	Total Just (Market) Value	Total Assessed Value	School Exempt Value	School Taxable Value
2015	101,669	343	383,460	485,472	485,472	0	485,472
2014	97,609	312	259,865	357,786	254,692	25,000	229,692
2013	97,609	312	314,895	412,816	264,797	25,000	256,087
2012	99,044	312	246,315	345,671	246,266	25,000	221,267
2011	100,480	312	235,510	336,302	239,443	25,000	214,443
2010	100,480	312	297,284	398,076	269,276	25,000	244,276
2009	111,995	328	451,872	564,195	350,488	25,000	325,489
2008	104,280	343	458,910	563,533	136,645	25,000	111,645
2007	108,420	359	503,321	612,100	132,665	25,000	107,665
2006	247,073	374	296,071	543,518	129,429	25,000	104,429
2005	258,202	390	207,250	465,842	295,751	25,000	270,751
2004	155,813	406	207,250	363,469	179,474	25,000	154,474
2003	151,680	421	91,782	243,883	119,723	25,000	94,723
2002	100,019	437	78,459	178,915	116,917	25,000	91,917
2001	90,058	452	78,459	168,969	115,076	25,000	90,076
2000	90,058	640	56,254	146,952	111,725	25,000	86,725
1999	79,505	583	56,254	136,342	108,788	25,000	83,788
1998	59,804	452	56,254	116,511	107,075	25,000	82,075
1997	54,527	426	50,332	105,286	105,286	25,000	80,286
1996	45,733	368	48,773	94,874	94,874	0	94,874
1995	43,270	358	48,773	92,401	92,401	0	92,401
1994	38,697	330	48,773	87,800	87,800	0	87,800
1993	35,844	255	48,773	84,872	84,872	0	84,872

4 of 5 3/16/2016 11:35 AM

1992	35,844	259	48,773	84,875	84,875	0	84,875
1991	35,844	262	48,773	84,878	84,878	0	84,878
1990	24,365	264	38,014	62,643	62,643	0	62,643
1989	22,150	243	37,297	59,690	59,690	0	59,690
1988	18,020	246	32,994	51,260	51,260	0	51,260
1987	17,805	248	19,653	37,706	37,706	0	37,706
1986	17,901	251	18,935	37,087	37,087	0	37,087
1985	17,376	254	11,380	29,010	29,010	0	29,010
1984	16,237	256	11,380	27,873	27,873	0	27,873
1983	16,237	259	11,380	27,876	27,876	0	27,876
1982	16,549	262	11,380	28,191	28,191	0	28,191
			•				

Parcel Sales History

NOTE: Sales do not generally show up in our computer system until about two to three months after the date of sale. If a recent sale does not show up in this list, please allow more time for the sale record to be processed. Thank you for your patience and understanding.

Sale Date	Official Records Book/Page	Price	Instrument	Qualification
5/15/2014	2684 / 1266	325,000	CT	12
6/1/1995	1357 / 1721	145,000	WD	<u>U</u>

This page has been visited 143,292 times.

Monroe County Property Appraiser Scott P. Russell, CFA P.O. Box 1176 Key West, FL 33041-1176

5 of 5