

Staff Report for Item 14b

To: Chairman Bryan Green and Historic Architectural Review

Commission Members

From: Kelly Perkins, MHP

HARC Assistant Planner

Meeting Date: March 22, 2016

Applicant: Rob Delaune

Application Number: H16-03-0021

Address: #708 Eaton Street

Description of Work:

Demolition of gazebo hip roof.

Site Facts:

The house at 708 Eaton Street is listed as a contributing resource in the survey and was constructed c.1863, according to the survey. By 1962, the structure had some additions, but not the current rear two story porch that exists today. Also in the rear of the property is a non-historic gazebo.

Ordinances Cited in Review:

Sec. 102-217 (2): Demolition of non-historic or non-contributing buildings.

Sec. 102-218 (b): Criteria for demolitions.

Staff Analysis

This Certificate of Appropriateness proposes the demolition of the roof of a non-historic gazebo in the rear. The gazebo was built sometime after 1962.

Staff believes the demolition will not result in the following items:

(1) The demolition will not diminish the overall historic character of a district or

- (2) Nor will it destroy the historic relationship between buildings or structures and open.
- (3) This demolition will not affect the front building façade.
- (4) Staff does not believe elements that are proposed to be demolished will qualify as contributing as set forth in Sec. 1021-62(3).

Therefore this application can be considered for demolition. As the gazebo is not historic, only one reading is required for demolition.

APPLICATION

COMMINATION APPLICATION: FLOODPLAIN, CONSTRUCTION AND MAKE \$50.00 APPLICATION FEE NON-REFUNDABLE



City of Key West

3140 FLAGLER AVENUE KEY WEST, FLORIDA 33040

Phone: 305.809.3956 www.cityofkeywest-fl.gov

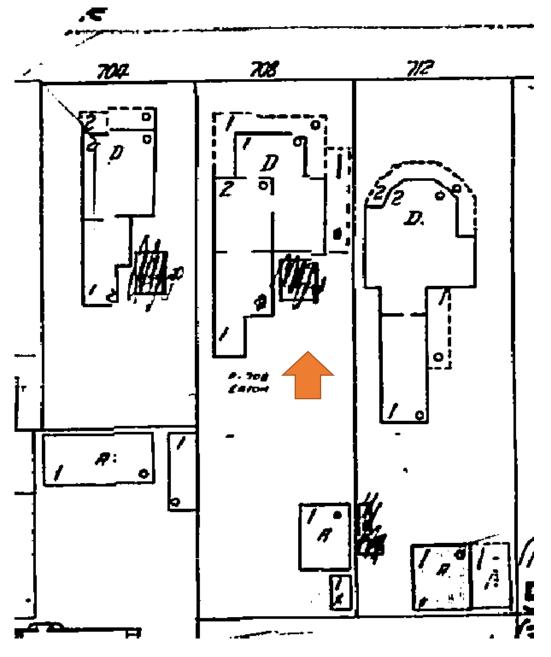
HARC PERMIT NUMBER		BUILDING PER	MIT NUMBER	INITIAL & DA	ATE .
FLOODPLAIN PE	RMIT			REVISION #	
FLOOD ZONE	PANEL#	ELEV. L. FL.	SUBSTANTIAL	IMPROVEMENNO	T%

ADDRESS OF PROPOSED PROJECT:	708 EAT	10N 57.		# OF UNITS
RE # OR ALTERNATE KEY:	0000-61	00 - 00000	0	
NAME ON DEED:		NCUL	PHONE NUMBER	
OWNER'S MAILING ADDRESS:	P.O. BOX =	330	EMAIL	
	MOOREWIL	LE, NL ZE	3115	
CONTRACTOR COMPANY NAME:	FINER HI		PHONE NUMBER 305 300	2919
CONTRACTOR'S CONTACT PERSON:	STEVE KI	ZIEGER	EMAIL STEYEN KWCI	
ARCHITECT / ENGINEER'S NAME:		ME, ARCH	PHONE NUMBER	304 - 4842
ARCHITECT / ENGINEER'S ADDRESS:	619 EA70N &	51., STE.	EMAIL PELAUNE	BELSOUTH.
	14EY WEST,	FL 33040	>	NB
HARC: PROJECT LOCATED IN HISTORIC	has been a series and a series and a series been been a series been been been been been been been be		EE PART C FOR HARC A	PPLICATION.)
CONTRACT PRICE FOR PROJECT OR ES	STIMATED TOTAL FOR MAT	"L., LABOR & PROFIT:		
FLORIDA STATUTE 837.06: WHOEVER KNOWINGL'		·	TTO MISLEAD A PUBLIC SERV	/ANT IN THE
PERFORMANCE OF HIS OR HER OFFICIAL DUTY S	SHALL BE GUILTY OF A MISDEMEA	ANOR OF THE SECOND DEGREE	PUNISHABLE PER SECTION 7	75.082 OR 775.083.
PROJECT TYPE: ONE OR TWO FAM			NEWREMODEL	
CHANGE OF USE /			WITHIN FLOOD ZONE	
DEMOLITION	SITE WORK INTERIO		AFTER-THE-FACT	
DETAILED PROJECT DESCRIPTION INCL		•		
MODIFY EXISTING	4 GAZEBO	AND CONN	.ECT TO 1	25A(2
Parett OF House	5E.			
I'VE OBTAINED ALL NECESSARY APPROVALS FRO OWNER PRINT NAME:	OM ASSOCIATIONS, GOV'T AGEN	CIES AND OTHER PARTIES AS AP QUALIFIER PRINT NAME:	PLICABLE TO COMPLETE THE	DESCRIBED PROJECT:
OWNER SIGNATURE:		QUALIFIER SIGNATURE:		
Notary Signature as to owner:		Notary Signature as to qualifier:		
STATE OF FLORIDA; COUNTY OF MONROE, SWOF		· '	Y OF MONROE, SWORN TO AN	
Personally known or produced	as identification.	Personally known or produced		as identification.

PART B: SUPPLEMENTARY PROJECT DETAILS TO AVOID DELAYS / CALL-BACKS

PROPERTY STRUCTURES AFFECTED BY PROJE	CT: MAIN STRUCTURE ACC	CESSORY STRUCTURE SITE
하면 가장 마음이 아이들을 느리면 보고 있는데 그렇게 되었다.		
	GARAGE / CARPORT DECKFEI 6 FT. SOLID 6 FT. / TOP 2 FT. 50°	
	VE GROUND SPA / HOT TUB P	
	ICENSE APPLICATION AT TIME OF CITY APPLICA	
[10] [10] [10] [10] [10] [10] [10] [10]	ICENSE PRIOR TO RECEIVING THE CITY CERTIFIC	
	OVER TEAR-OFF REPAIR	
	ASPLT. SHGLS METAL SHGLS 20% OF PROJECT FUNDS INVESTED IN	
		LACE SKIN ONLY BOULEVARD ZONE
	L PROJECTING AWNING	
SQ. FT. OF EACH SIGN		
SUBCONTRACTORS / SPECIALTY CONTRACTOR	S SUPPLEMENTARY INFORMATION:	
MECHANICAL: DUCTWO	ORKCOMMERCIAL EXH. HOOD	INTAKE / EXH. FANS LPG TANKS
	E SYSTEM AIR HANDLER CON	
	RECEPTACLES HOOK-UP EQ	
	HEAD UNDERGROUND 1 PHASE	
	R LATERAL PER BLDG INGROUND (
RESTROOMS: ME	EN'S WOMEN'S UNISEX AC	CESSIBLE
PLEASE ATTACH APPROPRIATE VARIANCES / RE ATTENTION: NO BUILDING PERMITS WILL BE ISS PLEASE SEND ELECTRONIC SUBMISSIONS TO: NDICATE TYPE OF CERTIFICATE. OF APPROPRI	SUED PRIOR TO HARC APPROVAL. harc@cityofkeywest-fl.gov	
ADDITIONAL INFORMATION:	ATENESSGENERALDEMOCITY	ondon aminteom_a
PROJECT SPECIFICATIONS: PLEASE PROVIDE P	HOTOS OF EXISTING CONDITIONS, PLAN	NS, PRODUCT SAMPLES, TECHNICAL DATA
ARCHITECTURAL FEATURES TO BE ALTERED:	ORIGINAL MATERIAL:	PROPOSED MATERIAL:
		P.T. WOOD
Paof	11-02/MP MTL.	COMPOSITE DECKING
		11
DEMOLITION: PLEASE FILL OUT THE HARC APPL	ENDLY FOR PROPOSED DEMOLITION	
DEMOLITION OF HISTORIC STRUCTURES		ARCHITECTURAL REVIEW COMMISSION.
SIGNAGE: (SEE PART B) BUSINESS SIGN _	BRAND SIGN OTHER:	
BUSINESS LICENSE #	IF FAÇADE MOUNTED, SQ. FT. OF F	ACADE

		SIGN SPECIFICATIONS		A CONTRACT OF THE PARTY OF THE
SIGN COPY:		PROPOSED MATERIALS:	SIGNS	S WITH ILLUMINATION:
			TYPE	OF LTG.:
			LTG.	LINEAL FTG.;
MAX. HGT. OF FONTS:			Icoro	OR AND TOTAL LUMENS:
MAA. NO II OF I CH. C.				KARD TOTAL COMERCO.
IF USING LIGHT FIXTURES	S PLEASE INDICATE HOW MA	INY: INCLUDE SPEC. SHEET	WITH LOCATIONS AND COL	.ORS.
OFFICIAL USE ONLY		HARC STAFF OR COMMISSION	REVIEW	
APPROVED	NOT APPROVED _	DEFERRED FOR FUTURE CO	NSIDERATIONT	ABLED FOR ADD'L. INFO.
HARC MEETING DATE:	200	HARC MEETING DATE:	HARC	MEETING DATE:
REASONS OR CONDITION	IS:		1	
STAFF REVIEW COMMEN	TS:			
HARC PLANNER SIGNATU	'RE AND DATE:	HARC CHA	NIRPERSON SIGNATURE AND	DATE:
PART D: FLORIDA STATUTE 713.13 IMPROVEMENTS TO YOU BEFORE THE FIRST INSPI FLORIDA STATUTE 469: A I AGREE THAT I WILL COI IN ADDITION TO THE REQ PROPERTY THAT MAY BE ENTITIES SUCH AS AQUA FEDERAL LAW REQUIRES	STATE OF FLO 35: WARNING TO OWNER: YOU R PROPERTY, A NOTICE OF O ECTION, IF YOU INTEND TO O ABESTOS ABATEMENT, AS OF MPLY WITH THE PROVISIONS QUIREMENTS OF THIS PERMIT E FOUND IN THE PUBLIC REC	ORIDA OFFICIAL NOTIFICOUR FAILURE TO RECORD A 'NOTICE OF COMMENCEMENT MUST BE RECORDED DETAIN FINANCING CONSULT WITH YOU WINER / CONTRACTOR / AGENT OF RECORDED TO NOTIFY THE FLOW TO APPLICATION, THERE MAY BE DEED FOR ORD OF MONROE COUNTY AND THERE DEP OR OTHER STATE AGENCIES; ARM PER THE STANDARDS OF THE USDEP OF	CATIONS AND WAS COMMENCEMENT MAY RESERVED THE COUNTY RECORD FOR THE CONSTRUCTION OF A DISTRICTION OF A DISTR	VARNINGS ESULT IN YOUR PAYING TWICE FOR DER AND A COPY POSTED ON THE JOB SITE EY BEFORE RECORDING A NOTICE. ION APPLIED FOR IN THIS APPLICATION, TO DEMOLISH / REMOVE ASBESTOS. DITIONAL RESTRICTIONS APPLICABLE TO THIS EMITS REQUIRED FROM OTHER GOVERNMENT R OTHER FEDERAL AGENCIES.
PART D: FLORIDA STATUTE 713.13 IMPROVEMENTS TO YOU BEFORE THE FIRST INSPI FLORIDA STATUTE 469: A I AGREE THAT I WILL COI IN ADDITION TO THE REQ PROPERTY THAT MAY BE ENTITIES SUCH AS AQUA FEDERAL LAW REQUIRES	STATE OF FLO 35: WARNING TO OWNER: YO R PROPERTY, A NOTICE OF O ECTION, IF YOU INTEND TO O ABESTOS ABATEMENT. AS OF MPLY WITH THE PROVISIONS QUIREMENTS OF THIS PERMIT E FOUND IN THE PUBLIC REC ADUCT ATHORITY, FLORIDA D S LEAD PAINT ABATEMENT P	ORIDA OFFICIAL NOTIFICOUR FAILURE TO RECORD A 'NOTICE OF COMMENCEMENT MUST BE RECORDED DETAIN FINANCING CONSULT WITH YOU WINER / CONTRACTOR / AGENT OF RECORDED TO NOTIFY THE FLOW TO APPLICATION, THERE MAY BE DEED FOR ORD OF MONROE COUNTY AND THERE DEP OR OTHER STATE AGENCIES; ARM PER THE STANDARDS OF THE USDEP OF	CATIONS AND WAS COMMENCEMENT MAY RESERVED THE COUNTY RECORD FOR THE CONSTRUCTION OF A DISTRICTION OF A DISTR	VARNINGS ESULT IN YOUR PAYING TWICE FOR DER AND A COPY POSTED ON THE JOB SITE EY BEFORE RECORDING A NOTICE. ION APPLIED FOR IN THIS APPLICATION, TO DEMOLISH / REMOVE ASBESTOS. DITIONAL RESTRICTIONS APPLICABLE TO THIS RMITS REQUIRED FROM OTHER GOVERNMENT R OTHER FEDERAL AGENCIES. DR TO 1978.
PART D: FLORIDA STATUTE 713.13 IMPROVEMENTS TO YOU BEFORE THE FIRST INSPI FLORIDA STATUTE 469: A I AGREE THAT I WILL COI IN ADDITION TO THE REQ PROPERTY THAT MAY BE ENTITIES SUCH AS AQUA FEDERAL LAW REQUIRES	STATE OF FLO 35: WARNING TO OWNER: YO R PROPERTY, A NOTICE OF O ECTION, IF YOU INTEND TO O ABESTOS ABATEMENT, AS OF MPLY WITH THE PROVISIONS QUIREMENTS OF THIS PERMIT E FOUND IN THE PUBLIC REC ADUCT ATHORITY, FLORIDA D S LEAD PAINT ABATEMENT P	ORIDA OFFICIAL NOTIFICOUR FAILURE TO RECORD A 'NOTICE OF COMMENCEMENT MUST BE RECORDED OBTAIN FINANCING CONSULT WITH YOU OWNER / CONTRACTOR / AGENT OF RECORDS OF MONROE COUNTY AND THERE MAY BE DEED FOR COTHER STATE AGENCIES; ARM PER THE STANDARDS OF THE USDEP OF BUILDING OFFICIAL:	CATIONS AND WAS F COMMENCEMENT MAY RED WITH THE COUNTY RECORD UR LENDER OR AN ATTORNER CORD FOR THE CONSTRUCTION AND A COUNTY OF A DISTRICT OR	VARNINGS ESULT IN YOUR PAYING TWICE FOR DER AND A COPY POSTED ON THE JOB SITE EY BEFORE RECORDING A NOTICE. ION APPLIED FOR IN THIS APPLICATION, TO DEMOLISH / REMOVE ASBESTOS. DITIONAL RESTRICTIONS APPLICABLE TO THIS RMITS REQUIRED FROM OTHER GOVERNMENT R OTHER FEDERAL AGENCIES. DR TO 1978.
PART D: FLORIDA STATUTE 713.13 IMPROVEMENTS TO YOU BEFORE THE FIRST INSPI FLORIDA STATUTE 469: A I AGREE THAT I WILL COI IN ADDITION TO THE REQ PROPERTY THAT MAY BE ENTITIES SUCH AS AQUA FEDERAL LAW REQUIRES	STATE OF FLO 35: WARNING TO OWNER: YO R PROPERTY, A NOTICE OF O ECTION, IF YOU INTEND TO O ABESTOS ABATEMENT, AS OF MPLY WITH THE PROVISIONS QUIREMENTS OF THIS PERMIT E FOUND IN THE PUBLIC REC ADUCT ATHORITY, FLORIDA D S LEAD PAINT ABATEMENT P	ORIDA OFFICIAL NOTIFICOUR FAILURE TO RECORD A 'NOTICE OF COMMENCEMENT MUST BE RECORDED OBTAIN FINANCING CONSULT WITH YOU OWNER / CONTRACTOR / AGENT OF RECORDS OF MONROE COUNTY AND THERE MAY BE DEED FOR COTHER STATE AGENCIES; ARM PER THE STANDARDS OF THE USDEP OF BUILDING OFFICIAL:	CATIONS AND WAS F COMMENCEMENT MAY RED WITH THE COUNTY RECORD UR LENDER OR AN ATTORNER CORD FOR THE CONSTRUCTION AND A COUNTY OF A DISTRICT OR	VARNINGS ESULT IN YOUR PAYING TWICE FOR DER AND A COPY POSTED ON THE JOB SITE EY BEFORE RECORDING A NOTICE. ION APPLIED FOR IN THIS APPLICATION, TO DEMOLISH / REMOVE ASBESTOS. DITIONAL RESTRICTIONS APPLICABLE TO THIS RMITS REQUIRED FROM OTHER GOVERNMENT R OTHER FEDERAL AGENCIES. DR TO 1978.



1962 Sanborn Map

PROJECT PHOTOS



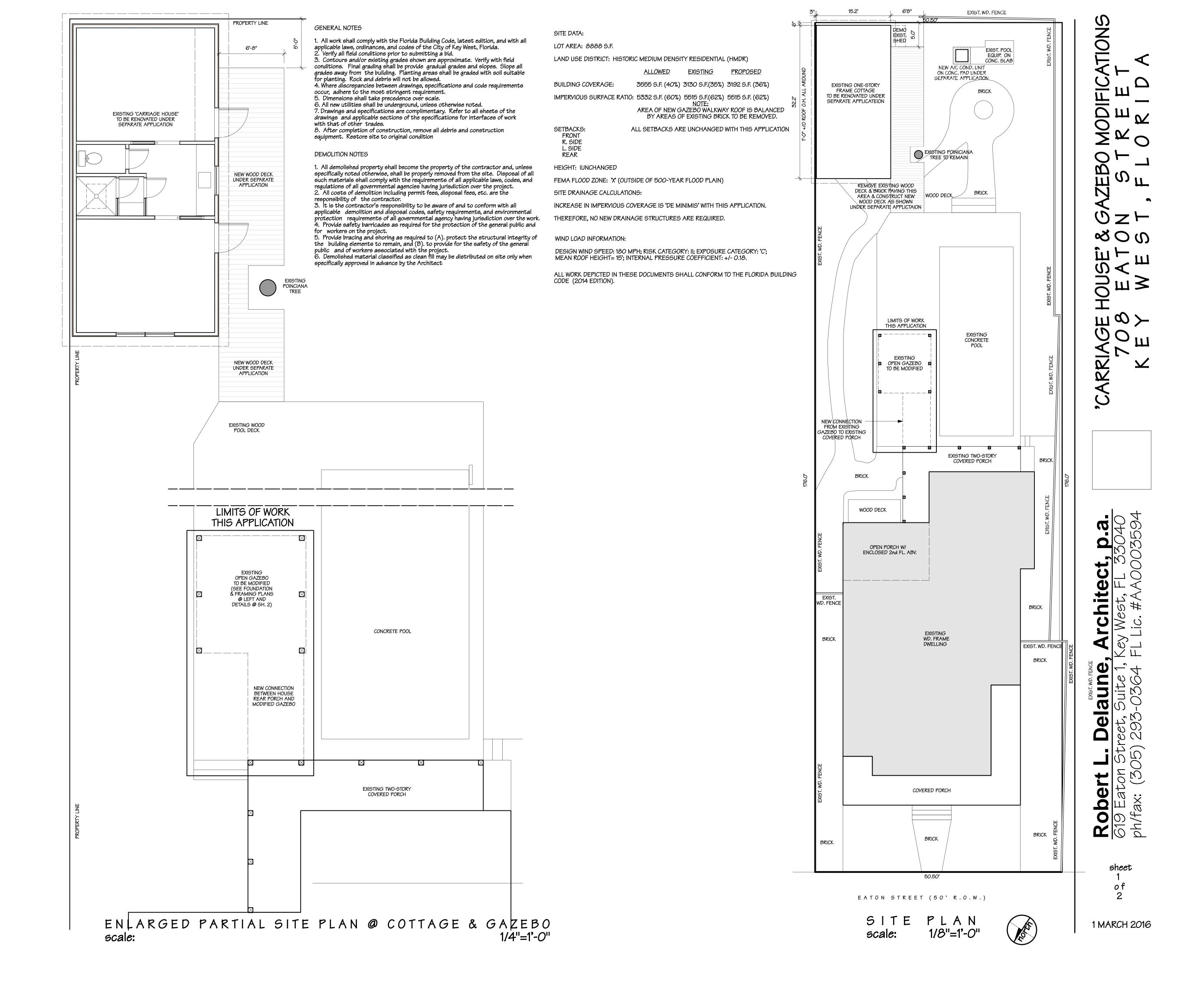
Property Appraiser's Photograph, c.1965. Monroe County Public Library.







Boundary Survey Map of part of Lot 3, Square 35, Ísland of Key West R/W Line Sidewolk 50' (R\W) Eaton St. X Sidewalk Point of Commencing 50.50° (m/r) R/W Line 100'6", (r) 100.50' (m) 0.1 Over-St Wood Fence 0.1' Outside Elizabeth Open Porch Brick 24 25 6.60 -5.33 Brick Two Story Frame Structure -5.70° 2nd Story only (open below Found 2" Iron Pipe (Fence Post) (m/r) Set #5 rebar w/cap (6298) Found 1/2" Iron Rod (PTS) 0 Found Nail & Disc (Norby) 176.00' Set Nail & Disc (6298) Δ Brick 124.5% (M) Measured Balcony (R) Record (M/R) Measured & Record C.B.S. Concrete Block Structure $R \setminus W$ Right of Way CLF Chain Link Fence Centerline Wood Utility Pole 0 Concrete Utility Pole Overhead Utility Lines Deck Wood 1.0' Overhang One 0.64 Over -0.24 One Story Frame Found 0.4' SW'ly 0.1' NW'ly 50.50 Found 2.4' NE'ly Sheet One of Two Sheets J. LYNN O'FLYNN, Inc. Professional Surveyor & Mapper PSM #6298 NOTE: This Survey Map is not full and complete without the attached Survey Report. 3430 Duck Ave., Key West, FL 33040 (305) 296-7422 FAX (305) 296-2244



NEW DIAGONAL BRACING BEYOND

MODIFIED GAZEBO W/ SUNDECK ABOVE

REMOVE EXISTING GAZEBO ROOF (POSTS TO REMAIN)

1/4"=1'-0"

GAZEBO EXISTING WEST ELEVATION

EXISTING ROOFING & ROOF FRAMING

| TO REMAIN |

NEW DIAGONAL BRACING BEYOND

4X4 P.T. POSTS W/ WD. HANDRAIL

NEW ELEVATED WALKWAY

EXISTING HOUSE & PORCHES

EXISTING HOUSE & PORCHES

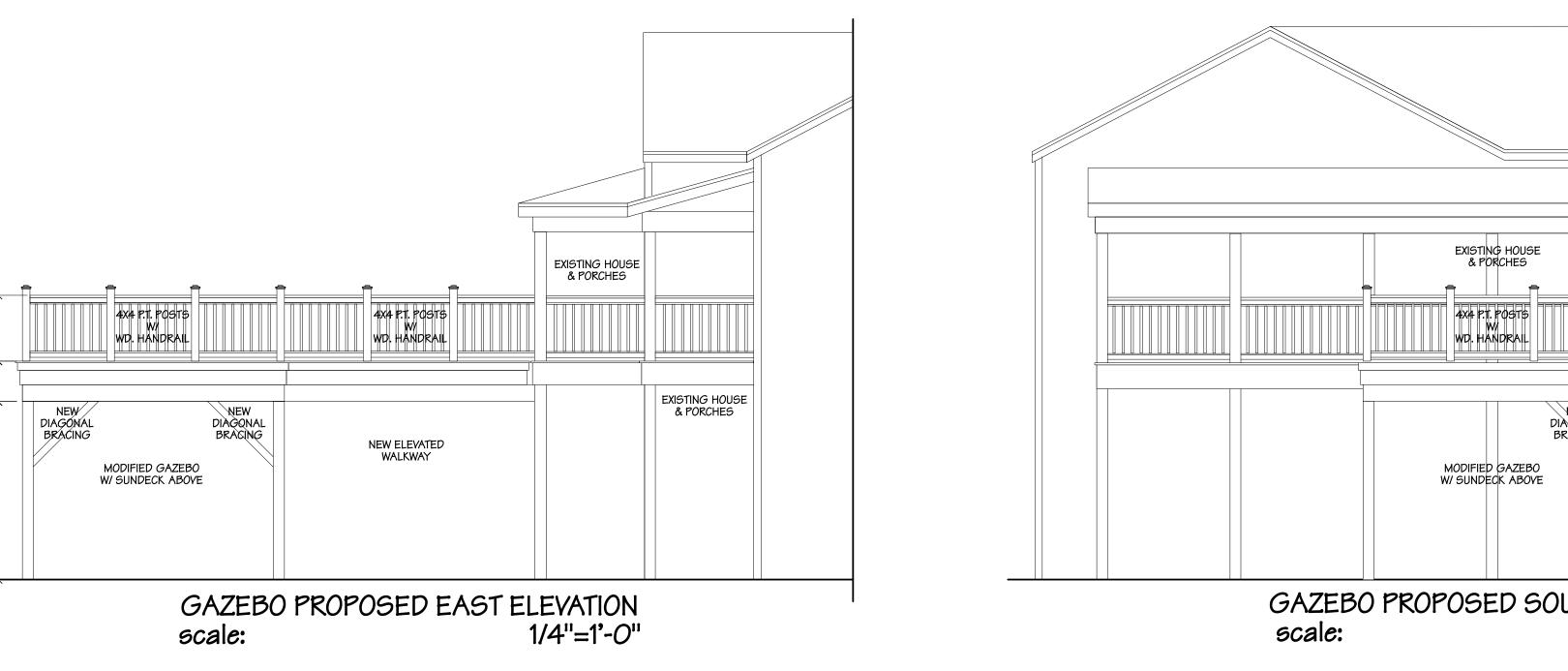
scale:

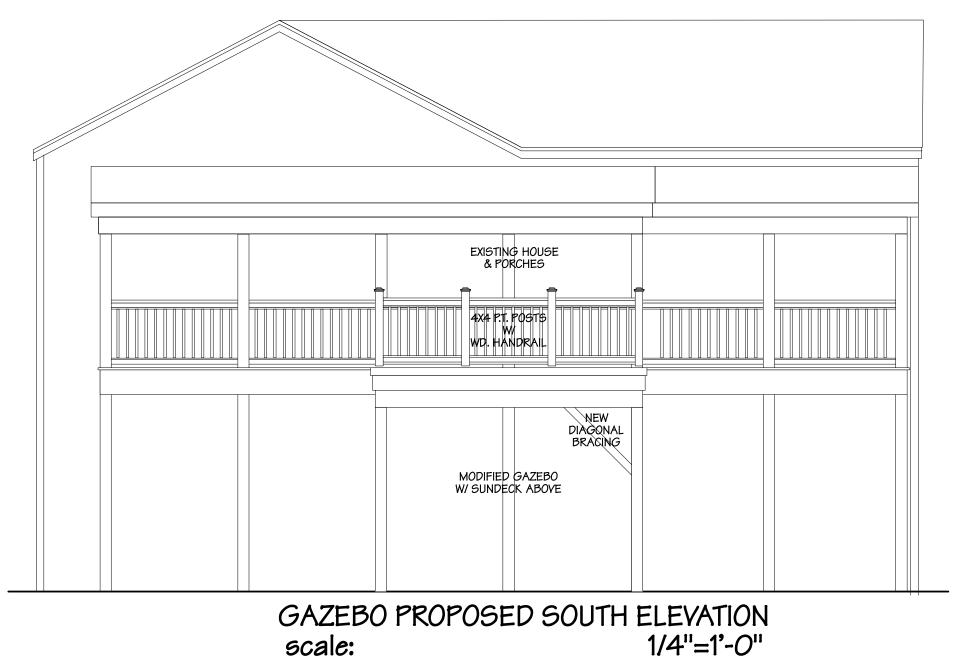
Architect, p.a.Key West, FL 53040
FL Lic. #AA0003594 Robert L. Delaune 619 Eaton Street, Suite 1, ph/fax: (305) 295-0364

sheet o f

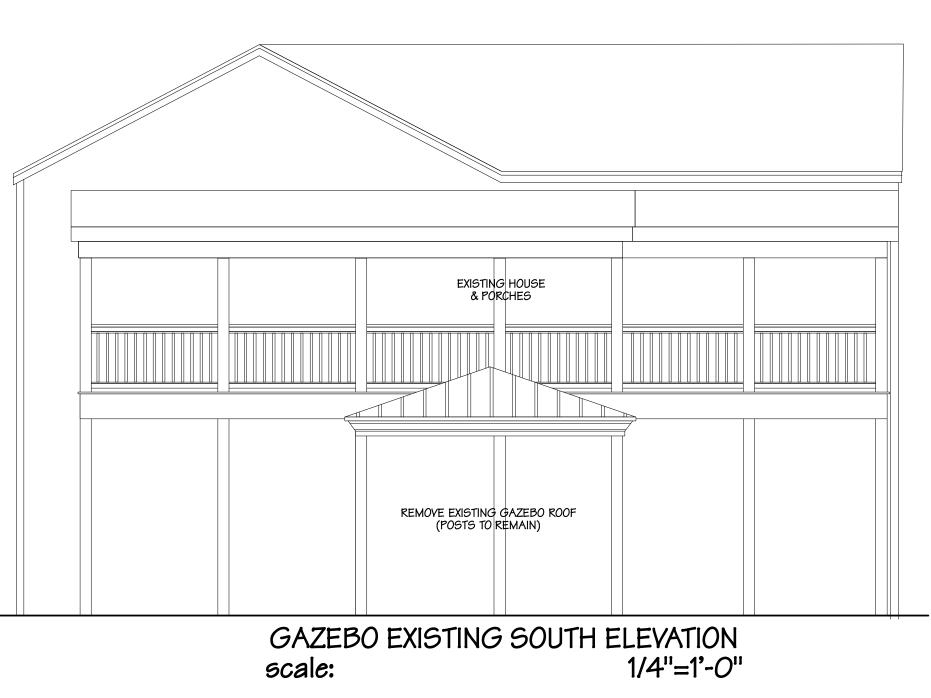
1 MARCH 2016

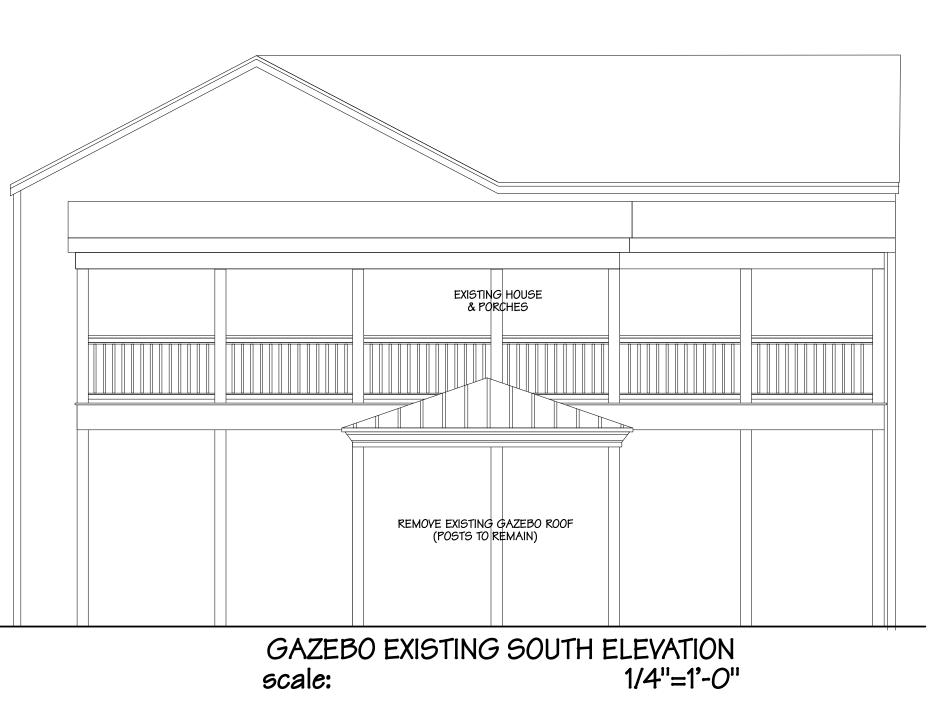
EXISTING ROOFING & ROOF FRAMING TO REMAIN INSTALL NEW SKYLIGHT

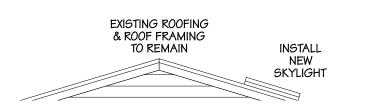














The Historic Architectural Review Commission will hold a public hearing <u>at 5:30 p.m., March 22, 2016 at Old City</u> <u>Hall, 510 Greene Street</u>, Key West, Florida. The purpose of the hearing will be to consider a request for:

NEW ROOF DECK OVER EXISTING GAZEBO AND EXTENSION TO SECOND FLOOR REAR PORCH. NEW BACK DECK. DEMOLITION OF GAZEBO HIP ROOF.

FOR- #708 EATON STREET

Applicant – Rob Delaune

Application #H16-03-0021

If you wish to see the application or have any questions, you may visit the Planning Department during regular office hours at 3140 Flagler Avenue, call 305-809-3975 or visit our website at www.cityofkeywest-fl.gov.

THIS NOTICE CAN NOT BE REMOVED FROM THE SITE UNTIL HARC FINAL DETERMINATION

ADA ASSISTANCE: It is the policy of the City of Key West to comply with all requirements of the Americans with Disabilities Act (ADA). Please call the TTY number at 800-955-8771 or 800-955-8770 (Voice) or the ADA Coordinator at 305-809-3731 at least five business days in advance for sign language interpreters, assistive listening devices, or materials in accessible format.

PROPERTY APPRAISER INFORMATION



Key West (305) 292-3420 Marathon (305) 289-2550 Plantation Key (305) 852-7130

Property Record Card - Maps are now launching the new map application version.

Alternate Key: 1006327 Parcel ID: 00006100-000000

Ownership Details

Mailing Address: KEY WEST NC LLC PO BOX 330

MOORESVILLE, NC 28115-0330

Property Details

PC Code: 01 - SINGLE FAMILY

Millage Group: 10KW

Affordable

Housing:

Section-Township-

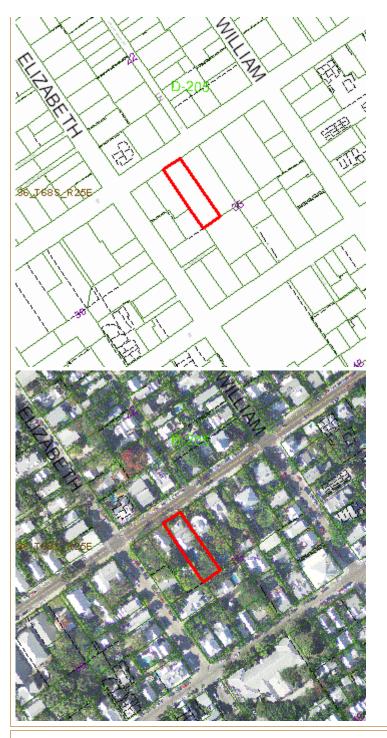
Range: 00-00-23

Property Location: 708 EATON ST KEY WEST

Legal Description: KW PT LOT 3 SQR 35 H1-404 G10-505 OR929-1348/1349P/R OR931-358/359Q/C OR931-360/361Q/C

OR931-362/363Q/C OR931-364/365Q/C OR1110-2468/69 OR1322-513/14 OR2407-2477/79

Click Map Image to open interactive viewer



Land Details

Land Use Code	Frontage	Depth	Land Area
01SD - RES SUPERIOR DRY	50	176	8,844.00 SF

Building Summary

Number of Buildings: 1
Number of Commercial Buildings: 0
Total Living Area: 3306

Year Built: 1923

Building 1 Details

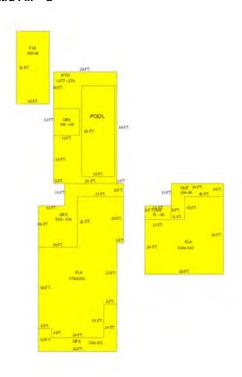
Building TypeR1ConditionGQuality Grade650Effective Age12Perimeter436Depreciation %12Year Built1923Special ArchPGrnd Floor Area3,306Functional Obs0Economic Obs0

Inclusions: R1 includes 1 3-fixture bath and 1 kitchen.

Roof Type IRR/CUSTOM Roof Cover METAL Foundation CONC BLOCK
Heat 1 FCD/AIR DUCTED Heat 2 NONE Bedrooms 5
Heat Src 1 ELECTRIC Heat Src 2 NONE

Extra Features:

0	Vacuum	ı	2 Fix Bath
0	Garbage Disposal	١	3 Fix Bath
0	Compactor	j	4 Fix Bath
1	Security	1	5 Fix Bath
0	Intercom	1	6 Fix Bath
0	Fireplaces	ı	7 Fix Bath
0	Dishwasher		Extra Fix



Sections:

Nbr	Туре	Ext Wall	# Stories	Year Built	Attic A/0	Basement %	Finished Basement %	Area
0	OPX		1	2011				144
0	OUF		1	2012				72
0	OPX		1	2012				510
0	FLA	12:ABOVE AVERAGE WOOD	1	2003	N			480
1	FLA	10:HARDIE BD	1	1989	N Y	0.00	0.00	1,782
2	OPX		1	1989		0.00	0.00	330

5	<u>FLA</u>	10:HARDIE BD	1	1989	Y 0.00	0.00	1,044
6	<u>OUF</u>		1	1989	0.00	0.00	204
7	<u>PTO</u>		1	2012	0.00	0.00	1,277

Misc Improvement Details

Nbr	Туре	# Units	Length	Width	Year Built	Roll Year	Grade	Life
3	PO4:RES POOL	600 SF	40	15	2000	2001	2	50
5	AC2:WALL AIR COND	1 UT	0	0	1987	1988	2	20
6	FN2:FENCES	1,524 SF	0	0	1983	1984	2	30
7	FN2:FENCES	30 SF	5	6	1996	1997	2	30
8	PT3:PATIO	164 SF	0	0	1949	1950	2	50
9	RW2:RETAINING WALL	100 SF	50	2	1947	1948	4	50
10	FN2:FENCES	64 SF	16	4	2001	2002	2	30
11	FN2:FENCES	354 SF	59	6	2001	2002	2	30
12	PT2:BRICK PATIO	272 SF	68	4	2002	2003	2	50
13	PT2:BRICK PATIO	60 SF	15	4	2002	2003	2	50
14	PT2:BRICK PATIO	510 SF	51	10	2002	2003	2	50
-								

Appraiser Notes

Building Permits

Bldg	Number	Date Issued	Date Completed	Amount	Description	Notes
	10-1174	04/16/2010	08/05/2010	7,500		REPLACE ROTTEN WINDOW TRIM SOUTH WALL WINDOWS, REPLACE 7 12'LENGTHS OF SHIP LAP SIDING BOARDS ON SOUTH WALL, SAND & REPAINT SOUTH WALL
	11-1410	08/09/2011	03/02/2012	36,240		INSTALL NEW FOUNDATION FOOTERS, RE FRAME WALLS, FRAME NEW FLOOR SYSTEM
	11-2264	07/29/2011	03/02/2012	17,800		POOL TO BE REFINISHED AND TILES TO BE REPLACED
	11-1776	06/01/2011	03/02/2012	30,000		RENOVATION OF KITCHEN, COMPLETELY REMOVE ALL INTERIOR FINISHES IN KITCHEN INCLUDING TILE FLR AND DRY WALL, INSTALL NEW WOOD FLOORS
	11-3258	09/06/2011	03/02/2012	2,400	Residential	REPLACE EXISTING PLUMBING WITH NEW, FIX 1 LAV. SINK, 1 TOILET, 1 KITCHEN SINK, AND 1 W. HEATER
	11-3434	09/16/2011	03/02/2012	2,700	Residential	REMOVE EXISTING AIR HANDLER AND DUCTS IN KITCHEN AREA, REINSTALL A.C. UNIT WITH NEW DUCTS IN KITCHEN & DINING ONLY
	11-3429	09/16/2011	03/02/2012	4,500	Residential	REMOVE ALL EXISTING KITCHEN LIGHTING AND FANS, INSTALL NEW LED LIGHTS AND FANS
	12-0346	03/09/2012	08/13/2012	12,000	_	REMOVE GAURDRAILS & AWNING @ EXISTING DOORS & EXTEND 2ND FLR BALCONY & ROOF. INSTALL 52" STAIRCASE 7 INSTALL SCREEN SYSTEM
	E951453	05/01/1995	10/01/1995	1,719	Residential ALARM SYSTEM	
	97-4035	12/01/1997	12/01/1997	1,400	Residential	312 SF V-CRIMP ROOF
1	99-0432	02/03/1999	08/16/1999	3,200	Residential	A/SHINGLE ROOF

00-3199	10/04/2000	11/03/2000	4,500	Residential	REPLACE A/C			
01-0524	02/02/2001	10/11/2001	4,000	Residential	RESURFACE POOL			
01-2313	06/19/2001	10/11/2001	3,500	Residential	WOOD FENCE			
01-2569	07/20/2001	10/11/2001	19,500	Residential	REPAINT HOUSE			
02-0408	03/04/2002	08/19/2002	5,000	Residential	BRICK PAVERS			
03-1962	06/02/2003	10/07/2003	2,400	Residential	REPLACED 1/2 STORY			
06-2165	04/05/2006	07/24/2006	25,000	Residential	REPLACE 28 SQS OF V-CRIMP WITH SAME			
06-2638	05/05/2006	07/26/2006	2,450	Residential	REPLACE AND PAINT DECKING ON FRONT PORCH			
06-4382	09/11/2006	01/04/2007	7,500	Residential	REPLACE FOUR WOOD WINDOWS WITH MARVIN 4?4 DOUBLE HUNG WINDOWS			

Parcel Value History

Certified Roll Values.

View Taxes for this Parcel.

Roll Year	Total Bldg Value	Total Misc Improvement Value	Total Land Value	Total Just (Market) Value	Total Assessed Value	School Exempt Value	School Taxable Value
2015	1,091,327	37,524	1,087,345	2,216,196	2,216,196	0	2,216,196
2014	1,166,676	34,981	1,092,379	2,294,036	2,294,036	0	2,294,036
2013	1,179,358	35,853	910,578	2,125,789	2,125,789	0	2,125,789
2012	1,178,601	36,738	855,010	2,070,349	2,070,349	0	2,070,349
2011	1,282,061	37,608	944,707	2,264,376	2,025,423	0	2,264,376
2010	1,295,700	38,479	507,115	1,841,294	1,841,294	0	1,841,294
2009	510,585	39,362	770,815	1,320,762	1,320,762	0	1,320,762
2008	469,004	40,233	1,229,316	1,738,553	1,738,553	0	1,738,553
2007	758,142	33,157	1,547,700	2,338,999	2,338,999	0	2,338,999
2006	944,778	33,743	840,180	1,771,462	1,771,462	0	1,771,462
2005	836,306	34,431	751,740	1,622,477	1,622,477	0	1,622,477
2004	606,996	35,121	619,080	1,261,197	1,261,197	0	1,261,197
2003	738,466	46,062	309,540	1,094,068	1,094,068	0	1,094,068
2002	806,915	40,463	300,696	1,148,074	1,148,074	0	1,148,074
2001	702,797	33,201	300,696	1,036,694	1,036,694	0	1,036,694
2000	742,940	41,823	168,036	952,799	952,799	0	952,799
1999	701,393	40,364	168,036	909,793	909,793	0	909,793
1998	550,112	32,428	168,036	750,576	750,576	0	750,576
1997	511,078	23,027	150,348	684,454	684,454	0	684,454
1996	438,067	20,200	150,348	608,615	608,615	0	608,615
1995	332,893	21,216	150,348	504,458	504,458	0	504,458
1994	297,710	19,417	150,348	467,475	467,475	0	467,475
1993	234,418	19,878	150,348	404,644	404,644	0	404,644
1992	234,418	20,303	150,348	405,068	405,068	0	405,068
1991	234,418	20,783	150,348	405,549	405,549	0	405,549
1990	234,418	21,208	123,816	379,442	379,442	0	379,442

1989	81,108	430	109,445	190,983	190,983	0	190,983
1988	67,519	435	99,495	167,449	167,449	0	167,449
1987	57,229	440	61,908	119,577	119,577	0	119,577
1986	57,453	445	59,831	117,729	117,729	0	117,729
1985	56,179	449	39,424	96,052	96,052	0	96,052
1984	53,348	454	39,424	93,226	93,226	93,226	0
1983	53,348	459	39,424	93,231	93,231	93,231	0
1982	54,099	464	39,424	93,987	93,987	93,987	0
				.,,			

Parcel Sales History

NOTE: Sales do not generally show up in our computer system until about two to three months after the date of sale. If a recent sale does not show up in this list, please allow more time for the sale record to be processed. Thank you for your patience and understanding.

Sale Date	Official Records Book/Page	Price	Instrument	Qualification
4/3/2009	2407 / 2477	2,400,000	WD	02
9/1/1994	1322 / 0513	570,000	WD	Q
11/1/1989	1110 / 2468	535,000	WD	Q
12/1/1984	929 / 1348	135,000	WD	<u>Q</u>

This page has been visited 144,212 times.

Monroe County Property Appraiser Scott P. Russell, CFA P.O. Box 1176 Key West, FL 33041-1176