Application Fee: \$2,150.00 WEST ANNING CEPT. (includes \$100.00 advertising/noticing fee and \$50.00 fire review fee)

(\$400 for each additional easement for same parcel)

Please complete this application and attach all required documents. This will help staff process your request quickly and obtain necessary information without delay. If you have any questions, please call 305-809-3720.

PROPERTY DESCRIPTION: 907 Frances Stree Site Address:	t			, , ,
Zoning District: HHDR	Real Estate	e (RE) #: <u>0002</u>	1700-0000	00
Property located within the Historic District?				
APPLICANT: Owner Association Owen Trepainer & Association	horized Repre	sentative		
Mailing Address: 1421 1st Street Unit	101			
City: Key West		_State: FL	Zip: _	33040
Home/Mobile Phone:				
PROPERTY OWNER: (if different than above) Name: Carolyn A Sprogell Mailing Address: 907 Frances Street				
City: Key West		State: FL	Zip:	33040
Home/Mobile Phone:				
Description of requested easement and use:				
An easement for 907 Frances Street to reloc	ate an existii	ng security fe	nce along th	ne rear of the
property at Havana Lane closer to the home				
The existing shed will be removed. The ease				
authorized on the neighboring property 909	Frances St. (Reso. No. 04	<u>-343).</u>	
Are there any easements, deed restrictions or other	r encumbranc	es attached to t	he property?	x Yes □ No
If yes, please describe and attach relevant documen	ts:			
Pending easement for eaves of principle stru	ictures encro	paching onto	Havana Lan	ρ.

REQUIRED SUBMITTALS: All of the following must be submitted in order to have a complete application. Please submit one paper copy and one electronic copy of all materials.

Correct application fee. Check may be payable to "City of Key West."

Notarized verification form signed by property owner or the authorized representative.

Notarized authorization form signed by property owner, if applicant is not the owner.

Copy of recorded warranty deed

xl Property record card

x | Signed and sealed Specific Purpose Surveys with a legal description of the easement area requested

X Photographs showing the proposed easement area

June 11, 2015

Carlene Smith, Planner II City of Key West

Email: CeSmith@cityofkeywest-fl.gov

Kev West, FL 33040

RE:

907 Frances Street **Modified Easement Application**



Dear Mrs. Smith:

170

Thank you for meeting with me on June 1, and discussing this issue.

This is a request¹ to modify a pending easement along Havana Lane for the above property to preserve the existing neighborhood fence line and to provide safety and security for the property owner. A privilege allowed by all other property owners along this block.

Summary: The encroachments for which an original easement (Reso. 99-049)² was granted have been reduced by the structure's relocation and restoration in 2000 under previous ownership. Although the easement was a topic of discussion during this renovation project in 2000³, the easement was not revoked by the City and has been consistently paid since 1999.4 Furthermore, as part of the renovation, the repair and replacement of the wood fence on the historic knee-height concrete wall was approved.⁵ Modifying the pending easement will allow this property owner a restricted version of the same rights and privileges shared by others along this block. Although the proposed easement is reduced in width from the existing location and prior applications, the allowed distance provided by the proposed easement will allow this property owner enough



TREPANIER

distance from her rear windows to her proposed new fence line the security needed to feel comfortable and safe in her home. This would be similar to a neighboring easement approved in 2004, for new construction on the neighboring property encroaching along the Havana Lane.⁶

Background: 907 Frances Street is located on a historic platted lot between Frances Street and Havana Avenue.

The platted Havana Avenue right-of-way and physical location of the road are inconsistent with one another as is not uncommon in Old Town. 907 Frances was developed historically many

See attached application

² Attachment A

³ Attachment B

Attachment C

⁵ Attachment D

⁸ Attachment E

years ago in a manner consistent with the "perceived property line" and physical location of Havana Lane, as were the other properties along the lane (modern and historic).

On August 17, 1999, the City granted previous owners of 907 Havana Avenue, Thomas and Jessica Callahan, an easement (Res. No. 99-149)⁷ for a one story frame garage which encroached 7.35 ft. into Havana Avenue right-of-way. The easement included language stating that the conveyance of easement was for the structural life of the encroaching garage.

On April 6, 2000, a variance (Res. No. 00-136) was granted for reduced setbacks and "habitable space" to convert the garage to a detached bedroom and make other alterations to the property. Following the granting of the variance, the garage was rebuilt and moved back approximately 7 ft. away from the right-of-way with its rear wall at a zero setback property line. Building plans for this renovation were reviewed and approved by Building staff on 6/20/00. Included on the plans were the repair and extension of the existing wood fence to the full width of the property.

Today, the eaves of the old garage structure (now converted to a detached bedroom), the eaves of the main house, two cisterns, and a historic concrete wall remain on the platted Havana Avenue right-of-way (although clear of the actual street).

On March 18, 2013, Ms. Carolyn Sprogell purchased the property, in above described configuration. On June 3, 2013 Ms. Sprogell, received a letter¹⁰ from the City of Key West confirming that she was the new owner of a property for which an easement had been granted and explained her obligations related thereto, including the required annual payment. Ms. Sprogell commenced making the annual payments as required.

In November 2013, Ms. Sprogell repaired the rotting fence along her property's Havana Avenue border. The repair was made without the benefit of permit and she was subsequently cited for the unpermitted work.

On December 12, 2013 Ms. Sprogell applied for the necessary permits however staff requested a new easement be obtained before it would process the after-the-fact permit applications.

- J. Lynn O'Flynn, Inc. surveyed the property¹¹. The survey revealed the following:
 - The detached bedroom extends into the right-of-way by 1.25 ft.
 - A portion of the principal structure extends into the right-of-way 0.75 ft.
 - The shed and the historic cistern on which it sits extend into the right-of-way 6.5 ft.
 - The historic wall is located 7.8 ft. into the rightof-way.

The character of the 900-block of Havana Avenue includes 6 to 8 ft. tall picket fences on the majority of



Attachment A

⁸ Attachment F

⁹ Attachment G

¹⁰ Attachment H

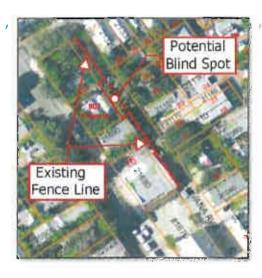
¹¹ Attachment I

the properties (including all residential properties). The current pre-existing fence line at 907 is consistent with the fence line of the neighboring properties and the perceived and physical edge of the road.

Havana Avenue is a small lane directly off the main Truman Avenue thoroughfare which is subject to a high level of foot traffic to and from area bars and adult entertainment establishments. Havana Avenue properties are vulnerable sites to late night less than desirable activities thereby necessitating the safety and protection of 6 ft. fences for residents.

Ms. Sprogell remains concerned about the safety impacts of losing the ability to maintain the existing Havana Avenue fence line and the security it provides, especially late in the evening and early morning due to its proximity to the liquor store and late night adult entertainment complex.

Unless the pending easement is modified, the fence, in its existing position, will be required to be removed resulting in a 69 sq. ft. blind spot created midway along Havana Lane. This open spot will not be visible from either end of the lane and will create direct access to the property's two bedroom windows and where break in's and home invasions have occurred in the recent past.




Ms. Sprogell is very interested in finding a solution to this situation, which does not create a security problem for her in her home. We believe modifying the pending easement is the fairest solution for the property owner and the community.

We respectfully request your support to modify the pending easement to acknowledge the reduction in principal use encroachment and to allow the proposed modified fence line to remain. Enclosed please find an easement application and an original stamped and sealed survey. Thank you in advance for your consideration and working with us to find an amicable solution to this situation.

Best Regards,

Lori Thompson

Cc: Leo Hernandez, Code Compliance Officer




City of Key West Planning Department



Verification Form

(Where Authorized Representative is an individual)

matter of this appl		5000	*	P. P. S.	0.	6.6
	907	French	S7.			
seecon No.V 2-table to	, i, i i i i i i i i i i i i i i i i i	Street address				
application, are tr Planning Departm	ue and correc- ient relics on	questions, drawings it to the best of my any representation representation shall	knowledge a herein which	and belief. I	In the event the	City o
Signature of Autho	Prized Reprosent	rative 5	TERMANEY	e 7 Ars	connes	
Subscribed and sw	om to (or affi	rmed) before me or	this <u>Ma</u>	m 7	2015 by	
Name of Authoriz	Mompso ed Representati	ive.		fate 1		
He She is personal	ly known to	ne or has presented		:- (= = 	as identificat	ion.
Fraker Notary's Si	and Que	rest			723	
Rich as	ger typed, print			A Comm	RD PUENTE ission # FF 067969 s March 2, 2018 but Tee Fain Insurance 800-385-7	019
FF 06	7969		-			
Commission	n Number, if an	1.				



of portion of Havana Avenue, Island of Key West prepared by the undersigned <u>LEGEND</u> Right of Way -R/W Line Havana Ave. 25' (R/W) rEdge of Pavement Low Wall 58,00 -R/W Line One Story St. Lot 16 Brick Division Open Porch Official Records Book 2618 Pages 1939 thru 1941 Point of Commencing 58.00 232.33* Point of Commencing Sidewalk Frances St.50' (R\W) R/W Line

Specific Purpose Survey to illustrate a legal description

1. The legal description shown hereon was authored by the undersigned. 2. Underground foundations and utilities were not located.

3. All angles are 90° (Measured & Record) unless otherwise noted. 4. Street address: 907 Frances Street, Key West, Fl.

5. This survey is not valid without the signature and the original raised seal of a Florida licensed surveyor and mapper.

6. Lands shown hereon were not abstracted for rights-of-way, easements, ownership, or other instruments of record.

7. North Arrow is assumed and based on the legal description.

8. This survey is not assignable.

9. Adjoiners are not furnished.

10. The description contained herein and sketch do not represent a field boundary survey.

SPECIFIC PURPOSE SURVEY TO ILLUSTRATE A LEGAL DESCRIPTION AUTHORED BY THE UNDERSIGNED

A parcel of land on the Island of Key West, and known as part of Havana Lane in Tract 6, adjacent to Lot 17 in Square 3 of John Lowe's Subdivision of said Tract 6 according to Deed Book I, Page 425 of the Public Records of Monroe County, Florida, said parcel being more particularly described by metes and bounds as follows:

COMMENCE at the intersection of the Southeasterly right of way line of Olivia Street with the Northeasterly right of way line of Frances Street and run thence Southeasterly along the Northeasterly right of way line of the said Frances Street for a distance of 58.00 feet to the Westerly corner of the lands described in Official Record Book 2618 at Pages 1939 thru 1941 of the Public Records of said County; thence Northeasterly and at right angles along the Northwesterly boundary line of the said lands for a distance of 46.00 feet to the Southwesterly right of way line of Havana Lane, said point being the Northerly corner of said lands and also being the Point of Beginning; thence Southeasterly and at right angles along the Southwesterly right of way line of Havana Lane for a distance of 58.00 feet to the Easterly corner of said lands; thence Northeasterly and at right angles for a distance of 6.80 feet to a point; thence Northwesterly with a deflection angle of 89°42'13" to the left for a distance of 58.00 feet; thence Southwesterly with a deflection angle of 90°17'47" to the left for a distance of 7.10 feet back to the Point of Beginning, containing 403 square feet, more or less.

SPECIFIC PURPOSE SURVEY FOR: Carolyn Sprogell;

Lynn O'Flynn, PSM Florida Reg. #6298

June 8, 2015



3430 Duck Ave., Key West, FL 33040 (305) 296--7422 FAX (305) 296-2244 (305) 296-7422


City of Key West Planning Department

JUL 13 2015

Authorization Form Y OF KEY WEST (Individual or Joint Owner) ANNING DEPT.

Please complete this form if someone other than the owner is representing the property owner in this matter.

matter.				
I,	Carolyn A. S	progell		authorize
	Please Print Name(s) of (Owner(s) as appears	on the deed	uumorize
	Trepanier &	Associates	, Inc.	
	Please Print N	ame of Representati	ve	
to be the representative for		t on my/our behalf	before the City	of Key West.
Signature of Ow	ner	Signature of	Joint/Co-owner	if applicable
Subscribed and sworn to	15	on this 6	- 29 - 2 Date	015
He/she is personally kno		~		C as identification.
Notary's Signature	and Seal			
Name of Acknowledger type	Puenta ed, printed or stamped		Co Ex	CHARD PUENTE primission # FF 067969 pires March 2, 2018 ded Thru Troy Fair Insurance 808-385-7019
FF 0679 Commission Numb	er, if any		17	



Prepared by and return to:
Susan Mary Cardenas
Attorney at Law
Stones & Cardenas
221 Simonton Street
Key West, FL 33040
305-294-0252
File Number: 13 053 Winfre

Dock 1925110 03/19/2013 1:58PN Filed & Recorded in Official Records of MONROE COUNTY AMY HEAVILIN

File Number: 13-053-Winfrey

Will Call No .:

03/19/2013 1:58PM DEED DOC STAMP CL: DS

\$4,050.00

[Space Above This Line For Recording Data]

Trustee's Deed

Doc# 1925110 Bk# 2618 Pg# 1939

This Trustee's Deed made this 1840 day of March, 2013 between CAREY W. WINFREY and JANE E. WINFREY, and their successors, Individually and as Trustees of the CAREY W. WINFREY REVOCABLE TRUST dated August 10, 2011, for the benefit of CAREY W. WINFREY, as to an undivided fifty percent (50%) interest; and JANE E. WINFREY and CAREY W. WINFREY, and their successors, Individually and as Trustees of the JANE E. WINFREY REVOCABLE TRUST dated August 10, 2011, for the benefit of JANE E. WINFREY, as to the remaining undivided fifty percent (50%) interest, as tenants in common. whose post office address is 806 Ashe Street, Key West, FL 33040, grantor, and Carolyn A. Sprogell, a single woman whose post office address is 622 Grinnell Street, Key West, FL 33040, grantee:

(Whenever used herein the terms granter and grantee include all the parties to this instrument and the heirs, legal representatives, and assigns of individuals, and the successors and assigns of corporations, trusts and trustees)

Witnesseth, that said grantor, for and in consideration of the sum TEN AND NO/100 DOLLARS (\$10.00) and other good and valuable considerations to said grantor in hand paid by said grantee, the receipt whereof is hereby acknowledged, has granted, bargained, and sold to the said grantee, and grantees heirs and assigns forever, the following described land, situate, lying and being in Monroe County, Florida, to-wit:

On the Island of Key West, known on W.A. Whitehead's map delineated in February A.D., 1829 as a part of Tract 6, but now better known as Lot 17 in Square 3 of John Lowe's Subdivision of a part of said Tract 6, a diagram of which is recorded in Book "I", Page 425, Monroe County, Florida, records.

Commencing at a point on Frances Street distant Fifty-eight (58) feet from the corner of Frances and Olivia Streets and running thence in a Northeasterly direction Forty-six (46) feet; thence at right angles in a Southeasterly direction Fifty-eight (58) feet; thence at right angles in a Southwesterly direction Forty-six (46) feet out to Frances Street; thence at right angles in a Northwesterly direction along the line of Frances Street Fifty-eight (58) feet to the Point of beginning.

LESS

Part of Lot 17 in Square 3 of that part of Tract 6 on the Island of Key West subdivided by John Lowe, a diagram of which subdivision is duly recorded in Book "I" page 425 of Monroe County Records:

COMMENCING at the corner of Olivia and Frances Streets and running thence along Frances Street in a Southeasterly direction for a distance of 58 feet to the Point of Beginning; thence at right angles in a Northeasterly direction for a distance of 46 feet; thence at right angles in a Southeasterly direction for a distance of 4.1 feet to a fence; thence at right angles in a Southwesterly direction along said fence for a distance of 46 feet to the Northeasterly right of way line of Frances Street; thence at right angles in a Northwesterly direction along said Frances Street for a distance of 4.1 feet back to the Point of Beginning.

Doc# 1925110 Bk# 2618 Pg# 1940

SUBJECT TO: Taxes for the year 2013 and subsequent years.

SUBJECT TO: Conditions, restrictions, limitations, reservations and easements of record, if any.

THE PROPERTYCONVEYED HEREIN IS NEITHER THE DOMICILE OF THE SETTLOR, THE TRUSTEE, NOR THE BENEFICIARIE(S) OF THE GRANTOR TRUST, NOR THE SPOUSE OF ANY OF THEM, NOR ANY OF HIS OR HER IMMEDIATE HOUSEHOLD AS DEFINED BY THE LAWS OF THE STATE OF FLORIDA. THE SETTLOR AND THE TRUSTEE OF THE TRUST RESIDES AT THE ADDRESS SHOWN ABOVE.

Together with all the tenements, hereditaments and appurtenances thereto belonging or in anywise appertaining.

To Have and to Hold, the same in fee simple forever.

And the grantor hereby covenants with said grantee that the grantor is lawfully seized of said land in fee simple; that the grantor has good right and lawful authority to sell and convey said land; that the grantor hereby fully warrants the title to said land and will defend the same against the lawful claims of all persons claiming by, through or under grantors.

By:

In Witness Whereof, grantor has hereunto set grantor's hand and seal the day and year first above written. Signed, sealed and delivered in our presence:

Lyen Kan Yor !	
Witness Name: Lynn Faute 1	
Witness Name: Sucan M. Cardens	
Lemu fantest	
Witness Name: Upn Faute/f	-

Witness Name: Susanti Cardarar

By: Jane & Wuhre

W. Wintrey, Trustee

CAREY W. WINFREY REVOCABLE TRUST dated August 10, 2011, for the benefit of CAREY W. WINFREY

Witness Name: Lynn Fautelf

Witness Name: Susan m. Cardans

Witness Name: Susan m. Cardans

Witness Name: Lynn Fautelf

Witness Name: SusanW (Gardara


JANE E. WINFREY REVOCABLE TRUST dated August 10, 2011, for the benefit of JANE E. WINFREY

By: Garey W. Whafrey, Trustee

By: Jane E. Winfrey, Trustee

Witness Name: 4 Mars Fautett	By: Carey W. Winfrey, Individually
Witness Dame: Sugan W. Cardonae	S
Witness/Name: Lynn Haufelt	By: Jane & Winfrey, Individually
Witness Name Susant (Goderas	
State of Florida County of Monroe	Doc# 1925110 Bk# 2618 Pg# 1941
The foregoing instrument was acknowledged be Individually and as Trustee and Jane E. Winfrey, produced a driver's license as identification.	fore me this 18th day of March, 2013 by Carey W. Winfrey, Individually and as Trustee, who [] are personally known or [X] have
[Notary Seal]	Notary Public
	WHITE AND M. CARREST Name: SUCON W. Carderas
	No. 23. 16 Compaission Expires: 10. 23. 16
	* * * * * * * * * * * * * * * * * * * *

MONROE COUNTY OFFICIAL RECORDS



of portion of Havana Avenue, Island of Key West prepared by the undersigned R/WRight of Way Centerline -R/W Line Havana Ave. 25' (R/W) Edge of Pavement Low Wall 58.00 St. One Story Division St. Lot 16 Brick Open Porch Official Records Book 2618 Pages 1939 thru 1941 Point of Commencing 58.00 Point of Commencing Sidewalk Frances St.50' (R\W) R/W Line NOTES: 1. The legal description shown hereon was authored by the undersigned. 2. Underground foundations and utilities were not located.

Specific Purpose Survey to illustrate a legal description

3. All angles are 90° (Measured & Record) unless otherwise noted.

4. Street address: 907 Frances Street, Key West, FL.

5. This survey is not valid without the signature and the original raised seal of a Florida licensed surveyor and mapper.

6. Lands shown hereon were not abstracted for rights-of-way, easements, ownership, or other instruments of record.

7. North Arrow is assumed and based on the legal description.

8. This survey is not assignable.

9. Adjoiners are not furnished.

10. The description contained herein and sketch do not represent a field boundary survey.

SPECIFIC PURPOSE SURVEY TO ILLUSTRATE A LEGAL DESCRIPTION AUTHORED BY THE UNDERSIGNED

A parcel of land on the Island of Key West, and known as part of Havana Lane in Tract 6, adjacent to Lot 17 in Square 3 of John Lowe's Subdivision of said Tract 6 according to Deed Book I, Page 425 of the Public Records of Monroe County, Florida, said parcel being more particularly described by metes and

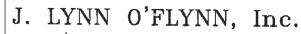
COMMENCE at the intersection of the Southeasterly right of way line of Olivia Street with the Northeasterly right of way line of Frances Street and run thence Southeasterly along the Northeasterly right of way line of the said Frances Street for a distance of 58.00 feet to the Westerly corner of the lands described in Official Record Book 2618 at Pages 1939 thru 1941 of the Public Records of said County, thence Northeasterly and at right angles along the Northwesterly boundary line of the said lands for a distance of 46.00 feet to the Southwesterly right of way line of Havana Lane, said point being the Northerly corner of said lands and also being the Point of Beginning; thence Southeasterly and at right angles along the Southwesterly right of way line of Havana Lane for a distance of 58.00 feet to the Easterly corner of said lands; thence Northeasterly and at right angles for a distance of 6.80 feet to a point; thence Northwesterly with a deflection angle of 89°42'13" to the left for a distance of 58.00 feet; thence Southwesterly with a deflection angle of 90°17'47" to the left for a distance of 7.10 feet back to the Point of Beginning, containing 403 square feet, more or less.


SPECIFIC PURPOSE SURVEY FOR: Carolyn Sprogell;

LYNN O'FLYNN, INC.


O'Flynn, PSM Florida Reg. #6298


June 8, 2015






3430 Duck Ave., Key West, FL 33040 (305) 296-7422 FAX (305) 296-2244
















Attachment H



P.O. BOX 1409 KEY WEST, FL 33041-1409

June 3, 2013

Dear Resident,

The County records reflect that you are the new owner of a property in which an easement was granted by the City of Key West. For your information and review, I've attached a copy of the City resolution granting the easement. Also, attached is an invoice for the easement. The City bills easements annually on June 1st.

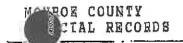
Please contact me if you have any questions or concerns.

Regards,

Nancy Kielman

Finance Department

305-809-3821



00 .. 10

RESOLUTION NO. 99-149

EASEMENT: 907 FRANCES STREET

A RESOLUTION OF THE CITY COMMISSION OF THE CITY OF KEY WEST, FLORIDA, APPROVING AND AUTHORIZING EXECUTION OF THE ATTACHED AGREEMENT FOR EASEMENT AT 907 FRANCES STREET, KEY WEST, FLORIDA, BETWEEN THE CITY OF KEY WEST AND THOMAS P. CALLAHAN AND JESSICA I.M. SADLER CALLAHAN; PROVIDING FOR AN EFFECTIVE DATE

BE IT RESOLVED by the City Commission of the City of Key West, Florida:

Section 1: That the attached Agreement for Easement at 907 Frances Street, Key West, Florida, between the City of Key West and Thomas P. Callahan and Jessica I.M. Sadler Callahan is hereby approved; provided, however, that the property owner shall pay an annual rental to the City to be determined by Ordinance. The City Manager is authorized to execute the Agreement for Easement on behalf of the City of Key West, and the City Clerk is authorized to attest to his signature and affix the Seal of the City thereto.

Section 2: This Resolution shall go into effect immediately upon its passage and adoption and authentication by the signatures of the presiding officer and the Clerk of the Commission.

Passed and ado	pted by th	e City C	ommission	at a	meeti	ng held
this 4th	day of		MAY	 	1	1999.
<u>Authenticated</u>	by the p	residing	officer	and	Clerk	of the
Commission on			NDA	999.		
Filed with the	Clerk <u>CID</u>	MAKEY WI	ONROE)	1999.		<i>5</i>
Xe		copy is a tru	le copy of the	K.	Min	Mu'5.
AFTEST:	` Witn	ess my hand		Seal Lys	999	R
CITY CLERK	nite		yi Smith Clerk	0-		
		ת שאבי	111/	XW	1 7	1

EASEMENT AGREEMENT

THIS AGREEMENT made this Haday of Mong, 1999, between the City of Key West, Florida (hereinafter Grantor) and Thomas P. Callahan and Jessica I.M. Sadler Callahan (hereinafter Grantees).

RECITALS

Grantees are owners of the property known as 907 Frances Street, Key West, Florida. The 907 Frances Street property consists of a one-story frame garage that encroaches into Grantor's Havana Avenue right-of-way. More specifically, Grantees' one story frame garage encroaches 7.35 feet into Grantor's Havana Avenue right-of-way for a length of 9.4 feet, which totals approximately 69.09 square feet, according to a survey by Norby & Associates, Inc. dated January 8, 1999, (copy attached hereto). This encroachment impedes marketability of title to the properties.

The parties agree that the subject encroachment has existed for some years.

I. CONVEYANCE OF EASEMENT

The Grantor hereby agrees to grant and convey to Grantees for the structural life of the encroachment, an easement for use of 7.35 feet into Grantor's Havana Avenue right-of-way for a length of 9.4 feet, which is currently occupied by a one story frame garage; provided, however, that an existing chain link fence and a shed located on City property on Havana Avenue be removed. The encroachment is shown in the aforementioned survey. This easement shall pertain to the one story frame garage only, and not to any

other encroachments.

II. CONSIDERATION

Grantees agree to pay to Grantor the sum of \$ 300.00, together with all sums and fees for city sewer, city garbage, if unpaid; to otherwise promptly bring the property and all uses thereof into full compliance with all city and state laws and regulations, if it is not now in full compliance.

III. EASEMENT TERMINATION

Grantees agree that any enlargement of the presently existing 7.35 feet wide by 9.4 feet long encroachment into Havana Avenue shall operate to terminate the easement granted hereby, and that Grantor shall thereupon have the right to require Grantees to fully and entirely vacate the easement on the Havana Avenue right-of-way through demolition or structural alteration of the building.

Grantees agree that in the event the portion of the building encroaching Havana Avenue is removed or substantially destroyed, this easement shall terminate, and that any new structure shall be built entirely on land owned by the Grantees, or their assigns, and shall not encroach on Grantor's right-of-way.

Additionally, Grantees recognize and agree that Grantor may reclaim or retake its property without process upon a determination of necessity to protect the health, safety or welfare of the City's residents.

Notwithstanding the fact that this easement may terminate at some future date, it is a covenant that runs with the land, and shall be binding on and shall inure to the benefit of the parties hereto, their heirs, successors or assigns.

AMENDMENT TO EASEMENT AGREEMENT

THIS AGREEMENT is made this Handay of Moul, 1999, between the City of Key West, Florida (hereinafter "Grantor") and Thomas P. Callahan and Jessica I. M. Sadler Callahan (hereinafter "Grantees").

WHEREAS, Grantees are owners of property located at 907 Frances Street, Key West, Florida, including a one-story frame garage that encroaches 76.35 feet into Grantor's Havana Avenue right-of-way for a length of 9.4 feet (the "Encroachment"); and

WHEREAS, Grantees petitioned the City Commission for the conveyance of an easement for that portion of the land constituting the Encroachment; and

WHEREAS, Grantor agreed to convey to Grantees an easement for the Encroachment with certain conditions as more particularly described in the Easement Agreement dated May 4, 1999; and

WHEREAS, Grantor and Grantees entered into the Easement Agreement with the express understanding that the Easement Agreement would be amended to add the following provision:

IV. ANNUAL RENTAL FEE

Grantees agree to pay Grantor an annual rental fee for the easement in the total amount of \$300.00, payable annually on the anniversary date of the execution of this Amendment to Easement Agreement to the City of Key West. Failure to pay such rental fee shall constitute grounds for the Grantor to terminate the easement granted by the Easement Agreement dated May 4, 1999.

IN WITNESS WHEREOF, the parties have executed this agreement the date above written.

ATTEST:

(NIMA)

CHERYL SMITH, CITY CLERK

STATE OF FLORIDA)
COUNTY OF MONROE)

)

VAEL CITY MANAGER

The foregoing instrument was acknowledged before me this 170 day of lugest 1999 by JULIO AVAEL of the City of Key West on behalf of the City who is personally known to me or who has produced ______ as identification.

Notary Public

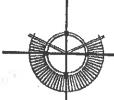
MY COMMISSION & CC822645 EXPIRES

March 31, 2003

MORENTE TRANSPORTED TO THE PROPERTY OF THE P

My commission expires: $3/31/03$	
Thomas P. Callahan	FILE #1147936 BK#1600 FG#1064
GRANTEE Mach Calleton Jessica I. M. Sadler Callahan	
STATE OF FLORIDA) COUNTY OF MONROE)) s
The foregoing instrument was acknowle August 1999 by THOMAS P. CALLA produced FLDrive's as identification. August Harran Notary Public My commission expires: 4-8-2003	dged before me this 15/1 day of AHAN, who is personally known to me or who has Susan P. Harrison MY COMMISSION # CC024275 EXPIRES April 8, 2003 BONDED THRU TROY FAIN INSURANCE, INC.
STATE OF FLORIDA) COUNTY OF MONROE)	
melor who has produced the as iden	LER CALLAHAN, who is personally known to
	MONROE COUNTY OFFICIAL RECORDS

Attachement B



TRANSMITTAL

WILLIAM P. HORN ARCHITECT, P.A.

915 EATON ST. KEY WEST, FLORIDA 33040 PHONE (305) 296–8302 FAX (305) 296–1033

TO CITY KEY KET PLAGATE 08-25-00 ATTN. CATHEINE HARDING PROJECT NO.
ATTN. CATHRINE HARDING PROJECT NO.
REFERENCE C
CURRENT PERMIT APPLICATION
MEMO PER OUR TELEPHONE CONVERSATION,
LI ALL PLEASE FILIP LONGES OF DECOURDING
AM-149 (FASSMENT) AND 00-130 (VANIBLE)
FOR THE ABOVE REF. PROJECT.
IN TALKING WITH BILL HORN HE SAYS THAT
THE GHILLIGHT WAS THE KING OFT
CE LEGGLENT WAS VERY MUCH A PART OF
THE VISCUSSION OF THE VARIANCE APPROXIMA
TO DO THE ICENOVATION ETC. OF THE
SPACE, AND THAT THE COMMISSION WAS
FULLY AWARE OF THESE RESOLUTIONS
TO THE BUILDING TO ALLOW IMPROVENEUTS
TO THE BUILDING.
C 2000 C 11
Sweener
Aswall)
Number of sheets (including transmitted)

MR4	 81 E	116

CITY OF KEY WEST Miscellaneous Receivables Inquiry

2/25/15

Attachment C 6591 Name: SPROGELL, CAROLYN 6/02/14 Addr: 907 FRANCES ST

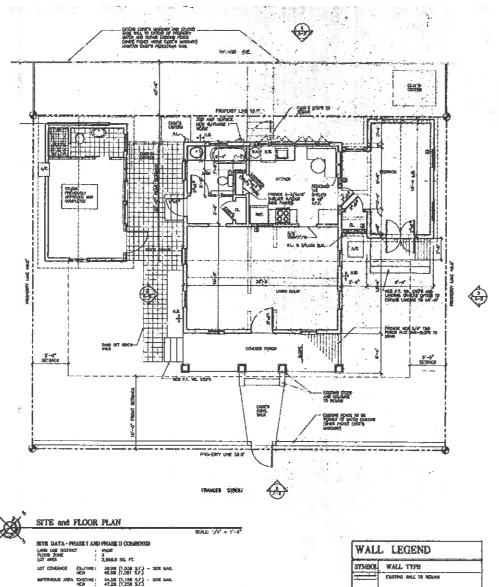
Customer ID . . :
Last statement . :
Last invoice . . : 0/00/00 KEY WEST, FL 33040

Current balance . : .00

P€	ending	:	.00	Stati	us:	A ACTIVE			
				Ty	oe:	EASEMENT	OF (CITY PROPE	RTY
Typ	e option,	press Enter.	Payment	Histor	ГУ				
	=Display		Pa	ayment	Bat	ch and	(Original	Unapplied
Opt		Description				eipt #		Amount	Amount
		PAYMENT		MR	45	30214		300.00-	.00
	7/12/13	PAYMENT		MR	45	84571		300.00-	.00
	7/26/12	PAYMENT		MR	45	93339		300.00-	.00
	7/11/11	PAYMENT		MR	45	83504		300.00-	, 00
	6/16/10	PAYMENT		MR	45	82112		300.00~	.00
	6/15/09	PAYMENT	*	MR	6	81005		300.00-	.00
	6/10/08	PAYMENT		MR	26	82216		300.00-	.00
_	7/06/07	PAYMENT			13	90406		300.00-	.00
	2/15/07	PAYMENT			27	44956		300.00-	,00
-	6/29/05			MR	7	93793		300.00-	.00
Other	7/02/04			MR	6	90017		300.00-	.00
-	7/15/03			MR	š	97306		300.00-	.00
				MR	6	97754		300.00-	.00
-	'. ·	PAYMENT			26	13919		300.00-	.00
				MR	6	92116		300.00-	.00
-	,			. 24.	•			500.00	.00

Bottom

F3=Exit F12=Cancel



Attachment D

de Korgilde mit whet

16-8

200

FEB 0 9 2001

WINDS T RESIDENCE PLASE II OF PLANES OR THE TANK PLANES.

KOTE: Moder-replication and his shall be as nodated and the cours, and shall be produced to chees and vectous of the confractor the ord, have a during a way of the Cares, at the both rel shall be provided and because of the confractor when or ea

HITTEREM CJÖRF ERVILL BE 4 FAMEL STYLE AND RALL WID. DOORS W/FAMITED FINGM EXTERIOR DOORS (INV) SMALL WE 10 LIGHT NO. COORS PARITIES

PERIODIA FLORI STALL DE PADRIST AND REPUBBLED HON AGU SECTION (CAS TRES PERIODIA FLORII STALL DE PADRIST AND REPUBBLED HON) AGU SECTION (CAS TRES PRACÍ TO TANCOS CUENTO

nitarit min bun floor shall bit replaced due to deterohyded geneition P-dare, ned 3/4° p.i. plit nid nid floor over doest repaired primaria, and tea relialle have poet fings floor.

PROJECT CLEAR PULLIFICATION PARSE COORS, SYCHOLOGY

FROM CLEAR COOK STORE THE THE COOK THROUGH COOK STORE MUTERIAL TO REMAIN THE THREE STORE COOK OF COOK PLANSING AND PROVINCE

FOR DEPTH PROVINCE SHOULDES AND REVIEW EXISTS MUTERIAL WHICH PLANSING AND PROVINCE

FOR DEPTH PROVINCE AND REVIEW COOKS TO THE THREE PLANSING AND PROVINCE

FOR DEPTH PARSE THREE PARSE THREE PARSE THREE PARSE PLANSING AND PROVINCE

FOR DEPTH PARSE THREE PARSE THREE PARSE THREE PARSE PARSE THREE PA

Bysi Savily, is the CLEAR Southern tellow page (payment) to visible of the payments and clear to capital has recovered in the confidence of the confidence and confidence of the capital pages (payments) at the capital pages

AND CHARGOS SHALL BE FIELD YORKED BY THE CONTACTOR AND ADJUSTED TO CONVOINE TO DOOR TO CONDUCTORS

PROVINCE 24 CA, CALM, SAÉ, NYL, MOJOCÍA MAS LEPOLE TO SPALASM BLE, SE EA, END OF PRIMAR ROUT WALLOT SECTIONESS, PROVINCE CONTEST COTORIONS 45"-O" SE SECTION FOOD ALL THE AFA EXCHANGAT, AND PROMISE CONTESTA.

ADMINISTR. AND PROVINCE CONTESTA.

ADMINISTR. TO THE LEBST'S CONTESTA.

Revision

PLANS REVENUED BY
BARRIES TO COMMAN SERVICE
1 SERVICE AND TO COMMAN SERVICE
NEED AND TO THE CITY OF SERVICE
MONICO COMMY LAWS FROM SERVICE
MONICO COMMY LAW

Albanias)

EXISTING WALL TO BE REMOVED

NEW CONSTRUCTION

INTERMON - 11-1 Tan HORRE. EA SOE ENST'S FRAN'S OR NEW P.X. 249 FRAN'S S 15" OLD

COEROIL (NEUMAX REDROOM ADDITION) SAME AS \$2 M/P.
PAUMINE SECRETED TO EXECUTE, PRODUCE SAME
PAYME, SHEATHING AND MET SAME,
MOTE BA-12 MALE, PAYMED BE AN PAYMED,
SHEATHING IS AN ANXENTAGE ON PAYMED,
SHEATHING IS AN ANXENTAGE ON ANXENTAGE TO SAME
STRAFF AND CLIPS OFFEREY SE, MURD AN TOP

DATE 01-25-01 BLOOPHASE II

16-13-00 07-30-00 HLDQ. 16-13-00 HLDQ. 16-13-00 HLDQ. 11-10-00 HLDQ. 01-03-01 SUDV

DRAWN BY

9910

WINFREY RESIDENCE PHASE II
BUT FRANCES STREET
RET WEST, PLONIDA,

PHASE I WORK TO INCLUDE:
RESIDUATION OF MAIN HOUSE, TO LAYOUT SHOWN.
PHASE I WORK APPROVED BY HARC

(# HOT-00-0922 11 JAN 2000)

NOTE:

VARIANCE GRANTED APRIL 5, 2000 AS DESCRIBED BELOW:

HABITABLE SPACE TO BE ALLOWED BY THE GAMOR WITHOUT CONTICUOUS DUTKE FROM MAIN HOUSE. REAR YARD SETBACK OF 0.0" II ARD OF 20.0" SDE YARD SETBACK OF 1.73" BY LIGH OF 3.0"



Doc# 1479129 11/16/2004 9:22AM Filed & Recorded in Official Records of MONROE COUNTY DANNY L. KOLHAGE

ADDRESS: 909 FRANCES STREET

RESOLUTION NO. 04-343

A RESOLUTION OF THE CITY COMMISSION OF THE CITY OF KEY WEST, FLORIDA, GRANTING AN EASEMENT TO M. EMIL ROBERTS AND IDA ROBERTS FOR AN ENCROACHMENT UPON CITY PROPERTY AT 909 FRANCES STREET; PROVIDING FOR AN EFFECTIVE DATE

Dock 1479129 Bk# 2058 Pg# 2287

BE IT RESOLVED BY THE CITY COMMISSION OF THE CITY OF KEY WEST, FLORIDA, AS FOLLOWS:

Section 1: That an easement is hereby granted in accordance with the attached Easement Agreement.

Section 2: That this Resolution shall go into effect immediately upon its passage and adoption and authentication by the signature of the presiding officer and the Clerk of the Commission.

Passed and adopted by the City commission at a meeting nero
this <u>19</u> day of <u>October</u> , 2004
Authenticated by the presiding officer and Clerk of the
Commission on October 21 , 2004
Filed with the Clerk October 21 2004.
ATTEST: ATTEST: MAYOR MAYOR MAYOR
CHERYL SMITH CITY CLERK

EASEMENT AGREEMENT

THIS AGREEMENT made this 5 day of 100 day, between the City of Key West, Florida (hereinafter Grantor), and M. Emil Roberts and Ida Roberts (hereinafter jointly the Grantee).

RECITALS

Grantee is owner of the property known as 909 Frances Street, Key West, Florida, and intends to install a building that would encroach onto the Grantor's right-of-way along Havana Lane. Specifically, the Grantee's building will encroach for a length of 39.3 feet and a width of 7 feet, according to a survey by R.E. Reece, P.A., dated March 11, 2004 (copy attached hereto). This encroachment would impede marketability of the property.

I. CONVEYANCE OF EASEMENT

The Grantor hereby agrees to grant and convey to Grantee an easement for use of Havana Lane for a length of 39.3 feet and a width of 7 feet for a building on Grantee's property located at 909 Frances Street, as more specifically described in the attached survey. The easement shall pertain to those structural portions existing on the property only and not to any other encroachments. The grant of this easement is conditioned upon the following: (1) there shall be no new additional construction related to the encroachment; and (2) the stairs constructed on the right-of-way shall be removable.

II. CONSIDERATION

Grantee agrees to pay to Grantor a processing fee in the amount of \$850.00, together with all sums and fees for city sewer, city garbage, if unpaid; to otherwise promptly bring the property and all uses thereof into full compliance with all city and state laws and regulations, if it is not now in full compliance. Grantee further agrees to pay Grantor an annual rental fee for this easement in the total amount of \$400.00, payable annually on the anniversary date of the execution of this Easement Agreement to the City of Key West. Failure to pay such rental shall constitute grounds for the Grantor to terminate the easement.

III. EASEMENT TERMINATION

Grantee agrees that the improvements located on the Easement shall not be enlarged or expanded.

Grantee shall have the right to repair, maintain and replace the improvements in the ordinary course of maintenance and/or in the event the improvements are destroyed by fire, hurricane or other cause.

In the event Grantor determines that retaking this property is necessary for a public purpose, then Grantor may terminate this Easement and reclaim the property without compensation to Grantee.

Attachment E

This Easement shall be considered a covenant that runs with the land and shall be binding upon and inure to the benefit of the parties hereto, their heirs, successors and assigns.

IN WITNESS WHEREOF, the parties have executed this easement the date above written

CITY OF KEY WEST

JULZO AVAEL, CITY MANAGER

STATE OF FLORIDA COUNTY OF MONROE

The foregoing instrument was acknowledged before me this 2000 day of 1000 , 2004 by JULIO AVAEL of the City of Key West on behalf of the City who is personally known to me or who has produced Olfson Lincoln as identification.

Notary Public

State of Florida

My commission expir

Vivion Perez
MY COMMISSION # CC991212 EXPIRES
April 9, 2005
BONDED THEU TROY FAIN INBURANCE, INC.

[signatures continued on next page]

GRANTEE Doc# 1479129 Bk# 2058 Pg# 2291 By: Ida Roberts STATE OF FLORIDA COUNTY OF MONROE The foregoing instrument was acknowledged before me this 15th day of Noll 2004, by M. EMIL ROBERTS AND IDA ROBERTS, who are personally known to me or who have produced as identification.

MYCOMMISSION # CC991212 Extrate of Florida

Vivian Perez

My commission expires:

April 9, 2005

Doc# 1479129 Attachment E Bk# 2058 Pg# 2292

LEGAL DESCRIPTION OF REQUESTED EASEMENT SITE ADDRESS: 909 FRANCIS STREET

NAME OF APPLICANT: EDWARD W. HORAN NAME OF OWNERS: M. EMIL ROBERTS AND IDA ROBERTS

In the City of Key West, Florida, known as Subdivision 16, Square 3, of JOHN LOWE'S DIAGRAM of Tract 6, recorded in Deed Book 1, Page 425, of the Public Records of Monroe County, Florida, and more particularly described by metes and bounds as follows:

Commencing at a point located by running in a Southeasterly direction from the corner of Frances and Olivia Street 116 feet along Frances Street; thence at right angles in a Northeasterly direction 46 feet to the point of beginning; thence at right angles in a Southerly direction along Havana Avenue for 39.3 feet; thence at right angles in a Northeasterly direction 7 feet; thence at right angles in a Northerly direction along Havana Avenue 39.3 feet; thence at right angles in a Southwesterly direction 7 feet to the point of beginning.

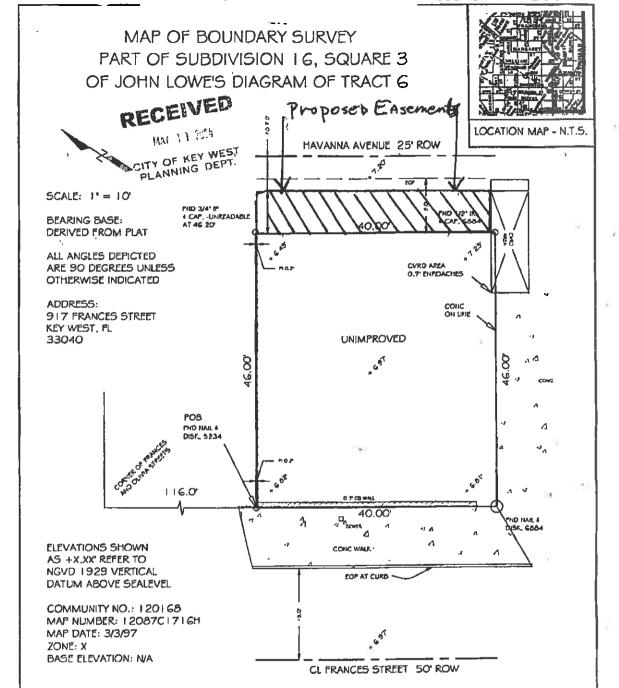
لأساف و و دانشو

JUL 22 2004

CITY OF A TO MIST

Doc# 1479129 Bk# 2058 Pg# 2293

Attachment E



CERTIFIED TO .

IDA H. ROBERTS

LEGAL DESCRIPTION -

In the Cay of Key West, filteds, known as Part of Subrimson 16. Square 3, of JOHN LOWES DIAGRAM of Tract 6, recorded in Diged Book 1, Fage 425, of the Public Records of Monton County, Florida, and more particularly described by meters and bounds as

Comment might a point on Fearch Street 116 first distant from the corner of Fearch Street in a Southeasterly direction 40 level; there is a tripht angles in a Northeasterly direction 46 feet; theorie at right angles in a Northeasterly direction 46 feet; theorie at right angles in a Northeasterly direction 46 feet to the point of beginning.

NOTE: LEGAL DESCRIPTIONS HAVE RELY FUNCTIONED BY THE CUPIT OR HIGHER ASPRESSITATIVE, PUBLIC ASCORDS HAVE NOT BEEN ASSENDED BY LIFE SUPPLETUR TO TRYTOGHER DIE ASCURIO? OF FIREIR DESCRIPTIONS MOR HAVE ALLIONING PROPERTIES BEEN RESERVOYEUT OF DESCRIPTION OFFICIALY OR HIGHER.

PUNDATURE BEREATH THE SUPPLIE AND AND STORM MERCUPTO FRANCIS DE ROUN, PLATETT OR LECKTORY MAY INCOME DIRECT MANUAL DIRECTORY.

THE POLICIANG IS A LIST OF ABENEVARIOUS THAT MAY BE ADJUST ON THIS SHEET.

POL - FREE DR LAR F - W'AL PH' IE - B'AR PH II MANS - NATIONAL GOOD NATIONAL PHONE OF THE NATIONAL PROPERTY OF THE NATIONAL PROPERTY OF THE NATIONAL PROPERTY OF THE POL OF POINT OF THE POL OF THE POLICY OF THE POL OF THE POLICY OF THE

PAC & FORT DE SENTINE OFF

9/Att.	110.				
DATE STATE	q	3/11/	04		
146H		11			
Esta 6.1	1	Of	Τ		
LP ANN DT		T.B			
z jas z ijeme		P.P.			

MARCH 1. 4020406

EMERGY CERTOR THAT THIS SURVEY WAS AND UNDER MY PERFORMED FORMED AND MEETS THE MARKAN THAT WAS AND MEETS THE MARKAN THAT WAS LANGUARD. AS "LET A ALTH BY THE CHOCK MAY DAMED OF PROPERLY AND MEETS THE SURVEY AND ADMINISTRATIVE CODE. PROJUMI TO SECTION A PROPERLY AND SURVEY AND SCHOOL BE BUS BEST PROMITTED UNTIL 10 FOR MEET AND BUS PROPERLY FORMED OF PROPERLY OF THE MEET AND BUS PROPERLY OF THE MEET AND THE MEET AND BUS PROPERLY OF THE BUS PROPERLY OF THE MEET AND BUS PROPERLY O

AR.E. REECE, P.A. PROFESSIONAL SURVEYOR AND MAPPER

> 15 SHIPS WAY, BIG PINE KEY, JL 33043 OFFICE (305) 872 - 1348 FAX (305) 872 - 5622

RESOLUTION NO. 00-136

VARIANCE: 907 FRANCES STREET

A RESOLUTION OF THE KEY WEST BOARD OF ADJUSTMENT GRANTING A VARIANCE TO THE BUILDING SETBACK AND HABITABLE SPACE. REGULATIONS FOR PROPERTY IN THE HHDR, HISTORIC HIGH DENSITY RESIDENTIAL ZONING DISTRICT, UNDER THE LAND DEVELOPMENT REGULATIONS OF THE CITY OF KEY WEST, FLORIDA, PERMITTING VARIANCES SECTION 2'-7.3, ARTICLE VII OF THE LDRS, ALLOW HABITABLE SPACE ACCESSIBLE FROM OTHER THAN "THE INTERIOR EXTERIOR WALLS," OR OTHER THAN DIRECTLY ACCESSIBLE FROM CONTIGUOUS STRUCTURE, FOR THE EXISTING GARAGE: TO THE REAR YARD BUILDING SETBACK REQUIREMENTS OF 20 FEET, FROM THE 20 FEET REQUIRED TO THE 0 FEET PROPOSED AND EXISTING FOR THE CURRENT GARAGE, ITS PROPOSED EXPANSION, AND THE PROPOSED EXPANDED EASTERN CONNECTION; AND TO THE SIDE YARD BUILDING SETBACK REQUIREMENTS OF .3.25 FEET, FROM THE 5 FEET REQUIRED TO THE 1.75 PROPOSED AND EXISTING, FOR THE CURRENT GARAGE. PURPOSE OF THE REQUEST IS TO ALLOW THE CONVERSION OF AN EXISTING 171 SQUARE FOOT GARAGE ON THE NORTH SIDE OF THE LOT INTO A STUDIO, TO EXPAND THAT STRUCTURE BY 11.5 FEET ALONG THE EASTERN SIDE OF THE BUILDING, AND TO EXPAND BY 35.75 SQUARE FEET THE CONNECTION TO EASTERN WING OF THE STRUCTURE PROPERTY LOCATED AT 907 FRANCES STREET (RE# 21700).

REAL ESTATE PARCEL #21700, ALSO KNOWN AS 907 FRANCES STREET, KEY WEST, MONROE COUNTY, FLORIDA

WHEREAS, special conditions and circumstances exist which are peculiar to the land, structure or building involved and which are not applicable to other lands, buildings or structures in the subject district; and

WHEREAS, literal interpretation of the provisions of the Zoning Ordinance of the City of Key West would deprive the owner of the subject property of rights commonly enjoyed by other properties in the same district under the terms of the Land Development Regulations.

WHEREAS, the special conditions and circumstances do not result from the actions of the applicant.

WHEREAS, the granting of the variance requested will not confer on the applicant any special privilege that is denied by the ordinance to other land, structures or buildings in the same district.

WHEREAS, the reasons set forth in the application justify the granting of the variance, and that the variance is the minimum variance that will make possible the reasonable use of the land, building, or structure.

WHEREAS, the granting of the variance will be in harmony with the general purpose and intent of the Land Development Regulations, will not be injurious to the neighborhood, or otherwise detrimental to the public welfare; now therefore,

BE IT RESOLVED by the Board of Adjustment of the City of Key West, Florida:

section 1. That a variance to building setback regulations and habitable space regulations in the HHDR, Historic High Density Residential Zoning District, under the Land Development Regulations of the City of Key West, Florida, is hereby granted as follows: SECTION 2-7.3, ARTICLE VII OF THE LDRS, TO ALLOW HABITABLE SPACE TO BE ACCESSIBLE FROM OTHER THAN "THE INTERIOR OF EXTERIOR WALLS," OR OTHER THAN DIRECTLY ACCESSIBLE FROM INSIDE A CONTIGUOUS STRUCTURE, FOR THE EXISTING GARAGE; TO THE REAR YARD BUILDING SETBACK REQUIREMENTS OF 20 FEET, FROM THE 20 FEET REQUIRED TO THE 0 FEET PROPOSED AND EXISTING FOR THE CURRENT GARAGE, ITS PROPOSED EXPANSION, AND THE PROPOSED EXPANDED EASTERN CONNECTION; AND TO THE SIDE YARD BUILDING SETBACK REQUIREMENTS OF 3.25 FEET, FROM THE 5 FEET REQUIRED TO THE 1.75 PROPOSED AND EXISTING, FOR THE CURRENT GARAGE. THE PURPOSE OF THE REQUEST IS TO ALLOW THE CONVERSION OF AN EXISTING 171 SQUARE FOOT GARAGE ON THE NORTH SIDE OF THE LOT INTO A STUDIO, TO EXPAND THAT STRUCTURE BY 11.5 FEET ALONG THE EASTERN SIDE OF THE BUILDING, AND TO EXPAND BY 35.75 SQUARE FEET THE CONNECTION TO THE EASTERN WING OF THE STRUCTURE FOR PROPERTY LOCATED AT 907 FRANCES STREET (RE# 21700).

REAL ESTATE PARCEL #21700, ALSO KNOWN AS 907 FRANCES STREET, KEY WEST, MONROE COUNTY, FLORIDA

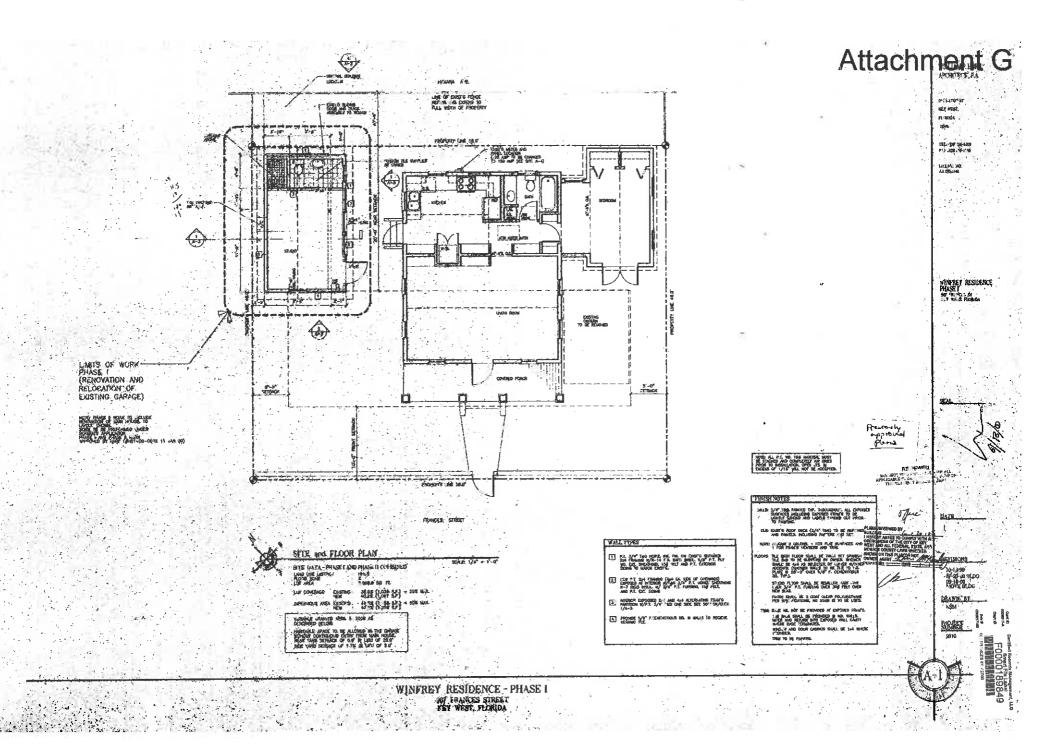
Section 2. It is an essential condition of this variance that full, complete, and final application for all permits required for any new construction for any use and occupancy for which this variance is wholly or partly necessary, whether or not such construction is suggested or proposed in the documents presented in support of this variance, shall be submitted in its entirety within 12 months after the date hereof. It is an essential condition of this variance that no application or reapplication for new construction for which the variance is wholly or partly necessary shall be made after expiration of said 12-month period.


Section 3. Failure to submit full and complete application for permits for new construction for which this variance is wholly or partly necessary, or failure to complete new construction for use and occupancy pursuant to this variance in accordance with the terms of a City building permit issued upon timely application as described in Section 2 hereof, shall immediately operate to terminate this variance, which variance shall be of no force or effect.

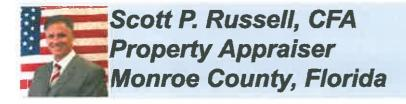
section 4. This variance does not constitute a finding as to ownership or right to possession of the property, and assumes, without finding, the correctness of applicant's assertion of legal authority respecting the property.

Section 5. This Resolution shall go into effect immediately upon its passage and adoption and authentication by the signatures of the presiding officer and the Clerk of the Commission.

this	Read and passed on first reading at a regular meeting held
	ADTI , 2000:
	Authenticated by the presiding officer and Clerk of the Board
on _	6th day ofApril , 2000.
	Filed with the Clerk on, 2000.
	Jemmy Weekle
ATTES	JIMMY WEEKLEY, CHAIRMAN BOARD OF ADJUSTMENT
A 1.	$\rho = \rho = \rho$







Key West (305) 292-3420 Marathon (305) 289-2550 Plantation Key (305) 852-7130

Property Record Card -

Maps are now launching the new map application version.

Alternate Key: 1022454 Parcel ID: 00021700-000000

Ownership Details

Mailing Address:

SPROGELL CAROLYN A 907 FRANCES ST KEY WEST, FL 33040-3359

Property Details

PC Code: 01 - SINGLE FAMILY

Millage Group: 10KW Affordable Housing: No Section-Township-

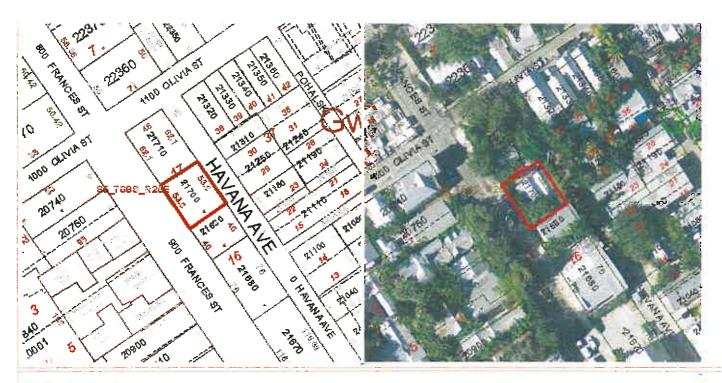
Range:

Property Location: 907 FRANCES ST KEY WEST

Legal Description: KW PT LT 17 OF TR 6 OR295-123-124 OR466-535 OR1375-2263/64 OR1379-321/3C OR1580-939/941 OR1600-1060/64-E(RES NO 99-149) OR2532-342/44

OR2618-1939/41

Click Map Image to open interactive viewer



Exemptions

Exemption	Amount	
44 - ADDL HOMESTEAD	25,000.00	
39 - 25000 HOMESTEAD	25,000.00	

Land Details

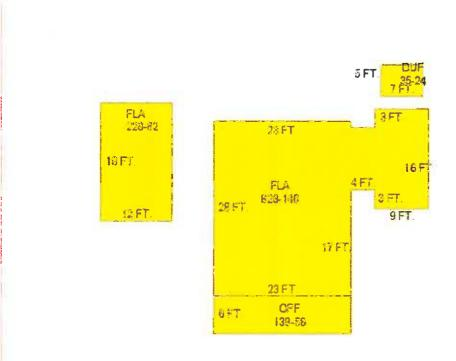
Land Use Code	Frontage	Depth	16	Land Area	
010D - RESIDENTIAL DRY	54	46	•	2,479.00 SF	

Building Summary

Number of Buildings: 1
Number of Commercial Buildings: 0

Total Living Area: 1056

Year Built: 1923



Sections:

N	ог Туре	Ext Wall	# Stories	Year Built	Attic	A/C	Basement %	Finished Basement %	Area
	<u>FLA</u>	8:METAL/ALUM	1	1923	N	Y	0.00	0.00	828
2	OPF		1	1923			0.00	0.00	138
5	<u>FLA</u>	12:ABOVE AVERAGE WOOD	1	1993	N	Υ	0.00	0.00	228
e	<u>DUF</u>		1	1959			0.00	0.00	35

Misc Improvement Details

Nbr	Туре	# Units	Length	Width	Year Built	Roll Year	Grade	Life
1	FN2:FENCES	290 SF	58	5	1964	1965	5	30
2	FN2:FENCES	232 SF	58	4	1964	1965	5	30

NAW.	3	FN2:FENCES	322 SF	46	7	2001	2002	2	30
	4	PT2:BRICK PATIO	786 SF	0	D	2001	2002	2	50

Appraiser Notes

5/99 SALE OF \$300 OR1600-1060/64 IS FOR AN EASEMENT FROM THE CITY OF KEY WEST TO PROPERTY OWNER FOR ENCROACHMENT, LG

Building Permits

Bldg	Number	Date Issued	Date Completed	Amount	Description	Notes
1	13-0881	03/11/2013		100	Residential INSTALL NEW FIXTURES. REPLACE SEWER LINE.	
1	13-0880	03/08/2013		100	Residential 3 SQS. OF V-CRIMP, 5 SQS. OF METAL SHINGLES	
1	13-0882	03/11/2013		100	Residential CONVERT GARAGE INTO LIVING SPACE	
1	E953504	10/01/1995	12/01/1995	2,000	INSTALL 100 AMP SERVICE	
1	0000022	09/29/2000	11/02/2001	32,000		CONVERT GARAGE TO LIVING
1	0003243	10/16/2000	11/02/2001	90,000	COMPLETE RENOVATIONS/AC	
1	04-2796	08/25/2004	09/28/2004	1,200		REPLACE 150' SIDING

Parcel Value History

Certified Rell Values.

View Taxes for this Parcel.

Roll Year	Total Bidg Value	Total Misc Improvement Value	Total Land Value	Total Just (Market) Value	Total Assessed Value	School Exempt Value	School Taxable Value
2014	125,584	7,244	321,881	454,709	446,417	25,000	421,417
2013	131,282	2,927	286,619	420,828	394,312	0	420,828
2012	134,266	2,972	221,228	358,466	358,466	0	358,466
2011	132,774	3,006	203,146	338,926	338,926	0	338,926
2010	135,758	3,040	256,304	395,102	395,102	0	395,102
2009	152,463	3,085	389,582	545,130	545,130	~ 0	545,130
2008	140,093	3,119	433,825	577,037	577,037	0	577,037
2007	205,052	3,138	330,947	539,137	539,137	0	539,137
2006	335,284	3,183	235,505	573,972	573,972	0	573,972

5 of 7 5/6/2015 4:27 PM

2005	335,284	3,217	185,925	524,426	524,426	0	~	524,426
2004	187,870	3,251	173,530	364,651	364,651	0		364,651
2003	218,207	3,296	66,933	288,436	288,436	_ 0		288,436
2002	210,691	3,330	66,933	280,954	280,954	0		280,954
2001	126,366	2,895	66,933	196,194	196,194	0	-	196,194
2000	130,086	4,464	47,101	181,651	181,651	0		181,651
1999	94,979	3,611	47,101	145,691	145,691	0		145,691
1998	77,610	2,965	47,101	127,676	127,676	0		127,676
1997	72,066	2,769	42,143	116,978	116,978	0		116,978
1996	42,043	1,931	42,143	86,117	86,117	0		86,117
1995	38,306	1,344	42,143	81,793	81,793	-25,500		56,293
1994	34,257	1,202	45,679	81,139	81,139	25,500		55,639
1993	37,241	515	45,679	83,434	83,434	25,500		57,934
1992	37,241	520	45,679	83,440	83,440	25,500		57,940
1991	37,241	527	45,679	83,446	83,446	25,500		57,946
1990	25,189	532	35,603	61,324	61,324	25,500		35,824
1989	22,899	490	34,931	58,320	58,320	25,500	*	32,820
1988	18,773	495	30,901	50,169	50,169	25,500		24,669
1987	18,551	500	16,122	35,173	35,173	25,500		9,673
1986	18,656	506	16,122	35,284	35,284	25,500		9,784
1985	18,117	511	10,449	29,077	29,077	25,500	-	3,577
1984	16,962	516	10,449	27,927	27,927	25,500		2,427
1983	16,962	522	10,449	27,933	27,933	25,500		2,433
1982	17,276	527	9,010	26,813	26,813	25,500		1,313

Parcel Sales History

NOTE: Sales do not generally show up in our computer system until about two to three months after the date of sale. If a recent sale does not show up in this list, please abow more time for the sale record to be processed. Thank you for your patience and understanding.

Sale Date	Official Records Book/Page Pric		Instrument	Qualification
3/18/2013	2618 / 1939	580,000	WD -	02
8/10/2011	2532 / 342	100	WD	11

5/27/1999	1580 / 0939	225,000	<u>₩</u> D -	Q
5/4/1999	1600 / 1060	300	00	<u>o</u>
11/1/1995	1375 / 2263	135,000	<u>WD</u>	<u>ט</u>

This page has been visited 17,692 times.

Monroe County Property Appraiser Scott P. Russell, CFA P.O. Box 1176 Key West, FL 33041-1176