

# **Staff Report for Item 13**

**To:** Chairman Bryan Green and Historic Architectural Review

**Commission Members** 

**From:** Kelly Perkins

HARC Assistant Planner

Meeting Date: June 28, 2016

**Applicant:** Meridian Engineering

**Application Number:** H16-03-0042

**Address:** #1421 Catherine Street

# **Description of Work:**

Demolition of carport.

# **Site Facts:**

The one-story, wood frame structure is listed as a contributing resource in the survey, and it was constructed c.1920. The carport in question is not historic, as it does not appear in any Sanborn maps or in any historic photographs.

## Ordinances and Guidelines Cited in Review:

Sec. 102-217 (2): Demolition of non-historic or non-contributing buildings

Demolitions and Relocations (page 39).

# **Staff Analysis**

This Certificate of Appropriateness proposes the demolition of a non-historic carport. Staff believes the demolition will not result in the following items:

(1) The demolition will not diminish the overall historic character of a district or neighborhood;

- (2) Nor will it destroy the historic relationship between buildings or structures and open space. Demolition will only improve the relationship of the contributing structure to the street and its neighboring structures.
- (3) This demolition will not affect the front building façade.
- (4) Staff does not believe elements that are proposed to be demolished will qualify as contributing as set forth in Sec. 1021-62(3).

Therefore this application can be considered for demolition. As the carport is not historic, only one reading is required for demolition.

# APPLICATION

# COMBINATION APPLICATION: FLOODPLAIN, CONSTRUCTION AND HARC



# City of Key West

3140 FLAGLER AVENUE KEY WEST, FLORIDA 33040 Phone: 305.809.3956

HARC PERMIT	NUMBER 5-42	BUILDING PER	RMIT NUMBER	THE ROOM
FLOODPLAIN F	PERMIT			REVISION #
FLOOD ZONE	PANEL#	ELEV. L. FL.	SUBSTANTIA	L IMPROVEMENT NO

CST.			YE	S NO%
ADDRESS OF PROPOSED PROJECT:	421 Cather	ne St		# OF UNITS
RE # OR ALTERNATE KEY:	00634820-			
	brenda Donn		PHONE NUMBER	
	421 Cather	2.	EMAIL brendag ker	isrcalestate.c
k	ey West F	L		,
CONTRACTOR COMPANY NAME:	3		PHONE NUMBER	
CONTRACTOR'S CONTACT PERSON:			EMAIL	
ARCHITECT / ENGINEER'S NAME:	eridian En	sincerine	PHONE NUMBER	63
ARCHITECT / ENGINEER'S ADDRESS:	- 1 - 1		EMAIL Comilellie	0
160	y West FL			) com
HARC: PROJECT LOCATED IN HISTORIC DIS	)		SEE PART C FOR HARO	APPLICATION.)
CONTRACT PRICE FOR PROJECT OR ESTIMA	TED TOTAL FOR MA	T'L., LABOR & PROFIT:		
FLORIDA STATUTE 837.06: WHOEVER KNOWINGLY MAK PERFORMANCE OF HIS OR HER OFFICIAL DUTY SHALL				
PROJECT TYPE: ONE OR TWO FAMILY CHANGE OF USE / OCCI DEMOLITION SITE	MULTI-FAMILY JPANCYADDIT WORKINTERIO	IONSIGNAGE	NEW REMODEL WITHIN FLOOD ZONE AFTER-THE-FACT	
DETAILED PROJECT DESCRIPTION INCLUDIN	IG QUANTITIES, SQUA	ARE FOOTAGE ETC.,		
Replace existing carpor	+ (204 sq	ft) in same	footprint a	s existing
carport	· ·			)
I'VE OBTAINED ALL NECESSARY APPROVALS FROM AS OWNER PRINT NAME:	SOCIATIONS, GOV'T AGEN	ICIES AND OTHER PARTIES AS A QUALIFIER PRINT NAME:	PPLICABLE TO COMPLETE T	HE DESCRIBED PROJECT:
OWNER SIGNATURE:		QUALIFIER SIGNATURE:	1	
Notary Signature as to owner:		Notary Signature as to qualifie	r.	
STATE OF FLORIDA; COUNTY OF MONROE, SWORN TO A	AND SCRIBED BEFORE ME , 20	STATE OF FLORIDA; COUNT	Y OF MONROE, SWORN TO	
Personally known or produced	as identification.	Personally known or produced		as identification.

# PART B:

# SUPPLEMENTARY PROJECT DETAILS TO AVOID DELAYS / CALL-BACKS

	OJECT: MAIN STRUCTURE	ACCESSORY STRUCTURE SITE
FENCE STRUCTURES: 4 F POOLS: INGROUND A PUBLIC POOLS REQUIRE BD. OF HEAL PUBLIC POOLS REQUIRE BD. OF HEAL ROOFING: NEW RO 5 V METAL FLORIDA ACCESSIBILITY CODE: SIGNAGE: # OF SINGLE	T6 FT. SOLID6 FT. / TOP 2 ABOVE GROUNDSPA / HOT TUB TH LICENSE APPLICATION AT TIME OF CITY. TH LICENSE PRIOR TO RECEIVING THE CITY DOF-OVERTEAR-OFFREPAASPLT. SHGLSMETAL SHG TOP OF PROJECT FUNDS INVESTACE# OF DOUBLE FACE WALLPROJECTINGAWNII	APPLICATION. CERTIFICATE OF OCCUPANCY. AIRAWNING BLSBLT. UPTPOOTHER STED IN ACCESSIBILITY FEATURESREPLACE SKIN ONLYBOULEVARD ZONE
A / C: COMPLELECTRICAL:LIGHT SERVICE:OVEPLUMBING:ONE SEW	TWORKCOMMERCIAL EXH. HOO LETE SYSTEM AIR HANDLER TING RECEPTACLES HOOK ERHEAD UNDERGROUND 1 I VER LATERAL PER BLDG INGRO MEN'S WOMEN'S UNISEX	ODINTAKE / EXH. FANS LPG TANKS CONDENSER MINI-SPLIT UP EQUIPMENT LOW VOLTAGE AMPS AMPS AMPS LPG TANKS LPG TANKS ACCESSIBLE
APPLICATION FEES: PAINTING SINGLE FA PLEASE ATTACH APPROPRIATE VARIANCES / ATTENTION: NO BUILDING PERMITS WILL BE PLEASE SEND ELECTRONIC SUBMISSIONS TO NDICATE TYPE OF CERTIFICATE. OF APPROP	RESOLUTIONS FROM HARC, PLANNII ISSUED PRIOR TO HARC APPROVAL.  harc@cityofkeywest-fl.gov	S50 COMMISSION REVIEW \$100 NG BOARD OR TREE COMMISSION.
APPLICATION FEES: PAINTING SINGLE FA PLEASE ATTACH APPROPRIATE VARIANCES / ATTENTION: NO BUILDING PERMITS WILL BE PLEASE SEND ELECTRONIC SUBMISSIONS TO NDICATE TYPE OF CERTIFICATE. OF APPROP	RESOLUTIONS FROM HARC, PLANNII ISSUED PRIOR TO HARC APPROVAL.  harc@cityofkeywest-fl.gov PRIATENESS:GENERALDEN	SSO COMMISSION REVIEW \$100  NG BOARD OR TREE COMMISSION.  MOLITIONSIGNPAINTINGOTHER
APPLICATION FEES: PAINTING SINGLE FA PLEASE ATTACH APPROPRIATE VARIANCES / ATTENTION: NO BUILDING PERMITS WILL BE PLEASE SEND ELECTRONIC SUBMISSIONS TO NDICATE TYPE OF CERTIFICATE. OF APPROP	RESOLUTIONS FROM HARC, PLANNII ISSUED PRIOR TO HARC APPROVAL.  harc@cityofkeywest-fl.gov PRIATENESS:GENERALDEN	S50 COMMISSION REVIEW \$100 NG BOARD OR TREE COMMISSION.
APPLICATION FEES: PAINTING SINGLE FA PLEASE ATTACH APPROPRIATE VARIANCES / ATTENTION: NO BUILDING PERMITS WILL BE PLEASE SEND ELECTRONIC SUBMISSIONS TO NDICATE TYPE OF CERTIFICATE. OF APPROP ADDITIONAL INFORMATION: PROJECT SPECIFICATIONS: PLEASE PROVIDE	RESOLUTIONS FROM HARC, PLANNII ISSUED PRIOR TO HARC APPROVAL.  harc@cityofkeywest-fl.gov PRIATENESS:GENERALDEN	NG BOARD OR TREE COMMISSION.  NOLITIONSIGNPAINTINGOTHER  NOLITIONSIGNPAINTINGOTHER
APPLICATION FEES: PAINTING SINGLE FA PLEASE ATTACH APPROPRIATE VARIANCES / ATTENTION: NO BUILDING PERMITS WILL BE PLEASE SEND ELECTRONIC SUBMISSIONS TO NDICATE TYPE OF CERTIFICATE. OF APPROP ADDITIONAL INFORMATION: PROJECT SPECIFICATIONS: PLEASE PROVIDE RCHITECTURAL FEATURES TO BE ALTERED:	RESOLUTIONS FROM HARC, PLANNII ISSUED PRIOR TO HARC APPROVAL.  harc@cityofkeywest-fl.gov PRIATENESS:GENERALDEN  PHOTOS OF EXISTING CONDITIONS ORIGINAL MATERIAL:	NG BOARD OR TREE COMMISSION.  MOLITIONSIGNPAINTINGOTHER  TO PLANS, PRODUCT SAMPLES, TECHNICAL DATA  PROPOSED MATERIAL:
PPLICATION FEES: PAINTING SINGLE FA PLEASE ATTACH APPROPRIATE VARIANCES / ATTENTION: NO BUILDING PERMITS WILL BE PLEASE SEND ELECTRONIC SUBMISSIONS TO INDICATE TYPE OF CERTIFICATE. OF APPROPE ADDITIONAL INFORMATION: PROJECT SPECIFICATIONS: PLEASE PROVIDE RICHITECTURAL FEATURES TO BE ALTERED:  EMOLITION: PLEASE FILL OUT THE HARC APPROPRIATE OF APPROP	RESOLUTIONS FROM HARC, PLANNII ISSUED PRIOR TO HARC APPROVAL.  harc@cityofkeywest-fl.gov PRIATENESS:GENERALDEN  PHOTOS OF EXISTING CONDITIONS  ORIGINAL MATERIAL:  PPENDIX FOR PROPOSED DEMOLITION	NG BOARD OR TREE COMMISSION.  MOLITIONSIGNPAINTINGOTHER  TO PLANS, PRODUCT SAMPLES, TECHNICAL DATA  PROPOSED MATERIAL:
APPLICATION FEES: PAINTING SINGLE FA PLEASE ATTACH APPROPRIATE VARIANCES / ATTENTION: NO BUILDING PERMITS WILL BE PLEASE SEND ELECTRONIC SUBMISSIONS TO NDICATE TYPE OF CERTIFICATE. OF APPROP ADDITIONAL INFORMATION: PROJECT SPECIFICATIONS: PLEASE PROVIDE RCHITECTURAL FEATURES TO BE ALTERED:  EMOLITION: PLEASE FILL OUT THE HARC AP	RESOLUTIONS FROM HARC, PLANNII ISSUED PRIOR TO HARC APPROVAL.  harc@cityofkeywest-fl.gov PRIATENESS:GENERALDEN  PHOTOS OF EXISTING CONDITIONS ORIGINAL MATERIAL:  PPENDIX FOR PROPOSED DEMOLITIONS IS NOT ENCOURAGED BY THE HIST	NG BOARD OR TREE COMMISSION.  MOLITIONSIGNPAINTINGOTHER  TO PLANS, PRODUCT SAMPLES, TECHNICAL DATA   PROPOSED MATERIAL:  ON.  FORIC ARCHITECTURAL REVIEW COMMISSION.

DIGNI GODIC		SIGN SPECIFICATION	VO CV	
SIGN COPY:		PROPOSED MATERIALS:		SIGNS WITH ILLUMINATION:
				TYPE OF LTG.:
				LTG. LINEAL FTG.:
MAX. HGT. OF FONT	re.			COLOD AND TOTAL LUMENO
MAX. HOI. OF FORT	5.			COLOR AND TOTAL LUMENS:
IF USING LIGHT FIXT	TURES PLEASE INDICATE HOW MANY	: INCLUDE SPEC. SHEE	T WITH LOCATIONS A	AND COLORS.
OFFICIAL USE O	NLY: HA	RC STAFF OR COMMISSION	REVIEW	
APPROVED	NOT APPROVED	DEFERRED FOR FUTURE CO	ONSIDERATION	TABLED FOR ADD'L. INFO.
HARC MEETING DATE	<b>E</b> :	HARC MEETING DATE:		HARC MEETING DATE:
REASONS OR CONDI	ITIONS:			1
STAFF REVIEW COM	MENTS:			
HARC PLANNER SIGN	NATURE AND DATE:	HARC CHA	NRPERSON SIGNATUR	RE AND DATE:
PART D: LORIDA STATUTE 71 MPROVEMENTS TO Y EFORE THE FIRST IN	STATE OF FLORI 13.135: WARNING TO OWNER: YOUR YOUR PROPERTY. A NOTICE OF COMI	DA OFFICIAL NOTIFI FAILURE TO RECORD A 'NOTICE O MENCEMENT MUST BE RECORDED IN FINANCING CONSULT WITH YOU	CATIONS AND F COMMENCEMENT'S WITH THE COUNTY RURLENDER OR AN AT	ID WARNINGS MAY RESULT IN YOUR PAYING TWICE FOR RECORDER AND A COPY POSTED ON THE JOB SITE TORNEY BEFORE RECORDING A NOTICE.
PART D: LORIDA STATUTE 71 IPROVEMENTS TO Y EFORE THE FIRST IN LORIDA STATUTE 46 AGREE THAT I WILL	STATE OF FLORI 13.135: WARNING TO OWNER: YOUR YOUR PROPERTY. A NOTICE OF COMI NSPECTION. IF YOU INTEND TO OBTA 59: ABESTOS ABATEMENT. AS OWNE COMPLY WITH THE PROVISIONS F. S	DA OFFICIAL NOTIFICATION OF THE PROPERTY OF TH	F COMMENCEMENT' IN WITH THE COUNTY REPORT OF AN ATTORN FOR THE CONSTRICT OF MY IN	ID WARNINGS MAY RESULT IN YOUR PAYING TWICE FOR RECORDER AND A COPY POSTED ON THE JOB SITE
PART D: LORIDA STATUTE 71 MPROVEMENTS TO Y EFORE THE FIRST IN LORIDA STATUTE 46 AGREE THAT I WILL ADDITION TO THE F	STATE OF FLORI  13.135: WARNING TO OWNER: YOUR YOUR PROPERTY. A NOTICE OF COMINSPECTION. IF YOU INTEND TO OBTA  59: ABESTOS ABATEMENT. AS OWNE COMPLY WITH THE PROVISIONS F. S REQUIREMENTS OF THIS PERMIT APP  Y BE FOUND IN THE PUBLIC RECORD	DA OFFICIAL NOTIFICATION  FAILURE TO RECORD A 'NOTICE OF MENCEMENT MUST BE RECORDED IN FINANCING CONSULT WITH YOUR ACCOUNTAGENT OF RECORDED AND TO NOTIFY THE FLOW PLICATION, THERE MAY BE DEED BE OF MONROE COUNTY AND THERE	CATIONS AND F COMMENCEMENT'S WITH THE COUNTY RESERVED FOR THE CONSTRUCTION OF THE CONS	ID WARNINGS  MAY RESULT IN YOUR PAYING TWICE FOR RECORDER AND A COPY POSTED ON THE JOB SITE TORNEY BEFORE RECORDING A NOTICE.  IRUCTION APPLIED FOR IN THIS APPLICATION, ITENT TO DEMOLISH / REMOVE ASBESTOS.
PART D: LORIDA STATUTE 76 IPROVEMENTS TO Y EFORE THE FIRST IN LORIDA STATUTE 46 AGREE THAT I WILL I ADDITION TO THE F ROPERTY THAT MAY NTITIES SUCH AS AC	STATE OF FLORI  13.135: WARNING TO OWNER: YOUR YOUR PROPERTY. A NOTICE OF COMINSPECTION. IF YOU INTEND TO OBTA  59: ABESTOS ABATEMENT. AS OWNE COMPLY WITH THE PROVISIONS F. S REQUIREMENTS OF THIS PERMIT APP  Y BE FOUND IN THE PUBLIC RECORD	DA OFFICIAL NOTIFICATION OF THE PROPERTY OF TH	F COMMENCEMENT'S WITH THE COUNTY R UR LENDER OR AN AT CORD FOR THE CONST RIDA D. E. P. OF MY IN RESTRICTIONS AND / OR EMAY BE ADDITIONA Y CORPS OF ENGINES	ID WARNINGS  MAY RESULT IN YOUR PAYING TWICE FOR RECORDER AND A COPY POSTED ON THE JOB SITE TORNEY BEFORE RECORDING A NOTICE.  IRUCTION APPLIED FOR IN THIS APPLICATION, ITENT TO DEMOLISH / REMOVE ASBESTOS.  OR ADDITIONAL RESTRICTIONS APPLICABLE TO THE ALL PERMITS REQUIRED FROM OTHER GOVERNMENT ERS OR OTHER FEDERAL AGENCIES.
PART D: LORIDA STATUTE 71 MPROVEMENTS TO Y EFORE THE FIRST IN LORIDA STATUTE 46 AGREE THAT I WILL I ADDITION TO THE F ROPERTY THAT MAY NITITIES SUCH AS AG	STATE OF FLORI 13.135: WARNING TO OWNER: YOUR YOUR PROPERTY. A NOTICE OF COMINSPECTION. IF YOU INTEND TO OBTA 69: ABESTOS ABATEMENT. AS OWNE COMPLY WITH THE PROVISIONS F. S REQUIREMENTS OF THIS PERMIT APP Y BE FOUND IN THE PUBLIC RECORD QUADUCT ATHORITY, FLORIDA DEP OF	DA OFFICIAL NOTIFICATION  FAILURE TO RECORD A 'NOTICE OF MENCEMENT MUST BE RECORDED IN FINANCING CONSULT WITH YOUR ASSENT OF RECORDED AS AND TO NOTIFY THE FLOW PLICATION, THERE MAY BE DEED BY SOF MONROE COUNTY AND THERE OF OTHER STATE AGENCIES; ARM THE STANDARDS OF THE USDEP OF	F COMMENCEMENT'S WITH THE COUNTY R UR LENDER OR AN AT CORD FOR THE CONST RIDA D. E. P. OF MY IN RESTRICTIONS AND / OR EMAY BE ADDITIONA Y CORPS OF ENGINES	ID WARNINGS MAY RESULT IN YOUR PAYING TWICE FOR RECORDER AND A COPY POSTED ON THE JOB SITE TORNEY BEFORE RECORDING A NOTICE.  FRUCTION APPLIED FOR IN THIS APPLICATION, ITENT TO DEMOLISH / REMOVE ASBESTOS.  OR ADDITIONAL RESTRICTIONS APPLICABLE TO THE PERMITS REQUIRED FROM OTHER GOVERNMENT ERS OR OTHER FEDERAL AGENCIES.  IT PRIOR TO 1978.
PART D: LORIDA STATUTE 79 MPROVEMENTS TO Y EFORE THE FIRST IN LORIDA STATUTE 46 AGREE THAT I WILL I ADDITION TO THE F ROPERTY THAT MAY NTITIES SUCH AS ACCEPTED IN THE F EFICIAL USE ONLY E	STATE OF FLORI 13.135: WARNING TO OWNER: YOUR 15.135: WARNING	DA OFFICIAL NOTIFICATION  FAILURE TO RECORD A 'NOTICE OF MENCEMENT MUST BE RECORDED IN FINANCING CONSULT WITH YOUR ASSENT OF RECORDED AS AND TO NOTIFY THE FLOW PLICATION, THERE MAY BE DEED BY SOF MONROE COUNTY AND THERE OF OTHER STATE AGENCIES; ARM THE STANDARDS OF THE USDEP OF	F COMMENCEMENT'S WITH THE COUNTY R UR LENDER OR AN AT CORD FOR THE CONST RIDA D. E. P. OF MY IN RESTRICTIONS AND / OR EMAY BE ADDITIONA Y CORPS OF ENGINES	ID WARNINGS  MAY RESULT IN YOUR PAYING TWICE FOR RECORDER AND A COPY POSTED ON THE JOB SITE TORNEY BEFORE RECORDING A NOTICE.  IRUCTION APPLIED FOR IN THIS APPLICATION, ITENT TO DEMOLISH / REMOVE ASBESTOS.  OR ADDITIONAL RESTRICTIONS APPLICABLE TO THE ALL PERMITS REQUIRED FROM OTHER GOVERNMENT ERS OR OTHER FEDERAL AGENCIES.
PART D: LORIDA STATUTE 71 MPROVEMENTS TO Y REFORE THE FIRST IN LORIDA STATUTE 46 AGREE THAT I WILL M ADDITION TO THE R ROPERTY THAT MAY INTITIES SUCH AS AG	STATE OF FLORI  13.135: WARNING TO OWNER: YOUR YOUR PROPERTY. A NOTICE OF COMINSPECTION. IF YOU INTEND TO OBTA  69: ABESTOS ABATEMENT. AS OWNER COMPLY WITH THE PROVISIONS F. S REQUIREMENTS OF THIS PERMIT APPROVISION OF THIS POUND OF THIS PERMIT ABATEMENT PER THE PLANS EXAMINER OR CHIEF BUILD  BY PLANS EXAMINER OR CHIEF BUILD  BY PLANS EXAMINER OR CHIEF BUILD	DA OFFICIAL NOTIFICAL NOTIFICAL PROFICIAL NOTIFICAL PROFICE OF MENCEMENT MUST BE RECORDED IN FINANCING CONSULT WITH YOUR ASSENT OF RECORDED ASSENT OF RECORDED ASSENT OF RECORDED ASSENT OF THE FLOOPLICATION, THERE MAY BE DEED BE SOF MONROE COUNTY AND THERE OF OTHER STATE AGENCIES; ARM THE STANDARDS OF THE USDEP OF TH	CATIONS AND FORMER COMMENCEMENT? IN WITH THE COUNTY REPORT OF AN ATTORN FOR THE CONSTRUCTIONS AND	ID WARNINGS MAY RESULT IN YOUR PAYING TWICE FOR RECORDER AND A COPY POSTED ON THE JOB SITE TORNEY BEFORE RECORDING A NOTICE.  FRUCTION APPLIED FOR IN THIS APPLICATION, ITENT TO DEMOLISH / REMOVE ASBESTOS.  OR ADDITIONAL RESTRICTIONS APPLICABLE TO THE PERMITS REQUIRED FROM OTHER GOVERNMENT ERS OR OTHER FEDERAL AGENCIES.  IT PRIOR TO 1978.
PART D: LORIDA STATUTE 79 MPROVEMENTS TO Y DEFORE THE FIRST IN LORIDA STATUTE 46 AGREE THAT I WILL I ADDITION TO THE F ROPERTY THAT MAY NITITIES SUCH AS ACCEPTED IN THE F ROPERAL LAW REQUI	STATE OF FLORI  13.135: WARNING TO OWNER: YOUR YOUR PROPERTY. A NOTICE OF COMINSPECTION. IF YOU INTEND TO OBTA  69: ABESTOS ABATEMENT. AS OWNER COMPLY WITH THE PROVISIONS F. S REQUIREMENTS OF THIS PERMIT APPROVISION OF THIS POUND OF THIS PERMIT ABATEMENT PER THE PLANS EXAMINER OR CHIEF BUILD  BY PLANS EXAMINER OR CHIEF BUILD  BY PLANS EXAMINER OR CHIEF BUILD	DA OFFICIAL NOTIFICAL NOTIFICAL PROFICIAL NOTIFICAL PROFICE OF MENCEMENT MUST BE RECORDED IN FINANCING CONSULT WITH YOUR ASSENT OF RECORDED ASSENT OF RECORDED ASSENT OF RECORDED ASSENT OF THE FLOOPLICATION, THERE MAY BE DEED BE SOF MONROE COUNTY AND THERE OF OTHER STATE AGENCIES; ARM THE STANDARDS OF THE USDEP OF TH	CATIONS AND FORMER COMMENCEMENT? IN WITH THE COUNTY REPORT OF AN ATTORN FOR THE CONSTRUCTIONS AND	ID WARNINGS MAY RESULT IN YOUR PAYING TWICE FOR RECORDER AND A COPY POSTED ON THE JOB SITE TORNEY BEFORE RECORDING A NOTICE.  FRUCTION APPLIED FOR IN THIS APPLICATION, ITENT TO DEMOLISH / REMOVE ASBESTOS.  OR ADDITIONAL RESTRICTIONS APPLICABLE TO THE PERMITS REQUIRED FROM OTHER GOVERNMENT ERS OR OTHER FEDERAL AGENCIES.  IT PRIOR TO 1978.

# CITY OF KEY WEST CERTIFICATE OF APPROPRIATENESS APENDIX FOR DEMOLITIONS



APPLICATION NUMBER H-\_ -\_ -

This document applies only to those properties located within the City of Key West Historic Zoning Districts, properties outside the historic zoning districts which are listed as contributing in the Historic Architectural Survey and or properties listed in the National Register of Historic Places.

Applications must meet or exceed the requirements outlined by the Secretary of the Interior's Standards for Rehabilitation and Guidelines for Rehabilitation and the Key West's Historic Architectural Guidelines. Once submitted, the application shall be reviewed by staff for completeness and scheduled for presentation to the Historic Architectural Review Commission for the next available meeting, unless the demolition request is for a bona fide Code Compliance case, in which case staff may review and approve the demolition request. The applicant must be present at this meeting. Any person that makes changes to an approved Certificate of Appropriateness must submit a new application with such modifications.

The filing of this application does not ensure approval as submitted. Applications that do not possess the required submittals or documentation will be considered incomplete and will not be reviewed for approval.

# CRITERIA FOR DEMOLITIONS

Before any Certificate of Appropriateness may be issued for a demolition request, the Historic Architectural Review Commission must find that the following requirements are met (please review and comment on each criterion that applies):

(1)	demoli	ubject of the application is a contributing or historic building or structure, then it should not be shed unless its condition is irrevocably compromised by extreme deterioration or it does not meet the following criteria.
	(a)	The existing condition of the building or structure is irrevocably compromised by extreme deterioration
OR THAT T		TILDING OR STRUCTURE;  Embodies no distinctive characteristics of a type, period, or method of construction of aesthetic or historic significance in the city and is not a significant and distinguishable building entity whose components may lack individual distinction.  The portion of Dilding Deing demoished does not
	(b)	Is not specifically associated with events that have made a significant contribution to local.  Is not associated any historic events as listed  above
OR THAT	(a)	Embodies no distinctive characteristics of a type, period, or method of construction of aesth or historic significance in the city and is not a significant and distinguishable building entit whose components may lack individual distinction.  The partion of Dilding Deing demolished does not reflect any of the items listed above.  Is not specifically associated with events that have made a significant contribution to least the contribution that the contribution the contribution to least the contribution that the cont

	tas no significant past
	Is not the site of a historic event with a significant effect upon society
	Not a site of a historic event
)	Does not exemplify the cultural, political, economic, social, or historic heritage of the city  Doen not exemplify my of the above Heritage.
	Does not portray the environment in an era of history characterized by a distinctive architectural style.  Does not portray any distinctive architectural
)	If a part of or related to a square, park, or other distinctive area, nevertheless should not be developed or preserved according to a plan based on the area's historic, cultural, natural, or architectural motif.
	Not part of or related to a districtive area
)	Does not have a unique location or singular physical characteristic which represents a established and familiar visual feature of its neighborhood or of the city, and does no exemplify the best remaining architectural type in a neighborhood
	Does not have any unique location or physical
)	Has not yielded, and is not likely to yield, information important in history.

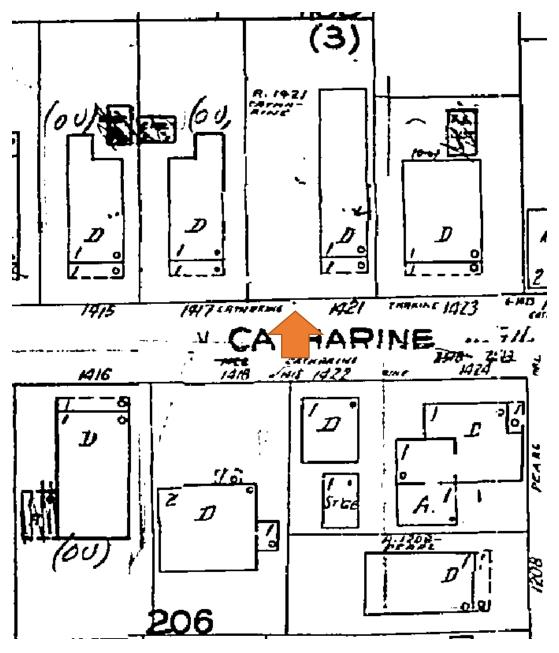
# CITY OF KEY WEST CERTIFICATE OF APPROPRIATENESS APENDIX FOR DEMOLITIONS APPLICATION NUMBER H-\_\_-\_-



	(2) For a contributing historic or noncontributing building or structure, a complete construction plan for the site is approved by the Historic Architectural Review Commission.
	(a) A complete construction plan for the site is included in this application
	Yes Number of pages and date on plans
	Ves Number of pages and date on plans  Ves Reason Needs to be approved by take
Commission s	criteria will also be reviewed by the Historic Architectural Review Commission for proposed demolitions. The shall not issue a Certificate of Appropriateness that would result in the following conditions (please review ton each criterion that applies).
	(1) Removing buildings or structures that are important in defining the overall historic character of a district or neighborhood so that the character is diminished  DED WO + AND W
	(2) Removing historic buildings or structures and thus destroying the historic relationship between buildings or structures and open space, and
1370	
AND	(3) Removing an historic building or structure in a complex, or removing a building facade; or removing a significant later addition that is important in defining the historic character of a site or the surrounding district or neighborhood    Complex   Com
	(4) Removing buildings or structures that would otherwise quality as contributing.

Nothing in this application is intended to alter the authority of the Building Official to condemn for demolition dangerous buildings, as provided in Section 102-218 of the Land Development Regulations and Chapter 14 of the Code of Ordinances.

receiving a Certificate of Appropriatenes proceeding with the work outlined above	and that the work shall conform to all applicable laws of this jurisdiction. By it is, I realize that this project will require a Building Permit, approval <b>PRIOR to</b> it is and that there will be a final inspection required under this application. I also it is applicated to the conference of the con
Brench Stenness PROPERTY OWNER'S SIGNATURE:	Brenda Donnelly Date and Print Name:
	OFFICE USE ONLY
	BUILDING DESCRIPTION:
Contributing Year built  Not listed Year built	Style Listed in the NRHP Year  Comments
Reviewed by Staff on Notice of hearing posted  First reading meeting date  Second Reading meeting date  TWO YEAR EXPIRATION DATE	



1962 Sanborn Map

# PROJECT PHOTOS



Property Appraiser's Photograph, c.1965. Monroe County Public Library.







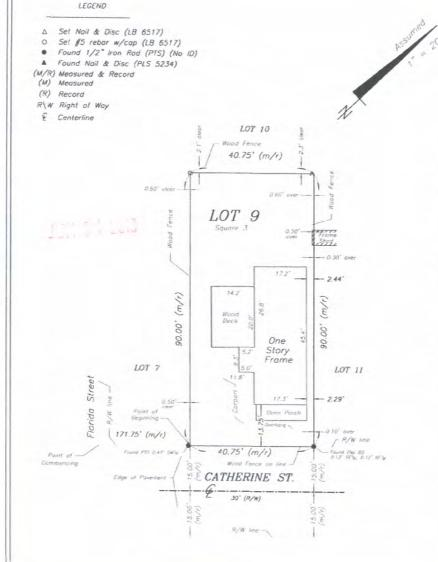












Map of: Boundary Survey for: Brenda Donnelly of Lot 9, in Square 3, of Tract 14

### NOTES:

1. The legal descriptions shown hereon was furnished by the client or their agent.

2. Underground foundations and utilities were not located.

3. All angles are 90° (Measured & Record) unless otherwise noted.

4. Street address: 1421 Catherine Street, Key West, FL.

This survey is not valid without the signature and the original raised seal of a Florida licensed surveyor and mapper.

 Lands shown hereon were not abstracted for rights-of-way, easements, ownership, or other instruments of record.

7. North Arrow is assumed and based on Plat Book 1, Page 27.

8. Error of closure exceeds one part in 10,000.

9. Date of field work: June 11, 2001.

BOUNDARY SURVEY OF: On the Island of Key West and known on Wm. A. Whitehead's map of said Island delineated in Feb. A.D. 1829, as a part of Tract Fourteen (14) but is better known as Lot Nine (9) in Sq. Three (3) of Peter T. Knight's diagram of part of said Tract Fourteen (14) recorded in Plat Book One (1), Page 27, Mon. Co. Fla. Records Com. on the N.W. side of Catherine St., distant One Hundred and Seventy one (171) ft., nine (9) inches from the cor. of Florida and Catherine St., and running thence in a N.E. ly direc. Forty (40) ft., nine (9) inches; thence at right angles in a N.W. ly direc. Ninety (90) ft., thence at right angles in a S.W. ly direc. Forty (40) ft., nine (9) inches; thence at right angles in a S.E. ly direc. Ninety (90) ft., to the Point of Beginning.

BOUNDARY SURVEY FOR:

Brenda Donnelly; First State Bank of the Florida Keys;

Stones & Cardenas;

Attorneys' Title Insurance Fund, Inc.;

NORBY & ASSOCIATES, INC.

Robert Lane Wessells, PLS

Florida Reg. #4874

June 13, 2001

NORBY

& Associates, Inc.
Professional Land Surveyors
LB No. 6817

3104 Flogler Ave. Key West, Ft. 33040 (305) 296-7422

# PROPOSED DESIGN

# SITE DATA SITE ADDRESS: 1421 CATHERINE ST. KEY WEST, FL 33040 ZONING: HMDR (HISTORIC MEDIUM DENSITY RESIDENTIAL) F.I.R.M.- COMMUNITY#12087C; MAP & PANEL #1516 SUFFIX K; DATE:02-18-05

LEGAL DESCRIPTION: KW KNIGHTS SUB PB 1-27 LOT 9 SQR 3 TR 14 SETBACKS: FRONT 10 FT; SIDE 5 FT; STREET SIDE 7.5 FT REAR 15 FT OCCUPANCY: R-3 RESIDENTIAL SINGLE FAMILY

TYPE OF CONSTRUCTION: VB

SECTION/TOWNSHIP/RANGE: 5-68-25

RE: 00034820-000000

FLOOD ZONE: AE6

# **DESIGN DATA**

THE WORK DEPICTED HEREIN WAS DESIGNED TO MEET THE REQUIREMENTS OF THE 2014 FLORIDA BUILDING CODE AND THE LATEST EDITIONS OF THE FLORIDA MODEL ENERGY CODE, FIRE CODE, LIFE SAFETY CODE AND THE NATIONAL ELECTRIC CODE.

THE FOLLOWING LOADINGS WERE USED:

DESIGN LOADS: ASCE 7-10 WIND LOAD: 180 mph; 3 sec gust; EXPOSURE C; ROOF LIVE LOAD 20 PSF; DEAD LOAD 15 PSF; FLOOR LL 40 PSF

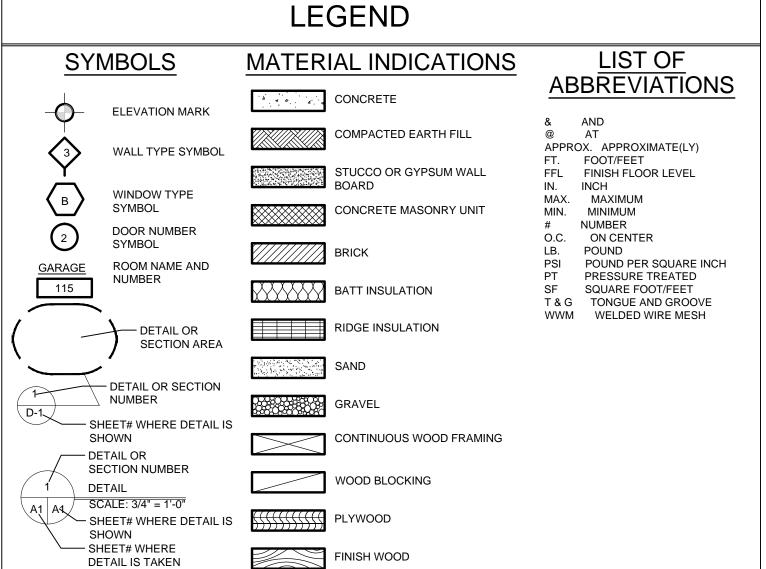
SOIL BEARING CAPACITY ASSUMED 2000LBS PER SQ.FT. FEMA FLOOD DESIGN PER ASCE 24-05

# INDEX OF DRAWINGS

SHEET CS-1 - SITE PLAN, PROJECT DATA, PROPOSED FRONT ELEVATIONS SHEET A-1 - EXISTING AND PROPOSED SIDE ELEVATION

# **GENERAL NOTES**

- THESE PLANS ARE FOR THE CONSTRUCTION AT THE LOCATION SO DESIGNATED HEREIN.
- 2. THE CONTRACTOR SHALL PROVIDE ALL MATERIAL, LABOR, EQUIPMENT AND SUPERVISION NECESSARY TO PROVIDE
- 4. THE CONTRACTOR SHALL VISIT THE SITE AND BECOME FAMILIAR WITH EXISTING CONDITIONS BEFORE BID. CHECK AND VERIFY ALL DIMENSIONS AND CONDITIONS OF THE WORK SITE AND REPORT ANY DISCREPANCIES, DIFFERENCES
- 5. NOTIFY THE ENGINEER OF RECORD IMMEDIATELY OF ANY DISCREPANCIES, DIFFERENCES, UNSATISFACTORY OR UNSAFE CONDITIONS, ANY MODIFICATIONS OR CHANGES MADE WITHOUT PRIOR WRITTEN APPROVAL FROM THE OWNER AND ENGINEER OF RECORD SHALL NOT BE ALLOWED. ANY REWORK, RESTORATION OR OTHER IMPACT AS A RESULT OF NOT OBTAINING SUCH PRIOR APPROVAL WILL BE MADE BY THE CONTRACTOR WITHOUT ADDITIONAL COST
- 6. THE CONTRACTOR SHALL PROVIDE FOR THE SAFETY, PREVENTION OF INJURY OR OTHER LOSS AT THE JOB TO ALL PERSONS EMPLOYED IN THE WORK, PERSONS VISITING THE WORK AND THE GENERAL PUBLIC. THE CONTRACTOR SHALL ALSO BE RESPONSIBLE FOR THE PREVENTION OF DAMAGE, DUE TO THE WORK, TO MATERIALS OR EQUIPMENT
- 7. NO RESEARCH AS TO THE PRESENCE OF UNDERGROUND UTILITIES HAS BEEN INCLUDED ON OR PERFORMED FOR THIS PROJECT. CONTRACTOR SHALL BE RESPONSIBLE FOR CALLING SUNSHINE UTILITY LOCATE SERVICE PRIOR TO ANY CONSTRUCTION WITHIN ANY PUBLIC RIGHT-OF-WAY OR OTHER AREAS WHERE UNDERGROUND UTILITIES MAY BE PRESENT (I.E. IN AND AROUND UTILITY EASEMENTS, ETC.)
- 8. THE GENERAL CONTRACTOR SHALL PROVIDE AN ON-SITE DUMPSTER IN A LOCATION COORDINATED WITH THE OWNER FOR THE DISPOSAL OF REMOVED MATERIAL AND CONSTRUCTION DEBRIS. THE DUMPSTER SHALL BE EMPTIED AT APPROPRIATE INTERVALS TO PREVENT OVERFLOW AND UNSIGHTLY CONDITIONS.
- 9. THE CONTRACTOR SHALL PERFORM ALL WORK IN STRICT CONFORMANCE WITH THE PLANS, 2014 FLORIDA BUILDING CODE, LOCAL CODES AND ORDINANCES, MANUFACTURER RECOMMENDATIONS AND ACCEPTABLE TRADE PRACTICES. ANY CONFLICT BETWEEN THESE REQUIREMENTS AND THE MOST STRINGENT REQUIREMENTS SHALL GOVERN THE
- 10. SHOP DRAWINGS OF ALL PREFABRICATED STRUCTURAL FLOOR AND ROOF SYSTEMS AND MECHANICAL SYSTEMS SHALL BEAR THE SEAL OF A FLORIDA PROFESSIONAL ENGINEER AS REQUIRED BY THE 2014 FLORIDA BUILDING CODE AND SHALL BE SUBMITTED TO THE ENGINEER OF RECORD BY THE CONTRACTOR FOR APPROVAL PRIOR TO
- FABRICATION AND INSTALLATION. 11. THE CONTRACTOR SHALL NOT SCALE DRAWINGS. ANY INFORMATION THAT THE CONTRACTOR CANNOT OBTAIN FROM DIMENSIONS, DETAIL OR SCHEDULE SHALL BE OBTAINED FROM THE ENGINEER OF RECORD.
- 12. THE CONTRACTOR SHALL COORDINATE THE WORK OF ALL TRADES TO PREVENT ANY CONFLICTS. 13. THE CONTRACTOR SHALL FURNISH ALL SUBCONTRACTORS WITH A COMPLETE SET OF PLANS. ALL CHANGES SHALL BE NOTED ON THE DRAWINGS AND (2) COMPLETE AS-BUILT SETS SHALL BE DELIVERED TO THE OWNER AFTER
- 14. THESE PLANS, AS DRAWN AND NOTED, COMPLY WITH THE BUILDING ENVELOPE ENERGY REQUIREMENTS OF THE FLORIDA MODEL ENERGY CODE. THE CONTRACTOR SHALL FAMILIARIZE HIMSELF WITH THE GOVERNING CODE IN ITS ENTIRETY AND BUILD IN ACCORDANCE WITH ALL PROVISIONS OF THIS CODE.

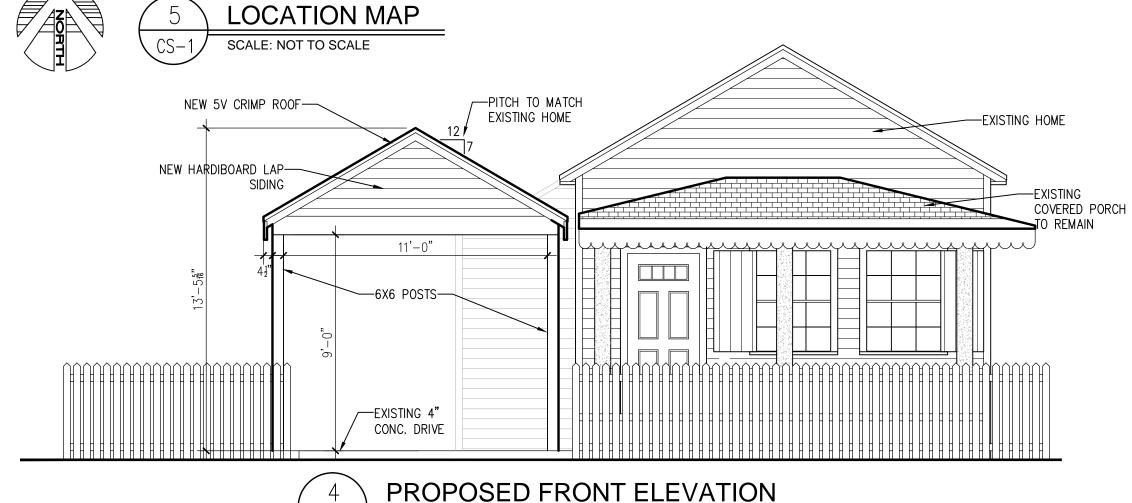


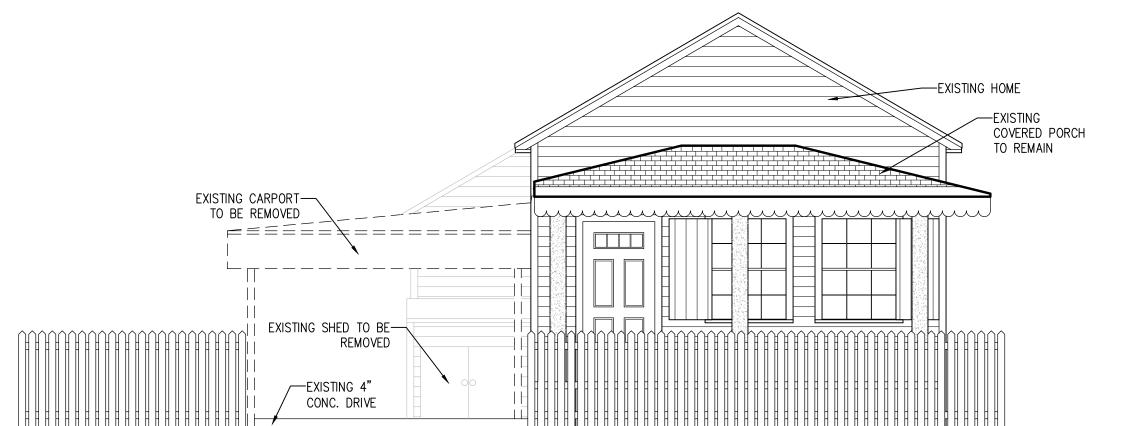
# CARPORT

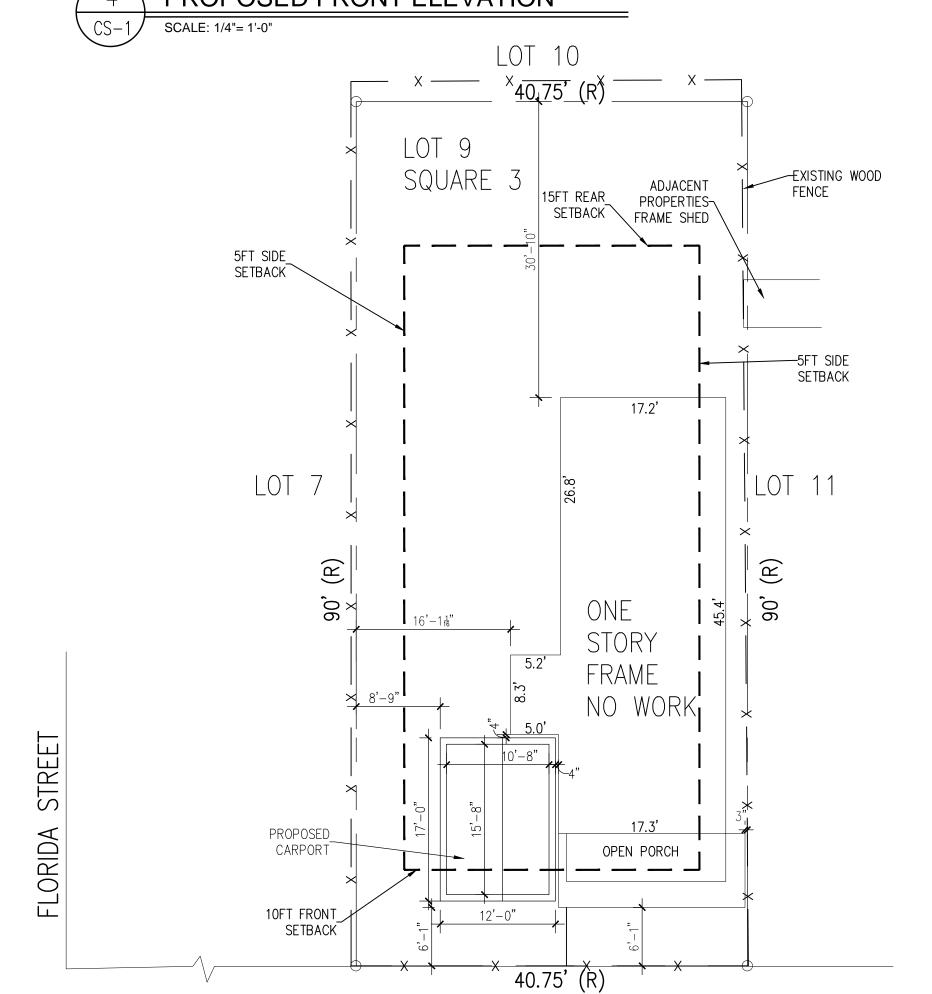


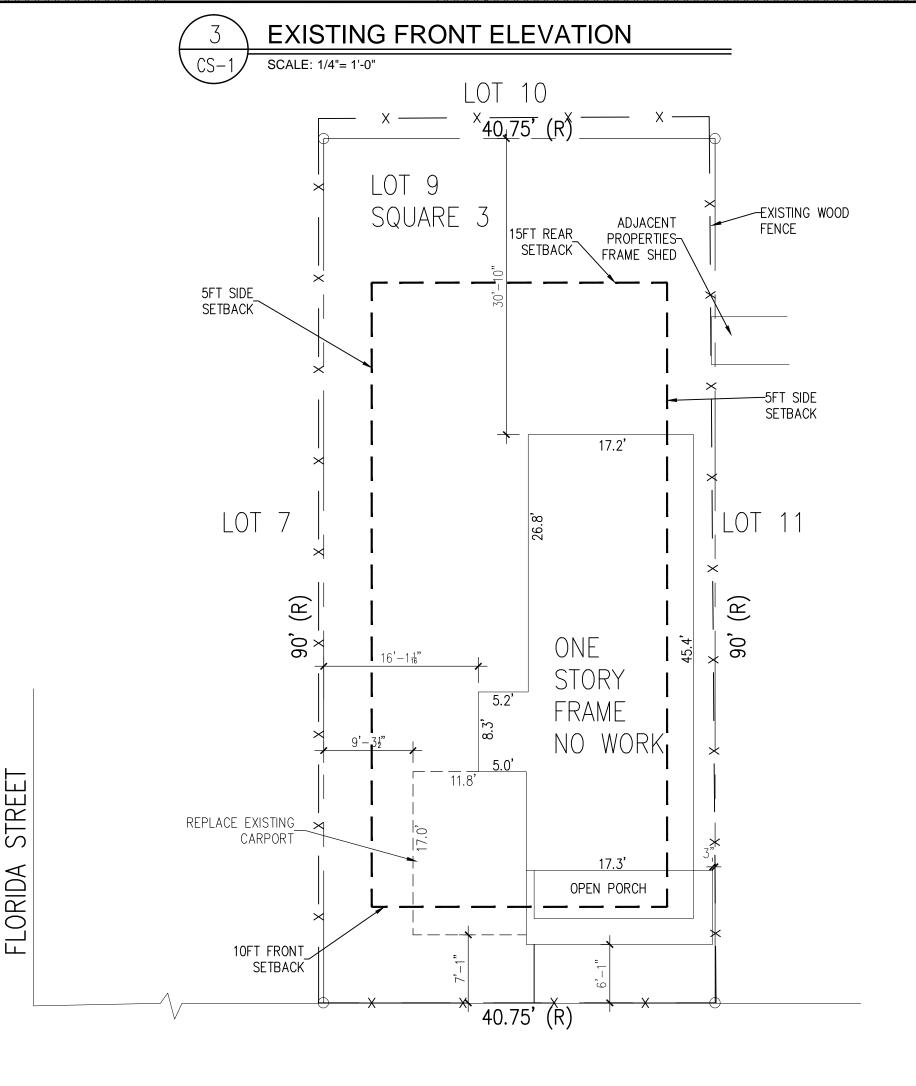
1421 CATHERINE STREET KEY WEST, FLORIDA 33040

	PROPO	SED	EXIST	ING	REQUIRED	VARIANCE REQUESTED
RE NO.	00034820-00000	)				
CARPORT SETBACKS:						
FRONT	6'-1"		6'-1"		1	NONE
STREET SIDE	N/A		N/A		7.5'	NONE
SIDE	3"		3" 30'-10"		1' 15'	NONE NONE
REAR	30'-10"					
LOT SIZE	NO CHANGE		3,667.5 SQ. FT.		4000 SQ.FT.	NONE
BUILDING COVERAGE	1,176 SQ. FT.	32%	1,176 SQ. FT.	32%	40% MAX	NONE
FLOOR AREA	826.1 SQ. FT.	0.22	826.1 SQ. FT.	0.22	1.0	NONE
BUILDING HEIGHT		•			30' MAX	NONE
IMPERVIOUS AREA	1,176 SQ. FT.	32%	1,176 SQ. FT.	32%	60% MAX	NONE
OPEN SPACE	2,434 SQ. FT.	66%	2,434 SQ. FT.	66%	35% MIN	NONE



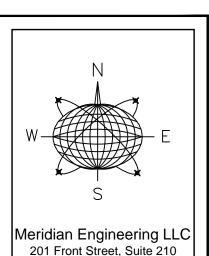














Key West, Florida 33040 AUTHORIZATION #29401 ph:305-293-3263 fax:293-4899

NOT VALID FOR CONSTRUCTION UNLESS SIGNED AND SEALED IN THIS BLOCK RICHARD J. MILELLI PE #58315



Checked By: Project No. AS NOTED AutoCad File No.



**COVER SHEET** AND SITE PLANS



PROPOSED SIDE ELEVATION

SCALE: 1/4"= 1'-0"




EXISTING SIDE ELEVATION


SCALE: 1/4"= 1'-0"

Meridian Engineering LLC 201 Front Street, Suite 210 Key West, Florida 33040 AUTHORIZATION #29401 ph:305-293-3263 fax:293-4899

NOT VALID FOR CONSTRUCTION UNLESS SIGNED AND SEALED IN THIS BLOCK RICHARD J. MILELLI



Drawn By: Checked By: RJM Project No. Scale: AS NOTED AutoCad File No.



**EXISTING AND** PROPOSED SIDE ELEVATION

Sheet Number: A-1

Date: MAY 31, 2016

The Historic Architectural Review Commission will hold a public hearing <u>at 5:30 p.m., June 28, 2016 at Old City</u> <u>Hall, 510 Greene Street</u>, Key West, Florida. The purpose of the hearing will be to consider a request for:

# REPLACE EXISTING CARPORT. DEMOLITION OF CARPORT.

# FOR- #1421 CATHERINE STREET

**Applicant – Meridian Engineering** 

**Application #H16-03-0042** 

If you wish to see the application or have any questions, you may visit the Planning Department during regular office hours at 3140 Flagler Avenue, call 305-809-3975 or visit our website at <a href="https://www.cityofkeywest-fl.gov">www.cityofkeywest-fl.gov</a>.

THIS NOTICE CAN NOT BE REMOVED FROM THE SITE UNTIL HARC FINAL DETERMINATION

**ADA ASSISTANCE:** It is the policy of the City of Key West to comply with all requirements of the Americans with Disabilities Act (ADA). Please call the TTY number at 800-955-8771 or 800-955-8770 (Voice) or the ADA Coordinator at 305-809-3731 at least five business days in advance for sign language interpreters, assistive listening devices, or materials in accessible format.



# PROPERTY APPRAISER INFORMATION



Key West (305) 292-3420 Marathon (305) 289-2550 Plantation Key (305) 852-7130

# **Property Record Card -**

Maps are now launching the new map application version.

Alternate Key: 1035700 Parcel ID: 00034820-000000

# **Ownership Details**

### **Mailing Address:**

DONNELLY BRENDA J 1421 CATHERINE ST KEY WEST, FL 33040-3419

# **Property Details**

PC Code: 01 - SINGLE FAMILY

Millage Group: 10KW Affordable Housing: No  $\begin{array}{c} \textbf{Section-Township-} \\ \textbf{Range:} \end{array} 05\text{-}68\text{-}25$ 

Property Location: 1421 CATHERINE ST KEY WEST

Legal Description: KW KNIGHTS SUB PB 1-27 LOT 9 SQR 3 TR 14 OR311-556-557 OR528-299D/C OR1670-304/305(ORDER)

OR1706-2180/82 OR1949-2096Q/C(LG)

# Click Map Image to open interactive viewer



1 of 5 6/23/2016 12:20 PM



# **Exemptions**

Exemption	Amount
44 - ADDL HOMESTEAD	25,000.00
39 - 25000 HOMESTEAD	25,000.00

# **Land Details**

Land Use Code	Frontage	Depth	Land Area
010D - RESIDENTIAL DRY	41	92	3,739.00 SF

# **Building Summary**

Number of Buildings: 1 Number of Commercial Buildings: 0

Total Living Area: 782 Year Built: 1938

# **Building 1 Details**

Building Type R1<br/>Effective Age 21Condition A<br/>Perimeter 126Quality Grade 450Year Built 1938Special Arch 0Depreciation % 28

Functional Obs 0 Economic Obs 0

Inclusions: R1 includes 1 3-fixture bath and 1 kitchen.

Roof Type GABLE/HIP Roof Cover METAL Foundation WD CONC PADS
Heat 1 NONE Heat 2 NONE Bedrooms 2

Heat Src 1 NONE Heat Src 2 NONE

Extra Features:

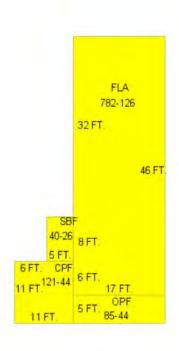
 2 Fix Bath
 0
 Vacuum
 0

 3 Fix Bath
 0
 Garbage Disposal
 0

 4 Fix Bath
 0
 Compactor
 0

2 of 5





### Sections:

Nbr	Туре	Ext Wall	# Stories	Year Built	Attic	A/C	Basement %	Finished Basement %	Area
1	<u>FLA</u>	12:ABOVE AVERAGE WOOD	1	1989	N	Υ	0.00	0.00	782
2	<u>OPF</u>		1	1989	N	N	0.00	0.00	85
3	CPF		1	1989	N	N	0.00	0.00	121
4	SBF		1	1989	N	N	0.00	0.00	40

# **Misc Improvement Details**

Nbr	Туре	# Units	Length	Width	Year Built	Roll Year	Grade	Life
1	WD2:WOOD DECK	280 SF	14	20	1986	1987	2	40
2	PT3:PATIO	44 SF	0	0	1954	1955	2	50
4	FN2:FENCES	100 SF	25	4	2000	2001	2	30

# **Appraiser Notes**

# **Building Permits**

Bldg Number	Date	Date	Amount Description	Notes

3 of 5

		Issued	Completed			
	06-0243	01/23/2006	07/07/2006	5,000	Residential	HURRICANE REPAIRS INSTALL /8 PLYWOOD & INSUILATION FOR NEW ROOF
	06-0214	01/23/2006	07/07/2006	10,000	Residential	HURRICANE REPAIRS RE4PLACE DAMAGED ROOF WITH V-CRIMP
	B933256	11/01/1993	10/01/1994	300		REPAIRS
	9601984	05/01/1996	08/01/1996	10,500		RENOVATIONS
	9602078	05/01/1996	08/01/1996	1,700		ROOF
1	0102283	06/13/2001	10/15/2001	1,000	Residential	UPGRADE ELECTRICAL SERVIC
	06-4299	07/17/2006	09/28/2006	2,300		ATF-2.5 TON SPLIT SYSTEM
	06-3981	06/30/2006	09/28/2006	900		ELECTRIC FOR A/C
				_		<u> </u>

# **Parcel Value History**

Certified Roll Values.

# View Taxes for this Parcel.

Roll Year	Total Bldg Value	Total Misc Improvement Value	Total Land Value	Total Just (Market) Value	Total Assessed Value	School Exempt Value	School Taxable Value
2015	86,032	1,961	297,459	385,452	271,402	25,000	246,402
2014	93,644	1,797	222,626	318,067	269,248	25,000	244,248
2013	94,759	1,807	329,032	425,598	265,269	25,000	240,269
2012	96,989	1,818	299,120	397,927	260,835	25,000	235,835
2011	96,989	1,832	194,428	293,249	253,238	25,000	228,238
2010	98,760	2,111	148,625	249,496	249,496	25,000	224,496
2009	109,761	2,215	297,251	409,227	263,495	25,000	238,495
2008	105,086	2,358	403,812	511,256	263,232	25,000	238,232
2007	129,435	2,461	598,240	730,136	255,565	25,000	230,565
2006	247,824	2,310	355,205	605,339	189,036	25,000	164,036
2005	232,404	2,403	299,120	533,927	242,070	25,000	217,070
2004	154,200	2,532	205,645	362,377	235,019	25,000	210,019
2003	143,920	2,625	89,736	236,281	230,637	25,000	205,637
2002	132,837	2,754	84,128	219,719	219,719	25,000	194,719
2001	130,831	2,507	84,128	217,466	217,466	0	217,466
2000	130,831	2,168	56,085	189,084	101,789	25,500	76,289
1999	127,913	2,178	56,085	186,175	99,113	25,500	73,613
1998	113,196	1,724	56,085	171,005	97,553	25,500	72,053
1997	99,047	1,547	48,607	149,201	95,923	25,500	70,423
1996	47,668	1,180	48,607	97,455	93,130	25,500	67,630
1995	43,431	1,102	48,607	93,140	90,859	25,500	65,359
1994	38,841	1,023	48,607	88,471	88,471	25,500	62,971
1993	38,947	1,047	48,607	88,601	88,601	25,500	63,101
1992	38,947	1,085	48,607	88,638	88,638	25,500	63,138
1991	38,947	1,109	48,607	88,662	88,662	25,500	63,162
1990	33,618	1,146	38,325	73,089	73,089	25,500	47,589

4 of 5 6/23/2016 12:20 PM

1989	23,720	0	37,390	61,110	61,110	25,500	35,610
1988	17,905	0	30,847	48,752	48,752	25,500	23,252
1987	17,684	0	23,369	41,053	41,053	25,500	15,553
1986	17,780	0	22,434	40,214	40,214	25,500	14,714
1985	17,247	0	13,579	30,826	30,826	25,500	5,326
1984	16,135	0	13,579	29,714	29,714	25,500	4,214
1983	16,154	0	13,579	29,733	29,733	25,500	4,233
1982	16,464	0	11,769	28,233	28,233	25,500	2,733
	•	·			·	•	

# **Parcel Sales History**

NOTE: Sales do not generally show up in our computer system until about two to three months after the date of sale. If a recent sale does not show up in this list, please allow more time for the sale record to be processed. Thank you for your patience and understanding.

Sale Date Official Records Book/Page		Price	Instrument	Qualification	
6/22/2001	1706 / 2180	259,000	WD	<u>Q</u>	

This page has been visited 152,168 times.

Monroe County Property Appraiser Scott P. Russell, CFA P.O. Box 1176 Key West, FL 33041-1176

5 of 5