

Staff Report for Item 7

То:	Chairman Bryan Green and Historic Architectural Review Commission Members
From:	Kelly Perkins, MHP HARC Assistant Planner
Meeting Date:	June 28, 2016
Applicant:	Artibus Design
Application Number:	H16-03-0039
Address:	#1212 Margaret Street

Description of Work:

New one-story side addition and site improvements.

Site Facts:

The house at 1212 Margaret Street is a contributing resource that was constructed in 1943 according to the survey. The house first appears on the 1948 Sanborn map as a one-story house with a front porch that spans the width of the building. A photograph dated c.1965 shows that the front porch has been enclosed, and small overhang was constructed over the new front door. The house today still has an enclosed front porch, but the front overhang has increased in size. A carport has been constructed on the side of the main house.

This house came to HARC in February of this year for a similar project of enclosing the carport to create a side addition and adding dormers to the main house. That project was postponed by the Commission and eventually withdrawn by the applicant.

Guidelines Cited in Review:

Secretary of the Interior's Standards for Rehabilitation (pages 16-17), specifically Standards 1, 9, and 10.

Secretary of the Interior's Guidelines for Rehabilitating Historic Buildings, specifically New Additions to Historic Buildings recommended placing and location, page 39.

Additions and Alterations/New Construction (pages 36-38a), specifically guidelines for additions and alterations and guideline 4 of new construction (pages 38-38a).

Staff Analysis

The Certificate of Appropriateness in review proposes a new side addition that will almost span more than half of the length of the structure. Only the front side windows of the contributing structure will be visible. The new addition's height will be 13 feet, 6 inches and will meet the contributing building below its current eave line. The new addition will have hardiboard siding and trim, v-crimp roofing material, and will reuse the windows that were on the side of the contributing building.

Site work includes adding new concrete pavers to the front of the house for a driveway and walkway, as well as a new perimeter fences.

Consistency with Cited Guidelines

1. The proposed addition is attached to a highly visible location next to the contributing house. The addition will disguise character-defining features (almost the entire wall of a contributing house) and will alter the balance and symmetry of the structure, which is against the guidelines 5 and 6 of additions and alterations. While there currently is a carport attached to the house in a similar location, the carport has transparency and is not one solid void. The guidelines and the Secretary of the Interior's Guidelines for Rehabilitation are clear that additions should be attached to less publicly visible secondary elevations, and there is more than enough room on the lot to locate the addition behind the contributing structure, where it would not be as publicly visible and would not obscure character defining features.

It is staff's opinion that the proposed side addition's mass and scale is in keeping with the historic house. However, the location of the addition will *not* be on a less publicly visible, secondary elevation, and therefore will alter the balance and symmetry of the contributing structure. Locating the addition to the rear of the house would make the design consistent with the guidelines for additions and alterations and the Secretary of the Interior's Guidelines.

APPLICATION

COMBINATION APPLICATION: FLOODPLAIN, CONSTRUCTION AND HARC

\$50.00 APPLICATION	FEE	NON-REFUNDABLE
---------------------	-----	----------------

3140 FLA KEY WEST	f Key West Gler avenue 7, florida 33040 5.809.3956	FLOOD ZONE PAN	3-00031		INITIAL & DATE REVISION # IMPROVEMENT%
ADDRESS OF PROPOSED PROJECT:	1212 MARI	SARET ST.	. KW 330	240	# OF UNITS
RE # OR ALTERNATE KEY:	1030341		1000 000	40	
NAME ON DEED:	SULAK PE	TR	PHONE NUM	BER 305-92	31.000
OWNER'S MAILING ADDRESS:	1212 MARGAI	RET ST, EU	LIMAIL		CTION@ ADL.
CONTRACTOR COMPANY NAME:	OUNER		PHONE NUME	ER 305 - 92	2 / 10-
CONTRACTOR'S CONTACT PERSON:	PETER SH	LAN P	EMAIL	303 -76	54490
ARCHITECT / ENGINEER'S NAME:	ARTIBUS DES		PHONE NUMB	ER 305-30	CTION @ AOL.C
ARCHITECT / ENGINEER'S ADDRESS:	3706 N. RODSE				Susdesign, Con
CONTRACT PRICE FOR PROJECT OR ES FLORIDA STATUTE 837.06: WHOEVER KNOWINGLY PERFORMANCE OF HIS OR HER OFFICIAL DUTY S	TIMATED TOTAL FOR MA MAKES A FALSE STATEMENT HALL BE GUILTY OF A MISDEMI	T'L., LABOR & PROF IN WRITING AND WITH TH EANOR OF THE SECOND D	IT: \$ 15 E INTENT TO MISLEAD A DEGREE PUNISHABLE PE	PUBLIC SERVANT I R SECTION 775.082	
CONTRACT PRICE FOR PROJECT OR ES FLORIDA STATUTE 837.06: WHOEVER KNOWINGLY PERFORMANCE OF HIS OR HER OFFICIAL DUTY S PROJECT TYPE: ONE OR TWO FAM CHANGE OF USE / O DEMOLITION	TIMATED TOTAL FOR MA MAKES A FALSE STATEMENT HALL BE GUILTY OF A MISDEM ILYMULTI-FAMILY DCCUPANCYADDIT SITE WORKINTERI	T'L., LABOR & PROF IN WRITING AND WITH TH EANOR OF THE SECOND D COMMERCIAL COMMERCIAL CION SIGNAGE OR EXTERIOR	IT: \$ 15 E INTENT TO MISLEAD A DEGREE PUNISHABLE PE NEW RE WITHIN FLOO AFTER-THE-F	PUBLIC SERVANT I R SECTION 775.082	
PROJECT TYPE: ONE OR TWO FAM CHANGE OF USE / C DEMOLITION DETAILED PROJECT DESCRIPTION INCLU BETAILED PROJECT DESCRIPTION INCLU BETAILED NEW Z BED I CONCRETE ELEMENT TO THE PLANS TO THE PLANS I'VE OBTAINED ALL NECESSARY APPROVALS FROM DWNER PRINT NAME: SULAK PETA DWNER SIGNATURE:	TIMATED TOTAL FOR MA MAKES A FALSE STATEMENT HALL BE GUILTY OF A MISDEMI ULYMULTI-FAMILY DCCUPANCYADDIT SITE WORKINTERI JDING QUANTITIES, SQU BATH ADDITO S ON THE FR	AT'L., LABOR & PROF IN WRITING AND WITH TH EANOR OF THE SECOND D COMMERCIAL TIONSIGNAGE OREXTERIOR ARE FOOTAGE ETC., ATO THE CIES AND OTHER PARTIES QUALIFIER SIGNATUR	IT: \$ 15 E INTENT TO MISLEAD A DEGREE PUNISHABLE PE 	PUBLIC SERVANT PUBLIC SERVANT R SECTION 775.082 MODEL D ZONE ACT TON OF TON OF NOLITION HOUSE MPLETE THE DESC	IN THE 2 OR 775.083. CARPORT, U OF ALL ACEORDIM
CONTRACT PRICE FOR PROJECT OR ES FLORIDA STATUTE 837.06: WHOEVER KNOWINGLY PERFORMANCE OF HIS OR HER OFFICIAL DUTY S PROJECT TYPE: ONE OR TWO FAM CHANGE OF USE / C DEMOLITION / DEMOLITION / DETAILED PROJECT DESCRIPTION INCLU BLILD NEW 2 BED I CONCRETE ELEMENTS	TIMATED TOTAL FOR MA MAKES A FALSE STATEMENT HALL BE GUILTY OF A MISDEMI ULYMULTI-FAMILY DCCUPANCYADDIT SITE WORKINTERI JDING QUANTITIES, SQU/ BATH ADDITIO S ON THE FR MASSOCIATIONS, GOV'T AGEN	AT'L., LABOR & PROF IN WRITING AND WITH TH EANOR OF THE SECOND D COMMERCIAL TIONSIGNAGE ORSIGNAGE ORSIGNAGE ORSIGNAGE ORSIGNAGE ORSIGNATUR ARE FOOTAGE ETC., A TO THE CONT AND SI CIES AND OTHER PARTIES QUALIFIER SIGNATUR Notary Signature as to g STATE OF FLORIDA; C	IT: \$ 15 E INTENT TO MISLEAD A DEGREE PUNISHABLE PE 	PUBLIC SERVANT PUBLIC SERVANT R SECTION 775.082 MODEL D ZONE ACT TON OF TOLITION HOUSE MPLETE THE DESC ETER VORN TO AND SCRI	IN THE 2 OR 775.083. CAR PORT, D OF A-LL ACCORDING

1

PART B: SUPPLEMENTARY PROJECT DETAILS TO AVOID DELAYS / CALL-BACKS

PROPERTY	STRUCTURES AFFECTED BY PROJECT:MAIN STRUCTUREACCESSORY STRUCTURESITE
	ACCESSORY STRUCTURES: CARPORT CECK FENCE OUTBUILDING / SHED
	FENCE STRUCTURES:4 FT6 FT. SOLID6 FT. / TOP 2 FT. 50% OPEN
	POOLS:INGROUNDABOVE GROUNDSPA / HOT TUBPRIVATEPUBLIC PUBLIC POOLS REQUIRE BD. OF HEALTH LICENSE APPLICATION AT TIME OF CITY APPLICATION. PUBLIC POOLS REQUIRE BD. OF HEALTH LICENSE PRIOR TO RECEIVING THE CITY CERTIFICATE OF OCCUPANCY. ROOFING:NEWROOF-OVERTEAR-OFFREPAIRAWNING
	✓ 5 V METALASPLT. SHGLSMETAL SHGLSBLT. UPTPOOTHER FLORIDA ACCESSIBILITY CODE:20% OF PROJECT FUNDS INVESTED IN ACCESSIBILITY FEATURES. SIGNAGE:# OF SINGLE FACE# OF DOUBLE FACEREPLACE SKIN ONLYBOULEVARD ZONE POLEWALLPROJECTINGAWNINGHANGINGWINDOW SQ. FT. OF EACH SIGN FACE:

SUBCONTRACTORS / SPECIALTY CONTRACTORS SUPPLEMENTARY INFORMATION:

 MECHANICAL: <u>U</u>DUCTWORK <u>COMMERCIAL EXH. HOOD</u> INTAKE / EXH. FANS <u>LPG TANKS</u> A / C: <u>COMPLETE SYSTEM</u> AIR HANDLER <u>CONDENSER</u> <u>MINI-SPLIT</u>
 ELECTRICAL: <u>V</u>LIGHTING <u>RECEPTACLES</u> HOOK-UP EQUIPMENT <u>LOW VOLTAGE</u> SERVICE: <u>OVERHEAD</u> <u>UNDERGROUND</u> <u>1 PHASE</u> <u>3 PHASE</u> <u>AMPS</u>
 PLUMBING: <u>ONE SEWER LATERAL PER BLDG</u>. <u>INGROUND GREASE INTCPTRS</u> <u>LPG TANKS</u> RESTROOMS: <u>MEN'S</u> <u>WOMEN'S</u> <u>V</u>UNISEX <u>ACCESSIBLE</u>

PART C: HARC APPLICATION FOR A CERTIFICATE OF APPROPRIATENESS

APPLICATION FEES: PAINTING SINGLE FAMILY: \$10 STAFF APPROVAL: \$50 COMMISSION REVIEW \$100 PLEASE ATTACH APPROPRIATE VARIANCES / RESOLUTIONS FROM HARC, PLANNING BOARD OR TREE COMMISSION. ATTENTION: NO BUILDING PERMITS WILL BE ISSUED PRIOR TO HARC APPROVAL.

PLEASE SEND ELECTRONIC SUBMISSIONS TO: <u>harc@cityofkeywest-fl.gov</u> INDICATE TYPE OF CERTIFICATE. OF APPROPRIATENESS: ____GENERAL ___DEMOLITION ___SIGN ___PAINTING ___OTHER

ADDITIONAL INFORMATION:

RCHITECTURAL FEATURES TO BE ALTERED:	ORIGINAL MATERIAL:	RODUCT SAMPLES, TECHNICAL DATA
DEHOLITION OF CARPORT,	BUILD NEW 2BED 13	ATH ADDITION TO THE
HOUSE DEMOLITION OF	ALL CONCRETE ON TH	E FRONT AND SIDE OF
THE HOUSE ACCORDING		

DEMOLITION: PLEASE FILL OUT THE HARC APPENDIX FOR PROPOSED DEMOLITION.

DEMOLITION OF HISTORIC STRUCTURES IS NOT ENCOURAGED BY THE HISTORIC ARCHITECTURAL REVIEW COMMISSION.

SIGNAGE: (SEE PART B) ____ BUSINESS SIGN ___ BRAND SIGN ___ OTHER: ___

BUSINESS LICENSE #

IF FAÇADE MOUNTED, SQ. FT. OF FAÇADE

· · · · · · · · · · · · · · · · · · ·	SIGN SPECIFICATIONS		
SIGN COPY:	PROPOSED MATERIALS:	SIGNS WITH ILLUMINATION;	
		TYPE OF LTG .:	-
		LTG. LINEAL FTG.;	
MAX. HGT. OF FONTS:		COLOR AND TOTAL LUMENS:	
IF USING LIGHT FIXTURES PLEASE INDICATE HOW MANY:	INCLUDE SPEC. SHEET WITH LOC	ATIONS AND COLORS.	

OFFICIAL USE ONLY: APPROVEDNOT APPROVED HARC MEETING DATE:	HARC STAFF OR COMMISSION REVIEW DEFERRED FOR FUTURE CONSIDERATION	TABLED FOR ADD'L. INFO. HARC MEETING DATE:
REASONS OR CONDITIONS:		
STAFF REVIEW COMMENTS:		
HARC PLANNER SIGNATURE AND DATE:	HARC CHAIRPERSON SIGNATU	RE AND DATE:

PART D: STATE OF FLORIDA OFFICIAL NOTIFICATIONS AND WARNINGS

FLORIDA STATUTE 713.135: WARNING TO OWNER: YOUR FAILURE TO RECORD A 'NOTICE OF COMMENCEMENT' MAY RESULT IN YOUR PAYING TWICE FOR IMPROVEMENTS TO YOUR PROPERTY. A NOTICE OF COMMENCEMENT MUST BE RECORDED WITH THE COUNTY RECORDER AND A COPY POSTED ON THE JOB SITE BEFORE THE FIRST INSPECTION. IF YOU INTEND TO OBTAIN FINANCING CONSULT WITH YOUR LENDER OR AN ATTORNEY BEFORE RECORDING A NOTICE.

FLORIDA STATUTE 469: ABESTOS ABATEMENT. AS OWNER / CONTRACTOR / AGENT OF RECORD FOR THE CONSTRUCTION APPLIED FOR IN THIS APPLICATION, I AGREE THAT I WILL COMPLY WITH THE PROVISIONS F. S. 469.003 AND TO NOTIFY THE FLORIDA D. E. P. OF MY INTENT TO DEMOLISH / REMOVE ASBESTOS. IN ADDITION TO THE REQUIREMENTS OF THIS PERMIT APPLICATION, THERE MAY BE DEED RESTRICTIONS AND / OR ADDITIONAL RESTRICTIONS APPLICABLE TO THIS

PROPERTY THAT MAY BE FOUND IN THE PUBLIC RECORDS OF MONROE COUNTY AND THERE MAY BE ADDITIONAL PERMITS REQUIRED FROM OTHER GOVERNMENT ENTITIES SUCH AS AQUADUCT ATHORITY, FLORIDA DEP OR OTHER STATE AGENCIES; ARMY CORPS OF ENGINEERS OR OTHER FEDERAL AGENCIES.

FEDERAL LAW REQUIRES LEAD PAINT ABATEMENT PER THE STANDARDS OF THE USDEP ON STRUCTURES BUILT PRIOR TO 1978.

OFFICIAL USE ONLY B	Y PLANS EXAMINER OR CHIEF BI	CBO OR PL. EXAM. APPROVAL:		
HARC FEES:	BLDG. FEES:	FIRE MARSHAL FEE:	IMPACT FEES:	DATE:
0		at the second		

CITY OF KEY WEST CERTIFICATE OF APPROPRIATENESS APENDIX FOR DEMOLITIONS APPLICATION NUMBER H-____

1212 Margaret

This document applies only to those properties located within the City of Key West Historic Zoning Districts, properties outside the historic zoning districts which are listed as contributing in the Historic Architectural Survey and or properties listed in the National Register of Historic Places.

Applications must meet or exceed the requirements outlined by the Secretary of the Interior's Standards for Rehabilitation and Guidelines for Rehabilitation and the Key West's Historic Architectural Guidelines. Once submitted, the application shall be reviewed by staff for completeness and scheduled for presentation to the Historic Architectural Review Commission for the next available meeting, unless the demolition request is for a *bona fide* Code Compliance case, in which case staff may review and approve the demolition request. The applicant must be present at this meeting. <u>Any person that makes changes to an approved Certificate of Appropriateness must submit a new application with such modifications.</u>

The filing of this application does not ensure approval as submitted. Applications that do not possess the required submittals or documentation will be considered incomplete and will not be reviewed for approval.

CRITERIA FOR DEMOLITIONS

Before any Certificate of Appropriateness may be issued for a demolition request, the Historic Architectural Review Commission must find that the following requirements are met (please review and comment on each criterion that applies);

- (1) If the subject of the application is a contributing or historic building or structure, then it should not be demolished unless its condition is irrevocably compromised by extreme deterioration or it does not meet any of the following criteria:
 - (a) The existing condition of the building or structure is irrevocably compromised by extreme deterioration.

Requesting the removal of non-historic carport .

OR THAT THE BUILDING OR STRUCTURE;

(a) Embodies no distinctive characteristics of a type, period, or method of construction of aesthetic or historic significance in the city and is not a significant and distinguishable building entity whose components may lack individual distinction.

The carport embodies none of the characteristics as outlined above.

(b) Is not specifically associated with events that have made a significant contribution to local, state, or national history.

The carport is not specifically associated with events that have made a significant contribution to local, state or national history.

(c) Has no significant character, interest, or value as part of the development, heritage, or cultural characteristics of the city, state or nation, and is not associated with the life of a person significant in the past.

The carport has no significant characteristics as outlined above.

(d) Is not the site of a historic event with a significant effect upon society. No historical events of significance have occurred at the site.

(e) Does not exemplify the cultural, political, economic, social, or historic heritage of the city. The carport does not exemplify any of the above.

(f) Does not portray the environment in an era of history characterized by a distinctive architectural style.

The carport does not portray any of the characteristics outlined above.

(g) If a part of or related to a square, park, or other distinctive area, nevertheless should not be developed or preserved according to a plan based on the area's historic, cultural, natural, or architectural motif.

The carport is not part of or related to any of the items outlined above.

(h) Does not have a unique location or singular physical characteristic which represents an established and familiar visual feature of its neighborhood or of the city, and does not exemplify the best remaining architectural type in a neighborhood.

The carport does not have a unique location or physical characteristics as outlined above, and does not exemplify the best remaining architectural type in the neighborhood.

 (i) Has not yielded, and is not likely to yield, information important in history. Has not, and will not.

CITY OF KEY WEST CERTIFICATE OF APPROPRIATENESS APENDIX FOR DEMOLITIONS APPLICATION NUMBER H-___-



(2) For a contributing historic or noncontributing building or structure, a complete construction plan for the site is approved by the Historic Architectural Review Commission.

(a) A complete construction plan for the site is included in this application

х	Yes	Number of pages and date on plans	05/31/16, 12 pages
	No	Reason	

The following criteria will also be reviewed by the Historic Architectural Review Commission for proposed demolitions. The Commission shall not issue a Certificate of Appropriateness that would result in the following conditions (please review and comment on each criterion that applies);

> (1) Removing buildings or structures that are important in defining the overall historic character of a district or neighborhood so that the character is diminished.

The demolition of the non-historic carport will not diminish the neighborhood character.

(2) Removing historic buildings or structures and thus destroying the historic relationship between buildings or structures and open space; and

None of the above will be destroyed.

AND

(3) Removing an historic building or structure in a complex; or removing a building facade; or removing a significant later addition that is important in defining the historic character of a site or the surrounding district or neighborhood.

Removal of the carport will actually expose the historic character of the house.

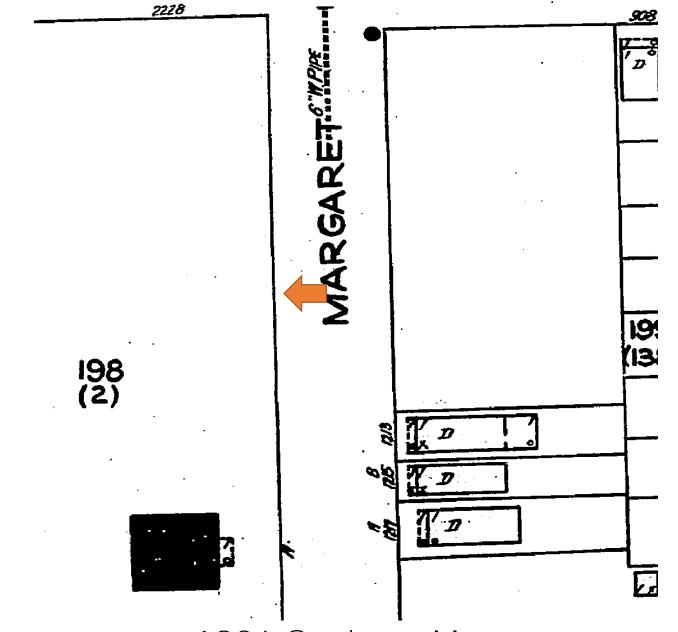
(4) Removing buildings or structures that would otherwise qualify as contributing. None of the above will be removed.

3 Page-HARC DEMO

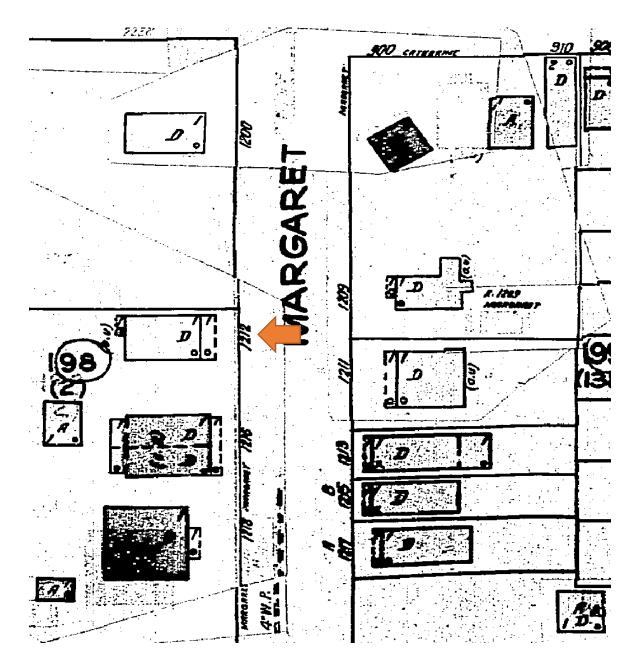
Nothing in this application is intended to alter the authority of the Building Official to condemn for demolition dangerous buildings, as provided in Section 102-218 of the Land Development Regulations and Chapter 14 of the Code of Ordinances.

I hereby certify I am the owner of record and that the work shall conform to all applicable laws of this jurisdiction. By receiving a Certificate of Appropriateness, I realize that this project will require a Building Permit, approval PRIOR to proceeding with the work outlined above and that there will be a final inspection required under this application. I also understand that any changes to an approved Certificate of Appropriateness must be submitted for review. 6/7/2016 DATE AND PRINT NAME: SULAK PETER PROPERTY OWNER S SIGNATURE **OFFICE USE ONLY BUILDING DESCRIPTION:** Contributing Year built Style Listed in the NRHP Year Not listed Year built Comments Staff Comments Reviewed by Staff on Notice of hearing posted First reading meeting date Second Reading meeting date TWO YEAR EXPIRATION DATE

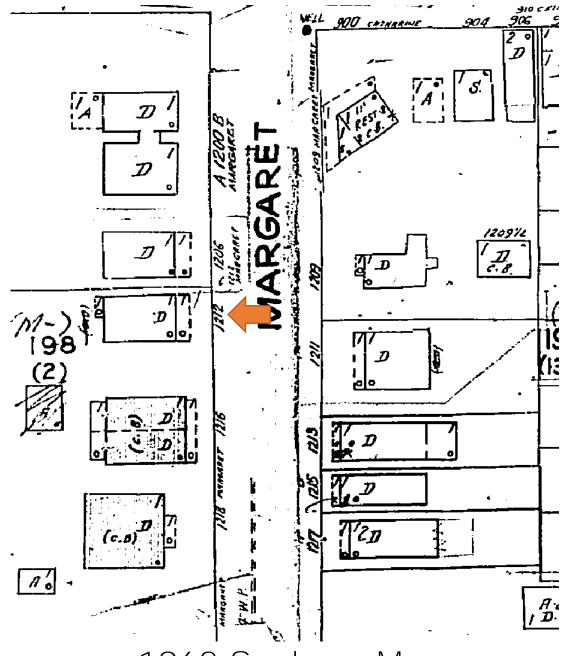
SANBORN MAPS



1926 Sanborn Map



1948 Sanborn Map



1962 Sanborn Map

PROJECT PHOTOS

EXISTING CONDITIONS



FIGURE 1



FIGURE 2



FIGURE 3 WINDOW TO BE SAVED & SECOND WINDOW EXPOSED



FIGURE 4

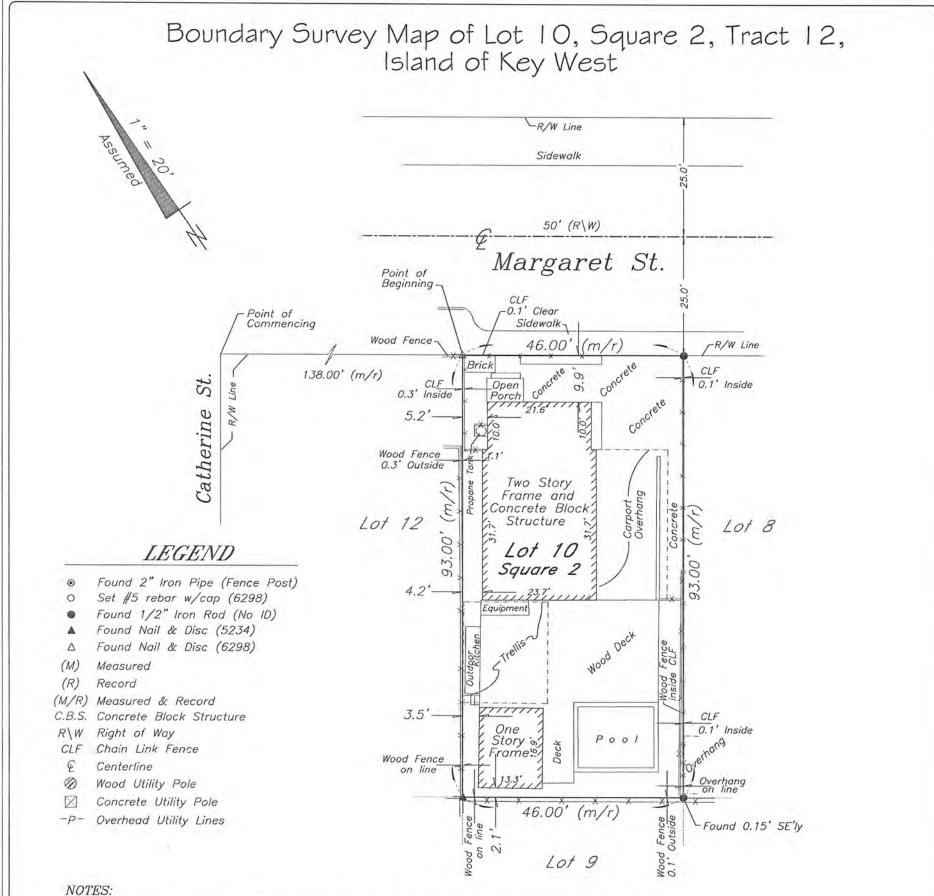


FIGURE 5





SURVEY



1. The legal description shown hereon was furnished by the client or their agent.

- 2. Underground foundations and utilities were not located.
- 3. All angles are 90° (Measured & Record) unless otherwise noted.
- 4. Street address: 1212 Margaret Street, Key West, FL.
- 5. This survey is not valid without the signature and the original raised seal of a Florida licensed surveyor and mapper.
- 6. Lands shown hereon were not abstracted for rights-of-way, easements, ownership, or other instruments of record.
- 7. North Arrow is assumed and based on the legal description.
- 8. This survey is not assignable.
- 9. Date of field work: April 23, 2010, October 30, 2013 and November 20, 2015
- 10. Ownership of fences is undeterminable, unless otherwise noted.

BOUNDARY SURVEY OF: All that certain lot, piece or parcel, situate, lying and being in the City of Key West, County of Monroe, State of Florida, known as Lot 10, of Square 2, in Tract 12 according to the KEY WEST INVESTMENT COMPANY'S amended diagram of Part of Tract 12 duly recorded in Plat Book 1, on Page 49 of the Monroe County, Florida, records and which Lot is bounded and described as follows: viz: COMMENCING at a point on Margaret Street distant 138 feet from the corner of Catherine and Margaret Streets and running thence along said Margaret Street in a Southeasterly direction 46 feet; thence at right angles in a Southwesterly direction 93 feet; thence at right angles in a Northwesterly direction 46 feet.

BOUNDARY SURVEY FOR: Petr Sulak and Magdalena Sulak-Badon;

I HEREBY CERTIFY that this survey was made under my responsible charge and meets the Standard of Practice as set forth by the Florida Board of Professional Surveyors & Mappers in Chapter 5J-17, Florida Administrative Code, pursuant to Section 472.027, Florida Statutes.

LYNN O'FLYNN, INC. J. Lynn O Flynn, PSM Florida Reg. #6298 April 23, 2010 Updated 10/30/13 Updated 11/21/15



PROPOSED DESIGN

CONSTRUCTION PLANS FOR SULAK RESIDENCE



LOCATION MAP:

PROJECT LOCATION:

1212 MARGARET ST Key West, FL 33040

OWNER:

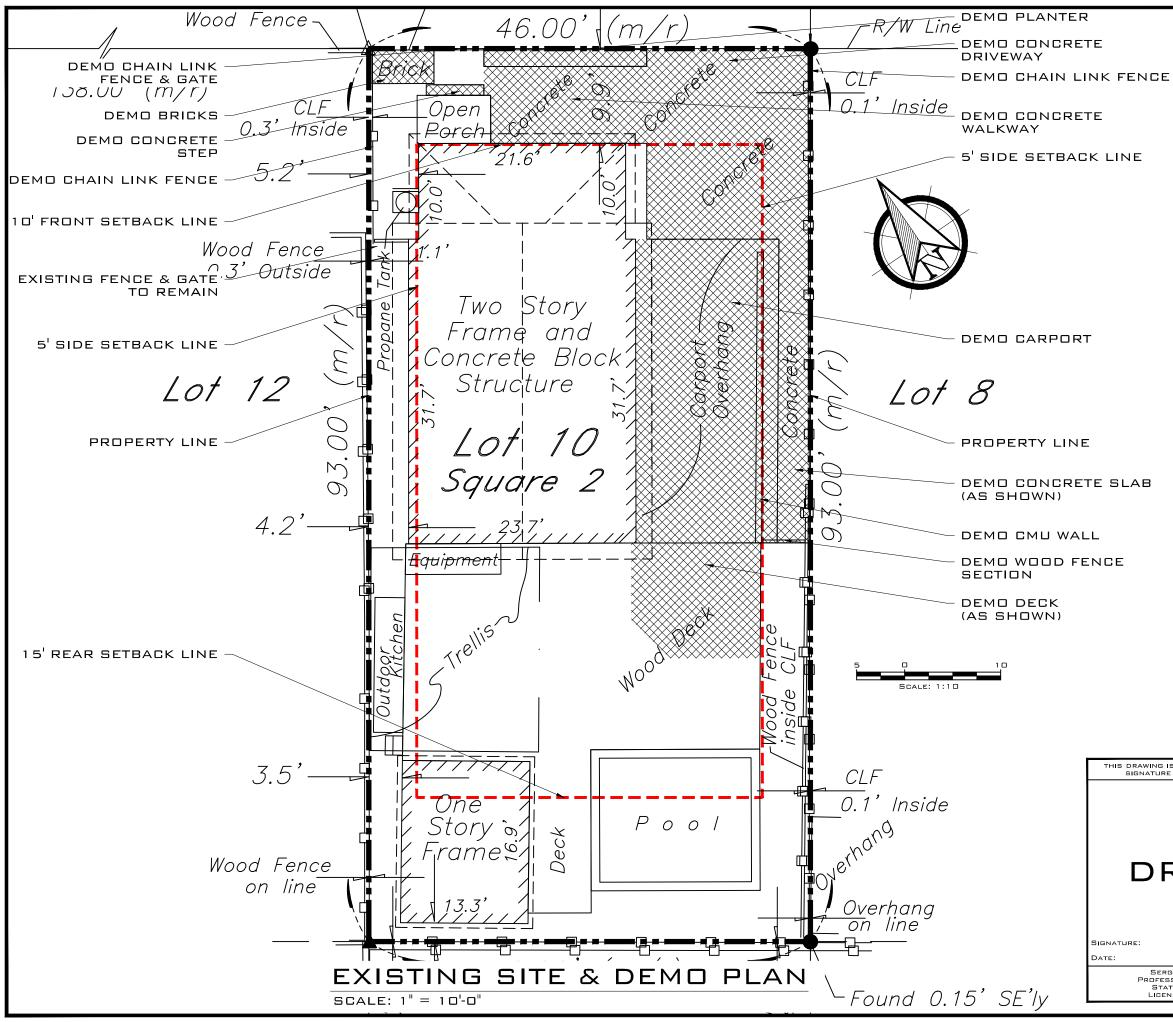
PETER SULAK 1212 MARGARET ST KEY WEST, FL. 33040

NOTE: NOT FOR CONSTRUCTION FOR HARC AND PLANNING APPROVAL ONLY

	REV: DESCRIPTION: BY: DATE: STATUS: FINAL		
	ARTIBUS DESIGN		
THIS DRAWING IS NOT VALID WITHOUT THE SIGNATURE AND DRIGINAL SEAL	ARTIBUS DESIGN 3706 N. RODSEVELT BLVD SUITE I-208 Key West, FL 33040 (305) 304-3512 www.ArtibusDesign.com CA # 30835		
DRAFT	PETER SULAK 1212 MARGARET ST KEY WEST, FL 33040 T: (305) 923-4890 PROJECT: SULAK RESIDENCE		
SNATURE:	SITE: 1212 MARGARET ST KEY WEST, FL 33040 TITLE: COVER		
ite: Serge Mashtakov Professional Engineer State of Florida License No 71480	SCALE AT 11X17: DATE: DRAWN: DHECKED: AS SHOWN 05/26/16 BDB SAM PROJECT NO: DRAWING NO: REVISION: 1605-04 G-100 1		

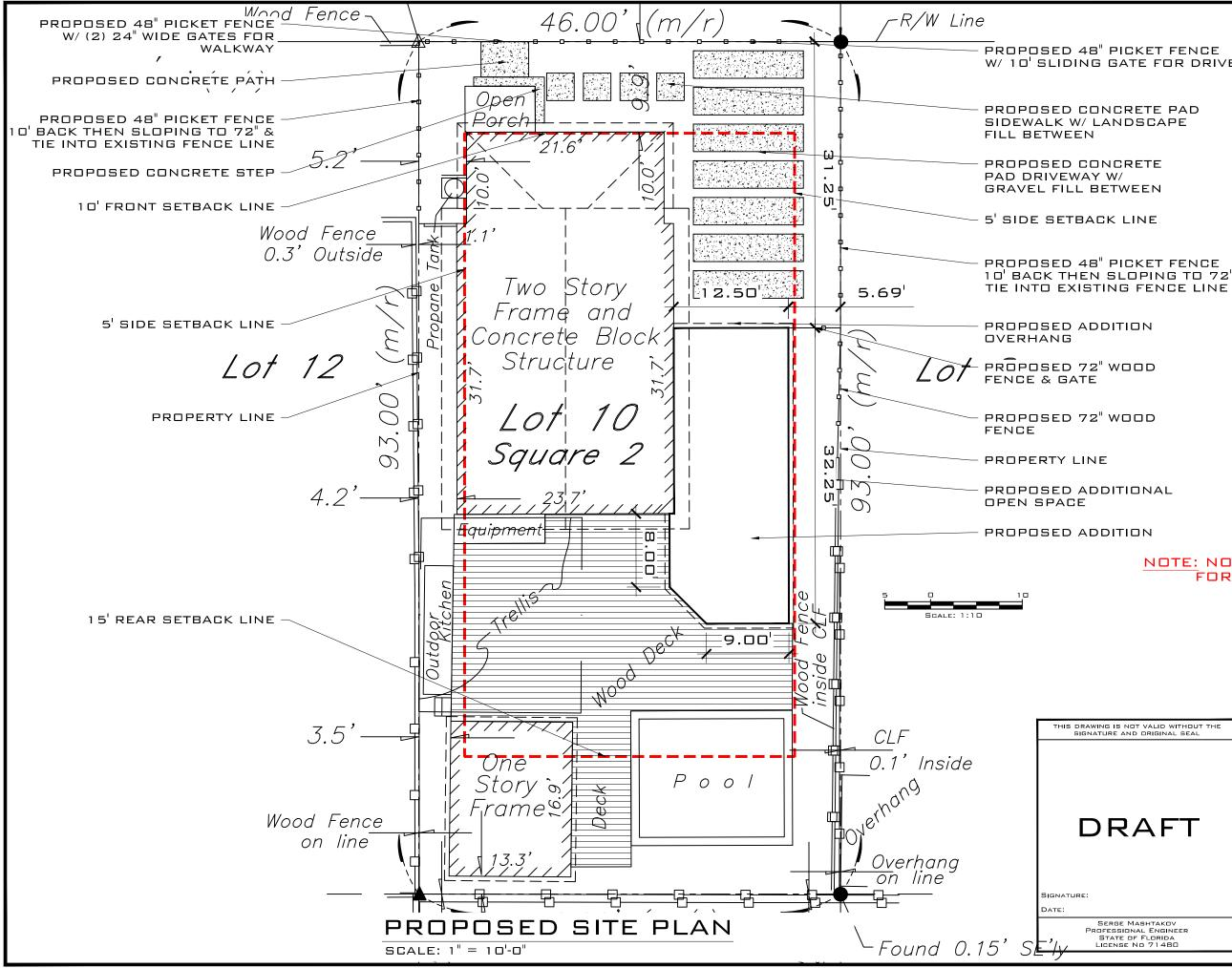
SITE DATA:		SETBACKS	
TOTAL SITE AREA:	±4,278.00 SQ.FT	FRONT: REQUIRED	10 FT
LAND USE:	HMDR	EXISTING PROPOSED	±4'-1 ±4'-1
FLOOD ZONE:	X.2%	PROPOSED	ND CI
MAXIMUM IMPERVIOUS S	SURFACE RATIO:	SIDE: REQUIRED	5 FT"
REQUIRED: EXISTING PROPOSED	60% (2,566.80 SQ.FT) 85.34% (±3,651.05 SQ.FT.) 76.32% (±3,264.93 SQ.FT.) IMPROVEMENT	EXISTING	5 F1 0'-6" 0'-6" N0 C1
MAXIMUM BUILDING COV	(ERAGE:	SIDE: REQUIRED EXISTING	5 FT ±3'-3"
REQUIRED EXISTING	40% (1,711.20 SQ.FT) 43.64% (±1,866.91 SQ.FT.)	PROPOSED	±5'-2" IMPR(
PROPOSED	43.19% (±1,847.52 SQ.FT.) IMPROVEMENT	REAR: REQUIRED	15 _. FT
OPEN SPACE MINIMUM:		EXISTING PROPOSED	±1'-1(±1'-1(
REQUIRED EXISTING	35% (1,497.30 SQ.FT) 14.66% (±0,626.95 SQ.FT.)		NO CI
PROPOSED	23.68% (±1,013.07 SQ.FT.) IMPROVEMENT	MAXIMUM HEIGHT: EXISTING PROPOSED	30 FT ±19'-8 ±19'-8

FT 				
-T" 6" (TO OUTDOO 6" (TO OUTDOO) CHANGE	R KITCHEN) R KITCHEN)			
T -3" (TO CARPORT OVERHANG) -2" (TO ADDITION OVERHANG) PROVEMENT				
FT '-10" (TO BUILDIN '-10" (TO BUILDIN) CHANGE	G) G)			
	FOR CONSTRUCTION ARC AND PLANNING APPROVAL ONLY			
	REV: DESCRIPTION: BY: DATE:			
	STATUS: FINAL			
	ARTIBUS DESIGN ENGINEERING AND PLANNING			
THIS DRAWING IS NOT VALID WITHOUT THE SIGNATURE AND ORIGINAL SEAL	ARTIBUS DESIGN 3706 N. RODSEVELT BLVD SUITE I-208 KEY WEST, FL 33040 (305) 304-3512 WWW.ARTIBUSDESIGN.COM CA # 30835			
DRAFT	CLIENT: PETER SULAK 1212 MARGARET ST KEY WEST, FL 33040 T: (305) 923-4890 PROJECT: SULAK RESIDENCE			
	SITE: 1212 MARGARET ST			
SNATURE'	KEY WEST, FL 33040			
SNATURE:	SCALE AT 11X17: DATE: DRAWN: CHEDKED:			
SERGE MASHTAKOV PROFESSIONAL ENGINEER	AS SHOWN D5/26/16 BDB SAM PROJECT ND: DRAWING ND: REVISION:			
STATE OF FLORIDA LICENSE NO 71480	1605-04 C-100 1			



NOTE: NOT FOR CONSTRUCTION FOR HARC AND PLANNING APPROVAL ONLY

	REV: DESCRIPTION: BY: DATE: STATUS: FINAL						
	ENGINEERING AND PLANNING						
THIS DRAWING IS NOT VALID WITHOUT THE SIGNATURE AND ORIGINAL SEAL	ARTIBUS DESIGN 3706 N. RODSEVELT BLVD SUITE I-208 KEY WEST, FL 33040 (305) 304-3512 www.ArtibusDesign.com CA # 30835						
DRAFT	CLIENT: PETER SULAK 1212 MARGARET ST KEY WEST, FL 33040 T: (305) 923-4890 PROJECT: SULAK RESIDENCE						
NATURE:	SITE: 1212 Margaret St Key West, FL 33040 TITLE: EXISTING SITE PLAN						
E:	SCALE AT 11x17: DATE: DRAWN: CHECKED:						
SERGE MASHTAKOV PROFESSIONAL ENGINEER STATE OF FLORIDA LICENSE NO 71480	AS SHOWN 05/26/16 BDB SAM PROJECT ND: DRAWING ND: REVISION: 1605-04 C-101 1						



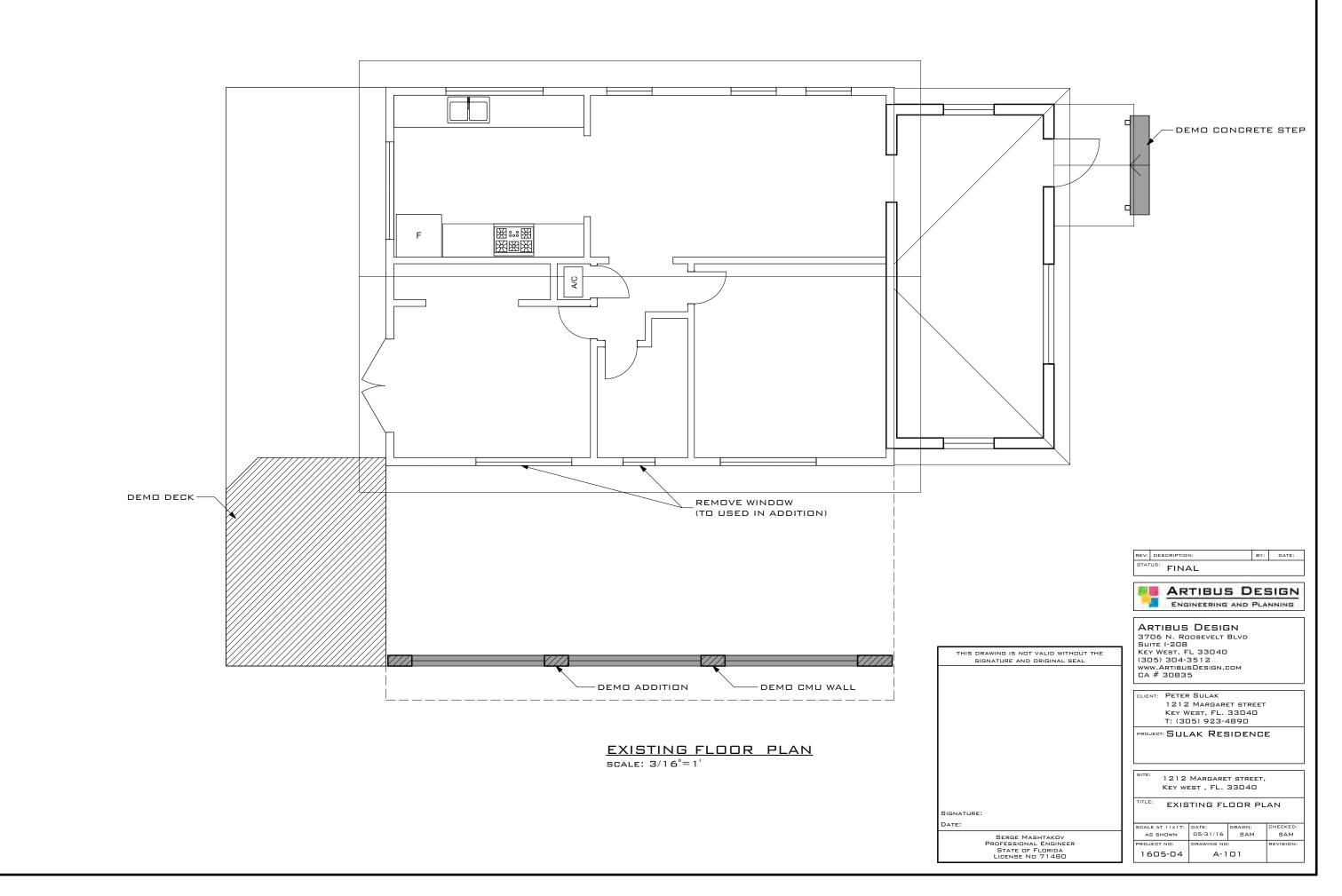
W/ 10^I SLIDING GATE FOR DRIVEWAY

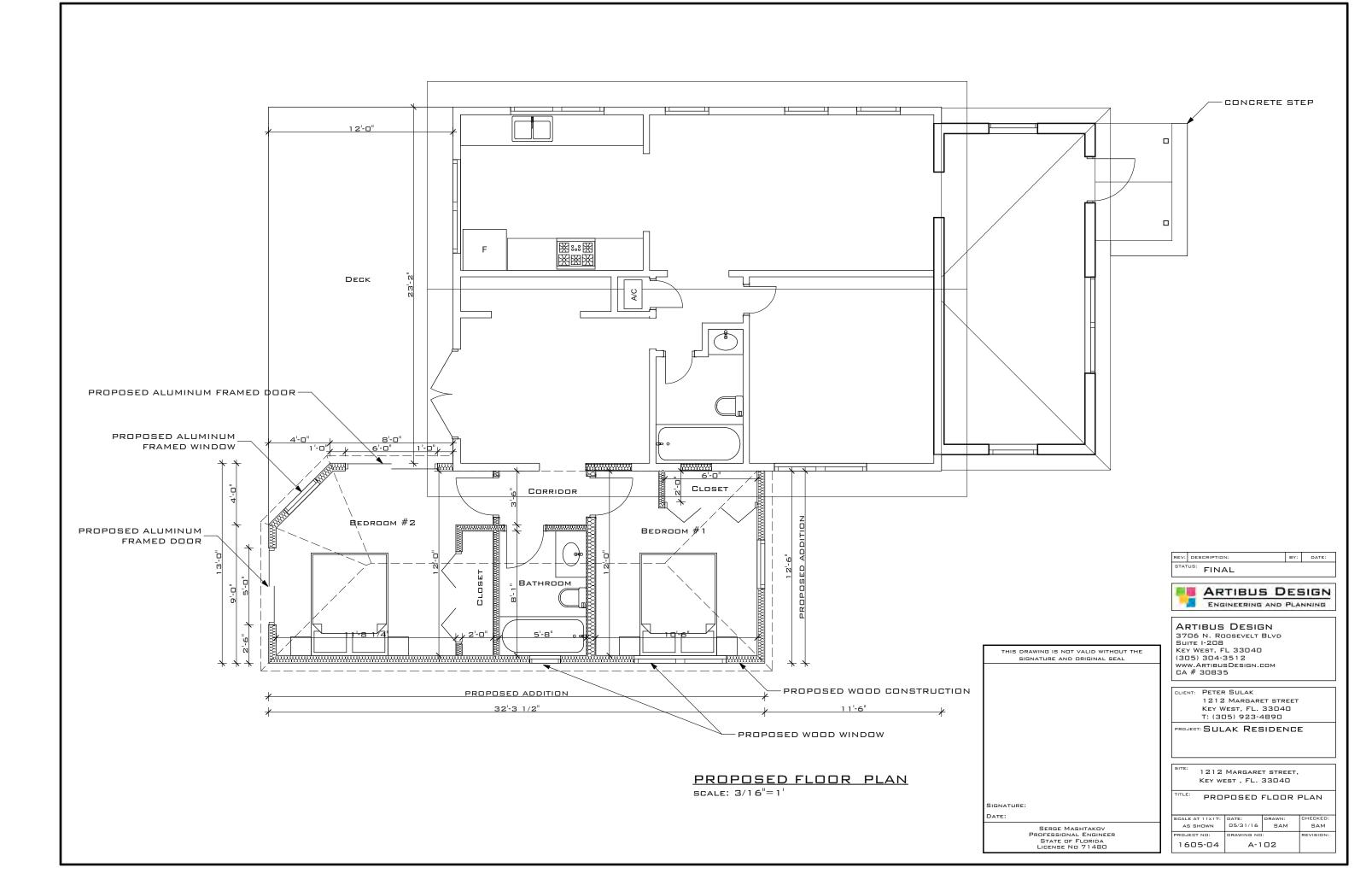
10 BACK THEN SLOPING TO 72 &

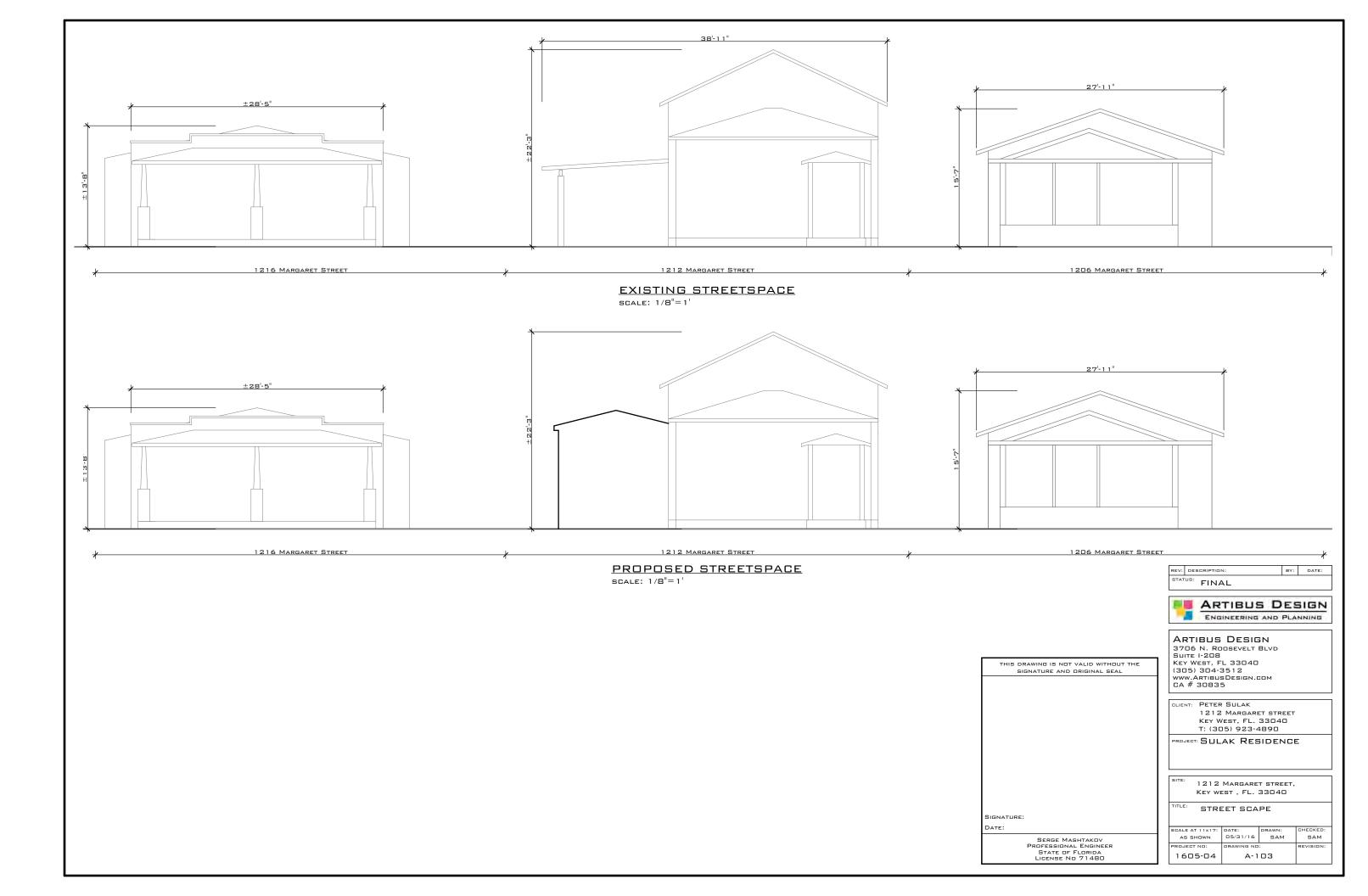
NOTE: NOT FOR CONSTRUCTION FOR HARC AND PLANNING APPROVAL ONLY

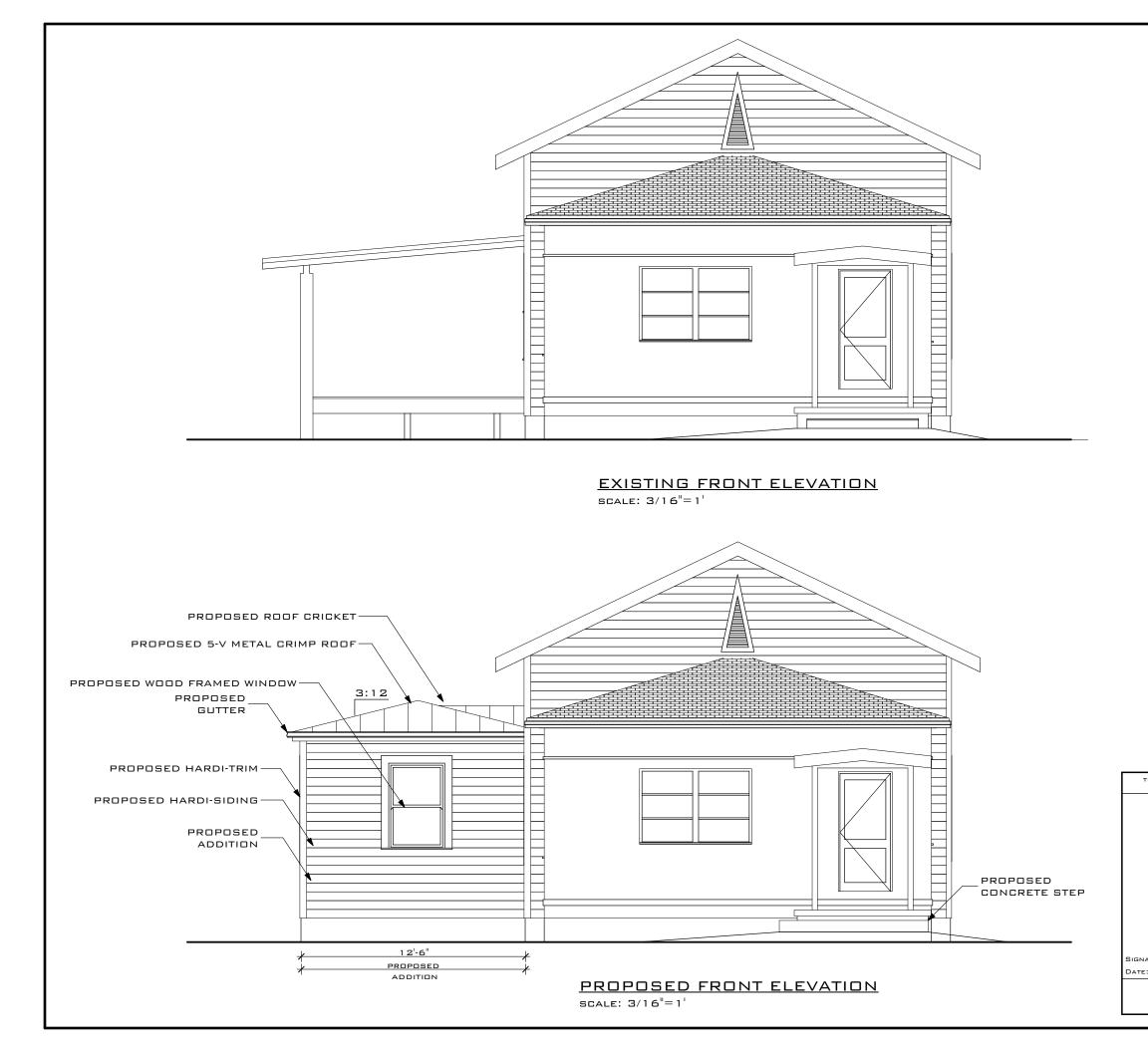
	REV: DESCRIPTION: BY: DATE: STATUS: FINAL							
	ARTIBUS DESIGN							
ARTIBUS DESIGN 3706 N. RODSEVELT BLVD SUITE I-208 Key West, FL 33040 (305) 304-3512 WWW.ARTIBUSDESIGN.COM CA # 30835								
DRAFT	DLIENT: PETER SULAK 1212 MARGARET ST KEY WEST, FL 33040 T: (305) 923-4890 PROJECT: SULAK RESIDENCE							
NATURE:	SITE: 1212 MARGARET ST KEY WEST, FL 33040 TITLE: PROPOSED SITE PLAN							
E:	SCALE AT 11x17: DATE: DRAWN: DHECKED:							
SERGE MASHTAKOV PROFESSIONAL ENGINEER STATE OF FLORIDA LICENSE NO 71480	AS SHOWN 05/26/16 BDB SAM PROJECT ND: DRAWING ND: REVISION: 1605-04 C-102 1							



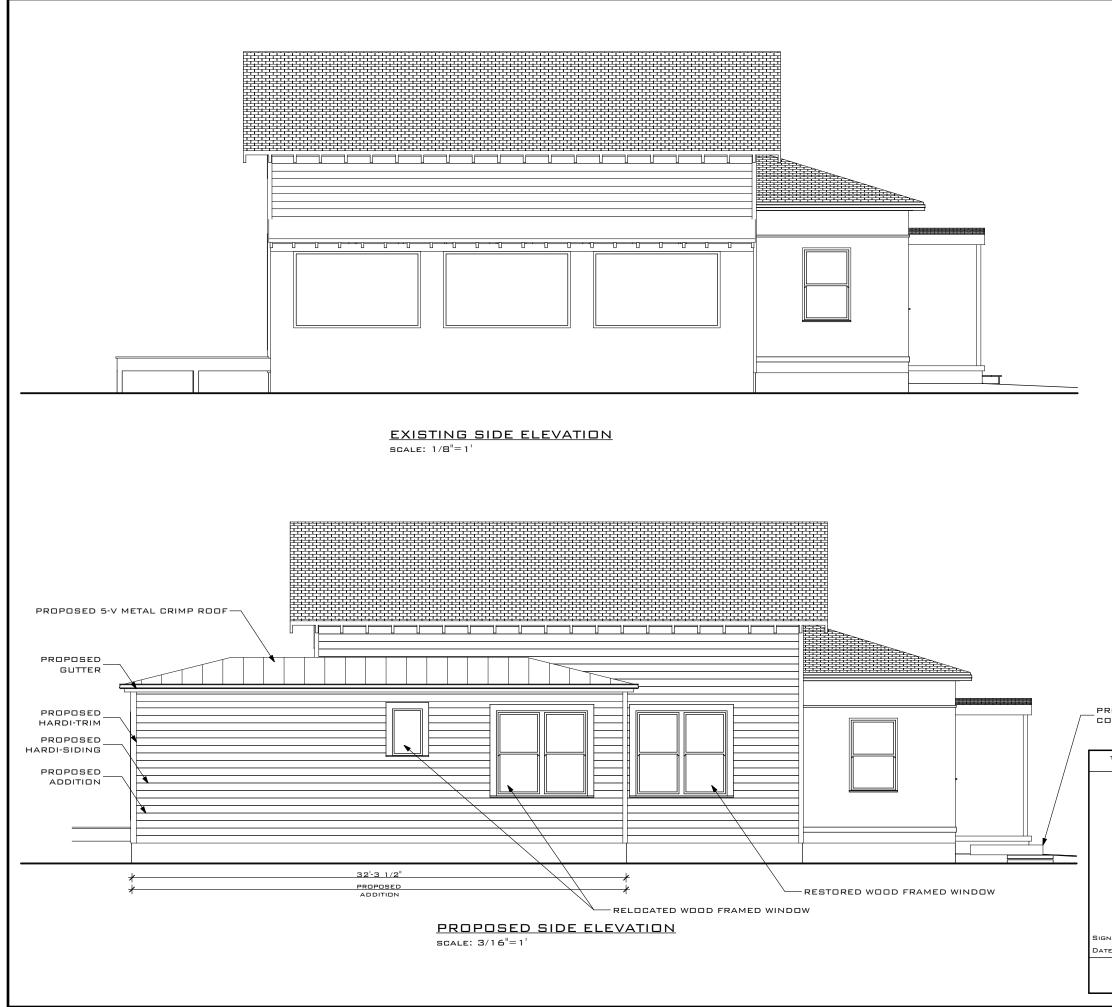








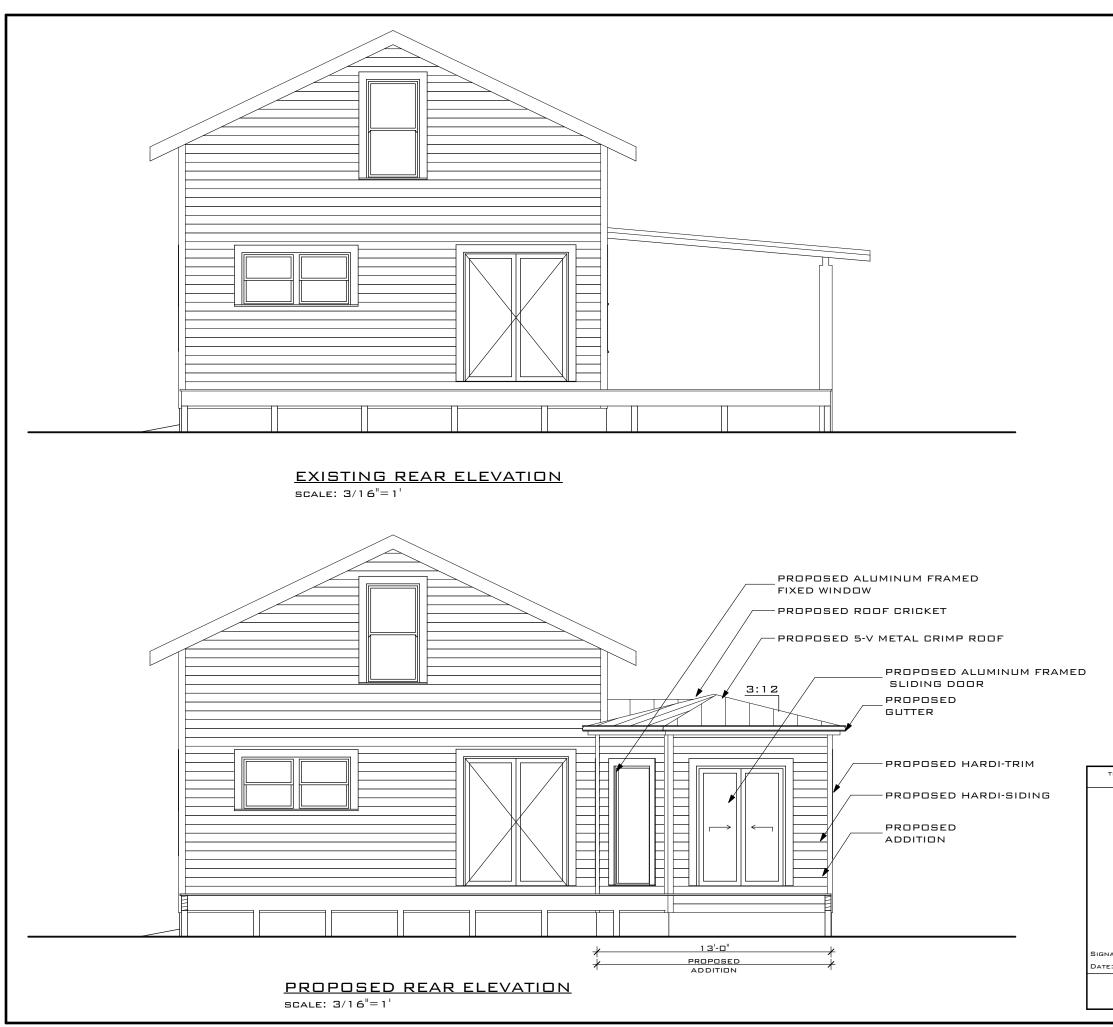
· · · · · · · · · · · · · · · · · · ·							
	REV: DESCRIPTION: BY: DATE:						
	STATUS: FINAL						
	ARTIBUS DESIGN						
THIS DRAWING IS NOT VALID WITHOUT THE SIGNATURE AND DRIGINAL SEAL	ARTIBUS DESIGN 3706 N. ROOSEVELT BLVD SUITE I-208 Key West, FL 33040 (305) 304-3512 www.ArtiBusDesign.com CA # 30835						
	CLIENT: PETER SULAK 1212 MARGARET STREET KEY WEST, FL. 33040 T: (305) 923-4890 PROJECT: SULAK RESIDENCE						
	SITE: 1212 MARGARET STREET, KEY WEST , FL. 33040						
NATURE:							
E:	SCALE AT 11x17: DATE: DRAWN: CHECKED: AS SHOWN 05/31/16 SAM SAM						
SERGE MASHTAKOV PROFESSIONAL ENGINEER	PROJECT NO: DRAWING NO: REVISION:						
STATE OF FLORIDA LICENSE NO 71480	1605-04 A-104						



ROPOSED							
THIS DRAWING IS NOT VALID WITHOUT THE SIGNATURE AND ORIGINAL SEAL	ARTIBUS DESIGN 3706 N. RODSEVELT BLVD SUITE I-208 KEY WEST, FL 33040 (305) 304-3512 WWW.ARTIBUSDESIGN.COM CA # 30835						
	CLIENT: PETER SULAK 1212 MARGARET STREET KEY WEST, FL. 33040 T: (305) 923-4890 PROJECT: SULAK RESIDENCE						
NATURE:	SITE: 1212 MARGARET STREET, KEY WEST , FL. 33040						
E:							
SERGE MASHTAKOV	SCALE AT 11x17: DATE: DRAWN: CHECKED: AS SHOWN 05/31/16 SAM SAM						
PROFESSIONAL ENGINEER STATE OF FLORIDA LICENSE NO 71480	PROJECT NO: DRAWING NO: REVISION: 1605-04 A-105						

REV: DESCRIPTION:

FINAL



	REV: DESCRIPTION: BY: DATE:						
	STATUS: FINAL						
	ARTIBUS DESIGN						
THIS DRAWING IS NOT VALID WITHOUT THE SIGNATURE AND ORIGINAL SEAL	ARTIBUS DESIGN 3706 N. RODSEVELT BLVD SUITE I-208 KEY WEST, FL 33040 (305) 304-3512 WWW.ARTIBUSDESIGN.COM CA # 30835						
	CLIENT: PETER SULAK 1212 Margaret street Key West, FL. 33040 T: (305) 923-4890						
	PROJECT: SULAK RESIDENCE						
	SITE: 1212 MARGARET STREET, KEY WEST , FL. 33040						
NATURE:	REAR ELEVATION						
	SCALE AT 11x17: DATE: DRAWN: CHECKED: AS SHOWN 05/31/16 SAM SAM						
SERGE MASHTAKOV PROFESSIONAL ENGINEER STATE OF FLORIDA LICENSE NO 71480	PROJECT NO: DRAWING NO: REVISION: 1605-04 A-106						



	REV: DESCRIPTION: BY: DATE:						
	STATUS: FINAL						
HIS DRAWING IS NOT VALID WITHOUT THE SIGNATURE AND DRIGINAL SEAL	ARTIBUS DESIGN						
	ARTIBUS DESIGN 3706 N. RODSEVELT BLVD SUITE I-208 KEY WEST, FL 33040 (305) 304-3512 WWW.ARTIBUSDESIGN.COM CA # 30835						
	CLIENT: PETER SULAK 1212 MARGARET STREET KEY WEST, FL. 33040 T: (305) 923-4890						
	PROJECT: SULAK RESIDENCE						
	SITE: 1212 MARGARET STREET, KEY WEST , FL. 33040						
URE:	TITLE: SIDE ELEVATION						
	SCALE AT 11x17: DATE: DRAWN: CHECKED:						
Serge Mashtakov	AS SHOWN 05/31/16 SAM SAM						
PROFESSIONAL ENGINEER STATE OF FLORIDA LICENSE NO 71480	PROJECT NO: DRAWING NO: REVISION:						



Kelly Perkins

From:	Blaise Boyle <blaise@artibusdesign.com></blaise@artibusdesign.com>
Sent:	Friday, June 24, 2016 9:40 AM
То:	Kelly Perkins
Subject:	Re: 1212 Margaret - Updated Version

Good Morning Kelly,

I am sorry I could not get back to you sooner. We were out of the office yesterday all day. As I was looking through our plans you are correct we did not list the height of the new structure. We filled it out for total building height not changing. In the future we will make sure that all of this is included.

The proposed height of the new addition is 13'6".

Please let me know if there is anything else that you need.

Thank you,

Blaise

On 6/23/2016 10:20 AM, Kelly Perkins wrote:

Hey Blaise,

Can you tell me the height of the new addition? I couldn't find it on the plans.

In the future, can you make sure that the height of any new addition is on the plans in addition to the height of the original building?

Thanks! Kelly Perkins HARC Assistant Planner City of Key West P: (305) 809-3975 E: KPerkins@cityofkeywest-fl.gov

From: Blaise Boyle [mailto:blaise@artibusdesign.com]
Sent: Tuesday, May 31, 2016 11:25 AM
To: Kelly Perkins kellyPerkins@cityofkeywest-fl.gov
Subject: Re: 1212 Margaret - Updated Version

I agree with you on that.

Here is the existing and proposed site plan with setbacks for your review as well.

Thank you for your help on this project...it is greatly appreciated.

Blaise

On 5/31/2016 11:23 AM, Kelly Perkins wrote:

Of the roof forms, I definitely think the hip roof on the addition is the most appropriate.

We are going to need an existing and proposed site plan with the setbacks. I don't see that included with these plans.

Kelly Perkins HARC Assistant Planner City of Key West P: (305) 809-3975 E: KPerkins@cityofkeywest-fl.gov

From: Blaise Boyle [mailto:blaise@artibusdesign.com]
Sent: Tuesday, May 31, 2016 11:09 AM
To: Kelly Perkins kellyPerkins@cityofkeywest-fl.gov
Subject: 1212 Margaret - Updated Version

Good Morning Kelly,

I just wanted to send you the latest version of 1212 Margaret that combined all of our ideas into one plan.

Please let me know what you think of this version compared to the others.

Thank you,

--Sincerely,

Blaise Boyle Project Manager



3706 N. Roosevelt Blvd, Suite I-208 Key West, FL 33040 T: (305) 304-3512 C: (503) 881-1428 E: <u>Blaise@ArtibusDesign.com</u> www.ArtibusDesign.com

Sincerely,

Blaise Boyle Project Manager

NOTICING

The Historic Architectural Review Commission will hold a public hearing <u>at 5:30 p.m., June 28, 2016 at Old City</u> <u>Hall, 510 Greene Street</u>, Key West, Florida. The purpose of the hearing will be to consider a request for:

NEW ONE-STORY SIDE ADDITION AND SITE IMPROVEMENTS. DEMOLITION OF CARPORT.

FOR- #1212 MARGARET STREET

Applicant – Artibus Design

Application #H16-03-0039

If you wish to see the application or have any questions, you may visit the Planning Department during regular office hours at 3140 Flagler Avenue, call 305-809-3975 or visit our website at <u>www.cityofkeywest-fl.gov</u>.

THIS NOTICE CAN NOT BE REMOVED FROM THE SITE UNTIL HARC FINAL DETERMINATION

ADA ASSISTANCE: It is the policy of the City of Key West to comply with all requirements of the Americans with Disabilities Act (ADA). Please call the TTY number at 800-955-8771 or 800-955-8770 (Voice) or the ADA Coordinator at 305-809-3731 at least five business days in advance for sign language interpreters, assistive listening devices, or materials in accessible format.



PROPERTY APPRAISER INFORMATION



Key West (305) 292-3420 Marathon (305) 289-2550 Plantation Key (305) 852-7130

Property Record Card -Maps are now launching the new map application version.

Alternate Key: 1030341 Parcel ID: 00029580-000000

Ownership	Details
Mailing Address: SULAK PETR 1212 MARGARET KEY WEST, FL 33	
Property D	Details
Millage Group: Affordable Housing: Section- Township- Range: Property Location: Legal	No 05-68-25
Legal Description:	TR 12 SQR 2 LOT 10 KW INVESTMENT CO SUB PB1-49 OR134-179/80 OR994-443D/C OR994-448ORD OR1591-2417/18ORD OR2136-836D/C OR2335-2161D/C OR2391-1390D/C OR2405-1756/57 OR2409-1154/56ORD

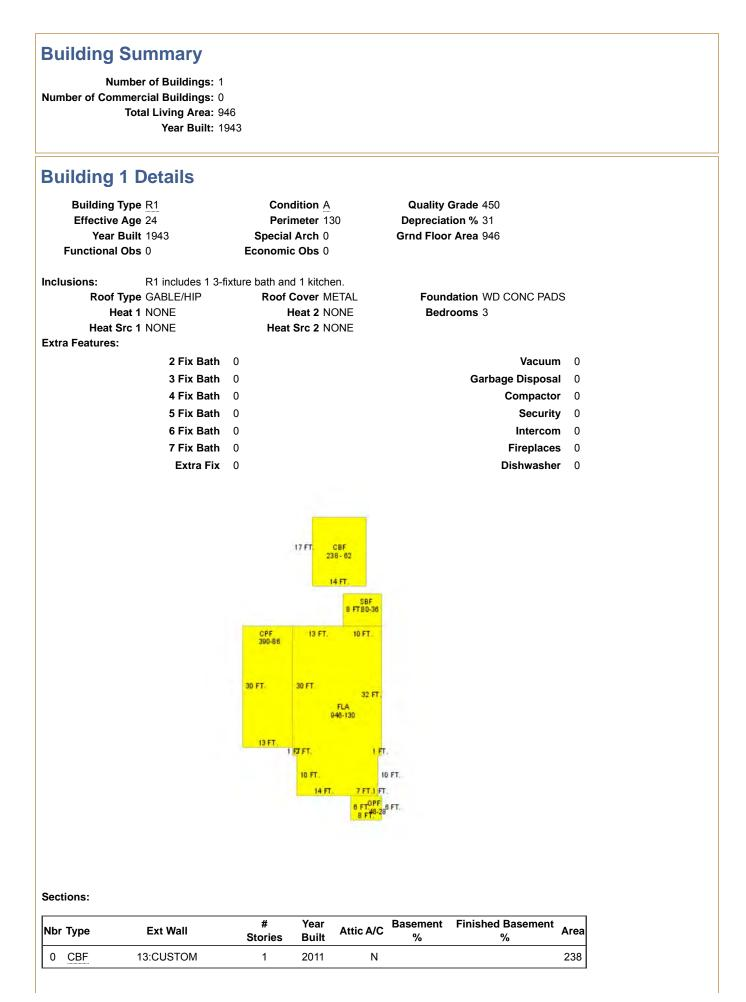


Exemptions

Exemption	Amount		
39 - 25000 HOMESTEAD	25,000.00		
44 - ADDL HOMESTEAD	25,000.00		

Land Details

Land Use Code	Frontage	Depth	Land Area
010D - RESIDENTIAL DRY	46	93	4,278.00 SF



1 <u>FLA</u>	12:ABOVE AVERAGE WOOD	1	1942	N	N	0.00	0.00	946
2 <u>CPF</u>	12:ABOVE AVERAGE WOOD	1	1942	Ν	Ν	0.00	0.00	390
3 <u>SBF</u>	12:ABOVE AVERAGE WOOD	1	1942	Ν	Ν	0.00	0.00	80
4 <u>OPF</u>	12:ABOVE AVERAGE WOOD	1	1942	N	N	0.00	0.00	48

Misc Improvement Details

Nbr	Туре	# Units	Length	Width	Year Built	Roll Year	Grade	Life
0	PO4:RES POOL	238 SF	17	14	2015	2016	4	50
0	WD2:WOOD DECK	714 SF	0	0	2015	2016	4	40
2	PT3:PATIO	404 SF	0	0	1973	1974	2	50
3	AC2:WALL AIR COND	2 UT	0	0	1989	1990	1	20
4	CL2:CH LINK FENCE	928 SF	0	0	1964	1965	1	30

Building Permits

Bldg Number	Date Issued	Date Completed	Amount Description	Notes	
10-2963	09/15/2010	02/25/2011	1,000	46If OF 4'H PICKET FENCE AT FRONT WITH 4'H GATE,93If PICKET ON LEFT SIDE	
10-2096	06/30/2010	02/25/2011	1,500	DEMO AND REMOVE DRYWALL, INSTALL NEW DRYWALL, 960sf	
10-2097	07/01/2011	02/25/2011	2,000	UPGRADE WIRING	
10-2165	07/08/2010	02/25/2011	2,000	REPLACE CAST IRON PIPES FOR 1 TOILET,1 LAV,1 TUB,1 SINK,1WASHER BOX, 1W/H	
14-1691	05/08/2014	02/26/2015	20,000	BUILD 17X14 POOL SURROUNDED BY DECK	

Parcel Value History

Certified Roll Values.

View Taxes for this Parcel.

Roll Year	Total Bldg Value	Total Misc Improvement Value	Total Land Value	Total Just (Market) Value	Total Assessed Value	School Exempt Value	School Taxable Value
2015	92,349	3,124	458,952	554,425	320,979	25,000	295,979
2014	48,938	2,839	318,434	370,211	318,432	25,000	293,432
2013	49,740	2,839	371,670	424,249	313,726	25,000	288,726
2012	50,542	2,839	255,101	308,482	308,482	25,000	283,482
2011	49,740	2,839	275,048	327,627	327,627	25,000	302,627
2010	84,861	2,839	234,852	322,552	322,552	0	322,552
2009	94,626	2,839	300,545	398,010	398,010	0	398,010
2008	88,143	2,839	447,501	538,483	538,483	0	538,483
2007	158,177	2,768	444,912	605,857	132,068	25,500	106,568
2006	243,846	2,768	342,240	588,854	128,847	25,500	103,347

2005	175,047	2,768	363,630	541,445	125,094	25,500	99,594
2004	132,734	2,768	265,236	400,738	121,450	25,500	95,950
2003	124,926	2,861	98,394	226,181	119,186	25,500	93,686
2002	98,548	2,955	98,394	199,897	116,393	25,500	90,893
2001	83,515	3,088	98,394	184,997	114,561	25,500	89,061
2000	84,517	4,066	72,726	161,309	111,225	25,500	85,725
1999	67,649	4,087	72,726	144,462	108,301	25,500	82,801
1998	55,678	3,514	72,726	131,918	106,596	25,000	81,596
1997	50,110	3,299	64,170	117,580	104,815	25,000	79,815
1996	36,191	2,482	64,170	102,842	101,763	25,000	76,763
1995	34,242	2,006	64,170	100,418	99,281	25,000	74,281
1994	30,623	1,878	64,170	96,671	96,671	25,000	71,671
1993	32,567	1,212	64,170	97,949	97,949	25,000	72,949
1992	32,567	1,252	64,170	97,988	97,988	25,500	72,488
1991	41,498	83	64,170	105,750	105,750	25,500	80,250
1990	32,764	83	43,850	76,696	76,696	25,500	51,196
1989	24,252	75	42,780	67,107	67,107	25,000	42,107
1988	21,196	75	34,224	55,495	55,495	25,000	30,495
1987	20,996	75	23,101	44,172	44,172	25,000	19,172
1986	21,103	75	23,101	44,279	44,279	25,500	18,779
1985	20,622	75	15,401	36,098	36,098	25,000	11,098
1984	19,289	75	15,401	34,765	34,765	25,000	9,765
1983	19,289	75	15,401	34,765	34,765	25,000	9,765
1982	19,656	75	13,347	33,078	33,078	25,000	8,078

Parcel Sales History

NOTE: Sales do not generally show up in our computer system until about two to three months after the date of sale. If a recent sale does not show up in this list, please allow more time for the sale record to be processed. Thank you for your patience and understanding.

Sale Date	Official Records Book/Page	Price	Instrument	Qualification
6/22/2010	2472 / 466	285,000	WD	02
9/30/2009	2436 / 199	100	QC	11
8/12/2009	2436 / 197	100	QC	11

This page has been visited 152,172 times.

Monroe County Property Appraiser Scott P. Russell, CFA P.O. Box 1176 Key West, FL 33041-1176