

### Staff Report for Item 4

То:	Chairman Bryan Green and Historic Architectural Review Commission Members
From:	Kelly Perkins HARC Assistant Planner
Meeting Date:	July 26, 2016
Applicant:	Meridian Engineering
Application Number:	H16-03-0042
Address:	#1421 Catherine Street

### **Description of Work:**

Replace existing carport.

### Site Facts:

The one-story, wood frame structure is listed as a contributing resource in the survey, and it was constructed c.1920. The carport in question is not historic, as it does not appear in any Sanborn maps or in any historic photographs.

This item came to last month's HARC meeting, but was postponed in order to redesign the project to push the carport over towards the side property line and further towards the rear to comply with the HARC Guidelines regarding carports.

### **Guidelines Cited in Review:**

Additions and Alterations/New Construction (pages 36-38a), specifically guidelines for new construction.

Outbuildings (Pages 40-41), specifically guidelines 1 through 5.

### **Staff Analysis**

This Certificate of Appropriateness proposes the construction of a new open carport, which will

be 13 feet, 10 inches – five inches taller than the previous proposal. The carport will have a front gable roof with v-crimp roofing material and hardiboard lap siding. Rather than attached to the primary structure, the proposed carport will be its own freestanding building.

### Consistency with the Guidelines

The Commission instructed the applicant to redesign the carport, moving the proposed location towards the side of the property and pushing the carport towards the rear. The revised design does move the carport over towards the property line and pushes the carport back 6 feet, but increases the height of the carport by 5 inches.

While an improvement, the design still proposes a carport that will be highly visible from the right-of-way and will compete with the historic structure, as the proposed design aligns the carport with the front of the contributing structure. There is more than enough space to push the carport more towards the rear. The guidelines are clear that "the construction of new accessory buildings such as...carports which are highly visible from the public right-of-way are not appropriate in the historic district." The existing carport is not historic, nor is it historically appropriate. Therefore, staff finds that this project is inconsistent with the guidelines regarding outbuildings.

## APPLICATION

3140 FLAGL	REAVENUE	HARC PERMIT NUMBER	BUILDING PERMI	REVISION #
Phone: 305.8	09.3956	FLOOD ZONE PANEL #	ELEV. L. FL.	UBSTANTIAL IMPROVEMENT
DDRESS OF PROPOSED PROJECT:	1421 Catherin	e St		# OF UNITS
E # OR ALTERNATE KEY:	00034820-1			
AME ON DEED:	Brenda Donne		PHONE NUMBER	
WNER'S MAILING ADDRESS:	1421 Catherin		EMAIL	keysrealestate.
	Key West FL		- Ortered	regsteresserete.
ONTRACTOR COMPANY NAME:			PHONE NUMBER	
ONTRACTOR'S CONTACT PERSON:			EMAIL	
CHITECT / ENGINEER'S NAME:	Meridian Eng		PHONE NUMBER	-37/2
CULTECT / ENCINEEDIS ADDRESS	201 Front St	ste 203	EMAIL	e mefikeys.com
	key West FL	STE 200	Trinein	C Merricys com
RC: PROJECT LOCATED IN HISTORIC D		TING: YES NO	(SEE PART C FOR	HARC APPLICATION.)
NTRACT PRICE FOR PROJECT OR ESTI				BLIC SERVANT IN THE
ORIDA STATUTE 837.06: WHOEVER KNOWINGLY M				ECTION 775.082 OR 775.083.
ORIDA STATUTE 837.06: WHOEVER KNOWINGLY N RFORMANCE OF HIS OR HER OFFICIAL DUTY SHA	LL BE GUILTY OF A MISDEMEA		EE PUNISHABLE PER S	ODEL
DRIDA STATUTE 837.06: WHOEVER KNOWINGLY N RFORMANCE OF HIS OR HER OFFICIAL DUTY SHA ROJECT TYPE:ONE OR TWO FAMIL CHANGE OF USE / OC	LL BE GUILTY OF A MISDEMEA	NOR OF THE SECOND DEGR	EE PUNISHABLE PER S _ NEW REM _ WITHIN FLOOD (	DDEL
CHANGE OF USE / OC	LL BE GUILTY OF A MISDEMEA YMULTI-FAMILY CCUPANCYADDITIO	NOR OF THE SECOND DEGR COMMERCIAL NON SIGNAGE R EXTERIOR	EE PUNISHABLE PER S	DDEL
ORIDA STATUTE 837.06: WHOEVER KNOWINGLY M RFORMANCE OF HIS OR HER OFFICIAL DUTY SHA COJECT TYPE:ONE OR TWO FAMIL CHANGE OF USE / OC DEMOLITIONS TAILED PROJECT DESCRIPTION INCLUE .eplace existing car po	LL BE GUILTY OF A MISDEMEA YMULTI-FAMILY CCUPANCYADDITIO ITE WORKINTERIO DING QUANTITIES, SQUAR	NOR OF THE SECOND DEGR COMMERCIAL NN SIGNAGE REFOOTAGE ETC.,	EE PUNISHABLE PER S NEW REM WITHIN FLOOD & AFTER-THE-FAC	DDEL ZONE T
ORIDA STATUTE 837.06: WHOEVER KNOWINGLY M RFORMANCE OF HIS OR HER OFFICIAL DUTY SHA COJECT TYPE:ONE OR TWO FAMIL CHANGE OF USE / OC DEMOLITIONS TAILED PROJECT DESCRIPTION INCLUE	LL BE GUILTY OF A MISDEMEA YMULTI-FAMILY CCUPANCYADDITIO ITE WORKINTERIO DING QUANTITIES, SQUAR	NOR OF THE SECOND DEGR COMMERCIAL NN SIGNAGE REFOOTAGE ETC.,	EE PUNISHABLE PER S NEW REM WITHIN FLOOD & AFTER-THE-FAC	DDEL ZONE T
ORIDA STATUTE 837.06: WHOEVER KNOWINGLY M RFORMANCE OF HIS OR HER OFFICIAL DUTY SHA COJECT TYPE:ONE OR TWO FAMIL CHANGE OF USE / OC DEMOLITIONS TAILED PROJECT DESCRIPTION INCLUE .eplace existing car po	LL BE GUILTY OF A MISDEMEA Y MULTI-FAMILY CCUPANCY ADDITIO ITE WORKINTERIO DING QUANTITIES, SQUAR	NOR OF THE SECOND DEGR	EE PUNISHABLE PER S _NEW REM _WITHIN FLOOD & _AFTER-THE-FAC	DDEL ZONE T T cas existing
ORIDA STATUTE 837.06: WHOEVER KNOWINGLY M REFORMANCE OF HIS OR HER OFFICIAL DUTY SHA OJECT TYPE:ONE OR TWO FAMIL CHANGE OF USE / OC DEMOLITIONS TAILED PROJECT DESCRIPTION INCLUE eplace existing car po Car port	LL BE GUILTY OF A MISDEMEA Y MULTI-FAMILY CCUPANCY ADDITIO ITE WORKINTERIO DING QUANTITIES, SQUAR	NOR OF THE SECOND DEGR	EE PUNISHABLE PER S _NEW REM _WITHIN FLOOD & _AFTER-THE-FAC	DDEL ZONE T T cas existing
RIDA STATUTE 837.06: WHOEVER KNOWINGLY M FORMANCE OF HIS OR HER OFFICIAL DUTY SHA DJECT TYPE:ONE OR TWO FAMIL CHANGE OF USE / OC DEMOLITIONS TAILED PROJECT DESCRIPTION INCLUE eplace existing carpo Carport	LL BE GUILTY OF A MISDEMEA Y MULTI-FAMILY CCUPANCY ADDITIO ITE WORKINTERIO DING QUANTITIES, SQUAR	NOR OF THE SECOND DEGR	APPLICABLE TO COMP	DDEL ZONE T T cas existing

as identification. Personally known or produced

as identification.

Personally known or produced

PART B: SUPPLEMENTARY PROJECT DETAILS TO AVOID DELAYS / CALL-BACKS

SUBCONTRACTORS / SPECIALTY CONTRACTORS SUPPLEMENTARY INFORMATION:

MECHANICAL: \_\_\_\_DUCTWORK \_\_\_COMMERCIAL EXH. HOOD \_\_\_\_INTAKE / EXH. FANS \_\_\_\_ LPG TANKS A / C: \_\_\_\_COMPLETE SYSTEM \_\_\_\_AIR HANDLER \_\_\_\_CONDENSER \_\_\_\_MINI-SPLIT ELECTRICAL: \_\_\_\_LIGHTING \_\_\_\_RECEPTACLES \_\_\_\_HOOK-UP EQUIPMENT \_\_\_LOW VOLTAGE SERVICE: \_\_\_OVERHEAD \_\_\_\_UNDERGROUND \_\_\_1 PHASE \_\_\_\_3 PHASE \_\_\_\_\_AMPS PLUMBING: \_\_\_ONE SEWER LATERAL PER BLDG. \_\_\_\_INGROUND GREASE INTCPTRS. \_\_\_LPG TANKS RESTROOMS: \_\_\_\_MEN'S \_\_\_\_WOMEN'S UNISEX ACCESSIBLE

PART C: HARC APPLICATION FOR A CERTIFICATE OF APPROPRIATENESS

APPLICATION FEES: PAINTING SINGLE FAMILY: \$10 STAFF APPROVAL: \$50 COMMISSION REVIEW \$100 PLEASE ATTACH APPROPRIATE VARIANCES / RESOLUTIONS FROM HARC, PLANNING BOARD OR TREE COMMISSION. ATTENTION: NO BUILDING PERMITS WILL BE ISSUED PRIOR TO HARC APPROVAL.

PLEASE SEND ELECTRONIC SUBMISSIONS TO: <u>harc@cityofkeywest-fl.gov</u> INDICATE TYPE OF CERTIFICATE. OF APPROPRIATENESS: \_\_\_\_\_GENERAL \_\_\_\_DEMOLITION \_\_\_\_SIGN \_\_\_\_PAINTING \_\_\_OTHER

ADDITIONAL INFORMATION:

PROJECT SPECIFICATIONS: PLEASE PROVIDE	PHOTOS OF EXISTING CONDITIONS	, PLANS, PRODUCT SAMPLES, TECHNICAL DATA
ARCHITECTURAL FEATURES TO BE ALTERED:	ORIGINAL MATERIAL:	PROPOSED MATERIAL:

DEMOLITION: PLEASE FILL OUT THE HARC APPENDIX FOR PROPOSED DEMOLITION.

DEMOLITION OF HISTORIC STRUCTURES IS NOT ENCOURAGED BY THE HISTORIC ARCHITECTURAL REVIEW COMMISSION.

SIGNAGE: (SEE PART B) \_\_\_\_ BUSINESS SIGN \_\_\_ BRAND SIGN \_\_\_ OTHER: \_\_\_

**BUSINESS LICENSE #** 

IF FAÇADE MOUNTED, SQ. FT. OF FAÇADE

Open: KEWALD Date: 6/02/16 53 2016 30004	Type: CE Receipt no	Draver: 1 18147
PT * BUIL	DING PERMITS	\$100.00
Trans number: VM VISA/MASTERC		9082678 \$200.00

Thens date: 6/(2/16 Title: 3:(4:34

SIGN SPECIFICATIONS				
SIGN COPY:	PROPOSED MATERIALS:	SIGNS WITH ILLUMINATION:		
		TYPE OF LTG.;		
		LTG. LINEAL FTG.:		
MAX. HGT. OF FONTS:		COLOR AND TOTAL LUMENS:		
IF USING LIGHT FIXTURES PLEASE INDICATE HOW MAN	Y: INCLUDE SPEC. SHEET WITH LOC	CATIONS AND COLORS.	-	

OFFICIAL USE ONLY: APPROVED HARC MEETING DATE:		STAFF OR COM	TURE CONSIDERATION	TABLED FOR ADD'L. INFO. HARC MEETING DATE:
REASONS OR CONDITIONS:	POSTAONED TO	JULY 70	RECONSIDER	LOCATION ON SITE
STAFF REVIEW COMMENTS:				
HARC PLANNER SIGNATURE	AND DATE:	,	HARC CHAIRPERSON SIGNAT	URE AND DATE:

### PART D: STATE OF FLORIDA OFFICIAL NOTIFICATIONS AND WARNINGS

FLORIDA STATUTE 713.135: WARNING TO OWNER: YOUR FAILURE TO RECORD A 'NOTICE OF COMMENCEMENT' MAY RESULT IN YOUR PAYING TWICE FOR IMPROVEMENTS TO YOUR PROPERTY. A NOTICE OF COMMENCEMENT MUST BE RECORDED WITH THE COUNTY RECORDER AND A COPY POSTED ON THE JOB SITE BEFORE THE FIRST INSPECTION. IF YOU INTEND TO OBTAIN FINANCING CONSULT WITH YOUR LENDER OR AN ATTORNEY BEFORE RECORDING A NOTICE.

FLORIDA STATUTE 469: ABESTOS ABATEMENT. AS OWNER / CONTRACTOR / AGENT OF RECORD FOR THE CONSTRUCTION APPLIED FOR IN THIS APPLICATION, I AGREE THAT I WILL COMPLY WITH THE PROVISIONS F. S. 469.003 AND TO NOTIFY THE FLORIDA D. E. P. OF MY INTENT TO DEMOLISH / REMOVE ASBESTOS. IN ADDITION TO THE REQUIREMENTS OF THIS PERMIT APPLICATION, THERE MAY BE DEED RESTRICTIONS AND / OR ADDITIONAL RESTRICTIONS APPLICABLE TO THIS

PROPERTY THAT MAY BE FOUND IN THE PUBLIC RECORDS OF MONROE COUNTY AND THERE MAY BE ADDITIONAL PERMITS REQUIRED FROM OTHER GOVERNMENT ENTITIES SUCH AS AQUADUCT ATHORITY, FLORIDA DEP OR OTHER STATE AGENCIES; ARMY CORPS OF ENGINEERS OR OTHER FEDERAL AGENCIES.

FEDERAL LAW REQUIRES LEAD PAINT ABATEMENT PER THE STANDARDS OF THE USDEP ON STRUCTURES BUILT PRIOR TO 1978.

OFFICIAL USE ONLY B	Y PLANS EXAMINER OR CHIEF BI	JILDING OFFICIAL:		CBO OR PL. EXAM. APPROVAL:
HARC FEES:	BLDG. FEES:	FIRE MARSHAL FEE:	IMPACT FEES:	
				DATE:

### CITY OF KEY WEST CERTIFICATE OF APPROPRIATENESS APENDIX FOR DEMOLITIONS APPLICATION NUMBER H-



This document applies only to those properties located within the City of Key West Historic Zoning Districts, properties outside the historic zoning districts which are listed as contributing in the Historic Architectural Survey and or properties listed in the National Register of Historic Places.

Applications must meet or exceed the requirements outlined by the Secretary of the Interior's Standards for Rehabilitation and Guidelines for Rehabilitation and the Key West's Historic Architectural Guidelines. Once submitted, the application shall be reviewed by staff for completeness and scheduled for presentation to the Historic Architectural Review Commission for the next available meeting, unless the demolition request is for a *bona fide* Code Compliance case, in which case staff may review and approve the demolition request. The applicant must be present at this meeting. <u>Any person that makes</u> changes to an approved Certificate of Appropriateness must submit a new application with such modifications.

The filing of this application does not ensure approval as submitted. Applications that do not possess the required submittals or documentation will be considered incomplete and will not be reviewed for approval.

### CRITERIA FOR DEMOLITIONS

Before any Certificate of Appropriateness may be issued for a demolition request, the Historic Architectural Review Commission must find that the following requirements are met (please review and comment on each criterion that applies):

- If the subject of the application is a contributing or historic building or structure, then it should not be demolished unless its condition is irrevocably compromised by extreme deterioration or it does not meet any of the following criteria.
  - (a) The existing condition of the building or structure is irrevocably compromised by extreme deterioration

### OR THAT THE BUILDING OR STRUCTURE;

(a) Embodies no distinctive characteristics of a type, period, or method of construction of aesthetic or historic significance in the city and is not a significant and distinguishable building entity

whose components may lack individual distinction. The portion of Duilding being demolished does not reflect any of the lems isked above

(b) Is not specifically associated with events that have made a significant contribution to local, state, or national history

15 not associated any historic events as listed above-

11

(c) Has no significant character, interest, or value as part of the development, heritage, or cultural characteristics of the city, state or nation, and is not associated with the life of a person significant in the past

thas no significant (d) Is not the site of a historic event with a significant effect upon society Not a site of a historic event (e) Does not exemplify the cultural, political, economic, social, or historic heritage of the city ben not exemplify ma (f) Does not portray the environment in an era of history characterized by a distinctive architectural style. s not portray any distinctive architectural (g) If a part of or related to a square, park, or other distinctive area, nevertheless should not be developed or preserved according to a plan based on the area's historic, cultural, natural, or architectural motif. part of or related to a distinctive area Does not have a unique location or singular physical characteristic which represents an (h) established and familiar visual feature of its neighborhood or of the city, and does not exemplify the best remaining architectural type in a neighborhood rave any unique location or physica MANCHERIS (i) Has not yielded, and is not likely to yield, information important in history. S not yielded and will not yield important historical

### CITY OF KEY WEST CERTIFICATE OF APPROPRIATENESS APENDIX FOR DEMOLITIONS APPLICATION NUMBER H-\_\_\_\_\_



(2) For a contributing historic or noncontributing building or structure, a complete construction plan for the site is approved by the Historic Architectural Review Commission.
 (a) A complete construction plan for the site is included in this application

 Yes Number of pages and date on plans
 Yoo Reason Neds to be approved by the Historic Architectural Review Commission for proposed demolitions. The following criteria will also be reviewed by the Historic Architectural Review Commission for proposed demolitions. The Commission shall not issue a Certificate of Appropriateness that would result in the following conditions (please review and comment on each criterion that applies).
 (1) Removing buildings or structures that are important in defining the overall historic character of a district

or neighborhood so that the character is diminished. Dies not addy (2) Removing historic buildings or structures and thus destroying the historic relationship between buildings or structures and open space, and Urs not apply (3) Removing an historic building or structure in a complex, or removing a building facade; or removing a significant later addition that is important in defining the historic character of a site or the surrounding district or neighborhood \_\_\_\_\_ (4) Removing buildings or structures that would otherwise quality as contributing. ices not allus

AND

31

Nothing in this application is intended to alter the authority of the Building Official to condemn for demolition dangerous buildings, as provided in Section 102-218 of the Land Development Regulations and Chapter 14 of the Code of Ordinances.

I hereby certify I am the owner of record and that the work shall conform to all applicable laws of this jurisdiction. By receiving a Certificate of Appropriateness, I realize that this project will require a Building Permit, approval **PRIOR** to proceeding with the work outlined above and that there will be a final inspection required under this application. I also understand that any changes to an approved Certificate of Appropriateness must be submitted for review.

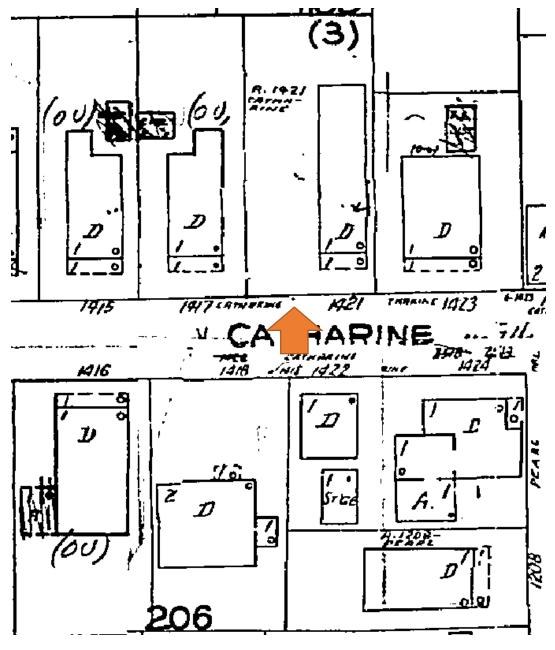
PROPERTY OWNER'S SIGNATURE

Brenda Donnelly DATE AND PRINT NAME:

### **OFFICE USE ONLY**

	BUILDING I	BUILDING DESCRIPTION:				
Contributing Year built		Listed in the NRHP	Year			
Not listed Year built	Comments					
Reviewed by Staff on     Notice of hearing posted     First reading meeting date     Second Reading meeting date     TWO YEAR EXPIRATION DATE	_	Comments				

## SANBORN MAPS



1962 Sanborn Map

# PROJECT PHOTOS



Property Appraiser's Photograph, c.1965. Monroe County Public Library.









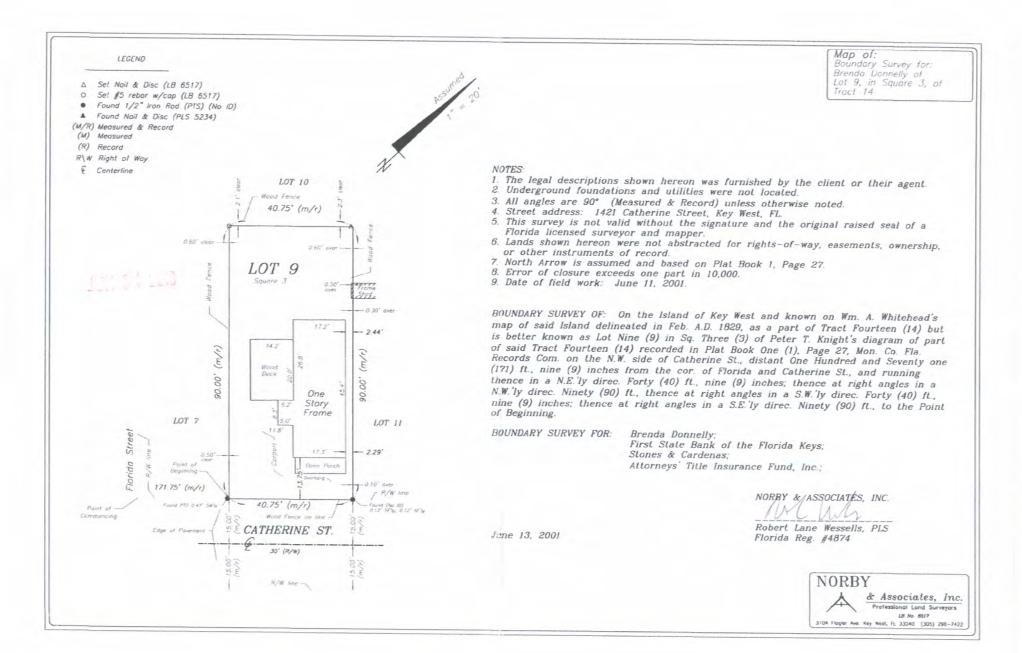








## SURVEY



## **REVISED DESIGN**

### SITE DATA

SITE ADDRESS: 1421 CATHERINE ST. KEY WEST, FL 33040

RE: 00034820-000000 ZONING: HMDR (HISTORIC MEDIUM DENSITY RESIDENTIAL)

FLOOD ZONE: AE6 F.I.R.M.- COMMUNITY#12087C; MAP & PANEL #1516 SUFFIX K; DATE:02-18-05 SECTION/TOWNSHIP/RANGE: 5-68-25

LEGAL DESCRIPTION: KW KNIGHTS SUB PB 1-27 LOT 9 SQR 3 TR 14 SETBACKS: FRONT 10 FT; SIDE 5 FT; STREET SIDE 7.5 FT REAR 15 FT OCCUPANCY: R-3 RESIDENTIAL SINGLE FAMILY TYPE OF CONSTRUCTION: VB

### **DESIGN DATA**

THE WORK DEPICTED HEREIN WAS DESIGNED TO MEET THE REQUIREMENTS OF THE 2014 FLORIDA BUILDING CODE AND THE LATEST EDITIONS OF THE FLORIDA MODEL ENERGY CODE, FIRE CODE, LIFE SAFETY CODE AND THE NATIONAL ELECTRIC CODE. THE FOLLOWING LOADINGS WERE USED:

DESIGN LOADS: ASCE 7-10

WIND LOAD: 180 mph; 3 sec gust; EXPOSURE C; ROOF LIVE LOAD 20 PSF; DEAD LOAD 15 PSF; FLOOR LL 40 PSF SOIL BEARING CAPACITY ASSUMED 2000LBS PER SQ.FT. FEMA FLOOD DESIGN PER ASCE 24-05

### INDEX OF DRAWINGS

SHEET CS-1 - SITE PLAN, PROJECT DATA, PROPOSED FRONT ELEVATIONS SHEET A-1 - EXISTING AND PROPOSED SIDE ELEVATION

### **GENERAL NOTES**

1. THESE PLANS ARE FOR THE CONSTRUCTION AT THE LOCATION SO DESIGNATED HEREIN. 2. THE CONTRACTOR SHALL PROVIDE ALL MATERIAL, LABOR, EQUIPMENT AND SUPERVISION NECESSARY TO PROVIDE

THE WORK COMPLETE AND READY FOR USE. 3. THERE SHALL BE NO DEVIATION FROM THESE PLANS WITHOUT PRIOR APPROVAL FROM THE ENGINEER OF RECORD 4. THE CONTRACTOR SHALL VISIT THE SITE AND BECOME FAMILIAR WITH EXISTING CONDITIONS BEFORE BID. CHECK AND VERIFY ALL DIMENSIONS AND CONDITIONS OF THE WORK SITE AND REPORT ANY DISCREPANCIES, DIFFERENCES

OR CONDITIONS THAT ARE UNSATISFACTORY OR UNSAFE. 5. NOTIFY THE ENGINEER OF RECORD IMMEDIATELY OF ANY DISCREPANCIES, DIFFERENCES, UNSATISFACTORY OR UNSAFE CONDITIONS, ANY MODIFICATIONS OR CHANGES MADE WITHOUT PRIOR WRITTEN APPROVAL FROM THE

OWNER AND ENGINEER OF RECORD SHALL NOT BE ALLOWED. ANY REWORK, RESTORATION OR OTHER IMPACT AS A RESULT OF NOT OBTAINING SUCH PRIOR APPROVAL WILL BE MADE BY THE CONTRACTOR WITHOUT ADDITIONAL COST OR COMPENSATION FROM THE OWNER. 6. THE CONTRACTOR SHALL PROVIDE FOR THE SAFETY, PREVENTION OF INJURY OR OTHER LOSS AT THE JOB TO ALL

PERSONS EMPLOYED IN THE WORK, PERSONS VISITING THE WORK AND THE GENERAL PUBLIC. THE CONTRACTOR SHALL ALSO BE RESPONSIBLE FOR THE PREVENTION OF DAMAGE, DUE TO THE WORK, TO MATERIALS OR EQUIPMENT AND OTHER PROPERTY AT THE SITE OR ADJACENT THERETO. 7. NO RESEARCH AS TO THE PRESENCE OF UNDERGROUND UTILITIES HAS BEEN INCLUDED ON OR PERFORMED FOR

THIS PROJECT. CONTRACTOR SHALL BE RESPONSIBLE FOR CALLING SUNSHINE UTILITY LOCATE SERVICE PRIOR TO ANY CONSTRUCTION WITHIN ANY PUBLIC RIGHT-OF-WAY OR OTHER AREAS WHERE UNDERGROUND UTILITIES MAY BE PRESENT (I.E. IN AND AROUND UTILITY EASEMENTS, ETC.) 8. THE GENERAL CONTRACTOR SHALL PROVIDE AN ON-SITE DUMPSTER IN A LOCATION COORDINATED WITH THE

OWNER FOR THE DISPOSAL OF REMOVED MATERIAL AND CONSTRUCTION DEBRIS. THE DUMPSTER SHALL BE EMPTIED AT APPROPRIATE INTERVALS TO PREVENT OVERFLOW AND UNSIGHTLY CONDITIONS. 9. THE CONTRACTOR SHALL PERFORM ALL WORK IN STRICT CONFORMANCE WITH THE PLANS, 2014 FLORIDA BUILDING CODE, LOCAL CODES AND ORDINANCES, MANUFACTURER RECOMMENDATIONS AND ACCEPTABLE TRADE PRACTICES.

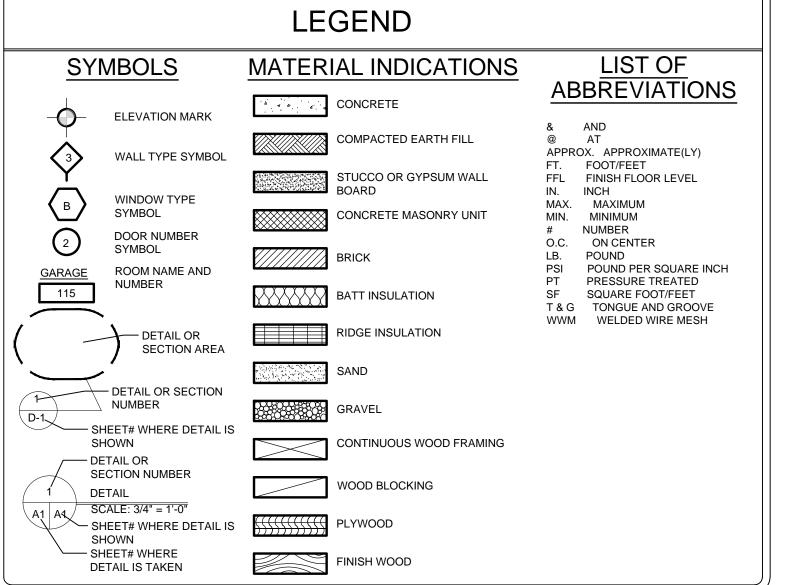
ANY CONFLICT BETWEEN THESE REQUIREMENTS AND THE MOST STRINGENT REQUIREMENTS SHALL GOVERN THE WORK 10. SHOP DRAWINGS OF ALL PREFABRICATED STRUCTURAL FLOOR AND ROOF SYSTEMS AND MECHANICAL SYSTEMS

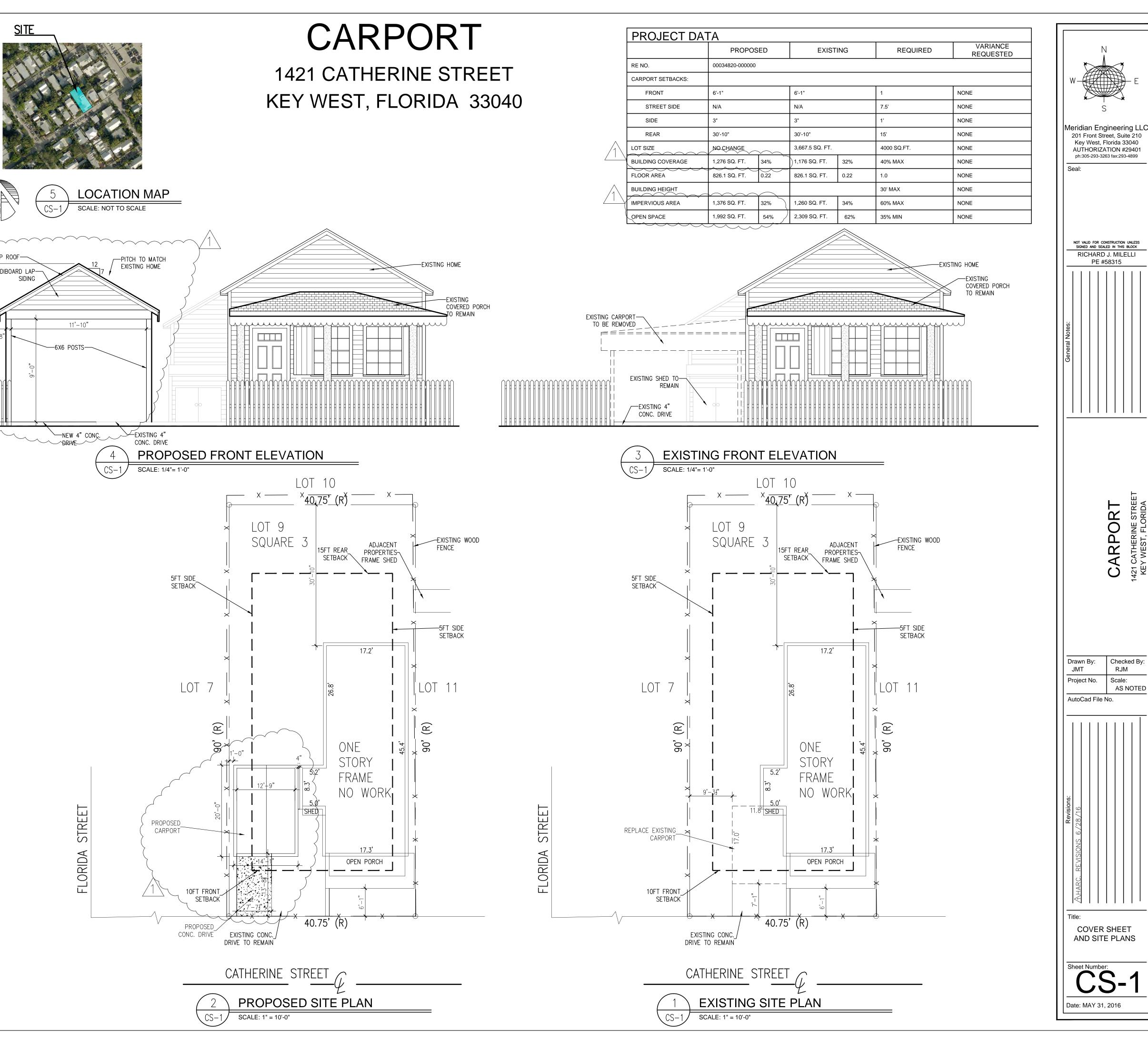
SHALL BEAR THE SEAL OF A FLORIDA PROFESSIONAL ENGINEER AS REQUIRED BY THE 2014 FLORIDA BUILDING CODE AND SHALL BE SUBMITTED TO THE ENGINEER OF RECORD BY THE CONTRACTOR FOR APPROVAL PRIOR TO FABRICATION AND INSTALLATION.

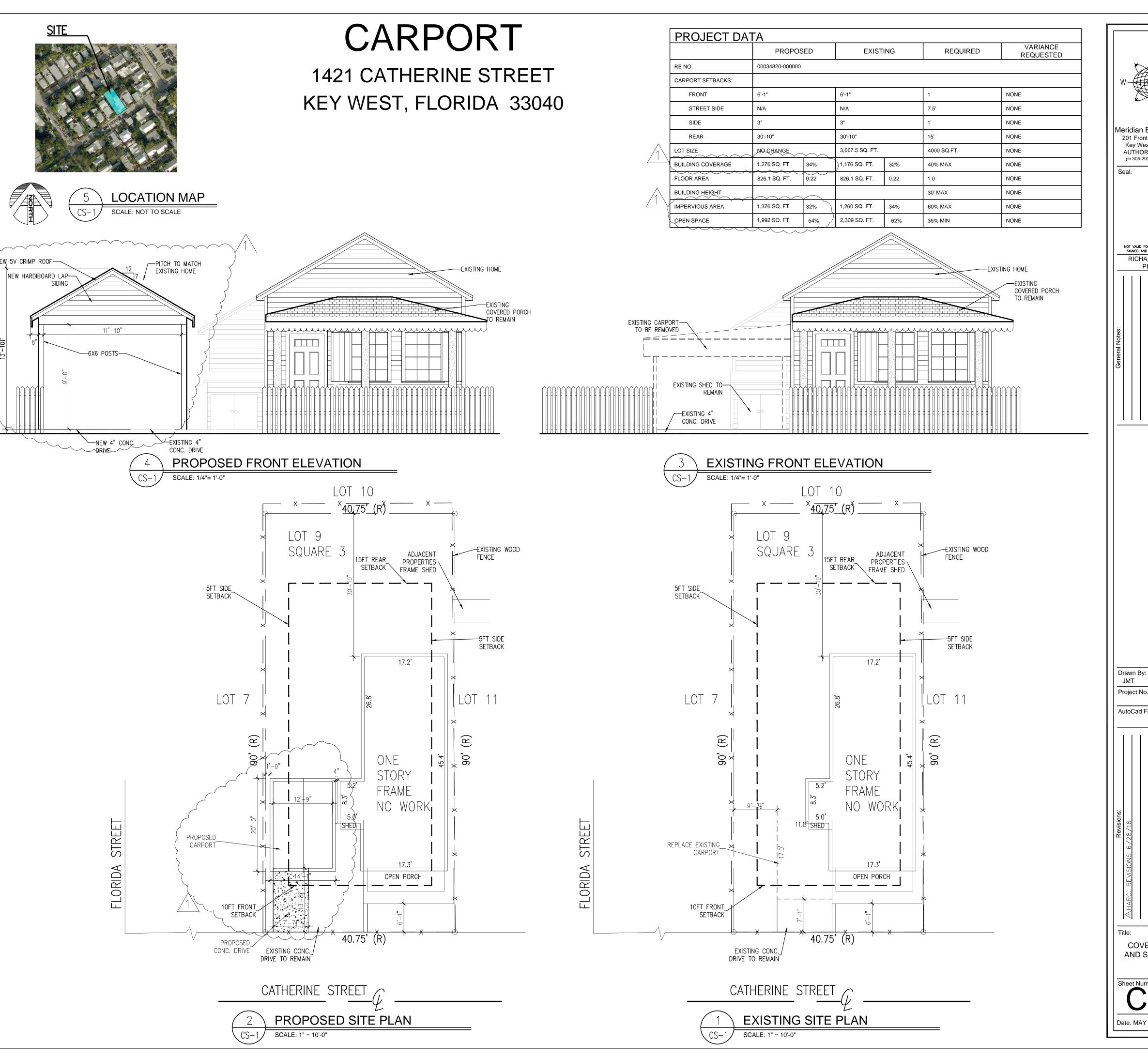
11. THE CONTRACTOR SHALL NOT SCALE DRAWINGS. ANY INFORMATION THAT THE CONTRACTOR CANNOT OBTAIN FROM DIMENSIONS, DETAIL OR SCHEDULE SHALL BE OBTAINED FROM THE ENGINEER OF RECORD. 12. THE CONTRACTOR SHALL COORDINATE THE WORK OF ALL TRADES TO PREVENT ANY CONFLICTS.

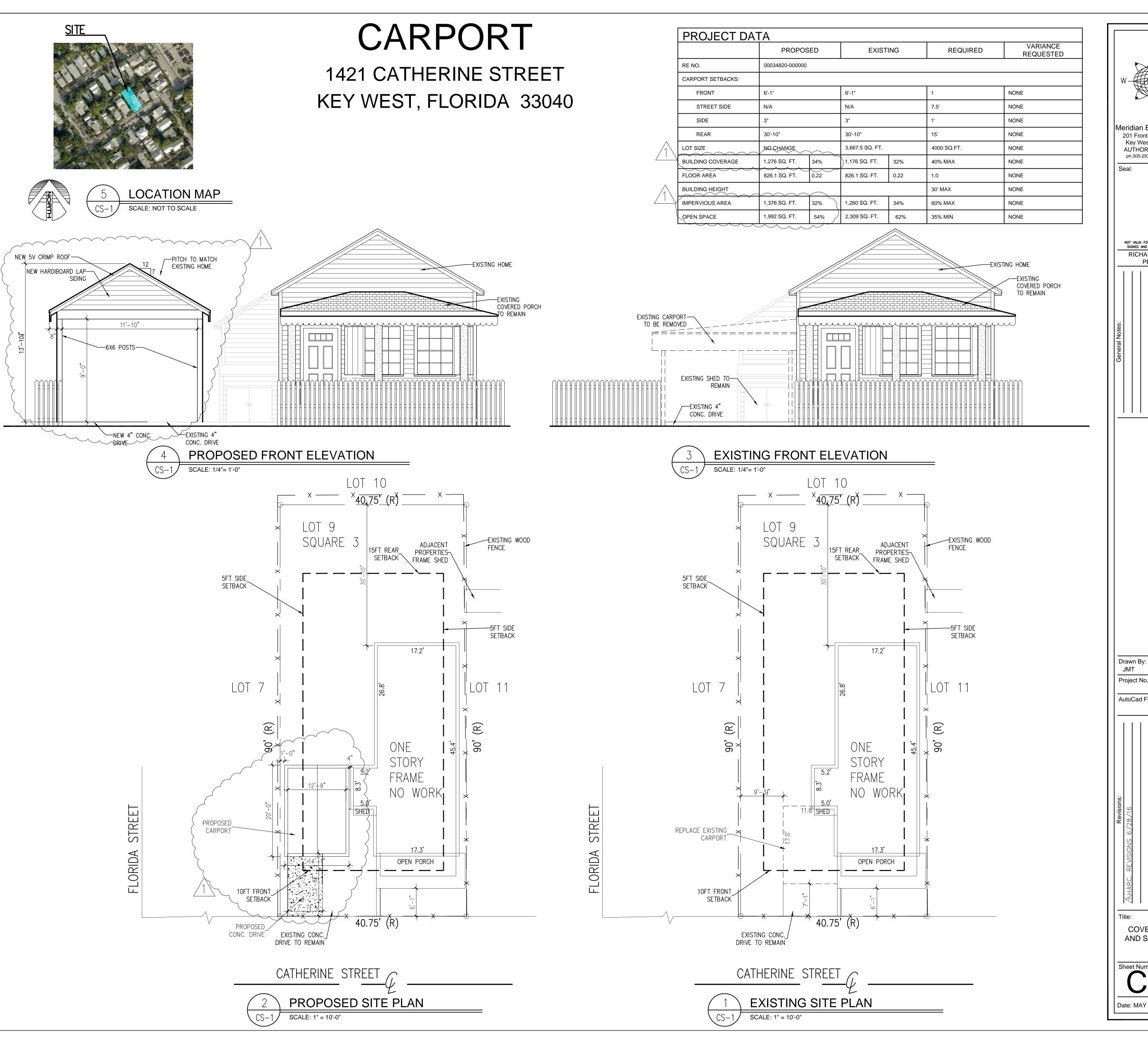
13. THE CONTRACTOR SHALL FURNISH ALL SUBCONTRACTORS WITH A COMPLETE SET OF PLANS. ALL CHANGES SHALL BE NOTED ON THE DRAWINGS AND (2) COMPLETE AS-BUILT SETS SHALL BE DELIVERED TO THE OWNER AFTER

COMPLETION OF WORK 14. THESE PLANS, AS DRAWN AND NOTED, COMPLY WITH THE BUILDING ENVELOPE ENERGY REQUIREMENTS OF THE FLORIDA MODEL ENERGY CODE. THE CONTRACTOR SHALL FAMILIARIZE HIMSELF WITH THE GOVERNING CODE IN ITS ENTIRETY AND BUILD IN ACCORDANCE WITH ALL PROVISIONS OF THIS CODE.









R

 $\bigcirc$ 

AR

Ú

Checked By:

AS NOTED

RJM

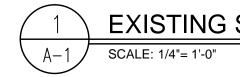
Scale:

CATI Y WE










### EXISTING SIDE ELEVATION



# **PROPOSED DESIGN**

### SITE DATA

SITE ADDRESS: 1421 CATHERINE ST. KEY WEST, FL 33040

RE: 00034820-000000 ZONING: HMDR (HISTORIC MEDIUM DENSITY RESIDENTIAL)

FLOOD ZONE: AE6 F.I.R.M.- COMMUNITY#12087C; MAP & PANEL #1516 SUFFIX K; DATE:02-18-05 SECTION/TOWNSHIP/RANGE: 5-68-25

LEGAL DESCRIPTION: KW KNIGHTS SUB PB 1-27 LOT 9 SQR 3 TR 14 SETBACKS: FRONT 10 FT; SIDE 5 FT; STREET SIDE 7.5 FT REAR 15 FT OCCUPANCY: R-3 RESIDENTIAL SINGLE FAMILY TYPE OF CONSTRUCTION: VB

### **DESIGN DATA**

THE WORK DEPICTED HEREIN WAS DESIGNED TO MEET THE REQUIREMENTS OF THE 2014 FLORIDA BUILDING CODE AND THE LATEST EDITIONS OF THE FLORIDA MODEL ENERGY CODE, FIRE CODE, LIFE SAFETY CODE AND THE NATIONAL ELECTRIC CODE. THE FOLLOWING LOADINGS WERE USED:

DESIGN LOADS: ASCE 7-10

WIND LOAD: 180 mph; 3 sec gust; EXPOSURE C; ROOF LIVE LOAD 20 PSF; DEAD LOAD 15 PSF; FLOOR LL 40 PSF SOIL BEARING CAPACITY ASSUMED 2000LBS PER SQ.FT. FEMA FLOOD DESIGN PER ASCE 24-05

### INDEX OF DRAWINGS

SHEET CS-1 - SITE PLAN, PROJECT DATA, PROPOSED FRONT ELEVATIONS SHEET A-1 - EXISTING AND PROPOSED SIDE ELEVATION

### **GENERAL NOTES**

1. THESE PLANS ARE FOR THE CONSTRUCTION AT THE LOCATION SO DESIGNATED HEREIN. 2. THE CONTRACTOR SHALL PROVIDE ALL MATERIAL, LABOR, EQUIPMENT AND SUPERVISION NECESSARY TO PROVIDE

THE WORK COMPLETE AND READY FOR USE. 3. THERE SHALL BE NO DEVIATION FROM THESE PLANS WITHOUT PRIOR APPROVAL FROM THE ENGINEER OF RECORD. 4. THE CONTRACTOR SHALL VISIT THE SITE AND BECOME FAMILIAR WITH EXISTING CONDITIONS BEFORE BID. CHECK AND VERIFY ALL DIMENSIONS AND CONDITIONS OF THE WORK SITE AND REPORT ANY DISCREPANCIES, DIFFERENCES

OR CONDITIONS THAT ARE UNSATISFACTORY OR UNSAFE. 5. NOTIFY THE ENGINEER OF RECORD IMMEDIATELY OF ANY DISCREPANCIES, DIFFERENCES, UNSATISFACTORY OR UNSAFE CONDITIONS. ANY MODIFICATIONS OR CHANGES MADE WITHOUT PRIOR WRITTEN APPROVAL FROM THE

OWNER AND ENGINEER OF RECORD SHALL NOT BE ALLOWED. ANY REWORK, RESTORATION OR OTHER IMPACT AS A RESULT OF NOT OBTAINING SUCH PRIOR APPROVAL WILL BE MADE BY THE CONTRACTOR WITHOUT ADDITIONAL COST OR COMPENSATION FROM THE OWNER. 6. THE CONTRACTOR SHALL PROVIDE FOR THE SAFETY, PREVENTION OF INJURY OR OTHER LOSS AT THE JOB TO ALL

PERSONS EMPLOYED IN THE WORK, PERSONS VISITING THE WORK AND THE GENERAL PUBLIC. THE CONTRACTOR SHALL ALSO BE RESPONSIBLE FOR THE PREVENTION OF DAMAGE, DUE TO THE WORK, TO MATERIALS OR EQUIPMENT AND OTHER PROPERTY AT THE SITE OR ADJACENT THERETO. 7. NO RESEARCH AS TO THE PRESENCE OF UNDERGROUND UTILITIES HAS BEEN INCLUDED ON OR PERFORMED FOR

THIS PROJECT. CONTRACTOR SHALL BE RESPONSIBLE FOR CALLING SUNSHINE UTILITY LOCATE SERVICE PRIOR TO ANY CONSTRUCTION WITHIN ANY PUBLIC RIGHT-OF-WAY OR OTHER AREAS WHERE UNDERGROUND UTILITIES MAY BE PRESENT (I.E. IN AND AROUND UTILITY EASEMENTS, ETC.) 8. THE GENERAL CONTRACTOR SHALL PROVIDE AN ON-SITE DUMPSTER IN A LOCATION COORDINATED WITH THE

OWNER FOR THE DISPOSAL OF REMOVED MATERIAL AND CONSTRUCTION DEBRIS. THE DUMPSTER SHALL BE EMPTIED AT APPROPRIATE INTERVALS TO PREVENT OVERFLOW AND UNSIGHTLY CONDITIONS. 9. THE CONTRACTOR SHALL PERFORM ALL WORK IN STRICT CONFORMANCE WITH THE PLANS, 2014 FLORIDA BUILDING CODE, LOCAL CODES AND ORDINANCES, MANUFACTURER RECOMMENDATIONS AND ACCEPTABLE TRADE PRACTICES.

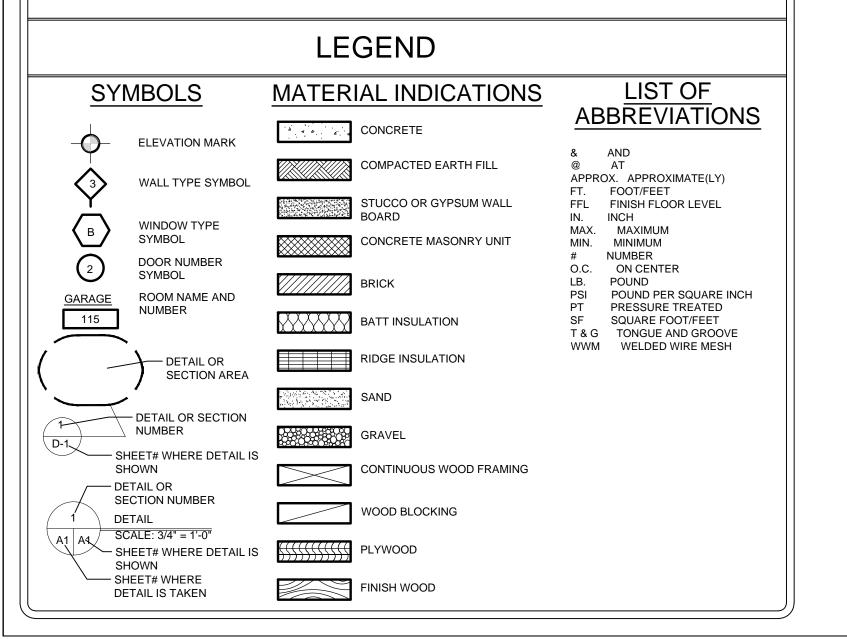
ANY CONFLICT BETWEEN THESE REQUIREMENTS AND THE MOST STRINGENT REQUIREMENTS SHALL GOVERN THE WORK.

10. SHOP DRAWINGS OF ALL PREFABRICATED STRUCTURAL FLOOR AND ROOF SYSTEMS AND MECHANICAL SYSTEMS SHALL BEAR THE SEAL OF A FLORIDA PROFESSIONAL ENGINEER AS REQUIRED BY THE 2014 FLORIDA BUILDING CODE AND SHALL BE SUBMITTED TO THE ENGINEER OF RECORD BY THE CONTRACTOR FOR APPROVAL PRIOR TO FABRICATION AND INSTALLATION.

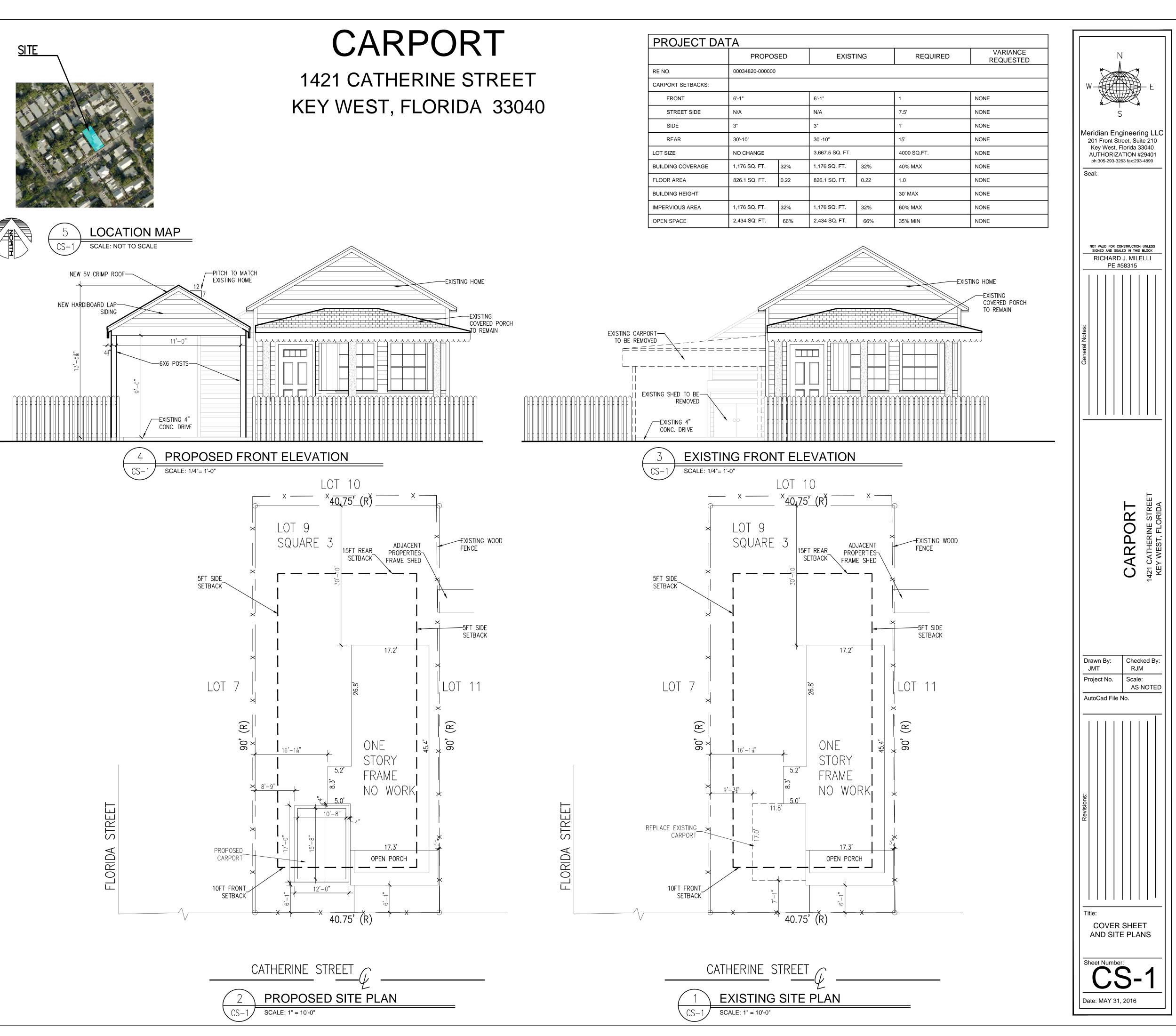
11. THE CONTRACTOR SHALL NOT SCALE DRAWINGS. ANY INFORMATION THAT THE CONTRACTOR CANNOT OBTAIN FROM DIMENSIONS, DETAIL OR SCHEDULE SHALL BE OBTAINED FROM THE ENGINEER OF RECORD. 12. THE CONTRACTOR SHALL COORDINATE THE WORK OF ALL TRADES TO PREVENT ANY CONFLICTS.

13. THE CONTRACTOR SHALL FURNISH ALL SUBCONTRACTORS WITH A COMPLETE SET OF PLANS. ALL CHANGES SHALL BE NOTED ON THE DRAWINGS AND (2) COMPLETE AS-BUILT SETS SHALL BE DELIVERED TO THE OWNER AFTER

COMPLETION OF WORK. 14. THESE PLANS, AS DRAWN AND NOTED, COMPLY WITH THE BUILDING ENVELOPE ENERGY REQUIREMENTS OF THE FLORIDA MODEL ENERGY CODE. THE CONTRACTOR SHALL FAMILIARIZE HIMSELF WITH THE GOVERNING CODE IN ITS ENTIRETY AND BUILD IN ACCORDANCE WITH ALL PROVISIONS OF THIS CODE.



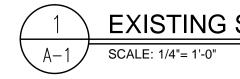
NEW 5V CRIMP ROOF-NEW HARDIBOARD LAP SIDING











### PROPOSED SIDE ELEVATION

### EXISTING SIDE ELEVATION



## NOTICING

The Historic Architectural Review Commission will hold a public hearing <u>at 5:30 p.m., June 28, 2016 at Old City</u> <u>Hall, 510 Greene Street</u>, Key West, Florida. The purpose of the hearing will be to consider a request for:

### REPLACE EXISTING CARPORT. DEMOLITION OF CARPORT.

### **FOR- #1421 CATHERINE STREET**

**Applicant – Meridian Engineering** 

Application #H16-03-0042

If you wish to see the application or have any questions, you may visit the Planning Department during regular office hours at 3140 Flagler Avenue, call 305-809-3975 or visit our website at <u>www.cityofkeywest-fl.gov</u>.

THIS NOTICE CAN NOT BE REMOVED FROM THE SITE UNTIL HARC FINAL DETERMINATION

**ADA ASSISTANCE:** It is the policy of the City of Key West to comply with all requirements of the Americans with Disabilities Act (ADA). Please call the TTY number at 800-955-8771 or 800-955-8770 (Voice) or the ADA Coordinator at 305-809-3731 at least five business days in advance for sign language interpreters, assistive listening devices, or materials in accessible format.



# PROPERTY APPRAISER INFORMATION



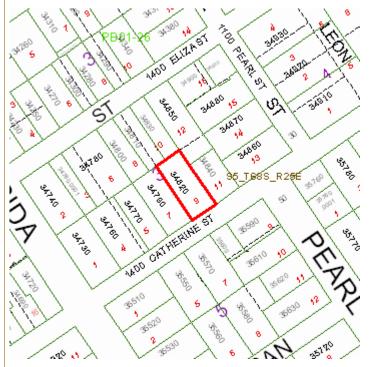
Key West (305) 292-3420 Marathon (305) 289-2550 Plantation Key (305) 852-7130

### Property Record Card -Maps are now launching the new map application version.

Alternate Key: 1035700 Parcel ID: 00034820-000000

### Ownership Details Mailing Address: DONNELLY BRENDA J 1421 CATHERINE ST KEY WEST, FL 33040-3419 Pcode: 01 - SINGLE FAMILY Millage Group: 10KW Affordable Housing: No Section-Township-Range: 05-68-25 Property Location: 1421 CATHERINE ST KEY WEST Legal Description: KW KNIGHTS SUB PB 1-27 LOT 9 SQR 3 TR 14 OR311-556-557 OR528-299D/C OR1670-304/305(ORDER) OR1706-2180/82 OR1949-2096Q/C(LG)

### Click Map Image to open interactive viewer





### Exemptions

Exemption	Amount
44 - ADDL HOMESTEAD	25,000.00
39 - 25000 HOMESTEAD	25,000.00

### **Land Details**

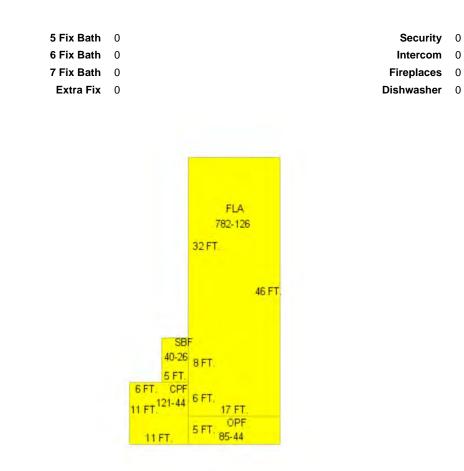
Land Use Code	Frontage	Depth	Land Area
010D - RESIDENTIAL DRY	41	92	3,739.00 SF

### **Building Summary**

Number of Buildings: 1 Number of Commercial Buildings: 0 Total Living Area: 782 Year Built: 1938

### **Building 1 Details**

Building Type Effective Age		Condition A Perimeter 126	Quality Grade 450 Depreciation % 28	
Year Built	1938	Special Arch 0	Grnd Floor Area 782	
Functional Obs	0	Economic Obs 0		
Inclusions:	R1 includes 1 3-fi	xture bath and 1 kitchen.		
Roof Type	GABLE/HIP	Roof Cover METAL	Foundation WD CONC PADS	
Heat 1	NONE	Heat 2 NONE	Bedrooms 2	
Heat Src 1	NONE	Heat Src 2 NONE		
Extra Features:				
	2 Fix Bath	0	Vacuum	0
	3 Fix Bath	0	Garbage Disposal	0
	4 Fix Bath	0	Compactor	0



Sections:

Nbr Type	Ext Wall	# Stories	Year Built	Attic	A/C	Basement %	Finished Basement %	Area
1 <u>FLA</u>	12:ABOVE AVERAGE WOOD	1	1989	Ν	Y	0.00	0.00	782
2 <u>OPF</u>		1	1989	Ν	Ν	0.00	0.00	85
3 <u>CPF</u>		1	1989	Ν	Ν	0.00	0.00	121
4 <u>SBF</u>		1	1989	Ν	Ν	0.00	0.00	40

### **Misc Improvement Details**

Nbr	Туре	# Units	Length	Width	Year Built	Roll Year	Grade	Life
1	WD2:WOOD DECK	280 SF	14	20	1986	1987	2	40
2	PT3:PATIO	44 SF	0	0	1954	1955	2	50
4	FN2:FENCES	100 SF	25	4	2000	2001	2	30

### **Appraiser Notes**

### **Building Permits**

Date

Date

Bldg Number

Amount Description

Notes

	Issued	Completed			
06-0243	01/23/2006	07/07/2006	5,000	Residential	HURRICANE REPAIRS INSTALL /8 PLYWOOD & INSUILATION FOR NEW ROOF
06-0214	01/23/2006	07/07/2006	10,000	Residential	HURRICANE REPAIRS RE4PLACE DAMAGED ROOF WITH V-CRIMP
B933256	11/01/1993	10/01/1994	300		REPAIRS
9601984	05/01/1996	08/01/1996	10,500		RENOVATIONS
9602078	05/01/1996	08/01/1996	1,700		ROOF
0102283	06/13/2001	10/15/2001	1,000	Residential	UPGRADE ELECTRICAL SERVIC
06-4299	07/17/2006	09/28/2006	2,300		ATF-2.5 TON SPLIT SYSTEM
06-3981	06/30/2006	09/28/2006	900		ELECTRIC FOR A/C
	06-0214 B933256 9601984 9602078 0102283 06-4299	06-0243         01/23/2006           06-0214         01/23/2006           B933256         11/01/1993           9601984         05/01/1996           9602078         05/01/1996           0102283         06/13/2001           06-4299         07/17/2006	06-0243         01/23/2006         07/07/2006           06-0214         01/23/2006         07/07/2006           08-0214         01/23/2006         07/07/2006           0933256         11/01/1993         10/01/1994           9601984         05/01/1996         08/01/1996           9602078         05/01/1996         08/01/1996           0102283         06/13/2001         10/15/2001           06-4299         07/17/2006         09/28/2006	06-0243         01/23/2006         07/07/2006         5,000           06-0214         01/23/2006         07/07/2006         10,000           B933256         11/01/1993         10/01/1994         300           9601984         05/01/1996         08/01/1996         10,500           9602078         05/01/1996         08/01/1996         1,700           0102283         06/13/2001         10/15/2001         1,000           06-4299         07/17/2006         09/28/2006         2,300	06-0243         01/23/2006         07/07/2006         5,000         Residential           06-0214         01/23/2006         07/07/2006         10,000         Residential           B933256         11/01/1993         10/01/1994         300           9601984         05/01/1996         08/01/1996         10,500           9602078         05/01/1996         08/01/1996         1,700           0102283         06/13/2001         10/15/2001         1,000         Residential           06-4299         07/17/2006         09/28/2006         2,300         2,300

### **Parcel Value History**

Certified Roll Values.

### View Taxes for this Parcel.

Roll Year	Total Bldg Value	Total Misc Improvement Value	Total Land Value	Total Just (Market) Value	Total Assessed Value	School Exempt Value	School Taxable Value
2015	86,032	1,961	297,459	385,452	271,402	25,000	246,402
2014	93,644	1,797	222,626	318,067	269,248	25,000	244,248
2013	94,759	1,807	329,032	425,598	265,269	25,000	240,269
2012	96,989	1,818	299,120	397,927	260,835	25,000	235,835
2011	96,989	1,832	194,428	293,249	253,238	25,000	228,238
2010	98,760	2,111	148,625	249,496	249,496	25,000	224,496
2009	109,761	2,215	297,251	409,227	263,495	25,000	238,495
2008	105,086	2,358	403,812	511,256	263,232	25,000	238,232
2007	129,435	2,461	598,240	730,136	255,565	25,000	230,565
2006	247,824	2,310	355,205	605,339	189,036	25,000	164,036
2005	232,404	2,403	299,120	533,927	242,070	25,000	217,070
2004	154,200	2,532	205,645	362,377	235,019	25,000	210,019
2003	143,920	2,625	89,736	236,281	230,637	25,000	205,637
2002	132,837	2,754	84,128	219,719	219,719	25,000	194,719
2001	130,831	2,507	84,128	217,466	217,466	0	217,466
2000	130,831	2,168	56,085	189,084	101,789	25,500	76,289
1999	127,913	2,178	56,085	186,175	99,113	25,500	73,613
1998	113,196	1,724	56,085	171,005	97,553	25,500	72,053
1997	99,047	1,547	48,607	149,201	95,923	25,500	70,423
1996	47,668	1,180	48,607	97,455	93,130	25,500	67,630
1995	43,431	1,102	48,607	93,140	90,859	25,500	65,359
1994	38,841	1,023	48,607	88,471	88,471	25,500	62,971
1993	38,947	1,047	48,607	88,601	88,601	25,500	63,101
1992	38,947	1,085	48,607	88,638	88,638	25,500	63,138
1991	38,947	1,109	48,607	88,662	88,662	25,500	63,162
1990	33,618	1,146	38,325	73,089	73,089	25,500	47,589

1989	23,720	0	37,390	61,110	61,110	25,500	35,610
1988	17,905	0	30,847	48,752	48,752	25,500	23,252
1987	17,684	0	23,369	41,053	41,053	25,500	15,553
1986	17,780	0	22,434	40,214	40,214	25,500	14,714
1985	17,247	0	13,579	30,826	30,826	25,500	5,326
1984	16,135	0	13,579	29,714	29,714	25,500	4,214
1983	16,154	0	13,579	29,733	29,733	25,500	4,233
1982	16,464	0	11,769	28,233	28,233	25,500	2,733

### **Parcel Sales History**

NOTE: Sales do not generally show up in our computer system until about two to three months after the date of sale. If a recent sale does not show up in this list, please allow more time for the sale record to be processed. Thank you for your patience and understanding.

Sale Date	Official Records Book/Page	Price	Instrument	Qualification
6/22/2001	1706 / 2180	259,000	WD	Q

This page has been visited 152,168 times.

Monroe County Property Appraiser Scott P. Russell, CFA P.O. Box 1176 Key West, FL 33041-1176