

Historic Architectural Review Commission Staff Report for Item 15

То:	Chairman Bryan Green and Historic Architectural Review Commission Members
From:	Enid Torregrosa, MSHP Historic Preservation Planner
Meeting Date:	July 26, 2016
Applicant:	Affiliated Design and Construction, Agent
Application Number:	H16-03-0051
Address:	#1116 Varela Street

Description of Work:

Renovations to historic house including front porch and removal of asbestos siding. New rear addition. New pool house, pool, and deck.

Site Facts:

The house in review is a contributing resource to the historic district. The onestory frame vernacular structure was build circa 1906. The actual font porch was altered more than 50 years ago by the removal of wood elements and installation of concrete floor and metal supports. Currently the building has asbestos siding and metal jalousie windows. The southwest portion of the house is a non-historic addition. A non-historic metal shed is located on the rear south side of the lot.

Guidelines Cited on Review:

- Secretary of the Interior's Standards (pages 16-23), specifically standards 1, 9, and 10.
- Guidelines for Building exteriors (page 24), specifically guideline 1.
- Guidelines for Windows (pages 29-30), specifically guideline 3.
- Guidelines for Entrances, porches and doors (pages 32-33), specifically guideline 3, 4, and 5.

- Guidelines for additions, alterations and new construction (pages 36-38a), specifically guidelines 3, 4, 5, and 8 of page 37 and guidelines for new construction.
- Guidelines for Decks, patios, hot tubs and pools (pages 39-40), specifically guidelines 3 and 4.
- Guidelines for outbuildings (pages 40-41), specifically guidelines 1, 3, and 9.

Staff Analysis

The Certificate of Appropriateness in review is for a new one-story frame attached addition at the rear of the house. The addition will be lower in height than the main structure and the new north wall will be slightly setback from the existing north wall. The new proposed addition will be supported with concrete piers, will have hardie board siding, impact resistant windows and doors and metal v-crimp roofing system.

The plan also proposes the removal of existing asbestos siding to expose historic siding; where needed, new siding matching the historic will be installed. The plan also includes the replacement of non-original jalousie windows with new 2 over 2 wood windows. The proposal includes wood solid shutters for all windows. The front porch will be renovated by the removal of non-original metal supports and their replacement with wooden posts. Exterior colors for the house are included in the application.

The design also includes an accessory structure that will be three inches lower than the main house. This building will replace an existing dilapidated metal structure located on the rear side. The pool house will have hardi siding and on the upper portion hardi boards installed vertically. Impact resistant windows and doors, and metal v-crimp are also specified for the ancillary building.

The plan includes a swimming pool and deck at the rear portion of the lot and not visible from the street.

Consistency with Guidelines

It is staff's opinion that the proposed design meets the cited Secretary of the Interior's standards and guidelines for additions and new construction. The proposed rear addition will have a scale and mass that is appropriate to the existing building and surrounding structures. The proposed removal of metal supports on the front porch and replacement with wood posts will give the house a more accurate traditional porch. The change of metal jalousie windows to wood units will improve the visual appearance of the historic house.

The proposed addition will not be visible from the street and its scale and mass will not outshine or minimize the historic house or surrounding adjacent buildings. Although the footprint of the addition is almost as long as the existing house, it will not obscure any character defining features of the historic fabric.

Staff finds that the proposed pool house, deck and pool, all comply with cited guidelines. The scale and mass of the proposed pool house will not detract from adjacent structures and will be located on the rear of the lot. The pool and decks will be also located on the rear of the lot and will not be visible from Varela Street.

APPLICATION

COMBINATION APPLICATION: FLOODPLAIN, CONSTRUCTION AND HARC \$50.00 APPLICATION FEE NON-REFUNDABLE 2.289 OF THE CIP ARC PERMIT NUMBER BUILDING PERMIT NUMBER TIAL & DATE HOU3000-51 City of Key West 9 1110 H 3140 FLAGLER AVENUE FLOODPLAIN PERMIT **REVISION** # KEY WEST, FLORIDA 33040 Phone: 305.809.3956 FLOOD ZONE PANEL # ELEV. L. FL SUBSTANTIAL IMPROVEMENT WEST.F www.cityofkeywest-fl.gov YES NO # OF UNITS ADDRESS OF PROPOSED PROJECT: 1116 VAPELA ST **RE # OR ALTERNATE KEY:** 1038768 LSHAWH HARMAL NAME ON DEED: PHONE NUMBER (443 0.986 EMAI OWNER'S MAILING ADDRESS: GOLF COUPSE FD: 10257 Sha w/n@ bahia marina com OCEAN CITY, MD 21842 AFFILIATED DESIGN 9 CONTRACTOR COMPANY NAME: PHONE NUMBER ON STRUCTION THAMAGERS 305) CONTRACTOR'S CONTACT PERSON: EMAIL DAP CASTILUD davcast PHONE NUMBER ARCHITECT / ENGINEER'S NAME: JAMES C. KEY HOUDS EMAIL ARCHITECT / ENGINEER'S ADDRESS: 22972 HWY AS im@reynolds engineering services ·COM WOJOE 33042 FL HARC: PROJECT LOCATED IN HISTORIC DISTRICT OR IS CONTRIBUTING: XYES NO (SEE PART C FOR HARC APPLICATION.) CONTRACT PRICE FOR PROJECT OR ESTIMATED TOTAL FOR MAT'L., LABOR & PROFIT: FLORIDA STATUTE 837.06: WHOEVER KNOWINGLY MAKES A FALSE STATEMENT IN WRITING AND WITH THE INTENT TO MISLEAD A PUBLIC SERVANT IN THE PERFORMANCE OF HIS OR HER OFFICIAL DUTY SHALL BE GUILTY OF A MISDEMEANOR OF THE SECOND DEGREE PUNISHABLE PER SECTION 775.082 OR 775.083. PROJECT TYPE: X, ONE OR TWO FAMILY MULTI-FAMILY COMMERCIAL X NEW X REMODEL CHANGE OF USE / OCCUPANCY ADDITION SIGNAGE WITHIN FLOOD ZONE X) DEMOLITION SITE WORK X INTERIOR *WEXTERIOR* AFTER-THE-FACT DETAILED PROJECT DESCRIPTION INCLUDING QUANTITIES, SQUARE FOOTAGE ETC., RENOVATE EXISTING HOME. PEMOVE EXT ENTEMEN PORTLON OF HOME G. HOM ISTOPIC METAL OVTBUILDING, CONSTRUCT STOP HUUSER ADDI ACCESSORT STRUCTURE POOL HOUSE DETACHED I'VE OBTAINED ALL NECESSARY APPROVALS FROM ASSOCIATIONS, GOV'T AGENCIES AND OTHER PARTIES AS APPLICABLE TO COMPLETE THE DESCRIBED PROJECT:

OWNER PRINT NAME:	QUALIFIER PRINT NAME: DAR CASOLUO
OWNER SIGNATURE:	QUALIFIER SIGNATURE:
Notary Signature as to owner:	Notary Signature as to qualifier:
STATE OF FLORIDA; COUNTY OF MONROE, SWORN TO AND SCRIBED BEFORE ME THIS DAY OF, 20	STATE OF FLORIDA; COUNTY OF MONROE, SWORN TO AND SCRIBED BEFORE ME THIS DAY OF 20
Personally known or producedas identification.	Personally known in produced

PART B: SUPPLEMENTARY PROJECT DETAILS TO AVOID DELAYS / CALL-BACKS

PROPERTY STRUCTURES AFF	CTED BY PROJECT: X MAIN STRUCTURE XACCESSORY STRUCTURE SITE
ACCESSORY STR	UCTURES: 10 GARAGE / CARPORT 10 DECK 10 FENCE OUTBUILDING / SHED
FENCE STRUCTUR	ES: 10 4 FT. 6 FT. SOLID 6 FT. / TOP 2 FT. 50% OPEN
POOLS: <u>20</u> INGR PUBLIC POOLS REQUI	OUNDABOVE GROUNDSPA / HOT TUBPRIVATEPUBLIC RE BD. OF HEALTH LICENSE APPLICATION AT TIME OF CITY APPLICATION. RE BD. OF HEALTH LICENSE PRIOR TO RECEIVING THE CITY CERTIFICATE OF OCCUPANCY.
ROOFING: X	NEW ROOF-OVER TEAR-OFF REPAIR AWNING
X	5 V METALASPLT. SHGLSMETAL SHGLSBLT. UPTPOOTHER
FLORIDA ACCESSI	BILITY CODE: 20% OF PROJECT FUNDS INVESTED IN ACCESSIBILITY FEATURES.
SIGNAGE:	OF SINGLE FACE# OF DOUBLE FACE REPLACE SKIN ONLY BOULEVARD ZONE POLEWALL PROJECTINGAWNINGHANGINGWINDOW T. OF EACH SIGN FACE:

SUBCONTRACTORS / SPECIALTY CONTRACTORS SUPPLEMENTARY INFORMATION:

MECHANICAL: ____DUCTWORK ___COMMERCIAL EXH. HOOD ____INTAKE / EXH. FANS ____ LPG TANKS A / C: ____COMPLETE SYSTEM ____AIR HANDLER ____CONDENSER _____MINI-SPLIT ELECTRICAL: ____LIGHTING ___RECEPTACLES ____HOOK-UP EQUIPMENT ___LOW VOLTAGE SERVICE: ___OVERHEAD ___UNDERGROUND ___1 PHASE ____3 PHASE _____AMPS PLUMBING: ___ONE SEWER LATERAL PER BLDG. ____INGROUND GREASE INTCPTRS. ___LPG TANKS RESTROOMS: ____MEN'S ___UNISEX __ACCESSIBLE

PART C: HARC APPLICATION FOR A CERTIFICATE OF APPROPRIATENESS

APPLICATION FEES: PAINTING SINGLE FAMILY: \$10 STAFF APPROVAL: \$50 COMMISSION REVIEW \$100 PLEASE ATTACH APPROPRIATE VARIANCES / RESOLUTIONS FROM HARC, PLANNING BOARD OR TREE COMMISSION. ATTENTION: NO BUILDING PERMITS WILL BE ISSUED PRIOR TO HARC APPROVAL.

PLEASE SEND ELECTRONIC SUBMISSIONS TO: <u>harc@cityofkeywest-fl.gov</u> INDICATE TYPE OF CERTIFICATE. OF APPROPRIATENESS: <u>©</u>GENERAL <u>×</u>DEMOLITION __SIGN <u>×</u>PAINTING __OTHER

ADDITIONAL INFORMATION:_

ARCHITECTURAL FEATURES TO BE ALTERED:	OTOS OF EXISTING CONDITIONS, PLAN ORIGINAL MATERIAL:	NS, PRODUCT SAMPLES, TECHNICAL DATA
ASBESTOS SIDING	ASIBESTOS	WOOD
WINDOW DOOR TRIM	MIXED	1000

DEMOLITION: PLEASE FILL OUT THE HARC APPENDIX FOR PROPOSED DEMOLITION.

DEMOLITION OF HISTORIC STRUCTURES IS NOT ENCOURAGED BY THE HISTORIC ARCHITECTURAL REVIEW COMMISSION.

SIGNAGE: (SEE PART B) ____ BUSINESS SIGN ____ BRAND SIGN ____ OTHER: ____

BUSINESS LICENSE #

IF FAÇADE MOUNTED, SQ. FT. OF FAÇADE

Page 2 of 3

Trave outper:

There suller 7/01/16 There 14/155111

	SIGN SPECIFICATIONS	
SIGN COPY:	PROPOSED MATERIALS:	SIGNS WITH ILLUMINATION:
		TYPE OF LTG.:
		LTG. LINEAL FTG.:
MAX. HGT. OF FONTS:		COLOR AND TOTAL LUMENS:
F USING LIGHT FIXTURES PLEASE INDICATE HOW M/	ANY: INCLUDE SPEC. SHEET WITH LO	CATIONS AND COLORS.
OFFICIAL USE ONLY: APPROVED NOT APPROVED	HARC STAFF OR COMMISSION REVIEW DEFERRED FOR FUTURE CONSIDER	
IARC MEETING DATE:	HARC MEETING DATE:	ATION TABLED FOR ADD'L. INFO. HARC MEETING DATE:
REASONS OR CONDITIONS:		
TAFF REVIEW COMMENTS:	bouser is kinded as	1.21.1.4
Guideline For	additions allent	ons new construction
Ordinance for	democritica (misto	ric · non-mistorication
1010		the put materic a put

PART D: STATE OF FLORIDA OFFICIAL NOTIFICATIONS AND WARNINGS

FLORIDA STATUTE 713.135: WARNING TO OWNER: YOUR FAILURE TO RECORD A 'NOTICE OF COMMENCEMENT' MAY RESULT IN YOUR PAYING TWICE FOR IMPROVEMENTS TO YOUR PROPERTY. A NOTICE OF COMMENCEMENT MUST BE RECORDED WITH THE COUNTY RECORDER AND A COPY POSTED ON THE JOB SITE BEFORE THE FIRST INSPECTION. IF YOU INTEND TO OBTAIN FINANCING CONSULT WITH YOUR LENDER OR AN ATTORNEY BEFORE RECORDING A NOTICE.

FLORIDA STATUTE 469: ABESTOS ABATEMENT. AS OWNER / CONTRACTOR / AGENT OF RECORD FOR THE CONSTRUCTION APPLIED FOR IN THIS APPLICATION, I AGREE THAT I WILL COMPLY WITH THE PROVISIONS F. S. 469.003 AND TO NOTIFY THE FLORIDA D. E. P. OF MY INTENT TO DEMOLISH / REMOVE ASBESTOS. IN ADDITION TO THE REQUIREMENTS OF THIS PERMIT APPLICATION, THERE MAY BE DEED RESTRICTIONS AND / OR ADDITIONAL RESTRICTIONS APPLICABLE TO THIS

PROPERTY THAT MAY BE FOUND IN THE PUBLIC RECORDS OF MONROE COUNTY AND THERE MAY BE ADDITIONAL PERMITS REQUIRED FROM OTHER GOVERNMENT ENTITIES SUCH AS AQUADUCT ATHORITY, FLORIDA DEP OR OTHER STATE AGENCIES; ARMY CORPS OF ENGINEERS OR OTHER FEDERAL AGENCIES.

FEDERAL LAW REQUIRES LEAD PAINT ABATEMENT PER THE STANDARDS OF THE USDEP ON STRUCTURES BUILT PRIOR TO 1978.

	BY PLANS EXAMINER OR CHIEF BU	CBO OR PL EXAM APPROVAL		
HARC FEES:	BLDG. FEES:	FIRE MARSHAL FEE:	IMPACT FEES:	CBO OR PL. EXAM. APPROVAL:

CITY OF KEY WEST CERTIFICATE OF APPROPRIATENESS APENDIX FOR DEMOLITIONS APPLICATION NUMBER H- 16-03-005/



1116VAPELA

This document applies only to those properties located within the City of Key West Historic Zoning Districts, properties outside the historic zoning districts which are listed as contributing in the Historic Architectural Survey and or properties listed in the National Register of Historic Places.

Applications must meet or exceed the requirements outlined by the Secretary of the Interior's Standards for Rehabilitation and Guidelines for Rehabilitation and the Key West's Historic Architectural Guidelines. Once submitted, the application shall be reviewed by staff for completeness and scheduled for presentation to the Historic Architectural Review Commission for the next available meeting, unless the demolition request is for a *bona fide* Code Compliance case, in which case staff may review and approve the demolition request. **The applicant must be present at this meeting**. <u>Any person that makes</u> <u>changes to an approved Certificate of Appropriateness must submit a new application with such modifications</u>.

The filing of this application does not ensure approval as submitted. Applications that do not possess the required submittals or documentation will be considered incomplete and will not be reviewed for approval.

CRITERIA FOR DEMOLITIONS

Before any Certificate of Appropriateness may be issued for a demolition request, the Historic Architectural Review Commission must find that the following requirements are met (please review and comment on each criterion that applies);

- (1) If the subject of the application is a contributing or historic building or structure, then it should not be demolished unless its condition is irrevocably compromised by extreme deterioration or it does not meet any of the following criteria:
 - (a) The existing condition of the building or structure is irrevocably compromised by extreme deterioration.

THE WANS DO NOT HAVING WOOD SIDNE WHOLE ASBESTOS LIKE THE PEMAMOER OF THE HOUSE, THE FLOOP SYSTEM IS SUPPOPTED & PANT CADE

OR THAT THE BUILDING OR STRUCTURE;

(a) Embodies no distinctive characteristics of a type, period, or method of construction of aesthetic or historic significance in the city and is not a significant and distinguishable building entity whose components may lack individual distinction.

- KITCHEN POPTION OF HUUSE IS AN ADDITION THAT DOES HOT HAVE LEGAL CEILING HT (6-73/9") - THE OVT BUILVING WAS CONTENCTED AFTER 1962

(b) Is not specifically associated with events that have made a significant contribution to local, state, or national history.

HOT TO MY KNOWLEDGE

(c) Has no significant character, interest, or value as part of the development, heritage, or cultural characteristics of the city, state or nation, and is not associated with the life of a person significant in the past.

NOT TO MY KHOWLEDGE OF PESEAPLUS (d) Is not the site of a historic event with a significant effect upon society. HOT TO MY KNOW JENGE OF PESEAPEN (e) Does not exemplify the cultural, political, economic, social, or historic heritage of the city. HOT DO MY KNOWLEDGE OF PESEARCH (f) Does not portray the environment in an era of history characterized by a distinctive architectural style. PECONSTRUCTED ACROSS PEAR - THE OUT BUILMAR WAS HOT THEFE WY OGZ (g) If a part of or related to a square, park, or other distinctive area, nevertheless should not be developed or preserved according to a plan based on the area's historic, cultural, natural, or architectural motif. (h) Does not have a unique location or singular physical characteristic which represents an established and familiar visual feature of its neighborhood or of the city, and does not exemplify the best remaining architectural type in a neighborhood. (i) Has not yielded, and is not likely to yield, information important in history.

NO

2

CITY OF KEY WEST CERTIFICATE OF APPROPRIATENESS APENDIX FOR DEMOLITIONS APPLICATION NUMBER H-____



	(2) For a contributing historic or noncontributing building or structure, a complete construction plan for the site is approved by the Historic Architectural Review Commission.
	(a) A complete construction plan for the site is included in this application
	X Yes Number of pages and date on plans 9
	No Reason
Commission	g criteria will also be reviewed by the Historic Architectural Review Commission for proposed demolitions. The shall not issue a Certificate of Appropriateness that would result in the following conditions (please review it on each criterion that applies);
	(1) Removing buildings or structures that are important in defining the overall historic character of a district or neighborhood so that the character is diminished.
	 (2) Removing historic buildings or structures and thus destroying the historic relationship between buildings or structures and open space; and
AND	(3) Removing an historic building or structure in a complex; or removing a building facade; or removing a significant later addition that is important in defining the historic character of a site or the surrounding district or neighborhood.
	 (4) Removing buildings or structures that would otherwise qualify as contributing. H0

Nothing in this application is intended to alter the authority of the Building Official to condemn for demolition dangerous buildings, as provided in Section 102-218 of the Land Development Regulations and Chapter 14 of the Code of Ordinances.

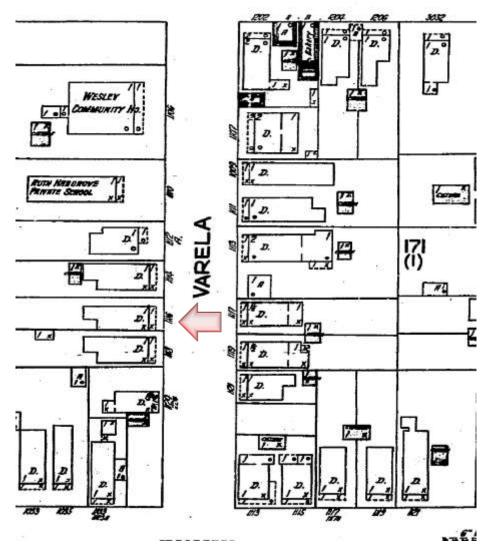
I hereby certify I am the owner of record and that the work shall conform to all applicable laws of this jurisdiction. By receiving a Certificate of Appropriateness, I realize that this project will require a Building Permit, approval **PRIOR** to proceeding with the work outlined above and that there will be a final inspection required under this application. I also understand that any changes to an approved Certificate of Appropriateness must be submitted for review.

H. S. A.	DONNE HERMAN DATE AND PRINT NAME 7/1/16
MM	FFICE USE ONLY
BUI	LDING DESCRIPTION:
O Contributing Year built BA 1926 Style	CONVIGE Listed in the NRHP Year

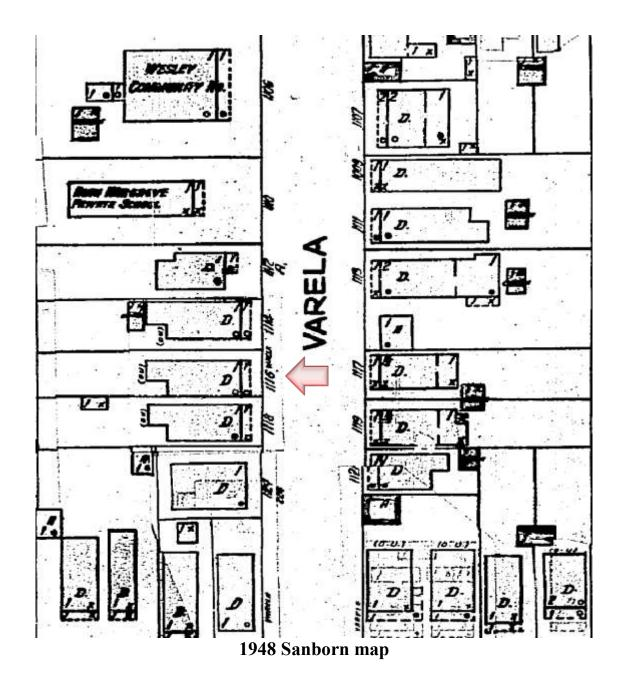
Not listed Year built	Comments
Reviewed by Staff on Notice of hearing posted First reading meeting date Second Reading meeting date TWO YEAR EXPIRATION DATE	Staff Comments

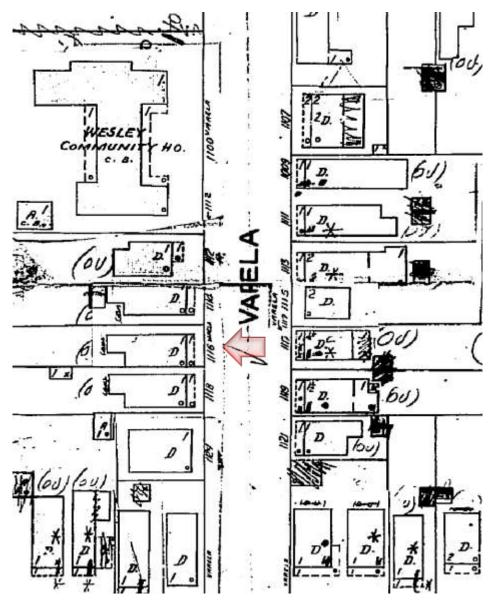
SANBORN MAPS

VIRGINIA



1926 Sanborn map





1962 Sanborn map

PROJECT PHOTOS



1116 Varela Street circa 1965. Monroe County Library

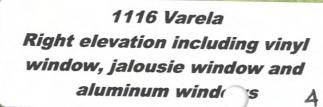


From Kitchens to Castles!!!! FL License CGCJ5/5977




16

1



2,

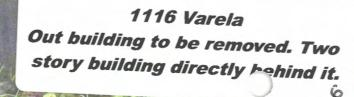



1116 Varela Left elevation of house. Remove asbestos siding and expose wood.


1116 Varela Bottom side of roof rusted through 8

1116 Varela Rear portion of house to be removed.

1116 Varela Rear right corner proposed to be removed









1116 Varela House to immediate left (south/east) \V

They are



1116 Varela Rear yard view of accessory structur to right



1116 Varela Photo taken from front porch across Varela St. facing North/East

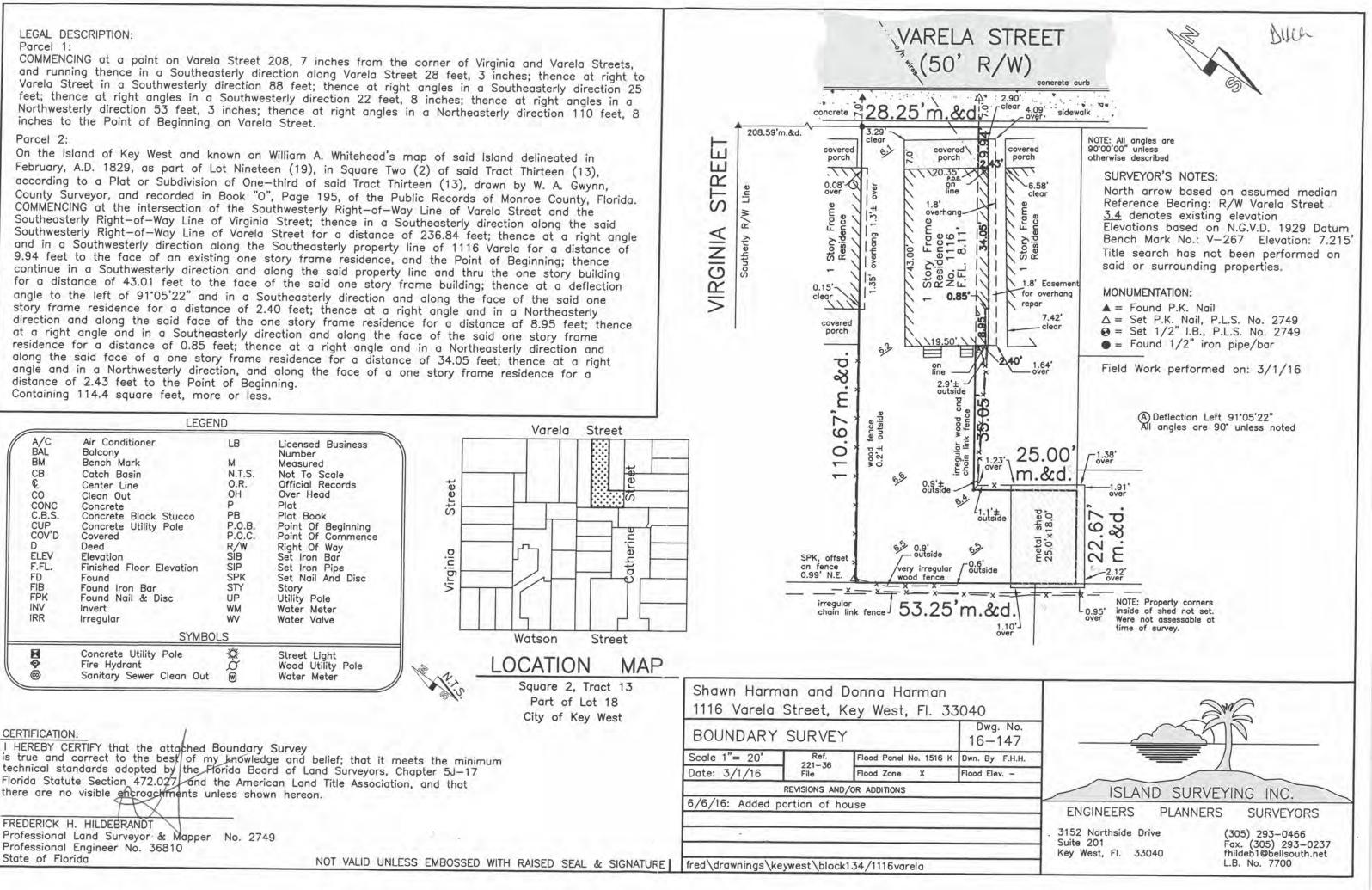
1. 1.1

1 LA

SURVEY

Varela Street in a Southwesterly direction 88 feet; thence at right angles in a Southeasterly direction 25 feet; thence at right angles in a Southwesterly direction 22 feet, 8 inches; thence at right angles in a Northwesterly direction 53 feet, 3 inches; thence at right angles in a Northeasterly direction 110 feet, 8 inches to the Point of Beginning on Varela Street.

February, A.D. 1829, as part of Lot Nineteen (19), in Square Two (2) of said Tract Thirteen (13), according to a Plat or Subdivision of One-third of said Tract Thirteen (13), drawn by W. A. Gwynn, COMMENCING at the intersection of the Southwesterly Right-of-Way Line of Varela Street and the Southeasterly Right-of-Way Line of Virginia Street; thence in a Southeasterly direction along the said



PROPOSED DESIGN

SITE CALCULATIONS

PROPOSED BUILDING USE: RESIDENTIAL ZONING: HISTORIC MEDIUM DENSITY RESIDENTIAL(HMDR)

LOT COVERAGE CALCULATIONS

TOTAL LOT SIZE 3,812.76 SQ. FT. BUILDING COVERAGE ALLOWED 1,525.10 SQ. FT. (40%) EXISTING BUILDING COVERAGE 1.506.5 SQ.FT. (39.5%) PROPOSED BUILDING COVERAGE 1,518.5 SQ. FT (39.8%)

STORM WATER CALCULATIONS

MAX. IMPER. COV. ALLOWED 2,287.65 SQ. FT. (60%)

OPEN SPACE CALCULATIONS

MIN. OPEN SPACE ALLOWED 1,334.46 SQ. FT. (35%) PROPOSED OPEN SPACE 1,345.88 SQ. FT. (35.30%) (INCLUDES ONE OFF STREET PARKING SPOT 9' x 18')

SETBACKS

FRONT- ALLOWED 10'- EXISTING 3.29' - PROPOSED 3.29' LEFT SIDE- ALLOWED 5'- EXISTING 0'-PROPOSED 0' RIGHT SIDE-ALLOWED 5'- EXISTING 10.33'- PROPOSED 5.08' REAR- ALLOWED 15'- EXISTING 57'- PROPOSED 44.5'

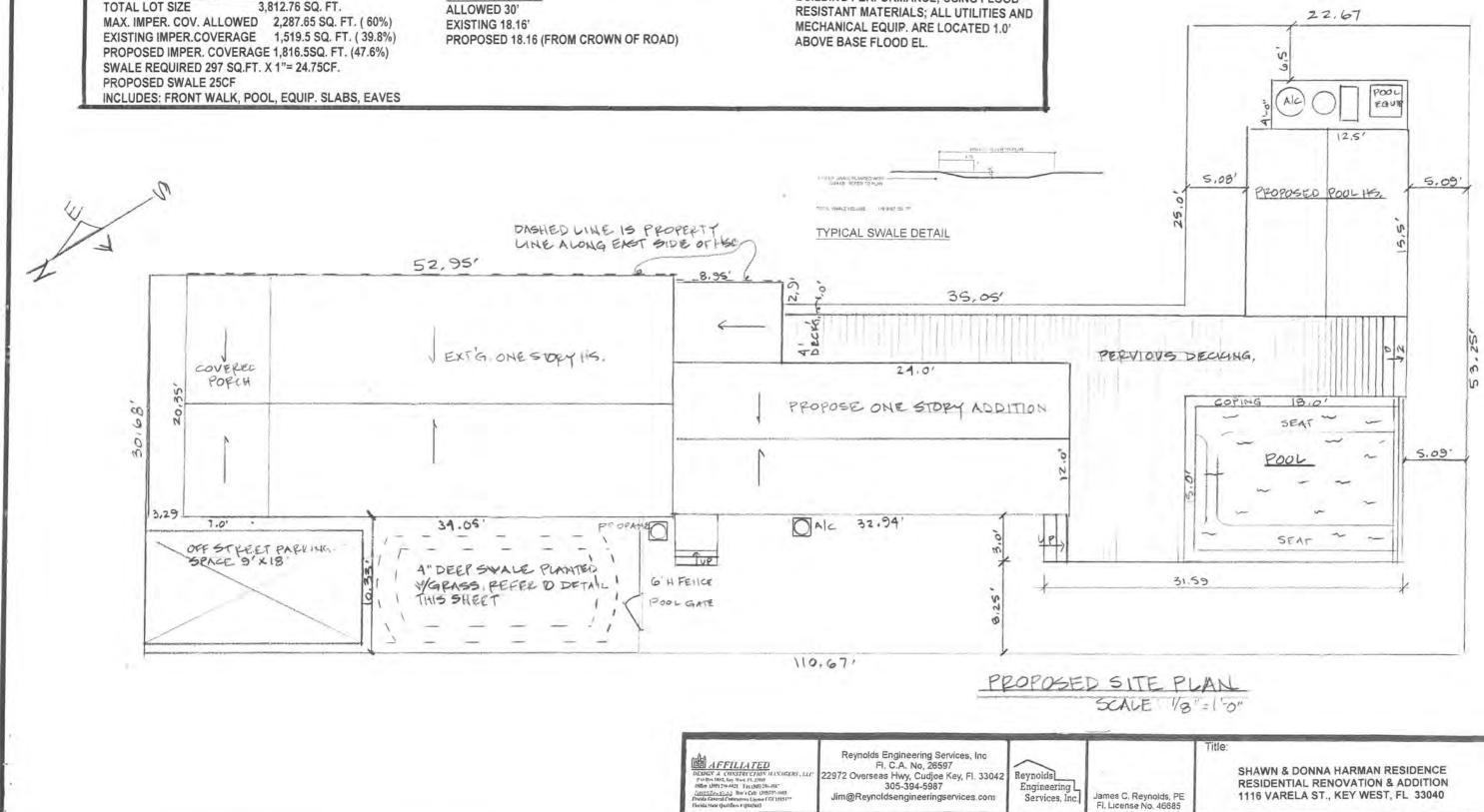
BUILDING HEIGHT

FLOOD DATA

FLOOD ZONE X BASE FLOOD ELEVATION X ZONE **EXISTING FINISHED FLOOR 8.11'** PROPOSED FINISHED FLOOR 8.11'

ASCE 24-05

THESE PLANS ARE DESIGNED IN ACCORDANCE W/ ASCE 24, WHICH EXCEEDS THE MIN. REQUIREMENTS FOR: BUILDING PERFORMANCE; USING FLOOD



06/29/16 Page HARC 10F11

LEGAL DESCRIPTION:

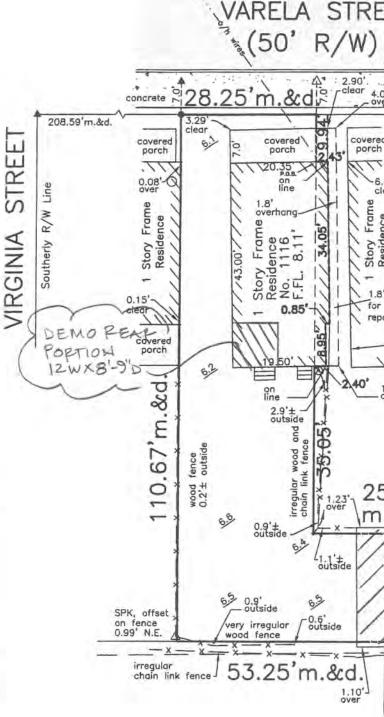
Parcel 1:

COMMENCING at a point on Varela Street 208, 7 inches from the corner of Virginia and Varela Streets, and running thence in a Southeasterly direction along Varela Street 28 feet, 3 inches; thence at right to Varela Street in a Southwesterly direction 88 feet; thence at right angles in a Southeasterly direction 25 feet; thence at right angles in a Southwesterly direction 22 feet, 8 inches; thence at right angles in a Northwesterly direction 53 feet, 3 inches; thence at right angles in a Northeasterly direction 110 feet, 8 inches to the Point of Beginning on Varela Street.

Parcel 2:

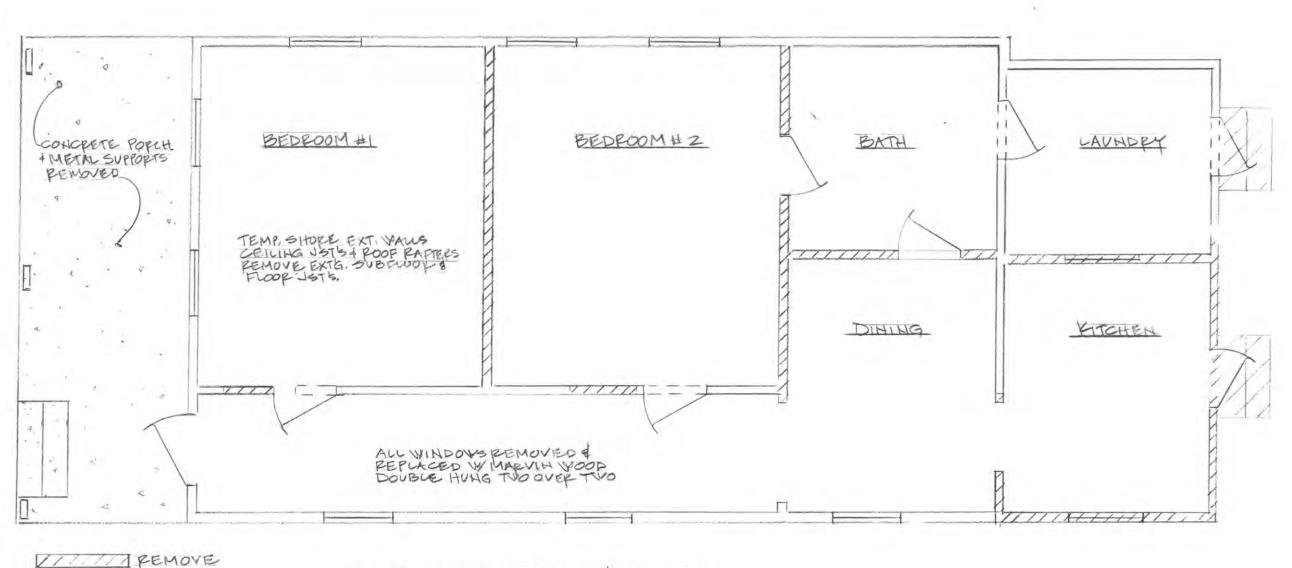
On the Island of Key West and known on William A. Whitehead's map of said Island delineated in February, A.D. 1829, as part of Lot Nineteen (19), in Square Two (2) of said Tract Thirteen (13), according to a Plat or Subdivision of One-third of said Tract Thirteen (13), drawn by W. A. Gwynn, County Surveyor, and recorded in Book "O", Page 195, of the Public Records of Monroe County, Florida. COMMENCING at the intersection of the Southwesterly Right-of-Way Line of Varela Street and the Southeasterly Right-of-Way Line of Virginia Street; thence in a Southeasterly direction along the said Southwesterly Right-of-Way Line of Varela Street for a distance of 236.84 feet; thence at a right angle and in a Southwesterly direction along the Southeasterly property line of 1116 Varela for a distance of 9.94 feet to the face of an existing one story frame residence, and the Point of Beginning; thence continue in a Southwesterly direction and along the said property line and thru the one story building for a distance of 43.01 feet to the face of the said one story frame building; thence at a deflection angle to the left of 91°05'22" and in a Southeasterly direction and along the face of the said one story frame residence for a distance of 2.40 feet; thence at a right angle and in a Northeasterly direction and along the said face of the one story frame residence for a distance of 8.95 feet; thence at a right angle and in a Southeasterly direction and along the face of the said one story frame residence for a distance of 0.85 feet; thence at a right angle and in a Northeasterly direction and along the said face of a one story frame residence for a distance of 34.05 feet; thence at a right angle and in a Northwesterly direction, and along the face of a one story frame residence for a distance of 2.43 feet to the Point of Beginning. Containing 114.4 square feet, more or less.

		3040	SWE
SURVEY		Dwg. No. 16-147	- Stp
Ref.	Flood Panel No. 1516 K	Dwn. By F.H.H.	
File	Flood Zone X	Flood Elev	
EVISIONS AND	OR ADDITIONS		ISLAND SURVEYING INC.
rtion of he	ouse		ENGINEERS PLANNERS SURVEYORS
	134/1116varela		3152 Northside Drive (305) 293-0466 Suite 201 Fax. (305) 293-0237 Key West, FL 33040 fhildebilsouth.net L.B. No. 7700 No. 7700
	Street, K SURVEY 221-36 File EEVISIONS AND	SURVEY Ref. 221-36 Flood Panel No. 1516 K	Street, Key West, Fl. 33040 SURVEY Dwg. No. 16-147 Ref. 221-36 File Flood Panel No. 1516 K Dwn. By F.H.H. Flood Zone X Flood Elev EEVISIONS AND/OR ADDITIONS



EXIGTING GITE PLAN & DEMO SCALE '' I'' = 3 Reynolds Engineering Services, Inc FI. C.A. No, 26597 22972 Overseas Hwy, Cudjoe Key, FI. 33042 305-394-5987 Jim@Reynoldsengineeringservices.com Finda Overseas Linear Contents Jim@Reynoldsengineeringservices.com James C. Reynolds, PE FI. License No. 46685

	*	
ET	12°	
oncrete cu	rtsG	
sidewo	alk ,	
	NOTE: All angles are 90'00'00" unless otherwise described	
	SURVEYOR'S NOTES:	<i>c.</i>
3* r	North arrow based on assumed medi Reference Bearing: R/W Varela Street <u>3.4</u> denotes existing elevation Elevations based on N.G.V.D. 1929 Do Bench Mark No.: V-267 Elevation: 7 Title search has not been performed said or surrounding properties.	otum 1.215
Easement verhang	MONUMENTATION:	
7.42' clear	 ▲ = Found P.K. Nail △ = Set P.K. Nail, P.L.S. No. 2749 ④ = Set 1/2" I.B., P.L.S. No. 2749 ● = Found 1/2" iron pipe/bar 	
64' er	Field Work performed on: 3/1/16	
.00' &d.	All angles are 90° unless noted	
47	1.91' over	
25.0'x18.0'	DEMOZS'X IB' BVILDING	
x	NOTE: Property corners 0.95' inside of shed not set. over Were not assessable at time of survey.	
PLA 20'	IN	
Title	Dat	e:
	SHAWN & DONNA HARMAN RESIDENCE RESIDENTIAL RENOVATION & ADDITION 1116 VARELA ST., KEY WEST, FL 33040	6/29/16
		HARC 2 OF11



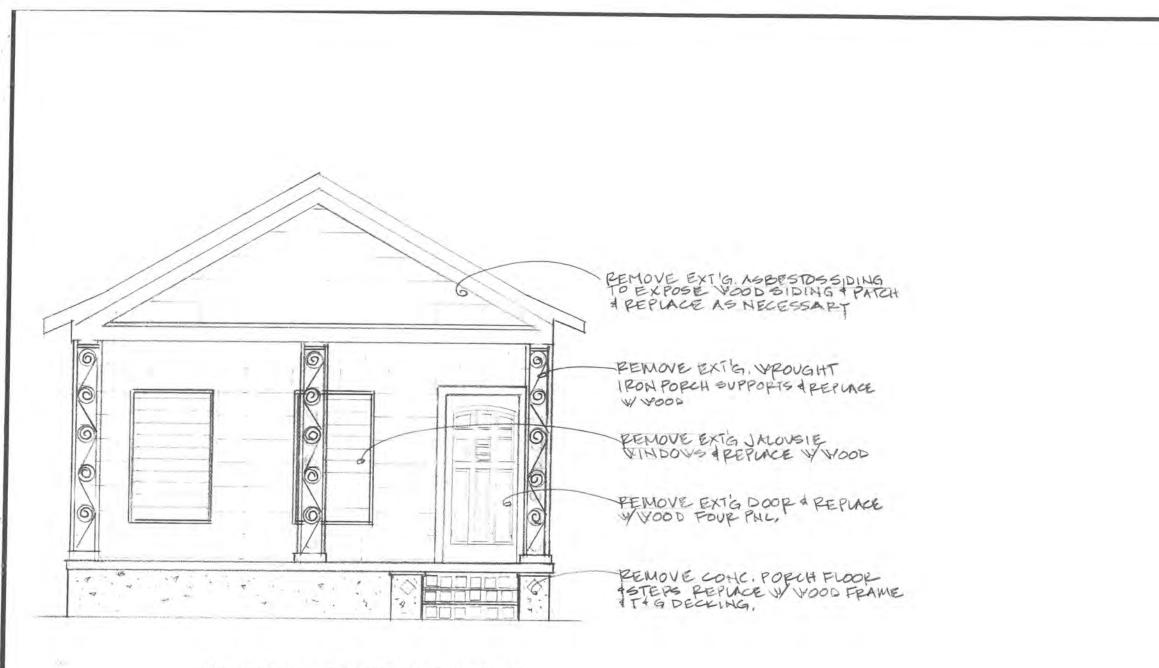
EXISTING FLOOR PLAN/DEMO PLAN SCALE: 14"=1'-0"

E = I I INFILL

4



Title:		Date:
	SHAWN & DONNA HARMAN RESIDENCE	06/29/16
	RESIDENTIAL RENOVATION & ADDITION 1116 VARELA ST., KEY WEST, FL 33040	Page: HARC 30F11



EXISTING FRONT ELEVATION SCALE: 119"=1-0"

1.011



tle:	Date:
SHAWN & DONNA HARMAN RESIDENCE RESIDENTIAL RENOVATION & ADDITION	06/29/16
1116 VARELA ST., KEY WEST, FL 33040	Page: HARC 40F11

EXT'G. HISTOPIC POPTION OF HOUSE TO PEMALN (64) DH 3664 DH 3664 7'-0" @ DH3664 6×6 WOOD POST BEDROOMHI BEDFOOM#2 DH3664 1x4 TAG PT WOOD DECKING W DH3664 (DN 0 @ PH 3664 (B DH 3664

		Door & Window Sched	ule	
Opening	Size (W x H)	Source	Туре	Finish
A	6'-0"x 2'-0"	CGI or PGT	Horizontal Roller	White
В	B'-0" x 8'0"	CGI or PGT	Slider	White
C	6'-0" x 2'-0"	CGI or PGT	Horizontal Roller	White
D	3'-0" x 6'-8"		Outswing	Wood
E	3"-0" x 5'-4"	Marvin or equal	Double Hung	Wood
F	3'-0" x 5'-4"	Marvin or equal	Double Hung	Wood
G	3'-0" x 5'-4"	Marvin or equal	Double Hung	Wood
H	3'-0" x 5'-4"	Marvin or equal	Double Hung	Wood
1	3'-0" x 5'-4"	Marvin or equal	Double Hung	Wood
1	4'-0" x 4'-6"	CGI or PGT	Horizontal Roller	White
K	8'-0" x 8'-0"	CGI or PGT	Slider	White
L	6'-0" x 2'-0"	CGI or PGT	Horizontal Roller	White
M	6'-0" x 2'-0"	CGI or PGT	Horizontal Roller	White
N	3'-0" x 8'-0"	CGI or PGT	Outswing	White
0	3'-0" x 5'-4"	Marvin or equal	Double Hung	Wood
P	3'-0" x 5'-4"	Marvin or equal	Double Hung	Wood
Q	3'-0" x 5'-4"	Marvin or equal	Double Hung	Wood
R	3'-0" x 3'-0"	CGI or PGT	Single Hung	White
S	3'-0" x 5'-0"	CGI or PGT	Single Hung	White
Г	3'-0" x 5'-0"	CGI or PGT	Single Hung	White
U	6'-0" x 2'-0"	CGI or PGT	Horizontal Roller	White
V	6'-0" x 2'-0"	CGI or PGT	Horizontal Roller	White

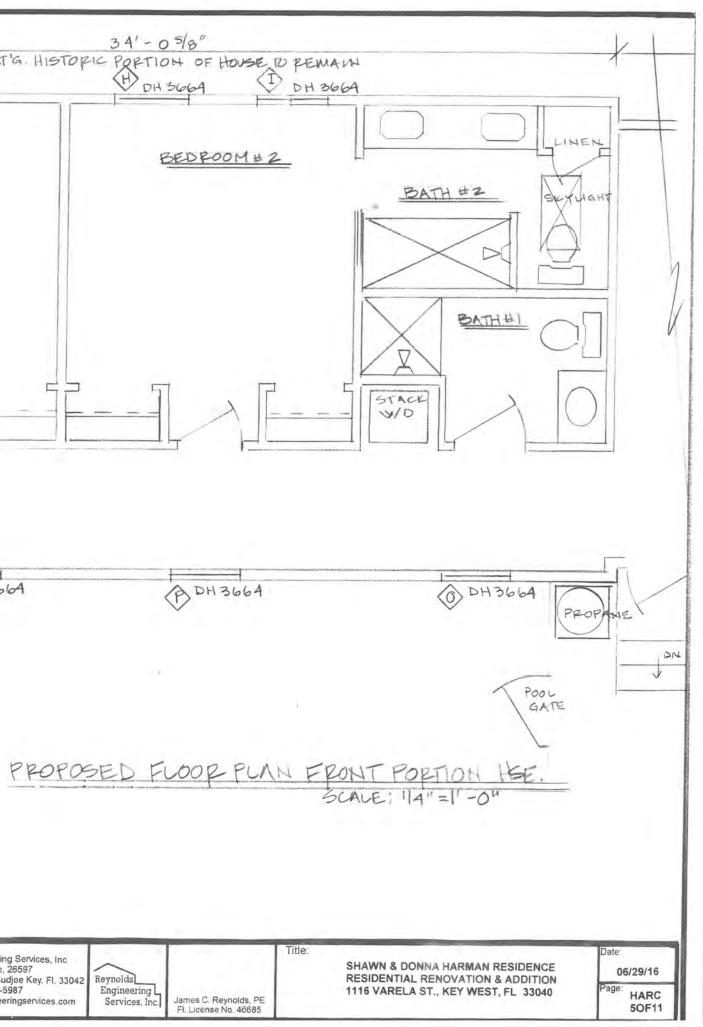
1.

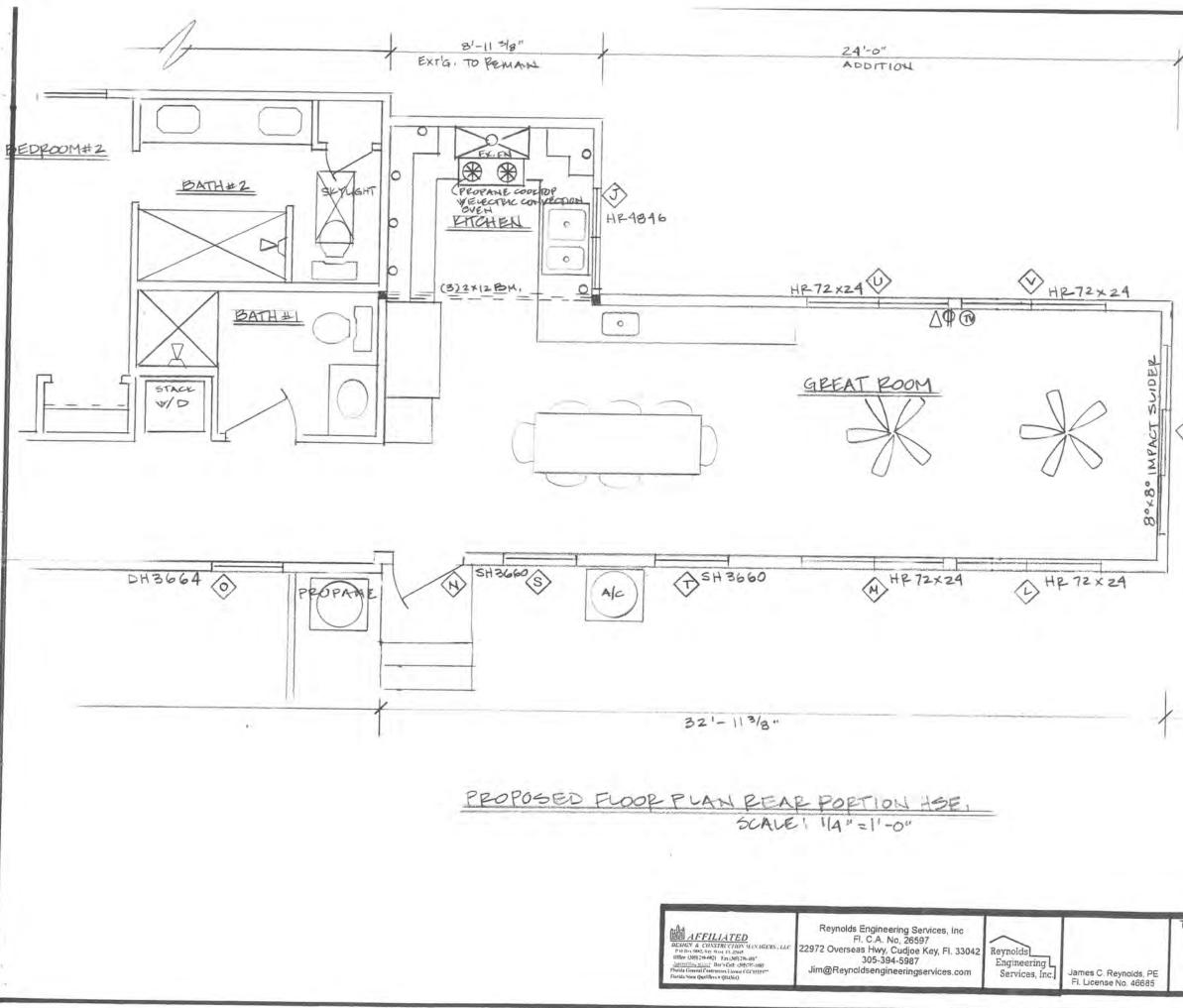
James C. Reynolds, PE Fl, License No. 46685

22972 Overs
Jim@Reyr

т

olds Engineering Services, Inc Fl. C.A. No, 26597 rseas Hwy, Cudjoe Key, Fl. 33042 305-394-5987 cynoldsengineeringservices.com Reynolds Engineering Services, Inc.

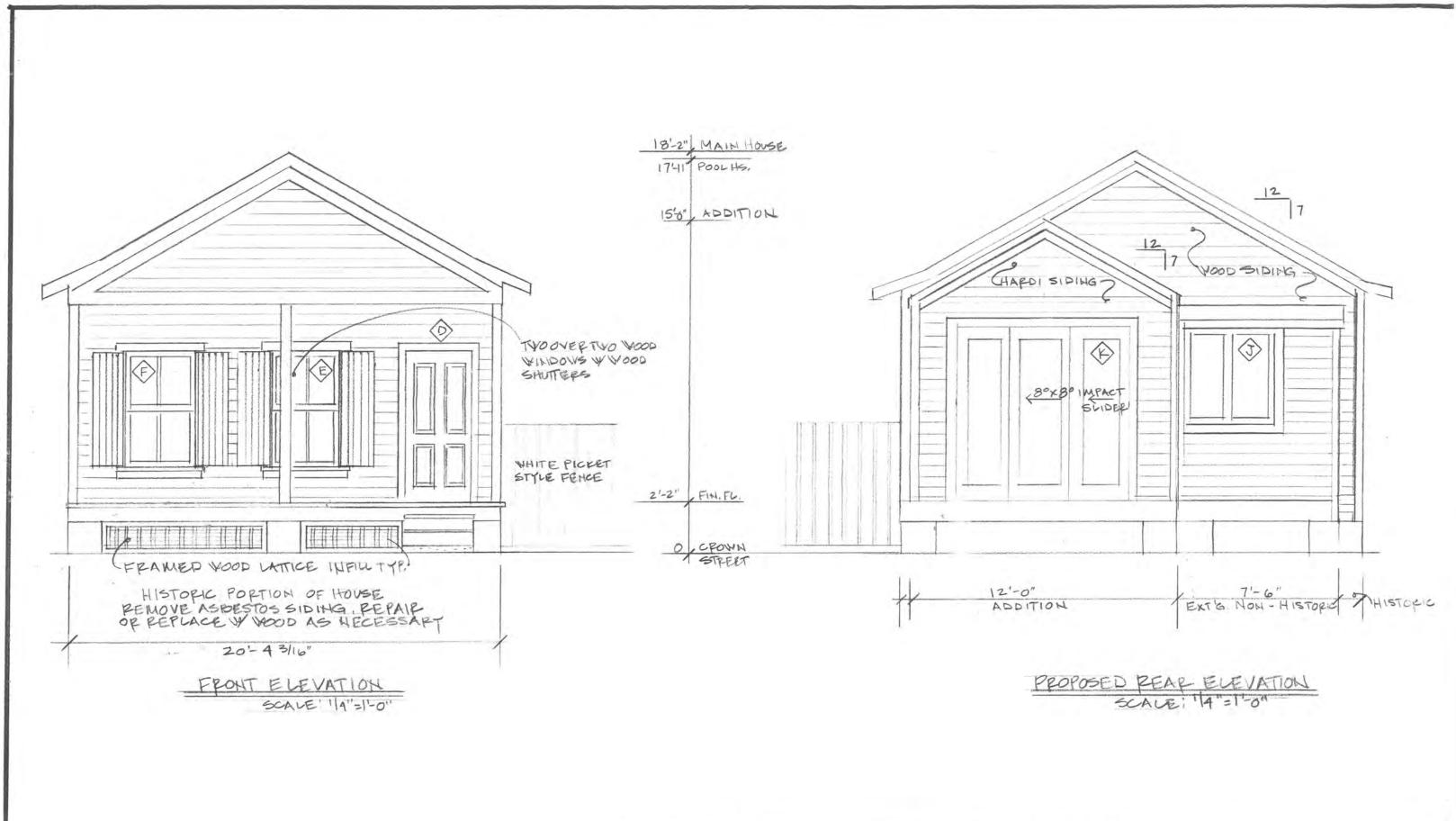





Date:	
0	6/29/16
Page	
	HARC
	60F11


Title:

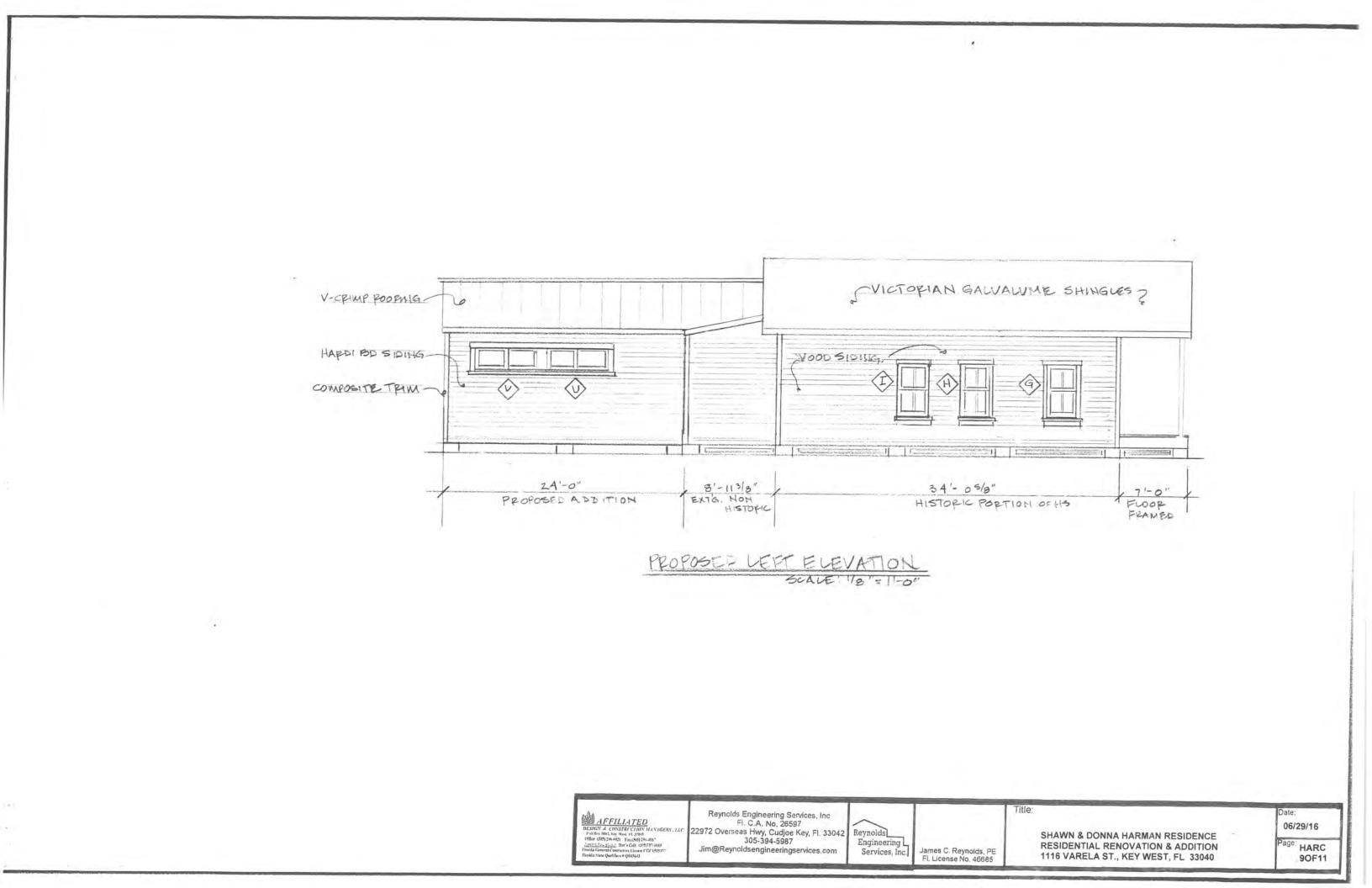
SHAWN & DONNA HARMAN RESIDENCE RESIDENTIAL RENOVATION & ADDITION 1116 VARELA ST., KEY WEST, FL 33040

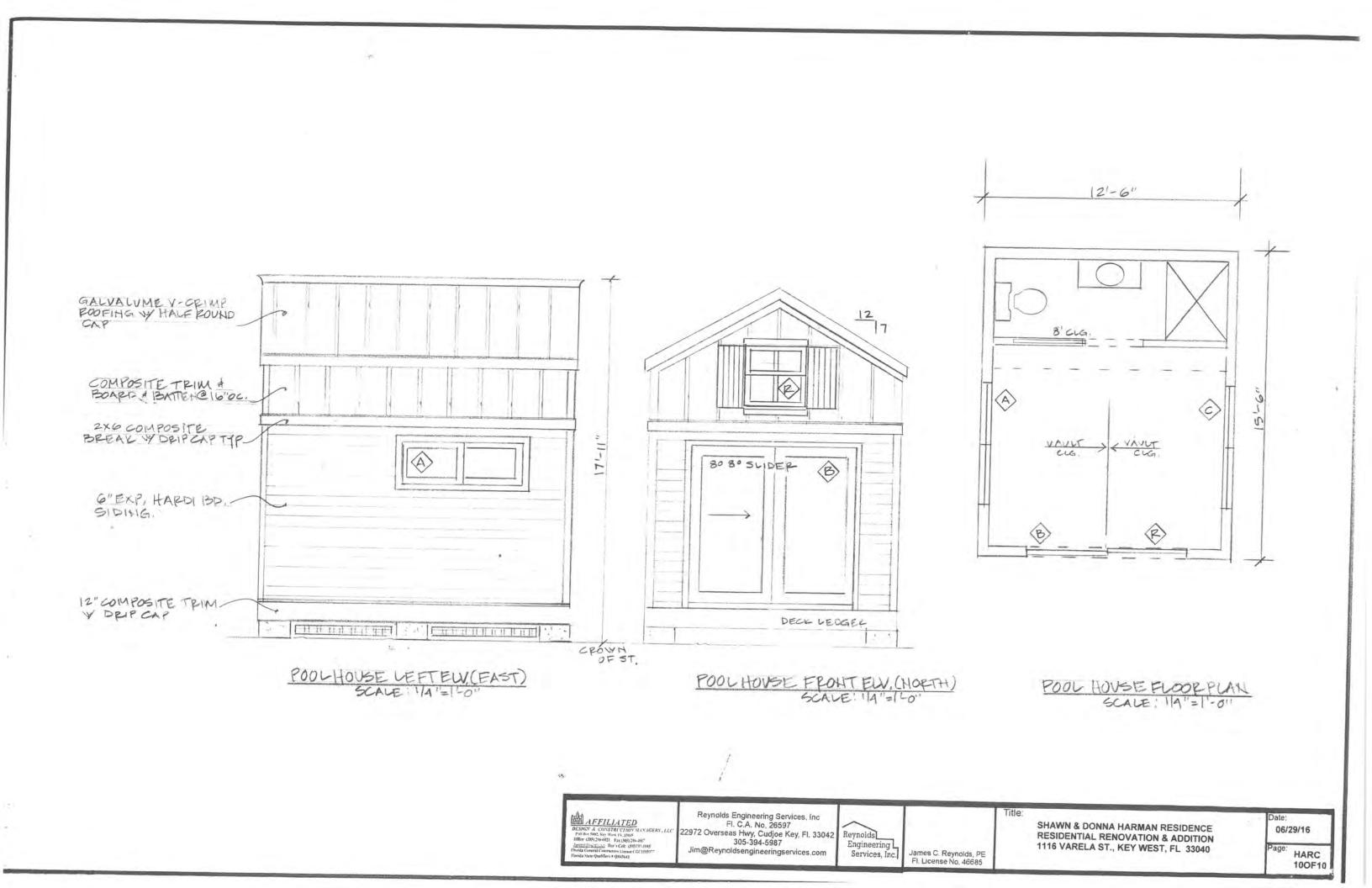




Vier	OPIAN GALVALVME SHING	iles ?	- 1 <u>1 1 1 1 1</u>	- i - i - i - i - i		GALVALUME V- CRIMP ROOFING
						HARDI BO. SIDING
7'-0" FLOOP FE ANY ED	33'- 7"8" HISTOPIC POPTION OF		Proposed	32'-1136" PEMODELA ADI	-1 - 1 1.	16,13' DNS
	. PEO	POSED RIGHT	ELEVATI SCALE; 1/8"=	0NL 1'-0"	7 2	










	1	
		÷
tle:		Date:
	SHAWN & DONNA HARMAN RESIDENCE RESIDENTIAL RENOVATION & ADDITION 1116 VARELA ST., KEY WEST, FL 33040	06/29/16 Page: HARC 110F11

1116 VAPELA



BOARD & BATTEN STYLE SHUTTERS ON ALL VOOD WINDOWS ON HISTOPIC POPTION OF HOUSE

1116 Varela St.

Historical Architectural Review Selections

Meeting July 26, 2016

All Siding: Powder Pink

Powder Pink 82RR 76/111



Note: All Impact Windows and Doors will be white

Front Door: Stained Chestnut

Front Porch Ceiling: Ice Blue

Shutters: MQ5-7

Front Porch Floor: Stonehedge

Rear decking: Azek Slate Gray



ULTRA PURE WHITE®

R31







Slate Gray

NOTICING



The Historic Architectural Review Commission will hold a public hearing <u>at 5:30 p.m., July 26, 2016 at Old</u> <u>City Hall, 510 Greene Street</u>, Key West, Florida. The purpose of the hearing will be to consider a request for:

HISTORIC RENOVAT ONS HOUSE INCI DING FRONT **ASBESTOS REMOVAL OF** SIDING. NEW REAR HOUSE. PARTIAL P()()| AND DE DEMOLITION REAR DUSE. OF DILAPIDATED ACCESSORY ST `RIJ(URE. FOR- #1116 VARELA STREET

Applicant – Affiliated Design & Construction Application #H16-03-0051

If you wish to see the application or have any questions, you may visit the Planning Department during regular office hours at 3140 Flagler Avenue, call 305-809-3973 or visit our website at <u>www.cityofkeywest-fl.gov</u>.

THIS NOTICE CAN NOT BE REMOVED FROM THE SITE UNTIL HARC FINAL DETERMINATION

ADA ASSI STANCE: It is the policy of the City of Key West to comply with all requirements of the Americans with Disabilities Act (ADA). Please call the TTY number at 800-955-8771 or 800-955-8770 (Voice) or the ADA Coordinator at 305-809-3731 at least five business days in advance for sign language interpreters, assistive listening devices, or materials in accessible format.

HARC POSTING AFFIDAVIT

STATE OF FLORIDA: COUNTY OF MONROE:

BEFORE ME, the undersigned authority, personally appeared, Dar Castillo, who, first being duly sworn, on oath, depose and says that the following statements are true and correct to the best of his/her knowledge and belief:

1. That a legal notice for Public Notice of Hearing of the Historic Architectural Review Commission (HARC) was placed on the following address: 1116 Varela Street on the 20th day of July, 2016.

This legal notice(s) contained an area of at least 8.5"x11".

The property was posted to notice a public hearing before the Key West Historic Architectural Review Commission to be held on July 26, 2016.

The legal notice(s) is/are clearly visible from the public street adjacent to the property.

The Certificate of Appropriateness number for this legal notice is H16-03-0051.

A photograph of that legal notice posted in the property is attached hereto.

Signed Name of Affiant:

Date: 07/20/16 Address: 1503 Washington Street City: Key West State, Zip: Florida, 33040


The forgoing instrument was acknowledged before me on this 20^{-7} day of ,20/6 . Naly

By (Print name of Affiant) Dar Castillo, who is personally known to me or has produced as identification and who did take an oath.


NOTARY PUBLIC Sign Name:

Print Name:

HEHNSICN ENI Notary Public - State of Florida (seal) My Commission Expires: 03/08/19

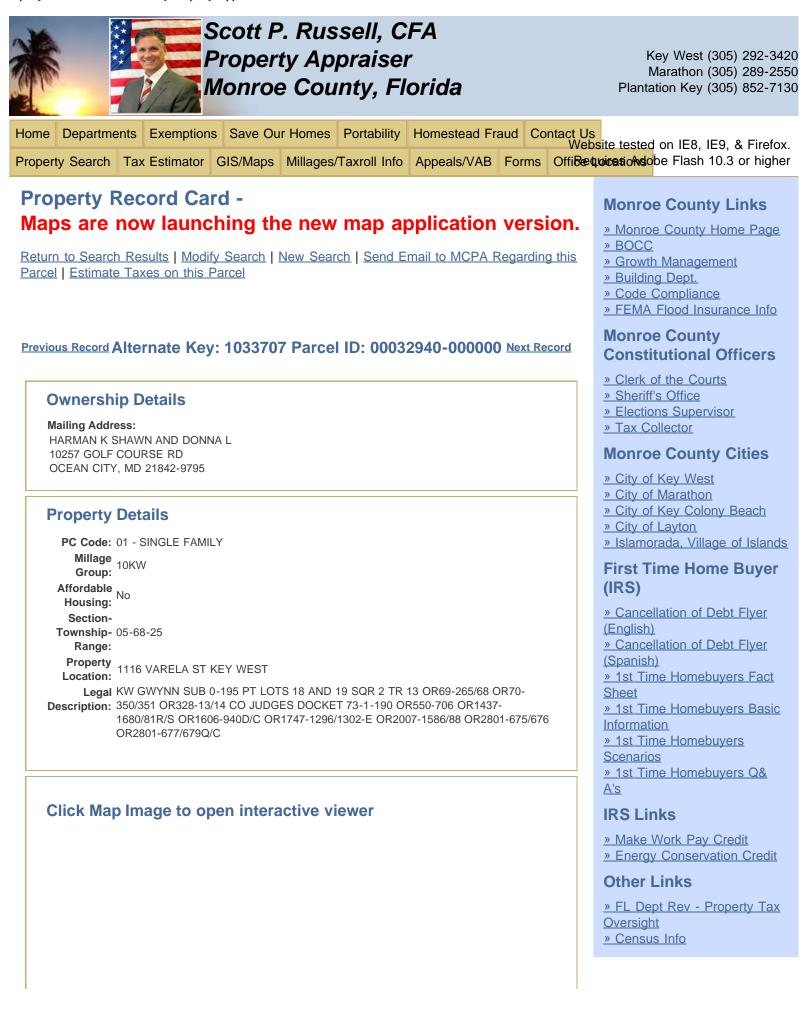


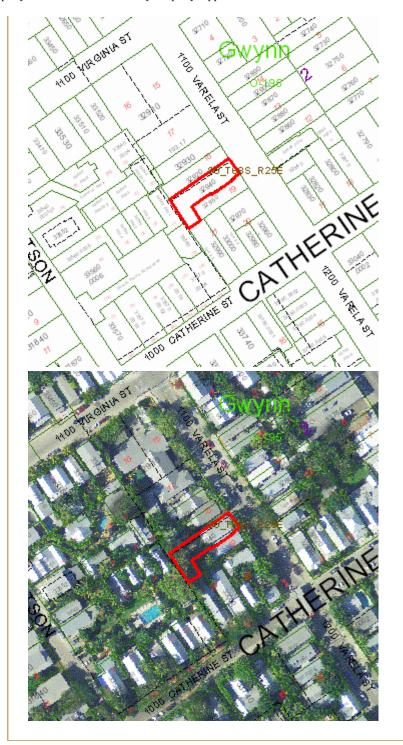




PROPERTY APPRAISER INFORMATION

Property Search -- Monroe County Property Appraiser





Land DetailsLand Use CodeFrontageDepthLand Area010D - RESIDENTIAL DRY003,807.40 SF

Building Summary

Number of Buildings: 1 Number of Commercial Buildings: 0 Total Living Area: 779 Year Built: 1943 μ.

Suiic		Details							
		uilding Type R1				ition G neter 12			
	E	ffective Age 72 Year Built 1943			Special		20		G
	Fun	ctional Obs 0		E	conomic				0
nclusi	ions:		des 1 3-fixture	bath and					
		Roof Type GABLE/I Heat 1 NONE	ΠIP		Roof C	eat 2 N			
		Heat Src 1 NONE				Src 2 N			
Extra I	Features								
			2 Fix Bath	0					
			3 Fix Bath	0					
			4 Fix Bath	0					
			5 Fix Bath	0					
			6 Fix Bath	0					
			7 Fix Bath	0					
			Extra Fix	0					
					9 FT		11 FT		
					3 1				
				9 FT	. EPB		FLA FT.779		
					81 - 3		FL//s	- 120	
					9 FT				
								4	3 FT.
					34 FT.				
						20 F	Т.		
					0				
					6 FT12	0.52	-	6	FT.
						20 F	Τ.		
Sectio	ns:								
Nbr	Туре	Ext Wall	# Stories	s Yea	r Built	Attic	A/C	Baser	nent %
0	EPB	1:WD FRAME	1		999				

Property Search -- Monroe County Property Appraiser

2	OPF	1:WD FRA	ME	1	1	942 I	N N	0.0	00
Misc	: Improv	ement D	etails						
Misc Nbr		ement D	etails # Units	Length	Width	Year Built	Roll Year	r Grade	Lif
	Ту			Length	Width 0	Year Built	Roll Yea 1974	r Grade	Life 50

Appraiser Notes

PER OR2801-677/679 ACQUIRED 114.4 SQUARE FEET OF LAND FROM NEIGHBOR (RE 00032950-000000 AK 1033715) LAND SIZE HAS INCREASED FOR THE 2016 TAX ROLL.

Building Permits

Bldg	Number	Date Issued	Date Completed	Amount	Description	Notes
1	99- 0886	03/12/1999	08/17/1999	1,200	Residential	REWIRE ELECTRICAL
	07- 0206	01/18/2007	07/25/2007	1,150	Residential	EXCAVATE TO REPLACE 28'OF 4" CASTIRON PIPING
	07- 0181	01/17/2007	07/25/2007	850		EXCAVATE TO REPLACE 2' OF CAST IRON PIPING & ONE WYE

Parcel Value History

Certified Roll Values.

View Taxes for this Parcel.

Roll Year	Total Bldg Value	Total Misc Improvement Value	Total Land Value	Total Just (Market) Value	Total Assessed Value	School Exempt Value	School Taxable Value
2015	72,111	736	430,316	503,163	401,523	0	503,163
2014	65,831	669	298,521	365,021	365,021	0	365,021
2013	66,785	669	348,295	415,749	337,255	0	415,749
2012	66,785	669	239,142	306,596	306,596	0	306,596
2011	67,739	669	257,848	326,256	318,508	0	326,256
2010	68,693	669	220,191	289,553	289,553	0	289,553
2009	76,536	669	281,783	358,988	358,988	0	358,988
2008	72,199	669	410,643	483,511	483,511	0	483,511
2007	137,607	541	384,072	522,220	522,220	0	522,220
2006	214,452	541	295,440	510,433	510,433	0	510,433
2005	166,262	541	313,905	480,708	480,708	0	480,708
2004	131,243	541	228,966	360,750	360,750	0	360,750

Property Search -- Monroe County Property Appraiser

2003	123,523	567	85,974	210,064	210,064	0	210,064
2002	88,777	592	85,974	175,343	175,343	0	175,343
2001	75,235	618	85,974	161,827	161,827	0	161,827
2000	76,138	1,189	63,546	140,873	140,873	0	140,873
1999	73,128	1,166	63,546	137,841	137,841	0	137,841
1998	60,188	998	63,546	124,732	124,732	0	124,732
1997	54,169	932	56,070	111,172	111,172	0	111,172
1996	39,122	699	56,070	95,892	95,892	0	95,892
1995	37,016	685	56,070	93,771	93,771	0	93,771
1994	33,103	634	56,070	89,807	89,807	0	89,807
1993	33,103	349	56,070	89,522	89,522	0	89,522
1992	33,103	349	56,070	89,522	89,522	0	89,522
1991	33,103	349	56,070	89,522	89,522	0	89,522
1990	27,768	349	38,315	66,432	66,432	0	66,432
1989	21,058	317	37,380	58,755	58,755	0	58,755
1988	18,419	317	29,904	48,640	48,640	0	48,640
1987	18,202	317	20,185	38,704	38,704	0	38,704
1986	18,298	317	20,185	38,800	38,800	0	38,800
1985	17,773	317	13,658	31,748	31,748	0	31,748
1984	16,628	317	13,658	30,603	30,603	0	30,603
1983	16,628	317	13,658	30,603	30,603	0	30,603
1982	16,934	317	11,799	29,050	29,050	0	29,050

Parcel Sales History

NOTE: Sales do not generally show up in our computer system until about two to three months after the date of sale. If a recent sale does not show up in this list, please allow more time for the sale record to be processed. Thank you for your patience and understanding.

Sale Date	Official Records Book/Page	Price	Instrument	Qualification
6/6/2016	2801 / 675	475,000	WD	02

This page has been visited 28,618 times.

Monroe County Property Appraiser Scott P. Russell, CFA P.O. Box 1176 Key West, FL 33041-1176