# STAFF REPORT

## DATE: July 27, 2016

# RE: 1414 Albury Street (permit application # T16-8068)


FROM: Karen DeMaria, City of Key West Urban Forestry Manager


An application was received requesting the removal of **(2) Royal Poinciana, (1) Jacaranda, (1) Plumeria, and (1) Lignum vitae tree**. A site inspection was done on July 21 and 22, 2016 and documented the following:


Tree Species: Royal Poinciana (Delonix regia)













### June 2015 Google Earth photo:




Diameter: 23.5" Location: 60% (Utility lines) Species: 100% (on protected tree list) Condition: 40% (poor, old cuts with decay, poor canopy shape due to excess trimming) Total Average Value = 66% Value x Diameter = 15.5 replacement caliper inches
















Google Earth Photo June 2015



Diameter: 33.7" Location: 60% (utility line impacts to canopy) Species: 100% (on protected tree list) Condition: 40% (fair to poor, structurally a sprawling, lopsided tree, decay in main trunk-hallow) Total Average Value = 66%

# Value x Diameter = 22 replacement caliper inches













### Diameter: 13.3"

Location: 60% (close to property line. Roots impacting fence) Species: 50% (not on protected or not protected tree list) Condition: 40% (poor, lots of decay and poor cuts in canopy) Total Average Value = 50%

Value x Diameter = 6.6 replacement caliper inches

Tree Species: Frangipani (Plumeria sp.)









Diameter: 4.4" Location: 80% Species: 50% (not on protected or not protected tree list) Condition: 50% (fair, structurally a sprawling tree with a strong lean) Total Average Value = 60% Value x Diameter = 2.6 replacement caliper inches

Tree Species: Lignum Vitae (Guaiacum sanctum)










```
Diameter: 5.7" (multi trunked)
Location: 70% (under canopy of larger trees)
Species: 100% (on protected tree list)
Condition: 60% (fair, a sprawling tree)
Total Average Value = 76%
Value x Diameter = 4.3 replacement caliper inches
```

Total Caliper requirements:

Royal Poinciana tree #1 = 15.5" Royal Poinciana tree #2 = 22" Jacaranda = 6.6" Plumeria = 2.6" Lignum vitae = 4.3"

# Application





### **Tree Permit Application**

Date:

Please Clearly Print All Information unless indicated otherwise

**Cross/Corner Street** List Tree Name(s) and Quantity Reason(s) for Application:

Tree Address 1414 Albury Street, Key 465TFL 33040

Species Type(s) check all that apply () Palm () Flowering () Fruit () Shade () Unsure

() REMOVE () Tree Health () Safety () Other/Explain below

() TRANSPLANT () New Location () Same Property () Other/Explain below () HEAVY MAINTENANCE () Branch Removal () Crown Cleaning/Thinning () Crown Reduction

Other/Explain

Sub terrain

**Reason for Request** 

X Property Owner eMail Address X Property Owner Mailing Address X Property Owner Mailing City KEY 4  $\times$  Property Owner Phone Number (24) X Property Owner Signature

Representative Name Kob Crider Representative eMail Address Just Keysteres Representative Mailing Address 555015 K Aur Representative Mailing City Key L Representative Phone Number (305) 735-4656

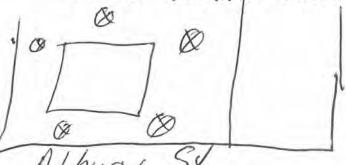
Termites X Property Owner Name 1414 ALBURY LAND TRUST ILala ALBURYLANDIRUSTE QOI. 1414 ALBURY STREPT State FL Zip 33040 rustee State Fi

NOTE: A Tree Representation Authorization form must accompany this application if someone other than the owner will be representing the owner at a Tree Commission meeting or picking up an issued Tree Permit.

Tree Representation Authorization form attached ( )

<<<<< Sketch location of tree in this area including cross/corner Street >>>>>

Please identify tree(s) with colored tape



If this process requires blocking of a City right-of-way, a separate ROW Permit is required. Please contact 305-809-3740.



**Tree Representation Authorization** 

Date:

Attendance at the Tree Commission meeting on the date when your request will be discussed is necessary in order to expedite the resolution of your application. This Tree Representation Authorization form must accompany the application if the property owner is unable to attend or will have someone else pick up the Tree Permit once issued.

Please Clearly Print All Information unless indicated otherwise.

\* Tree Address

× Property Owner Name Property Owner eMail Address × Property Owner Mailing Address **Property Owner Mailing City** × × Property Owner Phone Number X Property Owner Signature

**Representative Name** Representative Mailing Address Representative Mailing City Key West Representative Phone Number (305) 304 - 3144

bury Land YUST rustcaolic State FL Zip 33040 Lev Was Keys Irees Just Representative eMail Address justkeystrers @ comca 5550 5th Ave Sui State FL Zip 33040

\_\_\_\_\_, hearby authorize the above listed agent(s) \* I Donald CU. Scarlett Ti as Trustee to represent me in the matter of obtaining a Tree Permit from the City of Key West for my property at the tree address above listed. You may contact me at the telephone listed above is there is any questions or need access to my property.

## **\*** Property Owner Signature

Trustee of the 1414 Albany Land Tinst

The forgoing instrument was acknowledged before me on this 2187 day 51019,20/6

By (Print name of Affiant) DONALD 4/ Scarle TIJR who is personally known to me or has as identification and who did take an oath. produced

| NOTARY PUBLIC<br>Sign Name: | L. Chris Ruche |
|-----------------------------|----------------|
| Print Name:                 | L. CHRISRUHL   |
| My Commission Exp           | pires: 11/5/19 |

Notary Public - State of Florida (seal)









**Tree Permit Application** 

Date: All Information unless indicated otherwise. **Tree Address Cross/Corner Street** List Tree Name(s) and Quantity Q oval Pochciana [] Jacaranda Plumeria Species Type(s) check all that apply () Palm () Flowering () Fruit () Shade () Unsure Reason(s) for Application: () REMOVE () Tree Health () Safety () Other/Explain below () TRANSPLANT () New Location () Same Property () Other/Explain below () HEAVY MAINTENANCE () Branch Removal () Crown Cleaning/Thinning () Crown Reduction **Other/Explain** Reason for Request Large Poinciana Other Painciana **Property Owner Name Property Owner eMail Address Property Owner Mailing Address Property Owner Mailing City** State **Property Owner Phone Number Property Owner Signature Representative Name Representative eMail Address Representative Mailing Address Representative Mailing City** State Zip Representative Phone Number (305 3144 NOTE: A Tree Representation Authorization form must accompany this application if someone other than the owner will be representing the owner at a Tree Commission meeting or picking up an issued Tree Permit. Tree Representation Authorization form attached ( ) <<<< Sketch location of tree in this area including cross/corner Street >>>> entify tree(s) with colored tape Sacar inciana

If this process requires blocking of a City right-of-way, a separate ROW Permit is required. Please contact 305-809-3740.

bar

Updated: 02/22/2014

N

Page 1



Scott P. Russell, CFA Property Appraiser Monroe County, Florida

Key West (305) 292-3420 Marathon (305) 289-2550 Plantation Key (305) 852-7130

Property Record Card - Website tested on IE8, Maps are now launching the new map application version of Firefox. 10.3 or higher

Alternate Key: 1025089 Parcel ID: 00024290-000000

#### **Ownership Details**

Mailing Address: 1414 ALBURY STREET LAND TRUST 6/27/2016 C/O ULRICH SCARLETT WICKMAN & DEAN PA 713 S ORANGE AVE STE 201 SARASOTA, FL 34236-7755

### **Property Details**

PC Code: 01 - SINGLE FAMILY Millage Group: 10KW Affordable Housing: Section-05-68-25 Township-Range: Property Location: Legal KW BENJ ALBYURYS SUBD DIAGRAM I-389 PT LOT 10 SQR 3 TR 7 OR20-198/99 OR2150-1577D/C Description: OR2169-388D/C OR2161-869/870 OR2186-1106/07AFF OR2215-819/20 OR2215-817/18 OR2245-766/67 OR2674-382/83 OR2804-172/73

http://mcpafl.org/PropSearch.aspx