STAFF REPORT


DATE: November 2, 2016

RE: 818 Sawyers Lane (permit application # T16-8151)

FROM: Karen DeMaria, City of Key West Urban Forestry Manager

An application was received requesting the removal of **(2) Gumbo Limbo and (1) Royal Poinciana tree**. A site inspection was done and documented the following:


Tree Species: Gumbo Limbo (Bursera simaruba)
























Diameter: 15.9"

Location: 40% (too close to historic house and utility lines)


Species: 100% (on protected tree list)

Condition: 40% (poor, decay at base, bad cuts in canopy, grow lean toward

house, structural poor)

Total Average Value = 60%

Value x Diameter = 9.5 replacement caliper inches



Tree #2





Diameter: 6" Location: 80%


Species: 100% (on protected tree list)

Condition: 60% (fair, stretched out trunk length due to seeking the sun)

Total Average Value = 80%

Value x Diameter = 4.8 replacement caliper inches

Tree Species: Royal Poinciana (Delonix regia)











Diameter: 5.4"

Location: 40% (too close to fence line and pool-huge future impacts)

Species: 100% (on protected tree list)
Condition: 40% (fair-stretched out trunk)

Total Average Value = 60%

Value x Diameter = 3.2 replacement caliper inches

Recommendation: 818 Sawyers Lane

Gumbo Limbo tree #1: due to proximity to historic house and condition, recommend removal -- 9.5" required replacement


Gumbo Limbo tree #2: no recommendation, contractor has stated there is an issue with access regarding demolition of the structure at 822 Sawyers lane -- 4.8" required replacement

Royal Poinciana tree: due to location of tree and future issues, recommend removal – 3.2" required replacement

If all three trees approved for removal, total 17.5 caliper inches of dicot or fruit trees from approved list, FL#1, to be planted on site.

Application







	6	127	1 ,	
Tree Permit Application				
			Date: 9/	29/16
Please Clearly Print	All Inform	nation unle		
),,,,,,,,,,,,,,,,,,,,,,,,,,,,,,,,,,,,,	8/8	4 0		the Wise.
Tree Address		Sam	yers L	n.
Cross/Corner Street				
List Tree Name(s) and Quantity	Wayoo	any hea	avy trim	aumbo remov
Species Type(s) check all that apply	() Palm	() Flowering	ng () Fruit (Shade () Unsure
Reason(s) for Application:	th () Safe	ety (Other	r/Explain below	
() TRANSPLANT () New Loca	tion () Sa	me Property	() Other/Expl	ain below
HEAVY MAINTENANCE (X) Branch Re	emoval ()	Crown Clean	ing/Thinning () Crown Reduction
Other/Explain				
	malitie	on at	base of 1	nouse by wires
Reason for Request	poor			
		1		
Property Owner Name		CAMILL		
Property Owner eMail Address	46	CCKETQY		
Property Owner Mailing Address		YARSANIL R		
Property Owner Mailing City	MARCAT		State /	21p 28402
Property Owner Phone Number	(215)	510-09	140	
Property Owner Signature	Louis	Cartells		
Representative Name	Tarza	on Tree	Care	
Representative eMail Address			ork@an	131 -
Representative Mailing Address		76 B/		1011.0014
Representative Mailing City	Cudil		State	FL Zip 33042
Representative Phone Number	(9	1-7		
NOTE: A Tree Representation Authorization	form must	accompany t	this application	if someone other than the
owner will be representing the owner at a Tre	e Commissi		and the same and the same of t	
<<<< Sketch location of tree in	thic are	iree Kepre	sentation Author	rization form attached ()
• ORCICII location of tree in	i tins are	ea mciuum	ig cross/cor	ner street >>>>
Please ider	itify tree(s) with color	red tape	
J. 12	r	7 course		
The state of the s	1-63	John Se		
182	30	on		
Please ider				~
	-1			
1 10	energy	1		
1	970			
G	5	Carol	ine St	
			1.1-	

If this process requires blocking of a City right-of-way, a separate ROW Permit is required. Please contact 305-809-3740.

Updated: 02/22/2014







Tree Permit Application

	Date: 10/19/16
Please Clearly Print All Information	
Tree Address Cross/Corner Street List Tree Name(s) and Quantity Species Type(s) check all that apply Reason(s) for Application:	imbo + royal poinciana++ lowering () Fruit () Shade () Unsure
(L) REMOVE () Tree Health () Safety (L	Other/Explain below
() TRANSPLANT () New Location () Same Pr	operty () Other/Explain below
() HEAVY MAINTENANCE () Branch Removal () Crow	n Cleaning/Thinning () Crown Reduction
	ed by gumbo limbo ana growing in an undesirable by fence + pool tree) will become a root proble
Property Owner Name _ Robert	
	kelpocket @xahoo.com
Property Owner Mailing Address 8217 V	narshall Ave
Property Owner Mailing City Marga	te State NJ Zip 08402
Property Owner Phone Number (<u>215</u>) 510 Property Owner Signature	1-0440
Representative Name Representative eMail Address Representative Mailing Address	Tree Care ungle work @ gmail, com
Representative Mailing City	Key State FL Zip 33042
Representative Phone Number (305) 30	
IOTE: A Tree Representation Authorization form must according where will be representing the owner at a Tree Commission of Tree <<<< Sketch location of tree in this area in	eeting or picking up an issued Tree Permit. e Representation Authorization form attached ()
Please Identify tree(s) wi	th colored tape

If this process requires blocking of a City right-of-way, a separate ROW Permit is required. Please contact 305-809-3740.

James 1711 cm = 6 dols

Updated: 02/22/2014







Tree Representation Authorization

Date: 9/29/16

Attendance at the Tree Commission meeting on the date when your request will be discussed is necessary in order to expedite the resolution of your application. This Tree Representation Authorization form must accompany the application if the property owner is unable to attend or will have someone else pick up the Tree Permit once issued.

Please Clearly Print All Information unless indicated otherwise.
Tree Address 822 Sawyers In
Property Owner Name Property Owner eMail Address Property Owner Mailing Address Property Owner Mailing City Property Owner Phone Number Property Owner Signature Property Owner Signature Property Owner Signature Property Owner Signature Property Owner Name Property Owner Mailing City Property Owner Phone Number Property Owner Signature Property Owner Name Property Owner Name Property Owner Mailing City Property Owner Phone Number Property Owner Signature Property Owner Name Property Owner Name Property Owner Mailing City Property Owner Phone Number Property Owner Signature Property Owner Name Property Owner Name Property Owner Name Property Owner Mailing City Property Owner Phone Number Property Owner Signature Property Owner Name Proper
Representative Mailing Address Representative Mailing City Representative Phone Number Representative Name Representative Mailing City Representative Phone Number Representative Name Representative Mailing City Representative Phone Number
I ROBORT CAUTILLI , hearby authorize the above listed agent(s) to represent me in the matter of obtaining a Tree Permit from the City of Key West for my property at the tree address above listed. You may contact me at the telephone listed above is there is any questions or need access to my property.
Property Owner Signature Roled Cautille
The forgoing instrument was acknowledged before me on this 29th day September
By (Print name of Affiant) NJDL who is personally known to me or has produced as identification and who did take an oath.
NOTARY PUBLIC Sign Name: Jacqueline L. Grany Notary Public - State of Florida (seal) Print Name: Jacqueline L. Grany
My Commission Expires: JACQUELINE L GRADY
Jpdated: 02/22/2014 ID # 2440138 NOTARY PUBLIC STATE OF NEW JERSEY My Commission Expires Oct. 30, 2018



Key West (305) 292-3420 Marathon (305) 289-2550 Plantation Key (305) 852-7130

Property Record Card -

Maps are now launching the new map application version.

Alternate Key: 1003255 Parcel ID: 00003140-000000

Ownership Details

Mailing Address: CAUTILLI ROBERT 8217 MARSHALL AVE MARGATE CITY, NJ 08402-1645

Property Details

PC Code: 01 - SINGLE FAMILY

Millage Group: 12KW Affordable No Housing: Section-

Township- 06-68-25

Range:

Property Location: 818 SAWYERS LN KEY WEST

Legal KW PT LOT 2 SQR 21 OR271-113/14 OR525-587/89 OR650-635/36 OR678-363/64 OR723-530 OR751-1850 OR785-1695/96 OR822-Description: 2307/08 OR996-1783/84 OR996-1790 OR1072-717/18 OR1197-2137/2138C/T OR1213-682/84 OR1213-685/86 OR1249-632/33 OR1262-383/84 OR2445-2242/43 OR2668-1049LET/ADM OR2731-1132/34ORD OR2731-952/53 OR2731-954/59 OR2736-1141/43C

Click Map Image to open interactive viewer \$31\T679_R25E WOO CARCLINE ST 3090 56 T68S 3230

Land Details

Land Use Code	Frontage	Depth	Land Area
01LN - SFR LANE	49	42	3,805.00 SF

Building Summary

Number of Buildings: 1 Number of Commercial Buildings: 0

Total Living Area: 1380 Year Built: 1924

Building 1 Details

Building Type R1 Effective Age 70

Year Built 1924 Functional Obs 0

Condition P Perimeter 230

Special Arch 0

Economic Obs 0

Quality Grade 450 Depreciation % 62 Grnd Floor Area 1.380

Bedrooms 2

R1 includes 1 3-fixture bath and 1 kitchen.

Heat 1 NONE

Roof Type GABLE/HIP Roof Cover ASPHALT SHINGL Heat 2 NONE

Heat Src 2 NONE

Heat Src 1 NONE Extra Features:

Inclusions:

2 Fix Bath 0 3 Fix Bath

4 Fix Bath 0 5 Fix Bath 0 6 Fix Bath 0

7 Fix Bath 0 Extra Fix 0

Vacuum 0

Foundation CONC BLOCK

Garbage Disposal 0 Compactor 0

Security Intercom Fireplaces 0

Dishwasher 0