

### Historic Architectural Review Commission Staff Report for Item 5

**To:** Chairman Bryan Green and Historic Architectural Review

**Commission Members** 

From: Enid Torregrosa, MSHP

Historic Preservation Planner

Meeting Date: December 14, 2016

**Applicant:** Michael B. Ingram, Architect

**Application Number:** H16-03-0081

**Address:** #421-423 Simonton Street

### **Description of Work**

Demolition of two-story addition attached to the front of two historic houses. Demolition of rear sawtooth on 421 Simonton. Demolition of wood staircase, decks and sheds.

### **Site Facts**

The buildings in review are altered contributing structures to the Key West historic district. According to the Sanborn maps, both buildings were built between 1899 and 1911. In the late 1950's the two frame vernacular houses were irreparable altered, by the destruction of their two-story front porches and the construction of a two-story cbs structure in front of the buildings. Since the inappropriate alteration, portions of the buildings have commercial use and the rear of the buildings are used as dwelling units. The structures had also suffered modifications on their back, and sides, with the construction of several one and two-story additions as well as a side deck and stairs that were built between both structures.

At this point staff opines that the one-story sawtooth attached immediately to the rear of 421 Simonton Street was altered on its southeast corner. By observing the actual metal shingle roof that exhibits both, the sawtooth, and the rear addition, they both were built/ altered in the same period of time and after 1962. The existing sheds, one attached to the rear of 421 Simonton and the second a freestanding structure behind 423 Simonton Street are not historic structures.

### Ordinance Cited on Review:

- Section 102-217 (2), demolition for non-contributing or non-historic structures of the Land Development Regulations for the staircase, decks and sheds.
- Section 102-217 (3), demolition for contributing and historic structures of the Land Development Regulations for the front attached addition and partial demolition of rear sawtooth roof.

### **Staff Analysis**

On November 16, 2016, the Commission approved the proposed design and first reading for demolition for the above-mentioned request. The Certificate of Appropriateness proposes the partial demolition of a rear sawtooth roof, altered at some point after 1962. The plan also proposes the demolition of an inappropriate front addition that destroyed character-defining elements of two historic houses. New plans propose the reconstruction of lost features. The design also includes the demolition of non-historic elements such as a wooden staircase, rear decks and rear wood frame sheds.

It is staff's opinion that the request for the partial demolition of the rear sawtooth roof and the demolition of the front cbs attached should be reviewed based by the demolition criteria of Chapter 102 Section 218 of the LDR's. The criteria state the following;

- (a) The historic architectural review commission shall issue a certificate of appropriateness for an application for demolition:
  - (1) If the subject of the application is a contributing or historic building or structure, then it should not be demolished unless its condition is irrevocably compromised by extreme deterioration or it does not meet any of the criteria of section 102-125(1) through (9).

The rear portion of the house nor the front cbs addition are not irrevocable compromised by extreme deterioration.

The following is the criteria of section 102-125:

1 Embodies no distinctive characteristics of a type, period, or method of construction of aesthetic or historic significance in the city and is not a significant and distinguishable building entity whose components may lack individual distinction;

Staff opines that the actual rear sawtooth is larger than was originally built as the south portion of the roof was historically a shed roof and an addition was built on the southeast corner. The design proposes to retain portions of the sawtooth on the north side of the house, which is original to the house. Although the cbs front addition exhibits characteristics of the late 1950's it is completely foreign to the period of significance of the two historic houses.

2 Is not specifically associated with events that have made a significant contribution to local, state, or national history;

It is staff understanding that no significant events have ever happened in the site that has contributed to local, state, or national history.

3 Has no significant character, interest, or value as part of the development, heritage, or cultural characteristics of the city, state or nation, and is not associated with the life of a person significant in the past;

The portions of the buildings in question have no significant value as part of a development, heritage, or cultural record of the city. The front addition is clearly a deviation of how traditional frame vernacular homes look like in the historic district.

4 Is not the site of a historic event with a significant effect upon society;

The site is not associated to any significant event.

5 Does not exemplify the cultural, political, economic, social, or historic heritage of the city;

The portions of the houses in question are not an example of any social, cultural, or historic heritage of the city.

6 Does not portray the environment in an era of history characterized by a distinctive architectural style;

The portions of the houses in question are not an example of a distinctive architectural style.

7 If a part of or related to a square, park, or other distinctive area, nevertheless should not be developed or preserved according to a plan based on the area's historic, cultural, natural, or architectural motif;

The portions of the houses in question are not part of a park, square or distinctive area in the city.

8 Does not have a unique location or singular physical characteristic which represents an established and familiar visual feature of its neighborhood or of the city, and does not exemplify the best remaining architectural type in a neighborhood; and

The portions of the houses in question does not exemplify a remaining architectural type in its neighborhood and does not possess any significant

visual features. By the opposite, the front addition is foreign and extremely inappropriate to the houses.

9 Has not yielded, and is not likely to yield, information important in history.

The portions of the houses in question does not yield important information in history.

The plan includes the demolition of a wood staircase, wood decks, and two frame sheds. Since the elements in question are non-historic, this review shall be based on section 102-218 (b), which requires the following criteria for demolitions: The historic architectural review commission shall not issue permits that would result in:

(1) Removing buildings or structures that are important in defining the overall historic character of a district or neighborhood so that the character is diminished;

It is staff's opinion that the removal of a non-historic wood staircase, wood decks, and two frame sheds will not jeopardize the historic character of the neighborhood.

(2) Removing historic buildings or structures and thus destroying the historic relationship between buildings or structures and open space;

The proposed structures to be demolished are not historic.

(3) Removing an historic building or structure in a complex; or removing a building facade; or removing a significant later addition that is important in defining the historic character of a site or the surrounding district or neighborhood.

The non-historic wood staircase, wood decks, and two frame sheds are not significant or important in defining the historic character of the site.

(4) Removing buildings or structures that would otherwise qualify as contributing, as set forth in <u>section 102-62(3)</u>.

It is staff's opinion that the wood staircase, wood decks, and two frame sheds proposed to be demolish will not qualify to be a contributing resource to the historic district in a near future.

In conclusion, it is staff's opinion that the Commission can consider the request for demolition as they comply with the criteria for demolition stated under the Land Development Regulations. The demolition of the front cbs structure will liberate these two important houses from a terrible past mistake; it diminishes the architectural value and original form of these turn of the century houses. The existing two-story cbs structure does not contributes to the historic character of the complex nor can be consider contributing in a near future.

## APPLICATION

COMBINATION APPLICATION: FLOODPLAIN, CONSTRUCTION AND HARC



### City of Key West

3140 FLAGLER AVENUE KEY WEST, FLORIDA 33040

Phone: 305.809.3956

HARC PERMIT		BUILDING PER	RMIT NUMBER	INITIAL & E	4156
FLOODPLAIN F				REVISION	Alle
FLOOD ZONE	PANEL#	ELEV. L. FL.	SUBSTANTIAI	IMPROVEMEN NO	NT %

WEST, FLOOR WWW.cilyo	fkeywest-fl.gov			YES%
ADDRESS OF PROPOSED PROJECT:	421-423 SIN	IONTON GREET		# OF UNITS
RE # OR ALTERNATE KEY:	1006581			
NAME ON DEED:	SIMONTON PAR	THUERS, LLC	PHONE NUMBER	
OWNER'S MAILING ADDRESS:	GO INCRAM.		EMAIL	
CONTRACTOR COMPANY NAME:	T.B.D.		PHONE NUMBER	
CONTRACTOR'S CONTACT PERSON:			EMAIL	
ARCHITECT / ENGINEER'S NAME:	MENZERAM		PHONE NUMBER 30	5.320.0211
ARCHITECT / ENGINEER'S ADDRESS:		TREET	IEMAII .	- "
2332373777727	FOR ANGELA STREET imborgianarchitectegnal com			
HARC: PROJECT LOCATED IN HISTORI		1	(SEE PART C FOR HA	RC APPLICATION.)
DEMOLITION	OCCUPANCY ADDIT	OR VEXTERIOR	_ WITHIN FLOOD ZON _ AFTER-THE-FACT	
DETAILED PROJECT DESCRIPTION INC				ACADE (S) NORGE
WHEN ADDITION TO BE 2 LI		1		,
TOTAL WOOD CONSTRUC				
VE OBTAINED ALL NECESSARY APPROVALS FR DWNER PRINT NAME:	ROM ASSOCIATIONS, GOV'T AGEN	ICIES AND OTHER PARTIES AS	APPLICABLE TO COMPLET	E THE DESCRIBED PROJECT:
OWNER SIGNATURE:		QUALIFIER SIGNATURE:	1 made	
Notary Signature as to owner:		Notary Signature as to quali		
TATE OF FLORIDA; COUNTY OF MONROE, SWO	RN TO AND SCRIBED BEFORE ME	STATE OF HORIDA; COU	NTY OF MONROS SWORN	TO AND SCRIBED BEFORE ME
		11-4. 1777	JO BENNETT Commission # FF 222256 Expires May 26, 2019 ed him Troy Fain insurance 800-385-7019	
ersonally known or produced	as identification	Personally known or produced	2000	as identification.

### PART B:

### SUPPLEMENTARY PROJECT DETAILS TO AVOID DELAYS / CALL-BACKS

		ACCESSORY STRUCTURE VSITE	
ACCESSORY STRUCTURES: G		FENCE OUTBUILDING / SHED	
	6 FT. SOLID		
POOLS: VINGROUND ABOV			
PUBLIC POOLS REQUIRE BD. OF HEALTH LIC PUBLIC POOLS REQUIRE BD. OF HEALTH LIC			
ROOFING: NEW ROOF-O			
		BBLT. UPTPOOTHER	
FLORIDA ACCESSIBILITY CODE:	20% OF PROJECT FUNDS INVESTI	ED IN ACCESSIBILITY FEATURES.	
SIGNAGE: # OF SINGLE FACE	# OF DOUBLE FACE	REPLACE SKIN ONLY BOULEVARD ZONE	
SQ. FT. OF EACH SIGN	PROJECTING AWNING FACE:	HANGINGWINDOW	
JBCONTRACTORS / SPECIALTY CONTRACTORS	SUPPLEMENTARY INFORMATION		
MECHANICAL: DUCTWOR	RKCOMMERCIAL EXH. HOOD	INTAKE / EXH. FANS LPG TANKS	
	SYSTEM AIR HANDLER		
ELECTRICAL: LIGHTING			
		ASE 3 PHASE (2) 200 AMPS	
		ND GREASE INTCPTRS LPG TANKS	
RESTROOMS: MEN	I'S WOMEN'S UNISEX	ACCESSIBLE	
ART C. HARC ARRIVES	TION FOR A SERVICION		
PART C: HARC APPLICAT			
PPLICATION FEES: PAINTING SINGLE FAMILY	: \$10 STAFF APPROVAL: \$50	COMMISSION DEVIEW \$400	
EASE ATTACH APPROPRIATE VARIANCES / RES	OLUTIONS FROM HARC, PLANNING		
TENTION: NO BUILDING PERMITS WILL BE ISSU	OLUTIONS FROM HARC, PLANNING ED PRIOR TO HARC APPROVAL.		
TENTION: NO BUILDING PERMITS WILL BE ISSU EASE SEND ELECTRONIC SUBMISSIONS TO: ha	OLUTIONS FROM HARC, PLANNING ED PRIOR TO HARC APPROVAL.  Irc@cityofkeywest-fl.gov	BOARD OR TREE COMMISSION	
TENTION: NO BUILDING PERMITS WILL BE ISSU	OLUTIONS FROM HARC, PLANNING ED PRIOR TO HARC APPROVAL.  Irc@cityofkeywest-fl.gov	BOARD OR TREE COMMISSION	
TENTION: NO BUILDING PERMITS WILL BE ISSU  EASE SEND ELECTRONIC SUBMISSIONS TO: ha  DICATE TYPE OF CERTIFICATE. OF APPROPRIAT  DITIONAL INFORMATION:	OLUTIONS FROM HARC, PLANNING ED PRIOR TO HARC APPROVAL.  Irc@cityofkeywest-fl.gov FENESS:GENERALDEMO	BOARD OR TREE COMMISSION.  LITIONSIGNPAINTINGOTHER	
EASE SEND ELECTRONIC SUBMISSIONS TO: had DICATE TYPE OF CERTIFICATE. OF APPROPRIATE DITTONAL INFORMATION:  SOJECT SPECIFICATIONS: PLEASE PROVIDE PHO	DENOS OF EXISTING CONDITIONS, F	BOARD OR TREE COMMISSION  LITIONSIGNPAINTINGOTHER  PLANS, PRODUCT SAMPLES, TECHNICAL DATA	
EASE SEND ELECTRONIC SUBMISSIONS TO: had DICATE TYPE OF CERTIFICATE. OF APPROPRIATE DITIONAL INFORMATION:  COJECT SPECIFICATIONS: PLEASE PROVIDE PHO	OLUTIONS FROM HARC, PLANNING ED PRIOR TO HARC APPROVAL.  Irc@cityofkeywest-fl.gov FENESS:GENERALDEMO	BOARD OR TREE COMMISSION.  LITIONSIGNPAINTINGOTHER	
EASE SEND ELECTRONIC SUBMISSIONS TO: had DICATE TYPE OF CERTIFICATE. OF APPROPRIATE DITIONAL INFORMATION:  ROJECT SPECIFICATIONS: PLEASE PROVIDE PHOCHITECTURAL FEATURES TO BE ALTERED:  EMOUTE SOURCE SOURCE STATE &	DENOS OF EXISTING CONDITIONS, F	BOARD OR TREE COMMISSION  LITIONSIGNPAINTINGOTHER  PLANS, PRODUCT SAMPLES, TECHNICAL DATA	
EASE SEND ELECTRONIC SUBMISSIONS TO: had DICATE TYPE OF CERTIFICATE. OF APPROPRIATE DITIONAL INFORMATION:  ROJECT SPECIFICATIONS: PLEASE PROVIDE PHOCHITECTURAL FEATURES TO BE ALTERED:  EMOUTE SOURCE SOURCE STATE &	DTOS OF EXISTING CONDITIONS, F	LITIONSIGNPAINTINGOTHER  PLANS, PRODUCT SAMPLES, TECHNICAL DATA PROPOSED MATERIAL:	
TENTION: NO BUILDING PERMITS WILL BE ISSU  EASE SEND ELECTRONIC SUBMISSIONS TO: ha  DICATE TYPE OF CERTIFICATE. OF APPROPRIAT  DITIONAL INFORMATION:  ROJECT SPECIFICATIONS: PLEASE PROVIDE PHO CHITECTURAL FEATURES TO BE ALTERED:	DTOS OF EXISTING CONDITIONS, F	LITIONSIGNPAINTINGOTHER  PLANS, PRODUCT SAMPLES, TECHNICAL DATA PROPOSED MATERIAL:  WOOD / PERFLYTING AS	
EASE SEND ELECTRONIC SUBMISSIONS TO: had DICATE TYPE OF CERTIFICATE. OF APPROPRIATE DITIONAL INFORMATION:  ROJECT SPECIFICATIONS: PLEASE PROVIDE PHOCHITECTURAL FEATURES TO BE ALTERED:  EMOUTE SOURCE SOURCE STATE &	DLUTIONS FROM HARC, PLANNING ED PRIOR TO HARC APPROVAL.  IC@cityofkeywest-fl.gov  TENESS: GENERAL DEMO  DTOS OF EXISTING CONDITIONS, F  ORIGINAL MATERIAL:  COCCODI PORCH	LITIONSIGNPAINTINGOTHER  PLANS, PRODUCT SAMPLES, TECHNICAL DATA PROPOSED MATERIAL:  WOOD / PERFLYTING AS  OFIGURAL.	
EASE SEND ELECTRONIC SUBMISSIONS TO: had DICATE TYPE OF CERTIFICATE. OF APPROPRIATE DITIONAL INFORMATION:  ROJECT SPECIFICATIONS: PLEASE PROVIDE PHOTOCHITECTURAL FEATURES TO BE ALTERED:  EMOVE GOULD MARK PETAIL &	DED PRIOR TO HARC APPROVAL.  ICOCODO PORCE  COCODO PORCE  DO COLOR PORCE  DO C	EBOARD OR TREE COMMISSION  LITIONSIGNPAINTINGOTHER  PLANS, PRODUCT SAMPLES, TECHNICAL DATA  PROPOSED MATERIAL:  WOOD / PERFLUCTIFE AS  OFIGURAL.	
EASE SEND ELECTRONIC SUBMISSIONS TO: ha DICATE TYPE OF CERTIFICATE. OF APPROPRIAT DITIONAL INFORMATION: ROJECT SPECIFICATIONS: PLEASE PROVIDE PHO CHITECTURAL FEATURES TO BE ALTERED:  EMOVE GOULD MARK PETAIL & WESTHANK-	DIX FOR PROPOSED DEMOLITION.	LITION _SIGN _PAINTING _OTHER  PLANS, PRODUCT SAMPLES, TECHNICAL DATA PROPOSED MATERIAL:  WOOD / PEMPLOTYPE AS  OFICINAL.  PERFACE W/ WOOD & METAL  FOR .	
EASE SEND ELECTRONIC SUBMISSIONS TO: had DICATE TYPE OF CERTIFICATE. OF APPROPRIATE DITIONAL INFORMATION:  ROJECT SPECIFICATIONS: PLEASE PROVIDE PHOTOCHITECTURAL FEATURES TO BE ALTERED:  EMOUR GOULD GLASS PETAIL &  WERHAND  MOLITION: PLEASE FILL OUT THE HARC APPEND	DIX FOR PROPOSED DEMOLITION.	LITION _SIGN _PAINTING _OTHER  PLANS, PRODUCT SAMPLES, TECHNICAL DATA PROPOSED MATERIAL:  WOOD / PEMPLOTYPE AS  OFICINAL.  PERFACE W/ WOOD & METAL  FOR .	

		SIGN SPECIFICATIONS	
SIGN COPY:		PROPOSED MATERIALS:	SIGNS WITH ILLUMINATION:
			TYPE OF LTG.:
			LTG. LINEAL FTG.:
MAX. HGT. OF FONTS:			COLOR AND TOTAL LUMENS:
F USING LIGHT FIXTURES	PLEASE INDICATE HOW MA	NY: INCLUDE SPEC. SHEET WITH	LOCATIONS AND COLORS.
OFFICIAL USE ONLY: APPROVED	NOT APPROVED		ERATION TABLED FOR ADD'L. INFO.
HARC MEETING DATE:		HARC MEETING DATE:	HARC MEETING DATE:
FOR YEAR ORDINA  IARC PLANNER SIGNATUR	addition	s. Scoretary of uno of mistoric	14
PART D: LORIDA STATUTE 713.135. IPROVEMENTS TO YOUR I	E AND DATE:  STATE OF FLORE WARNING TO OWNER: YOU PROPERTY. A NOTICE OF CO	HARC CHAIRPERS  RIDA OFFICIAL NOTIFICAT  UR FAILURE TO RECORD A 'NOTICE OF COMM  DIMMENCEMENT MUST BE RECORDED WITH T	the Inferiors Standards. I non Wistoric  SON SIGNATURE AND DATE:
PART D:  LORIDA STATUTE 713.135.  PEPORE THE FIRST INSPECTA  LORIDA STATUTE 469: ABI  AGREE THAT I WILL COMP  ADDITION TO THE REQUI	E AND DATE:  STATE OF FLORE  WARNING TO OWNER: YOU  PROPERTY. A NOTICE OF CO.  CTION. IF YOU INTEND TO OB  ESTOS ABATEMENT. AS OW  PLY WITH THE PROVISIONS F  REMENTS OF THIS PERMIT A	HARC CHAIRPERS  RIDA OFFICIAL NOTIFICAT  UR FAILURE TO RECORD A 'NOTICE OF COMM DIMMENCEMENT MUST BE RECORDED WITH TO  STAIN FINANCING CONSULT WITH YOUR LEND  WER / CONTRACTOR / AGENT OF RECORD FO  S. S. 469.003 AND TO NOTIFY THE FLORIDA D.  APPLICATION, THERE MAY BE DEED RESTRICE	SON SIGNATURE AND DATE:  SON SIGNATURE AND DAT
PART D:  LORIDA STATUTE 713.135.  LORIDA STATUTE 713.135.  EFORE THE FIRST INSPECTABLE OF THE FI	E AND DATE:  STATE OF FLORE  WARNING TO OWNER: YOU  PROPERTY. A NOTICE OF CO.  TION. IF YOU INTEND TO OB  ESTOS ABATEMENT. AS OW  PLY WITH THE PROVISIONS F  REMENTS OF THIS PERMIT A  OUND IN THE PUBLIC RECOIL	HARC CHAIRPERS  RIDA OFFICIAL NOTIFICAT  UR FAILURE TO RECORD A 'NOTICE OF COMM DIMMENCEMENT MUST BE RECORDED WITH T STAIN FINANCING CONSULT WITH YOUR LEND  UNER / CONTRACTOR / AGENT OF RECORD FO  S. S. 469.003 AND TO NOTIFY THE FLORIDA D.  APPLICATION, THERE MAY BE DEED RESTRICE  RDS OF MONROE COUNTY AND THERE MAY BE	SON SIGNATURE AND DATE:  SON SIGNATURE AND DAT
PART D:  LORIDA STATUTE 713.135.  PEPORE THE FIRST INSPECTA  LORIDA STATUTE 469: ABI  AGREE THAT I WILL COMP  ADDITION TO THE REQUI	E AND DATE:  STATE OF FLORE  WARNING TO OWNER: YOU  PROPERTY. A NOTICE OF CO.  CTION. IF YOU INTEND TO OB  ESTOS ABATEMENT. AS OW  PLY WITH THE PROVISIONS F  REMENTS OF THIS PERMIT AS  OUND IN THE PUBLIC RECOING  JUST ATHORITY, FLORIDA DE	HARC CHAIRPERS  RIDA OFFICIAL NOTIFICAT  UR FAILURE TO RECORD A 'NOTICE OF COMM DIMMENCEMENT MUST BE RECORDED WITH T STAIN FINANCING CONSULT WITH YOUR LEND  UNER / CONTRACTOR / AGENT OF RECORD FO  S. S. 469.003 AND TO NOTIFY THE FLORIDA D.  APPLICATION, THERE MAY BE DEED RESTRICE  RDS OF MONROE COUNTY AND THERE MAY BE	SON SIGNATURE AND DATE:  SON SIGNATURE AND DAT
PART D:  LORIDA STATUTE 713.135.  LORIDA STATUTE 713.135.  LORIDA STATUTE 713.135.  LORIDA STATUTE 469: ABI  ADDITION TO THE REQUIRES LORIDE SUCH AS AQUADU.  ROPERTY THAT MAY BE FIRST INSECTION.	E AND DATE:  STATE OF FLORE  WARNING TO OWNER: YOU  PROPERTY. A NOTICE OF CO.  TION. IF YOU INTEND TO OB  ESTOS ABATEMENT. AS OW  PLY WITH THE PROVISIONS F  REMENTS OF THIS PERMIT A  OUND IN THE PUBLIC RECOI  JUST ATHORITY, FLORIDA DE  EAD PAINT ABATEMENT PEI	HARC CHAIRPERS  RIDA OFFICIAL NOTIFICAT  UR FAILURE TO RECORD A 'NOTICE OF COMM DIMMENCEMENT MUST BE RECORDED WITH T STAIN FINANCING CONSULT WITH YOUR LEND  INER / CONTRACTOR / AGENT OF RECORD FO  S. S. 469.003 AND TO NOTIFY THE FLORIDA D.  APPLICATION, THERE MAY BE DEED RESTRICT  RDS OF MONROE COUNTY AND THERE MAY E  P OR OTHER STATE AGENCIES; ARMY CORP.  R THE STANDARDS OF THE USDEP ON STRUE	SON SIGNATURE AND DATE:  SON SIGNATURE AND DAT
PART D: LORIDA STATUTE 713.135 PEPORE THE FIRST INSPECTA LORIDA STATUTE 469: ABI AGREE THAT I WILL COMP ADDITION TO THE REQUIRES PROPERTY THAT MAY BE FOR THE SUCH AS AQUADUS EDERAL LAW REQUIRES LESSING AS A PROPERTY THAT THE SUCH AS A PROPERTY THAT THE S	E AND DATE:  STATE OF FLORE  WARNING TO OWNER: YOU  PROPERTY. A NOTICE OF CO.  CTION. IF YOU INTEND TO OB  ESTOS ABATEMENT. AS OW  PLY WITH THE PROVISIONS F  REMENTS OF THIS PERMIT AS  OUND IN THE PUBLIC RECOING  JUST ATHORITY, FLORIDA DE	HARC CHAIRPERS  RIDA OFFICIAL NOTIFICAT  UR FAILURE TO RECORD A 'NOTICE OF COMM DIMMENCEMENT MUST BE RECORDED WITH TO  STAIN FINANCING CONSULT WITH YOUR LEND  WINER / CONTRACTOR / AGENT OF RECORD FO  S. S. 469.003 AND TO NOTIFY THE FLORIDA D.  APPLICATION, THERE MAY BE DEED RESTRICT  RDS OF MONROE COUNTY AND THERE MAY BE  P OR OTHER STATE AGENCIES; ARMY CORP  R THE STANDARDS OF THE USDEP ON STRU  JILDING OFFICIAL:	SON SIGNATURE AND DATE:  SON SIGNATURE AND DAT
PART D:  LORIDA STATUTE 713.135.  APPROVEMENTS TO YOUR IN  EFORE THE FIRST INSPECTA  LORIDA STATUTE 469: ABINA  AGREE THAT I WILL COMPINA  ADDITION TO THE REQUIRA  ROPERTY THAT MAY BE FORTITIES SUCH AS AQUADA  EDERAL LAW REQUIRES L	E AND DATE:  STATE OF FLORE WARNING TO OWNER: YOU PROPERTY. A NOTICE OF CO. STION. IF YOU INTEND TO OB ESTOS ABATEMENT. AS OW PLY WITH THE PROVISIONS F REMENTS OF THIS PERMIT A OUND IN THE PUBLIC RECOI JCT ATHORITY, FLORIDA DE LEAD PAINT ABATEMENT PEI ANS EXAMINER OR CHIEF BU	HARC CHAIRPERS  RIDA OFFICIAL NOTIFICAT  UR FAILURE TO RECORD A 'NOTICE OF COMM DIMMENCEMENT MUST BE RECORDED WITH TO  STAIN FINANCING CONSULT WITH YOUR LEND  WINER / CONTRACTOR / AGENT OF RECORD FO  S. S. 469.003 AND TO NOTIFY THE FLORIDA D.  APPLICATION, THERE MAY BE DEED RESTRICT  RDS OF MONROE COUNTY AND THERE MAY BE  P OR OTHER STATE AGENCIES; ARMY CORP  R THE STANDARDS OF THE USDEP ON STRU  JILDING OFFICIAL:	SON SIGNATURE AND DATE:  SON SIGNATURE AND DAT

### City of Key West Planning Department



### **Authorization Form**

(Individual Owner)

	authorize
n the deed)	_authorize
of Representative	
	1 20 12
my our behalf before	the City of Key West.
PD	10 6
Hoy	1. Dull
Signature of Joint	/Co-owner if applicable
vd. 2 1	
is 10-12-11	<b>⊘</b> by
date	
II DI	as identification
1 4 1 1	
1 L UL	as identification.
ILUL	as identification.
IL UL	as identification.
	as identification.
NICO	as identification.
NICO MY COMM	DLE LABOY
	of Representative my/our behalf before Lloyd Signature of Joint

Commission Number. if any

### City of Key West Planning Department



### **Verification Form**

(Where Authorized Representative is an individual)

I, MCGINE BINERAM, being duly sworn, de Representative of the Owner (as appears on the deed), for the matter of this application:	pose and say that I am the Authorized following property identified as the subject
421-423 SIMONTON STREET.	
Street address of subject p	roperty
All of the answers to the above questions, drawings, plans and application, are true and correct to the best of my knowledge Planning Department relies on any representation herein was action or approval based on said representation shall be subjective.	ge and belief. In the event the City or the hich proves to be untrue or incorrect, any
Multarit Defler - Signature of Authorized Representative	
Subscribed and sworn to (or affirmed) before me on this	" October 2016 by
Michael B. Ingram. Name of Authorized Representative	date
He/She is personally known to me or has presentedF1	as identification.
9 pl	
Notary's Signature and Seal	
Jesenia Valero	JESENIA VALERO MY COMMISSION # GG11740
Name of Acknowledger typed, printed or stamped	EXPIRES: July 13, 2020
6611740	

Commission Number, if any

### 



This document applies only to those properties located within the City of Key West Historic Zoning Districts, properties outside the historic zoning districts which are listed as contributing in the Historic Architectural Survey and or properties listed in the National Register of Historic Places.

Applications must meet or exceed the requirements outlined by the Secretary of the Interior's Standards for Rehabilitation and Guidelines for Rehabilitation and the Key West's Historic Architectural Guidelines. Once submitted, the application shall be reviewed by staff for completeness and scheduled for presentation to the Historic Architectural Review Commission for the next available meeting, unless the demolition request is for a bona fide Code Compliance case, in which case staff may review and approve the demolition request. The applicant must be present at this meeting. Any person that makes changes to an approved Certificate of Appropriateness must submit a new application with such modifications.

The filing of this application does not ensure approval as submitted. Applications that do not possess the required submittals or documentation will be considered incomplete and will not be reviewed for approval.

### CRITERIA FOR DEMOLITIONS

Before any Certificate of Appropriateness may be issued for a demolition request, the Historic Architectural Review Commission must find that the following requirements are met (please review and comment on each criterion that applies);

(a)	The existing condition of the building or structure is irrevocably compromised by extreme deterioration.

(1) If the subject of the application is a contributing or historic building or structure, then it should not be demolished unless its condition is irrevocably compromised by extreme deterioration or it does not meet

### OR THAT THE BUILDING OR STRUCTURE;

(a)	Embodies no distinctive characteristics of a type, period, or method of construction of aesthetic or historic significance in the city and is not a significant and distinguishable building entity whose components may lack individual distinction.
	REPLACED HETOFIC POPCH APEAS: THERE IS NO SIGNIFICANCE OR
	DISTINCTIVE HISTORIC VALUE.
	I GWELE STORY ROOF & AZI REAR & LATER APPITION TO ORIGINAL
40	REMOVAL ALLEWS FULL PRESCRUATION/USE OF SIFULTURE WY MINIMAL CHANGE
(b)	Is not specifically associated with events that have made a significant contribution to local, state, or national history.

\$ LILSO, APPITIENS HAVE BY CONTICIPATING VALUE

STRUCTURES POR WOULD QUALIFY AS CONTRIBUTING

LODINIONS ARE NOT ASSOCIATED WITH PERSONS OF HISTOFIC
GIGNT FIGATION OF HAS NO VALUE TO PAST CULTURAL EVENTS
Is not the site of a historic event with a significant effect upon society.
15 NOT A SITE OF AN HISTORIC ENTENT
Does not exemplify the cultural, political, economic, social, or historic heritage of the city.
ADDITIONS DO NOT HAVE ANY PECATIONSHIP TO HISTORIC, ECONOMIC, SOCIAL HERITAGE.
Does not portray the environment in an era of history characterized by a distinctive architectur style.  ALLINGSHES APCHITECTURAL FEATURES, MAKINE & STALE
If a part of or related to a square, park, or other distinctive area, nevertheless should not be developed or preserved according to a plan based on the area's historic, cultural, natural, or
architectural motif.
Does not have a unique location or singular physical characteristic which represents a established and familiar visual feature of its neighborhood or of the city, and does not exemplify the best remaining architectural type in a neighborhood.
N2 Ks

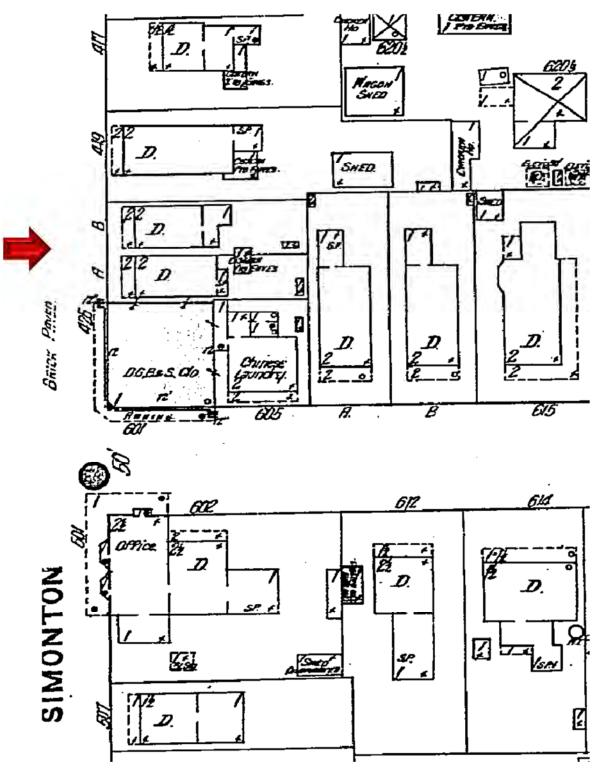
### CITY OF KEY WEST CERTIFICATE OF APPROPRIATENESS APENDIX FOR DEMOLITIONS APPLICATION NUMBER H- 44 6 03 003



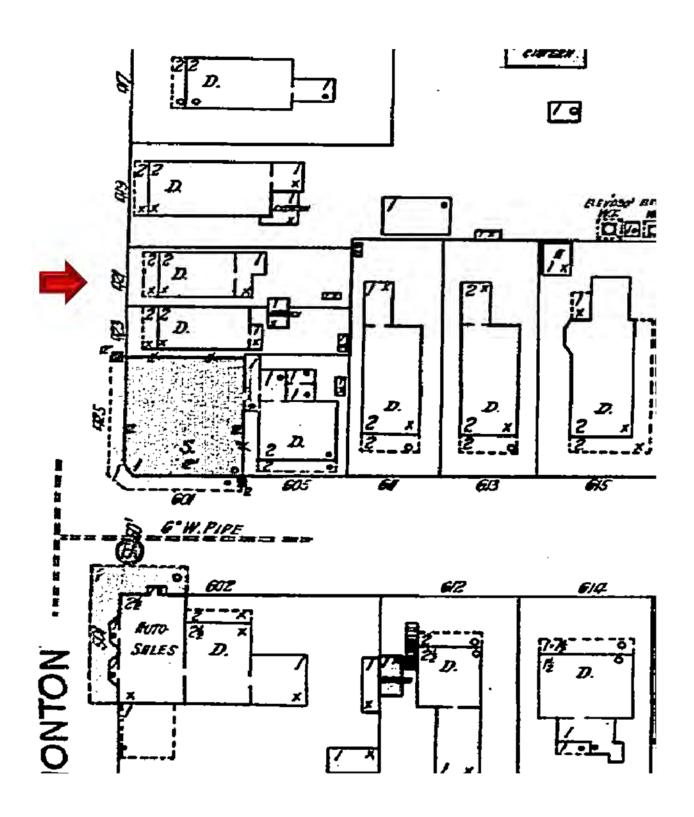
	(2) For a contributing historic or noncontributing building or structure, a complete construction plan for the site is approved by the Historic Architectural Review Commission.
	(a) A complete construction plan for the site is included in this application
	Yes Number of pages and date on plans 12 PHGE. 6CT 27, 2011
	No Reason
Commission	ng criteria will also be reviewed by the Historic Architectural Review Commission for proposed demolitions. The shall not issue a Certificate of Appropriateness that would result in the following conditions (please review not on each criterion that applies);
	(1) Removing buildings or structures that are important in defining the overall historic character of a district or neighborhood so that the character is diminished.
	(2) Removing historic buildings or structures and thus destroying the historic relationship between buildings or structures and open space; and  INAPPROPRIATE DECEMBERS CONNECTIONS TO BE REMOVED
	- INATHOGRAND VERESTORNELLIONS TO BE REMOVED
AND	
And	(3) Removing an historic building or structure in a complex; or removing a building facade; or removing a significant later addition that is important in defining the historic character of a site or the surrounding district or neighborhood.
	PROPOSED SAWTDOTH POOP (FEAR 421) & RECONTIBURATION ALLOWS CONVERSION TO SINGLE FAMILY CONFIGURATION E
	PEDUCES GITE DENSITY (UNIT) & INCREMSES GEN AREX.
	(4) Removing buildings or structures that would otherwise qualify as contributing.  GANTOUTH EDGE 15 NOT OPENAL TO EXISTING STRUCTURE - IT  19 OLDER ADDITION THAN FACAUE EXEMPLYS TO BE PERCUEDO
	THE PERIOD THE PERIOD OF THE PROPERTY OF THE PERIOD OF

Nothing in this application is intended to alter the authority of the Building Official to condemn for demolition dangerous buildings, as provided in Section 102-218 of the Land Development Regulations and Chapter 14 of the Code of Ordinances.

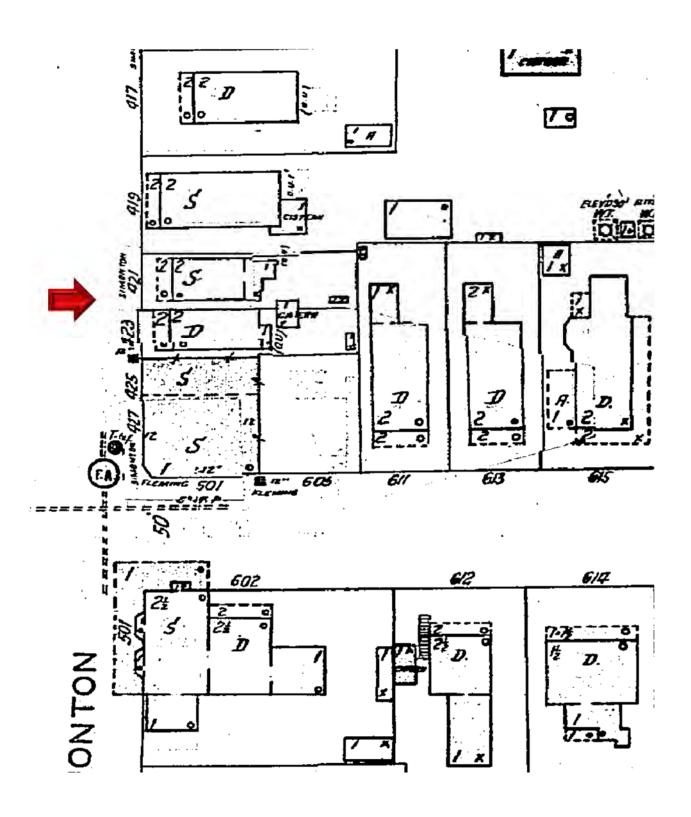
receiving a Certificate of Appropriateness, I reali proceeding with the work outlined above and that	t the work shall conform to all applicable laws of this jurisdiction. By ze that this project will require a Building Permit, approval <b>PRIOR to</b> at there will be a final inspection required under this application. I also tificate of Appropriateness must be submitted for review.
Muhard Salpan (Rep.) PROPERTY OWNER'S SIGNATURE:	MICNAEL B. INTERAM - 10/20/16 DATE AND PRINT NAME:
	FFICE USE ONLY
BUII	LDING DESCRIPTION:
Contributing Year built Style  Not listed Year built Comm	
Reviewed by Staff on Notice of hearing posted First reading meeting date Second Reading meeting date TWO YEAR EXPIRATION DATE	Staff Comments



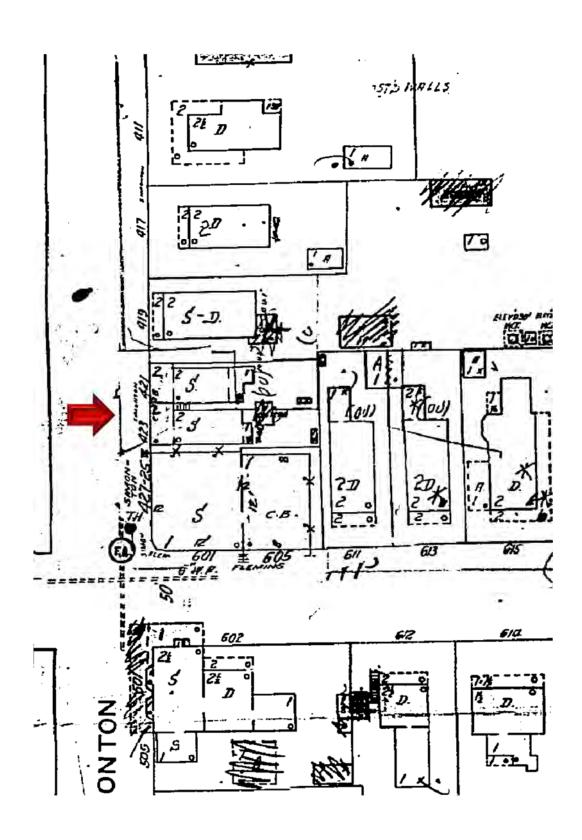
1912 Sanborn Map



1926 Sanborn Map



1948 Sanborn Map



1962 Sanborn Map

# PROJECT PHOTOS







Photograph taken in 1945, to the left 423 Simonton Street. Monroe County Library.



419 Simonton Street, to its right 421 Simonton Street. Monroe County Library.



419 Simonton Street, to its right 421 Simonton Street circa 1965. Monroe County Library.



421-423 Simonton Street circa 1965. Monroe County Library.



Aerial photograph from 1980. Monroe County Library



421-423 SIMONTON ST



601 FLEMING STREET



417 SIMONTON STREET



419 SIMONTON STREET

### 421-423 Simonton Street, Key West Site Context



600 FLEMING STREET



536 FLEMING STREET

### 421-423 Simonton Street, Key West Site Context



531 FLEMING STREET



418 SIMONTON

### 421-423 Simonton Street, Key West Site Context




419 AND 421-423 SIMONTON




421-423 SIMONTON




421 SIMONTON




SIDE OF 421 SIMONTON LOOKING TOWARDS FRONT



SIDE OF 423 SIMONTON AND REAR OF 601 FLEMING



REAR OF 601 FLEMING AND SIDE OF 423 SIMONTON




LOOKING TOWARDS THE REAR 421 AND 423




REAR OF 421 [SHED TO BE REMOVED]




REAR OF 421



REAR OF 421 AND 423



REAR OF 423



REAR UPSTAIRS OF 421 AND 423

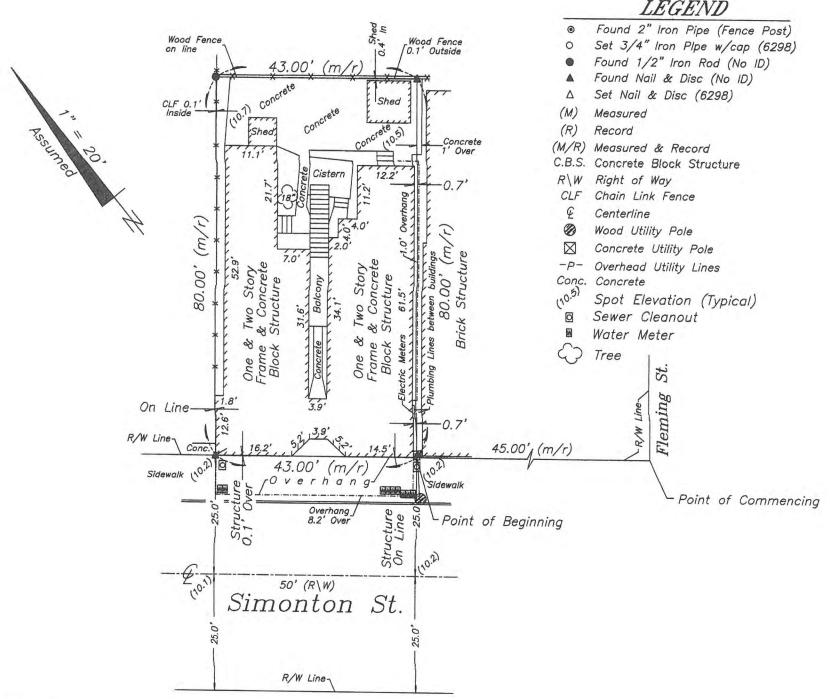


SHED TO BE REMOVED



PROPERTY TO THE REAR OF 421-423 SIMONTON

## Boundary Survey Map of part of Lot 4, of Square 36, according to Wm. A. Whitehead's map of the Island of Key West



1. The legal description shown hereon was furnished by the client or their agent.

2. Underground foundations and utilities were not located.

3. All angles are 90° (Measured & Record) unless otherwise noted.

4. Street address: 421-423 Simonton Street, Key West, FL.

5. This survey is not valid without the signature and the original raised seal of a Florida licensed surveyor and mapper.

6. Lands shown hereon were not abstracted for rights-of-way, easements, ownership, or other instruments of record.

7. North Arrow is assumed and based on the legal description.

8. All bricking and concrete is not shown.

9. Date of field work: June 2, 2016 and September 15, 1016.

10. Ownership of fences is undeterminable, unless otherwise noted.

11. Adjoiners are not furnished.

12. Elevations are shown in parenthesis and refer to Mean Sea Level N.G.V.D. 1929 Datum.
13. Flood Insurance Rate Map Zone: X; Community Panel #120168; 1516K; dated 2/18/05; Revised 6/5/15.

14. Benchmark utilized: BASIC

BOUNDARY SURVEY OF: On the Island of Key West, and known on William A. Whitehead's map of said Island, delineated in February, A.D. 1829, as part of Lot 4 of Square 36. Commencing at a point on the northeast side of Simonton Street, said point being distant 45 feet from the corner of Simonton and Fleming Streets, and running from said point in a Northwesterly direction 43 feet; thence at right angles in a Northeasterly direction 80 feet; thence at right angles in a Southeasterly direction 43 feet; thence at right angles in a Southwesterly direction 80 feet out to Simonton Street to the place of beginning.

BOUNDARY SURVEY FOR: Simonton Partners, LLC;

I HEREBY CERTIFY that this survey was made under my responsible charge and meets the Standard of Practice as set forth by the Florida Board of Professional Surveyors & Mappers in Chapter 5J-17, Florida Administrative Code, pursuant to Section 472.027, Florida Statutes.

THIS SURVEY

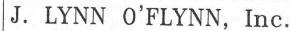
IS NOT

J. LYNN O'FLYNN, INC.

J. Lynn O'Flynn, PSM Florida Reg. #6298

August 18, 2016

ASSIGNABLE Revised 9/16/16 to show tree, elevations & utilities



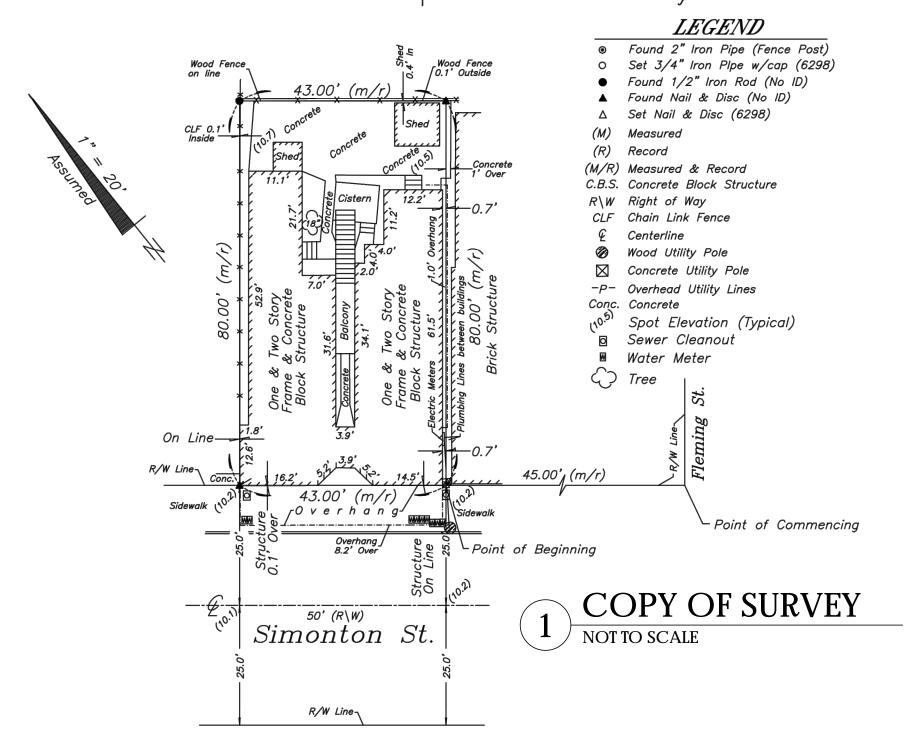


Professional Surveyor & Mapper PSM #6298

430 Duck Ave., Key West, FL 33040 805) 296-7422 FAX (305) 296-2244

# PROPOSED DESIGN

Boundary Survey Map of part of Lot 4, of Square 36, according to Wm. A. Whitehead's map of the Island of Key West



- 1. The legal description shown hereon was furnished by the client or their agent.
  2. Underground foundations and utilities were not located.
- 3. All angles are 90° (Measured & Record) unless otherwise noted. 4. Street address: 421-423 Simonton Street, Key West, FL.
- 5. This survey is not valid without the signature and the original raised seal of a
- Florida licensed surveyor and mapper. 6. Lands shown hereon were not abstracted for rights-of-way, easements, ownership,
- or other instruments of record. 7. North Arrow is assumed and based on the legal description.
- 8. All bricking and concrete is not shown.
- 9. Date of field work: June 2, 2016 and September 15, 1016.
- 10. Ownership of fences is undeterminable, unless otherwise noted. 11. Adjoiners are not furnished.
- 12. Elevations are shown in parenthesis and refer to Mean Sea Level N.G.V.D. 1929 Datum. 13. Flood Insurance Rate Map Zone: X; Community Panel #120168; 1516K; dated 2/18/05; Revised 6/5/15. 14. Benchmark utilized: BASIC

BOUNDARY SURVEY OF: On the Island of Key West, and known on William A. Whitehead's map of said Island, delineated in February, A.D. 1829, as part of Lot 4 of Square 36. Commencing at a point on the northeast side of Simonton Street, said point being distant 45 feet from the corner of Simonton and Fleming Streets, and running from said point in a Northwesterly direction 43 feet; thence at right angles in a Northeasterly direction 80 feet; thence at right angles in a Southeasterly direction 43 feet; thence at right angles in a Southwesterly direction 80 feet out to Simonton Street to the place of beginning.

BOUNDARY SURVEY FOR: Simonton Partners, LLC;


Revised 9/16/16 to show tree, elevations & utilities

I HEREBY CERTIFY that this survey was made under my responsible charge and meets the Standard of Practice as set forth by the Florida Board of Professional Surveyors & Mappers in Chapter 5J-17, Florida Administrative Code, pursuant to Section 472.027, Florida Statutes.

J. LYNN O'FLYNN, INC.

J. Lynn O'Flynn, PSM Florida Reg. #6298 August 18, 2016

THIS SURVEY IS NOT ASSIGNABLE



## 421-423 SIMONTON STREET

KEY WEST, FL 33040 RESIDENTIAL RENOVATION

# HARC SUBMISSION

## SCOPE OF WORK

## SCOPE OF WORK INCLUDES THE FOLLOWING:

- REMOVAL OF THE EXISTING NON-HISTORIC ADDITION AT SIMONTON STREET, AND SHED STRUCTURES AT THE REAR OF PROPERTY.
- RESIDENTIAL RENOVATION AND RESTORATION OF HISTORIC FRONT PORCHES.
- SECOND FLOOR ADDITION AT REAR OF 421 SIMONTON
- SITE WORK AND POOLS

## DRAWING INDEX

## G1.0 COVER AND SURVEY COPY

SITE PLANS AND DATA EXISTING FLOOR PLANS

EXISTING ELEVATIONS EXISTING ELEVATIONS EXISTING ELEVATIONS

PROPOSED FLOOR PLANS PROPOSED ELEVATIONS A3.2

## PROPOSED ELEVATIONS PROPOSED ELEVATIONS

## CODE INFORMATION

APPLICABLE CODES

2014 FLORIDA BUILDING CODES

FEMA (FEDERAL EMERGENCY MANAGEMENT AGENCY) REQUIREMENTS

Flood Zone: X

COPY M.B. INGRAM,R.A.

Michael B. Ingram: License # AR0009306

Expiration Date: February 28, 2017

421-423

**SIMONTON** 

STREET

KEY WEST, FL

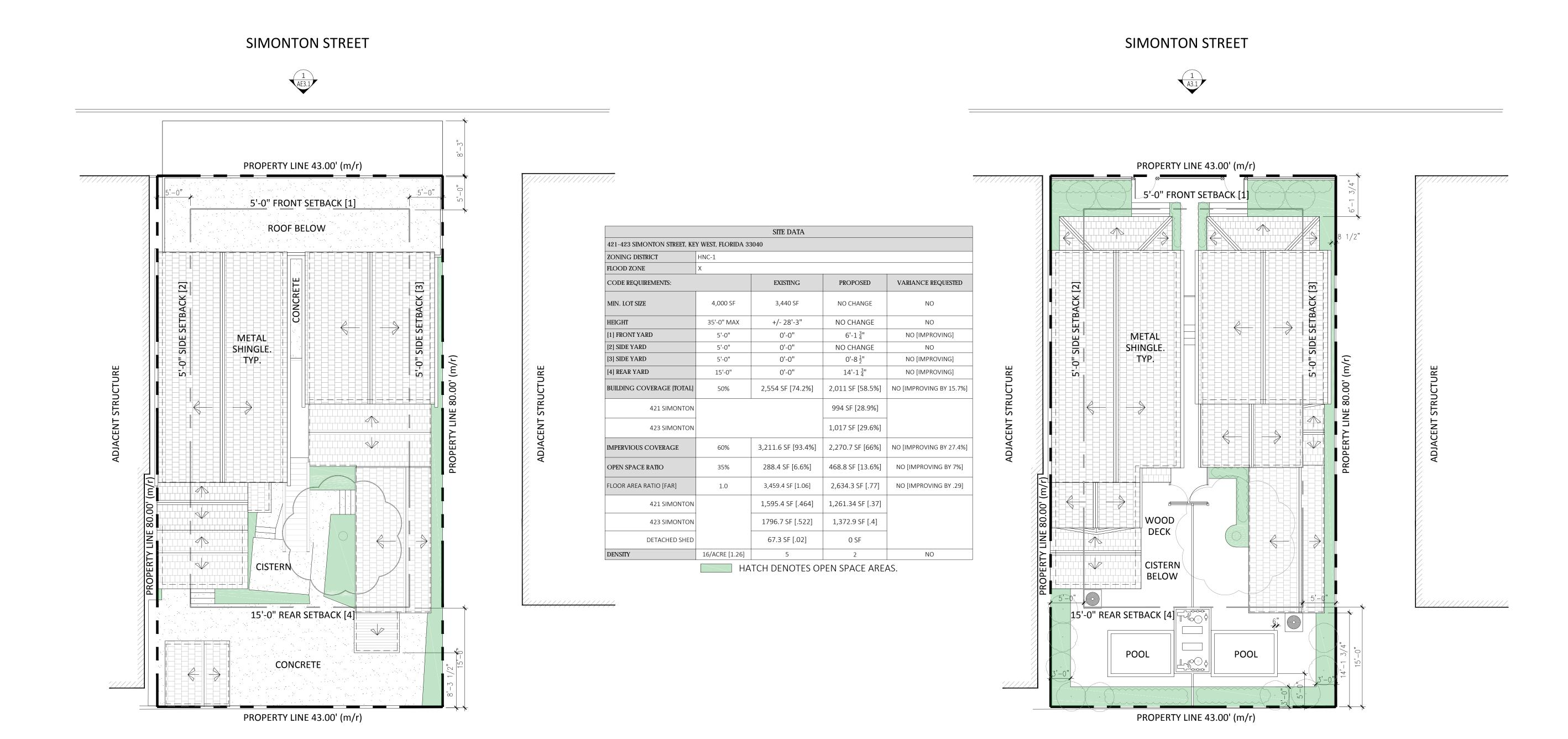
COVER AND

**SURVEY** 

OCT. 27, 2016

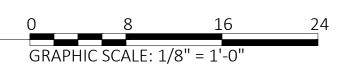
**CONSULTANT:** 

A2O ARCHITECTURE EMAIL: A2OARCHITECTURE@GMAIL.COM

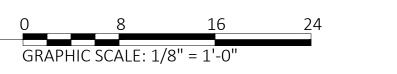


EXISTING SITE PLAN

SCALE: 1/8"=1'-0"







Michael B. Ingram: License # AR0009306 Expiration Date: February 28, 2017

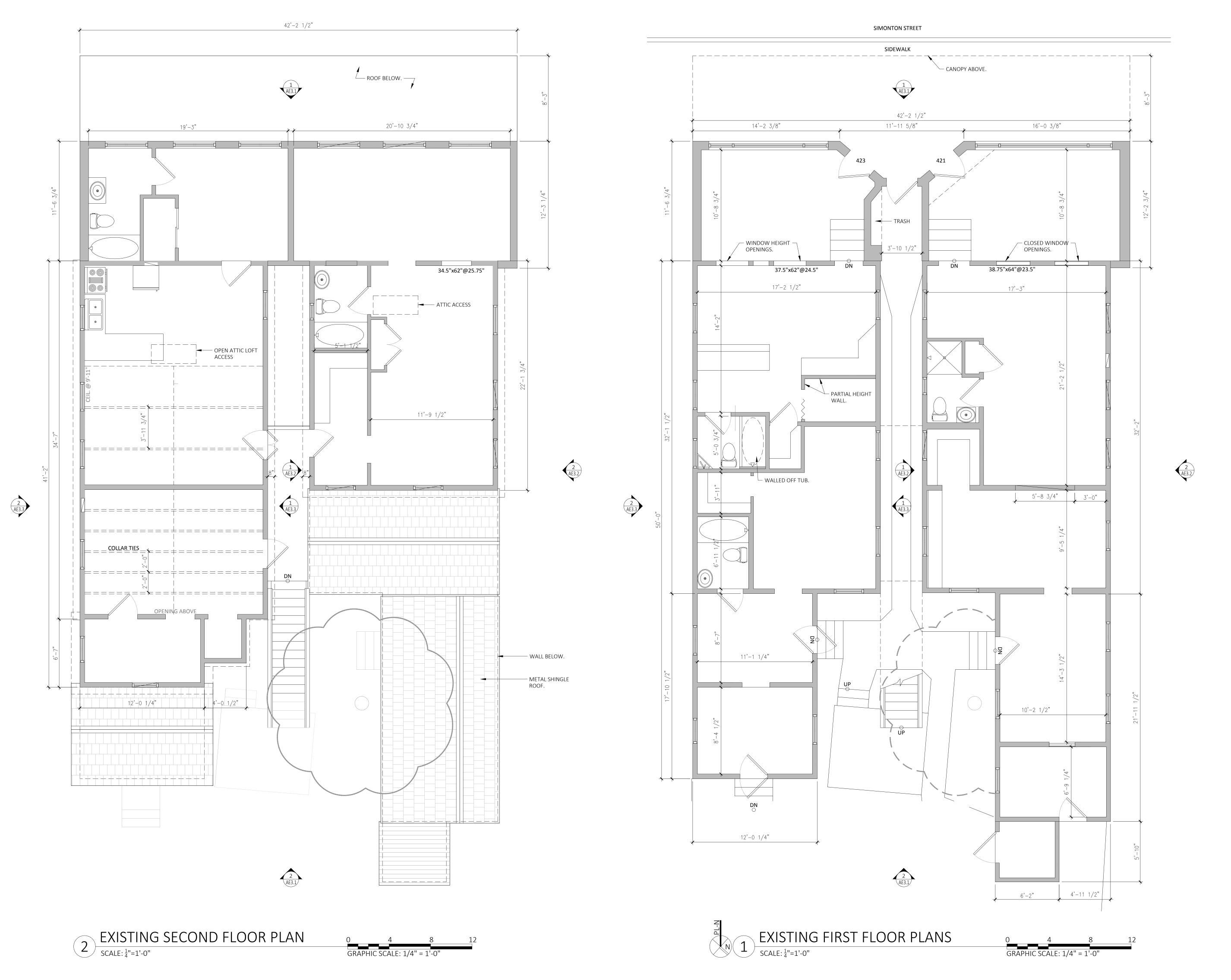
421-423
SIMONTON
STREET
KEY WEST, FL

SITE PLANS

AND DATA

M.B. INGRAM,R.A. OCT. 27, 2016

A1.1



CONSULTANT:

A2O ARCHITECTURE

EMAIL: A2OARCHITECTURE@GMAIL.COM
PROF. REG. AA26003092

Michael B. Ingram: License # AR0009306 Expiration Date: February 28, 2017

> 421-423 SIMONTON STREET

KEY WEST, FL

EXISTING FLOOR PLANS

M.B. INGRAM, R.A.

OCT. 27, 2016

AE2.1

CONSULTANT: A2O ARCHITECTURE EMAIL: A2OARCHITECTURE@GMAIL.COM PROF. REG. AA26003092

Michael B. Ingram: License # AR0009306 Expiration Date: February 28, 2017

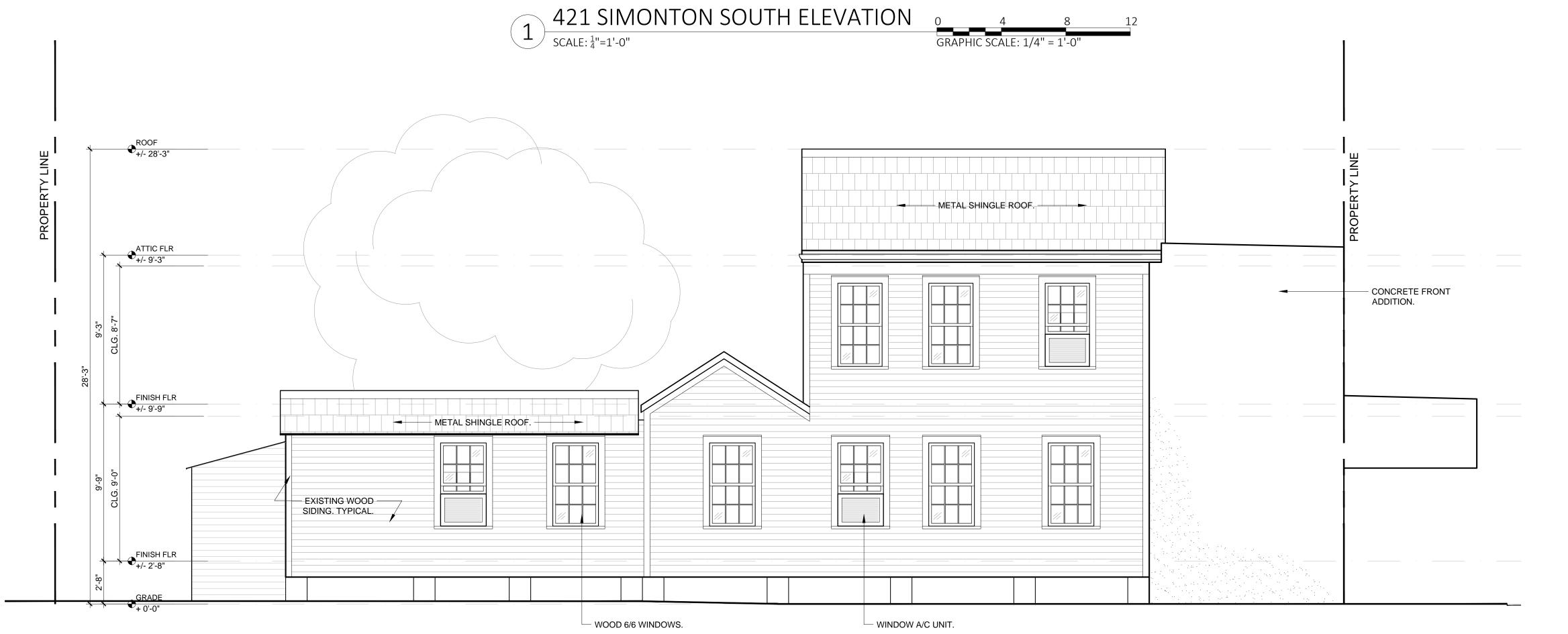
421-423 SIMONTON STREET

KEY WEST, FL

EXISTING ELEVATIONS

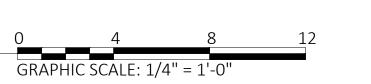
M.B. INGRAM, R.A. OCT. 27, 2016

AE3.1



2 421 SIMONTON NORTH ELEVATION

SCALE: ½"=1'-0"



A2O ARCHITECTURE

EMAIL: A2OARCHITECTURE@GMAIL.COM
PROF. REG. AA26003092

CONSULTANT:

Michael B. Ingram: License # AR0009306 Expiration Date: February 28, 2017

> 421-423 SIMONTON STREET

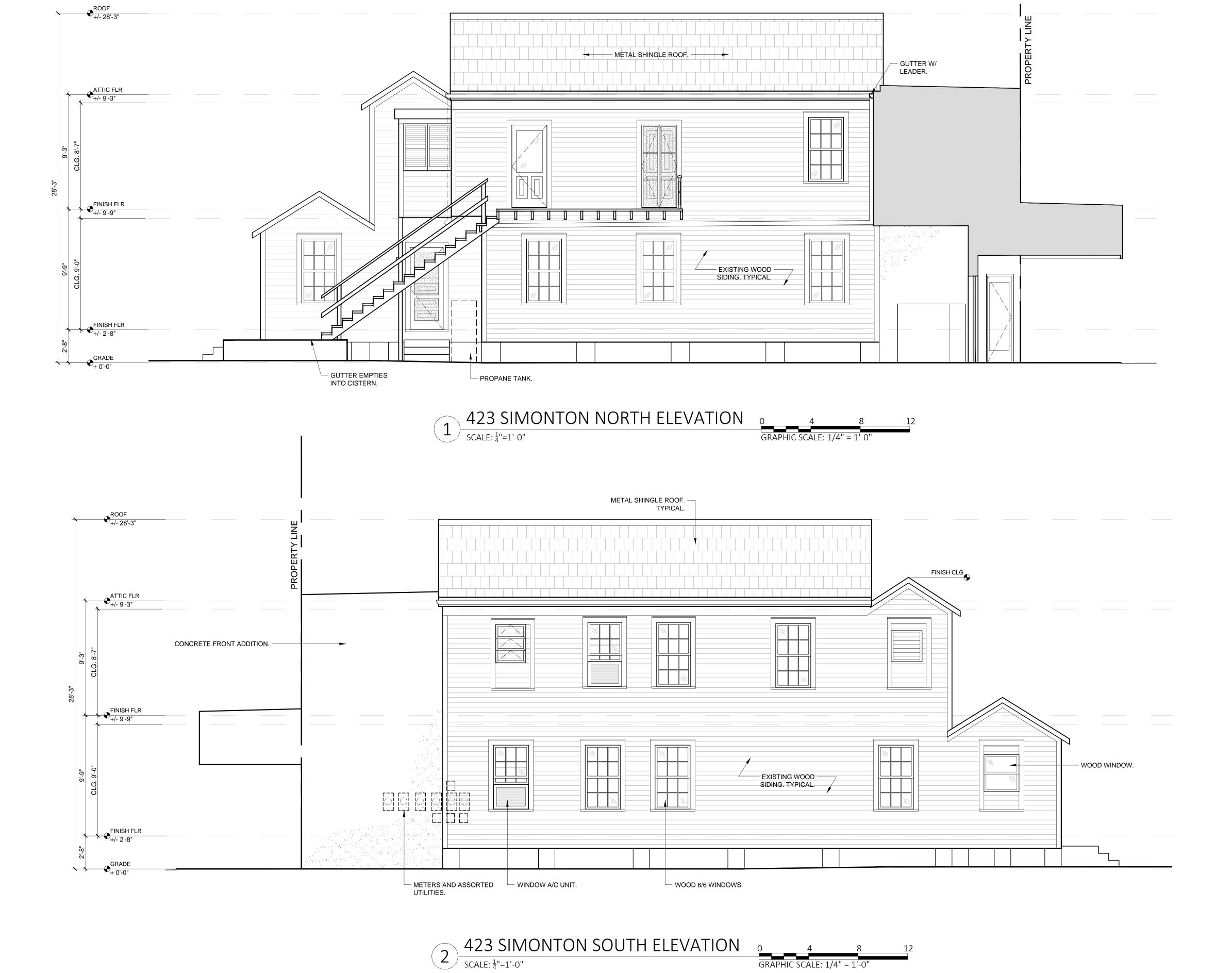
KEY WEST, FL

EXISTING ELEVATIONS

M.B. INGRAM, R.A.

OCT. 27, 2016

AE3.2



GRAPHIC SCALE: 1/4" = 1'-0"

Michael B. Ingram: License # AR0009306 Expiration Date: February 28, 2017

421-423 SIMONTON STREET

KEY WEST, FL

EXISTING ELEVATIONS

M.B. INGRAM, R.A.

OCT. 27, 2016

AE3.3



12'-1 1/2"

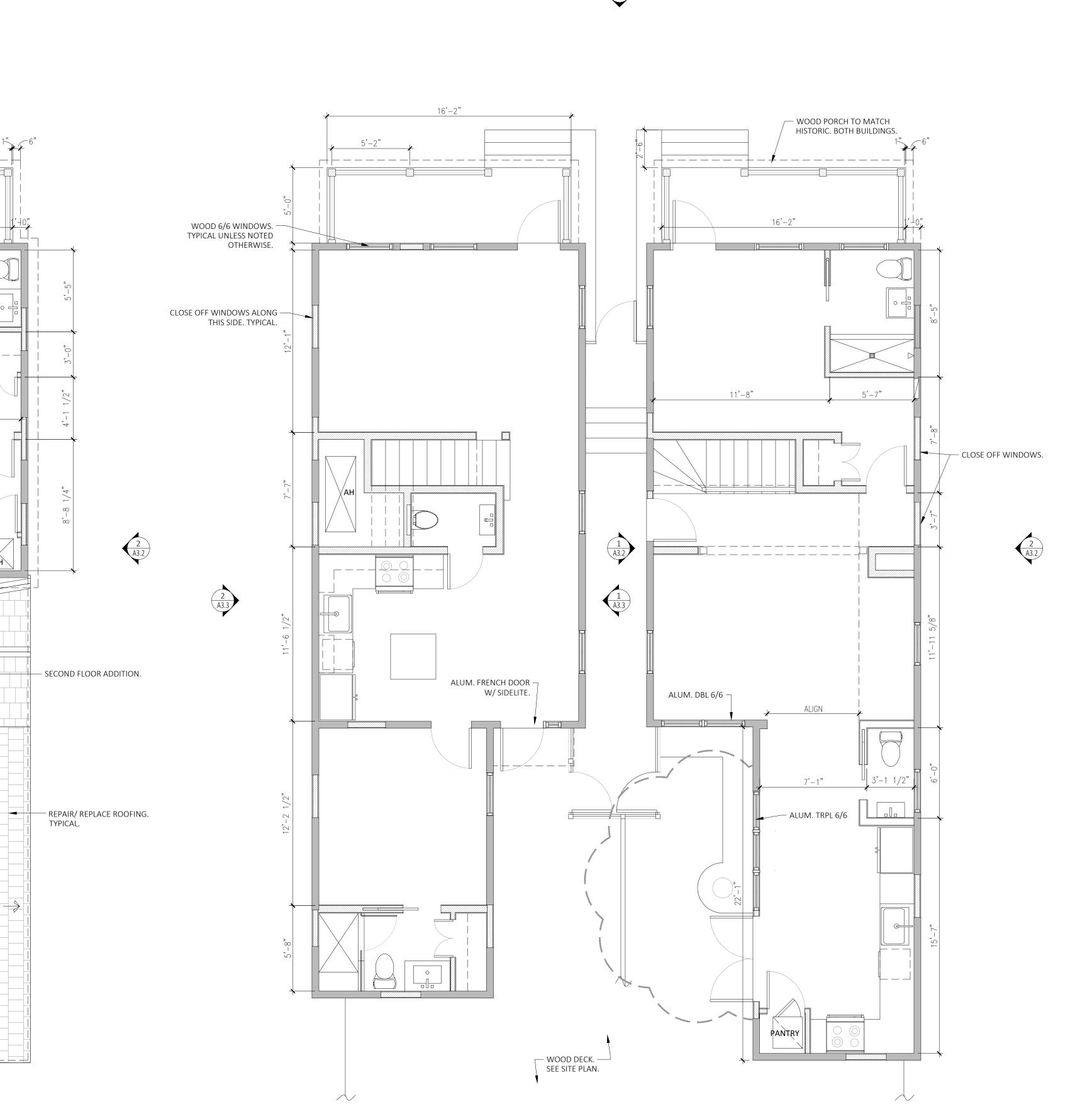
WOOD 6/6 WINDOWS. – TYPICAL UNLESS NOTED OTHERWISE.

CLOSE OFF WINDOWS ALONG — THIS SIDE. TYPICAL. — WOOD PORCH TO MATCH HISTORIC. BOTH BUILDINGS.

10'-9"

ALUM. DBL 6/6  $\neg$ 

EXISTING TREE —



PROPOSED SECOND FLOOR PLANS

O

GRAPHIC SCALE: 1/4" = 1'-0"

PROPOSED FIRST FLOOR PLANS

O 4 8 12

SCALE: \frac{1}{4}"=1'-0"

GRAPHIC SCALE: 1/4" = 1'-0"

Michael B. Ingram: License # AR0009306 Expiration Date: February 28, 2017

> 421-423 SIMONTON STREET

KEY WEST, FL

PROPOSED FLOOR PLANS

M.B. INGRAM,R.A.

OCT. 27, 2016

A2.1







Michael B. Ingram: License # AR0009306 Expiration Date: February 28, 2017

421-423 SIMONTON STREET

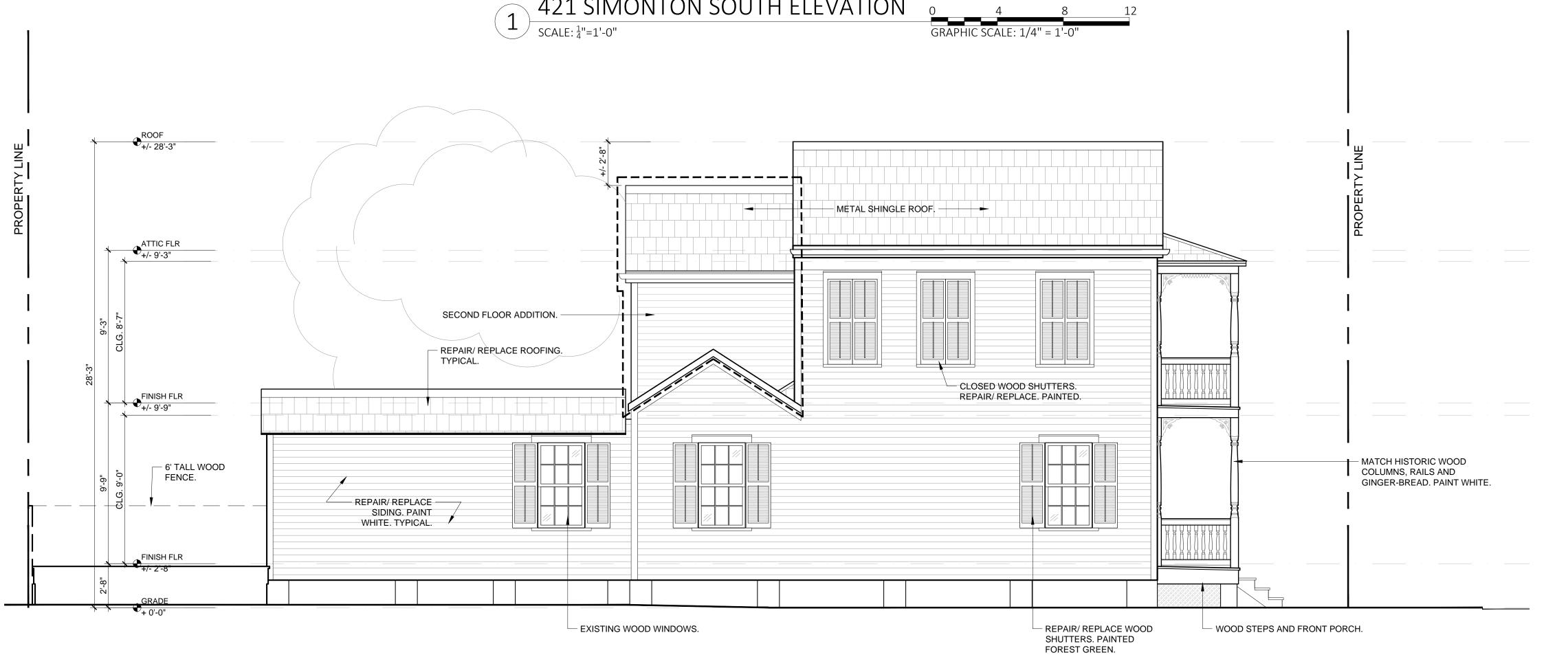
KEY WEST, FL

PROPOSED ELEVATIONS

M.B. INGRAM,R.A.

OCT. 27, 2016

A3.1



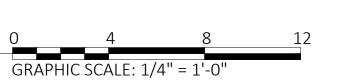
ROOF +/- 28'-3"

ATTIC FLR +/- 9'-3"

FINISH FLR +/- 9'-9" MATCH HISTORIC WOOD — COLUMNS, RAILS AND GINGER-BREAD. PAINT WHITE.

> CLOSED WOOD SHUTTERS. — REPAIR/ REPLACE. PAINTED.

2 421 SIMONTON NORTH ELEVATION O GRA



Michael B. Ingram: License # AR0009306 Expiration Date: February 28, 2017

> 421-423 SIMONTON STREET

KEY WEST, FL

PROPOSED ELEVATIONS

M.B. INGRAM,R.A.

OCT. 27, 2016

A3.2

GRAPHIC SCALE: 1/4" = 1'-0"

CONSULTANT:

Michael B. Ingram: License # AR0009306 Expiration Date: February 28, 2017

421-423 SIMONTON STREET

KEY WEST, FL

PROPOSED ELEVATIONS

M.B. INGRAM, R.A.

OCT. 27, 2016

The Historic Architectural Review Commission will hold a public hearing at 5:30 p.m., November 16, 2016 at Old City Hall, 510 Greene Street, Key West, Florida. The purpose of the hearing will be to consider a request for:

RECONSTRUCTION OF TWO FRONT PORCHES AND FACADES. RENOVATIONS TO HOUSES. SECOND STORY ADDITION AT REAR OF 421 SIMONTON. SITE IMPROVEMENTS INCLUDING TWO POOLS AND FRONT FENCE. DEMOLITION OF TWO-STORY ADDITION ATTACHED TO THE FONT OF TWO HISTORIC HOUSES. DEMOLITION OF REAR ROOF SAWTOOTH ON 421 SIMONTON. DEMOLITION OF WOOD STAIRCASE, DECKS AND SHEDS.

## FOR-#421-423 SIMONTON STREET

Applicant – Michael Ingram

**Application #H16-03-0081** 

If you wish to see the application or have any questions, you may visit the Planning Department during regular office hours at 3140 Flagler Avenue, call 305-809-3973 or visit our website at <a href="https://www.citvofkevwest-fl.gov">www.citvofkevwest-fl.gov</a>.

## THIS NOTICE CAN NOT BE REMOVED FROM THE SITE UNTIL HARC FINAL DETERMINATION

ADA ASSISTANCE: It is the policy of the City of Key West to comply with all requirements of the Americans with Disabilities Act (ADA). Please call the TTY number at 800-955-8771 or 800-955-8770 (Voice) or the ADA Coordinator at 305-809-3731 at least five business days in advance for sign language interpreters, assistive listening devices, or materials in accessible format.

## HARC POSTING AFFIDAVIT

STATE OF FLORIDA: COUNTY OF MONROE:
BEFORE ME, the undersigned authority, personally appeared, who, first being duly sworn, on oath depose and says that the following statements are true and correct to the best o his/her knowledge and belief:
1. That a legal notice for Public Notice of Hearing of the Historic Architectura Review Commission (HARC) was placed on the following address:  421-423 GIMENTON STREET on the griff day of NOVEMBER, 2016.  This legal notice(s) contained an area of at least 8.5"x11".
The property was posted to notice a public hearing before the Key West Historic Architectural Review Commission to be held on November 2016.  The legal notice(s) is/are clearly visible from the public street adjacent to the property.
The Certificate of Appropriateness number for this legal notice is HI 6-03-008
2. A photograph of that legal notice posted in the property is attached hereto.
Date: 6 Nov. 2014.  Address: 504 Gagria St  City: Key hiert  State, Zip: 330+0
The forgoing instrument was acknowledged before me on this ** day of November 2014.
By (Print name of Affiant)

Print Name: Versice Clears

Notary Public - State of Florida (seal)

My Commission Expires: 1/10/17

NOTARY PUBLIC

Sign Name:



# PROPERTY APPRAISER INFORMATION



## Scott P. Russell, CFA **Property Appraiser** Monroe County, Florida

Key West (305) 292-3420 Marathon (305) 289-2550 Plantation Key (305) 852-7130

Contact Us Website tested on IE8, IE9, & Firefox. Departments Exemptions Save Our Homes Portability Homestead Fraud Property Search Tax Estimator GIS/Maps Millages/Taxroll Info Appeals/VAB Forms Office quoicasions observations of the Company of the Company

The Offices of the Property Appraiser will be closed Friday November 11th in observance of Veterans Day.

## **Property Record Card -**

## Maps are now launching the new map application version.

Return to Search Results | Modify Search | New Search | Send Email to MCPA Regarding this Parcel | Estimate Taxes on this Parcel

Previous Record Alternate Key: 1006581 Parcel ID: 00006360-000000 Next Record

## **Ownership Details**

## Mailing Address:

SIMONTON PARTNERS LLC 3340 N ROOSEVELT BLVD STE 6 KEY WEST, FL 33040-8021

## **Property Details**

PC Code: 12 - STORE/OFF/RES OR COMBINATION

Millage Group: 10KW Affordable Housing: No Section-Township-

Range:

Property Location: 423 SIMONTON ST KEY WEST

421 SIMONTON ST KEY WEST

Legal Description: KW PT LOT 4 SQR 36 G12-444/445 OR564-150 OR1176-1632/33 OR2799-

1921/22 OR2799-1925/26

## **Click Map Image to open interactive viewer**

## **Monroe County Links**

- » Monroe County Home Page
- » BOCC
- » Growth Management
- » Building Dept.
- » Code Compliance
- » FEMA Flood Insurance Info

## **Monroe County Constitutional Officers**

- » Clerk of the Courts
- » Sheriff's Office
- » Elections Supervisor
- » Tax Collector

## **Monroe County Cities**

- » City of Key West
- » City of Marathon
- » City of Key Colony Beach
- » City of Layton
- » Islamorada, Village of Islands

## **First Time Home Buyer** (IRS)

- » Cancellation of Debt Flyer (English)
- » Cancellation of Debt Flyer (Spanish)
- » 1st Time Homebuyers Fact
- » 1st Time Homebuyers Basic <u>Information</u>
- » 1st Time Homebuyers

**Scenarios** 

» 1st Time Homebuyers Q& A's

## **IRS Links**

- » Make Work Pay Credit
- » Energy Conservation Credit

## **Other Links**



» FL Dept Rev - Property TaxOversight» Census Info

## **Exemptions**

Exemption	Amount
44 - ADDL HOMESTEAD	25,000.00
39 - 25000 HOMESTEAD	25,000.00

## **Land Details**

Land Use Code	Frontage	Depth	Land Area
100D - COMMERCIAL DRY	44	80	3,520.00 SF

## **Building Summary**

Number of Buildings: 1
Number of Commercial Buildings: 1
Total Living Area: 3718

Year Built: 1933

## **Building 1 Details**

 Building Type
 Condition P

 Effective Age 16
 Perimeter 578

 Year Built 1933
 Special Arch 0

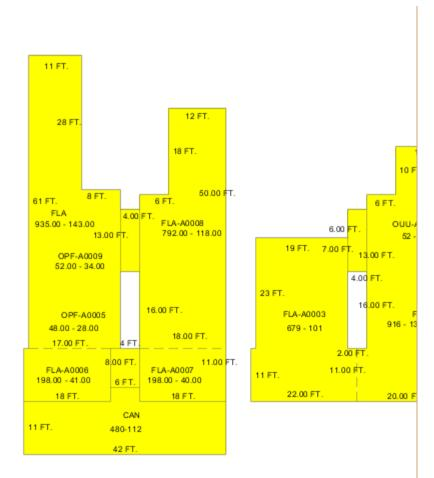
 Functional Obs 0
 Economic Obs 0

Inclusions:

Roof Type Roof Cover
Heat 1 Heat 2
Heat Src 1 Heat Src 2

**Extra Features:** 

2 Fix Bath 0
3 Fix Bath 2
4 Fix Bath 0
5 Fix Bath 0
6 Fix Bath 0
7 Fix Bath 0
Extra Fix 25



## Sections:

Nbr	Туре	Ext Wall	# Stories	Year Built	Attic	A/C	Basement %
0	FLA		1	1965			
0	OUU		1	1965			
0	OPF		1	1965			
0	FLA		1	1965			
0	FLA		1	1965			
0	FLA		1	1965			
0	OPF		1	1965			
1	FLA		1	1965			
2	CAN		1	1965			
3	FLA		1	1965			

## Interior Finish:

Section Nbr	Interior Finish Nbr	Туре
		1 STY STORE-B
		1 STY STORE-B
		APTS-D
		APTS-D

1579	APARTMENTS
1580	CAN
1581	APARTMENTS

## **Exterior Wall:**

Interior Finish Nbr	Туре
437	AB AVE WOOD SIDING
438	C.B.S.

## **Appraiser Notes**

ANTIQUES KEY WEST

2004-10-26 BEING OFFERED FOR \$2,299,000. FROM THE KW CITIZEN-SKI

## **Parcel Value History**

Certified Roll Values.

## View Taxes for this Parcel.

Roll Year	Total Bldg Value	Total Misc Improvement Value	Total Land Value	Total Just (Market) Value	Total Assessed Value	School Exempt Value	School Taxable Value
2016	394,650	0	666,503	1,061,153	919,264	25,000	894,265
2015	394,650	0	666,503	1,061,153	918,849	25,000	893,850
2014	404,516	0	648,490	1,053,006	911,779	25,000	886,780
2013	419,316	0	616,065	1,035,381	896,633	25,000	871,634
2012	419,316	0	616,065	1,035,381	894,366	25,000	870,665
2011	429,182	0	684,517	1,113,699	816,583	25,000	932,442
2010	429,182	0	425,181	854,363	746,562	25,000	721,562
2009	443,982	0	436,513	880,495	766,294	25,000	741,295
2008	443,982	0	457,600	901,582	783,322	25,000	758,322
2007	314,156	0	457,600	771,756	676,618	25,000	651,618
2006	314,156	0	352,000	666,156	589,826	25,000	564,826
2005	228,787	0	316,800	545,587	490,702	25,000	465,702
2004	230,438	0	228,800	459,238	452,939	25,000	427,939
2003	230,438	0	140,800	371,238	367,439	25,000	342,439
2002	230,438	0	140,800	371,238	367,267	25,000	342,267
2001	230,438	0	140,800	371,238	367,154	25,000	342,154
2000	133,215	0	95,040	228,255	228,255	25,000	203,255
1999	133,215	0	95,040	228,255	228,255	25,000	203,255
1998	133,215	0	95,040	228,255	228,255	25,000	203,255
1997	140,255	0	88,000	228,255	228,255	25,000	203,255

1996	140,255	0	88,000	228,255	228,255	25,000	203,255
1995	140,255	0	88,000	228,255	228,255	25,000	203,255
1994	140,255	0	88,000	228,255	228,255	25,000	203,255
1993	140,255	0	88,000	228,255	228,255	25,000	203,255
1992	140,255	0	88,000	228,255	228,255	25,000	203,255
1991	140,255	0	88,000	228,255	228,255	25,000	203,255
1990	153,455	0	74,800	228,255	228,255	25,000	203,255
1989	151,702	0	73,920	225,622	225,622	25,000	200,622
1988	130,110	0	66,880	196,990	196,990	25,000	171,990
1987	141,166	0	32,340	173,506	173,506	25,000	148,506
1986	115,177	0	31,680	146,857	146,857	25,000	121,857
1985	105,940	0	31,680	137,620	137,620	0	137,620
1984	94,980	0	31,680	126,660	126,660	0	126,660
1983	94,980	0	15,770	110,750	110,750	0	110,750
1982	76,197	0	15,770	91,967	91,967	25,000	66,967

## **Parcel Sales History**

NOTE: Sales do not generally show up in our computer system until about two to three months after the date of sale. If a recent sale does not show up in this list, please allow more time for the sale record to be processed. Thank you for your patience and understanding.

Sale Date	Official Records Book/Page	Price	Instrument	Qualification
6/1/2016	2799 / 1921	1,200,000	WD	01
6/1/2016	2799 / 1925	100	QC	11
2/1/1974	564 / 150	45,500	00	Q

This page has been visited 107,006 times.

Monroe County Property Appraiser Scott P. Russell, CFA P.O. Box 1176 Key West, FL 33041-1176