

EASEMENT APPLICATION City of Key West Planning Department

EASEMENT APPLICATION City of Key West Planning Department 3140 Flagler Avenue Street, Key West, FL 33040 (305) 809-3720	
Please read carefully before submitting applications	
Easement Application	
Please print or type a response to the following:	
1. Name of ApplicantDEP/ DSL on behalf of the BOT	
2. Site Address <u>600 White Street</u>	
 Applicant is: Owner Authorized RepresentativeX (attached Authorization Form must be completed) Address of Applicant3900 Commonwealth Blvd. Tallahassee, FL 32399 MS 130 	
 5. Phone # of Applicant <u>850-245-2625</u> Mobile# 5. Phone # of Applicant <u>850-245-2625</u> Mobile# 6. Name of Owner, if different than above <u>Board of Trustees of the Internal Improvement Trust F</u> 	Sund
7. Address of Owner	
8. Phone Number of Owner Email	
9. Zoning District of Parcel RE#	
10. Description of Requested Easement and Use. Please itemize if more than one easement	
is requested <u>To resolve the encrochment of a state owned building onto key west</u> property	
11. Are there any existing easements, deed restrictions or other encumbrances attached to the subject property? Yes Nox If Yes, please describe and attach relevant documents	

The following must be included with this application:

- 1. Copy of a recorded warranty deed showing the current ownership and a legal description of the property. (Typically a description of the property without the easement).
- 2. Two (2) original, signed and sealed copies of site surveys (No larger than 11"x 17") illustrating buildings and structures existing on the property as of the date of the request with a legal description of the entire property.
- 3. Two (2) original, signed and sealed Specific Purpose Surveys (No larger than 11"x 17") illustrating buildings and structures with a legal description of the easement area requested.
- 4. Color photographs from different perspectives showing the proposed easement area.
- 5. Application Fee by check payable to the City of Key West in the amount of **\$2000.00**, plus **\$400.00** for each additional easement on the same parcel. Please include a **separate** fee of **\$50.00** for Fire Department Review and an advertising and noticing fee of **\$100.00**.
- 6. Notarized Verification Form.
- 7. Notarized Authorization Form, if applicable. An Authorization form is required if a representative is applying on behalf of the owner.



ERTIFICATE OF LIABILITY INSURANCE

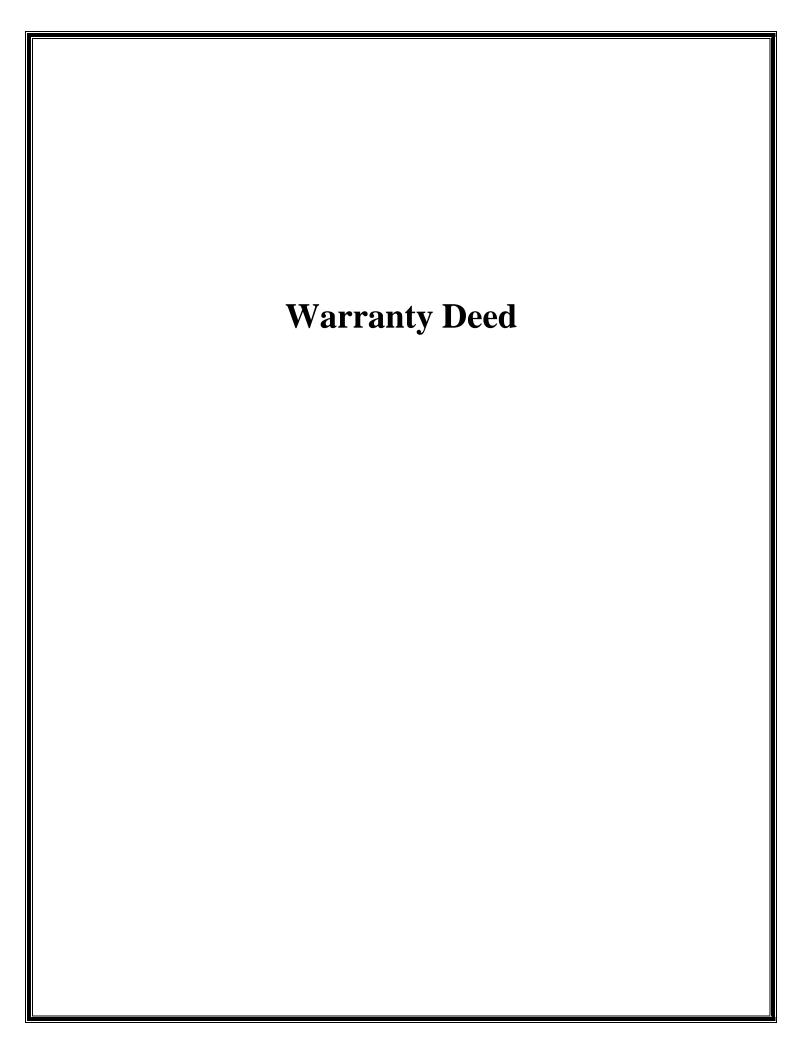
TSULLIVAN

DATE (MM/DD/YYYY)

HISTFLO-01

			,Et	K I I	FICATE OF LIA	ARIL		OURAN	GE	01	/11/2017
CI BI	ERT ELO	CERTIFICATE IS ISSUED AS A IFICATE DOES NOT AFFIRMAT W. THIS CERTIFICATE OF INS ESENTATIVE OR PRODUCER, AN	IVEL SUR/	Y OI ANCE	R NEGATIVELY AMEND, E DOES NOT CONSTITU	, EXTE	ND OR ALT	ER THE CO	OVERAGE AFFORDED	BY TH	IE POLICIES
lf	SU	RTANT: If the certificate holder BROGATION IS WAIVED, subjec ertificate does not confer rights to	ct to	the	terms and conditions of	the pol	cy, certain	policies may			
24 C	ry, [omi	R Donnelly & Parr nerce St. re, MD 21202				CONTAC NAME: PHONE (A/C, No, E-MAIL ADDRES	_{Ext):} (410) 6	685-4625	FAX (A/C, No)	(410)	685-3071
							INS		RDING COVERAGE y Co. of Reading, PA		NAIC # 20427
INSU	RED					INSURE	к в : Contine	ental Casua	Ity Company		20443
		Historic Florida Keys Found	atior	n		INSURE	c:Transp	ortation Ins	urance Services, Inc		20494
		510 Greene Street				INSURE	RD:				
		Key West, FL 33040				INSURE	RE:				
						INSURE	RF:				
CO	VER	AGES CER	TIFI	CATE	E NUMBER:				REVISION NUMBER:		
IN CE	DIC/ ERTI	S TO CERTIFY THAT THE POLICIE ATED. NOTWITHSTANDING ANY R FICATE MAY BE ISSUED OR MAY JSIONS AND CONDITIONS OF SUCH	EQU PER	IREMI TAIN,	ENT, TERM OR CONDITIO , THE INSURANCE AFFORI	n of Ai Ded By	NY CONTRA	CT OR OTHEF	R DOCUMENT WITH RESP ED HEREIN IS SUBJECT	ECT TC	WHICH THIS
INSR LTR		TYPE OF INSURANCE	ADDL INSD	SUBR WVD	POLICY NUMBER		POLICY EFF (MM/DD/YYYY)	POLICY EXP (MM/DD/YYYY)	LIMI	TS	
Α	X	COMMERCIAL GENERAL LIABILITY			4025933848		07/01/2016	07/01/2017	EACH OCCURRENCE DAMAGE TO RENTED PREMISES (Ea occurrence)	\$ \$	1,000,000 300,000
									MED EXP (Any one person)	\$	10,000
									PERSONAL & ADV INJURY	\$	1,000,000
	GEN	VL AGGREGATE LIMIT APPLIES PER:							GENERAL AGGREGATE	\$	2,000,000
	X								PRODUCTS - COMP/OP AGG	\$ \$	2,000,000
	АШТ								COMBINED SINGLE LIMIT	\$	
		ANY AUTO							(Ea accident) BODILY INJURY (Per person)	\$	
		OWNED AUTOS ONLY HIRED AUTOS ONLY AUTOS ONLY AUTOS ONLY							BODILY INJURY (Per accident) PROPERTY DAMAGE (Per accident)	1	
		AUTOS ONLY AUTOS ONLY							(Per accident)	\$	
в	х	UMBRELLA LIAB X OCCUR							EACH OCCURRENCE	\$	1,000,000
		EXCESS LIAB CLAIMS-MADE			4025933882		07/01/2016	07/01/2017	AGGREGATE	\$	1,000,000
		DED RETENTION \$							AGGINEGATE	\$	
С	AND	RKERS COMPENSATION EMPLOYERS' LIABILITY			4030771541		07/01/2016	07/01/2017	PER OTH- STATUTE ER		100,000
	OFF	PROPRIETOR/PARTNER/EXECUTIVE CER/MEMBER EXCLUDED?	N / A					•••••	E.L. EACH ACCIDENT	\$	500,000
	If yes	s, describe under							E.L. DISEASE - EA EMPLOYE		100,000
	DES	CRIPTION OF OPERATIONS below							E.L. DISEASE - POLICY LIMIT	\$	100,000
DESC	CRIPT	ION OF OPERATIONS / LOCATIONS / VEHICI		ACORI	D 101, Additional Remarks Schedu	ile, mav be	attached if mor	re space is requir	red)		
		ey West is named as additional ins				.,		io ioqui	~ ,		
CEF	R TIF					CANC	ELLATION				
		City of Key West 1300 White Street Key West, FL 33040				THE	EXPIRATIO	N DATE TH	ESCRIBED POLICIES BE C IEREOF, NOTICE WILL Y PROVISIONS.		
		Ney West, FL 33040					ized represe				
	-										

© 1988-2015 ACORD CORPORATION. All rights reserved.



Document Type:	AGENCY DEED	[ADF Coversheet]
-----------------------	-------------	------------------

۰.

PURSUIT ID #	35099 F	L-SOLARIS #	A41412	DM ID	
Original Agency	ARCHIVES, HIST	ORY/DEPT OF ST	TATE & SECR	ETARY OF ST	ATE [452]
Instrument Desc.		DEH	E D		
BLA Review #		32	7386		
			CARMORY		
Facility Name		WEST HISTORI		BUILDING	
Consideration					
Document Date		8/6	§1903		
Reservations N	No Rever	ter No	Conserv	vation	Yes
Original County		MO	NROE		
Section(s)	31 TAKEN FR	OM CITY OF K	EY WEST P	PLAT	
Township(s)	67S				
Range(s)	25E				
Total Area	0.13		Area Unit	(A) Acr	eage
County Book / Page	/ Туре	MONROE	B: U	Pg: 523	<u>B</u>
County Book / Page	/ Туре		B:	Pg:	
County/Instrument #					
Shared Ownership	No	Shared Owner's	Name		
Cost (LUS)	\$10,011.30				
Grantor's Name		MONRO	E COUNTY		
Comments:					
<u> </u>					
Date prepped:	Tax II) # entered:	La	nd Use Summa	ary #
3/14/2014		✓		440010	
MAA'd for Rescan &	z/or Additional pg	[S	Scan Box #	702	R

The information on this page was collected during the prep phase of scanning and is an aid for data entry. Please refer to the document actual information.

BLA NUMBER REQUEST FORM

FROM: Connie Stockwell	DATE: 3/13/2014
PROJECT NAME:	KEY WEST HISTORIC ARMORY BUILDING
PURCHASE PRICE:	\$10,011.30
ACREAGE:	.13
CASE NO. (If Applicable):	
TAX ID/PARCEL NO:	540101 01 (0001029000000) TAXIN ALT. REY 1010570
NAME OF SELLER:	MONROE COUNTY

BLA NUMBER:	327386
--------------------	--------

ASSIGNED BY: Daphne Thomas

DATE ASSIGNED: 3/13/2014

PI ID: IMU0440010.0 PI NAME: HISTORIC KEY WEST "OLD ARMORY BLDG" ACTIVE YN: Y ACREAGE: 0.13 COST: \$10,011 COUNTY NAME: MONROE CURRENT AGENCY: ARCHIVES, HISTORY - DEPARTMENT OF STATE AND SECRETARY OF STATE ORIGINAL AGENCY: ARCHIVES, HISTORY - DEPARTMENT OF STATE AND SECRETARY OF STATE INTEREST TYPE DESC: DEED - (WARRANTY, QUITCLAIM, COUNTY, ETC.) (PART OF LD REMARK: IN LOT 2 SQUARE (BLOCK) 55 CITY OF KEY WEST, PLAT BK "I" PG 36-37 LOT 19 OF SQUARE 55) BEGIN AT COR OF WHITE & SOUTHARD STS & RUN THE ALG SOUTHARD ST SWLY 90.5 FT, TH AT RT ANGLES SELY 62 FT, TH AT RT ANGLE NELY PARALLEL TO SOUTHARD ST 90.5 FT TO WHITE ST. DB "U" PG 523. (SEE DEED IN DEPT OF STATE / OLD ARMORY BUILDING) (LEASE 3893 TO DEPT OF STATE WITH SUBLEASE TO HISTORIC KEYS FOUNDATION, INC., A NON-PROFIT ORGANIZATION) SUBSUB LEASED TO THE STUDIOS OF KEY WEST INC 3893-01-01 AMEND #2 VALUE ASSESSED: \$233,377 VALUE JUST: \$233,377 VALUE LAND: \$22,041 UPDATED UID: STOCKWELL C UPDATED DATE: 03/13/2014 SPECIAL NOTE DESC: ENCUMBERED PARCEL SPECIAL NOTE DESC: CONSERVATION LAND LD ID: LD000081048 METES BOUNDS YN: Y SUBDIVISION NAME: CITY OF KEY WEST STR: 31 67S 25E 32 67S 25E 6 68S 25E COUNTY NAME: MONROE COMPLETE DESC: N LOT: 2 PI ID: IMU0440010.0 00440011.5 00440011.6 LD ID: LD000338930 STR: 31 67S 25E COUNTY NAME: MONROE PI ID: IMU0440010.0 LD ID: LD000631085 METES BOUNDS YN: Y SUBDIVISION NAME: WILLIAM A WHITEHEADS MAP STR: 31 67S 25E COUNTY NAME: MONROE PI ID: IMU0440010.0 LD ID: LD000784283 METES BOUNDS YN: Y LD REMARK: AMENDMENT #2 TO SUB-SUBLEASE 3893-01-01. STR: 31 67S 25E COUNTY NAME: MONROE PI ID: IMU0440010.0 Inherited IMU Data MANAGEMENT REC: LEASE 3893 TO DOS 1990 - 50 YRS MARK HURD NUMBER: 585 DOR TAX NBR: 540101 01 00010290000000

```
COUNTY NAME: MONROE
```

DB 4- Pgs23 J. V. B. Prippel a Antany Public in & far said boundy hereby certify that Brily Jand blacked to and will lensured to by the period who executed the foregoing deed by hed sealed is subseribed is the said Bonily Jand Alarted acknailedged the execution thereof to be hed own act 2) deed to far the used to purposed herein mentioned. Witness any hand a seal this 22" day of September 1903 10 J. C. Trippel Auly recorded Oct. 23" 1903. Apow Regnolds, plerted By A. G. Filer, A. O. Whereas and det of the Legislature of the State of standar enlitted "and alet to anthonize the purchase by the state of thoridad frond the County of Monroe certain premises for and annong of for other purposed at Reyllest storida "word approved "d became a law may 1# 1903, the first section of which act is as follows: Be it enacted by the Legislature of the State of Horida. Sections 1, that the sund of #10 011.30 by paid to the County of monrod for the following described premises; all that certain piece, parcel or lat of land in Squard No. 55, in the Dity of Ner, West poundy of manos State of alarida, beginning ab the corner of Whill " Southard Streets, is running thereo along Southond Street in a Southwesterly direction himsely feel is Sift inches; thened at right angles in a Southeasterly directions Sifty Served feel thened all right angles in a northeasterly direction parallel to Southard Street minety feel " Six inchest to White Street; thened along White Street in a Northursterly direction to the point of biginning at the camer of banthars "I Whild Street together with all as singular the rights tereanywise 'appertaining. and wheleast and that 6' day of august a A 1903 that allowing resolution was adapted by the Braid of County Commissioners of monroot Countil to with: "Whereas and at of the Legislatured of the State of Florida' entitled and act to anthonized the purchased by the state of Floridal frond the County of Quarrod certains premised for and


Annary and for ather purposed at Regitterst clouded uns approved "a brettered at law may 101" 1903 that first section of which act is as follows: "id it muted by the Regislature of the State of Florida, Section 1. That the sund of \$19 art 30 bd paid to the Bounty of mamos for the following described premises : all that certain piece porcel or lat of land in Superior so of in the Bity of regilist Buisily of monind, State of Florida, bigining at the corner of While I's Southard Sheets a running there along Southard Street in a Southwriterly direction Quinty feel and Six inches; thened all right angles his a contheasterly direction Sifty Senad feel, thened all right unglest int at montheasterly direction I parallel to Southard Stalet, minely feet " Sil inches to white Street thened along White street in a bothin sterly direction to the paint of logining at the comes of Southand "I white Street together will all " singular the rights temements, hereditaments " appurtemances thereas to belonging, at ind anywise appertaining Ano othereford Bel it Resolard by the Board of boundy Burnissiand of monist County in regular meeting assembled that the Baunty of momod to sell is commy by mananity deed to the state of interidad the retrond described Dollard (#10,011.30) " quaranted said title to be free front all liend & incumbranced. . And Be All wurther Resalind Strat the membres of the Bound of County Bornissiances in & for Commond Boundy bol " they are hereby authorized to execute a womanly deed converging ind fed simpled that said premised to the connect of the State of storedal is his successors ind affiel fail "Is ind consideration of the payment by the State of Florida to the Preventy of Countrol of the second of very thousand & Blever as sofies Dollard (#10.011.30) to gumanted said tille to be fred from all liens & incumbrances Now therefore Army all mend by these Cresents, "that this baundy of Onon or int the State of Standa for is in consideration of the sund of Sid Phonsand & Deved & sofres Dallard (\$10.011. Sof. to it paid at a highered the sealing & delivery of these presents the receipt whereaf is hereby relevanted yed has grand granted bayouned sold is conveyed is by these presents

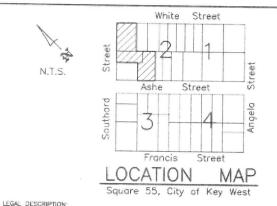
Level gud prant barganist sell commy as conford to Williams.

Demnings, Covariant of the State of Floredat 25 his successord the affice ind feel simple absolute the following described all that certains piece parcel or lot of land in Squard No 55, ind the Bity of Neyllest County of momod State of Morida thened along Southand Street in a Southursterly direction linety feel 28 Sill inches; thened at right angles in a Southeasterly direction Siply server feel; thered at right angles ind a doubleeasterly direction parallel to Southard Street minety feet & Six inches to White Street, thened along white Steel in a North westerly direction to the point of biguning at the corner of Southard & While Street together with all & singular the rights terrements, hereditaments is appurtenances thereinto Alonging, or in ampunse appertaining. To Alerd in To Hold the sume unto the said William S. Journings Covernor of the State of Floreda & his successors in office in feel simple absolute ? I the said Gounty of monro & down hereby fully warrant the title to suid lands is the huldings & improvements thereon ? down guaranted social title to be free front all liens & incumbrances persons evionisours. And Witness Whereof We the County Gommissioners. of the boundy of momod for said County of momos, by virtue of authority given for this jurpole do lievento sett our hands is seals as such members of the Board of Gounty Bymmissions for the bounty of monor this sitter day of august all 1903. Ind Jannes & Burry On Geal Seal S " Chas O barsburg " "homas Shults "Robert Q Suffy Witness the seal of the Curevil Burt for monor dainty Caunty promissioners Commons County plandal attested by; Se ol vicemolds Blerk Bilewilt Court signed Seuled & Deliversed ind presence of: Henry L. Robert Wind H Maland De

Sud easd of analtint Summer and see state Report page 318. State of floridal 189 County of monod } Befare this undersigned personally appeared Dusty Boundy Burnies Shully James a Carry of S.S Robert to good will known to bed the present is officialit as about stated who severally acknowledged that he & each & all of them did sign seal " deliver the foregoing deed of conveyance for the Bounty of momos State of relanded under authority previously givend 2) that the suid deed was excented ? delivered for the used ? purproped therein mentioned Witness my trand " seal of office this 6" day of august all 1903. George Regnolds Bleck Bisent Burt Momo & for Sta July recorded Vell 9 7 190.9 Les welen nolds, Bleske By D. G. Files & C. This Warranty beed of Consequenced executed this 1. day of Sept ind the year of our Lord and thousand mind hundred the Sur By 3 Beternand Wor Que ander 3 his wife Buphemia ander of the first part 35 Charles W. Burry of the second part Witnesseth what the said parties of the first part for many of the mited States of diversed to them in hand paid by the said party of the second part at as before the ensealing ? delivery of these presents the receipt whereaf is hereby allow while by these presents do give grant bargain sell alient enfeoff remind heleased, comments is confirm unto the said party of the second part as his helds, that certains property in the county of nomos 3) State of Floridal described as follows In the thity of Neverlest & is part of lat Found in Squard Forty Find (45% as delineated by William al Whitehead in hetrisary 1829, & your better known & described as lat number Cound beending to the plant of subdemarine of said square Forty divid (45) Commencing at a pint in an alley way (2) Wilnuty







607 & 609 Ashe Street

A parcel of land in a part of Lot 2, Square 55, in the City of Key West, Florida, according to Wm. A Whithead's Map of the Island of Key West and being more particulary described by metes and bounds us feilums: Porcel A:

Commencing at the intersection of the Southeasterly property line of Southard Street and the Northausterly property line of Asia Street, bear Southeasterly property line of southard street and the Asia Street for a distance of 67.0 feet to the point of beginning of the land hereinother described Agrie Surent for a distortion of other is in the point of beginning on the third intersection description from soil point of beginning, continue bearing Southagetery along the Northeastery property line of Area Street for a distance of 55.18 test to a point; thence of right angles and Northeastery for a for a distance of 95.00 feet to a point; thence of right angles and Northeastery for a 41.18 feat to a point; thence at right angles and Southeestery for distance of 34.83 feet to a point; there is trained a point, twice a right angles and outweeteny for astrone or only rest to a point, there is trained and Northwesterly for a distance of 17.25 feet to a point; there at right angles and Southwesterly for a distance of 5.61 feet to a point; there at right angles and Southwesterly for a distance of 49.56 feet, back to the point of beginning.

Parcel B:

Commencing at the intersection of the Southeasterly property line of Southard Street and the Commencing at the intersection of the Southecaterly property line of Southecater property inter of Southecatery property line of Atternative Street, southecatery property line of Atternative Street for a distance of 123.18 feet to the point of beginning of the parcel of load hereinstein exercised; from and point of beginning, continue bearing Southecaterly young the parcel of load hereinsteing inter of Atter Street for a distance of 21.82 feet to a point; thence at right engles and Northecasterly property inter of Atter Street for a distance of 21.82 feet to a point; thence at right engles and Northecasterly property for a distance of 21.82 feet to a point; thence at right engles and Northecasterly for a distance of 31.80 feet to a point; there exists and Southecaterly for a distance of 90.00 feet, back to 21.62 leet to a point; thence at right ongles and Southwesterly far a distance of 90.00 feet, back to the point of beginning.

1122 Southard Street:

A part of Lot 2 in Square 55, particularly described as being a part of euclidivisions 18 and 17 of a diogram or subdivision of soid Lot 2 of Square 55 occording to soid Whitehead's map made by James Janes, sherilf, which diagram of subdivision is duly recorded in Baak "I" of deeds. Page 36, of Monroe County Records.

Monroe Gaunty Records. Commencing at a pairs 90 feet from the corner of White and Southard Streets, and nunning thence along Southard Street in a Southwesterly cirection 40 feet; thence at right angles in a Southeasterly direction 64 feet and 9 inches; thence at right angles in a Northeastarly direction 9 feet; a inches; bence at right angles in a Southwesterly arection 17 feet and 3 inches; thence at right angles in a Northeasterly direction 30 feet and 10 inches and thence at right angles in a Northwesterly direction \$2 feet the alone of besidence. 92 fact to the place of beginning.

600 While Street:

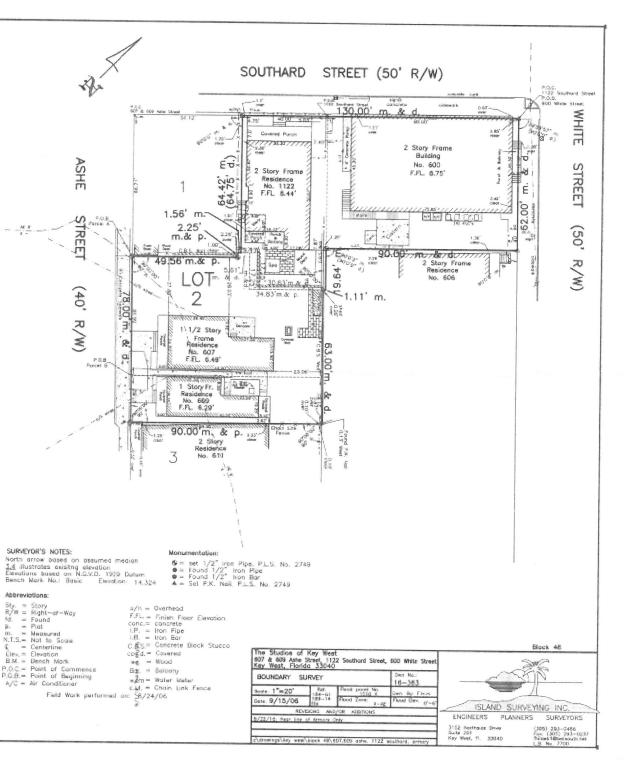
On the island of Key West, known as William A. Whiteheads map, deineated in February, A.D. 1829, as a part of Lat Twa (2) in Square Fifty-five (55), but more particularly described as part of Lat Ninatean (19) in Subdivision of Square Fifty-tive (55). City of Key West, according to pion of sold subdivision duly recorded in Manroe County, Florida, Public Records in Book "I", pages 36 and 37, described by metes and bounds as follows:

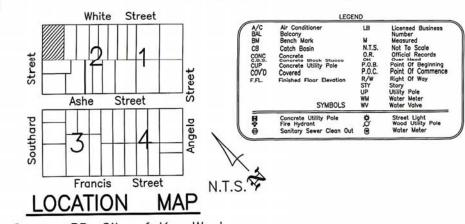
Beginning at the corner of white and Sauthard Streets, and running thence along Sauthard Street in a Southwesterly direction Ninety (90) fact; thance at right angles in a Southeasterly direction Sixty-two (52) fast; thence at right angles in a Northeasterly direction parallel to Southard Street. Ninsty (SQ) fast to white Street; thence along white Street in a Northwesterly direction Sixty-two (62) teet to the point of beginning of the corner of Southard and White Streets.

CERTIFICATION <u>LEXTINCTION</u> <u>1 EPEPEY CERTIFY</u> that the altoched **BOUNDARY SURVEY** is true and correct to the best of my knowledge and belief; that it meets the minim technicial standards edopted by the Florida Board of Land Surveyors, Chapter SU-12, Florida Status Section 472.007, and the American thand Title Association, and that there are no viscible encodedments unless shown reteats. minimun

REDERICK H. HALDEERANDT Professional Land Surveyor & Mapper No. 2749 Professional Engineer No. 36810 State of Florida

NOT WHICH UNLESS EMPOSSED WITH RAISED SEAL & SIGNATURE





Square 55, City of Key West

SURVEYOR'S NOTES:

North arrow based on Plat Reference Bearing: R/W White Street Field Work performed on: 10/25/16

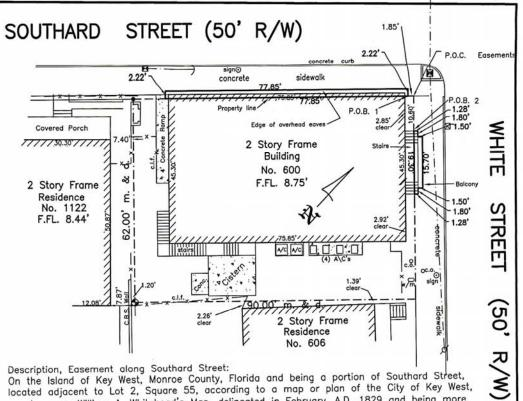
Description, Easement along White Street:

On the Island of Key West, Monroe County, Florida and being a portion of White Street, located adjacent to Lot 2, Square 55, according to a map or plan of the City of Key West, as shown on William A. Whitehead's Map, delineated in February, A.D. 1829 and being more particularly described as follows:

Commence at the intersection of the Southeasterly Right-of-Way Line of Southard Street and the Southwesterly Right-of-Way Line of White Street; thence in a Southeasterly direction along the said Southwesterly Right-of-Way Line of White Street for a distance of 10.60 feet to the Point of Beginning; thence at a right angle and in a Northeasterly direction along the edge of a stair for a distance of 1.28 feet; thence at a right angle and in a Southeasterly direction and along the stairs for a distance of 1.80 feet; thence at a right angle and in a Northeasterly direction and along the edge of a overhead balcony for a distance of 1.50 feet; thence at a right angle and in a Southeasterly direction along the said overhead balcony for a distance of 15.70 feet; thence at a right angle and in a Southwesterly direction and along the said balcony for a distance of 1.50 feet to the edge of a stair; thence at a right angle and in a Southeasterly direction and along the stair for a distance of 1.80 feet; thence at a right angle and in a Southwesterly direction for a distance of 1.28 feet to the said Southwesterly Right-of-Way Line of White Street; thence at a right angle and in a Northwesterly direction and along the said Southwesterly Right-of-Way Line of White Street for a distance of 19.30 feet to the Point of Beginning. Containing 47.50 square feet, more or less.

BSM APPROVED

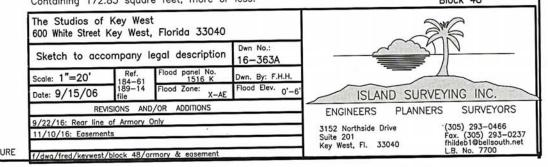
CERTIFICATION:	1	<mark>Ву: <u><i>Ј. А</i></u>.</mark>	Date:12/21/16
<u>CERTIFICATION:</u> I HEREBY CERTIFY that the attached Sketch to according is true and correct to the best of my knowledge and technical standards dopted by the Florida Board of Los Florida Statute Section 472.027, and the American Lan- there are no/wisible/encroachments unless shown hereous	and Surveyors, Chapter 5J-17, d Title Association, and that		
FREDERICK H. HILDEBRANDT Professional Land Surveyor & Mapper No. 2749			323 J
Professional Engineer No. 36810			
State of Florida	NOT VALID UNLESS EMBOSSED WITH	H RAISED	SEAL & SIGNATI





Description, Easement along Southard Street:

On the Island of Key West, Monroe County, Florida and being a portion of Southard Street. located adjacent to Lot 2, Square 55, according to a map or plan of the City of Key West, as shown on William A. Whitehead's Map, delineated in February, A.D. 1829 and being more particularly described as follows:


Commence at the intersection of the Southeasterly Right-of-Way Line of Southard Street and the Southwesterly Right-of-Way Line of White Street; thence in a Southwesterly direction along the said Southeasterly Right-of-Way Line of Southard Street for a distance of 1.85 feet to the Point of Beginning; thence continue in a Southwesterly direction along the said Southeasterly Right-of-Way Line of Southard Street for a distance of 77.85 feet; thence at a right angle and in a Northwesterly direction and along the edge of the overhead eaves for a distance of 2.22 feet; thence at a right angle and in a Northeasterly direction for a distance of 77.85 feet; thence at a right angle and in a Southeasterly direction and along the eaves for a distance of 2.22 feet to the said Southeasterly Right-of-Way Line of Southard Street and the Point of Beginning. Containing 172.83 square feet, more or less. Block 48











Additional Information



Key West (305) 292-3420 Marathon (305) 289-2550 Plantation Key (305) 852-7130

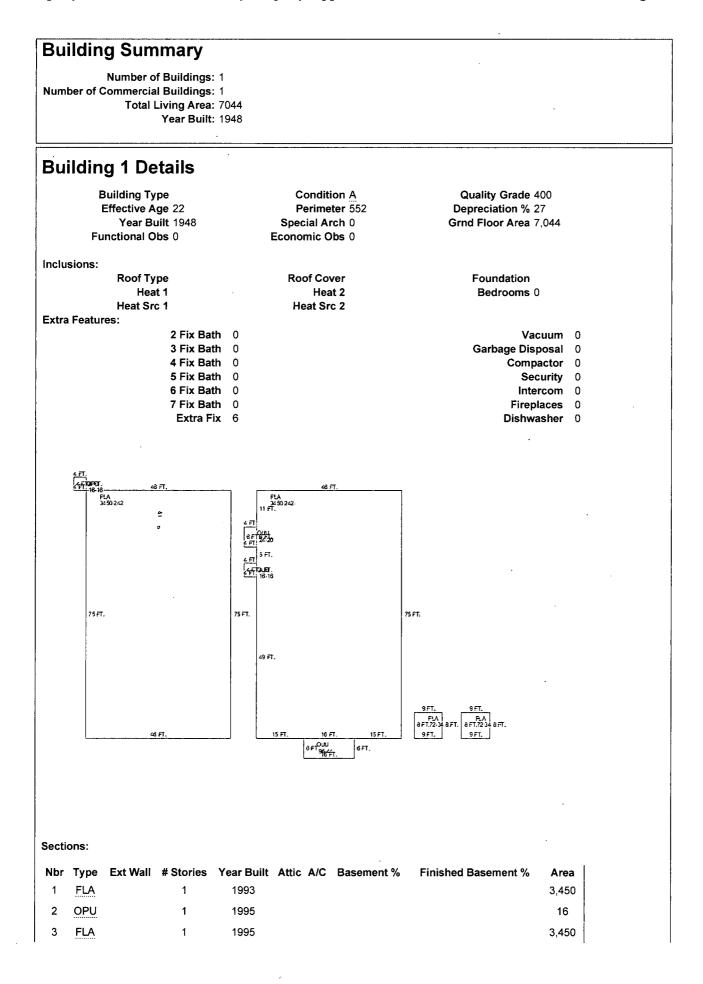
1

Property Record Card -

Maps are now launching the new map application version.

Alternate Key: 1010570 Parcel ID: 00010290-000000

Ownership Details			
Mailing Address: TIITF/ST OF FL - OLD ARMORY BUILDING (STATE ARMORY) % DNR DOUGLAS BLDG TALLAHASSEE, FL 32399-3000			
Property Details			
PC Code: 87 - STATE OTHER THAN (PC/LIS Millage Group: 10KW Affordable Housing: No Section-Township-Range: 06-68-25 ? ? ? IAT SAYS Property Location: 600 WHITE ST KEY WEST Legal Description: KW PT LOT 2 SQR 55 U-523 OR16	31 675 25£		· ·
Click Map Image to open interactive	e viewer		
Exemptions			
Exemption		Amo	ount
16 - STATE LANDS		1,178,4	475.00
Land Details			
Land Use Code	Frontage	Depth	Land Area



Property Search -- Monroe County Property Appraiser

4 5		1	1995 1995						24 16		
6		· 1	1995						96		
7	ouu Fla	1	1993						90 72		
8	FLA	. ' 1	1993						72		
									12	_]	
	or Finish:				_					1	
Se	ection Nbr	Interio	r Finish Nbr 2264		Type STATE BLDGS	sc	Area % 100	Sprinkler N	A/C Y		
			2265		OPU	50	100	N	N		•
			2266		STATE BLDG	S C	100	N	Y		
			2267		OUU		100	N	N		
			2268		OUU		100	N	N		
			2269		OUU		100	N	N		
			2270		STATE BLDGS	SC	100	N	N		
			2271		STATE BLDGS	sc	100	N	N		
										J	
		575			AB AVE WOO	DD SIDING	3	10	0		
	c Impr	ovemen	t Details		AB AVE WOO			· · · · · · · · · · · · · · · · · · ·		Grade	
Mis Nbr				# Units 120 SF			G Year Buil 1995	· · · · · · · · · · · · · · · · · · ·	/ear	Grade 1	Life _ 60
Nbr 1	FN3	ovemen _{Týpe}		# Units	AB AVE WOO	DD SIDING	Year Buil	t Roll \	/ear		
^{Nbr} 1 Bui	FN3	OVernen Type WROUGHT II		# Units 120 SF	AB AVE WOO	DD SIDING	Year Buil	t Roll \	/ear		
Nbr 1 Bui	FN3 Iding P	ovemen Type WROUGHT II Permits Date	RON Date	# Units 120 SF	AB AVE WOO	DD SIDING	Year Buil 1995	t Roll \ 199	7ear 96	1	
^{Nbr} 1 Bui	FN3 Iding P Number 09-	ovemen Type SWROUGHT II Permits Date Issued	RON Date Completed	# Units 120 SF	AB AVE WOO	Width 6	Year Buil 1995 INSTALL E OUT ALL E	t Roll \ 199 Notes	Year 96 MARKE JNITST	1 ER HREE 7.5	_ 60
^{Nbr} 1 Bui	FN3 Iding P Number 09- 00003842	OVernen Type SWROUGHT II Permits Date Issued 11/20/2009	Date Completed 07/19/2011	# Units 120 SF Amount 500	AB AVE WOO	Width 6 CHANG	Year Buil 1995 INSTALL E OUT ALL E AND T GENCY REP	t Roll M 199 Notes HISTORIC XSISTING L WO 4 TON 3	Vear 96 MARKE JNITST SPLITS S COMI	1 ER HREE 7.5	60
^{Nbr} 1 Bui	FN3 Iding P Number 09- 00003842 11-2013	OVernen Type SWROUGHT II Permits Date Issued 11/20/2009 06/14/2011	Date Completed 07/19/2011	# Units 120 SF Amount 500 20,000	AB AVE WOO	Width 6 CHANGI	Year Buil 1995 INSTALL E OUT ALL E AND T GENCY REP	t Roll \ 199 Notes HISTORIC XSISTING L WO 4 TON S AIR, SLATES RMORY ROO	Year 96 MARKE JNITST SPLITS S COMI DF.	1 ER HREE 7.5 NG OFF	- 60 TON
¹ Bui	FN3 Iding P Number 09- 00003842 11-2013 10-2580	OVemen Type S:WROUGHT II Permits Date Issued 11/20/2009 06/14/2011 07/30/2010	Date Completed 07/19/2011	# Units 120 SF Amount 500 20,000 3,500	AB AVE WOO Length 20	Width 6 CHANGI	Year Buil 1995 INSTALL E OUT ALL E AND T GENCY REP/ AF LATION OF S	t Roll 199 199 Notes HISTORIC XSISTING L WO 4 TON 3 AIR, SLATES RMORY ROO STATE OF FI	Year 96 JNITST SPLITS S COMI DF. L HISTO	1 ER HREE 7.5 NG OFF	- 60 5 TON THE
^{Nbr} 1 Bui	FN3 Iding P Number 09- 00003842 11-2013 10-2580 09-3842	OVEMEN Type SWROUGHT II Permits Date Issued 11/20/2009 06/14/2011 07/30/2010 11/20/2009	Date Completed 07/19/2011 07/19/2011	# Units 120 SF Amount 500 20,000 3,500 500	AB AVE WOO Length 20	Width 6 CHANGI	Year Buil 1995 INSTALL E OUT ALL E AND T GENCY REP/ AF LATION OF S PA	t Roll \ 199 Notes HISTORIC XSISTING L WO 4 TON S AIR, SLATES RMORY ROO STATE OF FI 30" X 42"	Year 96 MARKE JNITST SPLITS S COMI DF. L HISTO	T T T T T T T T T T T T T T T T T T T	60 TON
^{Nbr} 1 Bui	FN3 Iding F Number 09- 00003842 11-2013 10-2580 09-3842 B951561 M951562 B951819	OVemen Type WROUGHT II Permits Date Issued 11/20/2009 06/14/2011 07/30/2010 11/20/2009 05/01/1995 05/01/1995 05/01/1995	Completed 07/19/2011 07/19/2011 07/01/1995 07/01/1995 12/01/1995	# Units 120 SF Amount 500 20,000 3,500 500 20,000	AB AVE WOO Length 20	Width 6 CHANGI	Year Buil 1995 INSTALL E OUT ALL E AND T GENCY REP/ AF LATION OF S PA 2-4 TON NEW O/S	t Roll 199 199 Notes HISTORIC XSISTING L WO 4 TON 3 AIR, SLATES RMORY ROC STATE OF FI 30" X 42" NINT EXTERI /1-7 TON AC STAIRS & E	Year 96 MARKE JNITST SPLITS S COMI DF. L HISTO IOR CR CR CW37 E NTRYV	T T T T T T T T T T T T T T T T T T T	60 TON
Nbr 1	FN3 Iding P Number 09- 00003842 11-2013 10-2580 09-3842 B951561 M951562	OVemen Type WROUGHT II Permits Date Issued 11/20/2009 06/14/2011 07/30/2010 11/20/2009 05/01/1995 05/01/1995	Date Completed 07/19/2011 07/19/2011 07/01/1995 07/01/1995	# Units 120 SF Amount 500 20,000 3,500 500 20,000 37,000	AB AVE WOO Length 20	Width 6 CHANGI	Year Buil 1995 INSTALL E OUT ALL E AND T GENCY REP/ AF LATION OF S PA 2-4 TON NEW O/S	t Roll \ 199 Notes HISTORIC XSISTING L WO 4 TON S AIR, SLATES RMORY ROO STATE OF FI 30" X 42" JINT EXTERI /1-7 TON AC	Year 96 MARKE JNITST SPLITS S COMI DF. L HISTO IOR CR CR CW37 E NTRYV	T T T T T T T T T T T T T T T T T T T	60

RENOVATIONS

ELECTRIC ELECTRIC

04/01/1996

04/01/1996

04/01/1996

08/01/1996

08/01/1996

08/01/1996

1,000

500

500

9601752

9601756

9601756

	9703154	10/01/1997	10/01/1997	460		SIGN
1	9801728	06/03/1998	01/01/1999	2,000	Commercial	REPAIR 2ND FLOOR BALONY
	0002403	08/17/2000	12/12/2000	12,324	·	ROOF

Parcel Value History

Certified Roll Values.

View Taxes for this Parcel.

Roll Year	Total Bldg Value	Total Misc Improvement Value	Total Land Value	Total Just (Market) Value	Total Assessed Value	School Exempt Value	School Taxable Value
2013	831,504	823	346,171	1,178,498	1,178,498	1,178,498	0
2012	877,066	834	346,171	1,224,071	1,224,071	1,224,071	0
2011	877,066	857	596,568	1,474,491	1,474,491	1,474,491	0
2010	877,066	88Ò	730,909	1,608,855	1,608,855	1,608,855	0
2009	877,066	891	730,909	1,608,866	1,608,866	1,608,866	0
2008	911,238	914	848,250	1,760,402	1,760,402	1,760,402	0
2007	614,905	937	848,250	1,464,092	1,464,092	1,464,092	0
2006	630,278	948	537,225	1,168,451	1,168,451	1,168,451	0.
2005	653,337	971	424,125	1,078,433	1,078,433	1,078,433	0
2004	653,325	994	339,300	993,619	993,619	993,619	0
2003	653,325	1,005	113,100	767,430	767,430	767,430	0
2002	653,325	1,028	113,100	767,453	767,453	767,453	0
2001	653,325	∽ 1,051	113,100	767,476	767,476	767,476	0
2000	653,325	° 558	113,100	766,983	766,983	766,983	0
1999	653,325	570	113,100	766,995	766,995	766,995	0
1998	409,929	. 582	113,100	523,611	523,611	523,611	0
1997	409,929	588	101,790	512,307	512,307	512,307	0
1996	372,664	0	101,790	474,454	474,454	474,454	0
1995	345,663	0	101,790	447,453	447,453	447,453	0
1994	345,663	0	101,790	447,453	447,453	447,453	0
1993	316,019	0	101,790	417,809	417,809	417,809	0
1992	316,019	0	101,790	417,809	417,809	417,809	0
1991	316,019	0	101,790	417,809	417,809	417,809	0
1990	288,671	0	86,239	374,910	374,910	374,910	0
1989	288,671	0	84,825	373,496	373,496	373,496	0
1988	219,280	0	73,515	292,795	292,795	292,795	0
1987	216,072	0	38,737	254,809	254,809	254,809	0
1986	216,635	0	37,323	253,958	253,958	253,958	0
1985	213,227	0	22,041	235,268	235,268	235,268	0
1984	211,336	0	22,041	233,377	233,377	233,377	0
1983	211,336	0	22,041	233,377	233,377	233,377	0
1982	203,837	0	22,041	225,878	225,878	225,878	0

Parcel Sales History

NOTE: Sales do not generally show up in our computer system until about two to three months after the date of sale. If a recent sale does not show up in this list, please allow more time for the sale record to be processed. Thank you for your patience and understanding.

There are no sales to display for this parcel.

This page has been visited 252,269 times.

Monroe County Monroe County Property Appraiser Scott P. Russell, CFA P.O. Box 1176 Key West, FL 33041-1176