STAFF REPORT

DATE: April 24, 2017


RE: 1421 White Street (permit application # T17-8412)


FROM: Karen DeMaria, City of Key West Urban Forestry Manager

An application was received requesting the removal of **(1) Strangler Fig tree**. A site inspection was done on April 19, 2017 and documented the following:

Tree Species: Strangler Fig (Ficus aurea)





















Diameter: 29.6"

Location: 30% (impacting structure and guide wire for utility pole)

Species: 100% (on protected tree list)

Condition: 50% (Fair to poor) Total Average Value = 60%

Value x Diameter = 17.7 replacement caliper inches

NOTE: Tree was recently trimmed after site inspection conducted (T17-8414)

Recommendation: Recommend approval of the removal of one (1) Strangler Fig tree at 1421 White Street to be replaced with 17.7 caliper inches of dicot or fruit trees from approved list, FL#1, to be planted on site.

Application





8412

Page 1

Tree Permit Application

Updated: 02/22/2014

	Date: 331 17	
Please Clearly Print	All Information unless indicated otherwise.	
	1421 white S-	
Tree Address	Van Phrster	
Cross/Corner Street		
List Tree Name(s) and Quantity Species Type(s) check all that apply	() Palm () Flowering () Fruit () Shade () Unsure	
Reason(s) for Application:	() rain () rowering () rrait () Shade () Onsure	
() REMOVE () Tree Hea	olth () Safety () Other/Explain below	
() TRANSPLANT () New Loca	ation () Same Property () Other/Explain below	
7,111540	emoval () Crown Cleaning/Thinning () Crown Reduction	
	5 Itting our Building and	
Information Chausen	g Damage to Building # Root.	
and Explanation		
Property Owner Name	Chais Waich.	
Property Owner eMail Address	chas @ wconsultingap.com	
Property Owner Mailing Address	1403 Catherine St	
Property Owner Mailing City	Key West State FZ Zip 35040	
Property Owner Phone Number	(305) 906-7022	
Property Owner Signature		
Representative Name	John Cole Shape Thee Inc	
Representative eMail Address	Shade There Ive	
Representative Mailing Address	Pb 804 1341	
Representative Mailing City		
Representative Phone Number	form must accompany this application if someone other than the	
	ree Commission meeting or picking up an issued Tree Permit.	
a a a a Chatab la satism of two	Tree Representation Authorization form attached ()	
<><< Sketch location of tree in this area including cross/corner Street >>>>		
Please identify tree(s) with colored tape		
	Dissource Thomas - white	
Pool	John 16", 7" more	
	- which to it is a many	
	and a second sec	
1 house		
must n House	A HOULEST WIN Y	
	1. 4. 4.	
If this process requires blocking	of a City right-of-way, a separate ROW Permit is	
required. Please contact 305-809-3740.		



Tree Representation Authorization

Date: 3 31 17

State of Florida Commission Expires 05/04/2020 Commission No. GG 989232

Attendance at the Tree Commission meeting on the date when your request will be discussed is necessary in order to expedite the resolution of your application. This Tree Representation Authorization form must accompany the application if the property owner is unable to attend or will have someone else pick up the Tree Permit once issued.

Please Clearly Print All Information unless indicated otherwise. Tree Address 1421 White Dr **Property Owner Name** Property Owner eMail Address Chris @ **Property Owner Mailing City** State Property Owner Phone Number (305) 906 - 7077 **Property Owner Signature Representative Name** Representative eMail Address Representative Mailing Address BOX 1341 D' Representative Mailing City (See State 7. Representative Phone Number (305) 346 - 8094 __, hearby authorize the above listed agent(s) to represent me in the matter of obtaining a Tree Permit from the City of Key West for my property at the tree address above listed. You may contact me at the telephone listed above is there is any questions or need access to my property. **Property Owner Signature** day April 2017 The forgoing instrument was acknowledged before me on this 3By (Print name of Affiant) Chris Wright who is personally known to me or has produced Florida DL as identification and who did take an oath. **NOTARY PUBLIC** Sign Name:_ Notary Public - State of Florida (seal) Print Name: Kutherine Diaz Katherine Diaz

Updated: 02/22/2014

My Commission Expires: May 4,2020

Prepared by and return to: Gregory S. Oropeza, Esq. Attorney at Law Smith | Oropeza | Hawks 138 Simonton Street Key West, FL 33040 305-296-7227 File Number: 2017-84 Will Call No.:

Parcel Identification No. 00041110-000000

_[Space Above This Line For Recording Data]_____

Warranty Deed (STATUTORY FORM - SECTION 689.02, F.S.)

This Indenture made this 3rd day of April, 2017 between Caroline Cunningham, now known as, Caroline Cunningham Bloomhall, a married woman whose post office address is 11320 Longwater Chase Ct, Fort Myers, FL 33908 of the County of Lee, State of Florida, grantor*, and Christopher Wright and Traci Wright, husband and wife whose post office address is 1421 White Street, Key West, FL 330401421 White Street, Key West, FL 33040 of the County of Monroe, State of FloridaFlorida, grantee*,

Witnesseth that said grantor, for and in consideration of the sum of TEN AND NO/100 DOLLARS (\$10.00) and other good and valuable considerations to said grantor in hand paid by said grantee, the receipt whereof is hereby acknowledged, has granted, bargained, and sold to the said grantee, and grantee's heirs and assigns forever, the following described land, situate, lying and being in Monroe County, Florida, to-wit:

See Exhibit "A" attached hereto and made a part hereof as if fully set forth herein.

Grantor warrants that at the time of this conveyance, the subject property is not the Grantor's homestead within the meaning set forth in the constitution of the state of Florida, nor is it contiguous to or a part of homestead property.

and said grantor does hereby fully warrant the title to said land, and will defend the same against lawful claims of all persons whomsoever.

* "Grantor" and "Grantee" are used for singular or plural, as context requires.

In Witness Whereof, grantor has hereunto set grantor's hand and seal the day and year first above written.

This attached to Warranty Dead for property Located at 14721 White Street, Key West FC

Caroline Cunningham		
The foregoing instrument was acknowledged before me this day of March, 2017 by Caroline Cunningham, who [] is personally known or [X] has produced a driver's license as identification.		
Notary Public		
Printed Name: ROBERTA LCOOPER		
My Commission Expires: 9/22/2017		
proline Cunningham and Caroline. ID) are one in the Dame.		
. ID) are in the same.		

Exhibit A

On the Island of Key West, known on Wm. A. Whitehead's Map, delineated in February A.D., 1829, as a Part of Tract 19, but now better known as Lot 1, Block 4, of said Tract 19, according to W.A. Gwynn's Diagram recorded in Plat Book 1, Page 34, Monroe County, Florida Records; Commencing at a point at the corner of Von Phister and White Streets and running thence along the said White Street in a Northwesterly direction 46 feet and 9 inches; thence at right angles in a Northeasterly direction 100 feet and 1 inch; thence at right angles in a Southeasterly direction 46 feet and 9 inches; thence at right angles in a Southwesterly direction 100 feet and 1 inch back to the place of beginning.

ALSO

On the Island of Key West, known on Wm. A. Whitchead's Map, delineated in February A.D., 1829, as a part of Tract 19, but now better known as Lot 2, Block 4, of Tract 19, according to W.A. Gwynn's Diagram recorded in Plat Book 1, Page 34, Monroe County, Florida Records; Commencing at a point on White Street distant 46 feet and 9 inches from the corner of White and Von Pfister Streets running thence along the said White Street in a Northwesterly direction 46 feet and 9 inches; thence at right angles in a Northeasterly direction 100 feet and 1 inch; thence at right angles in a Southwesterly direction 100 feet and 1 inch back to the place of beginning.

Parcel Identification Number: 00041110-000000

File Number: 2017-84



