

Critical Concern Consultants

317 Whitehead Street Key West, Florida 33040 Phone: 305.304.7374 E-Mail: ccckw@hotmail.com

April 24, 2017

Patrick Wright Senior Planner II Acting Director, Planning Department, City of Key West 1300 White Street, Key West, Florida 33040

Re: Variance Request - Ocean Walk

Dear Mr. Wright:

As discussed, please accept this application for a parking variance to be considered in conjunction with our applications for Major Development Plan and Development Agreement approval.

The Ocean Walk property consists of 17.11 acres of land located at 3900 South Roosevelt Boulevard, and contains 296 residential dwelling units within two buildings that were constructed in 1989 following several years of protracted litigation arising from the City's initial approval of a plan to develop the Property and adjacent parcels. At the time of construction, only 1 parking space per unit was required.

The land proposed for development of 80 additional units is designated High Density Residential (HDR) on the Future Land Use Map (FLUM), and is located within the HDR zoning district, which allows a range of residential uses, including single-family, two-family, and multi-family dwelling units at a maximum density of 22 units per acre.

The proposed units include 24 affordable workforce housing units to be located in two new structures. The new units are subject to HDR bulk regulations, including maximum height of 40 feet, minimum front setback of 30 feet, and a minimum rear and side setbacks of 25 feet. One existing concrete structure of 2,906 square feet containing administration and maintenance facilities is to be demolished (Building 1, as shown on the survey) to accommodate the construction of "Building A", as shown on the site plan. Further, Sec.108-576 (a), prohibits the location of any parking within any wetland bufferyard zones as described by Sec. 110-91.

In order to construct the new units, 48 existing parking spaces will be demolished, and replaced by 49 spaces. These spaces were **not** considered as a part of the variance request; they remain as part of the existing parking count for the 296 units on the property today.

The revised site plan provides a total of 100 new vehicular parking spaces for the 80 new units. Along with the provision of 167 bicycle spaces, the vehicular parking deficit falls to 22 parking spaces.

Required Parking: 160 spaces Provided: 100 spaces

Required Bicycle Parking: 16 Provided: 167

Excess Bicycle Parking 151 4 bike spaces = 1 Vehicular Space 37.75 or 38 spaces

160 - 138 = 22 space deficit.

The applicant is requesting approval to add an additional 88 bicycle spaces.

A parking variance approved by the Planning Board per Sec. 108-574, would provide direction for the installation of 88 additional bike rack spaces. (No bike racks are currently provided to existing residences.) Ocean Walk Property Rental Staff has calculated that at any given time, approximately 25% of renters use bicycles, scooters, or bus as their primary means of transportation.

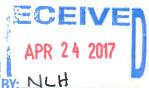
The site is served by both the Blue and Green lines of Key West City Transit; South Roosevelt Boulevard is designated off-street bike and pedestrian pathway and will be internally served by improved pedestrian ways with the redevelopment. A recommendation of approval for the variance would be in line with the stated goals and policies of the City of Key West "Car Free" Key West campaign.

I am available to discuss the application further at your discretion as well as provide any additional materials that you deem helpful.

Best Regards, Donna Donna M. Bosold



Application For Variance



City of Key West, Florida • Planning Department

Application Fee: \$1,150.00 / After-the-Fact: \$2,150.00

(includes \$100.00 advertising/noticing fee and \$50.00 fire review fee)

Please complete this application and attach all required documents. This will help staff process your request quickly and obtain necessary information without delay. If you have any questions, please call 305-809-3720.

PROPERTY DESCRIPTION:

Site Address: 3900 South Roosevelt Blvd. Key West, Flori	ida
Zoning District: HDR	_Real Estate (RE) #: _00066180-000200
Property located within the Historic District?	□ Yes □xNo
APPLICANT: Owner X Author Name: Critical Concern Consultants/ James T. Hendrick; D	rized Representative Donna M. Bosold
Mailing Address: 317 Whitehead Street	
City: Key West	State: Zip:33040
	ffice: _305.304.7374 Fax:
Email: <u>ccckw@hotmail.com; donna.bosold@att.net</u>	
PROPERTY OWNER: (if different than above) Name: Ocean Walk Key West Owner, LLC	
Mailing Address: 119 Washington Avenue, Suite 505	
City: Miami Beach	State:Zip:33139
Home/Mobile Phone:Of	ffice: <u>305.531.2426</u> Fax:
Email:	

Description of Proposed Construction, Development, and Use: <u>Addition of 24 Affordable and 56 Market Rate</u> <u>Housing units (80, total) to existing multifamily residential housing development</u>. All 80 units have received BPAS allocations, and Major Development and Development Agreement approvals are currently under review.

List and describe the specific variance(s) being requested:

Relief from the literal application of Sec. 108-572, required parking spaces; and approval for the substitution of bicycle spaces outlined in Sec. 108-574.

Are there any easements, deed restrictions or other encumbrances attached to the property?
Yes No If yes, please describe and attach relevant documents: ______

City of Key West • Application for Variance

Will any work be within the dripline (canopy) of any tree on or off the property? If yes, provide date of landscape approval, and attach a copy of such approval.	🗆 Yes	□ No
Is this variance request for habitable space pursuant to Section 122-1078?	□ Yes	🛛 No

Please fill out the relevant Site Data in the table below. For Building Coverage, Impervious Surface, Open Space and F.A.R. provide square footages and percentages.

	Site D	ata Table		
	Code Requirement	Existing	Proposed	Variance Request
Zoning	HDR			
Flood Zone	AE8			
Size of Site	17.11 acres			
Height	N/A			none
Front Setback	N/A			none
Side Setback	N/A			none
Side Setback	N/A			none
Street Side Setback	N/A			none
Rear Setback	N/A			none
F.A.R	N/A			none
Building Coverage	N/A			none
Impervious Surface	N/A			none
Parking	160	325	100	22
Handicap Parking	2		4	44
Bicycle Parking	10% - 16	0	167	Sec. 108-574; add 88 additiona
Open Space/ Landscaping		V	107	3ec. 100-574, and ob additiona
Number and type of units	22 per acre	296	80	none
Consumption Area or		200	0	TIOLO
Number of seats				

This application is reviewed pursuant to Section 90-391 through 90-397 of the City of Key West Land Development Regulations (LDRs). The City's LDRs can be found in the Code of Ordinances online at http://www.municode.com/Library/FL/Key_West under Subpart B.

*Please note, variances are reviewed as quasi-judicial hearings, and it is improper for the owner or applicant to speak to a Planning Board member or City Commissioner about the hearing.

Standards for Considering Variances

Before any variance may be granted, the Planning Board and/or Board of Adjustment must find all of the following requirements are met:

1. Existence of special conditions or circumstances. That special conditions and circumstances exist which are peculiar to the land, structure or building involved and which are not applicable to other land, structures or buildings in the same zoning district.

The subject property is irregularily shaped, and vehicular parking location is limited by Sec. 108-576 (a), disallowing

parking within any wetland buffer zones.

2. Conditions not created by applicant. That the special conditions and circumstances do not result from the action or negligence of the applicant.

The applicant did not create the conditions that prompt the request for relief from the literal application of Sec. 108-574.

The submitted applications for Major Development and Development Agreement approvals as directed by City Planning Staff

seek to improve the existing and proposed residential development with improved storm water management, landscaping, and amenities.

3. Special privileges not conferred. That granting the variance(s) requested will not confer upon the applicant any special privileges denied by the land development regulations to other lands, buildings or structures in the same zoning district.

None known. When the site was developed in 1989, required parking standards provided for 1 parking space per unit.

4. Hardship conditions exist. That literal interpretation of the provisions of the land development regulations would deprive the applicant of rights commonly enjoyed by other properties in this same zoning district under the terms of this ordinance and would work unnecessary and undue hardship on the applicant.

Literal application of Sec. 108-572 would work unneccassary and undue hardship on the property owner.

However, application of Sec. 108-574 does not require the Planning Board to consider hardship, when finding

that additional bicycle parking would be beneficial.

5. Only minimum variance(s) granted. That the variance(s) granted is/are the minimum variance(s) that will make possible the reasonable use of the land, building or structure.

The applicant is requesting relief from from literal application of Sec. 108-572 for the redevelopment of the site with 80

additional units. Calculations based on the site plans submitted for the new units show a deficit of 22 vehicular parking spaces.

22 vehicular parking spaces can be compensated for by the requirement to provide 88 additional bike rack spaces.

6. Not injurious to the public welfare. That granting of the variance(s) will be in harmony with the general intent and purpose of the land development regulations and that such variances will not be injurious to the area involved or otherwise detrimental to the public interest or welfare.

The current land development Code lags behind the stated goals and policies as promoted by the City of Key West in

its "Car Free" Key West campaign. The site is served by both Blue & Green lines of Key West City Transit, and served

by pedestrian sidewalks, in addition to bicycle access. Ocean Walk rental mgmt. staff estimates that at any given time, up to 25% of the existing residents do not have cars, and use either bicycle, moped, or bus for transportation.

7. Existing nonconforming uses of other property shall not be considered as the basis for approval. That no other nonconforming use of neighboring lands, structures, or buildings in the same district, and that no other permitted use of lands, structures or buildings in other districts shall be considered grounds for the issuance of a variance.

Not considered in the application for variance.

The Planning Board and/or Board of Adjustment shall make factual findings regarding the following:

- That the standards established in Section 90-395 have been met by the applicant for a variance.
- That the applicant has demonstrated a "good neighbor policy" by contacting or attempting to contact all noticed property owners who have objected to the variance application, and by addressing the objections expressed by these neighbors. Please describe how you have addressed the "good neighbor policy."

REQUIRED SUBMITTALS: All of the following must be submitted in order to have a complete application. Please submit one paper copy and one electronic copy of all materials.

Correct application fee. Check may be payable to "City of Key West."

Notarized verification form signed by property owner or the authorized representative.

Notarized authorization form signed by property owner, if applicant is not the owner.

Copy of recorded warranty deed

Property record card


□ Signed and sealed survey

□ Site plan (plans MUST be signed and sealed by an Engineer or Architect)

□ Floor plans

🖵 Stormwater management plan

included in Majo Development Plan






being duly sworn, depose and say that I am the Authorized Representative of the Owner (as appears on the deed), for the following property identified as the subject matter of this application:

3900 South Roosevelt Boulevard

Street Address of subject property

All of the answers to the above questions, drawings, plans and any other attached data which make up the application, are true and correct to the best of my knowledge and belief. In the event the City or the Planning Department relies on any representation herein which proves to be untrue or incorrect, any action or approval based on said representation shall be subject to revocation.

Signature of Authorized Representative Subscribed and sworn to (or affirmed) before me on this 16 February 2016 by date James T. Hendrick and Down Absold Name of Authorized Representative They are Hersberis personally known to me or has presented _ as identification. Notary's Signature and Seal Notary Public State of Florida **Robert Cintron** My Commission FF 221158 Robert CINTROI a 04/15/2019 Name of Acknowledger typed, printed or stamped 221156 Commission Number, if any



City of Key West Planning Department



Authorization Form


(Where Owner is a Business Entity)

Please complete this form if someone other than the owner is representing the property owner in this matter.

I, Camilo Miguel, Jras	ł
Please Print Name of person with authority to execute documents on behalf of entity CEO of MC Manager, LLC, the Manager of	
M-3900 S Roosevelt Associates, LLC, the Operating Member	
of Ocean Walk Key West, LLC, the sole Member of Ocean Walk Key West Owner, LLC	
Name of office (President, Managing Member) Name of owner from deed	
authorize Critical Concern Consultants (James Hendrick, Donna Bosold)	
Please Print Name of Representative	
to be the representative for this application and act on my/our behalf before the City of Key West.	
contil.	
Signature of person with authority to execute documents on behalf on entity owner	
Subscribed and sworn to (or affirmed) before me on this November 23, 2015	
Date Camilo Miguel, Jr., the CEO of MC Manager, LLC, the Manager of M-3900 S Roosevelt Associates,	LLC,
bythe Operating Member of Ocean Walk Key West, LLC, the sole Member of Ocean Walk Key West C Name of person with authority to execute documents on behalf on entity owner	wner, L.L.C.
He/She is personally known to me or has presentedas identification.	


Campa De

Notary's Signature and Seal



Name of Acknowledger typed, printed or stamped

Commission Number, if any



Doc# 1996891 09/09/2014 9:34AN Filed & Recorded in Official Records of MONROE COUNTY AMY HEAVILIN

09/09/2014 9:344M DEED DOC STAMP CL: Krys \$527,450.00

Doc# 1996891 Bk# 2702 Pg# 196

When Recorded, Mail to:

D/5 \$ 527, 450.00

Mr. Jesse Sharf Gibson, Dunn & Crutcher LLP 2029 Century Park East Los Angeles, California 90067-3026 $10 \rho_P \sim 6 F6.50$

SPECIAL WARRANTY DEED

Ocean Walk Apartments, Key West, Florida

For the consideration of the sum of Ten Dollars (\$10.00) and other valuable considerations received, CRICO OF OCEAN WALK LIMITED PARTNERSHIP, a Florida limited partnership, Two North Riverside Plaza, Suite 400, Chicago, Illinois 60606 ("Grantor"), hereby grants, bargains, sells, aliens, remises, releases, conveys and confirms unto OCEAN WALK KEY WEST OWNER, L.L.C., a Delaware limited liability company, c/o Rockpoint Group, L.L.C., Woodlawn Hall at Old Parkland, 3953 Maple Avenue, Suite 300, Dallas, Texas 75219 ("Grantee"), all of Grantor's right, title and interest in and to the following described real property (the "Property") situated in Monroe County, Florida, together with all improvements thereon and all of Grantor's interest in any rights and privileges solely appurtenant thereto:

SEE <u>EXHIBIT A</u> ATTACHED HERETO AND BY THIS REFERENCE MADE A PART HEREOF.

SUBJECT TO: the permitted exceptions set forth on Exhibit B attached hereto and by this reference made a part hereof.

TO HAVE AND TO HOLD, the same in fee simple forever.

AND, GRANTOR hereby covenants with Grantee that it is lawfully seized of the Property in fee simple; that it has good right and lawful authority to sell and convey the Property; that it hereby warrants the title to the Property and will defend the same against the lawful claims of all persons claiming by, through or under said Grantor, but against none other, subject to the matters set forth above.

[Signature Page Follows]

RETURN TO: Fidelity National Title Group 2400 Maitland Center Pkwy, Ste 200 Maitland, FL 32751 4887118@T

IN WITNESS WHEREOF, Grantor has caused this Special Warranty Deed to be executed this _____ day of September, 2014.

WITNESSES:

ŝ

GRANTOR:

Print Name:

Name

CRICO OF OCEAN WALK LIMITED PARTNERSHIP, a Florida limited partnership

- By: ERP Operating Limited Partnership, an Illinois limited partnership, its managing general partner
 - By: Equity Residential, a Maryland real estate investment trust, its general partner

By: Name: Y WHITE Its:

CYDN SENIOR VICE PRESIDENT

STATE OF ILLINOIS

COUNTY OF COOK

I, the undersigned, a Notary Public in and for said County in the State aforesaid, do hereby certify that <u>Control work</u>, personally know to me to be the same person whose name is subscribed to the foregoing instrument, appeared before me this day in person and acknowledged that he/she, as <u>Source Nee Theorem</u> of Equity Residential, a Maryland real estate investment trust, the general partner of ERP Operating Limited Partnership, an Illinois limited partnership, the managing general partner of CRICO OF OCEAN WALK LIMITED PARTNERSHIP, a Florida limited partnership, for and on behalf thereof signed and delivered said instrument as his own free and voluntary act, for the uses and purposes therein set forth.

Given under my hand and notarial seal this ______ day of September, 2014.

notary i ubi

My Commission Expires: 4/10

"OFFICIAL SEAL Shelanda D. Haskell Notary Public, State of Illinois My Commission Expires April 1, 2017

EXHIBIT A

LEGAL DESCRIPTION

Parcel 1

Phase I

From the Northeast corner of Parcel #34 as shown on PLAT SURVEY OF LANDS ON ISLAND OF KEY WEST, MONROE COUNTY, FLORIDA, recorded in Plat Book 3, Page 35, of the Monroe County Official Records, go North 21 degrees 22 minutes 20 seconds West along the West line of Roosevelt Boulevard a distance of 50 feet to a point; thence South 68 degrees 45 minutes 40 seconds West along the South bank of a canal a distance of 500 feet to a point, said point, being a point on the Westerly boundary of a proposed road South 21 degrees 22 minutes 20 seconds East 1451.55 feet according to Deed as recorded in Official Records Book 564. Pages 561 through 564, Public Records of Monroe County, Florida to a point of curvature with a circular curve concave to the West and having for its element a central angle of 11 degrees 07 minutes 00 seconds and a radius of 2339.93 feet; thence Southeasterly along the arc of said curve 454.00 feet to a point of tangency thence run South 10 degrees 15 minutes 20 seconds East 6.31 feet to the Point of Beginning of the following described parcel of land; thence continue South 10 degrees 15 minutes 20 seconds East 299.34 feet; thence leaving the said Westerly boundary of a proposed road, run South 54 degrees 27 minutes 50 seconds West 85.26 feet; thence run South 13 degrees 58 minutes 44 seconds West 336.86 feet; thence run South 11 degrees 00 minutes 00 seconds East 150.00 feet to a point on the Northerly boundary line of a proposed road; thence along the said Northerly boundary line North 88 degrees 41 minutes 54 seconds West 540.00 feet to a point, said point being the Westerly line of Parcel 38; thence leaving said Northerly boundary of a proposed road, run along the aforementioned Westerly line of Parcel 38, North 21 degrees 14 minutes 20 seconds West 994.78 feet; thence leaving said Westerly boundary, run North 69 degrees 18 minutes 46 seconds East 423.26 feet to a point; thence run South 20 degrees 41 minutes 14 seconds East 540.00 feet to a point; thence run North 69 degrees 18 minutes 46 seconds East 340.00 feet to a point, thence run North 29 degrees 20 minutes 29 seconds East 131.12 feet to the Point of Beginning.

Parcel T

From the Northeast corner of Parcel #34 as shown on PLAT SURVEY OF LANDS ON ISLAND OF KEY WEST, MONROE COUNTY, FLORIDA recorded in Plat Book 3, Page 35, of Monroe County Official Records, go North 21 degrees 22 minutes 20 seconds West along the West line of Roosevelt Boulevard a distance of 50 feet to a point; thence South 68 degrees 45 minutes 40 seconds West along the South bank of a canal a distance of 500 feet to a point; said point being a point on the Westerly boundary of a proposed road; thence run South 21 degrees 22 minutes 20 seconds East 1451.55 feet, according to a Deed as recorded in Official Records Book 564, Pages 561 through 564, Public Records of Monroe County, Florida, to a point of curvature with a circular curve concave to the West and having for its elements a central angle of 11 degrees 07 minutes 00 seconds and a radius of 2339.93 feet; thence run South 10 degrees 15 minutes 20 seconds East 305.65 feet to the Point of Beginning of the following described parcel of land; thence continue South 10 degrees 15 minutes 20 seconds East 543.82 feet to a point on a line,

said line lying 250.00 feet (as measured at right angles) Northerly of a parallel with the centerline of the Main Runway of the Key West International Airport, thence leaving the said Westerly boundary of a proposed road, run South 87 degrees 33 minutes 24 seconds West 183.92 feet to a point on the Northerly boundary line of a proposed road; thence run North 61 degrees 15 minutes 57 seconds West 40.14 feet; thence leaving said Northerly boundary of a proposed road, North 11 degrees 00 minutes 00 seconds West 150.00 feet; thence run North 13 degrees 58 minutes 44 seconds East 336.86 feet; thence run North 54 degrees 27 minutes 50 seconds East 85.26 feet to the Point of Beginning.

Parcel 2

A 40 foot Easement along the Easterly boundary of the following, as recorded July 3, 1986, in Official Records Book 980, Page 659, Public Records of Monroe County, Florida:

(a)

From the Northeast corner of Parcel 34 as shown on PLAT SURVEY OF LANDS ON ISLAND OF KEY WEST, MONROE COUNTY, FLORIDA, recorded in Plat Book 3, Page 35 of Monroe County Official Records go North 21 degrees 22 minutes 20 seconds West along the West line of Roosevelt Boulevard a distance of 50 feet to a point; thence South 68 degrees 45 minutes 40 seconds West along the south bank of a canal a distance of 500 feet to a point; thence run along the Easterly property line of Parcel 38, South 21 degrees 22 minutes 20 seconds East 966.79 feet to the Point of Beginning of the following described parcel of land:

Thence continue South 21 degrees 22 minutes 20 seconds East 464.32 feet to a point of curvature with a horizontal curve concave to the West, having for its elements a central angle of 3 degrees 00 minutes 03 seconds and a radius of 2339.93 feet, thence run along the arc of said curve 122.5 feet to a point; said point being a corner common to Tracts 3 and 4; thence run along the division line between Tracts 3 and 4, South 69 degrees 18 minutes 46 seconds West 478.10 feet to a corner common to Tracts 3, 4 and 5; thence run along the division lines between Tracts 3 and 5, North 20 degrees 41 minutes 14 seconds West 100.00 feet; thence South 69 degrees 18 minutes 46 seconds West 423.26 feet to a point on the westerly boundary of Tract 38; thence run along said westerly boundary of Tract 38, North 21 degrees 14 minutes 20 seconds West 841.42 feet to a point; thence leaving said westerly boundary run North 70 degrees 01 minutes 10 seconds East 34.53 feet to a point on the Mean High Water Line as shown on the attached sketch defined by elevation +0.64 feet N.G.V.D.; thence run along the said Mean High Water Line with the following 18 courses:

1.	North 37 degrees	08 minutes	36 seconds	East 45.30 feet:
2.	North 64 degrees	59 minutes	46 seconds	East 67.63 feet;
3.	North 79 degrees	44 minutes	27 seconds	East 57.30 feet;
4.	North 84 degrees	05 minutes	02 seconds	East 46.68 feet;
5.	South 83 degrees	57 minutes	40 seconds	East 93.71 feet;
6 .	South 74 degrees	40 minutes	50 seconds	East 89.22 feet;
7.	South 29 degrees	14 minutes	00 seconds	East 75.92 feet;
8.	South 37 degrees	36 minutes	35 seconds	East 56.18 feet;
9,	North 74 degrees	36 minutes	43 seconds	East 95.07 feet;
10.	North 62 degrees	31 minutes	24 seconds	East 45.87 feet;
11.	South 52 degrees	45 minutes	10 seconds	East 46.17 feet;

12.	South 48 degrees	21 minutes	29 seconds	East 66.84 feet;
13.	South 65 degrees	09 minutes	17 seconds	East 62.11 feet;
14.	North 71 degrees	23 minutes	36 seconds	East 76.29 feet;
15.	North 51 degrees	54 minutes	45 seconds	East 52.29 feet;
16.		17 minutes	37 seconds	East 44.02 feet;
17.	South 80 degrees	30 minutes	14 seconds	East 34.19 feet;
18 .	North 60 degrees	26 minutes	12 seconds	East 42.34 feet to the Point of
				Beginning

AND

(b)

From the Northeast corner of Parcel #34 as shown on "Plat Survey of Lands on Island of Key West, Monroe County, Florida" recorded in Plat Book 3, Page 35, of the Public Records of Monroe County, Florida go North 21 degrees 22 minutes 20 seconds West along the West line of Roosevelt Boulevard a distance of 50 feet to a point; thence South 68 degrees 45 minutes 40 seconds West along the south bank of a canal a distance of 500 feet to a point, said point being a point on the westerly boundary of a proposed road thence along said westerly boundary South 21 degrees 22 minutes 20 seconds East 1431.11 feet to a point of curvature with a circular curve concave to the west and having for its elements a central angle of 3 degrees 00 minutes 03 seconds and a radius of 2339.93 feet, thence run Southeasterly along the arc of said curve 122.55 feet to the Point of Beginning of the following described parcel of land; thence continue southeasterly along the arc of a circular curve concave to the west having for its elements a central angle of 8 degrees 06 minutes 57 seconds and a radius of 2339.93 feet to a distance of 331.45 feet to a point of tangency; thence run South 10 degrees 15 minutes 20 seconds East 31.19 feet to a point; thence leaving said westerly boundary of a proposed road, run South 29 degrees 20 minutes 29 seconds West 124.85 feet; thence run South 69 degrees 18 minutes 46 seconds West 340.00 feet; thence run North 20 degrees 41 minutes 14 seconds West 440.00 feet; thence run North 69 degrees 18 minutes 46 seconds East 478.10 feet to the Point of Beginning.

Parcel 3

A 60 foot Easement as recorded July 3, 1986, in Official Records Book 980, Page 647, and recorded July 11, 1986, in Official Records Book 980, page 2432, Public Records of Monroe County, Florida across the following:

A strip of land sixty feet in width as described below:

From the Northeast corner of Parcel #34 as shown on the "Plat of Survey of Lands on the Island of Key West, Monroe County, Florida", recorded in Plat Book 3, Page 35 of Monroe County Official Records, thence South 21 degrees 22 minutes 20 seconds East along the line of Roosevelt Boulevard a distance of 940 feet to a point which point is the point of beginning; continue South 21 degrees 22 minutes 20 seconds East a distance of 60 feet to a point; thence South 68 degrees 45 minutes 40 seconds West a distance of 450 feet to a point; said line being the dividing line between Parcels 34 and 35; thence North 21 degrees 22 minutes 20 seconds

G:\Legal\WFB\2014\Dispositions\OceanWalk,FL\Closing Docs\Special Warranty Deed v2.docx

West a distance of 60 feet; thence North 68 degrees 45 minutes 40 seconds East a distance of 450 feet back to the point of beginning, said parcel being the southerly 60 feet of Parcel #34.

Parcel 4:

A Parcel of land being a portion of Parcel 38, as recorded in Plat Book 4, page 69, of the Public Records of Monroe County, Florida, being more particularly described as follows:

Commence at the Northeast corner of Parcel 34 as shown on Plat of SURVEY OF LANDS ON ISLAND OF KEY WEST, Monroe County, Florida, as recorded in Plat Book 3, page 35, of the Public Records of Monroe County, Florida; thence North 21 degrees 22 minutes 30 seconds West along the West line of Roosevelt Boulevard for 50.00 feet; thence South 68 degrees 45 minutes 40 seconds West along the South bank of a canal for 500.00 feet; thence South 21 degrees 22 minutes 20 seconds East for 1431.55 feet to a point of curvature of a circular curve concave to the Southwest; thence Southwesterly along the arc of said curve having a radius of 2339.93 feet and a central angle of 8 degrees 53 minutes 03 seconds for 362.83 feet to a point on the arc of said curve bearing North 77 degrees 30 minutes 43 seconds East from the center of said curve, said point being the POINT OF BEGINNING of the hereinafter described parcel; thence continue along the arc of said curve having a radius of 2339.93 and a central angle of 2 degrees 13 minutes 57 seconds for 91.17 feet to a point of tangency; thence South 10 degrees 15 minutes 20 seconds East for 6.31 feet; thence South 29 degrees 20 minutes 29 seconds West for 131.12 feet; thence South 69 degrees 18 minutes 46 seconds West for 340.00 feet; thence North 20 degrees 41 minutes 14 seconds West for 150.42 feet; thence South 66 degrees 14 minutes 20 seconds East for 82.14 feet; thence North 69 degrees 18 minutes 46 seconds East for 310.24 feet; thence North 24 degrees 18 minutes 46 seconds East for 123.74 feet to the POINT OF BEGINNING.

Parcel 5:

A Utility Easement as recorded May 15, 1989, in Official Records Book 1092, page 0262, of the Public Records of Monroe County, Florida, over, under, upon and across the following:

A strip of land consisting of the Northerly 25.00 feet of a parcel of land being a portion of Parcel 38, as recorded in Plat Book 4, page 69, of the Public Records of Monroe County, Florida, being more particularly described as follows:

Commence at the Northeast corner of Parcel 34 as shown on Plat of SURVEY OF LANDS ON ISLAND OF KEY WEST, Monroe County, Florida, as recorded in Plat Book 3, page 35, of Monroe County Official Records; thence North 21 degrees 22 minutes 20 seconds West along the West line of Roosevelt Boulevard a distance of 50.00 feet to a point; thence South 68 degrees 45 minutes 40 seconds West along the South bank of a canal a distance of 500.00 feet to a point, said point being a point on the Westerly boundary of a proposed road, thence along said westerly boundary South 21 degrees 22 minutes 20 seconds East 1431.11 feet to a point of curvature with a circular curve concave to the West and having for its elements a central angle of 0 degrees 33 minutes 06 seconds and a radius of 2339.93 feet; thence Southeasterly along the arc of said curve 22.53 feet to the POINT OF BEGINNING of the following described parcel of land; thence continue Southeasterly along the arc of a circular curve concave to the West, having for its elements a central angle of 0 degrees 33 minutes 06 curvature along the arc of a circular curve concave to the POINT OF BEGINNING of the following described parcel of land; thence continue Southeasterly along the arc of a circular curve concave to the West, having for its elements a central angle of 0 degrees 33 minutes 04 central angle of 0 degrees 34 central angle of 0 degrees 35 minutes 35 central angle of 0 active 22.53 feet to the POINT OF BEGINNING of the following described parcel of land; thence continue Southeasterly along the arc of a circular curve concave to the West, having for its elements a central angle of 0 degrees 33 minutes 36 central angle of 0 degrees 35 minutes 54 seconds and a radius

of 2339.93 feet, for a distance of 431.47 feet to a point of tangency; thence South 10 degrees 15 minutes 20 seconds East 31.13 feet to a point; thence leaving said Westerly boundary of a proposed road, South 29 degrees 20 minutes 29 seconds West 124.85 feet; thence South 69 degrees 18 minutes 46 seconds West 340.00 feet; thence North 20 degrees 41 minutes 14 seconds West 540.00 feet; thence North 69 degrees 18 minutes 46 seconds East 480.06 feet to the POINT OF BEGINNING, together with that land (hiatus) lying Easterly of the above-described land and lying Westerly of the State Road described in a certain instrument filed February 27, 1971, in Official Records Book 564, page 561, of the Public Records of Monroe County, Florida.

Parcel 6

. ·

A Utility Easement as recorded May 15, 1989, in Official Records Book 1092, page 0271, Public Records of Monroe County, Florida, over, under, upon and across the following:

A parcel of land being a portion of Parcel 38, as recorded in Plat Book 4, page 69, of the Public Records of Monroe County, Florida, being more particularly described as follows:

Commence at the Northeast corner of Parcel 34 as shown on Plat of SURVEY OF LANDS ON ISLAND OF KEY WEST, Monroe County, Florida, as recorded in Plat Book 3, page 35 Monroe County Official Records; thence North 21 degrees 22 minutes 20 seconds West along the West line of Roosevelt Boulevard a distance of 50.00 feet to a point; thence South 68 degrees 45 minutes 40 seconds West along the South bank of a canal a distance of 500.00 feet to a point, said point being a point on the Westerly boundary of a proposed road; thence along said westerly boundary South 21 degrees 22 minutes 20 seconds East 1431.11 feet to a point of curvature with a circular curve concave to the West and having for its elements a central angle of 0 degrees 33 minutes 06 seconds and a radius of 2339.93 feet; thence Southeasterly along the arc of said curve 22.53 feet to the POINT OF BEGINNING of the following described parcel of land; thence continue Southeasterly along the arc of a circular curve concave to the West, having for its elements a central angle of 0 degrees 33 minutes 54 seconds and a radius of 2339.93 feet, for a distance of 431.47 feet to a point of tangency; thence South 10 degrees 15 minutes 20 seconds East 31.13 feet to a point; thence leaving said Westerly boundary of a proposed road, South 29 degrees 20 minutes 29 seconds West 124.85 feet thence South 69 degrees 18 minutes 46 seconds West 340.00 feet; thence North 20 degrees 41 minutes 14 seconds West 540.00 feet; thence North 69 degrees 18 minutes 46 seconds East 480.00 feet to the POINT OF BEGINNING, together with that land (hiatus) lying Easterly of the abovedescribed land and lying Westerly of the State Road described in a certain instrument filed February 27, 1971, in Official Records Book 564, page 561, of the Public Records of Monroe County, Florida.

EXHIBIT B

PERMITTED EXCEPTIONS

- 1. Acts of Purchaser, and those claiming by, through and under Purchaser.
- 2. General and special taxes and assessments not yet delinquent.

. •

- 3. Zoning, building and other governmental and quasi-governmental laws, codes and regulations.
- 4. Any adverse claim to any portion of the Property which has been created by artificial means or has accreted to any such portion so created and riparian rights, if any.
- 5. Covenants, conditions, restrictions, and private or public utility easements of record together with easements or claims of easements not shown by the public records.
- 6. Encroachments, overlaps, boundary line disputes, or other matters which would be disclosed by an accurate survey or inspection of the Property.
- 7. Any claim that any portion of the insured land is sovereign lands of the State of Florida, including submerged, filled or artificially exposed lands accreted to such land.
- 8. Any and all rights of the United Stated of America over artificially filled lands in what were formerly navigable waters, arising by reason of the United States of America's control over navigable waters in the interest of navigation and commerce, and any conditions contained in any permit authorizing the filling in of such areas.
- 9. Any requirement by the State of Florida for the removal of fill or other restoration of sovereignty lands, and any lien rights which may be asserted pursuant to Chapter 403, Florida Statutes.
- 10. Rights of tenants, as tenants only, under unrecorded leases, rental agreements or month-to-month tenancies, without any options to purchase, rights of first refusal, rights of first offer or similar rights with respect to the Land.
- 11. Boundaries of the City of Key West Area of Critical Concern filed in Official Records Book 906, Page 200, Public Records of Monroe County, Florida.
- 12. Terms, conditions and covenants as set forth in that certain Supplemental Access Easement filed July 3, 1986, in Official Records Book 980 Page 659, Public Records of Monroe County, Florida.
- 13. Terms, conditions and covenants as set forth in that certain Access Easement Agreement filed July 3, 1986, in Official Records Book 980, Page 647 and filed July 11, 1986, in Official Records Book 980, Page 2432, both Public Records of Monroe County, Florida.

G:\Legal\WFB\2014\Dispositions\OceanWalk,FL\Closing Docs\Special Warranty Deed v2.docx

14. Facilities Easement Agreement filed in Official Records Book 980, Page 673, Public Records of Monroe County, Florida.

(a) •

- 15. Access to Roosevelt Boulevard is insured only through Easements and across that portion of the state road right of way located between the north and south boundaries of Parcel 3, as extended along their existing courses to Parcel 2.
- 16. Utility Easement Agreement made by and between Meacham Field Associates, Ltd., a Florida limited partnership and Ocean Walk Phase I, Ltd., a Florida limited partnership, filed May 15, 1989, in Official Records Book 1092, Page 271, Public Records of Monroe County, Florida.
- Easement in favor of the Utility Board of the City of Key West, Florida, filed September 16, 1981, in Official Records Book 1183, Page 1508, Public Records of Monroe County, Florida.
- 18. Egress and Ingress Easement made by and between Ocean Walk Phase I, Limited Partnership to Los Salinas Condominium Association, Inc., filed December 18, 1989, in Official Records Book 1115, Page 434, Public Records of Monroe County, Florida.
- Access Easement Agreement made by and between Meacham Field Associates, Ltd., a Florida limited partnership and Ocean Walk Phase I, Ltd., a Florida limited partnership filed May 15, 1989, in Official Records Book 1092, Page 279, Public Records of Monroe County, Florida.
- Utility Easement Agreement made by and between Meacham Field Associates, Ltd., a Florida limited partnership and Ocean Walk Phase I, Ltd., a Florida limited partnership filed May 15, 1989, in Official Records Book 1092, Page 262, Public Records of Monroe County, Florida.
- 21. Memorandum of Agreement for Easement and License by and between Equity Residential Properties Management Corp. and TCI Cablevision of Georgia, Inc. recorded in Official Records Book 1858, Page 522.
- 22. Reservation as to an undivided ³⁄₄ of all phosphate, minerals and metals and an undivided ¹⁄₂ of all petroleum reserved to The Trustees of the Internal Improvement Fund of the State of Florida by virtue of Deed No. 20719 recorded May 23, 1955 in Official Records Book 33, Page 422.
- 23. Reservation as to an undivided ³⁄₄ of all phosphate, minerals and metals and an undivided ¹⁄₂ of all petroleum reserved to The Trustees of the Internal Improvement Fun of the State of Florida by virtue of Deed No. 20941 recorded July 15, 1955 in Official Records Book 38, Page 292.

MONROE COUNTY OFFICIAL RECORDS

G:\Legal\WFB\2014\Dispositions\OceanWalk,FL\Closing Docs\Special Warranty Deed v2.docx

Property Appraiser Information



Summary

Parcel ID Account # Millage Group Location Address	00066180-000200 8749996 10KW 3900 S ROOSEVELT BLVD , KEY WEST	
Legal	KW 2 SHEETS PB4-69 PLAT OF SURVEY ON TWO SHEETS PART OF LANDS	
Description	FORMERLY OWNED BY KEY WEST IMPROVEMENT INC PT PARCEL 38 (17.11 AC) OR980-645/46 OR1079-2406/05 OR1079-2406/10 OR1092-256/58 OR1248-2423/29 OR1255-1517/26C OR2702-198/207 (Note: Not to be used on legal documents)	
Neighborhood	31100	
Property Class Subdivision	MULTI FAMILY 10 OR MORE UNITS (0300)	
Sec/Twp/Rng	03/68/25	
Affordable Housing	No	



Owner

OCEAN WALK KEY WEST OWNER LLC C/O ROCKPOINT GROUP LLC 3953 MAPLE AVE STE 300 DALLAS TX 75219-3228

Valuation

+ Market Improvement Value	201 6 \$0	2015 \$0	201 4 \$0	2013
+ Market Misc Value	\$0	\$0	\$0	\$0 \$0
+ Market Land Value	\$60,372,586	\$60,372,586	\$27,900,000	\$27,900,000
= Just Market Value	\$60,372,586	\$60,372,586	\$27,900,000	\$27,900,000
 Total Assessed Value 	\$60,372,586	\$60,372,586	\$25,410,000	\$23,100,000
 School Exempt Value 	\$0	\$0	\$0	\$0
= School Taxable Value	\$60,372,586	\$60,372,586	\$27,900,000	\$27,900,000

Land

Land Use	Number of Units	Unit Type	Frontage	Depth
MULTI FAMILY DRY (030D)	745,399.00	Square Foot	0	0

C.B.5.

1989

Buildings

	6,270	4,465	0	
UTIL FIN BLK	481	0	0	
OP PRCH FIN UL	375	0	0	
OP PRCH FIN LL	78	0	0	
FLOOR LIV AREA	4,465	4,465	0	
CARPORT FIN	871	0	0	
Description	Sketch Area	Finished Area	Perimeter	°
alis				450 0
			Half Bathrooms	0
Obs 0			Full Bathrooms	3
516			Bedrooms	0
AVERAGE				
1				METAL
			Roof Type	
/pe APTS-B/03B			Foundation	
44086			Exterior Walls Year Built	BRICK with 30% REIN CONCRETI 1989
	ppe APTS-B/03B t 6270 g Ft 4465 2 Floor AVERAGE 516 Obs 0 Dbs 0 Dbs 0 Dbs 0 Dbs 0 Dbs 0 Dbs 0 Chromotic Construction CARPORT FIN FLOOR LIV AREA OP PRCH FIN LL OP PRCH FIN UL	ppe APTS-B/03B t 6270 g Ft 4465 2 Floor AVERAGE 516 Obs 0 Obs 0 CARPORT FIN 871 FLOOR LIV AREA 4,465 OP PRCH FIN LL 78 OP PRCH FIN UL 375 UTIL FIN BLK 481	rpe APTS-B/03B t 6270 a Ft 4465 2 Floor AVERAGE 516 Obs 0 Obs 0	Ppe APTS-B / 03B Year Built rpe APTS-B / 03B Foundation t 6270 Roof Type qFt 4465 Roof Coverage 2Floor Flooring Type Storing Type AVERAGE Heating Type 516 Bedrooms Obs 0 Full Bathrooms on % 15 Grade alls Stetch Area Finished Area Perimeter CARPORT FIN 871 0 0 FLOOR LIV AREA 4,465 4,465 0 OP PRCH FIN LL 78 0 0 OP PRCH FIN UL 375 0 0 UTIL FIN BLK 481 0 0

Functional Ob Economic Obs Depreciation 9 Interior Walls Code	6 0 % 15	Sketch Area	et 11	Bedrooms Full Bathrooms Half Bathrooms Grade Number of Fire Pi	0 2 0 400 0	
			Finished Area	Perimeter		
	FLOOR LIV AREA	578	578	0		
Colorest Colorest	OP PRCH FIN LL	102	0	0		
TOTAL		680	578	0		
Building ID Style Building Type	5634 APTS-B/03B			Exterior Walls Year Built Foundation	BRICK with a 1989	66% REIN CONCRETE
Gross Sq Ft Finished Sq Ft Stories Condition	116960 70132 28 Floor AVERAGE			Roof Type Roof Coverage Flooring Type	METAL.	
Perimeter	7328			Heating Type Bedrooms	0	
Functional Obs				Full Bathrooms	128	
Economic Obs				Half Bathrooms	0	
Depreciation 9	6 15			Grade	450	
nterior Walls				Number of Fire Pl	0	
	Description	Sketch Area	Finished Area	Perimeter		
	CARPORT FIN	34,928	0	0		
	LOOR LIV AREA	70,132	70,132	0		
	OP PRCH FIN UL	11,644	0	0		
SBF L	JTIL FIN BLK	256	0	0		
Building ID	5635			Exterior Walls	RRICK with 5	
CPF C FLA F OUF C	APTS-B/03B 229417 154250 48 Floor AVERAGE 13568 5 0 0	Sketch Area 41,064 154,250 33,847 256 229,417	Finished Area 0 154,250 0 0 154,250	Exterior Walls Year Built Foundation Roof Type Roof Coverage Flooring Type Heating Type Bedrooms Full Bathrooms Half Bathrooms Grade Number of Fire PI Perimeter 0 0 0	BRICK with 5 1989 METAL 0 288 0 450 0	1% REIN CONCRETE
Style Building Type Gross Sq Ft Finished Sq Ft Stories Condition Perimeter Functional Obs Sconomic Obs Depreciation % Interior Walls Code C CPF C CPF C FLA F OUF C SBF U TOTAL	APTS-B/03B 229417 154250 48 Floor AVERAGE 13568 5 0 0 6 5 15 Description CARPORT FIN COOR LIV AREA DP PRCH FIN UL	41,064 154,250 33,847 256	0 154,250 0 0	Year Built Foundation Roof Type Roof Coverage Flooring Type Bedrooms Full Bathrooms Half Bathrooms Grade Number of Fire PI Perimeter 0 0 0	1989 METAL 0 288 0 450	51% REIN CONCRETE
Style Building Type Gross Sq Ft Finished Sq Ft Stories Condition Perimeter 	APTS-B/03B 229417 154250 48 Floor AVERAGE 13568 5 0 0 6 5 15 Description CARPORT FIN COOR LIV AREA DP PRCH FIN UL	41,064 154,250 33,847 256 229,417	0 154,250 0 0 154,250	Year Built Foundation Roof Type Roof Coverage Flooring Type Bedrooms Full Bathrooms Half Bathrooms Grade Number of Fire PI Perimeter 0 0 0 0	1989 METAL 0 288 0 450 0	
Style Building Type Gross Sq Ft Finished Sq Ft Stories Condition Perlmeter -unctional Obs Conomic Obs Depreciation % Interior Walls Code C CPF C OUF C SBF U TOTAL d Items Description	APTS-B/03B 229417 154250 48 Floor AVERAGE 13568 5 0 0 6 5 15 Description CARPORT FIN COOR LIV AREA DP PRCH FIN UL	41,064 154,250 33,847 256 229,417 Year Bullt	0 154,250 0 154,250 Roll Y	Year Built Foundation Roof Type Roof Coverage Flooring Type Bedrooms Full Bathrooms Half Bathrooms Grade Number of Fire PI Perimeter 0 0 0 0	1989 METAL 0 288 0 450 0	Units
Style Building Type Gross Sq Ft Finished Sq Ft Stories Condition Perimeter 	APTS-B / 03B 229417 154250 48 Floor AVERAGE 13568 5 0 0 6 15 Description CARPORT FIN CARPORT FIN COOR LIV AREA DP PRCH FIN UL JTIL FIN BLK	41,064 154,250 33,847 256 229,417 Year Bullt 1988	0 154,250 0 154,250 Roll Y 1989	Year Built Foundation Roof Type Roof Coverage Flooring Type Bedrooms Full Bathrooms Half Bathrooms Half Bathrooms Grade Number of Fire PI Perimeter 0 0 0 0 0	1989 METAL 0 288 0 450 0	Units 11470 SF
Style Building Type Gross Sq Ft Finished Sq Ft Stories Condition Perimeter Functional Obs Conomic Obs Depreciation % Interior Walls Code C CPF C COde C SBF L TOTAL d Items Description PATIO ASPHALT PAV	APTS-B/03B 229417 154250 48 Floor AVERAGE 13568 5 0 0 6 15 Description CARPORT FIN CARPORT FIN COOR LIV AREA DP PRCH FIN UL JTIL FIN BLK	41,064 154,250 33,847 256 229,417 Year Built 1988 1988	0 154,250 0 154,250 Roll Y 1989 1989	Year Built Foundation Roof Type Roof Coverage Flooring Type Bedrooms Full Bathrooms Half Bathrooms Half Bathrooms Grade Number of Fire Pl Perimeter 0 0 0 0 0 0	1989 METAL 0 288 0 450 0	Units 11470 SF 18720 SF
Style Building Type Gross Sq Ft Finished Sq Ft Stories Condition Perimeter Functional Obs Coornomic Obs Depreciation % Interior Walls Code C CPF C COF C SBF L TOTAL d Items Description PATIO ASPHALT PAV COMM POOL	APTS-B / 03B 229417 154250 48 Floor AVERAGE 13568 5 0 0 6 15 Description CARPORT FIN CARPORT FIN COOR LIV AREA DP PRCH FIN UL JTIL FIN BLK	41,064 154,250 33,847 256 229,417 Year Built 1988 1988	0 154,250 0 154,250 Roll Y 1989 1989 1989	Year Built Foundation Roof Type Roof Coverage Flooring Type Bedrooms Full Bathrooms Half Bathrooms Grade Number of Fire Pl Perimeter 0 0 0 0 0 0 0 0 0	1989 METAL 0 288 0 450 0	Units 11470 SF 18720 SF 3375 SF
Style Building Type Gross Sq Ft Finished Sq Ft Stories Condition Perimeter Functional Obs Cooperciation % Interior Walls Code C CPF C CFLA F OUF C SBF U TOTAL d Items Description PATIO ASPHALT PAV COMM POOL WROUGHT IR	APTS-B / 03B 229417 154250 48 Floor AVERAGE 13568 5 0 0 6 15 Description CARPORT FIN CARPORT FIN COOR LIV AREA DP PRCH FIN UL JTIL FIN BLK	41,064 154,250 33,847 256 229,417 Year Bullt 1988 1988 1988 1988	0 154,250 0 154,250 Roll Y 1989 1989 1989 1989	Year Built Foundation Roof Type Roof Coverage Flooring Type Bedrooms Full Bathrooms Half Bathrooms Grade Number of Fire Pl Perimeter 0 0 0 0 0 0 0 0 0 0 0 0 0 0 0 0 0 0 0	1989 METAL 0 288 0 450 0	Units 11470 SF 18720 SF 3375 SF 363 SF
Style Building Type Gross Sq Ft Finished Sq Ft Stories Condition Perimeter Functional Obs Cooperciation % Interior Walls Code C CPF C CFLA F OUF C SBF U TOTAL d Items Description PATIO ASPHALT PAV COMM POOL WROUGHT IR CH LINK FENC	APTS-B / 03B 229417 154250 48 Floor AVERAGE 13568 5 0 0 6 15 Description CARPORT FIN FLOOR LIV AREA OP PRCH FIN UL JTIL FIN BLK	41,064 154,250 33,847 256 229,417 Year Bullt 1988 1988 1988 1988	0 154,250 0 154,250 154,250 Roll V 1989 1989 1989 1989 1989	Year Built Foundation Roof Type Roof Coverage Flooring Type Bedrooms Full Bathrooms Half Bathrooms Grade Number of Fire Pl Perimeter 0 0 0 0 0 0 0 0 0 0 0 0 0 0 0 0 0 0 0	1989 METAL 0 288 0 450 0	Units 11470 SF 18720 SF 3375 SF 363 SF 6310 SF
Style Building Type Gross Sq Ft Finished Sq Ft Stories Condition Perimeter Functional Obs Commic Obs Depreciation % Interior Walls Code C CPF C CFLA F OUF C SBF U TOTAL d Items Description PATIO ASPHALT PAV COMM POOL WROUGHT IR CH LINK FENC ASPHALT PAV	APTS-B / 03B 229417 154250 48 Floor AVERAGE 13568 5 0 0 6 15 Description CARPORT FIN CLOOR LIV AREA DP PRCH FIN UL JTIL FIN BLK	41,064 154,250 33,847 256 229,417 Year Bullt 1988 1988 1988 1988 1988	0 154,250 0 154,250 154,250 Roll V 1989 1989 1989 1989 1989 1989	Year Built Foundation Roof Type Roof Coverage Flooring Type Bedrooms Full Bathrooms Half Bathrooms Half Bathrooms Grade Number of Fire Pl Perimeter 0 0 0 0 0 0 0 0 0 0 0 0 0 0 0 0 0 1 1 1 1 1	1989 METAL 0 288 0 450 0	Units 11470 SF 18720 SF 3375 SF 363 SF 6310 SF 68273 SF
Style Building Type Gross Sq Ft Finished Sq Ft Stories Condition Perimeter Functional Obs Cooperciation % Interior Walls Code C CPF C CFLA F OUF C SBF U TOTAL d Items Description PATIO ASPHALT PAV COMM POOL WROUGHT IR CH LINK FENC ASPHALT PAV	APTS-B / 03B 229417 154250 48 Floor AVERAGE 13568 5 0 0 6 15 Description CARPORT FIN COOR LIV AREA 0P PRCH FIN UL JTIL FIN BLK	41,064 154,250 33,847 256 229,417 Year Bullt 1988 1988 1988 1988 1988 1988 1988	0 154,250 0 154,250 154,250 Roll Y 1989 1989 1989 1989 1989 1989 1989 198	Year Built Foundation Roof Type Roof Coverage Flooring Type Bedrooms Full Bathrooms Half Bathrooms Grade Number of Fire Pl Perimeter 0 0 0 0 0 0 0 0 0 0 0 0 0 0 0 0 0 0 1 1 1 1 1 1 1	1989 METAL 0 288 0 450 0	Units 11470 SF 18720 SF 3375 SF 363 SF 6310 SF 68273 SF 73827 SF
Style Building Type Gross Sq Ft Finished Sq Ft Stories Condition PerImeter Functional Obs Depreclation % Interior Walls Code C CPF C COE C FLA F OUF C SBF U TOTAL Description PATIO ASPHALT PAV ASPHALT PAV	APTS-B / 03B 229417 154250 48 Floor AVERAGE 13568 5 0 0 6 15 Description CARPORT FIN CLOOR LIV AREA DP PRCH FIN UL JTIL FIN BLK	41,064 154,250 33,847 256 229,417 Year Bullt 1988 1988 1988 1988 1988 1988 1988 198	0 154,250 0 154,250 154,250 1989 1989 1989 1989 1989 1989 1989 198	Year Built Foundation Roof Type Roof Coverage Flooring Type Heating Type Bedrooms Full Bathrooms Grade Number of Fire Pl Perimeter 0 0 0 0 0 0 0 0 0 0 0 0 0 0 0 0 0 1 1 1 1 1 1 1 1	1989 METAL 0 288 0 450 0	Units 11470 SF 18720 SF 3375 SF 363 SF 6310 SF 68273 SF 73827 SF 1125 SF
Style Building Type Gross Sq Ft Finished Sq Ft Stories Condition Perimeter Functional Obs Cooperciation % Interior Walls Code C CPF C CFLA F OUF C SBF U TOTAL d Items Description PATIO ASPHALT PAV ASPHALT PAV	APTS-B / 03B 229417 154250 48 Floor AVERAGE 133568 5 0 0 6 15 Description CARPORT FIN CLOOR LIV AREA DP PRCH FIN UL JTIL FIN BLK	41,064 154,250 33,847 256 229,417 Year Bullt 1988 1988 1988 1988 1988 1988 1988	0 154,250 0 154,250 154,250 Roll Y 1989 1989 1989 1989 1989 1989 1989 198	Year Built Foundation Roof Type Roof Coverage Flooring Type Heating Type Bedrooms Full Bathrooms Grade Number of Fire PI Perimeter 0 0 0 0 0 0 0 0 0 0 0 0 0 0 0 0 0 1 1 1 1 1 1 1 1	1989 METAL 0 288 0 450 0	Units 11470 SF 18720 SF 3375 SF 363 SF 6310 SF 68273 SF 73827 SF

Sales

2 of

ASPHALT PAVING

ASPHALT PAVING

ASPHALT PAVING

	Sale Date	le Date Sale Price Instrument		Instrument Number	Deed Book	Deed Page Sale Qualification		Vacant or Improved	
	9/4/2014	\$75,350,000	Warranty Deed		2702	198	01 - Qualified	Improved	
	3/1/1993	\$15,250,000	Warranty Deed		1248	2423	K - Unqualified	Improved	
	1/1/1989	\$3,996,000	Warranty Deed		1079	2406	U - Unqualified	Vacant	
f 7	6/1/1986	\$1,508,100	Warranty Deed		980	645	Q - Qualified	Vacant	4/24/17, 11:29 AM

2016 SF

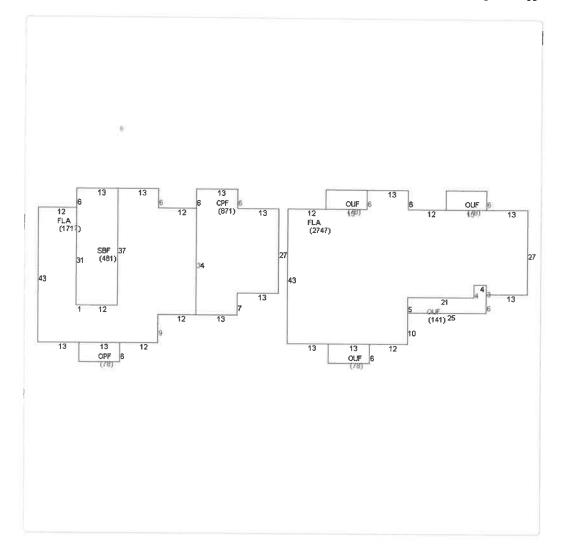
2440 SF

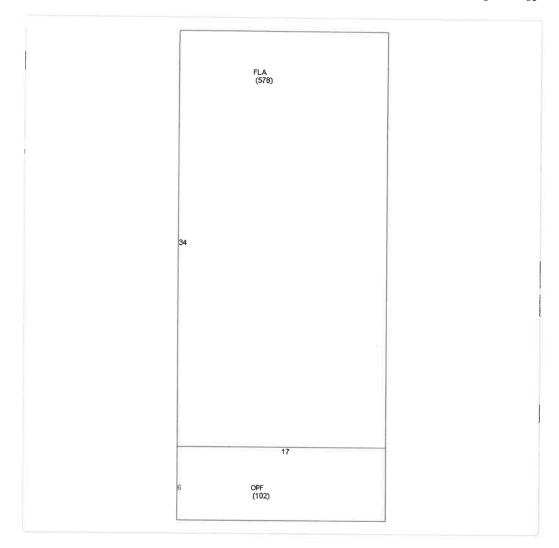
2660 SF

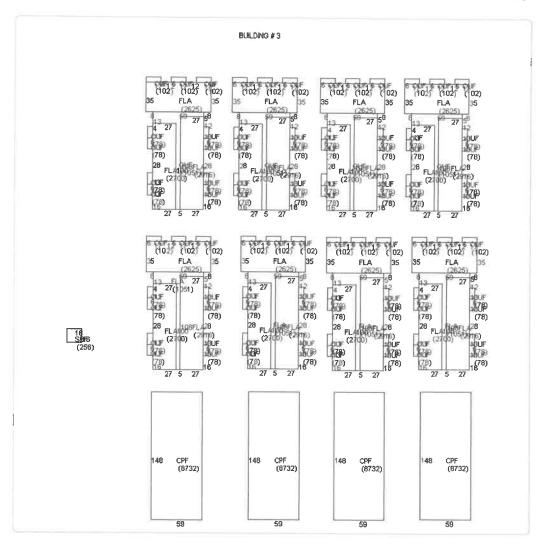
Permits

Number \$	Date Issued	Date Completed ≎	Amount ¢	Permit Type	Notes 🗢
16-0984	4/15/2016		\$25,200	Commercial	INSTALL A NEW LIGHT IN AN ENCLOSURE BEAM IN BLDG, 3910 & 3920
16-1298	4/15/2016		\$15,000	Commercial	INSTALL NEW BEAMS IN COMMON AREA (BLDG 3910)
16-1464	4/15/2016		\$35,000	Commercial	INSTALL NEW BEAMS IN COMMON AREA BLDG 3920
15-4317	10/28/2015		\$2,430	Commercial	14 UNITS - ADD NEW LIGHT FIXTURES.
15-2706	7/7/2015		\$68,153	Commercial	R/R OLD CABINETS IN KITCHEN AND BATHS FOR 16 UNITS.
15-2707	7/7/2015		\$106,500	Commercial	R/R OLD CABINETS IN KITCHEN AND BATHS FOR 25 UNITS.
15-1642	5/1/2015		\$51,115		REMOVE AND REPLACE OLD CABINET IN KITCHEN AND BATHROOM IN BUILDING UNITS:10-207W, 10-103W, 10-111W, 10-2095, 10-205E, 20-102E, 20-1115, 20-202N, 20-106E,20-302N, 20-4075, 20-410W(12UNIT5)
15-1643	5/1/2015		\$51,115		REMOVE AND REPLACE OLD CABINETS IN KITCHEN AND BATHROOM IN BUILDING UNITS: 20-1015, 20-1025, 10-108N, 20-110W, 20-109W, 20-110W, 20-203N, 20-304N, 20-306N, 20-303W, 20-312E, 20-402E.(12 UNITS)
14-5735	12/27/2014		\$1,440		HARD WIRE GARBAGE DISPOSAL IN UNITS # 10 105W, 203N, 204N, 103W, #20 103W, 106N, 208S, 209W, 403S, 404W
14-5736	12/27/2014		\$37,400		R & R CABINETS IN KITCHEN AND BATHS IN BUILDING 3910 UNIT #10 105W, 203N, 204N, #20 2085, 209W, 4035,404W.
14-5740	12/27/2014		\$38,333		R & R CABINETS IN KITCHEN IN BATH IN BUILD. 3910 UNITS #10 111E, 104W, 207N. #20 206N, 208N, 209N, 213N, 305E, 403W, 405W.
11-3860	10/19/2011		\$1,000	Commercial	TO REPAIR OR REPLACE AS NEEDED 50 SQ/FT CONNECT PAD AT OFFICE ENTRANCE
063610	6/14/2006	12/27/2007	\$1,000	Commercial	INSTALL CHAIN LINK FENCE TO MATCH EXISTING 48", REPAIR GATE
06-1106	2/22/2006	12/27/2007	\$10,000	Commercial	REPLACE WIRING & RUSTED PANELS AT POOL AREA
05-1766	5/23/2005	12/27/2007	\$500	Commercial	INSTALL DEDUCT METER FOR NORTH SIDE POOL AREA
05-1768	5/23/2005	12/27/2007	\$500	Commercial	INSTALL DEDUCT METER FOR SOUTH SIDE POOL AREA
02-2048	7/26/2003	9/18/2002	\$7,000	Commercial	REPAIR APT.103
03-0588	2/27/2003	6/6/2003	\$14,464	Commercial	REPLACE 5 MANHOLES
02-2204	8/13/2002	9/18/2002	\$17,000	Commercial	REPAIR WALKWAYS
02-1607	6/14/2002	6/14/2002	\$47,249	Commercial	REPAINT 2 BLDGS.
01-3221	10/2/2001	9/18/2002	\$15,000	Commercial	NEW ASPHALT
01-2618	8/8/2001	9/18/2002	\$23,767	Commercial	PREPAIR FOR NEW ASPHALT
00-1990	8/29/2000	12/13/2001	\$24,500	Commercial	BALCONEY REPAIRS
9703107	9/1/1997	12/1/1997	\$1	Commercial	SHUTTERS
97-0975	4/1/1997	12/1/1997	\$2,000	Commercial	HANDICAP RAMP
96-0761	2/1/1996	8/1/1996	\$178,600	Commerciał	ADDITION/CONVERSION
B953476	10/1/1995	12/1/1995	\$16,427	Commercial	REPAIR BAHAMA SHUTTERS
B95103B	3/1/1995	9/1/1995	\$5,100	Commercial	REPAIR 24 RAILINGS
M941853	6/1/1994	12/1/1994	\$1,300	Commercial	1-1/2 TON A/C W/5 DROPS

Sketches (click to enlarge)







	5101121121 5101121121 151 152 155 15 15 15 15 15 15 15 15 1	331034(192)592) 331034(192)592) 3150 3150 3150 3150 3150 3150 3150 3150	57.855.855.855.0F 33104(821352) 555 2155 2155 2156 2156 2156 2156 2156	10 41 22 13 92 1 10 41 22 13 92 1 10 50 50 50 50 50 50 50 50 50 50 50 50 50	
	5351028192 (Age2) A 2007 10 2007 10 2007 10 1150 (156) 38 8 2017 10 1150 (156) 42 42 5154 2014 2014	511024(1)22(1)22(1)22(1)22(1)22(1)22(1)22(1)	36 ¹⁰ 2404216921 12 12 12 12 15 15 15 15 15 15 15 15 15 15	133 11 12 382 133 132 382 14 <td< th=""><th></th></td<>	
	361030(92)(92)(92) DBF (156) 156 156 156 156 156 156 156 156	341034(92)(91) 5 50940 5 20 5 20	3 104(H2) (\$81) 4 3 104(H2) (\$81) 106F 1150	351034(1)22(1)92) 4 2 20 F 155 155 155 155 155 155 155 15	
	33(102)(1)(2) (2)(2) 23(102)(1)(1)(1)(1)(1)(1)(1)(1)(1)(1)(1)(1)(1)	310-119-1192) 5 55 15 28 15 28 10	30 ¹⁰ 41(12)(582) 427 138 158 158 158 158 158 158 158 15	341024(142)3822) 357024(142)3822) 357054 2607 2707 270	
(256)	CPF 174 (10266)	CPF 174 (10166)	CPF 174 (10-56)	CPF 174 (10266)	

Photos



No data available for the following modules: Commercial Buildings, Mobile Home Buildings, Exemptions.

The Monroe County Property Appraiser's office maintains data on property within the County solely for the purpose of fulfilling its responsibility to secure a just valuation for ad valorem tax purposes of all property within the County. The Monroe County Property Appraiser's office cannot guarantee its accuracy for any other purpose. Likewise, data provided regarding one tax year may not be applicable in prior or subsequent years. By requesting such data, you hereby understand and agree that the



Developed by The Schneider Corporation

Last Data Upload: 4/24/2017 1:32:42 AM