STAFF REPORT

DATE: July 27, 2017

RE: 3540 Eagle Avenue ROW (permit application # T17-8583)


FROM: Karen DeMaria, City of Key West Urban Forestry Manager

An application was received requesting the removal of **(1) Gumbo Limbo tree**. A site inspection was done on July 19, 2017 and documented the following:




















Included Bark



Girdled Root





Diameter: 36" (multi-trunked)

Location: 40% (impacting utilities-water lines and street light, located

between street and sidewalk)

Species: 100% (on protected tree list)

Condition: 40% (fair to poor, included bark in main trunk branches, decay

in main trunk, strong growth lean toward road and light pole)

Total Average Value = 60%

Value x Diameter = 21.6 replacement caliper inches

Recommendation: Recommend approval of the removal of one (1) Gumbo limbo tree on the right of way in front of 3540 Eagle Avenue to be replaced with 21.6 caliper inches of dicot or fruit trees from approved list, FL#1, to be planted on site.

Application





8583

					D	ate:	7-19-17	
	Pleas	se Clearly P	rint All	Information	unless in	dicated ot	herwise.	
	Cross	Tree Addr		3540	Eagle	ave 1	ROW	
List Tree		s) and Quant		1-6	umbo L	imbo		
Species Ty	pe(s) che	ck all that app	oly ()) Palm () Fl	owering () Fruit ()	Shade ()	Unsure
Reason(s								
		MOVE () Tree						
() TRANSP	LANT () New	Location	() Same Pr	operty () (Other/Explai	in below	
() HEAVY	MAINTEN	ANCE () Bran	ich Remo	oval () Crowi	n Cleaning/T	hinning ()	Crown Redu	uction
	Additi	onal Roots	5 imp	pacting	water 11	'ne to p	wate Mo	euty -
	Informa			an tawar				sues,
and	Explana	tion	operty	owner co	nomod	about s	9 fe ty	
	Propert	y Owner Na	me	City	of Ke	y Wes	+	
Propert	ty Owner	eMail Addre	ess _					
Property	Owner N	Mailing Addre	ess _	108	OX 140			
Prope	erty Owr	ner Mailing C	city _	Keyw	est	State f	Zip	33041
		Phone Numl		3 A		_		
Pro	perty O	wner Signati	ure	4 x lay				
	Donwoo	ontativo Na	-	Karan	Seyani	0-		
Penres		entative Na e eMail Addro		algier	ocyani	9		
		failing Addre						
100 C		ive Mailing C				State	Zip	
		Phone Numi)	1			
owner will be	e representi	ntation Authorized ing the owner at	a Tree C	Commission me Tre	eeting or pic e Representa	king up an i	ssued Tree F ization form	Permit. attached (
•		Pleas	e identi	fy tree(s) wi	th colored t	аре	1	•
	1		1				19/2	
	1	3540	T.			01	N/	OD
	1	221	i			5	1. 40h	
			(X)			^		

If this process requires blocking of a City right-of-way, a separate ROW Permit is required. Please contact 305-809-3740.

Updated: 02/22/2014

Page 1



Google Earth

meters

■10 •3


3540 Eagle 7-13-17

0,1102

Pam + Stews Gropeza

gumbo limbo ancity Role


- 1- roots in the mater line awa
- 2- roots cut when sidwall installed years ago
- 3- same root area danged duing 2 hunicares true leans toward light pole + road
- 4- roots cracking sidewalk







Hzmeter



note: girdled root, codominant trunks with included bark, decay from previous trunk trim goes into main trunk cavity.

