

City of Key West Planning Department 1300 White Street, Key West, FL 33040 (305) 809-3720



# **Development Plan & Conditional Use Application**

# Applications will not be accepted unless complete

|       | <u>Development Plan</u><br>Major   | Conditional Use  | Historic District Yes   |
|-------|------------------------------------|--|---|
|       | Minor                              |  | No  |
| Pleas | se print or type:                  |  |   |
| 1)    | Site Address                       |  |   |
| 2)    | Name of Applicant                  |  |   |
| 3)    | Applicant is: Owner                | Authorized Representative (attached Authorization and Ve | rification Forms must be completed)   |
| 4)    | Address of Applicant               |  |   |
| 5)    | Applicant's Phone #                | Email  |   |
| 6)    | Email Address:                     |  |   |
| 7)    | Name of Owner, if different than a | above  |   |
| 8)    | Address of Owner                   |  |   |
| 9)    | Owner Phone #                      | Email  |   |
| 10)   | Zoning District of Parcel          | RE#  |   |
| 11)   | Is Subject Property located within | the Historic District? Yes                               | No  |
|       | If Yes: Date of approval           | HARC approval #  |   |
|       | OR: Date of meeting                |  |   |
| 12)   | and uses, number of dwelling un    | its, parking, restaurant seats, vel                      | c, list existing and proposed buildings nicles proposed, etc. If there is more concise description here and use a |
|       |                                    |  |   |
|       |                                    |  |   |
|       |                                    |  |   |
|       |                                    |  |   |
|       |                                    |  |   |

City of Key West Planning Department 1300 White Street, Key West, FL 33040 (305) 809-3720

| 13) | Has subject Property received any variance(s)? Yes No  |  |  |  |  |  |  |  |  |  |  |
|-----|--|--|--|--|--|--|--|--|--|--|--|
|     | If Yes: Date of approval Resolution #  |  |  |  |  |  |  |  |  |  |  |
|     | Attach resolution(s).  |  |  |  |  |  |  |  |  |  |  |
| 14) | Are there any easements, deed restrictions or other encumbrances on the subject property?  |  |  |  |  |  |  |  |  |  |  |
|     | Yes No   |  |  |  |  |  |  |  |  |  |  |
|     | If Yes, describe and attach relevant documents.  |  |  |  |  |  |  |  |  |  |  |
|     |  |  |  |  |  |  |  |  |  |  |  |
|     |  |  |  |  |  |  |  |  |  |  |  |
|     | A. For both <i>Conditional Uses</i> and <i>Development Plans</i> , provide the information requested from the attached <b>Conditional Use and Development Plan</b> sheet.  |  |  |  |  |  |  |  |  |  |  |
|     | B. For <i>Conditional Uses</i> only, also include the <b>Conditional Use Criteria</b> required under Chapter 122, Article III, Sections 122-61 and 122-62 of the Land Development Regulations (see attached copy of criteria).   |  |  |  |  |  |  |  |  |  |  |
|     | C. For <i>Major Development Plans</i> only, also provide the <b>Development Plan Submission Materials</b> required under Chapter 108, Article II, Division 7, Sections 108-226 through 108-248 of the Land Development Regulations (see attached copy of criteria) and any additional information as determined by the Planning Staff. |  |  |  |  |  |  |  |  |  |  |
|     | D. For both <i>Conditional Uses</i> and <i>Development Plans</i> , one set of plans MUST be signed & sealed by an Engineer or Architect.   |  |  |  |  |  |  |  |  |  |  |
|     | e note, development plan and conditional use approvals are quasi-judicial hearings and it is<br>per to speak to a Planning Board member or City Commissioner about the project outside of the<br>ig.   |  |  |  |  |  |  |  |  |  |  |
|     |  |  |  |  |  |  |  |  |  |  |  |
|     |  |  |  |  |  |  |  |  |  |  |  |
|     |  |  |  |  |  |  |  |  |  |  |  |
|     |  |  |  |  |  |  |  |  |  |  |  |
|     |  |  |  |  |  |  |  |  |  |  |  |
|     |  |  |  |  |  |  |  |  |  |  |  |
|     |  |  |  |  |  |  |  |  |  |  |  |
|     |  |  |  |  |  |  |  |  |  |  |  |

# City of Key West Planning Department 1300 White Street, Key West, FL 33040 (305) 809-3720



# Required Plans and Related Materials for both a Conditional Use and Minor/Major Development Plan

#### I. Existing Conditions.

- A) Recent Survey of the site by a licensed Surveyor showing all dimensions including distances from property lines, and including:
  - 1) Size of site:
  - 2) Buildings, structures, and parking;
  - 3) FEMA Flood Zone;
  - 4) Topography;
  - 5) Easements; and
  - 6) Location of Utility Lines (sewer, water, electric, cable) adjacent and extending into the site.
- B) Existing size, type and location of trees, hedges, and other features.
- C) Existing stormwater retention areas and drainage flows.
- D) A sketch showing adjacent land uses, buildings, and driveways.
- II. Proposed Development: Plans at 11" X 17" (10,000 Sq. ft. or less); 24" X 36" if site is over 10,000 sq. ft.
  - A) Site Plan to scale of with north arrow and dimensions by a licensed architect or engineer.
    - 1) Buildings
    - 2) Setbacks
    - 3) Parking:
      - a. Number, location and size of automobile and bicycle spaces
      - b. Handicapped spaces
      - c. Curbs or wheel stops around landscaping
      - d. Type of pavement
    - 4) Driveway dimensions and material
    - 5) Location of Utility Lines (sewer, water, electric, cable) adjacent and extending into the site.
    - 6) Location of garbage and recycling
    - 7) Signs
    - 8) Lighting
    - 8) Project Statistics:
      - a. Zoning
      - b. Size of site
      - c. Number of units (or units and Licenses)
      - d. If non-residential, floor area & proposed floor area ratio
      - e. Consumption area of restaurants & bars
      - f. Open space area and open space ratio
      - g. Impermeable surface area and impermeable surface ratio
      - h. Number of automobile and bicycle spaces required and proposed
  - B) Building Elevations
    - 1) Drawings of all building from every direction. If the project is in the Historic District please submit HARC approved site plans.
    - 2) Height of building.
    - 3) Finished floor elevations and bottom of first horizontal structure
    - 4) Height of existing and proposed grades
  - C) Drainage Plan: Existing & Proposed retention areas and calculations approved by the City Engineer. See one of the attached commercial and residential use Stormwater Retention Forms.
  - D) Landscape Plan: Size, type, location and number of plants to be removed, kept, and installed. The plan must be approved by the City Landscape Coordinator through a letter of approval. If the project is a Major Development Plan a landscape design prepared by a licensed Landscape Architect is required per Section 108-511(b) of the Land Development Regulations.

# City of Key West Planning Department 1300 White Street, Key West, FL 33040 (305) 809-3720

III. <u>Solutions Statement.</u> Aspects of the design that address community issues including but not limited to water pollution from stormwater runoff, potable water conservation, waste disposal, recycling, energy conservation, affordable housing, and impacts on neighbors such as lighting, noise, traffic and parking.

# **Development Plan Submission Materials**

#### Sec. 108-226. Scope.

A development plan, for the purposes of this division, shall include but not necessarily be limited to the requirements in this division. With the exception of sections 108-227 through 108-229, the city planner may waive or modify requirements, information and specific performance criteria for development plan review after rendering a finding in writing that such requirements:

- (1) Are not necessary prior to development plan approval in order to protect the public interest or adjacent properties;
- (2) Bear no relationship to the proposed project or its impacts; and
- (3) Are found to be impractical based on the characteristics of the use, including the proposed scale, density/intensity, and anticipated impacts on the environment, public facilities and adjacent land uses.

#### Sec. 108-227. Title block.

The development plan shall contain the following pertaining to the title block:

- (1) Name of development.
- (2) Name of owner/developer.
- (3) Scale.
- (4) North arrow.
- (5) Preparation and revision date.
- (6) Location/street address of development.

#### Sec. 108-228. Identification of key persons.

The development plan shall contain the following pertaining to identification of key persons:

- (1) Owner.
- (2) Owner's authorized agent.
- (3) Engineer and architect.
- (4) Surveyor.
- (5) Landscape architect and/or environmental consultant.
- (6) Others involved in the application.
- (7) A verified statement showing each and every individual person having a legal and/or equitable ownership interest in the subject property, except publicly held corporations whose stock is traded on a nationally recognized stock exchange, in which case the names and addresses of the corporation and principal executive officers together with any majority stockholders will be sufficient.

#### Sec. 108-229. Project description.

Project description should be included on the site plan sheet. The development plan shall contain the following pertaining to the project description:

- (1) Zoning (include any special districts).
- (2) Project site size (acreage and/or square footage).
- (3) Legal description.
- (4) Building size.
- (5) Floor area ratio, permitted and proposed.
- (6) Lot coverage, permitted and proposed.
- (7) Impervious surface.
- (8) Pervious surface.
- (9) Landscape areas.

# City of Key West Planning Department 1300 White Street, Key West, FL 33040 (305) 809-3720



- (10) Parking spaces, permitted and proposed.
- (11) Delineation of location of existing and proposed structures.
- (12) Existing and proposed development type denoted by land use including density/intensity.
- (13) Setbacks.

## Sec. 108-230. Other project information.

A general outline of the proposed development shall include the following criteria where applicable:

- (1) Proposed stages or phases of development or operation and facility utilization.
- (2) Target dates for each phase.
- (3) Expected date of completion.
- (4) Proposed development plan for the site.
- (5) A written description of characteristics of the proposed development (i.e., number and type of residential units; floor area by land use; number of tourist accommodations units; seating or parking capacities; number of hospital beds; any proposed outside facilities or areas to be used for storage, display, outside sales, waste disposal or similar use; and any other proposed uses).
- (6) For planned unit developments, indicate design techniques (i.e., clustering, zero lot line, or other techniques) used to reduce public facility costs, reduce disturbance of natural resources, and preserve scenic quality of the site.
- (7) Buildings and sitting specifications which shall be utilized to reduce damage potential and to comply with federal flood insurance regulations.
- (8) Protection against encroachment together with proposed mitigation measures to be employed within environmentally sensitive areas.

### Sec. 108-231. Residential developments.

- (a) If the development includes residential units, the following characteristics shall be discussed in the written description:
  - (1) A breakdown of the proposed residential units by number of bedrooms;
  - (2) Tenure (i.e., owner-occupied or rental); and
  - (3) Structure type, such as single-family, duplex, multiple-family, mobile home.
- (b) Refer to division 10 of article V of chapter 122 for information and legal instruments needed to satisfy the city's affordable housing requirements.

#### Sec. 108-232. Intergovernmental coordination.

The development plan shall contain the following pertaining to intergovernmental coordination:

- (1) Provide proof of coordination with applicable local, regional, state and federal agencies, including but not limited to the following agencies that will be involved in the project:
  - a. South Florida Regional Planning Council (SFRPC).
  - b. City electric system (CES).
  - c. State department of environmental protection (DEP).
  - d. Army Corps of Engineers (ACOE).
  - e. South Florida Water Management District (SFWMD).
  - f. State department of transportation (DOT).
  - g. State department of community affairs (DCA).
  - h. Florida Keys Aqueduct Authority (FKAA).
  - i. State fish and wildlife conservation commission (F&GC).
  - j. The county.
- (2) Provide evidence that any necessary permit, lease or other permission from applicable local, regional, state and federal agencies has been obtained for any activity that will impact wetland communities or submerged land.
- (3) When intergovernmental coordination efforts are incomplete, the applicant shall provide evidence of good faith efforts towards resolving intergovernmental coordination issues.

City of Key West Planning Department 1300 White Street, Key West, FL 33040 (305) 809-3720



#### **CONDITIONAL USE CRITERIA**

#### Sec. 122-61. Purpose and intent.

The purpose of this article is to ensure that a conditional use shall only be permitted on specific sites where the proposed use may be adequately accommodated without generating adverse impacts on properties and land uses within the immediate vicinity. This article sets forth provisions and criteria for consideration of conditional uses on specific sites. Conditional uses shall be permitted only upon a finding that the proposed use satisfies this article.

#### Sec. 122-62. Specific criteria for approval.

- (a) Findings. A conditional use shall be permitted upon a finding by the planning board that the proposed use, application and, if applicable, development plan comply with the criteria specified in this section, including specific conditions established by the planning board and or the city commission during review of the respective application in order to ensure compliance with the comprehensive plan and land development regulations. If the proposed conditional use is a major development pursuant to sections 108-165 and 108-166, the city commission shall render the final determination pursuant to section 122-63. A conditional use shall be denied if the city determines that the proposed use does not meet the criteria provided in this section and, further, that the proposed conditional use is adverse to the public's interest. An application for a conditional use shall describe how the specific land use characteristics proposed meet the criteria described in subsection (c) of this section and shall include a description of any measures proposed to mitigate against possible adverse impacts of the proposed conditional use on properties in the immediate vicinity.
- (b) <u>Characteristics of use described</u>. The following characteristics of a proposed conditional use shall be clearly described as part of the conditional use application:
  - (1) Scale and intensity of the proposed conditional use as measured by the following:
    - a. Floor area ratio:
    - b. Traffic generation;
    - c. Square feet of enclosed building for each specific use;
    - d. Proposed employment;
    - e. Proposed number and type of service vehicles; and
    - f. Off-street parking needs.
  - (2) On- or off-site improvement needs generated by the proposed conditional use and not identified on the list in subsection (b)(1) of this section including the following:
    - a. Utilities;
    - b. Public facilities, especially any improvements required to ensure compliance with concurrency management as provided in chapter 94:
    - c. Roadway or signalization improvements, or other similar improvements;
    - d. Accessory structures or facilities; and
    - e. Other unique facilities/structures proposed as part of site improvements.
  - (3) On-site amenities proposed to enhance site and planned improvements. Amenities including mitigative techniques such as:
    - a. Open space:
    - b. Setbacks from adjacent properties;
    - c. Screening and buffers;
    - d. Landscaped berms proposed to mitigate against adverse impacts to adjacent sites; and
    - e. Mitigative techniques for abating smoke, odor, noise, and other noxious impacts.

City of Key West Planning Department 1300 White Street, Key West, FL 33040 (305) 809-3720



- (c) <u>Criteria for conditional use review and approval</u>. Applications for a conditional use shall clearly demonstrate the following:
  - (1) <u>Land use compatibility</u>. The applicant shall demonstrate that the conditional use, including its proposed scale and intensity, traffic-generating characteristics, and off-site impacts are compatible and harmonious with adjacent land use and will not adversely impact land use activities in the immediate vicinity.
  - (2) Sufficient site size, adequate site specifications, and infrastructure to accommodate the proposed use. The size and shape of the site, the proposed access and internal circulation, and the urban design enhancements must be adequate to accommodate the proposed scale and intensity of the conditional use requested. The site shall be of sufficient size to accommodate urban design amenities such as screening, buffers, landscaping, open space, off-street parking, efficient internal traffic circulation, infrastructure (i.e., refer to chapter 94 to ensure concurrency management requirements are met) and similar site plan improvements needed to mitigate against potential adverse impacts of the proposed use.
  - (3) Proper use of mitigative techniques. The applicant shall demonstrate that the conditional use and site plan have been designed to incorporate mitigative techniques needed to prevent adverse impacts to adjacent land uses. In addition, the design scheme shall appropriately address off-site impacts to ensure that land use activities in the immediate vicinity, including community infrastructure, are not burdened with adverse impacts detrimental to the general public health, safety and welfare.
  - (4) <u>Hazardous waste</u>. The proposed use shall not generate hazardous waste or require use of hazardous materials in its operation without use of city-approved mitigative techniques designed to prevent any adverse impact to the general health, safety and welfare. The plan shall provide for appropriate identification of hazardous waste and hazardous material and shall regulate its use, storage and transfer consistent with best management principles and practices. No use which generates hazardous waste or uses hazardous materials shall be located in the city unless the specific location is consistent with the comprehensive plan and land development regulations and does not adversely impact wellfields, aquifer recharge areas, or other conservation resources.
  - (5) <u>Compliance with applicable laws and ordinances</u>. A conditional use application shall demonstrate compliance with all applicable federal, state, county, and city laws and ordinances. Where permits are required from governmental agencies other than the city, these permits shall be obtained as a condition of approval. The city may affix other conditions to any approval of a conditional use in order to protect the public health, safety, and welfare.
  - (6) <u>Additional criteria applicable to specific land uses</u>. Applicants for conditional use approval shall demonstrate that the proposed conditional use satisfies the following specific criteria designed to ensure against potential adverse impacts which may be associated with the proposed land use:
    - a. <u>Land uses within a conservation area</u>. Land uses in conservation areas shall be reviewed with emphasis on compliance with section 108-1 and articles III, IV, V, VII and VIII of chapter 110 pertaining to environmental protection, especially compliance with criteria, including land use compatibility and mitigative measures related to wetland preservation, coastal resource impact analysis and shoreline protection, protection of marine life and fisheries, protection of flora and fauna, and floodplain protection. The size, scale and design of structures located within a conservation area shall be restricted in order to prevent and/or minimize adverse impacts on natural resources. Similarly, public uses should only be approved within a wetland or coastal high hazard area V zone when alternative upland locations are not feasible on an upland site outside the V zone.
    - b. Residential development. Residential development proposed as a conditional use shall be reviewed for land use compatibility based on compliance with divisions 2 through 14 of article IV and divisions 2 and 3 of article V of this chapter pertaining to zoning district regulations, including size and dimension regulations impacting setbacks, lot coverage, height, mass of building, building coverage, and open space criteria. Land use compatibility also shall be measured by appearance, design, and land use compatibility criteria established in chapter 102; articles III, IV and V of chapter 108; section 108-956; and article II of chapter 110; especially protection of historic resources; subdivision of land; access, internal circulation, and off-

City of Key West Planning Department 1300 White Street, Key West, FL 33040 (305) 809-3720



street parking; as well as possible required mitigative measures such as landscaping and site design amenities.

- c. Commercial or mixed use development. Commercial or mixed use development proposed as a conditional use shall be reviewed for land use compatibility based on compliance with divisions 2 through 14 of article IV and divisions 2 and 3 of article V of this chapter pertaining to zoning district regulations, including size and dimension regulations impacting floor area ratio, setbacks, lot coverage, height, mass of buildings, building coverage, and open space criteria. Land use compatibility also shall be measured by appearance, design, and land use compatibility criteria established in chapter 102; articles I, II, IV and V of chapter 108; section 108-956; and article II of chapter 110; especially protection of historic resources; subdivision of land; access, pedestrian access and circulation; internal vehicular circulation together with access and egress to the site, and off-street parking; as well as possible required mitigative measures such as landscaping, buffering, and other site design amenities. Where commercial or mixed use development is proposed as a conditional use adjacent to U.S. 1, the development shall be required to provide mitigative measures to avoid potential adverse impacts to traffic flow along the U.S. 1 corridor, including but not limited to restrictions on access from and egress to U.S. 1, providing for signalization, acceleration and deceleration lanes, and/or other appropriate mitigative measures.
- d. <u>Development within or adjacent to historic district</u>. All development proposed as a conditional use within or adjacent to the historic district shall be reviewed based on applicable criteria stated in this section for residential, commercial, or mixed use development and shall also comply with appearance and design guidelines for historic structures and contributing structures and/or shall be required to provide special mitigative site and structural appearance and design attributes or amenities that reinforce the appearance, historic attributes, and amenities of structures within the historic district.
- e. <u>Public facilities or institutional development</u>. Public facilities or other institutional development proposed as a conditional use shall be reviewed based on land use compatibility and design criteria established for commercial and mixed use development. In addition, the city shall analyze the proposed site location and design attributes relative to other available sites and the comparative merits of the proposed site, considering professionally accepted principles and standards for the design and location of similar community facilities and public infrastructure. The city shall also consider compliance with relevant comprehensive plan assessments of community facility and infrastructure needs and location impacts relative to service area deficiencies or improvement needs.
- f. <u>Commercial structures, uses and related activities within tidal waters</u>. The criteria for commercial structures, uses and related activities within tidal waters are as provided in section 122-1186.
- g. <u>Adult entertainment establishments</u>. The criteria for adult entertainment establishments are as provided in division 12 of article V of this chapter.

# Minor Development Plan and Conditional Use

Chapter 122, Article III, Sections 122-61 and 122-62

Dion's Flagler Avenue Mixed Use 3228 Flagler Avenue, Key West, Florida (RE# 00069040-000000)



# **Summary:**

This application is a request for conditional use approval to redevelop a light industrial building on the rear of the property at 3228 Flagler Avenue into 8 residential dwellings (5 affordable, 3 market-rate). The front of the property is currently, and will continue to be, occupied by Dion's.

The five proposed affordable units are intended to meet (actually exceed) the minimum affordability requirements for this project and the linked residential development proposed at 638 United Street.

Proposed unit breakdown as follows:

#### First Residential Floor (over parking):

Unit 201 – Studio, approximately 558 sq. ft. (*deed-restricted affordable*)

Unit 202 – Studio, approximately 558 sq. ft. (*deed-restricted affordable*)

Unit 203 – 2 bed/1 bath, approximately 987 sq. ft. sq. (*deed-restricted affordable*)

Unit 204 – 4 bed/4 bath, approximately 1,891 sq. ft. sq.

#### Second Residential Floor:

Unit 301 – Studio, approximately 558 sq. ft. (*deed-restricted affordable*)

Unit 302 – Studio, approximately 558 sq. ft. (*deed-restricted affordable*)

Unit 303 – 3 bed/3 bath, approximately 1,439 sq. ft. sq.

Unit 304 – 3 bed/3 bath, approximately 1,439 sq. ft. sq.

# **Key persons and entities (Sec. 108-228)** involved in this project are as follows:

Owner: Land 10031, LLC

Authorized Agent: Trepanier & Associates, Inc.
Architect: Robert Steele, Bob Architecture

William Shepler & Associates Architecture

Engineer: Perez Engineering

Surveyor: Florida Keys Land Surveying

Landscape Architect: Ladd Roberts

Legal and Equitable Owners: Land 1003, LLC; Land 10031, LLC; LAND 10031, LLC; LAND

113, LLC; LAND 1701, LLC; LAND 2421, LLC; LAND 2708, LLC; LAND 4027, LLC; LAND 7009, LLC; LAND 8351' LLC; LAND 8601

LLC; and Steven Uphoff as managing member

# **Project Description (Sec. 108-229):**

Description of Proposed Development and Use:

According to the Monroe County Property Appraiser, the existing CBS structure was built in 1969. The existing commercial site is used as a convenience store and service station fronting Flagler Avenue with a concrete block warehouse attached to the rear. Neither building is historic and are located outside the Historic District.

The retail/service station use will remain while the warehouse addition will be demolished and replaced by the proposed new residential development. The proposed residential multi-family structure will be detached from the retail building with two stories over parking. Eight residential dwellings are proposed (5 affordable and 3 market-rate). The property will feature a bocce court for tenant use as an outdoor recreational activity.

All required auto and bicycle parking is provided on site with one additional auto space.

| Site Data                 | Permitted/<br>Required           | Existing            | Proposed             | Compliance      |
|---------------------------|----------------------------------|---------------------|----------------------|-----------------|
| Zoning                    | CL                               | CL                  | CL                   | Conditional Use |
| Height                    | 40 ft                            | 15 ft. 6 in.        | 39 ft.               | Complies        |
| Site Size <sup>1</sup>    | ≥ 10,000 sq. ft.                 | 21,982 sq. ft.      | 21,982 sq. ft.       | Complies        |
| Density:                  | 16 u/ac (8 units)                |                     |                      |                 |
| Market Rate               | 8 units                          | 0                   | 8 units              | Complies        |
| AH – Compact Infill Bonus | 1 unit                           | 0                   | 0                    | Complies        |
| Floor Area Ratio Total    | 8.0                              | 26% (5,741 sq. ft.) | 12% (2,807 sq. ft.)  | Complies        |
| Building Coverage         | 40% (10,991 sq. ft.)             | 26% (5,741 sq. ft.) | 38% (8,355 sq. ft.)  | Complies        |
| Impervious Surface        | 60% (13,189.2 sq.                | ≈100% (≈21,982 sq.  |                      | Complies*       |
| Impervious surface        | ft.)                             | ft.)                | 84% (18,477 sq. ft.) |                 |
| Open Space (Mixed use)    | 30% (6,725 sq. ft.) <sup>2</sup> | <5%                 | 16% (3,463 sq. ft.)  | Complies*       |
| Landscape                 | 20% (4,396 sq. ft.)              | <5%                 | 16% (3,505 sq. ft.)  | Complies*       |
| Setback – Front           | Minimum of 25 ft.                | +25 ft.             | +25 ft.              | Complies        |
| Setback – Side            | 15 ft.                           | 0.8 ft.             | 5 ft.                | Variance        |
| Setback – Street Side     | 20 ft.                           | +20 ft.             | 20 ft.               | Complies        |
| Setback – Rear            | Minimum of 25 ft.                | 25 ft.              | 25 ft.               | Complies        |
| Parking:                  |                                  | _                   |                      |                 |
| auto                      | 16                               | 8                   | 24                   | Complies        |
| bicycle                   | 10% (2)                          | 0                   | 18                   | Complies        |

<sup>\*</sup>Improving an existing non-conformity

<sup>2</sup> Per Sec. 108-346

<sup>&</sup>lt;sup>1</sup> According to the Monroe County Property Appraiser's Records

# Sec. 122-62. – Specific criteria for approval:

# (a) Findings.

A conditional use shall be permitted upon a finding by the planning board that the proposed use, application and, if applicable, development plan comply with the criteria specified in this section, including specific conditions established by the planning board and or the city commission during review of the respective application in order to ensure compliance with the comprehensive plan and the land development regulations.

# **(b)** Characteristics of use:

(1) Scale and intensity

#### a. Floor area ratio

FAR for the CL zoning district is 0.8. Existing FAR is 26% with 5,741 square feet of commercial floor area. With the demolition of the warehouse space, the commercial floor area ratio will decrease to 12% with a reduction of 2,807 square feet of existing floor area.

#### b. Traffic generation

| Table 1<br>Trip Generation Summary<br>Dion's Flagler Avenue Mixed-Use - Key West, Florida |          |       |      |         |         |                    |     |       |  |  |  |  |
|---|----------|-------|------|---------|---------|--------------------|-----|-------|--|--|--|--|
|   |          | Daily | AM P | eak Hou | r Trips | PM Peak Hour Trips |     |       |  |  |  |  |
| Land Use  | Size     | Trips | In   | Out     | Total   | In                 | Out | Total |  |  |  |  |
| Existing  |          |       |      |         |         |                    |     |       |  |  |  |  |
| Gas Station w/ C-Store  | 8 FP     | 1,643 | 51   | 49      | 100     | 57                 | 55  | 112   |  |  |  |  |
| Light Industrial  | 1,898 SF | 9     | 2    | 0       | 2       | 0                  | 2   | 2     |  |  |  |  |
| Total (Existing)  |          | 1,652 | 53   | 49      | 102     | 57                 | 57  | 114   |  |  |  |  |
| Proposed  |          |       |      |         |         |                    |     |       |  |  |  |  |
| Gas Station w/ C-Store  | 8 FP     | 1,643 | 51   | 49      | 100     | 57                 | 55  | 112   |  |  |  |  |
| Apartments  | 8 DU     | 59    | 1    | 3       | 4       | 4                  | 2   | 6     |  |  |  |  |
| Total (Proposed)  |          | 1,702 | 52   | 52      | 104     | 61                 | 57  | 118   |  |  |  |  |
| Difference (Proposed - Existing)  |          | 50    | (1)  | 3       | 2       | 4                  | 0   | 4     |  |  |  |  |

Compiled by: KBP Consulting, Inc. (December 2017).

Source: Institute of Transportation Engineers (ITE) Trip Generation Manual (10th Edition).

# c. Enclosed building square footage

Commercial retail: 2,807 sq. ft.

Residential: 5,548 sq. ft.

#### d. Proposed employment

Not applicable. No new employment is proposed. Existing employment for the retail/service station will remain the same.

e. Proposed number and type of service vehicles

Not applicable. No new service vehicles are proposed.

# f. Off-street parking needs

The current parking situation is an existing non-conformity. The proposed reduction in commercial square footage will reduce that requirement from 20 spaces to 10, thereby bringing the property into conformity. Notwithstanding, the new residential use is designed to not only meet, but to exceed the parking requirements.

The parking required for the proposed 3 market rate residential development is 6 auto spaces. The parking requirement for the 5 affordable units is 10 spaces or a bike/scooter substitution at a 2 for 1 ratio. The total bicycle spaces required for the residential portion is 2 spaces. The proposed design includes 13 auto spaces and 10 bicycle/scooter spaces and is broken down as shown below:

| Parking Demand                                   | Existing   |       |          | Proposed   |                  |          |  |
|--|------------|-------|----------|------------|------------------|----------|--|
| Use  | Area/Units | Req'd | Existing | Area/Units | Req'd            | Proposed |  |
| Commercial<br>(1 space / 300 sq.<br>ft.)         | 5,741.0    | 19.1  | 8.0      | 2,807.0    | 9.4              | 11.0     |  |
| Residential Market-<br>Rate<br>(2 spaces / Unit) | 0.0        | 0.0   | 0.0      | 3.0        | 6.0              | 6.0      |  |
| Residential<br>Affordable<br>(2 spaces / Unit)   | 0.0        | 0.0   | 0.0      | 5.0        | 6.0 <sup>3</sup> | 7.0      |  |
|  | Total      | 19.1  | 8.0      |            | 21.4             | 24.0     |  |

| 5 : 15:1 /     |          |  |  |  |  |  |  |  |
|----------------|----------|--|--|--|--|--|--|--|
| Required Bike/ |          |  |  |  |  |  |  |  |
| Sco            | oter     |  |  |  |  |  |  |  |
| Req'd Proposed |          |  |  |  |  |  |  |  |
| ived a         | rioposeu |  |  |  |  |  |  |  |
| 2.3            | 8        |  |  |  |  |  |  |  |
| 0.6            | 1        |  |  |  |  |  |  |  |
| 9              | 9        |  |  |  |  |  |  |  |
| 11.9           | 18.0     |  |  |  |  |  |  |  |

#### (2) On- or off-site improvement needs

#### a. Utilities

Concurrency Facilities and Other Utilities or Services are summarized as follows:

Levels of Service – The impacts of the proposed project are generally summarized as follows:

 The LOS analysis concludes that overall trip generation from the site will be expected to increase by approximately 50 trips per weekday and per weekend as part of the proposal.

<sup>&</sup>lt;sup>3</sup> Four auto spaces are being met with 8 bike/scooter spaces pursuant to Sec. 122-1470(a)

- Supply of parking follows and exceeds the demand of the Land Development Regulations Section 108-572 and Section 122-1470.
- Potable water demand for the new residential development and neighborhood retail is estimated to increase from 908.9 to 2,548 gal/day.
- The wastewater flow for the new residential development and neighborhood retail is anticipated to increase from 86.98 to 2,190 gal/day.
- The recyclable waste LOS for the new residential development and neighborhood retail is anticipated to increase from 4.09 to 12.5 lbs/day.
- The solid waste LOS for the new residential development and neighborhood retail is anticipated to increase from 57.83 to 84.21 lbs/day
- The proposed change is not expected to impact Storm water LOS.
- The proposed change is not expected to impact Recreation LOS.
- The team will coordinate with FKAA to ensure the water pressure and flow will be adequate for fire protection for the type of construction proposed.
- No adverse impacts to the quality of receiving waters are anticipated before, during or after construction.
- Changes to the existing storm water management system is depicted on the attached plans.
- b. Public facilities

See concurrency analysis below.

- c. Roadway or signalization improvements
  - NA No roadway or signalization improvements are required or proposed.
- d. Accessory structures or facilities
  - NA No accessory structures or facilities are required or proposed.
- e. Other unique facilities/structures proposed as part of site improvements

  NA No other unique facilities/structures proposed as part of site improvements are required or proposed.
- (3) On-site amenities proposed to enhance site and planned improvements
  - a. Open space
    - Open space will be improved from the existing <5% to 16%.
  - b. Setbacks

All new setbacks are compliant.

#### c. Screening and buffers

Pursuant to Sec. 108-517, this is a formal request for modification to the standards of Ordinance No. 97-10, to allow the development as depicted on the associated development plans. This request is hereby filed with the city planning office.

This request is to modify landscape requirements of Sec. 108 because proposed landscaping, and associated mitigative techniques, are not contrary to the intent of the applicable regulations and a literal enforcement of the standards would be impractical. The property is an existing nonconformity relative to screening, buffers and landscaping. Significant improvements, as depicted on the plans, are proposed to screening, buffers and landscaping.

The specific modification requested is to Sec. 108-413(c) - Requirements along street frontage, Sec. 108-414(b) - Requirements for interior areas and Sec. 108-415(a) & (b) - Perimeter landscape requirements.

The above modification is requested in order to allow:

- 1. Protection, preservation, and enhancement of the integrity of the existing site.
- 2. No significant adverse impacts on the public interest, or on adjacent properties.
- 3. The modification to not be discriminatory, considering similar situations in the general area.
- 4. The creation of an alternative landscape solution which will achieve the purposes of the requirement through clearly superior design.
- 5. The reasonable application of the requirements without effectively depriving the owner and the community of reasonable use of the land for the intended purpose due to its unusual size, shape, and location.
- 6. The effect upon the owner without outweighing valid public purpose in imposing the requirement in this case.
- 7. The reasonable application of the requirements without being technically impractical.
- d. Landscaped berms proposed to mitigate against impacts to adjacent sites Berms are not proposed.
- e. Mitigative techniques for abating smoke, odor, noise, and other noxious impacts.

This project proposes no use which would induce smoke, odor, noise or other noxious impacts.

- f. Landscaped berms proposed to mitigate against impacts to adjacent sites

  All proposed landscaping berms and mitigation are located on landscape
  plan.
- g. Mitigative techniques for abating smoke, odor, noise, and other noxious impacts.

This project proposes no use which would induce smoke, odor, noise or other noxious impacts.

# **(c)** Criteria for conditional use review and approval:

(1) Land use compatibility.

As mentioned above, the project site is located in the Limited Commercial (CL) zoning district. The intent of the Commercial (CL) zoning district is to implement the HC future land use designation; it accommodates residential dwellings as well as business and professional offices. This commercial property is located along the 3200 block of Flagler Avenue, between Riviera Street and Kennedy Drive. This site is at the edge of the Commercial Limited zoning district and immediately adjacent to the Single-Family district. Flagler Avenue is a busy commercial thoroughfare with stretches of residential neighborhoods. This property is sided by offices to the south and a residential community to the north and east. The residential density is limited to 16 dwelling units per acre. This project seeks to meet the needs of residents by providing a total of 4 market-rate units and 4 affordable housing units.

(2) Sufficient site size, adequate site specifications, and infrastructure to accommodate the proposed use.

As mentioned above, the site has sufficient size, adequate specifications, and infrastructure to accommodate the proposed use. Site data table is included. No variances are requested as part of this approval.

(3) Proper use of mitigative techniques.

No adverse impacts to adjacent land uses are anticipated, the community character is a mix of commercial/office space and single-family homes of various sizes, age and architectural style. Community infrastructure will not be burdened by this project.

(4) Hazardous Waste.

The proposed use will not produce any hazardous waste or use hazardous materials in its operation.

(5) Compliance with applicable laws and ordinances.

All applicable permits required from agencies other than the City of Key West will be obtained.

(6) Additional criteria applicable to specific land uses.

Residential Developments (Sec. 108-231):

This development plan satisfies criteria established in Chapter 102; Articles III, IV and V of Chapter 108; Section 108-956; and Article II of Chapter 110 of the Key West City Code in the following manner:

- Chapter 102 This property is not located within the Historic District and is not subject to HARC approvals and process.
- Articles III, IV and V of Chapter 108 As demonstrated by the site plan, trip generation analysis, and the site data calculations, the project complies with the requirements of the Articles.
- Section 108-956 The project team will coordinate with FKAA to ensure access to potable water and a wastewater disposal system.
- Chapter 110 As demonstrated in this application, the proposed development complies with the resource protection requirements of Chapter 110.

# **Article III Site Plan (Sections 108-276 – 289)**

Site Location and Character of Use (Section 108-277):

#### Location:

This commercial property is located along the 3200 block of Flagler Avenue, between Riviera Street and Kennedy Drive. This site is at the edge of the Commercial Limited zoning district and immediately adjacent to the Single-Family district. Flagler Avenue is a busy commercial thoroughfare with stretches of residential neighborhoods. This property is sided by



offices to the south and a residential community to the north and east.

# Legal Description:

Easterly 100 feet of Blk 2 of KW Riviera Shores Subdivision, known as 3228 Flagler Ave and located on the southern side of Flagler, just east of the intersection with Kennedy Dr. in the 'New Town' area of Key West.

#### Flood Zone:

According to the 2005 FEMA Flood Insurance Map, the property is located within the AE8-Zone. This means that the area is approximately 8 ft. above Base Flood Elevation (BFE)

Search result

3228 Flagler Ave., Ker.

Zoom to

Panel
12087 CS3 7K
eff. 2,002 765
if L in Feet 1

and inundated by 1% annual chance flooding. The proposed new development will be

elevated at a height of 11'-4" for the first habitable floor; exceeding the required 1.0 ft. above base flood elevation as required by Sec. 14-38 as well as the BPAS requirement of 1.5 ft. above base flood elevation.

Future Land Use Map Designation ("FLUM"):

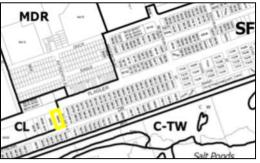
According to the City of Key West 2013 Comprehensive Plan, the property's FLUM designation is General Commercial ("CG").



According to the City of Key West Zoning Map, the property is zoned Limited Commercial ("CL").

"CL)

The limited commercial district (CL) is established to implement comprehensive plan policies for areas designated "CL" on the comprehensive plan future land use map. The CL district shall accommodate limited



commercial land uses with maximum gross floor area not exceeding 5,000 square feet, including total area both under roof and outside sales area, and which shall include shops catering primarily to the following markets:

- (1) Neighborhood residential markets within the immediate vicinity as opposed to citywide or regional markets;
- (2) Specialized markets with customized market demands; or
- (3) Tourist-oriented markets in the immediate vicinity.

In order to manage the impacts of future development on transportation and public facilities, the city shall limit the intensity of development in the CL district to activities generating no more than 100 trips per 1,000 square feet of gross leasable floor area per day. Areas designated for residential and limited commercial development shall not accommodate large scale retail sales and trade activities generally serving a citywide or regional market. Such stores usually differ from limited commercial shops since the former generally require a larger floor area, carry a relatively larger inventory, and require a substantially greater off-street parking area.

Uses which are not accommodated within the limited commercial area include the following: large scale discount stores or supermarkets; department stores; wholesale and warehousing activities; sales, service or repair of motor vehicles, machine

equipment or accessory parts, including tire and battery shops; automotive services centers; and fast food establishments primarily serving in disposable containers and/or providing drive-in or drive-through facilities. In addition, the CL designation shall not accommodate transient residential uses, including motels or hotels and conversions from permanent residential use to transient residential use. However, existing motels within CL designated areas shall be grandfathered as lawful nonconforming uses.

Multiple-family residential dwellings are a permitted use in the CL zoning district.

Location and screening of mechanical equipment, utility hardware and waste storage areas (Section 108-279):

All mechanical equipment and utility hardware will be appropriately screened. All waste storage areas will be screened from adjacent properties.

Front-end loaded refuse container requirements (Sec. 108-280):

No front-end loaded refuse container is proposed.

Roll-off Compactor Container location requirements (Sec. 108-281):

A roll-off container is proposed as part of the operation of the development and located as depicted on site plan.

Utility lines (Section 108-282):

The proposed project will require installation of new utility services. Installation will be coordinated with appropriate utility agency and in accordance with Section 108-282.

Commercial and manufacturing activities conducted in enclosed buildings (Section 108-283):

No new commercial activities are proposed for this development. The existing service/filling station and retail mini mart will remain.

Exterior Lighting (Section 108-284):

All proposed lighting shall be shielded and lighting sources shall be arranged to eliminate glare from roadways and streets and shall direct light away from properties lying outside the district. Shielding of lighting elements shall be accomplished by using directional fixtures or opaque shades.

Signs (Section 108-285):

No new signage is proposed.

Pedestrian sidewalks (Section 108-286):

Sidewalks are proposed as part of this project. None currently exist.

Loading docks (Section 108-287):

No loading docks are required or proposed.

Storage Areas (Section 108-288):

Storage areas are proposed for use of tenants in each unit and will be located at the rear of the principle structure per code section 108-288.

Land Clearing, Excavation, and Fill (Sec 108-289):

There is no land clearing proposed. Tree removal will be reviewed and approved by the urban forester and the Tree Commission as needed.

# Article IV. Traffic Impacts (Sections 108-316 - 319):

All traffic pathways, drives, curb cuts, parking space dimensions,

access & egress patterns, parking space dimensions are all provided on the site plan in accordance with this article.

Coordination with associated utilities will be provided as required.

# Article V. Open Space, Screening, Buffers and Landscaping (Sections 108-346 – 108-352

Pursuant to Sec. 108-517, this is a formal request for modification to the standards of Ordinance No. 97-10, to allow the development as depicted on the associated development plans. This request is hereby filed with the city planning office.

This request is to modify landscape requirements of Sec. 108 because proposed landscaping, and associated mitigative techniques, are not contrary to the intent of the applicable regulations and a literal enforcement of the standards would be impractical. The property is an existing nonconformity relative to open space, screening, buffers and landscaping. Significant improvements, as depicted on the pans, are proposed to open space, screening, buffers and landscaping is proposed.

This request is to waive the below cited landscape requirements of Sec. 108 in compliance with the following:

- 8. Protect and preserve the integrity of the existing site.
- 9. The waiver will not have a significant adverse impact on the public interest, or on adjacent property.
- 10. The waiver or modification is not discriminatory, considering similar situations in the general area.
- 11. The development will provide an alternative landscape solution which will achieve the purposes of the requirement through clearly superior design.
- 12. Strict application of the requirement will effectively deprive the owner and the community of reasonable use of the land for the intended purpose due to its unusual size, shape, and location.
- 13. The effect upon the owner is not outweighed by a valid public purpose in imposing the requirement in this case.
- 14. Strict application of the requirement would be technically impractical.

This application's development plan exhibits harmonious overall design characteristics in compliance with the performance standards stipulated in sections 108-276 through 108-289.

#### **CONCURRENCY ANALYSIS:**

# Concurrency Facilities and Other Utilities or Services (Sec. 108-233):

The City's Comprehensive Plan directs the City to ensure that facilities and services needed to support development are available concurrent with the impacts of new development.

The following specific issues are outlined:

- 1. Roads/Trip Generation
- 2. Potable Water
- 3. Sanitary Sewer
- 4. Solid Waste
- 5. Recyclables
- 6. Drainage

The following concurrency analysis reflects the proposed removal of existing commercial use and replacement with residential use of five units.

# **Policy 2-1.1.1- Transportation**

The maximum predicted potential trip generation of the current land uses is less than the maximum predicted potential trip generation from the proposed land uses.

The LOS analysis concludes that overall trip generation from the site will be expected to increase by approximately 50 trips per day as part of the proposal.

| Table 1<br>Trip Generation Summary<br>Dion's Flagler Avenue Mixed-Use - Key West, Florida |          |       |     |     |       |    |     |         |  |  |  |
|---|----------|-------|-----|-----|-------|----|-----|---------|--|--|--|
| Daily AM Peak Hour Trips PM Peak Hour T   |          |       |     |     |       |    |     | r Trips |  |  |  |
| Land Use  | Size     | Trips | In  | Out | Total | In | Out | Total   |  |  |  |
| Existing  |          |       |     |     |       |    |     |         |  |  |  |
| Gas Station w/ C-Store  | 8 FP     | 1,643 | 51  | 49  | 100   | 57 | 55  | 112     |  |  |  |
| Light Industrial  | 1,898 SF | 9     | 2   | 0   | 2     | 0  | 2   | 2       |  |  |  |
| Total (Existing)  |          | 1,652 | 53  | 49  | 102   | 57 | 57  | 114     |  |  |  |
| Proposed  |          |       |     |     |       |    |     |         |  |  |  |
| Gas Station w/ C-Store  | 8 FP     | 1,643 | 51  | 49  | 100   | 57 | 55  | 112     |  |  |  |
| Apartments  | 8 DU     | 59    | 1   | 3   | 4     | 4  | 2   | 6       |  |  |  |
| Total (Proposed)  |          | 1,702 | 52  | 52  | 104   | 61 | 57  | 118     |  |  |  |
| Difference (Proposed - Existing)  |          | 50    | (1) | 3   | 2     | 4  | 0   | 4       |  |  |  |

Compiled by: KBP Consulting, Inc. (December 2017).

Source: Institute of Transportation Engineers (ITE) Trip Generation Manual (10th Edition).

Notwithstanding the proposed trip generation, Policy 2-1.1.3: Dense Urban Land Area effectively eliminates the transportation concurrency requirement in favor of a

prioritization of safety and function of existing roads and multi-modal transportation improvements (i.e. transit, air, boat, bicycles, pedestrianism, mixed-use development)

**Policy 2-1.1.3: Dense Urban Land Area.** The City of Key West is a substantially developed dense urban land area and is thereby exempted from transportation concurrency requirements for roadways. The City recognizes that its development characteristics make substantive expansion of capacity of the roadway system prohibitive. The City will therefore prioritize improving the safety and function of existing roads and multi-modal transportation improvements (i.e. transit, air, boat, bicycles, pedestrianism, mixed-use development) as its primary strategies for addressing current and projected transportation needs.

# Policy 4-1.1.2.C – Potable Water

Based on the City of Key West adopted level of service the potable water demand is anticipated to increase at the end of this single-phase development plan (pursuant to Policy 4-1.1.2.C, the potable water LOS for residential and nonresidential development is 100 gal/capita/day)

The potable water flow is anticipated to be **2,548 gal/day** 

Summary Response: The proposed redevelopment will increase the expected impact from the existing use of the property by approximately 1,639.1 gallons per day; however, it is not expected that the proposal will result in excess capacity on this public facility.

|             | Resid            | ential                             | Co              | Total   |           |
|-------------|------------------|------------------------------------|-----------------|---|-----------|
| Designation | LOS              | Daily<br>Capacity <sup>4</sup>     | LOS             | Daily Capacity  |           |
| Proposed    | 100 g/capita/day | 21.04 capita x<br>100g = 2,104 gal | 100g/capita/day | 2,807/ 1000*1.5833 <sup>5</sup> =4.44<br>x 100g = 444 gal   | 2,548 gal |
| Existing    | 100 g/capita/day | 0 capita x 100g =<br>0 gal         | 100g/capita/day | 5,741/ 1000*1.5833 <sup>6</sup> =9.08<br>x 100q = 908.9 qal | 908.9 gal |

The Aqueduct Authority has the capacity to supply adequate service to this property, as demonstrated below.

Potable water to the City of Key West is provided by the Florida Keys Aqueduct Authority (FKAA). The FKAA has the capacity to provide 23 million gallons per day to Monroe County as a result of: The South Florida Water Management District's issuance of Water Use Permit #13-0005, which allocates 17 million gallons per day in the dry season; 17.79 million gallons per day which can be withdrawn from the Biscayne Aquifer; and six million gallons per day provided by a reverse osmosis treatment plant in Florida City. As documented above, the City is meeting its Level of Service Standard for Potable Water. The City projects a slight permanent population decrease, and only a slight increase in its functional population and non-residential development during short and long-range planning periods, so the current capacity should remain adequate. Ongoing capital improvements will be necessary to maintain and improve standards and service delivery.

<sup>&</sup>lt;sup>4</sup> For the purposes of LOS, "capita" was calculated as *proposed units x persons / household* using the 2009-2013 US Census Data - 2.63 persons per household

<sup>&</sup>lt;sup>5</sup> Planners Estimating Guide, p. 137: Table 11-1-Basic Impact Coefficients 1.5833 persons per 1,000 sf of Neighborhood retail

<sup>&</sup>lt;sup>6</sup> Planners Estimating Guide, p. 137: Table 11-1-Basic Impact Coefficients 1.5833 persons per 1,000 sf of Neighborhood retail

# Policy 4-1.1.2.A- Sanitary Sewage

Based on the City of Key West adopted level of service the sanitary sewer demand is anticipated to increase at the end of this single-phase development plan (pursuant to Policy 4-1.1.2.A, the sanitary sewer LOS for nonresidential development is 660 gal/acre/day) and the sanitary sewer LOS for residential development is 100 gal/capita/day).

The sanitary sewer flow is anticipated to be **2,190 gal/day** 

Summary Response: The proposed redevelopment will increase the expected impact from the existing use of the property by 2,104 gallons per day; however, it is not expected that the proposal will result in excess capacity on this public facility.

|             | Res                 | sidential                          | Comr                | Total                               |           |
|-------------|---------------------|------------------------------------|---------------------|-------------------------------------|-----------|
| Designation | LOS                 | Daily Capacity <sup>7</sup>        | Rate                | Daily<br>Capacity                   |           |
| Proposed    | 100<br>g/capita/day | 21.04 capita x 100g<br>= 2,104 gal | 660<br>gal/acre/day | 0.13 acres x 660<br>gal = 86.98 gal | 2,190 gal |
| Existing    | 100<br>g/capita/day | 0 capita x 100g = 0<br>gal         | 660<br>gal/acre/day | 0.13 acres x 660<br>gal = 86.98 gal | 86.98 gal |

The City contracts out the operation of the Richard A. Heyman Environmental Pollution Control Facility, its wastewater treatment plant (Plant), and the associated collection system to Operations Management International, Inc. (OMI). The Plant currently has the capacity to treat 10 million gallons per day, exceeding the capacity required to achieve the existing Level of Service Standard by approximately seven million gallons per day. Actual daily flow is 4.5 million gallons per day. This is a reduction from eight (8) million gallons per day due to a 67 million dollars capital improvement to the City's wastewater treatment during the past short term planning period, including \$56 million for collection system rehabilitation.

As documented above, the City is exceeding its Level of Service Standard for Wastewater. The City projects a slight permanent population decrease, and only a slight increase in its functional population and non-residential development, during the short and long-range planning periods, so the current capacity should remain adequate. Ongoing capital improvements and continuing conservation efforts will continue to maintain and improve service delivery.<sup>8</sup>

# Policy 4-1.1.2.D- Solid Waste

Based on the City of Key West adopted level of service the solid waste demand is anticipated to increase at the end of this single-phase development plan (pursuant to Policy 4-1.1.2.D, the solid waste LOS for nonresidential development is 6.37 lbs/capita/day) and the solid waste LOS for residential development is 2.66 lbs/capita/day).

 $<sup>^{7}</sup>$  For the purposes of LOS, "capita" was calculated as *proposed units x persons / household* using the 2009-2013 US Census Data - 2.63 persons per household

<sup>&</sup>lt;sup>8</sup> City of Key West Comprehensive Plan Data and Analysis, Pg. A-16

The solid waste impact is anticipated to be **84.21 lbs/day** 

Summary Response: The proposed redevelopment will increase the expected impact from the existing use of the property by <u>26.38 pounds per day</u>; however, it is not expected that the proposal will result in excess capacity on this public facility.

| Decignation | Resi                | dential                                |                     | Commercial                                      |           |  |
|-------------|---------------------|--|---------------------|---|-----------|--|
| Designation | LOS Daily Capacity  |  | LOS                 | Daily Capacity <sup>10</sup>                    |           |  |
| Proposed    | 2.66 lbs/capita/day | 21.04 capita x 2.66<br>lbs = 55.96 lbs | 6.37 lbs/capita/day | 2,807/1000*1.5833=4.44 x 6.37lbs=<br>28.31      | 84.21 lbs |  |
| Existing    | 2.66 lbs/capita/day | 0 capita x 2.66 lbs = 0 lbs            | 6.37 lbs/capita/day | 5,741/ 1000*1.5833=9.08 x 6.37lbs=<br>57.83 lbs | 57.83 lbs |  |

The City currently contracts with Waste Management of Florida, Inc. to collect, transfer and dispose of solid waste and residential recyclables. Commercial recyclables and other non-franchised collection services such as construction and demolition debris and yard waste are available on the open market to all licensed haulers. The City owns and operates a solid waste transfer station on Rockland Key that received 45,402.10 tons of solid waste for disposal and 3,607 tons of recyclables in 2009/10. Waste Management disposes of the solid waste collected in Monroe County, including the City of Key West, at its Central Sanitary Landfill in Broward County. In 2009 Waste Management Inc. reported a reserve capacity of 17 years at this facility. There is therefore an estimated reserve capacity of 15 years as of the date of this report.

As documented above, the City is meeting its Level of Service Standard for solid waste. The City projects a slight permanent population decrease, and only a slight increase in its functional population and non-residential development, during the short and long-range planning periods, and the current capacity should remain adequate. Ongoing capital improvements will be necessary to improve standards and service delivery.<sup>11</sup>

### Policy 4-1.1.2. D- Recyclable Waste Generation Level of Service

Based on the City of Key West adopted level of service the recyclable waste demand is anticipated to increase at the end of this single-phase development plan (pursuant to Policy 4-1.1.2. D, the recyclable waste LOS for nonresidential development is 0.25 lbs/capita/day) and the recyclable waste LOS for residential development is 0.50 lbs/capita/day).

The recyclable waste impact is anticipated to be 12.5 lbs/day

Summary Response: The proposed redevelopment will increase the expected impact from the existing use of the property by 8.41 pounds per day. The team will coordinate with waste management services to provide an adequately sized waste & recycling container.

<sup>&</sup>lt;sup>9</sup> For the purposes of LOS, "capita" was calculated as *proposed units x persons / household* using the 2009-2013 US Census Data - 2.63 persons per household

<sup>10</sup> Planners Estimating Guide, p. 137: Table 11-1-Basic Impact Coefficients 1.5833 persons per 1,000 sf of Neighborhood Retail

<sup>&</sup>lt;sup>11</sup> City of Key West Comprehensive Plan Data and Analysis, Pg. A-17

|             |                | Residential                     |                | Commercial                               | Total |
|-------------|----------------|---------------------------------|----------------|--|-------|
| Designation | LOS            | Daily<br>Capacity <sup>12</sup> | LOS            | Daily Capacity <sup>13</sup>             |       |
| Proposed    | 0.5            | 21.04  capita x                 | 0.25           | 2,807/1000*2.8536 <sup>14</sup> = 8.01 x | 12.5  |
|             | lbs/capita/day | 0.5  lbs = 10.5  lbs            | lbs/capita/day | 0.25lbs= 2.0 lbs                         | lbs   |
| Existing    | 0.5            | 0 capita x 0.5 lbs              | 0.25           | 5,741/1000*2.8536 <sup>15</sup> =16.38 x | 4.09  |
|             | lbs/capita/day | = 0 lbs                         | lbs/capita/day | 0.25lbs= 4.09 lbs                        | lbs   |

# Policy 4-1.1.2. E- Drainage Facilities Level of Service

The project is exempt from storm water management permitting requirements in accordance with Section 108-716(3), "Any maintenance, alteration, renewal, repair, use or improvement of an existing structure or the construction of any structure or modification thereto which does not create impervious surface exceeding 500 square feet. This shall not exempt the applicant from retaining the first one inch of rainfall on site as required by F.A.C. 17-25".

#### Existing Level of Service Standard

- 1. Post development runoff shall not exceed the pre-development runoff rate for a 25-year storm event, up to and including an event with a 24-hour duration.
- 2. Storm water treatment and disposal facilities shall be designed to meet the design and performance standards established in Chapter 62-25 Section 25.025, Florida Administrative Code, with treatment of the runoff from the first one inch of rainfall on-site to meet the water quality standards required by Chapter 62-302, Florida Administrative Code. Storm water facilities which directly discharge into "Outstanding Florida Waters" (OFW) shall provide an additional treatment pursuant to Section 62-25.025 (9), Florida Administrative Code.
- Storm water facilities must be designed so as to not degrade the receiving water body below the minimum conditions necessary to assure the suitability of water for the designated use of its classification as established in Chapter 62-302 Florida Administrative Code.

<sup>&</sup>lt;sup>12</sup> For the purposes of LOS, "capita" was calculated as *proposed units x persons / household* using the 2009-2013 US Census Data - 2.63 persons per household

<sup>&</sup>lt;sup>13</sup> Adopted LOS 0.5/Adopted LOS 0.25= 2.00 multiplier; 4.03\*2.00=8.06

<sup>&</sup>lt;sup>14</sup> Planners Estimating Guide, p. 137: Table 11-1-Basic Impact Coefficients 2.8536 persons per 1,000 sf of General Office

<sup>&</sup>lt;sup>15</sup> Planners Estimating Guide, p. 137: Table 11-1-Basic Impact Coefficients 2.8536 persons per 1,000 sf of General Office Retail

# KBP CONSULTING, INC.

December 16, 2017

Mr. Owen Trepanier President Trepanier & Associates, Inc. 1421 First Street, P.O. Box 2155 Key West, Florida 33045-2155

Re:

Dion's Flagler Avenue Mixed-Use – Key West, Florida

**Traffic Statement** 

Dear Owen:

There is an existing gas station with convenience store and a light industrial building located in the southwest quadrant at the intersection of Flagler Avenue and Riviera Street in Key West, Monroe County, Florida. More specifically, the subject site is located at 3228 Flagler Avenue. The existing development consists of a gas station with eight (8) fueling positions and approximately 4,705 square feet of building area of which approximately 2,807 square feet is utilized for the convenience store. The remainder of the existing building area (approximately 1,898 square feet) is utilized for light industrial purposes. Vehicular access to the site is provided on Flagler Avenue, Riviera Street, and Riviera Drive.

The light industrial portion of the site is proposed to be demolished and redeveloped with eight (8) residential apartment dwelling units. Access to the residential portion of the site will be provided by one (1) full access driveway on Riviera Street. Vehicular access to the gas station and convenience store will remain unchanged. A preliminary site plan is presented in Attachment A to this memorandum. The purpose of this traffic statement is to document the trip generation characteristics associated with the existing and proposed development and to document the AM and PM peak hour driveway volumes.

#### **Trip Generation Analysis**

The trip generation for this project was determined utilizing the trip generation rates and equations contained in the Institute of Transportation Engineer's (ITE) *Trip Generation Manual* (10<sup>th</sup> Edition). According to the subject ITE manual, the most appropriate land use categories for the subject land uses are Land Use #945 – Gasoline / Service Station with Convenience Market, Land Use #110 – General Light Industrial, and Land Use #220 – Multi-Family Housing (Low-Rise). The trip generation rates and equations used to determine the vehicle trips associated with this analysis are presented below.

#### Gasoline / Service Station with Convenience Market - ITE Land Use #945

Weekday: T = 205.36 (X)where T = number of trips and X = number of vehicle fueling positions

 $\Box$  AM Peak Hour: T = 12.47 (X) (51% in / 49% out)

 $\Box$  PM Peak Hour: T = 13.99 (X) (51% in / 49% out)

8400 North University Drive, Suite 309, Tamarac, Florida 33321 Tel: (954) 560-7103 Fax: (954) 582-0989

# KBP CONSULTING, INC.

#### **General Light Industrial – ITE Land Use #110**

Weekday: T = 4.96 (X)where T = number of trips and X = 1,000 square feet of gross floor area

 $\Box$  AM Peak Hour: Ln(T) = 0.74 Ln(X) + 0.39 (88% in / 12% out)

 $\square$  PM Peak Hour: Ln(T) = 0.69 Ln(X) + 0.43 (13% in / 87% out)

#### Multi-Family Housing (Low-Rise) - ITE Land Use #220

□ Weekday: T = 7.32 (X)where T = number of trips and X = number of dwelling units

 $\square$  AM Peak Hour: Ln(T) = 0.95 Ln(X) – 0.51 (23% in / 77% out)

 $\square$  PM Peak Hour: Ln(T) = 0.89 Ln(X) - 0.02 (63% in / 37% out)

Table 1 below summarizes the trip generation characteristics associated with the existing and proposed development on the Dion's Flagler Avenue Mixed-Use site in the City of Key West, Florida.

| Table 1   |          |       |     |     |       |    |     |         |  |  |  |
|---|----------|-------|-----|-----|-------|----|-----|---------|--|--|--|
| Trip Generation Summary                             |          |       |     |     |       |    |     |         |  |  |  |
| Dion's Flagler Avenue Mixed-Use - Key West, Florida |          |       |     |     |       |    |     |         |  |  |  |
| Daily AM Peak Hour Trips PM Peak Hour Trips         |          |       |     |     |       |    |     | r Trips |  |  |  |
| Land Use  | Size     | Trips | In  | Out | Total | In | Out | Total   |  |  |  |
| Existing  |          |       |     |     |       |    |     |         |  |  |  |
| Gas Station w/ C-Store                              | 8 FP     | 1,643 | 51  | 49  | 100   | 57 | 55  | 112     |  |  |  |
| Light Industrial                                    | 1,898 SF | 9     | 2   | 0   | 2     | 0  | 2   | 2       |  |  |  |
| Total (Existing)                                    |          | 1,652 | 53  | 49  | 102   | 57 | 57  | 114     |  |  |  |
| Proposed  |          |       |     |     |       |    |     |         |  |  |  |
| Gas Station w/ C-Store                              | 8 FP     | 1,643 | 51  | 49  | 100   | 57 | 55  | 112     |  |  |  |
| Apartments  | 8 DU     | 59    | 1   | 3   | 4     | 4  | 2   | 6       |  |  |  |
| Total (Proposed)                                    |          | 1,702 | 52  | 52  | 104   | 61 | 57  | 118     |  |  |  |
| Difference (Proposed - Existing)                    |          | 50    | (1) | 3   | 2     | 4  | 0   | 4       |  |  |  |

Compiled by: KBP Consulting, Inc. (December 2017).

Source: Institute of Transportation Engineers (ITE) Trip Generation Manual (10th Edition).

As indicated above, the proposed development scenario (i.e. gas station with convenience store and residential apartments) at the subject site is expected to generate 1,702 daily vehicle trips, 104 AM peak hour vehicle trips, and 118 PM peak hour vehicle trips. When compared with the existing development on this site (i.e. gas station with convenience store and light industrial space), this represents a minimal increase of 50 daily vehicle trips, a nominal increase of two (2) AM peak hour vehicle trips, and a nominal increase of four (4) PM peak hour vehicle trips. The resulting driveway volumes for the residential component of this project are presented in Attachment B to this memorandum. (The driveway volumes associated with the gas station and convenience store will remain unchanged.)

# **KBP** CONSULTING, INC.

#### **Conclusions**

2 200

In summary, the foregoing trip generation analysis indicates that the proposed residential use on the Dion's Flagler Avenue Mixed-Use site will have little to no impact on the trip generation characteristics of the site. There will be a minimal increase (+50) in daily vehicle trips, a slight increase (+2) in AM peak hour vehicle trips, and a slight increase (+4) in PM peak hour vehicle trips.

If you have any questions or require additional information, please do not hesitate to contact me.

Sincerely,

KBP CONSULTING, INC.

Karl B. Peterson, P.E.

Florida Registration Number 49897 Engineering Business Number 29939



September 24, 2015

Dion Oil Company, LLC P.O. Box 1209 Key West, Florida 33041

and

Spectrum Capital Group

Subject:

Phase I Environmental Site Assessment Recommendations

Dion's Quik Mart #5

Parcel ID No. 00069040-000000 FDEP Facility ID No. 8511705 Located at 3228 Flagler Avenue Key West, Monroe County, Florida LandScience Project No. 2156700F

Dear Ladies and Gentlemen,

LandScience is pleased to submit the attached recommendations letter for the above referenced property (herein referred to as the subject property).

#### **Findings**

#### On-Site Environmental Concerns

Information obtained during this assessment indicated that the southern portion of the subject property building was previously occupied by Gallo Automotive from at least the late 1990s through November 2005, which had previously conducted automotive repair and maintenance activities and stored various petroleum and solvent products, and associated hazardous substances and wastes.

Information obtained from the Florida Department of Environmental Protection (FDEP) indicated that Gallo Automotive operated as a paint and body shop and was registered with the FDEP as a Conditionally Exempt Small Quantity Generator of hazardous waste under Facility ID No. FLR000102392. Review of an FDEP Hazardous Waste On-Site Compliance Inspection Report, dated September 30, 2003, indicated that evidence of discharges of used oil was noted on the concrete flooring surrounding the waste collection area, and it was requested that clay absorbent be utilized to collect the discharges. The inspection report also noted that the

drums utilized to store hazardous wastes should be kept closed. Additional information pertaining to Gallo Automotive was not available for our review. However, according to Ms. Simons of Dion Oil Company, the facility ceased conducting automotive repair activities at the subject property in November 2005.

It has been our experience that automotive repair activities and the storage and use of solvents and petroleumbased products, as well as the hazardous waste generated by such activities, have the potential to impact the soil and/or groundwater quality of the subject property. Therefore, the historical use of the subject property as an automotive repair and maintenance facility represents a REC in connection with the subject property.

In addition, the subject property operates as a retail fuel station which maintains several USTs of petroleum products, which represents a REC in connection with the subject property.

Two (2) 10,000-gallon USTs of unleaded gasoline fuel and one (1) 5,000-gallon UST of diesel fuel are situated underneath a UST pad located on the north-central portion of the subject property. These active USTs were installed at the subject property in March 2006, replacing prior UST systems installed in a similar location in 1993 and 1981. The USTs are registered with the FDEP under Facility ID No. 8511705.

These active USTs are constructed of double wall fiberglass-clad steel and are equipped with overfill/overspill protection consisting of spill containment buckets, flow shut-off, ball check valves, and level gauges with high-level alarms. The product lines are constructed of double wall fiberglass with a pressurized piping system and the dispensers are equipped with liners. The release detection system consists of an automatic tank gauging system, electronic line leak detectors with flow shut off valves, and continuous electronic sensing equipment. Based on this information, it appears that these USTs are compliant with Florida Administrative Code (F.A.C.) requirements mandating double-walled tanks after December 31, 2009.

According to regulatory documents obtained from the FDEP, the facility maintained a Storage Tank System Third Party Liability and Cleanup Policy through American Safety Indemnity Co., which expired on January 24, 2015. However, according to Dion Oil Company, the Storage Tank System Third Party Liability and

2

Cleanup Policy is currently up to date.

Based on our review of the most recent inspection available from the FDEP, conducted on January 29, 2014, annual inline leak detector and annual operability tests were conducted and successfully passed on March 26, 2013 and were next due by March 26, 2014. However, according to Dion Oil Company, the annual inline leak detector and annual operability tests are currently up to date. In addition, a tank tightness test was conducted and successfully passed on April 3, 2012 and will be due again by April 3, 2017.

Based upon our review of the most recent FDEP Storage Tank Facility Annual Compliance Site Inspection Report, dated January 29, 2014, the UST system located at the subject property was minor out of compliance at the time of the inspection. The inspection report noted the following violation: the release detection records were not available at the time of the inspection.

Information contained within the regulatory file indicated that Discharge Reporting Forms (DRFs) were filed with the FDEP on December 2, 1993, January 11, 2006, and November 23, 2010. The December 1993 DRF was submitted in response to evidence of contamination detected during tank removal activities. At the time of the discharge, the site was insured under the Florida Petroleum Liability Insurance Program (FPLIPA). In FDEP correspondence dated May 2, 2006, it was determined the contamination from the 6,000-gallon UST removed on December 2, 1993 was eligible for state-funded remediation assistance under the Florida Petroleum Liability and Restoration Insurance Program (FPLRIP)<sup>1</sup>. The January 2006 DRF was submitted in response to soil and groundwater contamination resulting from the puncture of the steel wall of a tank noticed during the removal of the USTs and associated dispensing system. The November 2010 DRF was submitted in response to soil and groundwater contamination discovered after groundwater entered a tank when a contractor was working on a STP motor and the tank adaptor to the sump snapped.

<sup>&</sup>lt;sup>1</sup> FPLRIP - The State of Florida will contribute between \$ 300,000 and \$ 1,000,000.00 toward cleanup expenses for eligible facilities with documented claims of petroleum hydrocarbon contamination prior to December 31, 1998. The State of Florida will not contribute to the cleanup expenses for facilities with claims of petroleum hydrocarbon contamination after January 1, 1999.

Subsequent to tank removal activities conducted in January 2006, a Tank Closure Assessment Report (TCAR) and Source Removal Report (SRR), dated March 2006, was prepared for the subject property by Handex Consulting and REmediation Services - SE, LLC (HCR). Review of the TCAR/SRR indicated the following: 1) on January 10 through January 14, 2006 HCR personnel observed the removal of three (3) 8,000-gallon USTs, associated product piping, and fuel dispensers; 2) organic vapor analyzer (OVA) soil field screening readings were obtained with higher than acceptable results and subsequently source removal activities commenced; 2) an estimated 2,200 tons of impacted soil and approximately 42,400 gallons of petroleum contact water were removed from the site and transported off-site for proper disposal; and 3) laboratory analysis of groundwater samples collected from a temporary monitoring well installed in the center of the former excavation area indicated concentrations of dissolved hydrocarbons which exceeded the applicable Groundwater Cleanup Target Levels (GCTLs) and Natural Attenuation Default Source Concentrations (NADSCs).

On August 21, 2007, a Site Assessment Report (SAR) was prepared for the subject property by HCR to address evidence of petroleum hydrocarbon contamination detected by a Monroe County Health Department (MCHD) inspector. Review of the SAR indicated the following: 1) laboratory analytical results of groundwater samples collected from four (4) on-site monitoring wells indicated concentrations of methyltert-butyl-ether (MTBE) above the applicable GCTLs and/or NADSCs; 2) the 2,200 tons of contaminated soil removed during the January 2006 tank closure removed the vast majority of the source material, however it was apparent that a small amount of hydrocarbon-impacted material remained; and 3) based upon the results of the assessment, HCR recommended that Natural Attenuation Monitoring (NAM) commence at the site.

On January 25, 2011, HCR prepared a Limited Closure Assessment Report (LCAR) for the subject property. Review of the LCAR indicated the following: 1) soil field screening results ranged from a net Toxic Vapor Analyzer (TVA) reading of 17 parts per million (ppm) to 424 ppm; 2) laboratory analysis of the soil sample from the highest TVA reading indicated a concentration of benzene which exceeded the Table II Leachability Soil Cleanup Target Levels (SCTLs); and 3) since the facility was eligible for state funded remediation

4

assistance due to a prior discharge, HCR recommended that a Site Rehabilitation Funding Allocation Agreement (SRFAA) be entered into with the FDEP.

Therefore, on April 6, 2012, a SRFAA was executed between Dion Commercial Properties LLC and the FDEP. Under the SRFAA, Dion Commercial Properties is required to fund 50% of the site rehabilitation.

In addition, a discharge of one (1) gallon of diesel fuel was reported at the subject property on July 10, 2000. Review of the FDEP Emergency Response Incident Report indicated that the discharge occurred on an impervious surface and absorbent was used to remedy the discharge. According to Ms. Amanda Hartsfield of the FDEP, the Office of Emergency Response considers this case to be closed.

According to information obtained from the FDEP and the Monroe County Department of Health (DOH), no records were on file indicating that another release of hazardous substances or petroleum products had occurred at the facility which required further assessment or remediation.

It is our understanding that when funds become available, assessment and/or remediation activities will continue to be the responsibility of the FDEP and Dion Commercial Properties LLC under the SRFAA. As of May 10, 2013, the subject property was issued a priority score of nine (9)<sup>2</sup>. Currently, assessment and/or remediation activities are being conducted by the state on facilities with a ranking of thirty (30) or higher, therefore assessment and/or remediation activities are not currently being conducted at the subject property.

#### Off-Site Environmental Concerns

During our assessment, three (3) facilities were identified as possible off-site facilities which could impact the environmental condition of the subject property. However, based on the hydrologic setting of the area, other available information obtained from the environmental database search report, and from the local regulatory files, and/or the location (distance and direction) relative to the subject property, it appeared unlikely that soil and/or groundwater quality at the subject property had been negatively impacted by these

The Site Priority Ranking Rule, Chapter 62-771, Florida Administrative Code, establishes a scoring system the FDEP uses to assign priority scores to petroleum contaminated sites. The scoring system is based upon the potential threat to public health, safety, welfare, drinking water supplies, and the environment. Each site eligible for cleanup funding assistance is scored according to this system.

2156700F, September 2015 Phase I ESA Dion's Quik Mart # 5 (Parcel ID No. 00069040-000000)

Located at 3228 Flagler Avenue Key West, Monroe County, Florida

facilities. As a result, the environmental risk of these properties impacting the soil and/or groundwater of the subject property at levels which would require remediation is low.

#### Recommendations

Based on information obtained during this Phase I ESA, we recommend no further assessment at this time of the subject property with regards to RECs, HRECs, CRECs, PECs, BERs, or VECs. Furthermore, we recommend no further assessment at this time of the subject property with regards to off-site environmental conditions which may impact the subject property.

LandScience appreciates the opportunity to provide our services and we look forward to assisting you on this and other projects. If you have any questions regarding the information presented above, please contact us at (305) 893-4955.

Yours Very Truly,

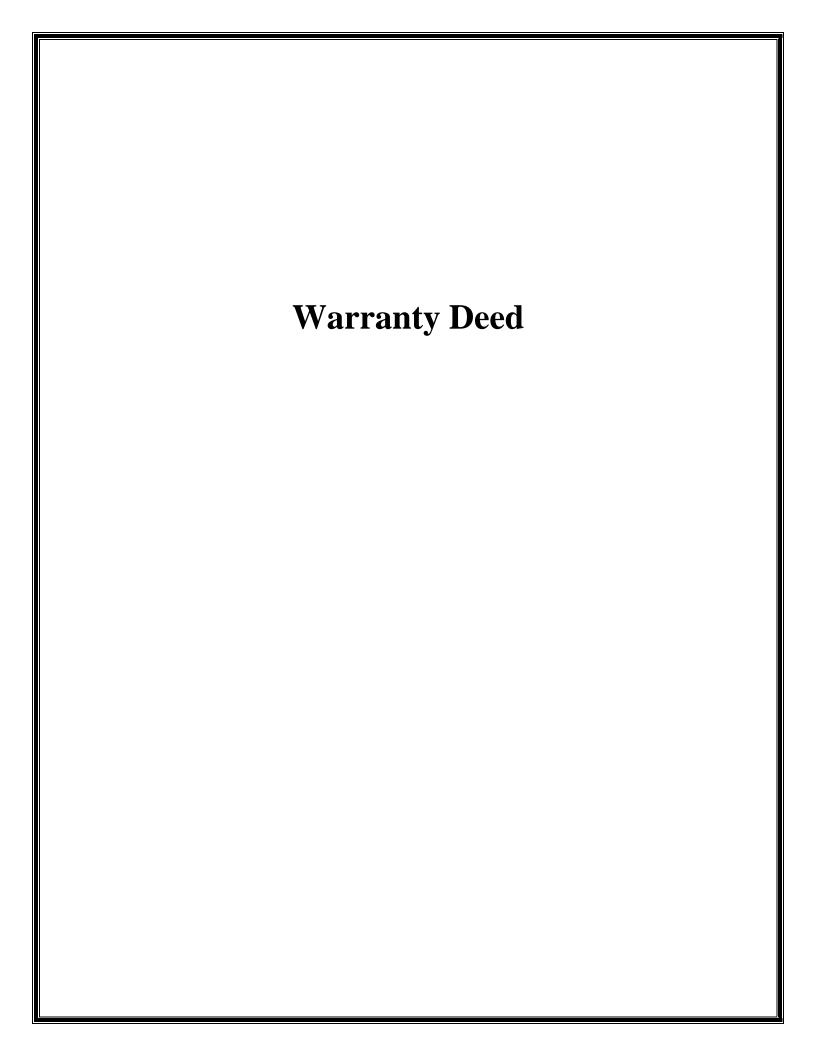
LandScience, Inc.

Waln Meland

Valerie Mebane Project Manager

Mauricio Pages

Senior Project Geologist



This Instrument prepared by & return to

Name:

Frances C. Lowe, Esq.

Guilday, Schwartz, Simpson, West, Hatch & Lowe, P.A.

Address:

68 A Feli Way

Crawfordville, Florida 32327

02/11/2015 11:08AM DEED DOC STAMP CL: Krys \$145,250.00

NOTE TO RECORDER: A DUPLICATE COUNTERPART OF THIS GENERAL WARRANTY DEED IS BEING RECORDED IN MIAMI-DADE COUNTY, FLORIDA. ALL DOCUMENTARY STAMP TAXES DUE IN CONNECTION WITH THE SALE OF REAL PROPERTY HEREIN ARE BEING PAID WITH THIS MONROE COUNTY RECORDATION.

#### GENERAL WARRANTY DEED

Doc# 2063429 Bk# 2781 Pg# 1779

#### Parties and Addresses

1.01. This General Warranty Deed (this "Deed") is made by and between Dion Commercial Properties, LLC, a Florida limited liability company, (the "Grantor"), whose principle business address is 638 United Street, Key West, Florida 33040, and LAND 10031, LLC as to a 11.077% interest, LAND 2708, LLC as to a 8.451% interest, LAND 113, LLC as to a 13.353% interest, LAND 1701, LLC as to a 11.077% interest, LAND 8601, LLC as to a 8.226% interest, LAND 7009, LLC as to a 9.644% interest, LAND 2421, LLC as to a 9.611% interest, LAND 4027, LLC as to a 13.410% interest, and LAND 8351, LLC as to a 15.151% interest, in Common among all of the aforelisted LLC's, all Virginia limited liability companies qualified to do business in Florida, (collectively the "Grantees"), whose principal business address is 4900 West Hundred Road, Chester, Virginia 23831.

#### **Granting Clause**

2.01. Grantor grants and conveys ownership of the property described below to Grantees, along with all of its rights and appurtenances, including any right, title, and interest of Grantor in adjacent streets, alleys, and rights-of-way.

#### Description of Property

- 3.01. The property consists of all the parcels of land and other structures on the land in the Counties of Miami-Dade and Monroe, of the State of Florida; (the "Property").
- 3.02. The legal description of the Property is described on Exhibit A attached to and incorporated herein.

#### Covenants by Grantor

- 5.01. Grantor makes the following covenants with Grantee:
  - (1) That Grantor is lawfully seized of the Property described in this Deed.
  - (2) That Grantor has the right to convey the Property described in this Deed to Grantee.
  - (3) That the Property is free from all former mortgages, judgments, executions, and all other encumbrances.
  - (4) That Grantor will warrant generally the Property conveyed by this Deed, so that Grantees will remain in peaceful ownership of the Property.
  - (5) That Grantees shall have quiet possession of the Property, and Grantees will not be disturbed in possession of or removed from the Property by persons who have claims against the Property.
  - (6) That Grantor will execute any further assurances as may be reasonably required by Grantees, to correct any defect in the title.

#### **Exceptions, Reservations, and Restrictions**

6.01. The conveyance of this Property is made subject to the exceptions, reservations and restrictions listed and outlined on Exhibit B attached hereto and incorporated herein.

### Parties Bound by This Deed

7.01. The covenants made in this Deed are legally binding on Grantor and all who lawfully succeed to Grantor's rights and responsibilities, including Grantor's heirs, personal representatives, successors in interest, and assigns. These covenants may be enforced by Grantees and all future owners of the Property, including Grantees' heirs, personal representatives, successors in interest, and assigns.

IN WITNESS WHEREOF, Grantor has signed and sealed this General Warranty Deed on DION COMMERCIAL PROPERTIES, LLC, a Florida limited liability company By: Dion Partnership, Ltd., as Managing Member of Dion Commercial Properties, LLC Frances C. Lowe By: Larry Dion Corporation, as General Partner of DionPartnership Ltd. By: SUZANNE D. BANKS, as President STATE OF FLORIDA COUNTY OF MONKOE The foregoing instrument was acknowledged before me this  $8^*$  day of February, 2016, by SUZANNE D. BANKS, President of Larry Dion Corporation, General Partner of Dion Partnership, Ltd., managing member of Dion Commercial Properties, LLC, a Florida limited liability company, who is as identification. personally known to me or has produced LANI E. MUSGROVE Commission # FF 089665 Expires June 4, 2018
Bonded Thru Taby Fain Insurance My Commission Expires:

#### Doc# 2063429 Bk# 2781 Pg# 1781

# EXHIBIT A LEGAL DESCRIPTION

The land referred to herein below is situated in the County of Miami-Dade, State of Florida, and is described as follows:

### 434 SW 1st Avenue, Homestead, Florida (Parcel ID: 10-7813-005-0020)

Lot 3, Brown's Re-Subdivision, according to the Map or Plat thereof as recorded in Plat Book 6, Page 60, of the Public Records of Miami-Dade County, Florida.

### 1500 North Krome Avenue, Homestead, Florida (Parcel ID: 10-7812-006-0011)

The East 145.00 feet of the South 250.00 feet of Block 1, of DOWNER PALMS DIVISION NO. 2, according to the Plat thereof, as recorded in Plat Book 14 at Page 28, of the Public Records of Miami-Dade County, Florida, being more particularly described as follows:

Beginning at the intersection of the South line of said Block 1 with a line that is 145.00 feet West of and parallel with the East line of said Block 1; thence run N90°00'00"E along the South line of said Block 1 for 119.91 feet to a point of curve; thence run Northeasterly along a circular curve concave to the Northwest having for its elements a radius of 25.00 feet and a central angle of 90°12'00" for an arc distance of 39.36 feet to a point of tangency with the East line of said Block 1; thence run N00°12'00"W along the East line of said Block 1 for 124.91 feet to a point; thence run N90°00'00"W for 145.00 feet to a point; thence run S00°12'00"E for 150.00 feet to the Point of Beginning.

# 16 North Krome Avenue, Florida City, Florida (Parcel IDs: 16-7824-000-0670; 16-7824-000-0761; 16-7824-000-0764)

From the Southeast corner of Section 24, Township 57 South, Range 38 East, Miami-Dade County, Florida, run North 50 feet and West 40 feet, for a Point of Beginning;

Thence run North along the West line of Krome Avenue, Florida City, as shown and designated on the Plat of INDUSTRIAL ADDITION NO. 2, according to the plat thereof, as recorded in Plat Book 30 at Page 80 of the Public Records of Miami-Dade County, Florida; a distance of 200 feet; thence run West parallel to the North line of Palm Avenue, a distance of 100 feet; thence run South, parallel to Krome Avenue, a distance of 40 feet; thence run West parallel to the North line of Palm Avenue, a distance of 100.36 feet; thence run South, parallel to Krome Avenue, a distance of 160 feet; thence run East along the North line of Palm Avenue, a distance of 200.36 feet to the Point of Beginning.

## 26917-29 S. Dixie Highway, Naranja, Florida (Parcel ID: 30-6933-006-0190)

Lots 6, 7, 8 and 9, Block 12, NARANJA PARK, SECOND ADDITION, according to the Plat thereof as recorded in Plat Book 60, at Page 67, of the Public Records of Miami-Dade County, Florida.

### 5 NE 15th Street, Homestead, Florida (Parcel ID: 10-7907-021-0580)

All of Lots 1 and 2 less the North 100 feet thereof and all of Lot 3 less the North 100 feet and East 15 feet thereof and also all of Lot 16 less the East 15 feet thereof and all of Lots 17 and 18, and all of Block 16, of DOWNER PALMS DIVISION NO. 1, according to the Plat thereof recorded in Plat Book 14, at Page 27, of the Public Records of Miami-Dade County, Florida, more particularly described as follows: Begin at a point on the West line of Lot 1, Block 16 of Downer Palms Division No. 1, according to the Plat thereof recorded in Plat Book 14, Page 27, of the Public Records of Miami-Dade County, Florida; said point being 100 feet South of, as measured at right angles to, the North line of said Lot 1 and its prolongation Westerly, thence run due South along the West line of Lots 1 and 18, Block 16, of said Downer Palms Division No. 1 for a distance 144.70 feet to the beginning of a tangential circular curve; thence run in a Southeasterly and Easterly direction along said curve having a radius of 25 feet through a

central angle of 90 degrees 00 minutes 15 seconds for an arc distance of 39.27 feet to the end of said curve; thence run North 89 degrees 59 minutes 45 seconds East along the South line of Lots 18, 17 and 16 Block 16 of said Downer Palms Division No. 1 for a distance of 111.13 feet to a point 15 feet West of, as measured at right angles to, the East line of Lot 16 Block 16 of said Downer Palms Division No. 1, thence run due North along a line parallel to and 15 feet West of, as measured at right angles to, the East line of Lot 16 Block 16 of said Downer Palms Division No. 1, for a distance of 169.70 feet to a point; said point being 100 feet South of, as measured at right angles to, the North line of Lots 1, 2 and 3, Block 16 of said Downer Palms Division No. 1, thence run South 89 degrees 59 minutes 45 seconds West along a line parallel to and 100 feet South of, as measured at right angles to, the North line of Lots 1, 2 and 3, Block 16 of said Downer Palms Division No. 1, for a distance of 136.13 feet to the Point of Beginning.

### 777 Homestead Boulevard, Homestead, Florida (Parcel ID: 10-7918-000-0220)

All that part of the South 208.71 feet of the West 208.71 feet of Tract 14, Block 3, Section 18, Township 57 South, Range 39 East, of MIAMI LAND DEVELOPMENT COMPANY SUBDIVISION according to the plat thereof recorded in Plat Book 5, at Page 10 of the Public Records of Miami-Dade County, Florida, lying East of the right-of-way of State Road No. 5 as shown on the plat thereof recorded in Plat Book 60 at Page 36, Sheet 3, of the Public Records of Miami-Dade County, Florida, more particularly described as follows:

Commencing at the S.W. corner of said Tract 14, being also the S.W. corner of the SE 1/4 of the SW 1/4 of SW 1/4 of Section 18; thence run East a distance of 63.36 feet along the South boundary of said Section 18 to the point of intersection with the arc of a curve, said point being the Point of Beginning of the Tract of land hereinafter described; thence run East along the South line of said Section 18, being also the South line of said Tract 14, a distance of 145.35 feet to a point; thence run N. 0°35'00" W. along a line that is parallel, to the West boundary of said Tract 14 and parallel to the West boundary of SE 1/4 of the SW 1/4 of the SW 1/4 of said Section 18 a distance of 208.71 feet to a point; thence run West along a line that is parallel to the South boundary of said Section 18 and parallel to the South boundary of said Tract 14 a distance of 128.79 feet to the point of intersection with a circular curve, said curve being the Easterly Right-of-Way Line of State Road No. 5; thence run Southwesterly 209.21 feet along the arc of said curve having a radius of 3761.83 feet, and a central angle of 3°11'11", and a chord bearing of S 3°26'44" W to the Point of Beginning.

### 444 SW 1st Avenue, Homestead, Florida (Parcel ID: 10-7813-005-0040)

Lot 5, Brown's Re-Subdivision, according to the Map or Plat thereof as recorded in Plat Book 6, Page 60, of the Public Records of Miami-Dade County, Florida.

# 412 South Flagler Avenue, Homestead, Florida (Parcel ID: 10-7813-048-0010 and 10-7813-048-0020) and 458 South Flagler Avenue, Homestead, Florida (10-7813-048-0031)

Lots 1 through 6 inclusive of NELSON'S ADDITION TO HOMESTEAD, FLA., according to the Plat thereof, as recorded in Plat Book 1, at Page 94, of the Public Records of Dade County, Florida, less the area bounded by the North line of said Lot 1, and bounded by the Easterly line of said Lot 1, and bounded by a 15 foot radius arc, concave to the Southwest, said arc being tangent to both of the last described lines.

### 457 South Flagler Avenue, Homestead, Florida (Parcel ID: 10-7813-005-0050)

Lot 6 of Brown's Re-subdivision, according to the map or plat thereof, recorded in Plat Book 6, Page 60, of the Public Records of Dade County, Florida.

### 467 South Flagler Avenue, Homestead, Florida (Parcel ID: 10-7813-005-0030)

Lot 4, Brown's Re-Subdivision, according to the Map or Plat thereof as recorded in Plat Book 6, Page 60, of the Public Records of Miami-Dade County, Florida.

The land referred to herein below is situated in the County of Monroe, State of Florida, and is described as follows:

1409 Overseas Highway, Marathon, Florida (Parcel ID: 00326840-00000) 1415 Overseas Highway, Marathon, Florida (Parcel ID: 00326820-00000) 1417-1421 Overseas Highway, Marathon, Florida (Parcel ID: 00326810-000000)

Lots 3, 4, 5, and 6, Block 2, PARRISH SUBDIVISION, according to the plat thereof recorded in Plat Book 2, Page 18, of the Public Records of Monroe County, Florida.

### 451 Overseas Highway, Big Coppitt Key, FL (Parcel ID: 00121470-000000)

A parcel of land in a part of Government Lots 2 and 3, all in Section 22 Township 67 South, Range 26 East on BIG COPPITT KEY, Monroe County, Florida, and being more particularly described by metes and bounds as follows: Commencing at the intersection of the South line of Government Lot 3, Section 22, Township 67 South, Range 26 East, and the West line of Government Lot 2, Section 22, Township 67 South, Range 26 East, bear West along the South line of Government Lot 3 a distance of 15 feet to a point; thence at right angles bear North 101.2' to a point of intersection with the South property line of Lot 1 of Big Coppitt Subdivision according to a Survey by C. G. Bailey, Registered Surveyor, dated September 1, 1958; thence at right angles bear East along said South property line of Lot 1 of Big Coppitt Subdivision a distance of 60' to a point; thence at right angles bear South a distance of 7' to a point; thence bear East 45 degrees South to a point of intersection with a line running North from the Northerly right of way line of U.S. Highway No. 1, 105' East of and parallel to the West line of Government Lot 2, Section 22, Township 67 South, Range 26 East; thence bear South along said parallel line of the intersection with the Northerly right of way line of U.S. Highway No. 1; thence bear Westerly along the Northerly right of way line of U.S. Highway No. 1 to a point of intersection with the West line of Government Lot 2, Section 22, Township 67 South, Range 26 East; thence bear North along said West line of Government Lot 2, 119.94 feet back to the point of beginning.

Together with the Grant of Easement and Joint Use Agreement, dated April 27, 2015, and recorded on April 29, 2015 in Official Records Book 2737, Page 2103, Public Records of Monroe County, Florida.

## Tract A, Big Coppitt Key, Florida (Parcel ID: 00151010-000000)

Tract "A", Amended Plat of COPPITT SUBDIVISION, located in Government Lot 5, Section 22, Township 67 South, Range 26 East, BIG COPPITT KEY, according to the plat thereof, recorded in Plat Book 4, Page 50, of the Public Records of Monroe County, Florida.

### Lot 1, Gulfview, Big Coppitt Key, Florida (Parcel ID: 00153330-000000)

Lot 1 of GULF VIEW, according to the Plat thereof recorded in Plat Book 3, at Page 17 of the Public Records of Monroe County, Florida, said property being on Big Coppitt Key, together with improvements thereon.

### Lot 2, Gulfview, Big Coppitt Key, Florida (Parcel ID: 00153340-000000)

Lot 2 of GULF VIEW, according to the Plat thereof recorded in Plat Book 3, at Page 17 of the Public Records of Monroe County, Florida, said property being on Big Coppitt Key, together with improvements thereon.

### 3228 Flagler Ave, Key West, Florida (Parcel ID: 00069040-000000)

In RIVIERA SHORES SUBDIVISION, a subdivision of a part of the City of Key West, according to plat thereof recorded in Plat Book 3, Page 148, Public Records of Monroe County, Florida;

Begin at the Northeast corner of Block 2 of said subdivision, thence run in a Southwesterly direction along the Southeasterly right-of-way line of Flagler Avenue a distance of 100 feet;

thence at a right angle and in a Southeasterly direction a distance of 120 feet to the Northwesterly right-of-way line of Riviera Drive; thence at a right angle and in a Northeasterly direction along the said Northwesterly right-of-way of Riviera Drive a distance of 100 feet to the corner of the intersection of the said Riviera Drive with Riviera Street; thence at a right angle and in a Northwesterly direction along the Southwesterly right-of-way line of Riviera Street a distance of 120 feet to the point of beginning.

Doc# 2053429 Bk# 2781 Pg# 1784

### 6203 Overseas Hwy, Marathon, Florida (Parcel ID: 00338730-000600)

A part of Tract 10 of EDMONDS ACREAGE TRACTS as recorded in Plat Book 2, Page 100, of the Public Records of Monroe County, Florida, and being more fully described as follows: From a point formed by the intersection of the West line of Government Lot 1, Section 11, Township 66 South, Range 32 East, and the Southerly boundary line of U.S. Highway No. 1, run Northeasterly along the Southerly boundary line of the said U.S. Highway No. 1 a distance of 498.1 feet to the point of beginning. From said point of beginning run due South a distance of 156.04 feet to a point; thence due West a distance of 104.44 feet to a point; thence due North a distance of 126.75 feet to a point; thence Northeasterly along the Southerly right-of-way line of U.S. Highway No. 1 a distance of 108.47 feet to the point of beginning.

### 6209 Overseas Highway, Marathon, Florida (Parcel ID: 00339960-000000)

Lots 1, 2, 3, and 4, inclusive in Block "C", SHERYL SUBDIVISION NO. 2, according to the Plat thereof as recorded in Plat Book 4, Page 43, of the Public Records of Monroe County, Florida; less that part of Lots 3 and 4 of Block C of SHERYL SUBDIVISION NO. 2 according to the Plat thereof as recorded in Plat Book 4 at Page 43 of the Public Records of Monroe County, Florida, being more particularly described as follows: Begin at the Northeast corner of said Lot 4; thence run S 0° 30'48" E, along the East line of said Lot 4, for 21.07 feet; thence run N 67° 31'05" W, through said Lots 4 and 3, for 32.46 feet to the point of intersection with the North line of said Lot 3; thence run N 73° 48'17" E along the North lines of said Lots 3 and 4, for 31.04 feet to the Point of Beginning.

### 81644 Overseas Hwy, Islamorada, Florida (Parcel ID: 00095130-000000)

On the Island of Upper Matecumbe, being a part of Government Lot 1, Section 32, Township 63 South, Range 37 East, according to a plat thereof made by George L. McDonald, C.E., recorded in Plat Book 1, Page 41, Public Records of Monroe County, Florida, as more particularly described as follows:

Commencing at a point on the Northwest side of the right of way of the Florida East Coast Railway Company, and now known as the Overseas Highway Road right of way, where the said land joins the Southwest boundary line of the Hugh Matheson property, and a/k/a Cephas Pinder property, and run thence along said Overseas Highway Road right of way in a Southwesterly direction 242 feet for a point of beginning; thence along said right of way in a Southwesterly direction 150 feet; thence at right angles in a Northwesterly direction 100 feet; thence at right angles in a Southeasterly direction 100 feet back to the point of beginning and out to said Overseas Highway right of way.

### 1127 (1124) Truman Avenue, Key West, Florida (Parcel ID: 00032360-000000)

On the Island of KEY WEST and being part of Tract 13, according to William A. Whitehead's Map of said Island, delineated in February, 829, more particularly described as follows:

Lots 1 and 2 and the Easterly 36 feet 11 inches of Lot 3, all in Block 1 of Tract 13, according to Gwynn's Diagram recorded in Deed Book "O", Page 195, Public Records of Monroe County, Florida.

### 24996 Overseas Highway, Summerland Key, Florida (Parcel ID: 00188900-000000)

Lot 1, Block 1, SUMMERLAND KEY COVE SUBDIVISION, according to the Plat thereof recorded in Plat Book 4, Page 35, of the Public Records of Monroe County, Florida.

### 3700 N. Roosevelt Blvd, Key West, Florida (Parcel ID: 00066080-000000)

A parcel of land on the ISLAND OF KEY WEST, Monroe County, Florida and is part of Parcel No. 3 according to "PLAT OF SURVEY (on two sheets) part of lands formerly owned by Key West Improvement, Inc." as recorded in Plat Book 4, Page 69, Monroe County Official Records and more particularly described as follows:

From the intersection of the West line of said Parcel #3 and the Southerly right-of-way (curb) line of Roosevelt Boulevard go North 84 degrees 14 minutes 40 seconds East along said Southerly right-of-way (curb) line a distance of 266.89 feet to a point which point is the point of beginning;

thence continue North 84 degrees 14 minutes 40 seconds East along said Southerly right-of-way (curb) line a distance of 150 feet to a point, thence South 05 degrees 45 minutes 20 seconds East a distance of 224.82 feet to a point; thence South 84 degrees 14 minutes 40 seconds West a distance of 150 feet to a point; thence North 05 degrees 45 minutes 20 seconds West a distance of 224.82 feet back to the point of beginning.

Less and except the property granted to the State of Florida Department of Transportation, described in Official Records Book 2593, Page 957, of the Public Records of Monroe County, Florida.

Doc# 2063429 Bk# 2781 Pg# 1785

# EXHIBIT B EXCEPTIONS, RESERVATIONS and RESTRICTIONS

The land referred to herein below is situated in the County of Miami-Dade, State of Florida:

### 434 SW 1st Avenue, Homestead, Florida (Parcel ID: 10-7813-005-0020)

- 1. Ordinance Number 2006-06-26 recorded in Book 25166, Page 63.
- 2. Terms and conditions of any existing unrecorded lease(s), and all rights of lessee(s) and any parties claiming through the lessee(s) under the lease(s).

### 1500 North Krome Avenue, Homestead, Florida (Parcel ID: 10-7812-006-0011)

- Oil, gas and mineral reservations contained in Deed from Board of Commissioners of Everglades Drainage District, recorded in Deed Book 2476, Page 69; as affected by: Instrument, recorded in Book 958, Page 570.
- Oil, gas and mineral reservations contained in that certain Special Warranty Deed, recorded in Book 14290, Page 997.
- Oil, gas and mineral reservations contained in that certain Special Warranty Deed, recorded in Book 18409, Page 3281.
- 4. Any claim that the Title is subject to a trust or lien created under The Perishable Agricultural Commodities Act (7 U.S.C. §§499a, et seq.) or the Poultry and Stockyards Act (7 U.S.C. §§181 et seq.) or under similar state laws.

# 16 North Krome Avenue, Florida City, Florida (Parcel ID: 16-7824-000-0670; 16-7824-000-0761; 16-7824-000-0764)

 Any claim that the Title is subject to a trust or lien created under The Perishable Agricultural Commodities Act (7 U.S.C. §§499a, et seq.) or the Poultry and Stockyards Act (7 U.S.C. §§181 et seq.) or under similar state laws.

### 26917-29 S. Dixie Highway, Naranja, Florida (Parcel ID: 30-6933-006-0190)

- Restrictions as shown on the plat of NARANJA PARK, SECOND ADDITION, as
  recorded in Plat Book 60, Page(s) 67, including, but not limited to, provisions for the
  following: Wells and the re-subdivision of Lots, but deleting any covenant, condition or
  restriction indicating a preference, limitation or discrimination based on race, color,
  religion, sex, handicap, familial status or national origin to the extent such covenants,
  conditions or restrictions violate 42 USC 3604(c).
- 2. Terms and provisions contained in Unity of Title, recorded in Book 11082, Page 806.
- 3. Grant of Easement granted to John Van Rachmuth, recorded in Book 13200, Page 3622.
- 4. Covenant Running With The Land in favor of Metropolitan Dade County, recorded in Book 13656, Page 3897, but deleting any covenant, condition or restriction indicating a preference, limitation or discrimination based on race, color, religion, sex, handicap, familial status or national origin to the extent such covenants, conditions or restrictions violate 42 USC 3604(c).
- 5. Covenant Running With The Land in favor of Metropolitan Dade County, recorded in Book 14311, Page 1666, but deleting any covenant, condition or restriction indicating a preference, limitation or discrimination based on race, color, religion, sex, handicap, familial status or national origin to the extent such covenants, conditions or restrictions violate 42 USC 3604(c).
- 6. Restrictions as set forth in Book 25754, Page 2274.
- 7. Agreement for Water and Sanitary Sewage Facilities recorded in Book 26655, Page 1434.
- 8. Covenant in favor of Miami-Dade County recorded in Book 26655, Page 1429.
- 9. Terms and conditions of the Unity of Title recorded in Book 26655, Page 1425.
- 10. Declaration of Covenants, Conditions and Restrictions recorded in Book 4339, Page 365, but deleting and covenant, condition or restriction indicating a preference, limitation or discrimination based on race, color, religion, sex, handicap, familial status or national origin to the extent such covenants, conditions or restrictions violate 42 USC 3604(c).

- 11. Terms and conditions of any existing unrecorded lease(s), and all rights of lessee(s) and any parties claiming through the lessee(s) under the lease(s).
- 12. Any claim that the Title is subject to a trust or lien created under The Perishable Agricultural Commodities Act (7 U.S.C. §§499a, et seq.) or the Poultry and Stockyards Act (7 U.S.C. §§181 et seq.) or under similar state laws.

Doc# 2063429 Bk# 2781 Pg# 1787

### 5 NE 15th Street, Homestead, Florida (Parcel ID: 10-7907-021-0580)

- 1. Ordinance No. 85-12-111 recorded in Book 12780, Page 877.
- 2. Any claim that the Title is subject to a trust or lien created under The Perishable Agricultural Commodities Act (7 U.S.C. §§499a, et seq.) or the Poultry and Stockyards Act (7 U.S.C. §§181 et seq.) or under similar state laws.

### 777 Homestead Boulevard, Homestead, Florida (Parcel ID: 10-7918-000-0220)

- 1. Covenant Running with the Land recorded in Book 26748, Page 2068.
- 2. Order of Taking by City of Homestead recorded in Book 28978, Page 717.
- Terms and conditions of any existing unrecorded lease(s), and all rights of lessee(s) and any parties claiming through the lessee(s) under the lease(s).
- 4. Any claim that the Title is subject to a trust or lien created under The Perishable Agricultural Commodities Act (7 U.S.C. §§499a, et seq.) or the Poultry and Stockyards Act (7 U.S.C. §§181 et seq.) or under similar state laws.

### 444 SW 1st Avenue, Homestead, Florida (Parcel ID: 10-7813-005-0040)

- Reservations contained in Deed from Board of Commissioners of Everglades Drainage District, filed in Deed Book 3071, Page 301.
- Reservations unto the State of Florida for oil, gas, minerals, fissionable materials and 200 foot State Road Right of Way as contained in Deed recorded in Deed Book 3071, Page 304. Note: The right of entry and exploration has been released pursuant to S270.11, F.S.
- 3. Ordinance Number 2006-06-26 recorded in Book 25166, Page 63.

# 412 South Flagler Avenue, Homestead, Florida (Parcel ID: 10-7813-048-0010 and 10-7813-048-0020) and 458 South Flagler Avenue, Homestead, Florida (10-7813-048-0031)

- Covenant running with the land in favor of Metropolitan Dade County, recorded in Book 12438, Page 1998, but deleting any covenant, condition or restriction indicating a preference, limitation or discrimination based on race, color, religion, sex, handicap, familial status or national origin to the extent such covenants, conditions or restrictions violate 42 USC 3604(c).
- 2. Ordinance Number 2006-06-26 recorded in Book 25166, Page 63

### 457 South Flagler Avenue, Homestead, Florida (Parcel ID: 10-7813-005-0050)

- Reservations unto the State of Florida for oil, gas, minerals, fissionable materials and 200 foot State Road Right of Way as contained in Deed recorded in Deed Book 2847, Page 65. Note: The right of entry and exploration has been released pursuant to S270.11, F.S.
- 2. Ordinance Number 2006-06-26 recorded in Book 25166, Page 63.

### 467 South Flagler Avenue, Homestead, Florida (Parcel ID: 10-7813-005-0030)

- Reservations contained in Deed from Board of Commissioners of Everglades Drainage District, filed in Deed Book 3071, Page 306.
- 2. Ordinance Number 82-04-26 recorded in Book 11443, Page 1720
- Reservations unto the State of Florida for oil, gas, minerals, fissionable materials and 200 foot State Road Right of Way as contained in Deed recorded in Deed Book 3071, Page 308. Note: The right of entry and exploration has been released pursuant to S270.11, F.S.
- 4. Ordinance Number 2006-06-26 recorded in Book 25166, Page 63.

The land referred to herein below is situated in the County of Monroe, State of Florida:

1409 Overseas Highway, Marathon, Florida (Parcel ID: 00326840-000000) 1415 Overseas Highway, Marathon, Florida (Parcel ID: 00326820-000000) 1417-1421 Overseas Highway, Marathon, Florida (Parcel ID: 00326810-000000) Doc# 2053429 Bk# 2781 Pg# 1788

- 1. Sewer Lateral Wastewater Easement recorded in Book 2647, Page 1290.
- 2. Planning Commission Resolution No. PC01-05-05 recorded in Book 1706, Page 189.
- 3. Any claim that the Title is subject to a trust or lien created under The Perishable Agricultural Commodities Act (7 U.S.C. §§499a, et seq.) or the Poultry and Stockyards Act (7 U.S.C. §§181 et seq.) or under similar state laws.

### 451 Overseas Highway, Big Coppitt Key, FL (Parcel ID: 00121470-000000)

- 1. Easement according to instrument recorded in Book 457, Page 758.
- 2. Easement according to instrument recorded in Book 457, Page 759.
- 3. Terms and provisions contained in Instrument, recorded in Book 668, Page 43.
- 4. Terms and provisions contained in Instrument, recorded in Book 787, Page 234.
- Notice of Environmental Resource or Surface Water Management Permit recorded in Book 2460, Page 131.
- 6. Any claim that the Title is subject to a trust or lien created under The Perishable Agricultural Commodities Act (7 U.S.C. §§499a, et seq.) or the Poultry and Stockyards Act (7 U.S.C. §§181 et seq.) or under similar state laws.

### Tract A, Big Coppitt Key, Florida (Parcel ID: 00151010-000000)

- 1. Easement, according to instrument recorded in Book 390, Page 946.
- 2. Easement, according to instrument recorded in Book 457, Page 758.
- 3. Easement, according to instrument recorded in Book 457, Page 759.
- 4. Terms and provisions contained in Instrument, recorded in Book 668, Page 43.
- 5. Terms and provisions contained in Instrument, recorded in Book 787, Page 234.
- Notice of Environmental Resource or Surface Water Management Permit recorded in Book 2460, Page 131.

### Lot 1, Gulfview, Big Coppitt Key, Florida (Parcel ID: 00153330-000000)

- 1. Easement, according to instrument recorded in Book 457, Page 758.
- 2. Easement, according to instrument recorded in Book 457, Page 759.
- 3. Terms and provisions contained in Instrument, recorded in Book 668, Page 43.
- 4. Terms and provisions contained in Instrument, recorded in Book 787, Page 234.
- 5. Grant of Easement and Joint Use Agreement recorded in Book 2737, Page 2103.
- Notice of Environmental Resource or Surface Water management Permit recorded in Book 2460, Page 131.

### Lot 2, Gulfview, Big Coppitt Key, Florida (Parcel ID: 00153340-000000)

- 1. Easement, according to instrument recorded in Book 457, Page 758.
- Easement, according to instrument recorded in Book 457, Page 759.
- 3. Terms and provisions contained in Instrument, recorded in Book 668, Page 43.
- 4. Terms and provisions contained in Instrument, recorded in Book 787, Page 234.

### 3228 Flagler Ave, Key West, Florida (Parcel ID: 00069040-000000)

- Declaration of Covenants, Conditions and Restrictions recorded in Book 69, Page 381, but deleting any covenant, condition or restriction indicating a preference, limitation or discrimination based on race, color, religion, sex, handicap, familial status or national origin to the extent such covenants, conditions or restrictions violate 42 USC 3604(c).
- Any claim that the Title is subject to a trust or lien created under The Perishable Agricultural Commodities Act (7 U.S.C. §§499a, et seq.) or the Poultry and Stockyards Act (7 U.S.C. §§181 et seq.) or under similar state laws.

 Terms and conditions of any existing unrecorded lease(s), and all rights of lessee(s) and any parties claiming through the lessee(s) under the lease(s).

### 6203 Overseas Hwy, Marathon, Florida (Parcel ID: 00338730-000600)

1. Any claim that the Title is subject to a trust or lien created under The Perishable Agricultural Commodities Act (7 U.S.C. §§499a, et seq.) or the Poultry and Stockyards Act (7 U.S.C. §§181 et seq.) or under similar state laws

Doc# 2063429
Bk# 2781 Pg# 1789

### 6209 Overseas Highway, Marathon, Florida (Parcel ID: 00339960-000000)

- 1. Terms and provisions contained in Instrument, recorded in Book 668, Page 43.
- 2. Deed to State Road Department, recorded in Book 368, Page 630.
- 3. Terms and conditions of Settlement Agreement, recorded in Book 1383, Page 1790.
- 4. Declaration of Covenants, Conditions and Restrictions recorded in Book 121, Page 304, but deleting any covenant, condition or restriction indicating a preference, limitation or discrimination based on race, color, religion, sex, handicap, familial status or national origin to the extent such covenants, conditions or restrictions violate 42 USC 3604(c).
- Terms and conditions of any existing unrecorded lease(s), and all rights of lessee(s) and any parties claiming through the lessee(s) under the lease(s).

### 81644 Overseas Hwy, Islamorada, Florida (Parcel ID: 00095130-000000)

 Any claim that the Title is subject to a trust or lien created under The Perishable Agricultural Commodities Act (7 U.S.C. §§499a, et seq.) or the Poultry and Stockyards Act (7 U.S.C. §§181 et seq.) or under similar state laws.

### 1127 (1124) Truman Avenue, Key West, Florida (Parcel ID: 00032360-000000)

- Subject to Restrictions imposed on property lying within the Historical Preservation Area
  of the City of Key West. Subject premises are within this area as stated in Executive Office
  of the Governor Administration Commission Chapter 27F-15 Land Planning Boundary
  and Principles for Guiding Development For the City of Key West recorded in OR Book
  901, Page 201.
- City of Key West Area of Critical State Concern, Rule 27F-15, of the Florida Administrative Code, adopted by the Administration Commission pursuant to Section 380.05 F.S. on February 7, 1984, effective February 28, 1994, recorded in Book 906, Page 200-208, of the Public Records of Monroe County, Florida.
- Subject to City Ordinance No. 81-43 and Amendment 82-5 thereof, which provides for the assessment and collection of waste in the City of Key West, Monroe County, Florida.
- 4. Any claim that the Title is subject to a trust or lien created under The Perishable Agricultural Commodities Act (7 U.S.C. §§499a, et seq.) or the Poultry and Stockyards Act (7 U.S.C. §§181 et seq.) or under similar state laws.

#### 24996 Overseas Highway, Summerland Key, Florida (Parcel ID: 00188900-000000)

- Declaration of Covenants, Conditions and Restrictions recorded in Book 110, Page 497, but deleting any covenant, condition or restriction indicating a preference, limitation or discrimination based on race, color, religion, sex, handicap, familial status or national origin to the extent such covenants, conditions or restrictions violate 42 USC 3604(c).
- 2. Resolution No. 197-2012 recorded in Book 2588, Page 739.
- Any claim that the Title is subject to a trust or lien created under The Perishable Agricultural Commodities Act (7 U.S.C. §§499a, et seq.) or the Poultry and Stockyards Act (7 U.S.C. §§181 et seq.) or under similar state laws.

### 3700 N. Roosevelt Blvd, Key West, Florida (Parcel ID: 00066080-000000)

- 1. Terms and conditions of the Right of Entry Agreement recorded in Book 1414, Page 2192.
- The fact, as disclosed by that certain document or documents recorded in Book 1414, Page 2192, that some violation of the environmental protection laws may have occurred, which may affect the land.
- 3. Terms and Conditions as set forth in Deed recorded in Book 2593, Page 957.
- 4. Easement recorded in Book 93, Page 562.
- 5. Any claim that the Title is subject to a trust or lien created under The Perishable Agricultural Commodities Act (7 U.S.C. §§499a, et seq.) or the Poultry and Stockyards Act (7 U.S.C. §§181 et seq.) or under similar state laws.

Doc# 2063429 Bk# 2781 Pg# 1790

MONROE COUNTY OFFICIAL RECORDS

# **Detail by Entity Name**

Foreign Limited Liability Company LAND 10031, LLC

Filing Information

 Document Number
 M16000000458

 FEI/EIN Number
 81-0635109

 Date Filed
 01/19/2016

State VA Status ACTIVE

Principal Address

4900 WEST HUNDRED ROAD CHESTER, VA 23831

**Mailing Address** 

4900 WEST HUNDRED ROAD CHESTER, VA 23831

Registered Agent Name & Address

LOWE, FRANCES CASEY

68 A FELI WAY

CRAWFORDVILLE, FL 32327

Authorized Person(s) Detail

Name & Address

Title MBR

UPHOFF INVESTMENTS, LLC 4900 WEST HUNDRED ROAD CHESTER, VA 23831

**Annual Reports** 

Report Year Filed Date 2017 04/24/2017

**Document Images** 

04/24/2017 -- ANNUAL REPORT

View image in PDF format

01/19/2016 -- Foreign Limited

View image in PDF format

Florida Department of State, Division of Corporations

# **Detail by Entity Name**

Foreign Limited Liability Company UPHOFF INVESTMENTS, LLC

### **Filing Information**

**Document Number** 

M16000000506

**FEI/EIN Number** 

81-0635109

Date Filed

01/20/2016

State

VA

Status

**ACTIVE** 

### Principal Address

4900 WEST HUNDRED ROAD

CHESTER, VA 23831

### Mailing Address

4900 WEST HUNDRED ROAD

CHESTER, VA 23831

### Registered Agent Name & Address

LOWE, FRANCES CASEY

68 A FELI WAY

CRAWFORDVILLE, FL 32327

### **Authorized Person(s) Detail**

Name & Address

Title MBR

UPHOFF, STEVEN M

4900 WEST HUNDRED ROAD

CHESTER, VA 23831

### **Annual Reports**

Report Year

**Filed Date** 

2017

01/27/2017

### **Document Images**

01/27/2017 -- ANNUAL REPORT


View image in PDF format

01/20/2016 -- Foreign Limited

View image in PDF format

Florida Department of State, Division of Corporations

DIVISION OF CORPORATIONS



Electrification State | I Dissipated Corporations | I Search Placeter I Let al 50 Document Number I

## Detail by Entity Name

Foreign Limited Liability Company UPHOFF INVESTMENTS, LLC

### Filing Information

**Document Number** 

M16000000506

FEI/EIN Number

81-0635109

Date Filed

01/20/2016

State

VA

Status

**ACTIVE** 

### Principal Address

4900 WEST HUNDRED ROAD

CHESTER, VA 23831

### Mailing Address

4900 WEST HUNDRED ROAD

CHESTER, VA 23831

### Registered Agent Name & Address

LOWE, FRANCES CASEY

68 A FELI WAY

CRAWFORDVILLE, FL 32327

### Authorized Person(s) Detail

. Name & Address

### Title MBR

UPHOFF, STEVEN M 4900 WEST HUNDRED ROAD CHESTER, VA 23831

### **Annual Reports**

Report Year

Filed Date

2017

01/27/2017

### **Document Images**

C1/27/2017 -- ANNUAL REPORT

View image in PDF format

01/20/2016 - Fareign Limited

DIVISION OF CORPORATIONS



Department of State / Division of Corporations / Search Records / Detail By Document Number /

# Detail by Entity Name

Foreign Limited Liability Company

LAND 10031, LLC

Filing Information

**Document Number** 

M16000000458

FEI/EIN Number

81-0635109

Date Filed

01/19/2016

State

VA

Status

ACTIVE

Principal Address

4900 WEST HUNDRED ROAD

CHESTER, VA 23831

Mailing Address

4900 WEST HUNDRED ROAD

CHESTER, VA 23831

Registered Agent Name & Address

LOWE, FRANCES CASEY

68 A FELI WAY

CRAWFORDVILLE, FL 32327

Authorized Person(s) Detail

Name & Address

Title MBR

UPHOFF INVESTMENTS, LLC

4900 WEST HUNDRED ROAD

CHESTER, VA 23831

Annual Reports

Report Year

Filed Date

2017

04/24/2017

**Document Images** 

04/24/2017 -- ANNUAL REPORT

View image in PDF format

01/19/2016 - Foreign Limited

Division of Corporations



Department of State / Division of Corporations / Search Records / Detail By Document Number /

## Detail by Entity Name

Foreign Limited Liability Company

**LAND 2708, LLC** 

Filing Information

**Document Number** 

M16000000457

FEI/EIN Number

81-0635109

Date Filed

01/19/2016

State

VA

Status

ACTIVE

Principal Address

4900 WEST HUNDRED ROAD

CHESTER, VA 23831

Mailing Address

4900 WEST HUNDRED ROAD

CHESTER, VA 23831

Registered Agent Name & Address

LOWE, FRANCES CASEY

68 A FELI WAY

CRAWFORDVILLE, FL 32327

Authorized Person(s) Detail

Name & Address

Title MBR

UPHOFF INVESTMENTS, LLC 4900 WEST HUNDRED ROAD

CHESTER, VA 23831

Annual Reports

Report Year

Filed Date

2017

04/24/2017

Document Images

04/24/2017 -- ANNUAL REPORT

View image in PDF format

01/19/2016 - Foreign Limited



Department of State / Division of Corporations / Search Records / Detail By Document Number /

## Detail by Entity Name

Foreign Limited Liability Company

LAND 113, LLC

Filing Information

**Document Number** 

M16000000456

FEI/EIN Number

81-0635109

Date Filed

01/19/2016

State

VA

Status

ACTIVE

Principal Address

4900 WEST HUNDRED ROAD

CHESTER, VA 23831

Mailing Address

4900 WEST HUNDRED ROAD

CHESTER, VA 23831

Registered Agent Name & Address

LOWE, FRANCES CASEY

68 A FELI WAY

CRAWFORDVILLE, FL 32327

Authorized Person(s) Detail

Name & Address

Title MBR

UPHOFF INVESTMENTS, LLC

4900 WEST HUNDRED ROAD

CHESTER, VA 23831

Annual Reports

Report Year

Filed Date

2017

04/24/2017

**Document Images** 

04/24/2017 -- ANNUAL REPORT

View image in PDF format

01/19/2016 -- Foreign Limited

# Detail by Entity Name

Foreign Limited Liability Company LAND 1701, LLC

Filing Information

Document Number

M16000000455

FEI/EIN Number

81-0635109

Date Filed

01/19/2016

State

VA

Status

ACTIVE

Principal Address

4900 WEST HUNDRED ROAD

CHESTER, VA 23831

Changed: 04/24/2017

Mailing Address

4900 WEST HUNDRED ROAD

CHESTER, VA 23831

Changed: 04/24/2017

Registered Agent Name & Address

LOWE, FRANCES CASEY

68 A FELI WAY

CRAWFORDVILLE, FL 32327

Authorized Person(s) Detail

Name & Address

Title MBR

UPHOFF INVESTMENTS, LLC 4900 WEST HUNDRED ROAD

CHESTER, VA 23831

Annual Reports

Report Year

Filed Date

2017

04/24/2017

**Document Images** 

C4/24/2017 -- ANNUAL REPORT

View image in PDF format

01/19/2016 -- Foreign Limited

View image in PDF format

Flor de L'operations of Étate, Investor of Cosporat (4.5

DIVISION OF CORPORATIONS



Department of State / Division of Corporations / Search Records / Detail By Document Number /

### Detail by Entity Name

Foreign Limited Liability Company

LAND 8601, LLC

Filing Information

**Document Number** 

M16000000453

FEI/EIN Number

81-0635109

Date Filed

01/19/2016

State

VA

Status

**ACTIVE** 

Principal Address

4900 WEST HUNDRED ROAD

CHESTER, VA 23831

Mailing Address

4900 WEST HUNDRED ROAD

CHESTER, VA 23831

Registered Agent Name & Address

LOWE, FRANCES CASEY

68 A FELI WAY

CRAWFORDVILLE, FL 32327

Authorized Person(s) Detail

Name & Address

Title MBR

UPHOFF INVESTMENTS, LLC 4900 WEST HUNDRED ROAD

CHESTER, VA 23831

Annual Reports

Report Year

Filed Date

2017

04/24/2017

**Document Images** 

04/24/2017 -- ANNUAL REPORT

View image in PDF format

01/19/2016 -- Foreign Limited

# Detail by Entity Name

Foreign Limited Liability Company LAND 7009, LLC

Filing Information

**Document Number** 

M16000000452

FEI/EIN Number

81-0635109

Date Filed

01/19/2016

State

VA

Status

**ACTIVE** 

Principal Address

4900 WEST HUNDRED ROAD

CHESTER, VA 23831

Changed: 04/24/2017

Mailing Address

4900 WEST HUNDRED ROAD

CHESTER, VA 23831

Changed: 04/24/2017

Registered Agent Name & Address

LOWE, FRANCES CASEY

68 A FELI WAY

CRAWFORDVILLE, FL 32327

Authorized Person(s) Detail

Name & Address

Title MBR

UPHOFF INVESTMENTS, LLC

4900 WEST HUNDRED ROAD

CHESTER, VA 23831

Annual Reports

Report Year

Filed Date

2017

04/24/2017

**Document Images** 

04/24/2017 -- ANNUAL REPORT

View image in PDF format

01/19/2016 - Foreign Limited

View image in PDF format

Finals Department of State, Covince of Carpeter of

## Detail by Entity Name

Foreign Limited Liability Company LAND 2421, LLC

### Filing Information

Document Number

M16000000450

FEI/EIN Number

81-0635109

Date Filed

01/19/2016

State

VA

Status

ACTIVE

### Principal Address

4900 WEST HUNDRED ROAD

CHESTER, VA 23831

Changed: 04/24/2017

### Mailing Address

4900 WEST HUNDRED ROAD

CHESTER, VA 23831

Changed: 04/24/2017

### Registered Agent Name & Address

LOWE, FRANCES CASEY

68 A FELI WAY

CRAWFORDVILLE, FL 32327

### Authorized Person(s) Detail

Name & Address

Title MBR

UPHOFF INVESTMENTS, LLC 4900 WEST HUNDRED ROAD

CHESTER, VA 23831

### Annual Reports

Report Year

Filed Date

2017

04/24/2017

### **Document Images**

04/24/2017 -- ANNUAL REPORT

View image in PDF format

01/19/2016 - Foreign Limited

View image in PDF format

Fiorita Department of State, Division of Corporation

DIVISION OF CORPORATIONS



Department of State / Division of Corporations / Search Records / Detail By Document Number /

# Detail by Entity Name

Foreign Limited Liability Company

LAND 4027, LLC

Filing Information

**Document Number** 

M16000000449

FEI/EIN Number

81-0635109

Date Filed

01/19/2016

State

VA

Status

**ACTIVE** 

Principal Address

4900 WEST HUNDRED ROAD

CHESTER, VA 23831

Mailing Address

4900 WEST HUNDRED ROAD

CHESTER, VA 23831

Registered Agent Name & Address

LAW, FRANCES CASEY

68 A FELI WAY

CRAWFORDVILLE, FL 32327

Authorized Person(s) Detail

Name & Address

Title MBR

UPHOFF INVESTMENTS, LLC 4900 WEST HUNDRED ROAD

CHESTER, VA 23831

Annual Reports

Report Year

Filed Date

2017

04/24/2017

**Document Images** 

04/24/2017 - ANNUAL REPORT

View image in PDF format

01/19/2016 - Foreign Limited

DIVISION OF CORPORATIONS



Department of State / Division of Corporations / Search Records / Detail By Document Number /

## Detail by Entity Name

Foreign Limited Liability Company

LAND 8351, LLC

Filing Information

**Document Number** 

M16000000448

FEI/EIN Number

81-0635109

Date Filed

01/19/2016

State

VA

Status

**ACTIVE** 

Principal Address

4900 WEST HUNDRED ROAD

CHESTER, VA 23831

Mailing Address

4900 WEST HUNDRED ROAD

CHESTER, VA 23831

Registered Agent Name & Address

LOWE, FRANCES CASEY

68 A FELI WAY

CRAWFORDVILLE, FL 32327

Authorized Person(s) Detail

Name & Address

Title MBR

UPHOFF INVESTMENTS, LLC 4900 WEST HUNDRED ROAD

CHESTER, VA 23831

Annual Reports

Report Year

Filed Date

2017


04/24/2017

Document Images

04/24/2017 -- ANNUAL REPORT

View image in PDF format

01/19/2016 -- Foreign Limited




# City of Key West Planning Department



# Verification Form

(Where Authorized Representative is an Entity)

| Owen Trepanier, in my capacity as  | President  |  |  |  |
|--|--|--|--|--|
| (print name)   | (print position; president, managing member)   |  |  |  |
| of Owen Trepanier &Associate, Inc.   |  |  |  |  |
| (print name of entity serving as Au  |  |  |  |  |
| being duly sworn, depose and say that I am the Auth the deed), for the following property identified as the s  |  |  |  |  |
| 3228 Flagler Ave   |  |  |  |  |
| Street Address of s  | subject property   |  |  |  |
| All of the answers to the above questions, drawings, p application, are true and correct to the best of my k Planning Department relies on any representation he action or approval based on said representation shall be Signature of Authorized Representative | nowledge and belief. In the event the City or the erein which proves to be untrue or incorrect, any e subject to revocation. |  |  |  |
| Subscribed and sworn to (or affirmed) before me on the   | nis Zud NOV ZUIF by  |  |  |  |
| Owen Trepanier   | date   |  |  |  |
| Name of Authorized Representative  |  |  |  |  |
| He/She is personally known to me or has presented  | as identification.   |  |  |  |
| Notary's Signature and Seal  A County of Acknowledger typed, printed or symped  F-913-80  Commission Number, if any  | Alvina Covington  COMMISSION #FF913801  EXPIRES: August 27, 2019  WWW.AARONNOTARY.COM  |  |  |  |



# City of Key West Planning Department




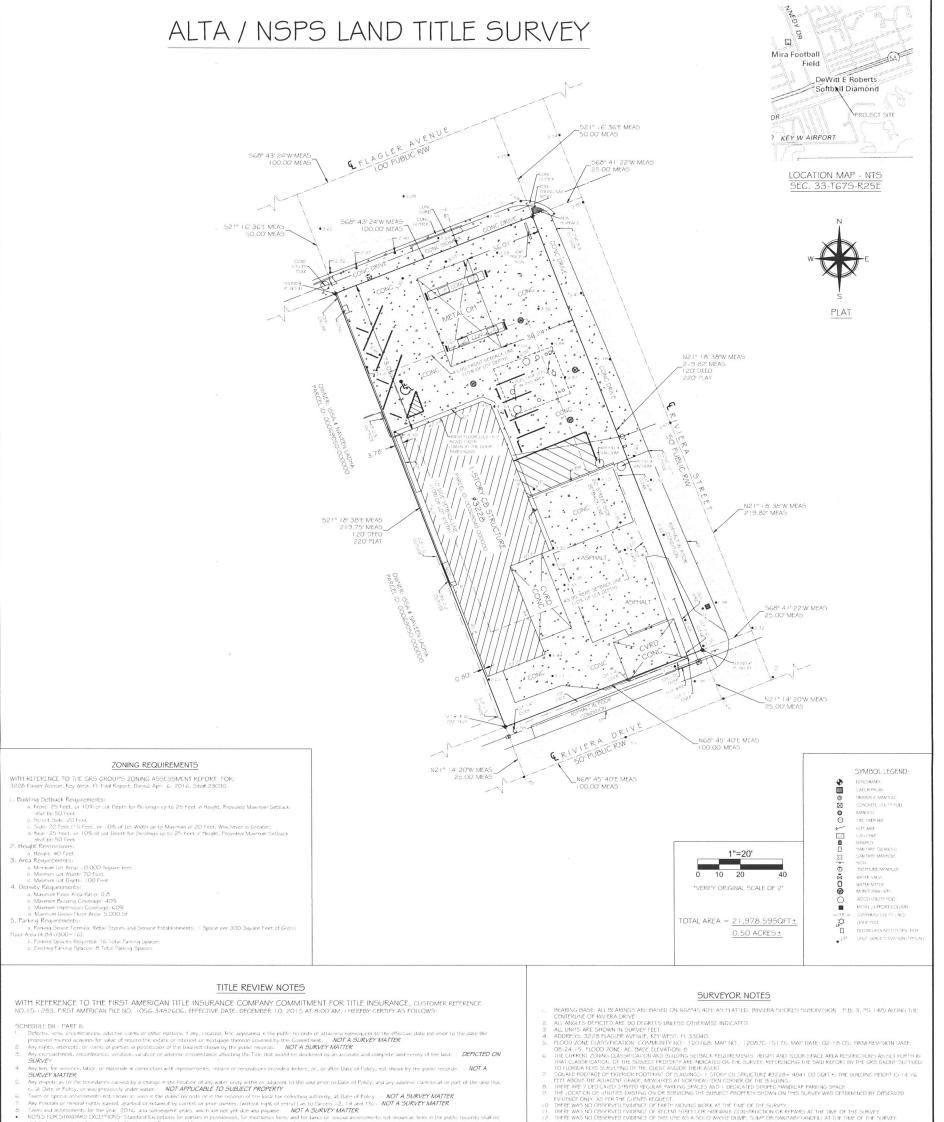
# **Authorization Form**

(Where Owner is a Business Entity)

Please complete this form if someone other than the owner is representing the property owner in this matter.

| I, Steven M Uphoff  Please Print Name of person with authority to execute documents on behalf of entity Land 113 LLC, Land 1701 LLC, Land 242  LLC, Land 2708, Land 7009 LLC, | 1 |
|---|---|
|   |   |
| Name of office (President, Managing Member)  Of Land 10031, LLC  Name of owner from deed  |   |
| authorize Trepanier & Associates, Inc.  |   |
| Please Print Name of Representative   |   |
| to be the representative for this application and act on my/our behalf before the City of Key West.   |   |
| Slew Mugher   |   |
| Signature of person with authority to execute documents on behalf on entity owner   |   |
| Subscribed and sworn to (or affirmed) before me on this $8/29/16$ by  |   |
| Steven M. Uphoff Name of Authorized Representative  |   |
| He She is personally known to me or has presented as identification.  |   |
| Notary's Signature and Seal   |   |
| Name of Acknowledger typed, printed or stamped  Name of Acknowledger typed, printed or stamped  |   |
| JUDITH KATHERINE SIMONS Notary Public - State of Florida NY Public - State of Florida   |   |
| Commission Number, if any   |   |
| JUDITH KATHERINE SIMONS Notary Public - State of Florida Ny Comm. Expires Jan 25, 2019 Commission & FF 165107   |   |





unrecorded lease(s), and all rights of lessee(s) and any parties claiming through the lessee(s) under the lease(s). (as to Parcels 6.8.12.16.21.24.25 and

26) - NOT A SURVEY MATTER

Any claim that the Title is subject to a trinst or lien created under The Fernikaise Agricultural Computers Act (7 U.5.C. §4930a, et seq.) or the Politry and Stockyards Act (7 U.5.C. §4181 et seq.) or under Survey subject to a trinst or lien created under The Fernikaise Agricultural Computers Act (7 U.5.C. §4930a, et seq.) or the Politry and Stockyards Act (7 U.5.C. §4181 et seq.) or under subject to a trinst or subject to a trinst or subject to a subject 10. Any claim that the seq.) or under sin 30. Declaration of Co.

# LEGAL DESCRIPTION

"PARCEL 6" WITH REFERENCE TO THE FIRST AMERICAN TITLE INSURANCE COMPANY EXHIBIT A, CUSTOMER REFERENCE NO. 15-1283, FIRST AMERICAN FILE NO. 1056-348260G, EFFECTIVE DATE: DECEMBER 10, 2015 AT 8:00 AM:

in RIVIERA SHORES SUBDIVISION, a subdivision of a part of the City of Key West, according to plat thereof recorded in Plat Book 3, Page + 48, Public Records of Monroe

County, Florida;

Begin at the Northeast corner of Block 2 of said subdivision, thence run in a Southwesterly direction along the Southeasterly night-of-way line of Flagler Avenue a distance of 100 feet; thence at a night angle and in a Southeasterly direction a distance of 120 feet to the Northwesterly night-of-way line of Rivers Drive; thence at a night angle and in a Northwesterly individual vierce to along the said Northwesterly individual vierce Drive a distance of 100 feet to the corner of the intersection of the said Rivers Drive additional or to the corner of the intersection of the said Rivers Drive additional or the said of Rivers Drive additional or way line of Rivers Street a distance of 120 feet to the point of beginning.

10. THE'S WAS NO DISSENSED EVERNOE OF FASTH MOUNCE WORK AT THE TAME OF THE SURVEY.

11. THE'S WAS NO DISSENSED EVERNOE CONTROLLED STATE OF SERVING CONTROLLED OR REPARS AT THE TIME OF THE SURVEY.

12. THE'S WAS NO DISSENSED EVERNOE OF SHE LISE AS A SOLID WASTE PLANE. SHAP OR SANITARY LANDRUL AT THE TIME OF THE SURVEY.

13. NO WITHAND ACLAS WEEK, DICHTRED TO SURVEY OR AT THE TIME OF SURVEY, AND NO WITHAND DELINEATION MAKERS WERE, OBSERVED IN THE FIELD BY THE SURVEYOR AT THE TIME OF SURVEY. AND NO WITHAND DELINEATION MAKERS WERE, OBSERVED IN THE FIELD BY THE SURVEYOR OF THE THE OF SURVEYOR SHAP OF SURVEYOR OF THE THE SURVEYOR OF THE THE OF SURVEYOR SHAP OF THE SURVEYOR OF THE THE METS AND BOUNDS SUPPLIED TO FLOOD A SEYS LAND SURVEYING. IT IS THIS SURVEYORS OFINION THAT THERE IS A SCRIVENESS ERROR IN THE METS AND BOUNDS SPORTED OF THE LEGAL DESCRIPTION. THE SHAP SURVEYORS OF SINON THAT THE METS AND BOUNDS DEED CALLS OF 120 FEET SHOULD BE 220 FEET AS RECORDED ON THE SAND SUBDIVISION THAT.

5. ELEVATIONS SHOWN HEREFOR ARE IN THE AND BASED ON THE NATIONAL GEODETIC VERTICAL DATUM OF 1929 BOYD 1929).

17. ETENCHMARK DESCRIPTION IN AND MAKED AT THE DOOR THRESHOLD LOCATION AS INDICATED ON THE SURVEY. THE INTERIOR FLOOR LEVELS WERE NOT VERTICAL.

17. EVENCHMARK DESCRIPTION IN AND MAKED AT THE DOOR THRESHOLD LOCATION AS INDICATED ON THE SURVEY. THE INTERIOR FLOOR LEVELS WERE NOT VERTICAL.

18. FEVISION (2) - O7/00/2016 - REVISED SURVEYOR NOTES. THE REVIEW NOTES 4 ADDED ZONING RECOURTEMENTS.

18. FEVISION (3) - O2/01/2016 - ADDED SPOT GRADE ELEVATIONS AS MEASURED IN THE FELLO ON O1/23/2016.

TO, LAND 1003 LLC as to a 11.077% interest, LAND 2708. LLC as to a 8.451% interest, LAND 1003 LLC as to a 1.407% interest, LAND 2708. LLC as to a 1.407% interest, LAND 1003 LLC as to a 1.407% interest, LAND 2708. LLC as to a 1.407% interest, LAND 2709. LLC as to a 1.407% interest, LAND 2421, LLC as to a 3.509% interest, LAND 2009. LLC as to a 1.34.40% interest, LAND 2421, LLC as to a 3.641% interest, LAND 2009. LLC as to a 3.640% interest. LA

THE IS TO CERTIFY THAT THIS JAKE OR FAIL AND THE SHART ON WHICH IT IS MADED WITE MADE IN ACCOUNTAGE OF THE THE PROBLEM OF THE PROPERTY OF THE SHART OF THE SHART


| THE PROPERTY CONTROL TO A CONTROL OF THE PROPERTY OF THE PROPE |       | THE WALL TO BE ADMINISTED.  A WALL TO BE ADM | ## = PEN_ EVEL              | THE CONTROL OF THE PARTY OF THE |
|--|-------|--|-----------------------------|--|
| MEPS MAVE NOT DEED RESEARCHED BY THE SURVEYOR TO DESERMINE THE ACCURACY OF THESE   | 19017 | SHAVE NOT DEED RESUMED THE COR   | THE SUPPLY OF THE PARTY AND |  |

DATE OF MAP, MARCH 30, 2016.

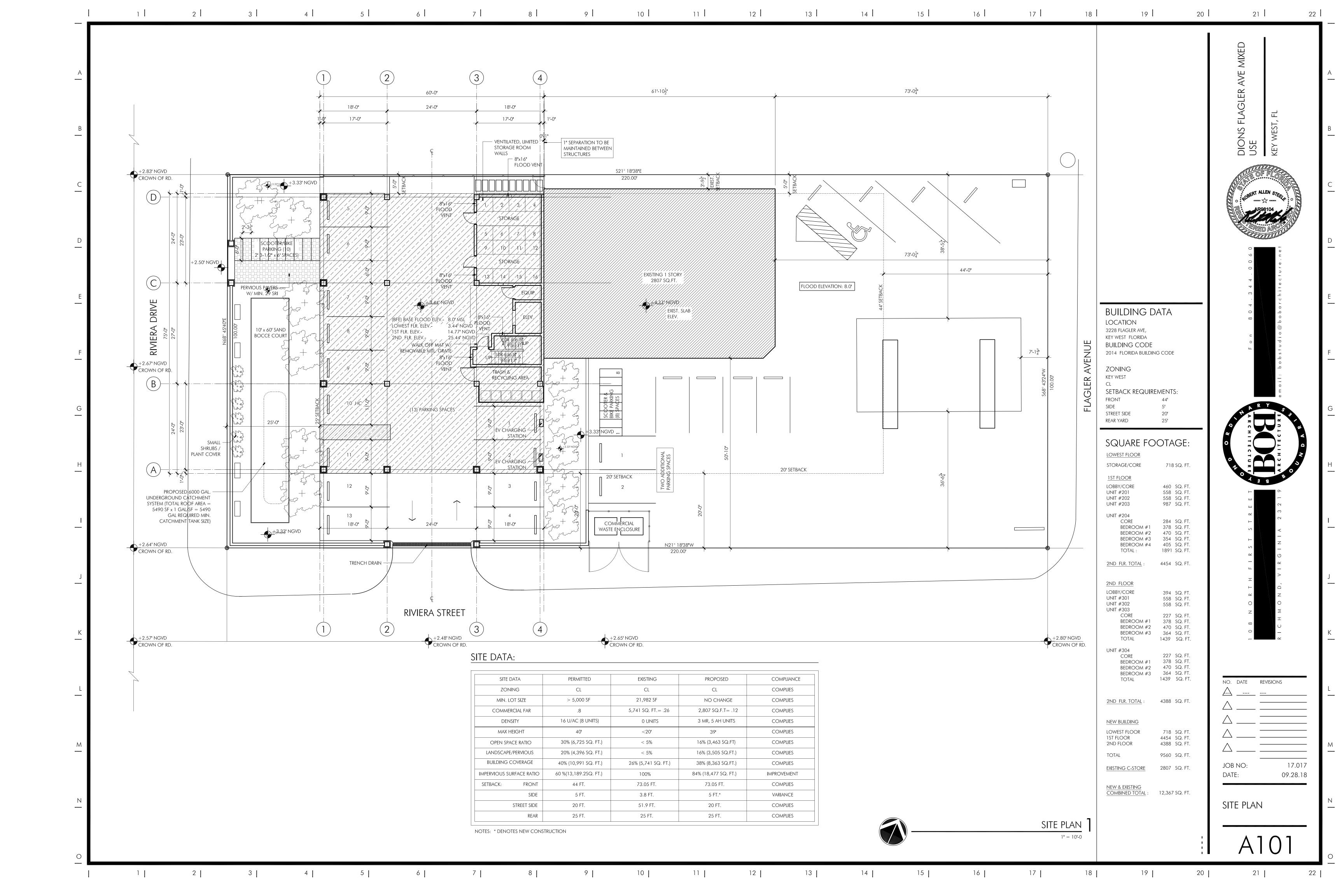
DATE OF MAP, MARCH 30, 2016.

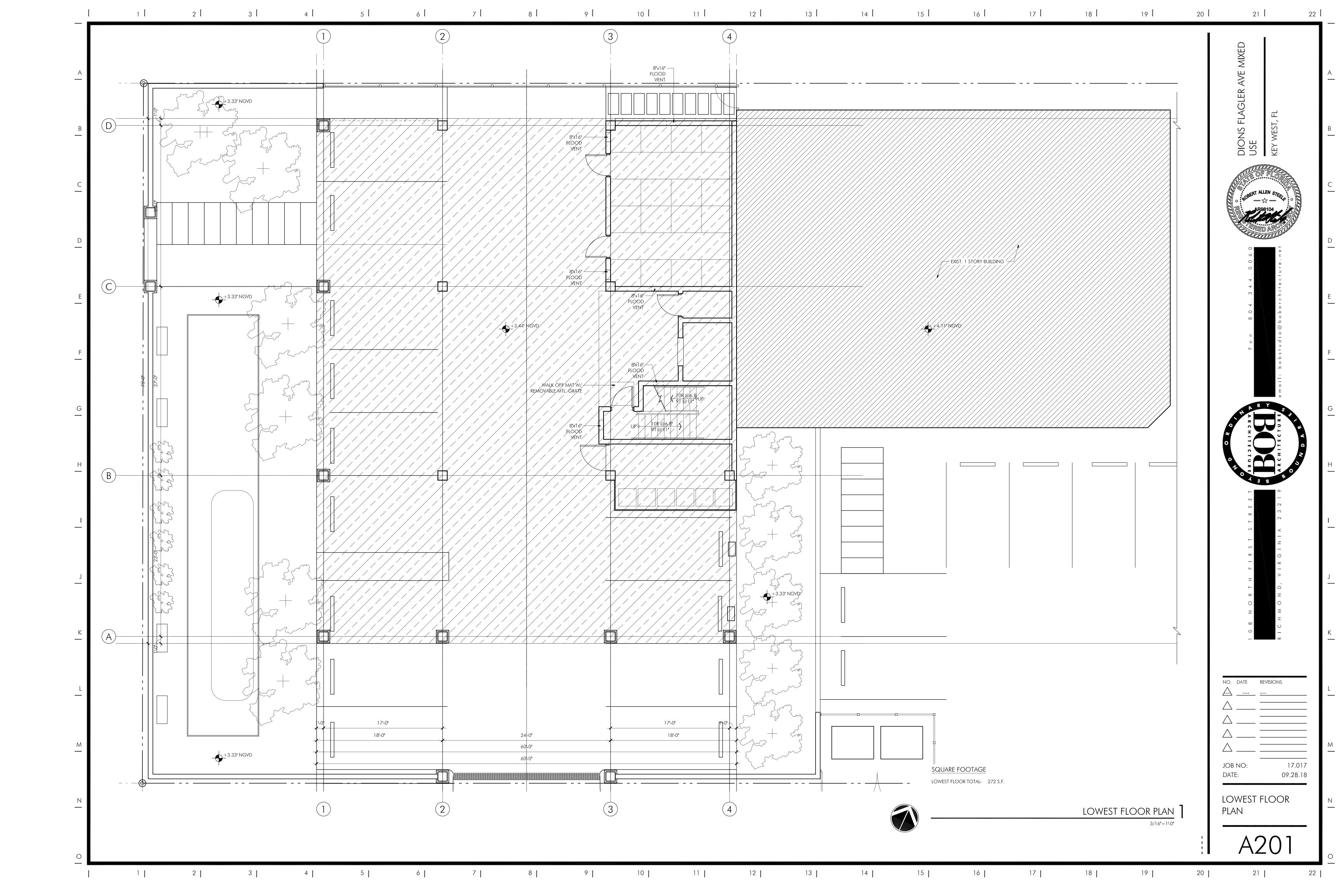
DELTAGE OF MARCH 30, 2





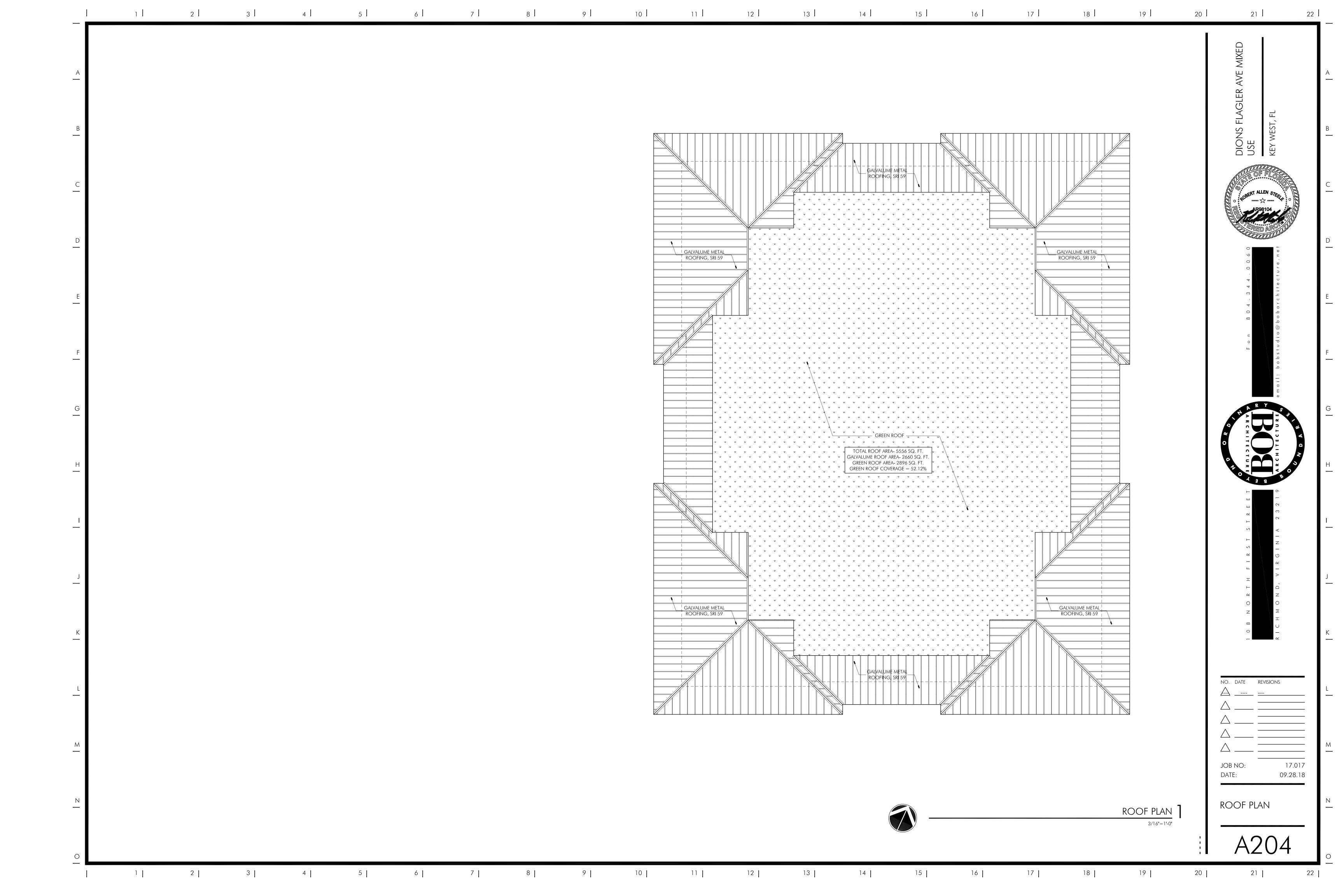






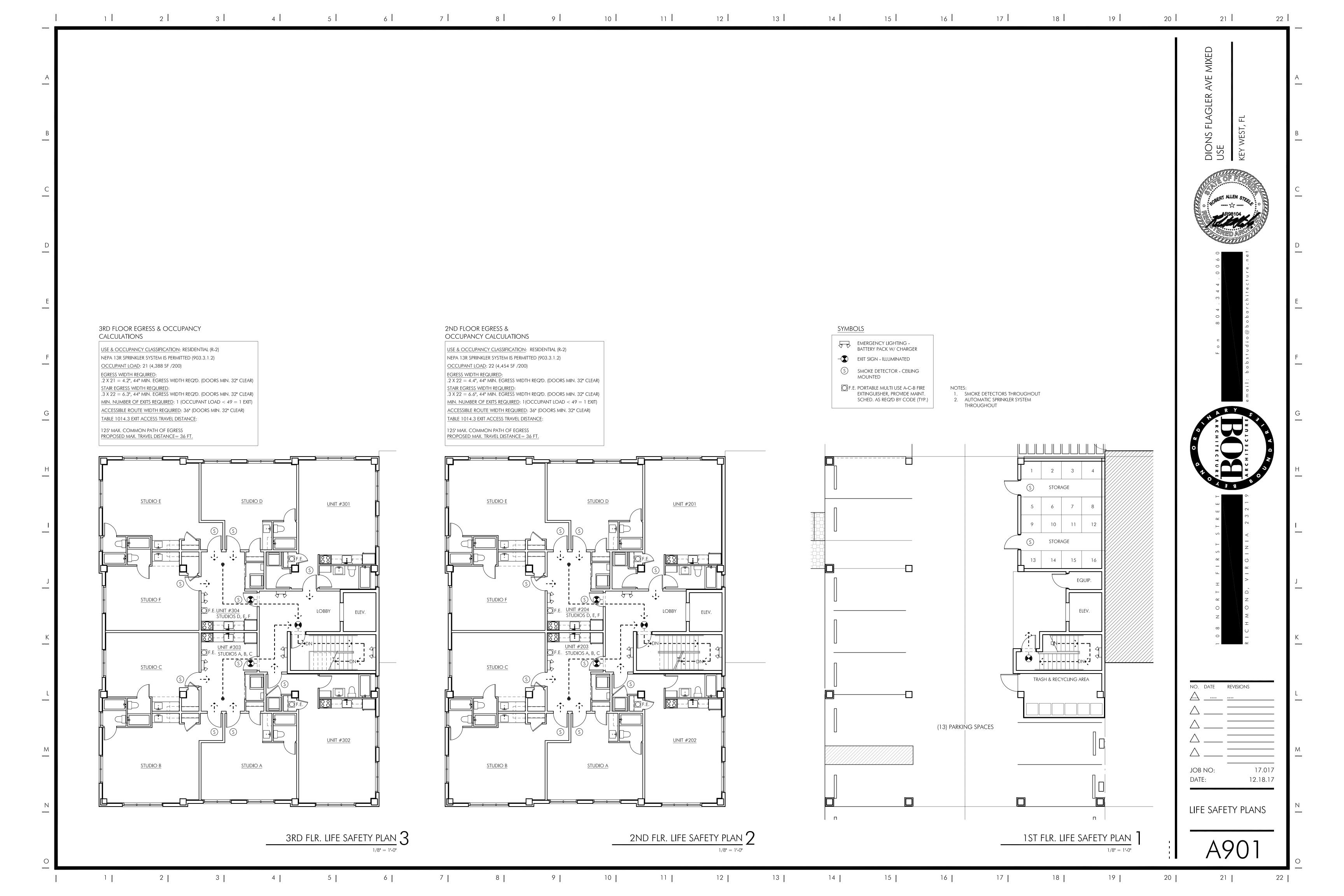


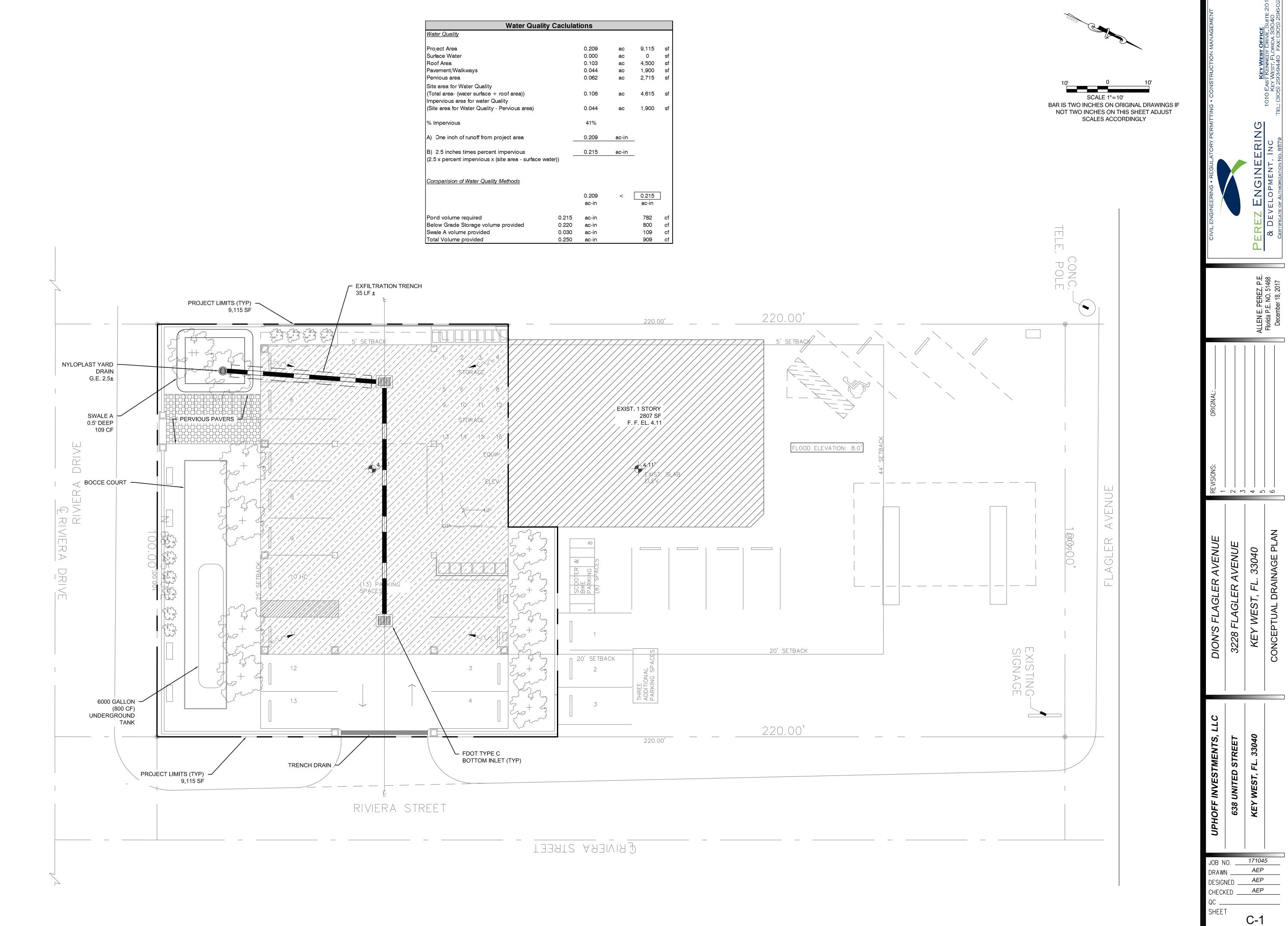


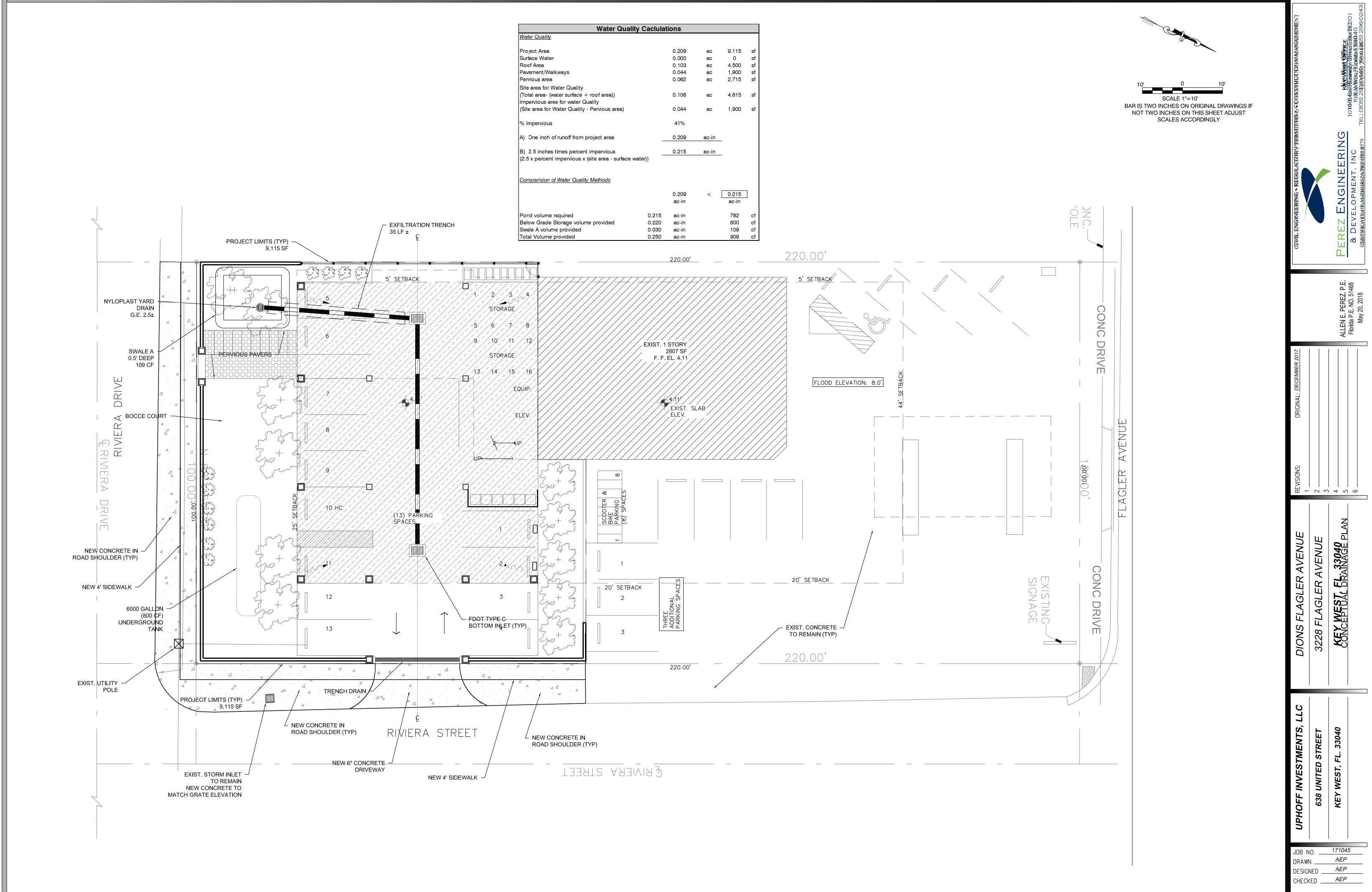




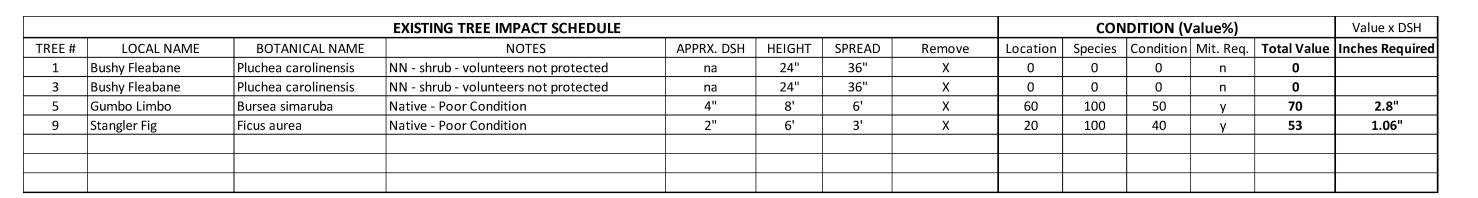






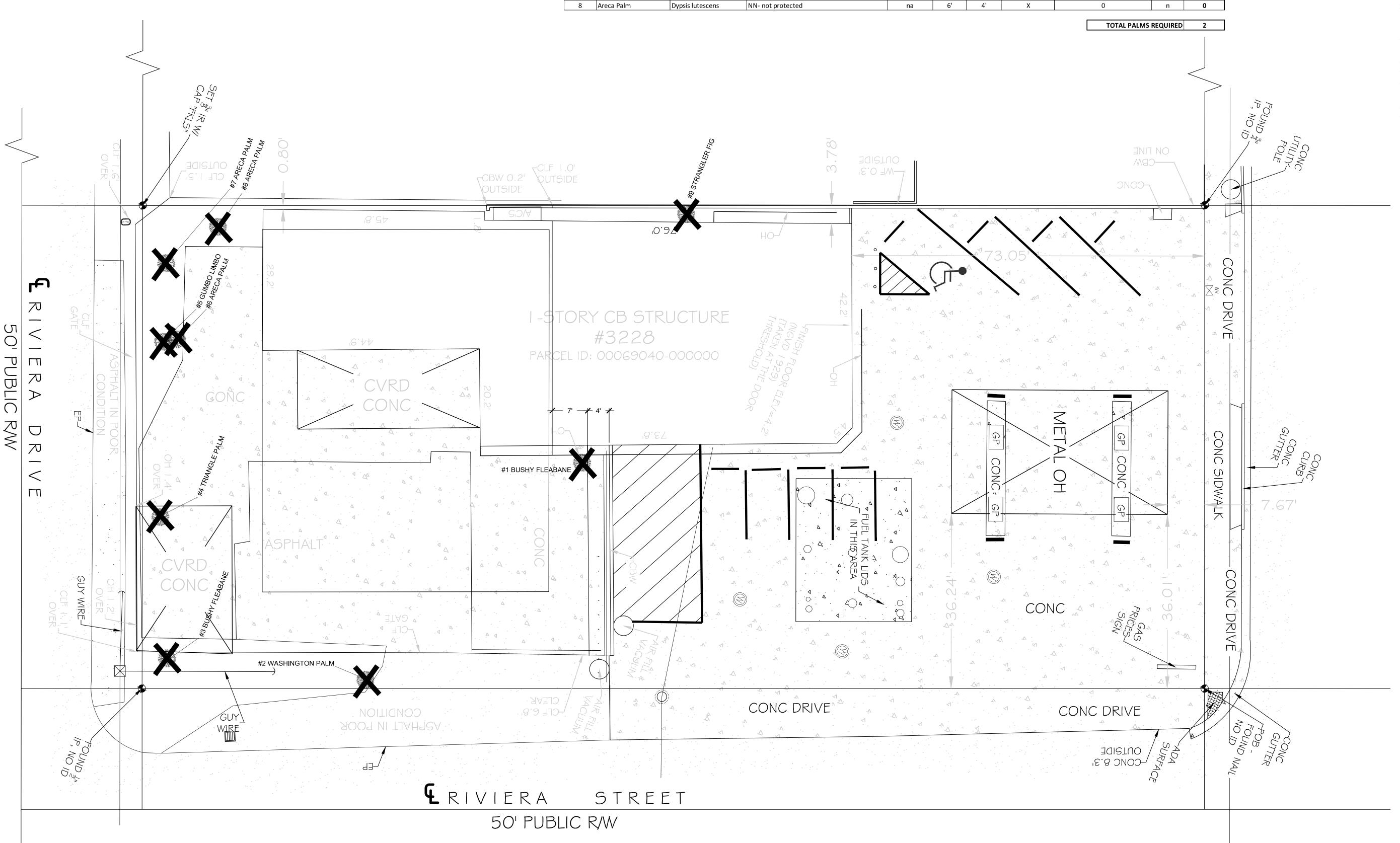


C-1

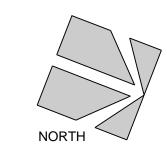



| TOTAL TREE MITIGATION INCHES REQUIRED | 3.86" |
|---------------------------------------|-------|

|        | EXISTING PALM IMPACT SCHEDULE |                      |                                |            |        |        |        | CONDITION (%)        |           |       |
|--------|-------------------------------|----------------------|--------------------------------|------------|--------|--------|--------|----------------------|-----------|-------|
| PALM # | LOCAL NAME                    | BOTANICAL NAME       | NOTES                          | APPRX. DSH | HEIGHT | SPREAD | Remove | Replacement Quantity | Mit. Req. | Total |
| 2      | Washington Palm               | Washingtonia robusta | NN - Replace w/4'+ Native Palm | 12"        | 10' oa | 10'    | Х      | 1                    | у         | 1     |
| 4      | Triangle Palm                 | Dypsis decaryi       | NN - Replace w/4'+ Native Palm | 12"        | 10' oa | 8'     | Χ      | 1                    | у         | 1     |
| 6      | Areca Palm                    | Dypsis lutescens     | NN- not protected              | na         | 6'     | 4'     | Χ      | 0                    | n         | 0     |
| 7      | Areca Palm                    | Dypsis lutescens     | NN- not protected              | na         | 6'     | 4'     | X      | 0                    | n         | 0     |



# FLAGLER AVENUE MIXED-USE KEY WEST, FL 33040





TAGLER AVE MIXED USE

DATE: 2.15.18

| REV | 'ISIONS: |               |  |
|-----|----------|---------------|--|
| No. | Date     | Notes         |  |
|     |          | REVISED TABLE |  |
| 2.  |          |               |  |
|     |          |               |  |
|     |          |               |  |
|     |          |               |  |
|     |          |               |  |
|     |          |               |  |
|     |          |               |  |

CONSTRUCTION DOCUMENTS

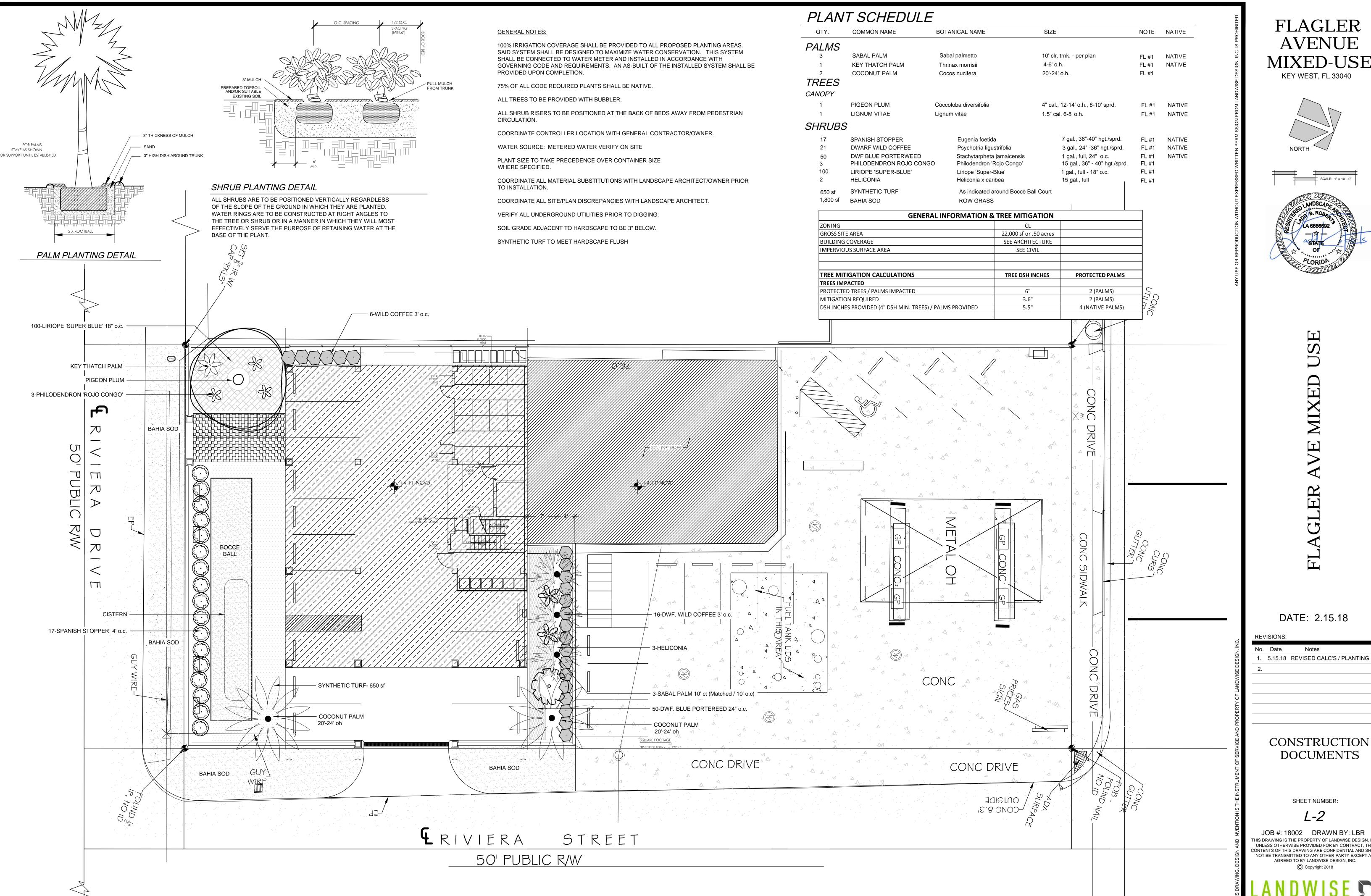
SHEET NUMBER:

JOB #: 18002 DRAWN BY: LBR

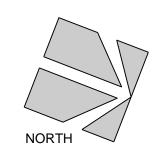
THIS DRAWING IS THE PROPERTY OF LANDWISE DESIGN, INC.
UNLESS OTHERWISE PROVIDED FOR BY CONTRACT, THE
CONTENTS OF THIS DRAWING ARE CONFIDENTIAL AND SHALL
NOT BE TRANSMITTED TO ANY OTHER PARTY EXCEPT AS
AGREED TO BY LANDWISE DESIGN, INC.

C Copyright 2018





FLAGLER **AVENUE** MIXED-USE KEY WEST, FL 33040





DATE: 2.15.18

MIXED

口

GLER

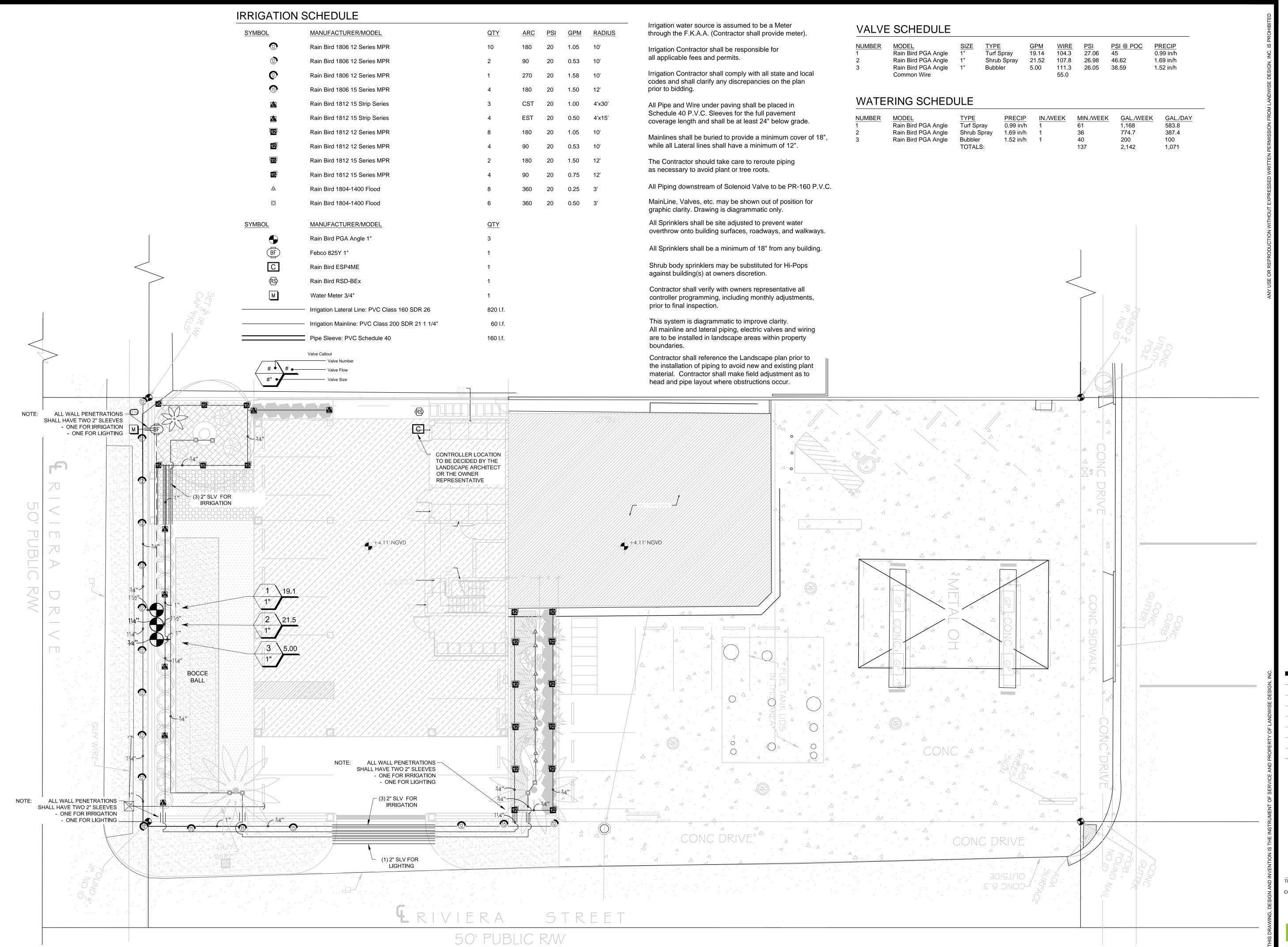
CONSTRUCTION **DOCUMENTS** 

SHEET NUMBER:

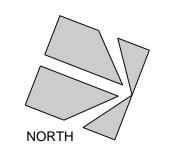
JOB #: 18002 DRAWN BY: LBR THIS DRAWING IS THE PROPERTY OF LANDWISE DESIGN, INC. UNLESS OTHERWISE PROVIDED FOR BY CONTRACT, THE CONTENTS OF THIS DRAWING ARE CONFIDENTIAL AND SHALL NOT BE TRANSMITTED TO ANY OTHER PARTY EXCEPT AS AGREED TO BY LANDWISE DESIGN, INC.

C Copyright 2018





FLAGLER
AVENUE
MIXED-USE
KEY WEST, FL 33040





FLAGLER AVE MIXED USE

DATE: 5.15.18

| REV | ISIONS: |       |  |
|-----|---------|-------|--|
| No. | Date    | Notes |  |
| 1.  |         |       |  |
| 2.  |         |       |  |
|     |         |       |  |
|     |         |       |  |
|     |         |       |  |
|     |         |       |  |
|     |         |       |  |

CONSTRUCTION DOCUMENTS

SHEET NUMBER:

JOB #: 18002 DRAWN BY: LBR

THIS DRAWING IS THE PROPERTY OF LANDWISE DESIGN, INC.
UNLESS OTHERWISE PROVIDED FOR BY CONTRACT, THE
CONTENTS OF THIS DRAWING ARE CONFIDENTIAL AND SHALL
NOT BE TRANSMITTED TO ANY OTHER PARTY EXCEPT AS
AGREED TO BY LANDWISE DESIGN, INC.

© Copyright 2018



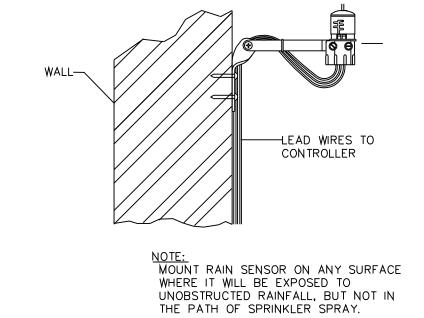
-USE PVC SCH. 40

BELOW GRADE.

TO CURB OR

WALK.

– 1/2" POLYETHYLENE FLEXIBLE TUBING, LENGTH AS REQUIRED.



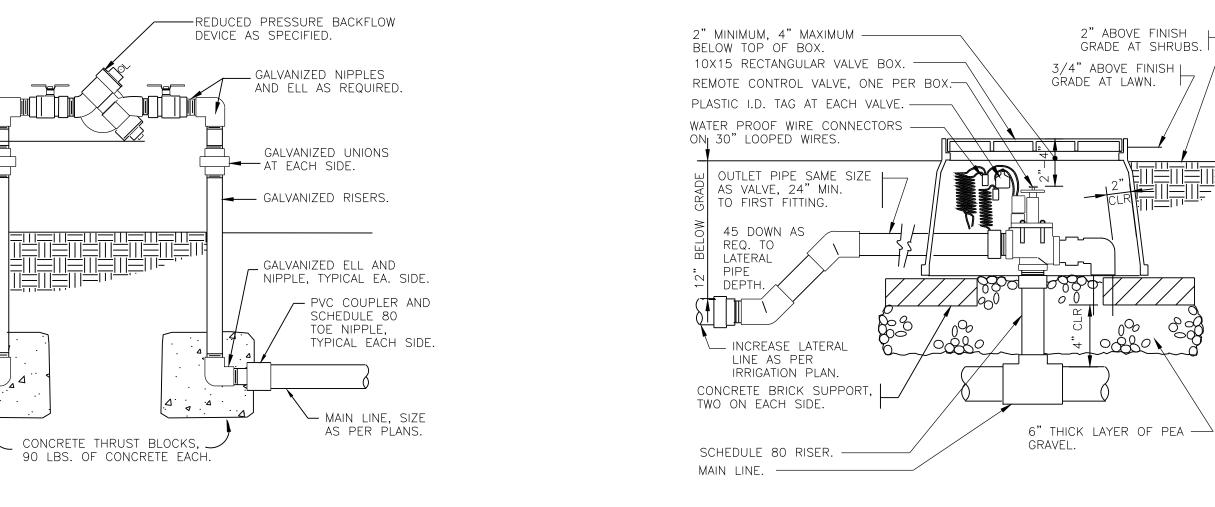
**RAIN SENSOR** 

PVC TEE (SXSXT) -

1/2" POLYETHYLENE FLEXIBLE -

TUBING, LENGTH AS REQUIRED.

OR ELL.





## WALL MOUNT CONTROLLER

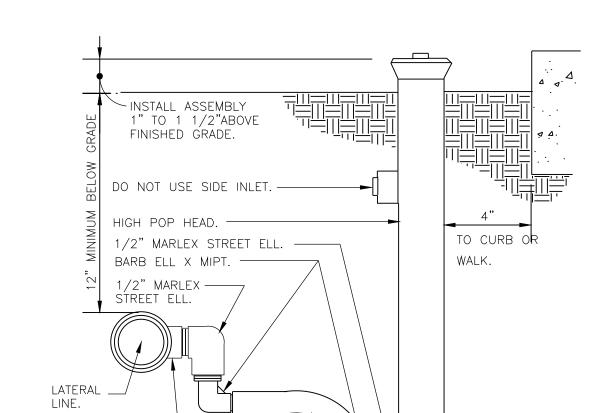
₹| TURF POP UP HEAD. —

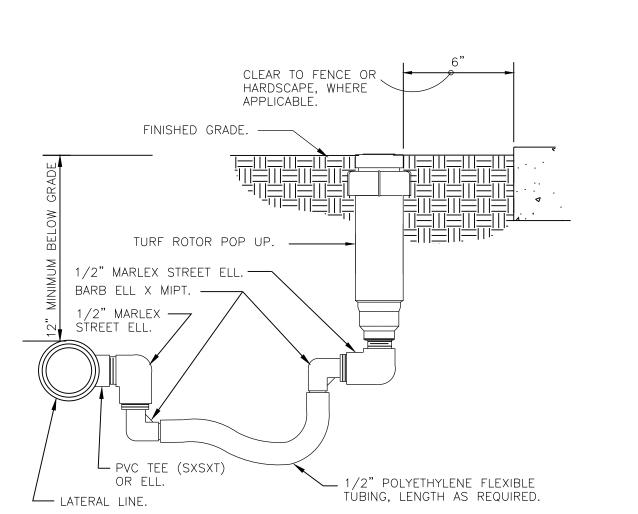
1/2" MARLEX —

STREET ELL.

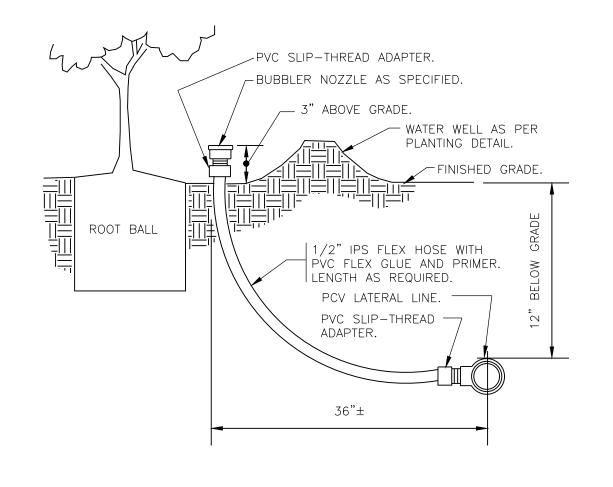
BARB ELL X MIPT. ——

1/2" MARLEX STREET ELL.





REDUCED PRESSURE BACKFLOW DEVICE



### TURF SPRAY FLEX ASSEMBLY

L PVC TEE (SXSXT)

OR ELL.

LATERAL LINE.



TURN ROTOR FLEX ASSEMBLY

SERVICE

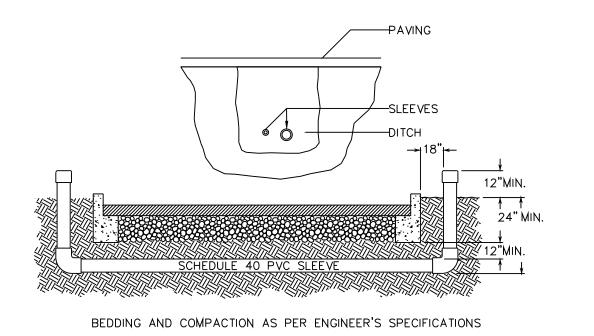
N.T.S.

SIDE.



DAYLIGHT SAVING TIME:

| STRIP WIRE | TE: FOR WIRE SIZES #14, #12 AND #10.  S APPROXIMATELY 1/2" FROM ENDS |
|------------|--|
|            | E NUT ONTO WIRE ENDS.  STEP 5  STRAP TOP TO CONNECTOR.               |



NOTES:

1. ALL PVC IRRIGATION SLEEVING TO BE SCH 40.

2. ALL JOINTS TO BE SOLVENT WELDED AND

3. WHERE THERE IS MORE THAN ONE SLEEVE,

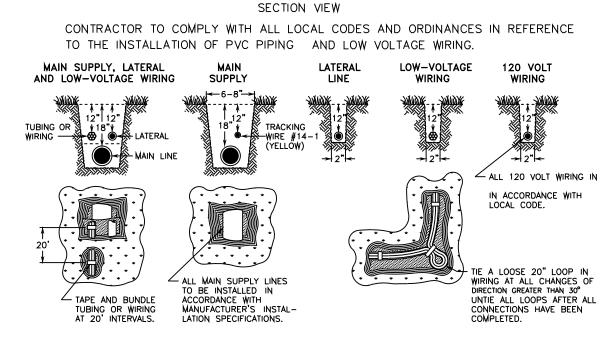
4. MECHANICALLY TAMP TO 95% PROCTOR.

EXTEND SMALLER SLEEVE TO 24" MIN. ABOVE

5. INSTALLER OF SLEEVES SHALL BE RESPONSIBLE TO LOCATE SLEEVES IF NOT PROPERLY INSTALLED.

WATERTIGHT.

FINISH GRADE.



2 TIMES THE DIAMETER OF THE PIPE WITHIN.

EASTERN STANDARD TIME: SLEEVE BELOW ALL HARDSCAPE ELEMENTS WITH SCHEDULE 40 PVC

**IRRIGATION SLEEVING** WIRE CONNECTION DETAIL



1. SYSTEM IS DIAGRAMMATIC TO IMPROVE CLARITY.
ALL MAINLINE AND LATERAL PIPING, ELECTRIC VALVES AND WIRING ARE TO BE INSTALLED IN LANDSCAPE AREAS AND WITHIN PROPERTY BOUNDARIES.

2. CONTRACTOR SHALL REFERENCE THE LANDSCAPE PLAN PRIOR TO THE INSTALLATION OF PIPING TO AVOID CONTACT WITH PLANT MATERIALS EXISTING OR NEW.

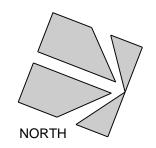
3. CONTRACTOR TO MAKE FIELD ADJUSTMENTS TO HEAD AND PIPE LAYOUT WHEN EXISTING OBSTRUCTIONS MAY OCCUR (SEE IRRIGATION NOTES AND SPECIFICATIONS).


4. THESE TIMINGS HAVE BEEN COMPILED USING THE MANUFACTURERS SPECIFICATIONS TO ACHIEVE 1.0 INCHES PRECIPITATION PER WEEK PRECISE WATERING TIMES MUST BE SITE DETERMINED BASED ON SEASON, RAINFALL ETC. PRECIPITATION RATES WILL ALSO VARY BASED ON THE ELEMENTS AND SEASONS.

HOUSES WITH ODD NUMBERED ADDRESSES OR NO ADDRESS WILL WATER ON WEDNESDAY & SATURDAY. HOUSES WITH EVEN NUMBERED ADDRESSES WILL WATER ON THURSDAY & SUNDAY. NON RESIDENTIAL ADDRESSES WILL WATER ON TUESDAY & FRIDAY.

HOUSES WITH ODD NUMBERED ADDRESSES OR NO ADDRESS WILL WATER ON SATURDAY. HOUSES WITH EVEN NUMBERED ADDRESSES WILL WATER ON SUNDAY. NON RESIDENTIAL ADDRESSES WILL WATER ON TUESDAY.







MIXED VE

DATE: 5.15.18


| REV | ISIONS: |       |  |
|-----|---------|-------|--|
| No. | Date    | Notes |  |
| 1.  |         |       |  |
| 2.  |         |       |  |
|     |         |       |  |
|     |         |       |  |
|     |         |       |  |
|     |         |       |  |
|     |         |       |  |

CONSTRUCTION **DOCUMENTS** 

SHEET NUMBER:

JOB #: 18002 DRAWN BY: LBR THIS DRAWING IS THE PROPERTY OF LANDWISE DESIGN, INC. UNLESS OTHERWISE PROVIDED FOR BY CONTRACT, THE CONTENTS OF THIS DRAWING ARE CONFIDENTIAL AND SHALL NOT BE TRANSMITTED TO ANY OTHER PARTY EXCEPT AS AGREED TO BY LANDWISE DESIGN, INC. C Copyright 2018





#### 3228 Flagler Avenue, Key West, Florida 33040 SITE VISIT





#### 3228 Flagler Avenue, Key West, Florida 33040 SITE VISIT



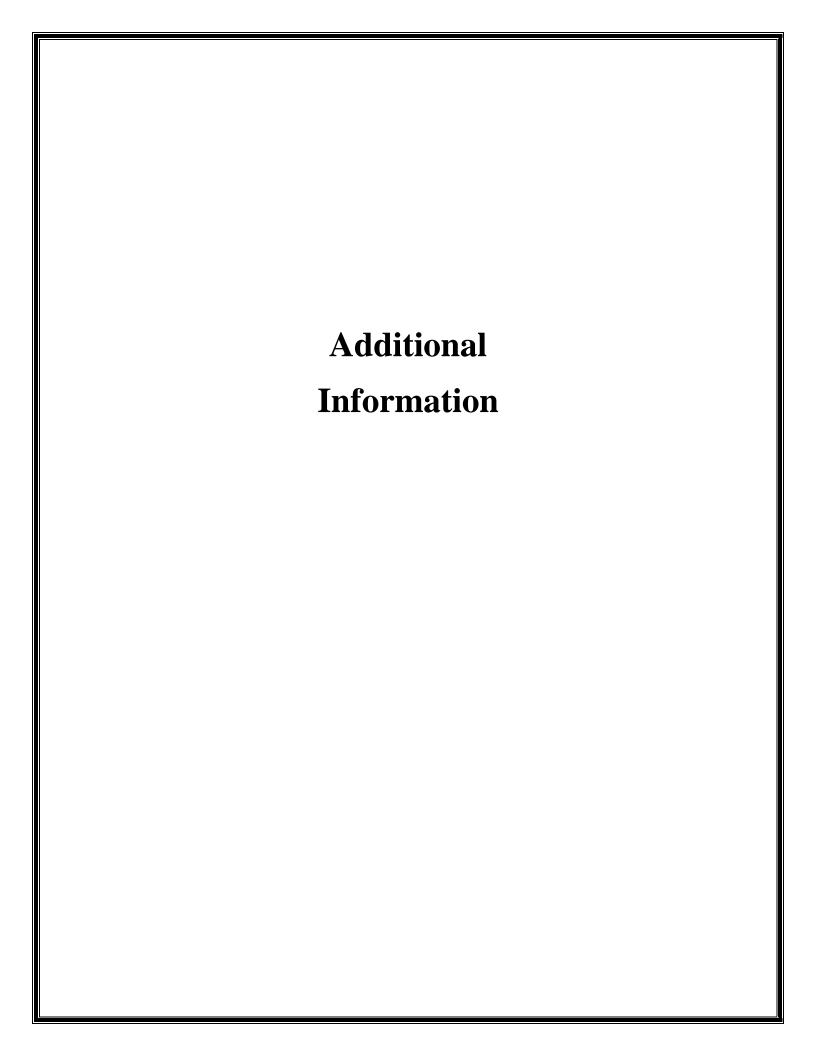




#### 3228 Flagler Avenue, Key West, Florida 33040 SITE VISIT







#### 

#### Summary

Parcel ID

00069040-000000

Account # Property ID 1072931 1072931

Millage Group

10KW

Location

3228 FLAGLER Ave, KEY WEST

Address Legal

KW RIVIERA SHORES SUBDIVISION PB3-148 THE EASTERLY 100FT OF BLK 2 OR85-361/362 OR1913-1679/81

Description

OR2781-1779/90 (Note: Not to be used on legal documents)

Neighborhood 31060

**Property Class** 

Subdivision

Sec/Twp/Rng

Affordable Housing

SERVICE STATION (2600) Riviera Shores Sub

33/67/25

No



#### Owner

LAND 10031 LLC

4900 W Hundred Rd Chester VA 23831

LAND 1701 LLC

LAND 8601 LLC

LAND 2708 LLC LAND 8351 LLC LAND 7009 LLC

LAND 2421 LLC

LAND 4027 LLC LAND 113 LLC

#### Valuation

|                            | 2017      | 2016      | 2015      | 2014      |
|----------------------------|-----------|-----------|-----------|-----------|
| + Market Improvement Value | \$509,042 | \$518,281 | \$606,551 | \$606,551 |
| + Market Misc Value        | \$52,225  | \$52,464  | \$10,860  | \$9,992   |
| + Market Land Value        | \$317,130 | \$317,130 | \$317,130 | \$306,900 |
| = Just Market Value        | \$878,397 | \$887,875 | \$934,541 | \$923,443 |
| = Total Assessed Value     | \$878,397 | \$887,875 | \$934,541 | \$923,443 |
| - School Exempt Value      | \$0       | \$0       | \$0       | \$0       |
| = School Taxable Value     | \$878,397 | \$887,875 | \$934,541 | \$923,443 |

#### Land

| Land Use              | Number of Units | Unit Type   | Frontage | Depth |
|-----------------------|-----------------|-------------|----------|-------|
| COMMERCIAL DRY (100D) | 22,000.00       | Square Foot | 100      | 220   |

#### **Commercial Buildings**

Style Gross Sa Ft 1 STY STORE-B / 11B

Finished Sq Ft

6 520 4.844

Perimiter

0

Stories

Interior Walls **Exterior Walls** 

C.B.S. 400 ()

Quality Roof Type Roof Material

C.B.S.

0

Exterior Wall1 Exterior Wall2

Foundation

Interior Finish **Ground Floor Area** 

Floor Cover

**Full Bathrooms** 

Half Bathrooms

**Heating Type** Year Built

1969

Year Remodeled

Effective Year Built 1995

Condition

CPF

Description CARPORT FIN Sketch Area

Finished Area

Perimeter 0

Code

CAD

DETACHED CAN

576 1,100 0 0

0

| Code<br>FLA | Description<br>FLOOR LIV |            | Sketch Are<br>4,844 | a Finish<br>4,844 | ned Area             | Perimeter<br>0                 |                                 |   |  |
|-------------|--------------------------|------------|---------------------|-------------------|----------------------|--------------------------------|---------------------------------|---|--|
| TOTAL       | , LOOKEIV                | / INC./ I  | 6,520               | 4,844             |                      | 0                              | _                               |   |  |
| vd Itoma    |                          |            |                     |                   |                      |                                |                                 |   |  |
| rd Items    |                          |            |                     |                   |                      |                                |                                 |   |  |
| Description |                          |            |                     | r Built           | Roll Y               | ear                            | Quantity                        | Units   | Grade  |
| CARPORT     |                          |            | 199                 |                   | 1996                 |                                | 1                               | 630 SF  | 1  |
| CHLINK      | ENCE                     |            | 197                 |                   | 1979                 |                                | 1                               | 1560 SF   | 1  |
| FENCES      |                          |            | 197                 |                   | 1980                 |                                | 1                               | 210 SF  | 4  |
| ASPHALT     | PAVING                   |            | 197                 |                   | 1980                 |                                | 1                               | 2300 SF   | 2  |
| FENCES      |                          |            | 197                 |                   | 1980                 |                                | 1                               | 390 SF  | 4  |
| PATIO       |                          |            | 198                 |                   | 1986                 |                                | 1                               | 9935 SF   | 2  |
| PATIO       |                          |            | 196                 | 9                 | 1970                 |                                | 1                               | 680 SF  | 1  |
| les         |                          |            |                     |                   |                      |                                |                                 |   |  |
| Sale Date   | Sale Price               | Instru     | ıment               | Instrument        | Number               | Deed Book                      | Deed Page                       | Sale Qualification  | Vacant or Improved   |
| 2/8/2016    | \$20,750,0               | 000 Warra  | anty Deed           |                   |                      | 2781                           | 1779                            | 37 - Unqualified  | Improved   |
| rmits       |                          |            |                     |                   |                      |                                |                                 |   |  |
| NI.         | D. I.                    | Date       | - produced and a    |                   |                      |                                |                                 |   |  |
| Number      | Date Issued              | Completed  | Amount              | Permit Type       |                      |                                |                                 |   | Note   |
| 08-4497     | 5/4/2009                 | 8/13/2008  | \$2,700             | Commercial        |                      |                                |                                 |   | RE-DECK METAL AWN  |
| 08-4497     | 5/4/2009                 | 11/7/2009  | \$2,700             | Commercial        | RE-D                 | ECK METAL AW                   | /NING WITH 2 X                  | 4 BLOCKING AND 5/8" P   | PLYWOOD. CONSTRUCT 4<br>PARAPET W.   |
| 08-4379     | 12/12/2008               | 11/20/2008 | \$53,500            | Commercial        |                      |                                |                                 | NEW FI  | AT ROOF TO NEW ADDIT   |
| 08-4379     | 12/12/2008               | 5/1/2009   | \$53,500            | Commercial        | NEW FI               | LAT ROOF TO N                  | EW ADDITION 1                   | 500 SF AND REMOVE AN  | ND REPLACE ADJACENT F<br>ROOF 500 SF. NEW FLASHI   |
| 08-4497     | 12/12/2008               | 8/13/2009  | \$2,700             | Commercial        | RE-DEC               | K METAL AWNI                   | ING WITH 2X4 B                  |   | VOOD, CONST. 46LF PARA   |
| 08-4492     | 12/10/2008               | 4/16/2009  | \$5,800             | Commercial        |                      |                                |                                 | CHANGE OUT 5 TO   | W<br>ON ROOF TOP PACKAGE U   |
| 08-4492     | 12/10/2008               | 5/1/2009   | \$5,800             | Commercial        |                      |                                |                                 |   | ON ROOF TOP PACKAGE U  |
| 08-4379     | 12/2/2008                | 5/1/2009   | \$53,500            | Commercial        | REMOVE 7 RE          | EPLACE 4300 SF                 |                                 |   | T-UP ROOF MODIFIED WH<br>NSTALL NEW TAPER SYST   |
| 08-3318     | 9/6/2008                 | 11/7/2008  | \$22,477            | Commercial        |                      |                                | LUMNS, TIE BEAI                 | M. DRILL NEW AUGER HI<br>16 SF OF BLOCK. FASTEN                           | OLES AND POUR CONCRE<br>N 30 LB HURRICANE CLIPS  |
| 08-1452     | 6/13/2008                | 5/1/2009   | \$98,574            | Commercial        | SHORING<br>WHILE     | G TO SUPPORT F<br>PERFORMING [ | ROOF STRUCTUI<br>DEMO. REBUILD  | ALL & DETERIORATED TI<br>RE & AVOID JEOPARDIZI<br>ING 102 LF OF BLOCK W   | R INTERIOR CONCRETE SL<br>IE BEAM. INSTALL ADEQUA<br>ING STRUCTURAL INTEGR<br>/ALL , TIE BEAMS, JAMBS A<br>R WALL & ROOF STRUCTU |
| 08-1452     | 6/13/2008                | 7/23/2009  | \$98,574            | Commercial        |                      |                                |                                 | STUCC   | CO ENTIRE NEW STRUCTU<br>IE BEAM. INSTALL ADEQU  |
|             |                          |            |                     |                   | SHORING<br>WHILE PER | G TO SUPPORT F<br>RFORMING DEN | ROOF STRUCTUI<br>MO & REBUILDIN | RE & AVOID JEOPARDIZI<br>IG OF 102LF OF BLOCK V<br>IPS TO EXISTING CENTEI | ING STRUCTURAL INTEGR<br>WALL, TIE BEAMS, JAMS, A<br>R WALL & ROOF STRUCTU<br>CO ENTIRE NEW STRUCTU                              |
| 08-1454     | 6/13/2008                |            | \$5,100             | Commercial        |                      |                                |                                 |   | MP SERVICE, 1 A/C HOOK   |
| 08-1455     | 6/13/2008                | 11/17/2008 | \$7,975             | Commercial        |                      | RELOCATE E                     | EXISTING BATHE                  | ROOMS & REPLACE EXIST   | TING SEWER & WATER LIN   |
| 06-0102     | 1/9/2006                 | 7/26/2006  | \$10,900            | Commercial        |                      |                                | UPGRADE                         |   | ND EMERGENCY GENERAT   |
| 05-5714     | 12/28/2005               | 7/26/2006  | \$54,907            | Commercial        |                      |                                |                                 | REPLACE TANKS   | & LINE DISPEJSERS & PUN  |
| 04-2136     | 7/29/2004                | 12/13/2004 | \$109,500           | Commercial        |                      |                                |                                 |   | INT RENOV & RC   |
| 0101402     | 3/28/2001                | 10/5/2001  | \$6,000             | Commercial        |                      |                                |                                 |   | 15 SQS BUIL  |
| 0002807     | 9/12/2000                | 12/20/2000 | \$1,500             | Commercial        |                      |                                |                                 |   | KITCHEN REPA   |
| 0000142     | 1/18/2000                | 7/18/2000  | \$1,400             | Commercial        |                      |                                |                                 |   | KITCHEN FIRE SYST  |
| 9803462     | 11/4/1998                | 12/31/1998 | \$4,000             | Commercial        |                      |                                |                                 |   | REPLS  |
| 9802974     | 9/28/1998                | 12/31/1998 | \$12,000            | Commercial        |                      |                                |                                 |   | REPL STORM DAM RO  |
| 9801407     | 5/5/1998                 | 11/3/1998  | \$4,000             | Commercial        |                      |                                |                                 |   | REMVE/REPL CA2 RC  |
| 9801188     | 4/13/1998                | 11/3/1998  | \$1                 | Commercial        |                      |                                |                                 | F   | REPL DISPENSERS PER PLA  |
| 9800327     | 2/18/1998                | 11/3/1998  | \$2,000             | Commercial        |                      |                                |                                 |   | REPL GAS DISPENS   |
| 9701509     | 5/1/1997                 | 7/1/1997   | \$4,000             | Commercial        |                      |                                |                                 |   | INSTALL ROOF FOR C   |
|             |                          |            | E 4 000             | Commercial        |                      |                                |                                 |   | CHANCEOUTZETON   |

Sketches (click to enlarge)

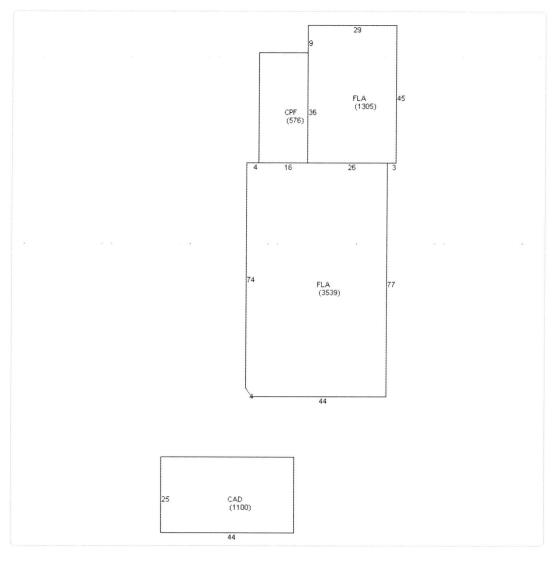
M943888 11/1/1994 12/1/1994 \$4,000

B933403 12/1/1993 12/1/1994 \$25,000 Commercial

Commercial

CHANGEOUT 7.5 TON AC

REPLACE UNDERGRD TANK



#### Photos





#### Мар



No data available for the following modules: Buildings, Mobile Home Buildings, Exemptions.

The Monroe County Property Appraiser's office maintains data on property within the County solely for the purpose of fulfilling its responsibility to secure a just valuation for ad valorem tax purposes of all property within the County. The Monroe County Property Appraiser's office cannot guarantee its accuracy for any other purpose. Likewise, data provided regarding one tax year may not be applicable in prior or subsequent years. By requesting such data, you hereby understand and agree that the

Last Data Upload: 6/12/2018, 4:03:42 AM

Developed by