STAFF REPORT

DATE: May 29, 2019


RE: 627 Caroline Street (permit application # T2019-0103)

FROM: Karen DeMaria, City of Key West Urban Forestry Manager

An application was received requesting the removal of **(1) Strangler Fig tree**. A site inspection was done and documented the following:


Tree Species: Strangler Fig (Ficus aurea)


























Diameter: 14.3"

Location: 80% (rear yard)

Species: 100% (on protected tree list)

Condition: 40% (poor, primarily aerial roots with decay in what appears to

be a main trunk area. poor structure)

Total Average Value = 73%

Value x Diameter = 10.4 replacement caliper inches

Additional Information

STAFF REPORT

DATE: October 5, 2018

RE: 627 Caroline Street Site Visit

A site visit was done on September 25, 2018 regarding the redevelopment of an existing residence. Below is documentation regarding trees on the property.



Large Spanish Lime tree (Tree #1) on the property. Care should be taken regarding any digging within 10 ft of this tree. Plans show a turf block driveway which should work well with the tree roots.



Royal Poinciana tree (Tree #2) located the front of the property. Plans show no work or impacts in this area.




Left side yard area contains some young Ficus and Royal Ponciana seedlings. At this time, none of the vegetation in this area is regulated.



Immediately behind the house on the left side there is a Laurel Fig tree (Tree #3). This tree measure less than 24" diameter and is therefore is not regulated. Therefore, no permit is required to remove this tree.




Root system of Tree #3 partially uplifted.



Tree #3 Laurel Ficus tree- not regulated






Backyard fence line area contains what appears to be a protected Strangler Fig tree (Tree #4), some areca palms (not regulated), and a large Royal Poinciana tree (Tree #5). Since the area is very overgrown it is hard to distinguish what is exactly there. Plans do not show any impacts in this area. The Royal Poinciana seedlings all around the back yard are not regulated.



Tree #4




View looking down rear property line area.

Photo below shows the right rear corner of the back yard. Due to over growth it is hard to distinguish what is actually growing.

Tree #6, a Ficus benjamina, is not regulated-no permit is needed to remove this tree. There is a clump of Areca palms growing along the right property line (Tree #7). Areca Palms are not regulated-no permit is required for their removal.



Tree #7





Looking toward the rear right property line, there is a tall regulated fan palm immediately behind the house (Tree #8). Plans show this palm to remain.



Along the right property line there are several tall, regulated Fan palms (Trees #9). Plans are not clear as to what will happen with these palms. Their removal will require a permit from the Tree Commission but it is a staff approval process.

Karen DeMaría Urban Forestry Manager Certified Arborist City of Key West

Application



Tree Permit Application



removal

2019-0103

palm 2019-0104 remaral 2019

5dtc	_
Fleese Clearly Frint All Information unless indicated otherwise.	
Tree Address 627 CAROLINE ST	
TO STAND LIFE OF THE PARTY OF T	_
	-
	14
() official () official ()	
Reason(s) for Application:	
() REMOVE () Tree Health (※) Safety (※) Other/Explain below	
() TRANSPLANT () New Location () Same Property () Other/Explain below	
() HEAVY MAINTENANCE () Branch Removal () Crown Cleaning/Thinning () Crown Reduction	
Additional THIS IS A HISTORIC RONDVATION AND THE WASHINGTON	
Information PALM IS IN THE MIDDLE OF THE YARD. THE STRA	sales
and Explanation FIG ISIN THE COENTR OF THE PROPERTY GROWING O	ive
FUNCE LINES AND CREMENT ISSUES ON MUCHIPED AREMS	
Property Owner Name SANTIND SALVATORS	
Property Owner eMail Address CASFE - Roma @ DUTLOCK . FR	
Property Owner Mailing Address 621 GAROLINE ST	
Property Owner Mailing City Key Wist State FL Zip 33040	
Property Owner Phone Number 3 (360) 199 - 7743	
Property Owner Signature	
Representative Name BRIAN OLSON OR OWNER	
Representative email Address observers observers o hotmail am olson drafting	
Representative Mailing Address 31 Percent Lal Services e	notina
Representative Mailing City 60 West State FL Zip 33040	
Representative Phone Number (305) 433 - 0654	
NOTE: A Tree Representation Authorization form must accompany this application if someone other than	the
owner will be representing the owner at a Tree Commission meeting or picking up an issued Tree Permit.	
Tree Representation Authorization form attached <><< Sketch location of tree in this area including cross/corner Street >>>>	()
	-
STRANGULE Please identify tree(s) with colored tape **Pach **Pach **The property of the pro	
A Palm K	
X 8 . I S . M. com &	
X 3 0 1 1 1 1 1 1 1 1 1 1 1 1 1 1 1 1 1 1	
8 to the	
20 25 1 621 627 627 621 627 621 631 631 631 621 621 621 621 627 621 621 621 621 621 621 621 621 621 621	>
Standard County of the	
0 1 3 5	

CAROLINE ST. If this process requires blocking of a City right-of-way, a separate ROW Permit is required. Please contact 305-809-3740.

Updated: 02/22/2014



Tree Representation Authorization

Attendance at the Tree Commission meeting on the date when your request will be discussed is necessary in order to expedite the resolution of your application. This Tree Representation Authorization form must accompany the application if the property owner is unable to attend or will have someone else pick up the Tree Permit once issued.

Please Clearly Print All Information unless indicated otherwise.

	스 전 그렇다면 내 회사에 나가 내 비를 하면 하시다. 이번 바로 바로 가는 바로 하지만 하게 되어 하시다.
Tree Address	627 CAROLINE ST.
Property Owner Name Property Owner eMail Address Property Owner Mailing Address Property Owner Mailing City Property Owner Phone Number Property Owner Signature	COFFEROMAD PSMY.ED
Representative Name Representative eMail Address Representative Mailing Address Representative Mailing City	BRIAN OLSON OLSON DENTIFICATION SOLVES @ MOTHER, CON 1107 KEY PLAZA # 436 KEY WEST State FL Zip 33040
Representative Phone Number	
property at the tree address above lis is there is any questions or need acce Property Owner Signature	CAP
The forgoing instrument was acknowled	edged before me on this 3 day May 2019.
By (Print name of Affiant) produced Pass port	who is personally known to me or has as identification and who did take an oath.
NOTARY PUBLICATION OF SIGN Name:	Notary Public - State of Florida (seal)
Print Name: Jouley. Dee	SC
My Commission Expires: October :	31, 2 Comments of the second
	JOELLE Y. DEESE Commission # GG 272956 Expires October 31, 2022 Randed Thry Toys Feig Registers 800,385 7010

Detail by Entity Name

Florida Limited Liability Company 627 CAROLINE LLC

Filing Information

Document Number

L18000106094

FEI/EIN Number

N/A

Date Filed

04/27/2018

Effective Date

04/26/2018

State

FL

Status

ACTIVE

Principal Address

627 CAROLINE STREET KEY WEST, FL 33040

Mailing Address

221 Simonton Street KEY WEST, FL 33040

Changed: 03/01/2019

Registered Agent Name & Address

OROPEZA, GREGORY 221 SIMONTON STREET KEY WEST, FL 33040

Authorized Person(s) Detail

Name & Address

Title AMBR

SALVATORE, CELIA 627 CAROLINE STREET KEY WEST, FL 33040

Annual Reports

Report Year

Filed Date

2019

03/01/2019

Document Images

03/01/2019 - ANNUAL REPORT

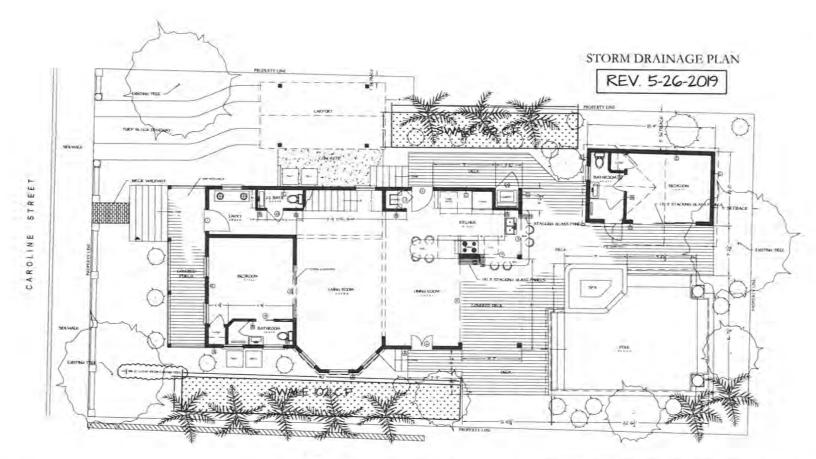
View image in PDF format

04/27/2018 - Florida Limited Liability

View Image in PDF format

Force Experimental State Descript Exceptions





SITE / STRUCTURE ELEVATION INFORMATION

All Site and Structure Work to Comply with Flood Resistant Design and Construction (ASCE 24-14)

BASE FLOOD ELEVATION	AE-G
FRM date	02/18/2005
ELEVATION REFERENCE	NGVD - 1929
VERTICAL DATUM	NGVD29
CROWN OF ROAD (C.L. CAROLINE ST.)	45
EXISTING FINISH FLOOR ELEVATION	53
PROPOSED FINISH FLOOR ELEVATION	8.0



SITE / IST FLOOR PLAN (PROPOSED)

STORM DRAINAGE CALCULATIONS & NOTES

MINIMUM REQUIRED STORM DRAINAGE / SWALE

TOTAL IMPERVIOUS AREA' = 2,270 SF

2,270 SF X 0.08 = 181 C.F. OF SWALE REQUIRED 5-0' WIDE X 1-0' DEEP + 25 S.F. CROSS SECTIONAL AREA 25 SF X 73:0' LENGTH - 182 CF OF VOLUME

Multiple swales total volume to be minimum of 182 C.F.

*All runoff shall be directed to proposed swales by gutters, lot grading or other approved methods: *Minimum swale(s) depth shall be [2", with minimum side slope of 4 *All swales shall be stabilized by gravel or grass.

Karen DeMaria

From: Karen DeMaria

Sent: Wednesday, May 1, 2019 1:08 PM

To: 'olsondraftingservices@hotmail.com'; 'caffe-roma@outlokk.fr'

Cc: Megan Miller

Subject: RE: 627 Caroline Street tree removal permit application

At this time, since I have not heard from the property owner and I do not have a representation form allowing Brian to speak on behalf of the tree and property, I will place the tree removal application on hold until I hear from the property owner and/or Brian regarding the placement of the file on to the Tree Commission agenda.

Sincerely,

Karen

From: Karen DeMaria

Sent: Wednesday, April 24, 2019 2:56 PM

To: olsondraftingservices@hotmail.com; caffe-roma@outlokk.fr

Cc: Megan Miller < mmiller@cityofkeywest-fl.gov>

Subject: 627 Caroline Street tree removal permit application

All:

In order for me to place the application to remove the strangler fig tree on the May 13 Tree Commission agenda I need a letter of representation form signed and notarized in my office by April 30. I have attached a copy of the form for your use.

If Mr. Salvatori plans on attending the meeting and representing himself and the tree I need an e-mail that states so. Someone must attend the meeting and before I place this on the agenda, I want to make sure that someone will attend the meeting and that person is authorized to speak on behalf of the tree and property.

Sincerely,

Karen

Karen DeMaria
Urban Forestry Manager
Certified Arborist
City of Key West Planning Department
1300 White Street, Key West, FL 33040
305-809-3768