

Historic Architectural Review Commission Staff Report for Item 8

To: Chairman Bryan Green and Historic Architectural Review

Commission Members

From: Enid Torregrosa, MSHP

Historic Preservation Planner

Meeting Date: July 24, 2019

Applicant: Matthew Stratton, Architect

Application Number: H2019-0026

Address: #710 Bakers Lane

Description of Work

Removal of overhangs and covered porch to existing accessory structure at rear.

Site Facts

The house under review is a contributing resource to the historic district. Build circa 1901, the house has been abandoned and neglected for decades. Historically the one story house was designed with an L shape porch wrapping its front and east side elevations. Between 1948 and 1962, the side of the porch was enclosed. The rear portion of the building was demolished and inappropriate stone veneer has covered the rear and portions of the front enclosed porch. The carport, swimming pool, brick deck, and rear accessory structures are all non-historic. Exiting doors and windows are not original.

Ordinances Cited on Review

• Section 102-217 (2), demolition for non-contributing or non-historic structures of the Land Development Regulations.

Staff Analysis

A Certificate of Appropriateness is under review for the demolition of overhangs and a covered porch of an accessory structure at the rear of the lot. Such elements are non-historic structures. The historic architectural review commission shall not issue a certificate of appropriateness that would result in:

(1) Removing buildings or structures that are important in defining the overall historic character of a district or neighborhood so that the character is diminished:

It is staff's opinion that the removal of the non- historic elements will not jeopardize the historic character of the house or the neighborhood. The rear accessory structure is not character-defining feature of the site.

(2) Removing historic buildings or structures and thus destroying the historic relationship between buildings or structures and open space;

The structures under review are not historic.

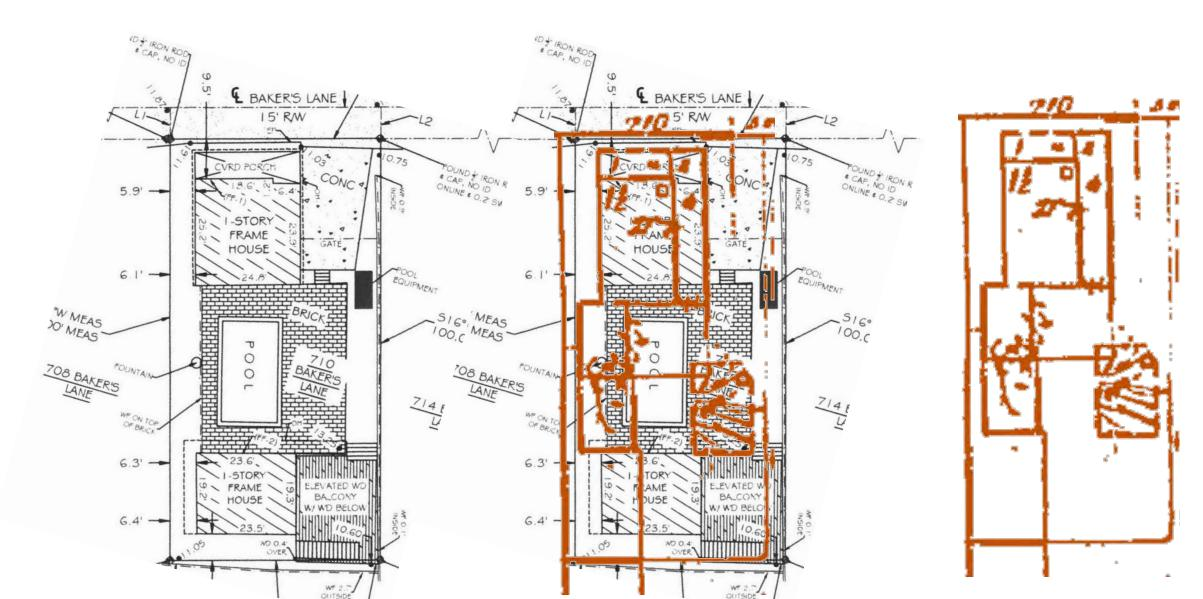
(3) Removing an historic building or structure in a complex; or removing a building facade; or removing a significant later addition that is important in defining the historic character of a site or the surrounding district or neighborhood.

The structures under review are not significant or important in defining the historic character of the site or surrounding historic context.

(4) Removing buildings or structures that would otherwise qualify as contributing, as set forth in <u>section 102-62(3)</u>.

It is staff's opinion that the non-historic structures in question will not qualify as a contributing element to the site in a near future.

It is staff's opinion that the Commission can review the request for demolition. If approved this will be the only required reading for demolition.



APPLICATION

HARC MAJOR PROJECTS CERTIFICATE OF APPROPRIATENESS

\$400 NON-REFUNDABLE BASE APPLICATION FEE - OTHER FEES MAY BE APPLICABLE



City of Key West

1300 WHITE STREET KEY WEST, FLORIDA 33040

ZONING DISTRICT	BLDG PERMIT #
	ZONING DISTRICT

A PRE-APPLICATION MEETING WITH HARC STAFF IS REQUIRED PRIOR TO SUBMITTAL

	110 DAFFES LAPE				
NAME ON DEED:	HETER & JAN SMITH	PHONE NUMBER			
OWNER'S MAILING ADDRESS:					
	OPANGE BEACH, AL 3	6561			
APPLICANT NAME:	MATTHEN STRATTON	PHONE ALUMBER) 923-9670			
APPLICANT'S ADDRESS:	3801 FLAGLETE AVE	MSTRATTOMARCHITECTO, 6mAIL.			
	KEY WEST, FL 133040				
APPLICANT'S SIGNATURE:	Matthew Stuther	DATE 6/24/19			
ANY PERSON THAT MAKES CHAN	IGES TO AN APPROVED CERTIFICATE OF APPROP	DIATEMESS MUST CURMIT A MEN APPLICATION			
	ON OF WORK, AS DESCRIBED HEREIN, AND IF THERE IS CO DREMENTIONED DESCRIPTION OF WORK SHALL BE CONTI	ONFLICTING INFORMATION BETWEEN THE DESCRIPTION OF ROLLING			
PROJECT INCLUDES: REPLACEMENT PROJECT INVOLVES A CONTRIBUTING		ES A HISTORIC STRUCTURE: YES NO			
PROJECT INCLUDES: REPLACEMENT PROJECT INVOLVES A CONTRIBUTING PROJECT INVOLVES A STRUCTURE TH	FOF WINDOWS PRELOCATION OF A STRUCTURE: YES NO NO INVOLVE	ETURE ELEVATION OF A STRUCTURE ES A HISTORIC STRUCTURE: YES NO REGISTER: YES NO			
PROJECT INCLUDES: REPLACEMENT PROJECT INVOLVES A CONTRIBUTING PROJECT INVOLVES A STRUCTURE TH DETAILED PROJECT DESCR	FOF WINDOWS PRELOCATION OF A STRUCTURE: YES NO NO INVOLVE	ETURE ELEVATION OF A STRUCTURE ES A HISTORIC STRUCTURE: YES NO REGISTER: YES NO			
PROJECT INCLUDES: REPLACEMENT PROJECT INVOLVES A CONTRIBUTING PROJECT INVOLVES A STRUCTURE TH DETAILED PROJECT DESCR	FOF WINDOWS PRELOCATION OF A STRUCTURE: YES NO NO INVOLVE	ETURE ELEVATION OF A STRUCTURE ES A HISTORIC STRUCTURE: YES NO REGISTER: YES NO			
PROJECT INCLUDES: REPLACEMENT PROJECT INVOLVES A CONTRIBUTING PROJECT INVOLVES A STRUCTURE TH DETAILED PROJECT DESCR	FOF WINDOWS PRELOCATION OF A STRUCTURE: YES NO NO INVOLVE	ETURE ELEVATION OF A STRUCTURE ES A HISTORIC STRUCTURE: YES NO REGISTER: YES NO			
PROJECT INCLUDES: REPLACEMENT PROJECT INVOLVES A CONTRIBUTING PROJECT INVOLVES A STRUCTURE TH DETAILED PROJECT DESCR GENERAL:	RELOCATION OF A STRUCT STRUCTURE: YES NO NO NOTE INVOLVENTED IN THE NATIONAL REPTION INCLUDING MATERIALS, HEIGHT, DIMENSI	ES A HISTORIC STRUCTURE: YES NO REGISTER: YES NO IONS, SQUARE FOOTAGE, LOCATION, ETC.			
PROJECT INCLUDES: REPLACEMENT PROJECT INVOLVES A CONTRIBUTING PROJECT INVOLVES A STRUCTURE TH DETAILED PROJECT DESCR GENERAL:	RELOCATION OF A STRUCT STRUCTURE: YES NO NO NOTE INVOLVENTED IN THE NATIONAL REPTION INCLUDING MATERIALS, HEIGHT, DIMENSI	ES A HISTORIC STRUCTURE: YES NO REGISTER: YES NO IONS, SQUARE FOOTAGE, LOCATION, ETC.			
PROJECT INCLUDES: REPLACEMENT PROJECT INVOLVES A CONTRIBUTING PROJECT INVOLVES A STRUCTURE TH DETAILED PROJECT DESCR GENERAL: MAIN BUILDING: RESTARE	RELOCATION OF A STRUCT STRUCTURE: YES NO NO INVOLVE INTO INVOLVE INTO INVOLVE INTO INCLUDING MATERIALS, HEIGHT, DIMENSING INCLUDING MATERIALS, HEIGHT, DIMENSING INCLUDING MATERIALS, HEIGHT, DIMENSING INCLUDING INCLUDING MATERIALS, HEIGHT, DIMENSING INCLUDING INCLUDING MATERIALS, HEIGHT, DIMENSING INCLUDING INCLUDIN	ETURE ELEVATION OF A STRUCTURE ES A HISTORIC STRUCTURE: YES NO REGISTER: YES NO HONS, SQUARE FOOTAGE, LOCATION, ETC.			
PROJECT INCLUDES: REPLACEMENT PROJECT INVOLVES A CONTRIBUTING PROJECT INVOLVES A STRUCTURE TH DETAILED PROJECT DESCR GENERAL: MAIN BUILDING: RESTORE AND INSPERITION ON	RELOCATION OF A STRUCT STRUCTURE: YES V NO INVOLVE STRUCTURE: YES V NO IN	ES A HISTORIC STRUCTURE: YES NO REGISTER: YES NO RONS, SQUARE FOOTAGE, LOCATION, ETC. PEF . MW POOF+ SUFFFES THING . NEW WINDOWS AND			
PROJECT INCLUDES: REPLACEMENT PROJECT INVOLVES A CONTRIBUTING PROJECT INVOLVES A STRUCTURE TH DETAILED PROJECT DESCR GENERAL: MAIN BUILDING: RESTORE AND INSPIRATION ON DOORS — WOOD IMPAC	FRESISTANT. REPAIR STRUCTURES RELOCATION OF A STRUCTURES RELOCATION OF A STRUCTURES INVOLVE INVOLE	ETURE ELEVATION OF A STRUCTURE ES A HISTORIC STRUCTURE: YES NO REGISTER: YES NO HONS, SQUARE FOOTAGE, LOCATION, ETC. THING: NEW POOF+SUFFFERS THING: NEW WINDOWS AND PING: REPLACE MASONEY FROM STOME VENETIR FROM S RETAIL			
PROJECT INCLUDES: REPLACEMENT PROJECT INVOLVES A CONTRIBUTING PROJECT INVOLVES A STRUCTURE TH DETAILED PROJECT DESCR GENERAL: MAIN BUILDING: RESTORE AND INSPIRATION ON DOOPS — WOOD IMPACE PORCH FLOOR STRUCTURE DEMOLITION (PLEASE FILL OUT AND A	FOR WINDOWS PERMER STRUCTURE: YES NO INVOLVE INTERPRETATION OF A STRUCTURE: YES NO INVOLVE INTERPRETATION INCLUDING MATERIALS, HEIGHT, DIMENSI FOR EXISTING BURGED SHEAP OF RESISTANT. REPAIR SIDE THACH DEMOLITION APPENDIX): WAN	ETURE ELEVATION OF A STRUCTURE ES A HISTORIC STRUCTURE: YES NO REGISTER: YES NO HONS, SQUARE FOOTAGE, LOCATION, ETC. THING . MEN WINDOWS AND PING. REPLACE MASONEY FROM STOME VENETIR FROM S RETAIN			
PROJECT INCLUDES: REPLACEMENT PROJECT INVOLVES A CONTRIBUTING PROJECT INVOLVES A STRUCTURE TH DETAILED PROJECT DESCR GENERAL: MAIN BUILDING: RESTORE AND INSPIRATION ON DOOPS — WOOD IMPACE PORCH FLOOR STRUCTURE DEMOLITION (PLEASE FILL OUT AND A	FRESISTANT. REPAIR STRUCTURES RELOCATION OF A STRUCTURES RELOCATION OF A STRUCTURES INVOLVE INVOLE	ETURE ELEVATION OF A STRUCTURE ES A HISTORIC STRUCTURE: YES NO REGISTER: YES NO HONS, SQUARE FOOTAGE, LOCATION, ETC. HORE METAL SHINGLE FREE METAL SHINGLE			

APPLICATIONS MUST BE SUBMITTED IN PERSON WITH HARD COPIES BY 3PM ON THE SCHEDULED DEADLINE PLEASE SEND AN ELECTRONIC COPY OF ALL DOCUMENTS TO HARC@CITYOFKEYWEST-FL.GOV

ACCESSORY STRUCTUR	E(S):			
NEW 511	SF DETACE	HED MAS	TETE BEDROOM SUITE STRUCTO	IRE
~/50 SF (OVERED POP	CCH		
PAVERS: 280 5/	PARKING	AND	FENCES: 6' WOUD PICKET PA	FNCF
SIDEWI	ALK	7	FENCES: 6' WOUD PICKET PO	
DEGNA				
DECKS:			PAINTING: 100% EXTERIOR	
SITE (INCLUDING GRADIN	IG, FILL, TREES, ETC)		POOLS (INCLUDING EQUIPMENT):	
ACCESSORY EQUIPMENT	(GAS, A/C, VENTS, E	TC.):	OTHER:	
100 1				
NEW AC & PD	OL EDUIPME	TI		
DN COMC. SI		77		
The state of the s				
ON COMC. SL			MMISSION REVIEW E	EXPIRES ON:
ON COME. SU	48	HARC CO	MMISSION REVIEW E VEDDEFERRED FOR FUTURE CONSIDERATION	EXPIRES ON:
ON CONC. SC. DEFICIAL USE ONLY: MEETING DATE: MEETING DATE:	AB APPROVED _	HARC CO		
OFFICIAL USE ONLY: MEETING DATE: MEETING DATE: MEETING DATE:	AB APPROVED _	HARC CO	VEDDEFERRED FOR FUTURE CONSIDERATION VEDDEFERRED FOR FUTURE CONSIDERATION	INITIAL:
OFFICIAL USE ONLY: MEETING DATE: MEETING DATE: MEETING DATE:	APPROVEDAPPROVED	HARC CO	VEDDEFERRED FOR FUTURE CONSIDERATION VEDDEFERRED FOR FUTURE CONSIDERATION	INITIAL:
The state of the s	APPROVEDAPPROVED	HARC CO	VEDDEFERRED FOR FUTURE CONSIDERATION VEDDEFERRED FOR FUTURE CONSIDERATION	INITIAL:
OFFICIAL USE ONLY: MEETING DATE: MEETING DATE: MEETING DATE: REASONS OR CONDITIONS:	APPROVED APPROVED APPROVED	NOT APPROV	VEDDEFERRED FOR FUTURE CONSIDERATION VEDDEFERRED FOR FUTURE CONSIDERATION VEDDEFERRED FOR FUTURE CONSIDERATION	INITIAL:
OFFICIAL USE ONLY: MEETING DATE: MEETING DATE: MEETING DATE: REASONS OR CONDITIONS:	APPROVED APPROVED APPROVED	NOT APPROV	VEDDEFERRED FOR FUTURE CONSIDERATION VEDDEFERRED FOR FUTURE CONSIDERATION	INITIAL:
ON CONC. SC. OFFICIAL USE ONLY: MEETING DATE: MEETING DATE: MEETING DATE:	APPROVED APPROVED APPROVED	NOT APPROV	VEDDEFERRED FOR FUTURE CONSIDERATION VEDDEFERRED FOR FUTURE CONSIDERATION VEDDEFERRED FOR FUTURE CONSIDERATION	INITIAL:

THIS APPLICATION MAY BE REVIEWED BY PLANNING DEPARTMENT STAFF.

HARC Certificate of Appropriateness: Demolition Appendix



INITIAL & DATE		
BLDG PERMIT #		

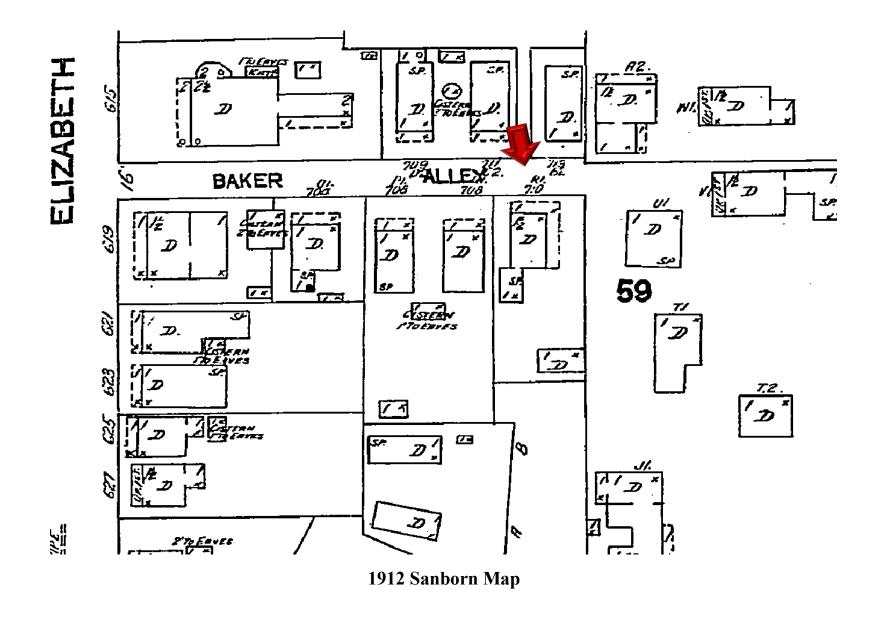
ADDRESS OF PROPOSED PROJECT:	710 Bakers Lane		
PROPERTY OWNER'S NAME:	Herb or Jan Smith		
APPLICANT NAME:			
I hereby certify I am the owner of record and Appropriateness, I realize that this project wi final inspection is required under this applica submitted for review.	ll require a Building Permit approval	PRIOR to proceeding with the	work outlined above and that a
PROPERTY OWNER'S SIGNATURE	del mice	July 17, 2019	Herb Smith DATE AND PRINT NAME
I	DETAILED PROJECT DESCRIPT	ION OF DEMOLITION	
AT NON-HISTO	POPCH AND P PRIC DETACHED	ACCESSORY ST	TEUCTURE
CRITERIA FO	R DEMOLITION OF CONTRIBUT	ING OR HISTORIC STRUCTU	RES:
Before any Certificate of Appropriatene must find that the following requiremen			
(1) If the subject of the application is a con- irrevocably compromised by extreme deter			nolished unless its condition is
(a) The existing condition of t	he building or structure is irrevoca	bly compromised by extreme de	eterioration.
N/A			
(2) Or explain how the building or structure	e meets the criteria below:		
	haracteristics of a type, period, or nd distinguishable building entity w		
N/A			

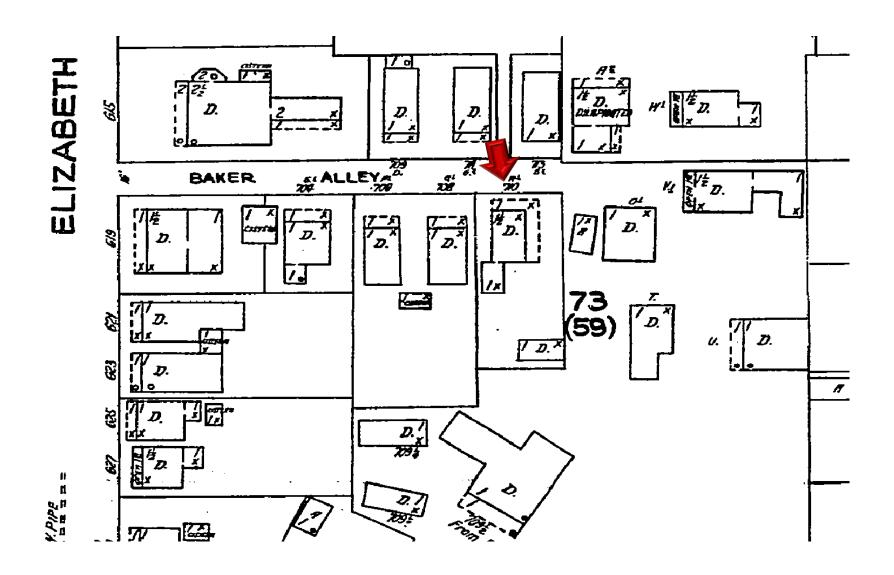
(b) Is not specifically associated to	with events that have made a significant contribution to local, state, or national history
N/A	
	nterest, or value as part fo the development, heritage, or cultural characteristics of the ated with the life of a person significant in the past.
N/A	
(d) Is not the site of a historic eve	ent with significant effect upon society.
N/A	The man digital call of a point o
(e) Does not exemplify the culture	al, political, economic, social, or historic heritage of the city.
N/A	
(f) Does not portray the environm	ent in an era of history characterized by a distinctive architectural style.
N/A	
	are, park, or other distinctive area, nevertheless should not be developed or preserve
according to a plan based on the N/A	area's historic, cultural, natural, or architectural motif.

Nothing in this application is intended to alter the authority of the Building Official to condemn for demolition dangerous buildings,

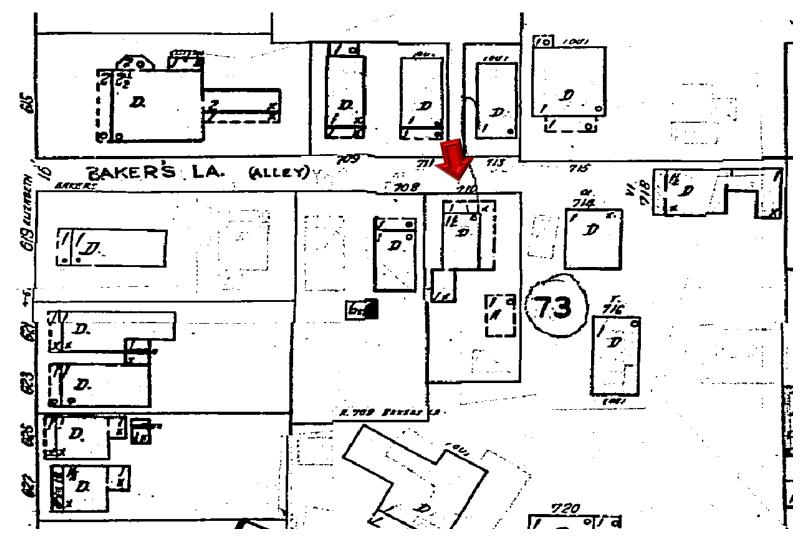
N/A	
(i) Has not yielded, and is not likely to yield, information important in history.	
N/A	
CRITERIA FOR DEMOLITION OF NON-CONTRIBUTING OR NON-HISTORIC STRUCTURES:	
The following criteria will also be reviewed by the Historic Architectural Review Commission for proposed demolitions. Commission shall not issue a Certificate of Appropriateness that would result in the following conditions (please review comment on each criterion that applies);	
(1) Removing buildings or structures that are important in defining the overall historic character of a district or neighborhood so that the character is diminished.	
STRUCTURE IS LOCATED AT REAR OF PROPERTY ON A DEAD END LANE, AND INSIGNIFICANT IN DEFINING	
THE CHARACTER OF THE NEIGHBORHOOD.	
(2) Removing historic buildings or structures and thus destroying the historic relationship between buildings or structures and open space	Э.
REMOVING CONFRETO POPCH AND REDUCING ROOF OVERHANGS WILL IMPROVE SCALE AND MASSING RECAPTONSHIP TO	
WILL IMPROVE SCALE AND MASSING RETAPTONSHIP TO	
HIS TOPIC MAIN STRUCTURE AND SUPPOUNDING NEIGHBOPHOOD	
(3) Removing an historic building or structure in a complex; or removing a building facade; or removing a significant later addition that is important in defining the historic character of a site or the surrounding district or neighborhood.	
N/A	
(4) Removing buildings or structures that would otherwise qualify as contributing.	
N/A	

Nothing in this application is intended to alter the authority of the Building Official to condemn for demolition dangerous buildings,

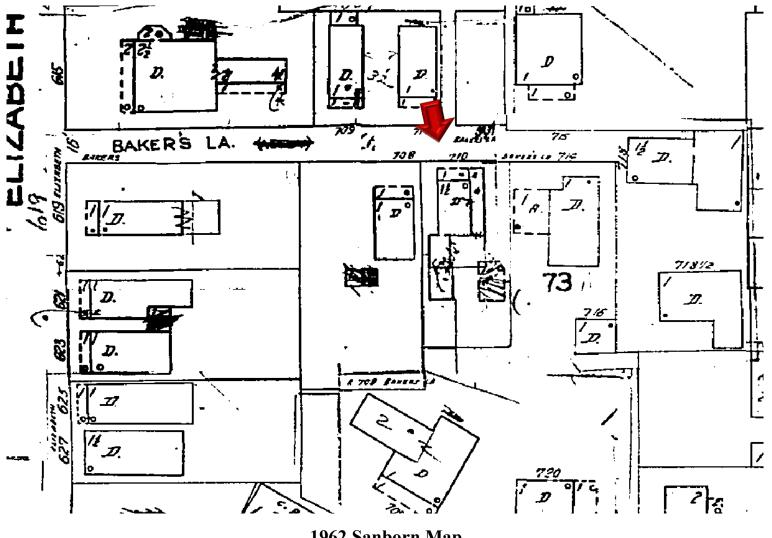




1926 Sanborn Map



1948 Sanborn Map



1962 Sanborn Map

PROJECT PHOTOS




710 Bakers Lane circa 1965. Monroe County Library.





710 Baker's Lane - FRONT




FRONT PORCH





EAST SIDE





REAR



GUEST HOUSE AND POOL



WEST SIDE

BEARING BASE: ALL BEARINGS ARE BASED ON N73°40'05"E ASSUMED ALONG THE CENTERLINE OF BAKER'S LANE.

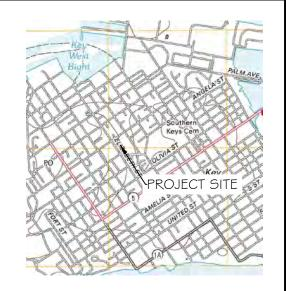
ALL ANGLES DEPICTED ARE 90 DEGREES UNLESS OTHERWISE INDICATED

ALL UNITS ARE SHOWN IN U.S. SURVEY FEET

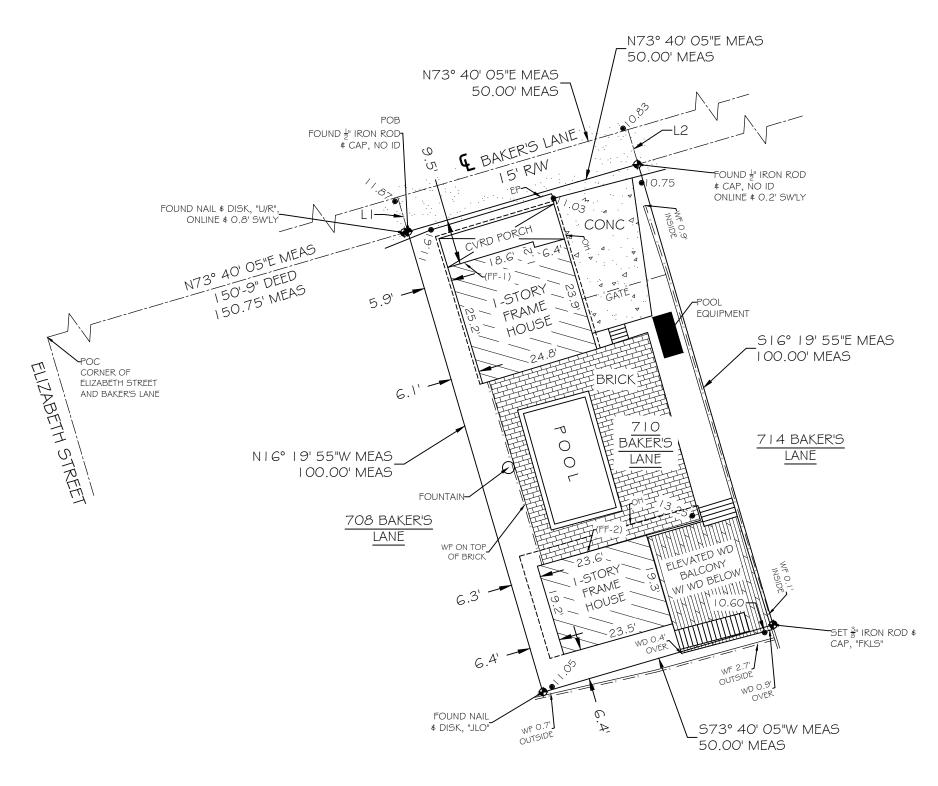
ADDRESS: 710 BAKERS LANE KEY WEST, FL 33040

COMMUNITY NO.: 120168 MAP NO.: 12087C-1516K MAP DATE: 02-18-05 FLOOD ZONE: ZONE X \$ ZONE X SHADED BASE ELEVATION: N/A

MAP OF BOUNDARY SURVEY



LOCATION MAP - NTS SEC. 06-T685-R25E





Parcel Line Table					
Line #	Length	Direction			
LI	7.50' MEAS	S16° 19' 55"E MEAS			
L2	7.50' MEAS	516° 19' 55"E MEAS			

NOTES:

- ELEVATIONS SHOWN HEREON ARE IN FEET AND BASED ON THE NATIONAL GEODETIC VERTICAL DATUM OF 1929 (NGVD 1929).
- BENCHMARK DESCRIPTION: NATIONAL GEODETIC SURVEY BENCHMARK "9.482 26 1923" (P.I.D. AAOOO5), ELEVATION= 9.46' (NGVD 1929).
- FINISH FLOOR ELEVATIONS (FF-1 & FF-2) WERE TAKEN AT THE DOOR THRESHOLD LOCATION AS INDICATED ON THE SURVEY MAP, NO INTERIOR FLOOR ELEVATIONS WERE MEASURED OR VERIFIED.

(FF-1) = FINISH FLOOR ELEVATION=13.7' (NGVD 1929)

(FF-2) = FINISH FLOOR ELEVATION=13.6' (NGVD 1929)

LEGAL DESCRIPTION -

On the Island of Key West, Monroe County, in the State of Florida, and is part of Lot Four (4), in Square Fifty-nine (59) according to William A. Whitehead's Map of said Island, delineated in February, A.D. 1829. Beginning at the corner of Elizabeth Street and Baker's Lane and run thence along Baker's Lane in a Northeasterly direction One Hundred and Fifty (150) feet and Nine (9) inches for a Point of Beginning; run thence in a Northeasterly direction along Baker's Lane Fifty (50) feet; thence at right angles in a Southeasterly direction One Hundred (100) feet; thence at right angles in a Southwesterly direction Fifty (50) feet; thence right angles in a Northwesterly direction One Hundred (100) feet back to the Point of Beginning, on Baker's Lane.

CERTIFIED TO -

Herbie L. Smith & Jan W. Smith;

APPARENT MEAN HIGH WATER LINE IS SHOWN FOR REFERENCE ONLY.

NOTE: FOUNDATIONS BENEATH THE SURFACE ARE NOT SHOWN. MEASURED DIMENSIONS EQUAL PLATTED OR DESCRIBED DIMENSIONS UNLESS INDICATED OTHERWISE THE FOLLOWING IS A LIST OF ABBREVIATIONS THAT MAY BE FOUND ON THIS SHEET.

BFP = BACK-FLOW PREVENTER
BO = BLOW OUT
C & G = 2' CONCRETE CURB & GUTTER
CB = CONCRETE BLOCK
CBW = CONCRETE BLOCK WALL
CL = CENTERLINE
CLF = CHAINLINK FENCE
CM = CONCRETE
CONC = CONCRETE
CPP = CONCRETE
CPP = CONCRETE
CPP = CONCRETE
CPP = CONCRETE
DESTANCE
CVRD = COVERED
DELTA = CENTRAL ANGLE
DEASE = DRAINAGE EASEMENT
EL = ELEVATION EL = ELEVATION

ENCL = ENCLOSURE
EP = EDGE OF PAVEMENT
FF = FINISHED FLOOR ELEVATION
FH = FIRE HYDRANT

BBREVIALIONS IHAL MAY BE FO GUY = GUY WIRE HB = HOSE BIB IP = IRON ROD L = ARC LENGTH LS = LANDSCAPING MB = MALIBOX MEAS = MEASURED MF = METAL FENCE NGVD = NATIONAL GEODETIC VERTICAL DATUM (1929) NTS = NOT TO SCALE OH = ROOF OVERTHANG OHW = OVERTHAD WIRES PC = POINT OF CURVE PM = PARKING METER PCC = POINT OF COMPOUND CURV PCC = POINT OF COMPOUND CURVE PCP = PERMANENT CONTROL POINT PK = PARKER KALON NAIL

POC = POINT OF COMMENCEMENT
PRC = POINT OF REVERSE CURVE
PRM = PERMANENT REFERENCE
MONUMENT
PT = POINT OF TANGENT
PT = POINT OF TANGENT R = RADIUS RW = RIGHT OF WAY LINE SSCO = SANITARY SEWER CLEAN-OUT SOU = DANITARY DEWER CLEAN-SW = SIDE WALK TBM = TEMPORARY BENCHMARK TOB = TOP OF BANK TOS = TOE OF SLOPE TS = TRAFFIC DIGN

TYP = TYPICAL
U/R = UNREADABLE
U/E = UTILITY EASEMENT
WD = WOOD DECK WF = WOOD FENCE WL = WOOD LANDING WM = WATER METER WPP = WOOD POWER POLE
WRACK LINE = LINE OF DEBRIS ON SHORE
WV = WATER VALVE

FI = FENCE INSIDE FND = FOUND FO = FENCE OUTSIDE FOL = FENCE ON LINE POB = POINT OF BEGINNING PI = POINT OF INTERSECTION NOTE: LEGAL DESCRIPTIONS HAVE BEEN FURNISHED BY THE CLIENT OR HIS/HER REPRESENTATIVE. ADDITIONS OR DELETIONS TO SURVEY MAP OR REPORT BY OTHER THAN THE SIGNING PARTY IS PROHIBITED WITHOUT WRITTEN CONSENT OF THE SIGNING PARTY. THE BOLD LINE SHOWN HEREON REPRESENTS THE SURVEYORS OPINION OF THE DEED LINES. THE MEAN HIGH WATER LINE WAS NOT DETERMINED FOR THIS SURVEY, THE

SCALE:	1"=20'
FIELD WORK DATE	04/22/2019
MAP DATE	05/14/2019
REVISION DATE	XX/XX/XXXX
SHEET	I OF I
DRAWN BY:	KMK
JOB NO.:	19-196

HEREBY CERTIFY THAT THIS SURVEY WAS MADE UNDER MY RESPONSIBLE CHARGE AND MEETS THE STANDARDS OF PRACTICE AS SET FORTH BY THE FLORIDA BOARD OF PROFESSIONAL SURVEYORS AND MAPPERS IN CHAPTER 5J-17, FLORIDA ADMINISTRATIVE CODE, PURSUANT TO SECTION 472.027, FLORIDA STATUTES AND COMPLIES WITH CHAPTER 177, FLORIDA STATUTES.





LEGEND

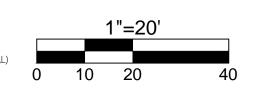
- WATER METER

- SANITARY SEWER CLEAN OUT

- MAILBOX

:O:- WOOD POWER POLE

ONCRETE POWER POLE

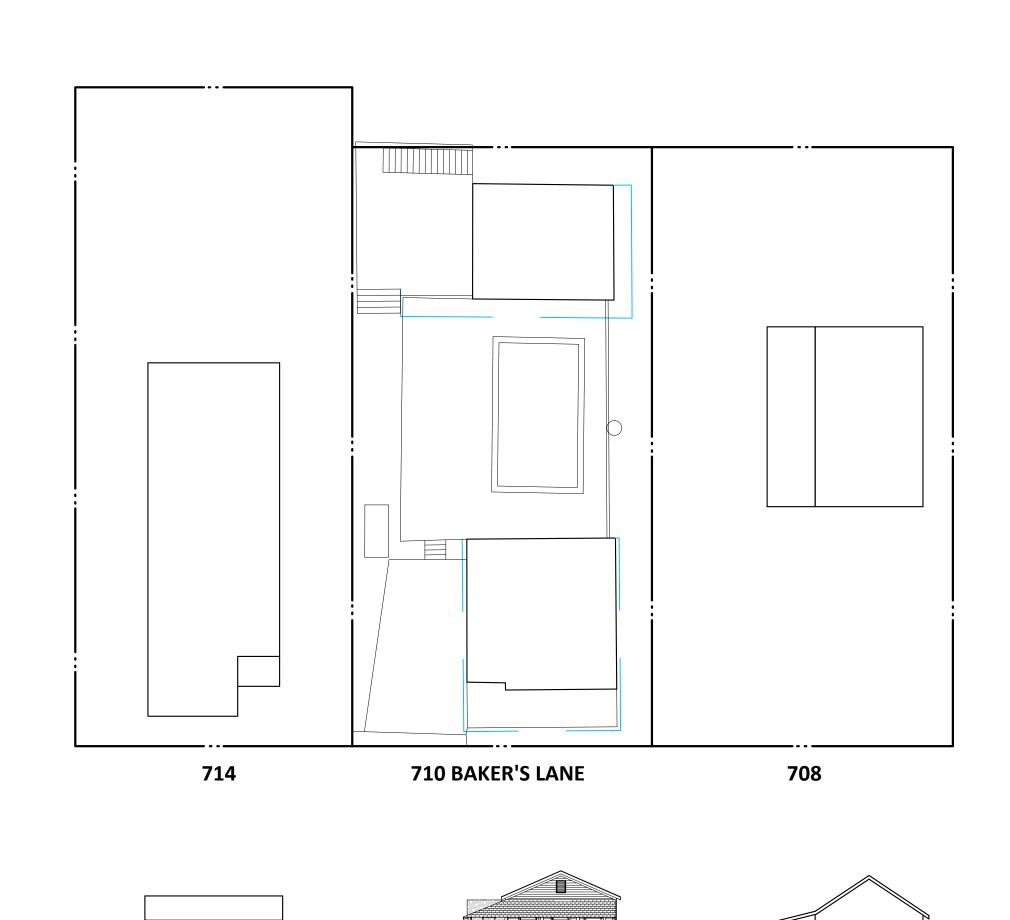


 $TOTAL AREA = 5,000.00 SQFT \pm$

PROPOSED DESIGN

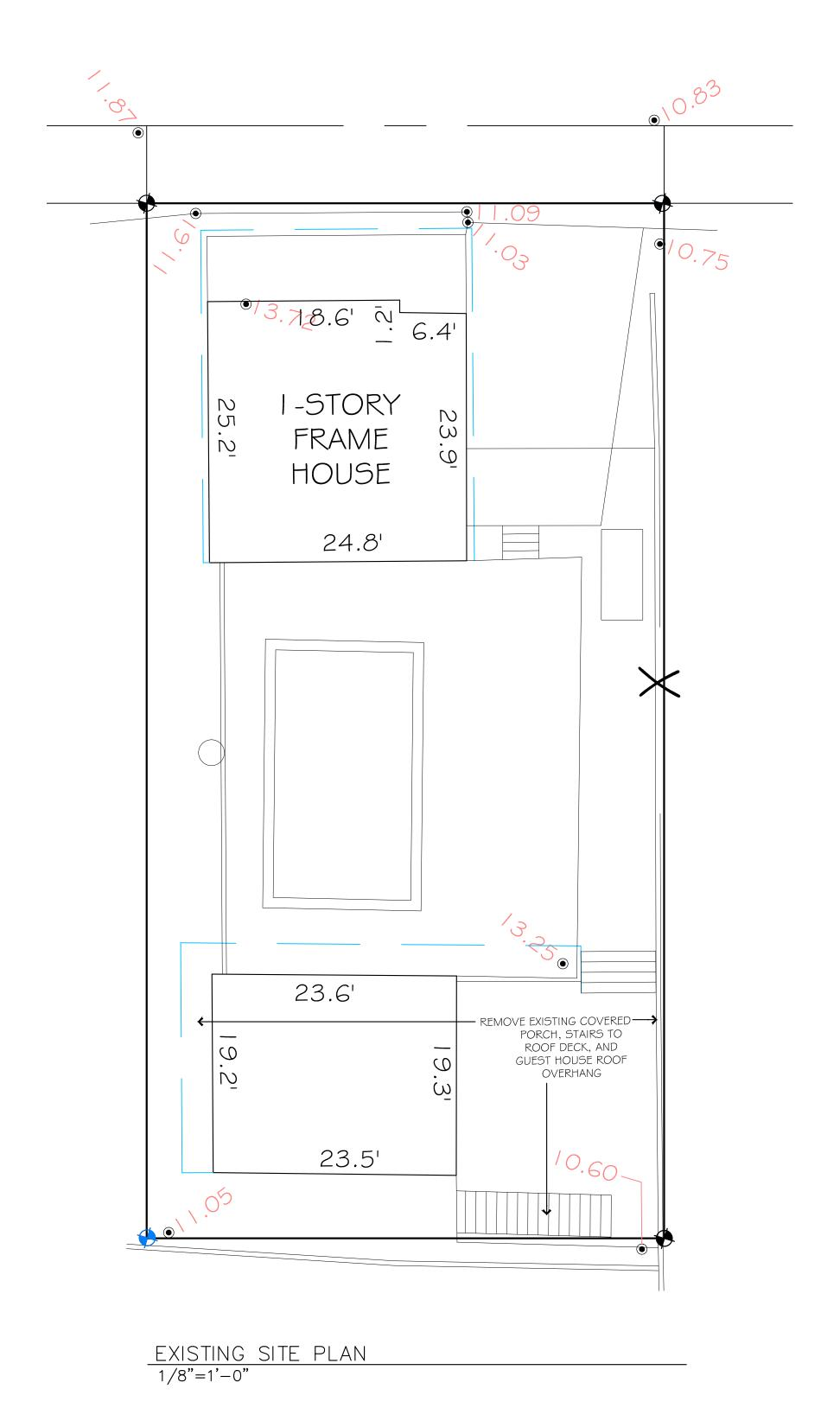
PRELIMINARY - NOT FOR CONSTRUCTION

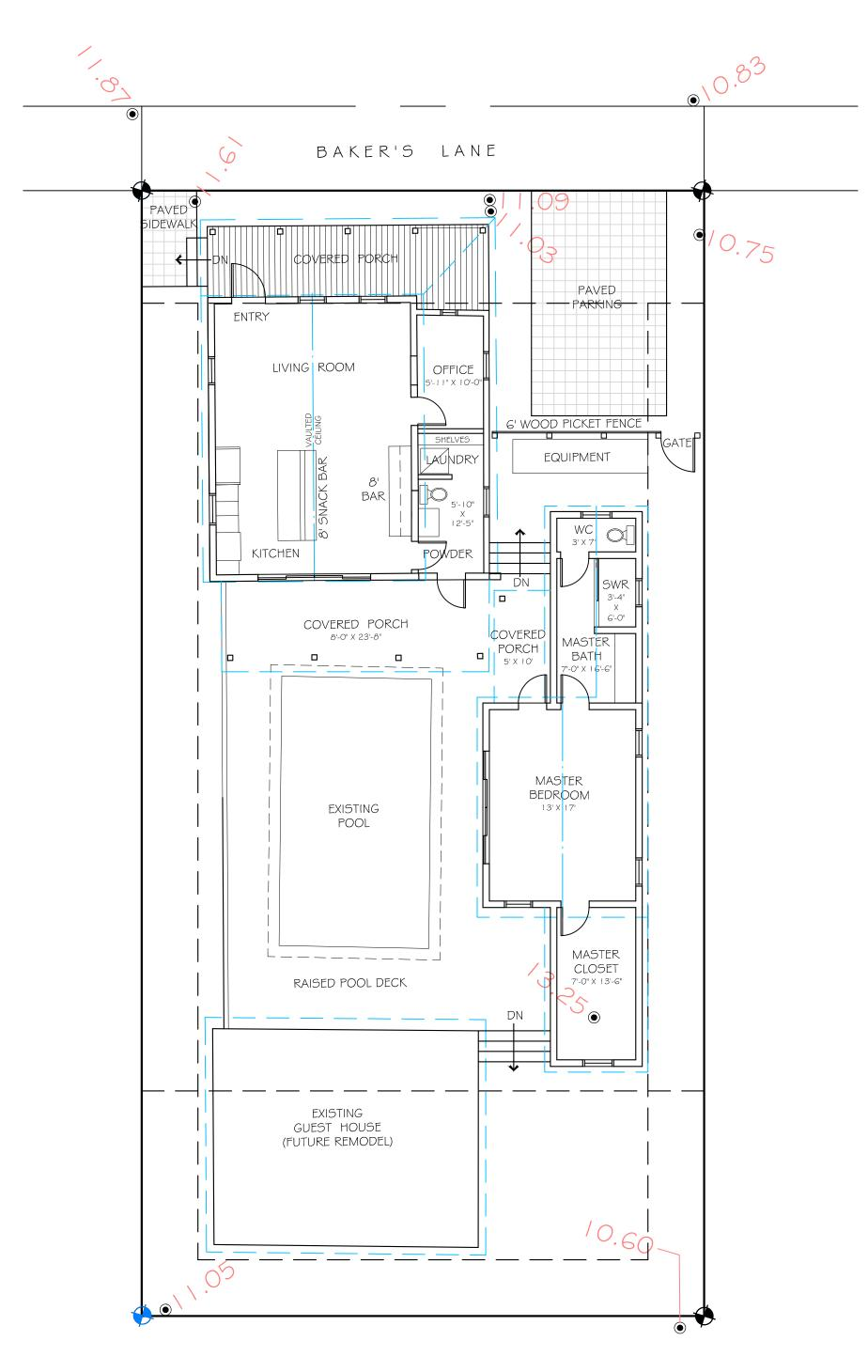
SITE DATA ZONE HHDR 4,996 SF LOT			
	ALLOWED	EXISTING	PROPOSED
OPEN SPACE (MIN)	1,749 SF MIN. (35%)	1,196 SF (23.9%)	1,752 SF (35.1%)
BUILDING COVERAGE	2,498 SF MAX. (50%)	1,987 SF (39.8%)	2,178 SF (43.6%)
IMPERVIOUS SURFACE	2,998 SF MAX (60%)	3,800 SF (76.1%)	2,879 SF (57.6%)



EXISTING STREETSCAPE


PROPOSED STREETSCAPE



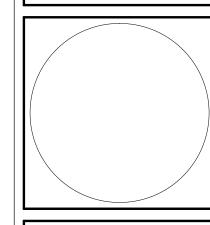


PROPOSED SITE PLAN / FLOOR PLAN

1/8"=1'-0"



Improvements to 710 Bakers Lane y West, Florida 33040



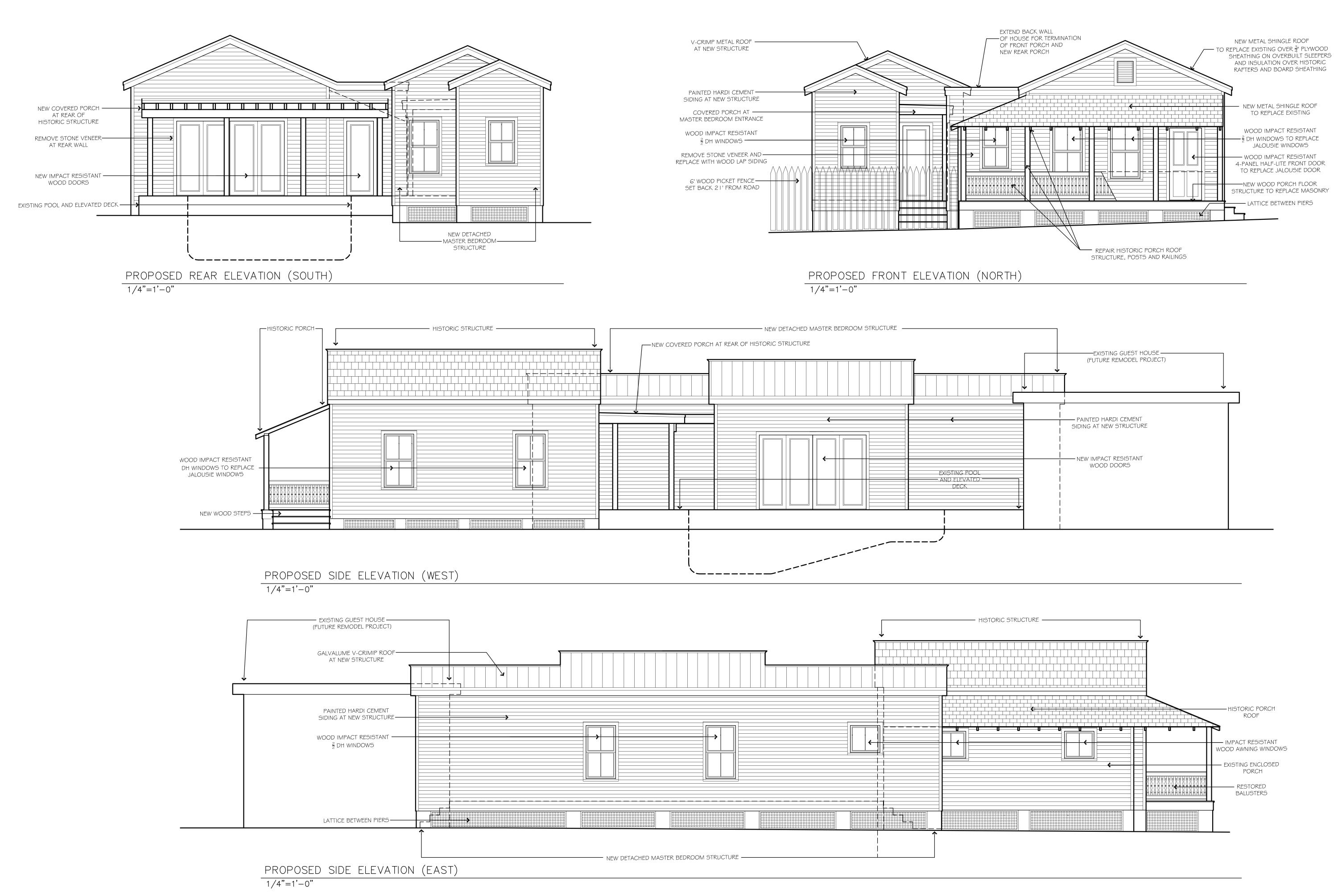
M. Stratton Architecture
3801 Flagler Ave.
Key West, Florida 33040
305.923.9670
Matthew@MStrattonArchitecture.co



Date 6.24.19
Project #

1

PRELIMINARY - NOT FOR CONSTRUCTION



10 Bakers Lane
y West, Florida 33040

M. Stratton Architecture 3801 Flagler Ave. Key West, Florida 33040 305.923.9670

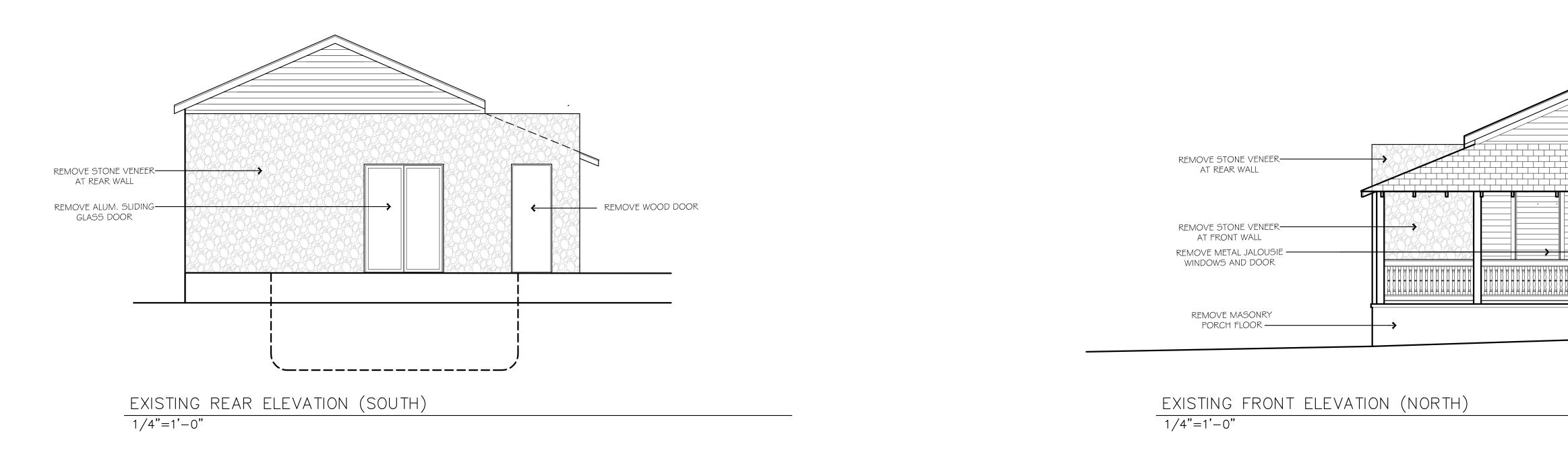
> M. Stratton ARCHITECTURE

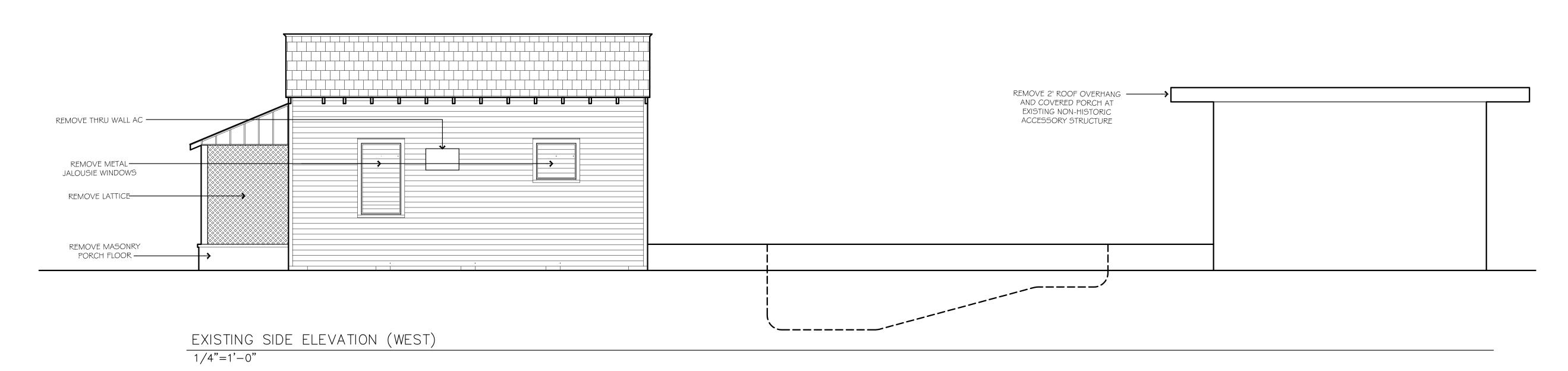
ite 6.24.19

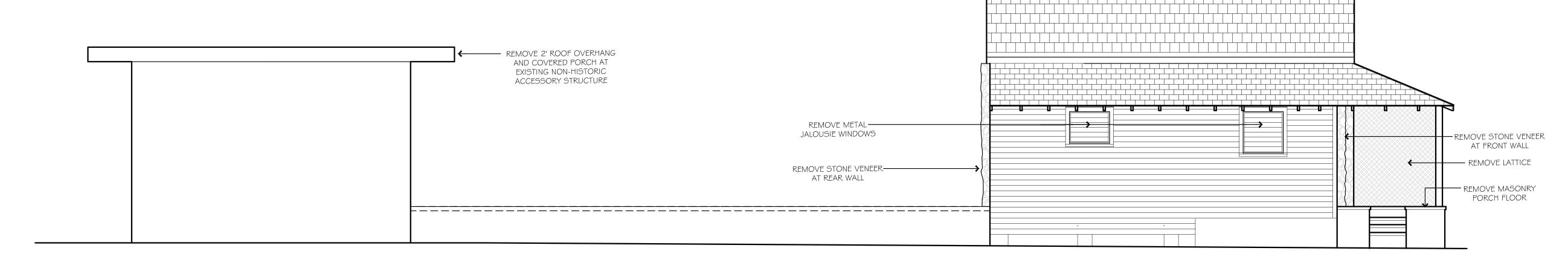
Project #

2

PRELIMINARY - NOT FOR CONSTRUCTION







EXISTING SIDE ELEVATION (EAST)

1/4"=1'-0"

on provements to **Dakers Lane**Nest, Florida 33040

M. Stratton Architecture 3801 Flagler Ave. Key West, Florida 33040 305.923.9670



Date 6.24.19

Project #

3

The Historic Architectural Review Commission will hold a public meeting at <u>5:30 p.m.</u>, <u>July 24, 2019 at City Hall</u>, <u>1300 White Street</u>, Key West, Florida. The purpose of the hearing will be to consider a request for:

RESTORATION OF HISTORIC MAIN HOUSE INCLUDING NEW WOODEN FRONT PORCH AND REMOVAL OF STONE VENEER. NEW COVERED PORCH AT REAR. NEW DETACHED STRUCTURE WITH COVERED PORCH. NEW FENCES AND DRIVEWAY. REMOVAL OF OVERHANGS AND COVERED PORCH TO EXISTING ACCESSORY STRUCTURE AT REAR.

#710 BAKERS LANE

Applicant – Matthew Stratton, Architect

Application #H2019-0026

If you wish to see the application or have any questions, you may visit the Planning Department during regular office hours at 1300 White Street, call 305-809-3973 or visit our website at www.citvofkeywest-fl.gov.

THIS NOTICE CAN NOT BE REMOVED FROM THE SITE UNTIL HARC FINAL DETERMINATION

ADA ASSISTANCE: It is the policy of the City of Key West to comply with all requirements of the Americans with Disabilities Act (ADA). Please call the TTY number at 800-955-8771 or 800-955-8770 (Voice) or the ADA Coordinator at 305-809-3811 at least five business days in advance for sign language interpreters, assistive listening devices, or materials in accessible format.

HARC POSTING AFFIDAVIT

STATE OF FLORIDA:

COUNTY OF MONROE:
BEFORE ME, the undersigned authority, personally appeared, who, first being duly sworn, on oath depose and says that the following statements are true and correct to the best of his/her knowledge and belief:
1. That a legal notice for Public Notice of Hearing of the Historic Architectura Review Commission (HARC) was placed on the following address:
This legal notice(s) contained an area of at least 8.5"x11".
The property was posted to notice a public hearing before the Key West Historic Architectural Review Commission to be held on
The legal notice(s) is/are clearly visible from the public street adjacent to the property.
The Certificate of Appropriateness number for this legal notice is $420/9-0026$.
2. A photograph of that legal notice posted in the property is attached hereto. Signed Name of Affiant: Date: 7/8/9 Address: 380/ FLAGLETE AUC. City: VEY WEST. State, Zip: 71 33040
The forgoing instrument was acknowledged before me on this $18+5$ day of, $20\underline{19}$.
By (Print name of Affiant) $_$ $_$ $_$ $_$ $_$ \bot
NOTARY PUBLIC Sign Name: Print Name: Vergoica Cleare Notary Public - State of Florida (seal) My Commission Expires: Ilas/21 VERONICA CLEARE Commission # GG 066380 Expires Jauary 25, 2021 Bonded Thru Troy Fain Insurance \$00-385-7019





PROPERTY APPRAISER INFORMATION



Disclaimer

The Monroe County Property Appraiser's office maintains data on property within the County solely for the purpose of fulfilling its responsibility to secure a just valuation for ad valorem tax purposes of all property within the County. The Monroe County Property Appraiser's office cannot guarantee its accuracy for any other purpose. Likewise, data provided regarding one tax year may not be applicable in prior or subsequent years. By requesting such data, you hereby understand and agree that the data is intended for ad valorem tax purposes only and should not be relied on for any other purpose.

By continuing into this site you assert that you have read and agree to the above statement.

Summary

00011950-000000 Parcel ID 1012289 Account# 1012289 Property ID Millage Group 10KW

710 BAKERS Ln, KEY WEST Location

Address

Legal KW PT LOT 4 SQR 59 H3-221 OR263-521 OR798-2022Q/C OR1239-829//842/PROB Description CASE 92-293-CP-10 OR2897-2480/2481L/E OR2904-703/704L/E OR2957-0932

(Note: Not to be used on legal documents.)

Neighborhood

SINGLE FAMILY RESID (0100) **Property Class**

Subdivision Sec/Twp/Rng 06/68/25 Affordable No

Housing



Owner

SMITH HERBIE L SMITH IANW 32696 Sandpiper Dr 32696 Sandpiper Dr Orange Beach AL 36561 Orange Beach AL 36561

Valuation

	2018	2017	2016	2015
+ Market Improvement Value	\$113,151	\$115,102	\$105,801	\$107,990
+ Market Misc Value	\$19,153	\$19,153	\$19,153	\$16,171
+ Market Land Value	\$566,951	\$566,951	\$677,066	\$596,081
= Just Market Value	\$699,255	\$701,206	\$802,020	\$720,242
= Total Assessed Value	\$699,255	\$701,206	\$742,439	\$674,945
- School Exempt Value	\$0	\$0	\$0	\$0
= School Taxable Value	\$699.255	\$701.206	\$802,020	\$720,242

Land

Land Use	Number of Units	Unit Type	Frontage	Depth
SFR LANE (01LN)	5,000.00	Square Foot	50.3	100

Buildings

Building ID

1 STORY ELEV FOUNDATION Style Building Type S.F.R. - R1 / R1

Gross Sq Ft Finished Sq Ft 1056 Stories 1 Floor Condition POOR Perimeter **Functional Obs Economic Obs** Depreciation %

Interior Walls WALL BD/WD WAL **Exterior Walls** STONE/BRICK Year Built 1901 **EffectiveYearBuilt** 1975 Foundation WD CONC PADS Roof Type GABLE/HIP METAL Roof Coverage CONC S/B GRND Flooring Type

Heating Type NONE with 0% NONE Bedrooms

Full Bathrooms Half Bathrooms 450 Number of Fire PI

Code	Description	Sketch Area	Finished Area	Perimeter
EPB	ENCL PORCH BLK	500	0	90
FLA	FLOOR LIV AREA	1,056	1,056	184
OPF	OP PRCH FIN LL	156	0	64
PTO	PATIO	1,462	0	156
TOTAL		3,174	1,056	494

Yard Items

Description	Year Built	Roll Year	Quantity	Units	Grade
FENCES	1967	1968	1	486 SF	2
HOT TUB	1977	1978	1	1 UT	1
RES POOL	1977	1978	1	336 SF	3
RW2	1977	1978	1	450 SF	3
WALL AIR COND	1983	1984	1	2 UT	2

Sales

Sale Date	Sale Price	Instrument	Instrument Number	Deed Book	Deed Page	Sale Qualification	Vacant or Improved
4/1/2019	\$745,000	Warranty Deed	2214094	2957	0932	01 - Qualified	Improved
4/24/2018	\$100	Warranty Deed	2166978	2904	703	14 - Unqualified	Improved
2/8/2018	\$100	Warranty Deed	2161242	2897	2480	14 - Unqualified	Improved

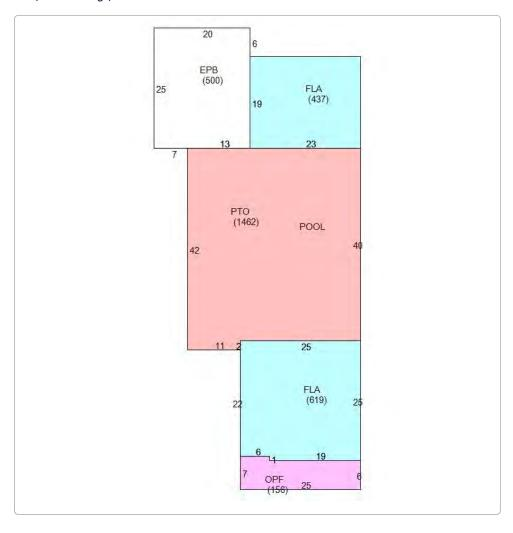
Permits

Notes ♦	Permit Type	Amount	Date Completed ♦	Date Issued	Number ♦
REMOVAL OF INT FINSIHES AND NON STRUCTURAL COMPONETNS CABINETRS, FLOOR COVERINGS PANELING PLUMBING FISTURES NOT EXT WORK	Residential	\$2,300		5/9/2019	19-1459
EMERGENCY REPAIR STRUCTURAL BACK WALL OF STRUCTURE NEW FRAMING PER PLAN		\$2,300		6/4/2010	10-1837
DRYWALL & PAINT		\$2,400	7/21/2003	2/14/2003	03-0432

View Tax Info

View Taxes for this Parcel

Sketches (click to enlarge)



Photos



Мар



TRIM Notice

Trim Notice

2018 Notices Only

 $\textbf{No data available for the following modules:} \ Commercial \ Buildings, \ Mobile \ Home \ Buildings, \ Exemptions.$

The Monroe County Property Appraiser's office maintains data on property within the County solely for the purpose of fulfilling its responsibility to secure a just valuation for ad valorem tax purposes of all property within the County. The Monroe County Property Appraiser's office cannot guarantee its accuracy for any other purpose. Likewise, data provided regarding one tax year may not be applicable in prior or subsequent years. By requesting such data, you hereby understand and agree that the



Last Data Upload: 7/18/2019 5:30:25 AM

Version 2.2.33