

Historic Architectural Review Commission Staff Report for Item 6

To: Chairman Bryan Green and Historic Architectural Review

Commission Members

From: Enid Torregrosa-Silva, MSHP

Historic Preservation Planner

Meeting Date: December 17, 2019

Applicant: Wayne LaRue Smith

Application Number: H2019-0049

Address: #511 Truman Avenue

Description of Work

Demolition of existing non-historic kiosk.

Site Facts

The site under review serves as a parking facility. Originally designated as parking area for 925 Duval Street, in 2006 the partners decided to sub divide the property and obtained approval for the Board of Adjustment for all necessary variances. A non-historic kiosk is located at the front yard.

Ordinances Cited on Review

• Section 102-217 (2), demolition for non-contributing or non-historic structures of the Land Development Regulations.

Staff Analysis

A Certificate of Appropriateness is under review for the demolition of a non-historic kiosk located in the front yard of a parking lot. The historic architectural review commission shall not issue a certificate of appropriateness that would result in:

(1) Removing buildings or structures that are important in defining the overall historic character of a district or neighborhood so that the character is diminished;

It is staff's opinion that the proposed demolition will not jeopardize the character of the urban context, as the kiosk does not representative of any historic feature.

(2) Removing historic buildings or structures and thus destroying the historic relationship between buildings or structures and open space;

The structure under review is not historic.

(3) Removing an historic building or structure in a complex; or removing a building facade; or removing a significant later addition that is important in defining the historic character of a site or the surrounding district or neighborhood.

The structure under review is not significant or important in defining the historic character of the site or surrounding context.

(4) Removing buildings or structures that would otherwise qualify as contributing, as set forth in <u>section 102-62(3)</u>.

It is staff's opinion that the kiosk in question will not qualify as a contributing resource in a near future.

It is staff's opinion that the demolition request meets the cited criteria. If approved, this will be the only required reading for demolition.

APPLICATION

HARC MAJOR PROJECTS CERTIFICATE OF APPROPRIATENESS

\$400 NON-REFUNDABLE BASE APPLICATION FEE - OTHER FEES MAY BE APPLICABLE

City of Key West

1300 WHITE STREET KEY WEST, FLORIDA 33040

HARC COA # HARC2019-0049	REVISION #	INITIAL & DATE
FLOOD ZONE	ZONING DISTRICT	BLDG PERMIT #

A PRE-APPLICATION MEETING WITH HARC STAFF IS REQUIRED PRIOR TO SUBMITTAL

ADDRESS OF PROPOSED PROJECT:	511 Truman Avenue, Key West, FL 33040	
NAME ON DEED:	Ilan Friedman	PHONE NUMBER 305-773-3171
OWNER'S MAILING ADDRESS:	20201 East Country Club Dr., Apt. 703	EMAIL ilan101@gmail.com
	Aventura, FL 33180	
APPLICANT NAME:	Wayne LaRue Smith	PHONE NUMBER 305-296-0029
APPLICANT'S ADDRESS:	509 Whitehead St., Key West, FL 33040	EMAIL wsmith@thesmithlawfirm.com
APPLICANT'S SIGNATURE: ANY PERSON THAT MAKES CHANGE	Manh La Ruc Sm BES TO AN APPROVED CERTIFICATE OF APPROPR	DATE 4/22/19 RIATENESS MUST SUBMIT A NEW APPLICATION.
PERFORMANCE OF HIS OR HER OFFICIAL DUT THE APPLICANT FURTHER HEREBY ACKNOWL CONTEMPLATED BY THE APPLICANT AND THE EXCEEDING THE SCOPE OF THE DESCRIPTION	EDGES THAT THE SCOPE OF WORK AS DESCRIBED IN THI CITY. THE APPLICANT FURTHER STIPULATES THAT SHOU	D DEGREE PUNISHABLE PER SECTION 775.082 OR 775.083. E APPLICATION SHALL BE THE SCOPE OF WORK THAT IS JLD FURTHER ACTION BE TAKEN BY THE CITY FOR NFLICTING INFORMATION BETWEEN THE DESCRIPTION OF
PROJECT INVOLVES A CONTRIBUTING PROJECT INVOLVES A STRUCTURE THA	OF WINDOWS RELOCATION OF A STRUCT STRUCTURE: YES NO X INVOLVES AT IS INDIVIDUALLY LISTED ON THE NATIONAL RE	S A HISTORIC STRUCTURE: YES NO _X_
Control of the Contro	PTION INCLUDING MATERIALS, HEIGHT, DIMENSIO	ONS, SQUARE FOOTAGE, LOCATION, ETC.
GENERAL: Please refer to attached	project description.	
MAIN BUILDING:		
DEMOLITION (PLEASE FILL OUT AND AT	TACH DEMOLITION APPENDIX):	

APPLICATIONS MUST BE SUBMITTED IN PERSON WITH HARD COPIES BY 3PM ON THE SCHEDULED DEADLINE PLEASE SEND AN ELECTRONIC COPY OF ALL DOCUMENTS TO HARC@CITYOFKEYWEST-FL.GOV

ACCESSORY STRUCTURE	(S):			
		-		
PAVERS:			FENCES:	
2000			1 21020	
DECKS:			PAINTING:	
SITE (INCLUDING GRADING	G, FILL, TREES, ETC):		POOLS (INCLUDING EQUIPMENT):	
	ALL TA TAILE W.			
CCESSORY EQUIPMENT (GAS, A/C, VENTS, ETC.):		OTHER:	
FFICIAL USE ONLY:		HARC COM	MISSION REVIEW E	XPIRES ON:
EETING DATE:	APPROVED	NOT APPROV	EDDEFERRED FOR FUTURE CONSIDERATION	INITIAL:
EETING DATE:	12 134 120	NOT APPROV	The state of the s	INITIAL:
EETING DATE:	APPROVED	NOT APPROV	EDDEFERRED FOR FUTURE CONSIDERATION	INITIAL:
EASONS OR CONDITIONS:	110			-
TAFE REVIEW COMMENTS:				
AFF REVIEW COMMENTS:	tarking lot	- with	non-mistoric viosk.	
TAFF REVIEW COMMENTS:	earking lot	- with	non-historic kiesk.	
TAFF REVIEW COMMENTS:	earking lot	- with	SECOND READING FOR DEMO:	

THIS APPLICATION MAY BE REVIEWED BY PLANNING DEPARTMENT STAFF.

City of Key West Planning Department



Authorization Form

(Individual or Joint Owner)

Please complete this form if someone other than the owner is representing the property owner in this

matter.	
, Ilan Friedman	authorize
Please Print Name(s) of Owner(
Wayne LaRue Smith	
Please Print Name of	Representative
to be the representative for this application and act on m	y/our behalf before the City of Key West.
Signature of Owner	Signature of Joint Co-owner if applicable
Subscribed and sworn to (or affirmed) before me on this	
_{by} Ilan Friedman	Date
Name of O	wner
He/Spc is personally known to me or has presented	s jdentification
Commission Virginia if any	

PRESIDENTIAL COMMISSIONS ARE PERMANENT

City of Key West Planning Department



Verification Form

(Where Authorized Representative is an Individual)

I, vvayne LaRue Smith , being duly sv	worn, depose and say that I am the Authorized
Representative of the Owner (as appears on the deed matter of this application:	d), for the following property identified as the subject
511 Truman Avenue, Key	West, Florida 33040
Street address o	f subject property
application, are true and correct to the best of my	
He/She is personally known to me or has presented	as identification.
Notary's Signature and Seal	
Name of Acknowledger typed, printed or stamped	JODELL ROBERTS Commission # GG 122080 Expires July 6, 2021 Bonded Thru Troy Fain Insurance 800-385-7019
G612086	

HARC Certificate of Appropriateness: Demolition Appendix



INITIAL & DATE
BLDG PERMIT #

WEST, FLORING		
ADDRESS OF PROPOSED PROJECT:	511 Truman Avenue, Key West, Florida	
PROPERTY OWNER'S NAME:	Ilan Friedman	
APPLICANT NAME:	Wayne LaRue Smith	
Appropriateness, I realize that this projection is required under this appropriate for review. PROPERTY OWNER'S SIGNATURE	and that the work shall conform to all applicable laws of this jurisdiction. By receiving a Certific to will require a Building Permit approval PRIOR to proceeding with the work outlined above lication. I also understand that any changes to an approved Certificate of Appropriateness. Wwn Lake Swart And State Swart Swart State Swart State Swart State Swart State Swart	ve and that a
Before any Certificate of Appropria	FOR DEMOLITION OF CONTRIBUTING OR HISTORIC STRUCTURES: eness may be issued for a demolition request, the Historic Architectural Review (Commission
(1) If the subject of the application is a	nents are met (please review and comment on each criterion that applies); contributing or historic building or structure, then it should not be demolished unless its contribution or it does not meet any of the following criteria:	ondition is
(a) The existing condition	of the building or structure is irrevocably compromised by extreme deterioration.	
(2) Or explain how the building or struction (a) Embodies as distinction		figango in the
	e characteristics of a type, period, or method of construction of aesthetic or historic signif t and distinguishable building entity whose components may lack individual distinction.	icance in the

<u> </u>	<u> </u>	<u> </u>	·	· · · · · · · · · · · · · · · · · · ·
(b) Is no	t specifically associated w	ith events that have made a	significant contribution to I	ocal, state, or national history
	•		•	
				•
		nterest, or value as part fo the ted with the life of a person s		r cultural characteristics of the
	Tallott, and to not accord		grinioant in the past.	·
	:		·	:
(d) is no	t the site of a historic ever	nt with significant effect upon	society.	
(e) Does	not exemplify the cultura	I, political, economic, social,	or historic heritage of the c	city.
			.·	
		· · · · · · · · · · · · · · · · · · ·	· 	· •
		· · · · · · · · · · · · · · · · · · ·		
(f) Does	not portray the environme	ent in an era of history charac	terized by a distinctive arc	chitectural style.
			•	
/m\ If ~	and of an valated to a serve	un moule ou alle a distingtion of	waa nawadhalaaa aha 11.	ant be developed
	•	re, park, or otner distinctive a area's historic, cultural, natur		not be developed or preserved

Nothing in this application is intended to alter the authority of the Building Official to condemn for demolition dangerous buildings,

	of the Building Official to condemn for demolition dangerous building opment Regulations and Chapter 14 of the Code of Ordinances.
(i) Has not yielded, and is not likely to yield, informa	tion important in history.
CRITERIA FOR DEMOLITION OF NON-C	ONTRIBUTING OR NON-HISTORIC STRUCTURES:
	ric Architectural Review Commission for proposed demolitions. The ess that would result in the following conditions (please review and
(1) Removing buildings or structures that are important in defining character is diminished.	g the overall historic character of a district or neighborhood so that the
This small rental booth/kiosk does not significantly a	add to the historic character of neighborhood.
(2) Removing historic buildings or structures and thus destroying	the historic relationship between buildings or structures and open space.
This small rental booth/kiosk does not significantly a	add to the historic relationship between buildings and open space.
(2) D	
(3) Removing an historic building or structure in a complex; or ref important in defining the historic character of a site or the surrour	moving a building facade; or removing a significant later addition that is nding district or neighborhood.
This small rental booth/kiosk does not significantly a	add to the historic character of a site or the surrounding district
or neighborhood.	
(4) Removing buildings or structures that would otherwise qualify	
This small rental booth/kiosk is neither historic nor	contributing.
	II



The new building is a two story structure facing Truman Avenue. The total square footage of both floors is three thousand, three hundred (3,300) square feet with three surface parking spaces.

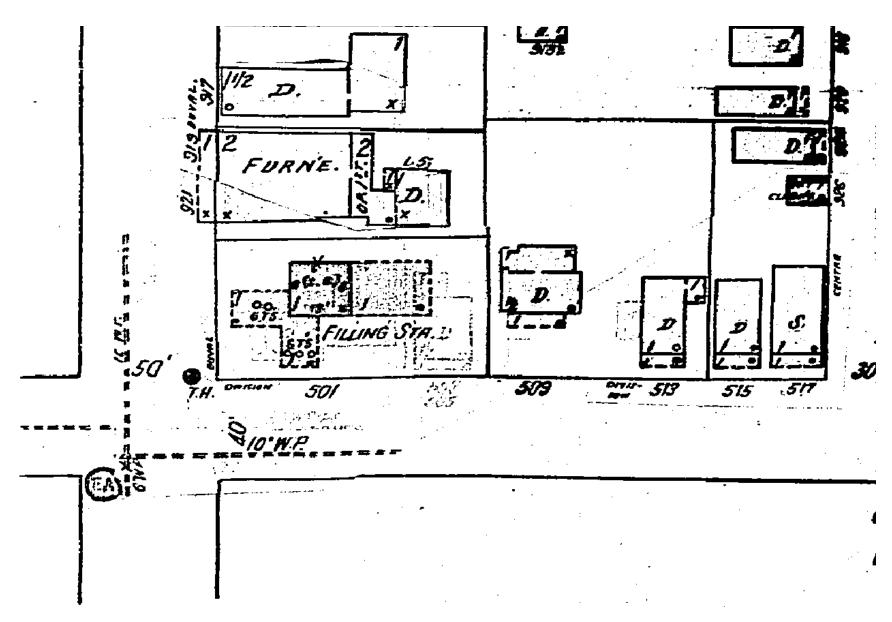
The first floor is four hundred (400) square feet of commercial space facing Truman Avenue, with nine hundred (900) square feet of residential directly behind, including surface parking. The second floor is residential, two thousand (2,000) square feet partially above the first floor commercial and also facing Truman.

The height of the structure from grade to the peak of the gable roof is twenty five feet and 6 inches.

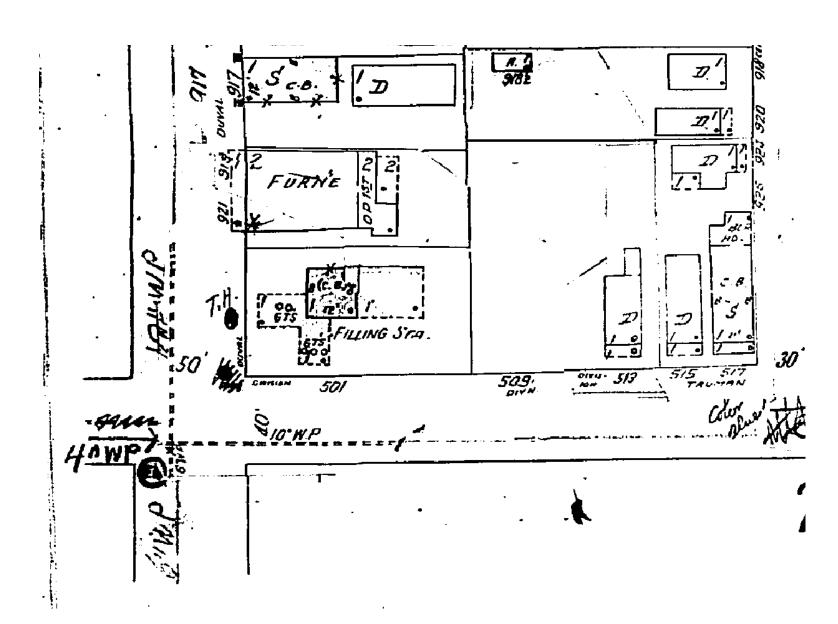
The first floor will be poured concrete and the second floor will be frame construction. The exterior will be clad with ship lap wood siding (painted) and wood trim, standing metal seam roof, and aluminum louvers style shutters over the windows.

Peter Blitstein, Architect

Blitstein Design Associates




1948 Sanborn map



1962 Sanborn map


PROJECT PHOTOS

ATTACHMENT TO HARC CERTIFICATE OF APPROPRIATENESS: DEMOLITION APPENDIX 511 TRUMAN AVENUE




View of 511 Truman Avenue site fronting Truman Avenue. Small ticket booth/kiosk in site foreground.

EXISTING SITE PHOTOS 511 TRUMAN AVENUE




View of site fronting Truman Avenue. Small booth and tree in foreground, with view of Westerly side of open parking lot and fence and trees at rear of site. Eastern side lot fence is seen on the right.

EXISTING SITE PHOTOS 511 TRUMAN AVENUE



View of site fronting Truman Avenue. Small booth and tree in foreground, with view of Easterly side of open parking lot, side lot fence and trees at rear of site. Westerly side lot fence is seen on left.

EXISTING SITE PHOTOS 511 TRUMAN AVENUE



View from rear of site looking towards Truman Avenue. Open parking lot in foreground with small booth and tree at front of site.

SURVEY GRAPHIC DESCRIPTION OF BOUNDARY AND

IMPROVEMENTS, WITH AERIAL

PHOTOGRAPH/LOCATION MAP OF

511 TRUMAN AVENUE

ABBREVIATIONS: = CONCRETE = CONCRETE POST = CONCRETE POST = DEGREE = DECREE = DELTA = DUCTILE IRON PIPE = EAST = ENGINEERING BUSINESS NUMBER = ELEVATION = ELECTRIC = ENCROACHMENT = DEGREE OF DUE POST | EDGREE OF DUE POS

EDGE OF PAVEMENT

FLORIDA POWER AND LIGHT

= IRON PIPE.
= LENOTH
= SURVEYOR BUSINESS NUMBER
= MEASURED AND RECORD
= MEASURED
= MANHOLE
= NORTH

= NUMBER
= NAIL AND DISC
= NO IDENTIFICATION NUMBER
= NOT TO SCALE
= OBSERVED ANGLE
= OVERHEAD ELECTRIC
= OVERHEAD ELECTRIC
= OFFICIAL RECORDS BOOK
= MINUTE OR FEET
= SECOND OR INCH
= PLAT
= DAVEMENT

= POINT OF COMPOUND CURVATURE = POINT OF CURVATURE

= PLANTER
= PROFESSIONAL LAND SURVEYOR
= POINT OF INTERSECTION
= POINT OF BEGINNING
= POINT OF COMMENCE
= POINT OF COMMENCE
= POINT OF TERMINATION
= POINT OF REVERSE CURVATURE
= PROFESSIONAL SURVEYOR AND MAPPER
= RADIUS OR RECORD
= REGULAR
= RANGE
= REGISTERED LAND SURVEYOR
= RIGHT OF WAY

FOUND IRON PIPE

= NUMBER

= PAVEMENT = PLAT BOOK

SURVEYOR'S NOTES AIR CONDITIONER

EXAMINATION OF THE ABSTRACT OF THE TITLE WILL HAVE TO BE MADE TO DETERMINE RECORD INSTRUMENTS IF ANY. AFFECTING THE PROPERTY 2. LOCATION AND IDENTIFICATION OF UNDERGROUND ENCROACHMENTS OR UTILITIES ON AND/OR ADJACENT TO THE PROPERTY WERE NOT SECURED AS SUCH INFORMATION WAS

3. NO SEARCH OF PUBLIC RECORDS HAS BEEN MADE (BY THIS OFFICE) FOR ACCURACY AND OR OMISSIONS E. THIS CERTIFICATION IS ONLY FOR THE LANDS AS DESCRIBED, IT IS NOT A CERTIFICATION OF TITLE, ZONING, EASEMENTS, OR FREEDOM FROM ENCUMBRANCES, "TITLE" ABSTRACT

5. THERE MAY BE ADDITIONAL RESTRICTIONS THAT ARE NOT SHOWN ON THIS SURVEY THAT MAY BE FOUND IN THE PUBLIC RECORDS OF THIS COUNTY.

THIS SURVEY HAS BEEN PREPARED FOR THE EXCLUSIVE USE OF ENTITIES NAMED HEREON AND THE CERTIFICATION DOES NOT EXTEND TO ANY UNNAMED PARTY.

DIMENSIONS, BEARINGS OR ANGLES INDICATED HEREIN ARE MEASURED AND ARE THE SAME AS PLAT VALUES UNLESS OTHERWISE INDICATED BEARINGS ARE BASED ON SHOWN PLAT VALUES (IF ANY) OR AN ASSUMED VALUE.

ALL RIGHTS OF WAYS SHOWN ARE PUBLIC UNLESS OTHERWISE NOTED

UTILITY FACILITIES WITHIN UTILITY EASEMENTS NOT NOTED AS VIOLATIONS, DRIVEWAYS OR PORTIONS THEREOF WITHIN ROADWAYS NOT NOTED AS VIOLATIONS OR ENCROACHMENTS.

10. THE LEGAL DESCRIPTION WAS FURNISHED BY THE CLIENT

11. THIS DRAWING IS PROPERTY OF ZURWELLE-WHITTAKER, INC AND CANNOT BE REPRODUCED WITHOUT WRITTEN CONSENT

12. THE ELEVATION INFORMATION SHOWN HEREON (IF ANY) IS RELATIVE TO THE NATIONAL GEODETIC VERTICAL DATUM, (N.G.V.D.), OF 1929 UNLESS OTHER WISE NOTED 13. BENCHMARK USED: NGS BENCHMARK & FPRN (SEE BENCHMARK INFO.)

16. COORDINATES SHOWN ARE RELATIVE TO THE NORTH AMERICAN DATUM OF 1983/90 AS BASED ON THE STATE OF FLORIDA'S D.O.T. FLORIDA PERMANENT REFERENCE NETWORK (F.P.R.N.) A GPS/GNSS REFERENCE NETWORK. BASE STATION USED: FLKW (KEY WEST STATION)

15. COORDINATE CONVERSIONS (IF ANY) HAVE BEEN CONVERTED USING CORPSCON VERSION 6.6.1, FROM U.S. ARMY CORPS OF ENGINEERS. ALEXANDRIA, VIRGINA.

16. UNLESS IT BEARS THE SIGNATURE AND THE ORIGINAL RAISED SEAL OF A FLORIDA LICENSED PROFESSIONAL SURVEYOR AND MAPPER, THIS DRAWING SKETCH, PLAT OR MAP IS FOR INFORMATIONAL PURPOSES ONLY AND IS NOT VALID.

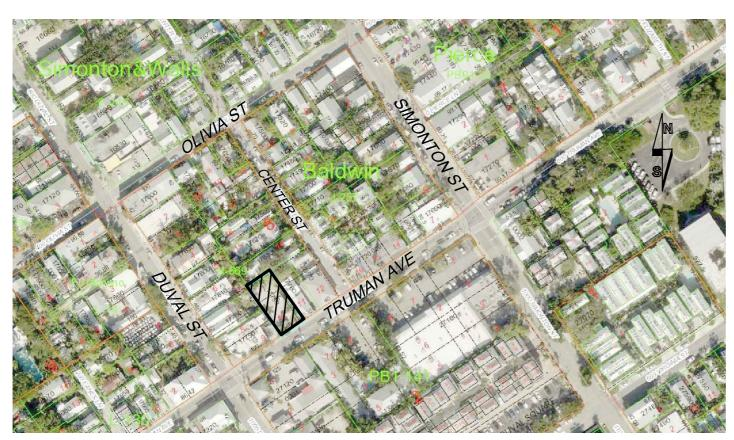
17. ACCURACY OF HORIZONTAL CONTROL: (FOR EXPECTED USE OF LAND AS DEFINED BY (5J-17)) THE FIELD MEASUREMENTS VERIFIED BY CALCULATIONS OF A CLOSED GEOMETRIC FIGURE BASED UPON FIELD INFORMATION TAKEN IN THE FIELD BY TOTAL STATION AND OR GPS

COMMERCIAL/HIGH RISK LINEAR: 1 FOOT IN 10,000 FEET

LINEAR: 1 FOOT IN 7.500 FEET LINEAR: 1 FOOT IN 5,000 FEET

LOCATION MAP (N.T.S.)

LOTS 2 AND 4, SQUARE 3 KEY WEST, FL



LEGAL DESCRIPTION:

On the Island of key West and is Subdivision 10 and Part of Subdivisions 11 and 13 of E.O. Gwynn's Diagram of Lots 2 and 4, of Square 3, according to Simonton & Wall's Addition of the City of key West, which said diagram is recorded in Book "H" on page 669, Monroe County Records, and more particulary described as follows:

Commencing at a point on the Northern side of Division and Duval Streets, 100 feet Northeasterly from the corner of Division and Duval Streets, and running thence Northeasterly along Division Street 48 feet; thence at right angles in a Northwesterly direction 107 feet; thence at right angles in a Southwesterly direction 48 feet; thence at right angles in a Southeasterly direction 107 feet to the place of beginning on Division Street. A/K/A 500 block (or 501) Truman Street, Key West, Florida.

SURVEYORS NOTE

BENCHMARK INFORMATION: **NOT REQUESTED**

FLOOD INFORMATION:

= RIGHT OF WAY STATION

TANGENT
SANITARY SEWER

COMMUNITY NUMBER 120168 12087C1516 ATE OF FIRM IRM ZONE

FIELD WORK INFORMATION

DATE DRAFTING 11-14-2019

ATE OF ORIGNAL SURVEY :02-19-1999

SYMBOL LEGEND:

CONC. POLE

ELECTRIC BOX

TRAFFIC SIGNAL BOX

STORM SEWER/CATCH BASIN

■ WATER METER

SIGN

TELEPHONE BOX

WATER VALVE EL.1.05 ELEVATIONS

TRAFFIC LANE FLOW CENTER LINE


MONUMENT LINE

DIAMETER Ø

MONROE COUNTY SURVEYING & MAPPING,INC SURVEYORS & MAPPERS, CIVIL ENGINEERS A DIVISION OF ZURWELLE-WHITTAKER, INC (ESTAB. 1926) 100 TRUMAN AVENUE, KEY WEST, FL 33040 CERTIFICATE OF AUTHORIZATION NO. LB8236 PH: (305) 534-4668 OR (305) 293-0466 FAX (305) 531-4589 MEMBER: FLORIDA LAND SURVEYOR'S COUNCIL, FLORIDA SURVEYING AND MAPPING SOCIETY

ILAN FRIEDMAN 511 TRUMAN AVENUE KEY WEST, FL 33040





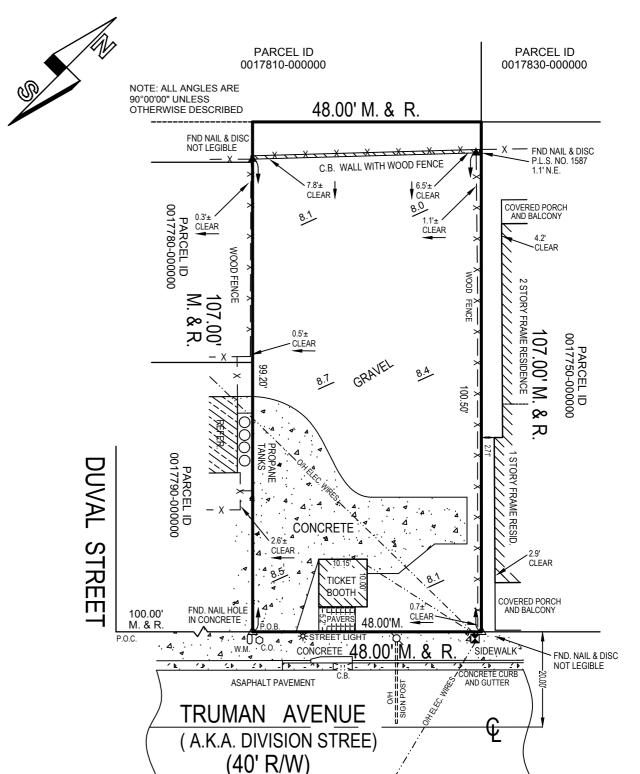
1"=20'



SURVEYOR'S CERTIFICATE:

I HEREBY CERTIFY THAT THE ATTACHED "BOUNDARY SURVEY" WAS PREPARED UNDER MY DIRECTION AND IS TRUE AND CORRECT TO THE BEST OF MY KNOWLEDGE AND BELIEF, AND THAT THE SURVEY MEETS THE STANDARDS OF PRACTICE SET FORTH BY THE FLORIDA BOARD OF PROFESSIONAL SURVEYORS AND MAPPERS PURSUANT TO CHAPTER 5J-17, FLORIDA ADMINISTRATIVE CODE PURSUANT TO SECTION 472.027.

\\FRED\Island Surveying Data\Data MCSM\Drawnings\Key West\Block 76\511 Truman Ave\511 TRUMAN.dwg



BOUNDARY SURVEY

511 TRUMAN AVENUE

PROPOSED DESIGN

SITE PLAN

511 TRUMAN AVENUE SITE AND PROPOSED IMPROVEMENTS OF 2-STORY COMMERICAL AND 2-DWELLING UNIT STRUCTURE, SURFACE PARKING, ACCESSORY DRIVEWAY, LANDSCAPING

GRAPHIC DESCRIPTION, FLOOR PLANS, RENDERINGS OF FRONT,
SIDE AND REAR OF STRUCTURE, FRONT CONTEXT ELEVATION,
LONGITUDINAL SECTIONS

STREET-SIDE PHOTOS OF 926 DUVAL ST., 925 DUVAL ST., 511 TRUMAN AVE., 513 TRUMAN AVE., AND 517 TRUMAN AVE.

MIXED USE BUILDING FOR:

511 TRUMAN AVE.

KEY WEST, FLORIDA 33040

INDEX:

COVER RENDERINGS

A-1 SITE PLAN / SITE DATA

A-2 FLOOR PLANS
A-3 COLOR ELEVATIONS

A-4 COLOR ELEVATIONSA-5 FRONT CONTEXT ELEVATION


4-6 SECTIONS



285 Sevilla Avenue Coral Gables, Fl 33134

Ph (305) 444-4433 Fax (305) 444-0181

PETER BLITSTEIN LIC. No. - AR0007570



project name

New mixed use building for:

511 TRUMAN AVENUE, KEY WEST, FL

date

revisions

drawn by

F.P./ D.M./ M.S.

sheet tittle

COVER

SCALE: AS SHOWN

sheet number










285 Sevilla Avenue Coral Gables, FI 33134 Ph (305) 444-4433 Fax (305) 444-0181

PETER BLITSTEIN LIC. No. - AR0007570



project name

New mixed use building for:

511 TRUMAN AVENUE, KEY WEST, FL

date

revisions

drawn by

F.P./ D.M./ M.S. sheet tittle

RENDERINGS


SCALE: AS SHOWN

sheet number





285 Sevilla Avenue Coral Gables, FI 33134 Ph (305) 444-4433 Fax (305) 444-0181



project name

New mixed use building for:

511 TRUMAN AVENUE, KEY WEST, FL

revisions

drawn by

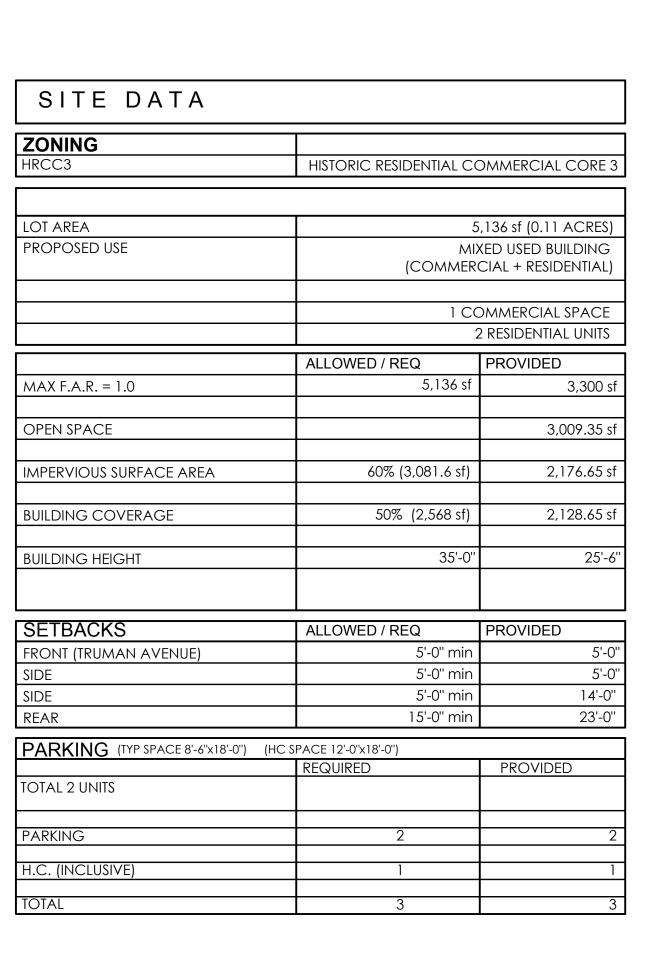
F.P./ D.M./ M.S.

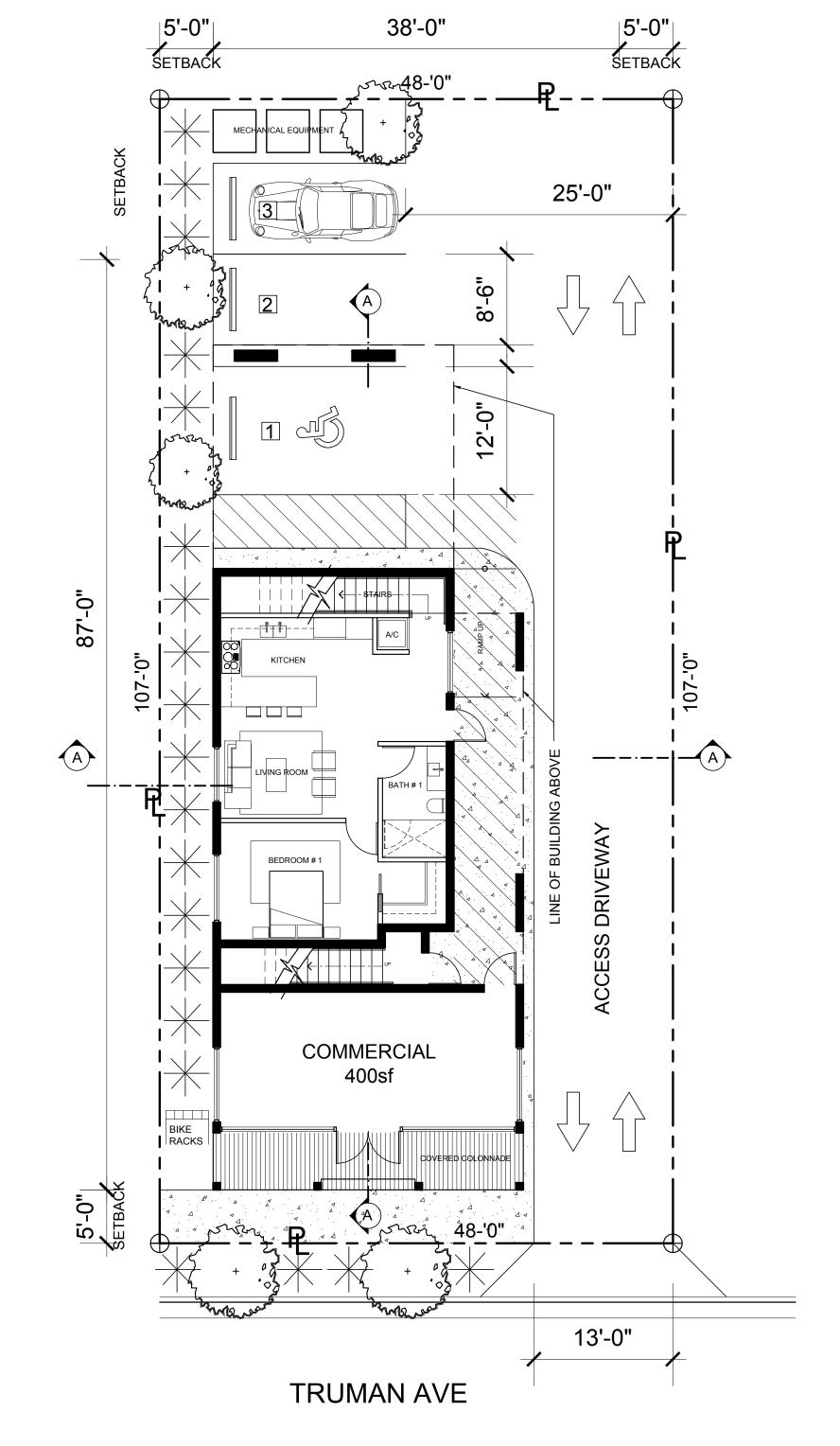
sheet tittle

RENDERINGS

SCALE: AS SHOWN

sheet number








285 Sevilla Avenue Coral Gables, Fl 33134 Ph (305) 444-4433 Fax (305) 444-0181

PETER BLITSTEIN LIC. No. - AR0007570



project name

New mixed use building for:

511 TRUMAN AVENUE, KEY WEST, FL

date

revisions

f.P./ D.M./ M.S.

sheet tittle

SITE PLAN

SCALE: AS SHOWN

sheet number



UNIT A (3 BED / 2 BATH)


UNIT B (3 BED / 2 BATH)

COMMERCIAL



285 Sevilla Avenue Coral Gables, Fl 33134 Ph (305) 444-4433 Fax (305) 444-0181

PETER BLITSTEIN LIC. No. - AR0007570



project name

New mixed use building for:

511 TRUMAN AVENUE, KEY WEST, FL

date

revisions

drawn by

F.P./ D.M./ M.S.

sheet tittle

FLOOR PLANS

SCALE: AS SHOWN

sheet number



SOUTH-EAST ELEVATION (FRONT)

SCALE: 1/4" = 1' - 0"




NORTH-EAST ELEVATION

SCALE: 1/4" = 1' - 0"



285 Sevilla Avenue Coral Gables, FI 33134 Ph (305) 444-4433 Fax (305) 444-0181

PETER BLITSTEIN LIC. No. - AR0007570



project name

New mixed use building for:

511 TRUMAN AVENUE, KEY WEST, FL

date

revisions

drawn by

F.P./ D.M./ M.S.

EXTERIOR ELEVATIONS

SCALE: AS SHOWN

sheet number



NORTH-WEST ELEVATION (REAR)

SCALE: 1/4" = 1' - 0"




SOUTH-WEST ELEVATION

SCALE: 1/4" = 1' - 0"



285 Sevilla Avenue Coral Gables, FI 33134 Ph (305) 444-4433 Fax (305) 444-0181

PETER BLITSTEIN LIC. No. - AR0007570



project name

New mixed use building for:

511 TRUMAN AVENUE, KEY WEST, FL

date

revisions

drawn by

F.P./ D.M./ M.S.
sheet tittle

EXTERIOR ELEVATIONS

SCALE: AS SHOWN

sheet number



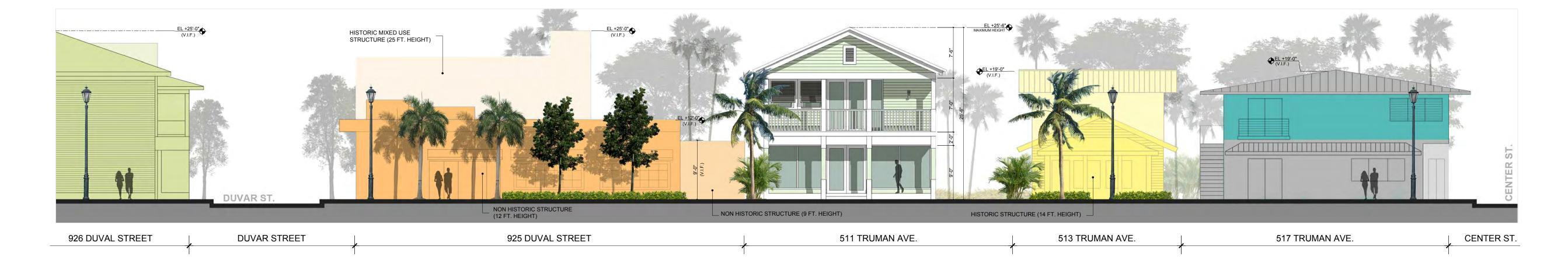








926 DUVAL ST 925 DUVAL ST 511 TRUMAN AVE. 513 TRUMAN AVE. 517 TRUMAN AVE.




FRONT CONTEXT ELEVATION (TRUMAN AVENUE)

SCALE: 1/8" = 1' - 0"



285 Sevilla Avenue Coral Gables, FI 33134 Ph (305) 444-4433 Fax (305) 444-0181

PETER BLITSTEIN LIC. No. - AR0007570



project name

New mixed use building for:

511 TRUMAN AVENUE, KEY WEST, FL

date

revisions

10 1131011

drawn by

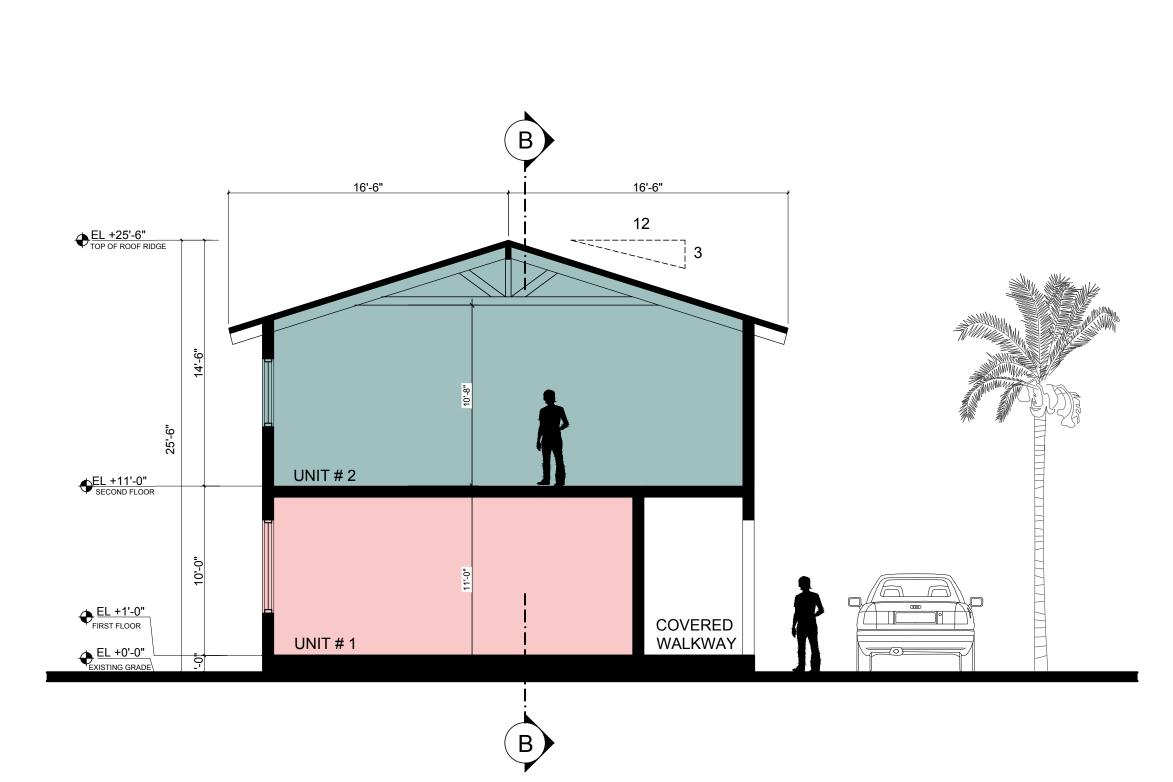
F.P./ D.M./ M.S.

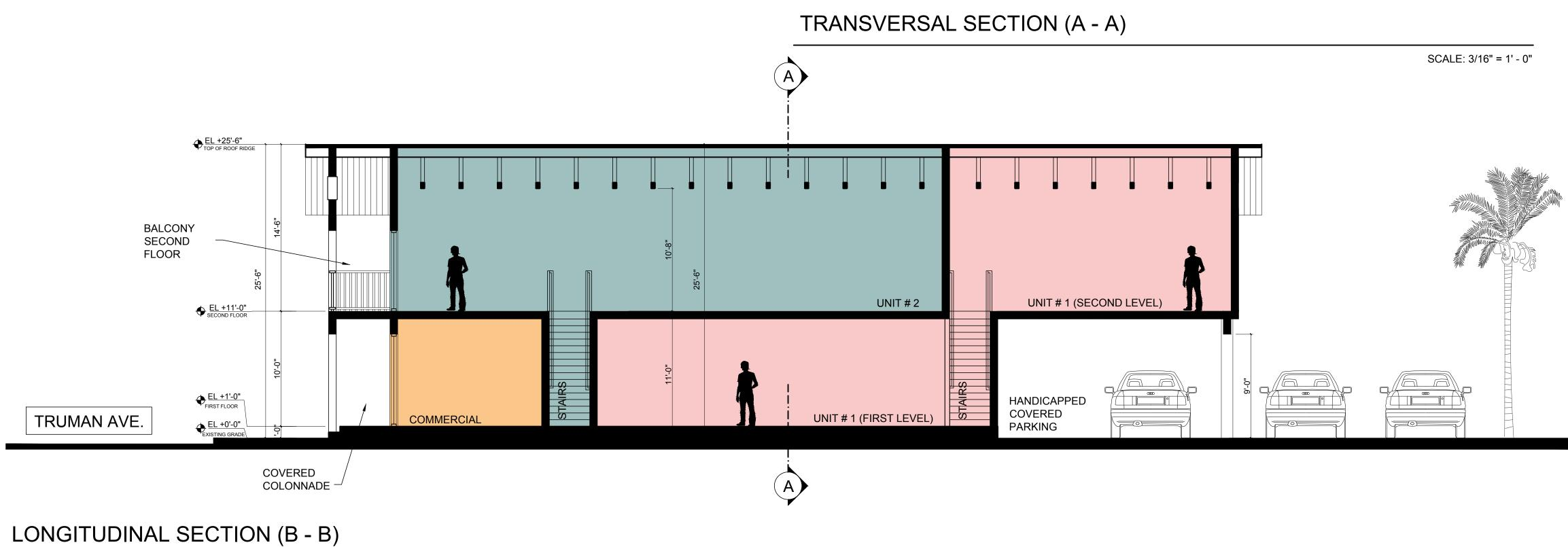
sheet tittle

EXTERIOR CONTEXT ELEVATIONS

SCALE: AS SHOWN


sheet number





285 Sevilla Avenue Coral Gables, FI 33134 Ph (305) 444-4433 Fax (305) 444-0181

PETER BLITSTEIN LIC. No. - AR0007570



project name

New mixed use building for:

511 TRUMAN AVENUE, KEY WEST, FL

date

revisions

drawn by

F.P./ D.M./ M.S.

sheet tittle

SCALE: 3/16" = 1' - 0"

SECTIONS

SCALE: AS SHOWN sheet number

MISCELLANEOUS INFORMATION

RESOLUTION NO. 06-125

VARIANCE: 925 DUVAL ST - 511 TRUMAN AVE

A RESOLUTION OF THE KEY WEST BOARD OF ADJUSTMENT TO ALLOW THE SEPARATION OF A DUVAL STREET RESTAURANT AND MULTI-BOOTH SITE FROM ITS TRUMAN AVENUE PARKING AND LANDSCAPE/OPEN SPACE SITE (EACH HAVING A DIFFERENT OWNER) BY BUILDING VARIANCES TO GRANTING BUILDING COVERAGE, IMPERVIOUS SURFACE RATIO, LANDSCAPING, OPEN SPACE AND OFF-STREET PARKING REGULATIONS FOR PROPERTY IN THE HRCC-3, HISTORIC RESIDENTIAL COMMERCIAL CORE - DUVAL STREET OCEANSIDE ZONING DISTRICT, UNDER THE CODE OF ORDINANCES OF THE CITY OF KEY WEST, FOR PROPERTY LOCATED AT 925 DUVAL FLORIDA, STREET AND 511 TRUMAN AVENUE, KEY WEST, FLORIDA (RE# 00017790-000000 AND 00017750-000000)

whereas, the Board of Adjustment finds that special conditions and circumstances exist which are peculiar to the land, structure, or building involved and which are not applicable to other land, structures or buildings in the same district; and

WHEREAS, the Board of Adjustment finds that the special conditions do not result from the action or negligence of the applicant; and

whereas, the Board of Adjustment finds that granting the variance requested will not confer upon the applicant any special privileges denied by the land development regulations to other lands, buildings or structures in the same zoning district; and

WHEREAS, the Board of Adjustment finds that literal interpretation of the provisions of the land development regulations would deprive the applicant of rights commonly enjoyed by other properties in this same zoning district under the terms of this ordinance and would work unnecessary and undue hardship on the applicant; and

WHEREAS, the Board of Adjustment finds that the variance granted is the minimum variance that will make possible the reasonable use of the land, building or structure; and

WHEREAS, the Board of Adjustment finds that the grant of the variance will be in harmony with the general intent and purpose of the land development regulations and that such variance will not be injurious to the area involved or otherwise detrimental to the public interest or welfare; and

WHEREAS, the Board of Adjustment finds that no nonconforming use of neighboring lands, structures, or buildings in the same district, and no permitted use of lands, structures or buildings in other districts shall be considered grounds for the issuance of a variance; and

WHEREAS, the Board of Adjustment finds that the applicant has demonstrated a "good neighbor policy" by contacting or making a reasonable attempt to contact all noticed property owners who have objected to the variance application, and by addressing the objections expressed by those neighbors.

NOW, THEREFORE, BE IT RESOLVED by the Board of Adjustment of the City of Key West, Florida:

Section 1. That variances to BUILDING SETBACK, BUILDING COVERAGE, IMPERVIOUS SURFACE RATIO, LANDSCAPING, OPEN SPACE AND OFF-STREET PARKING regulations for property in the HRCC-3, HISTORIC RESIDENTIAL COMMERCIAL CORE - DUVAL STREET OCEANSIDE Zoning District, under the Code of Ordinances of the City of Key West, Florida, are hereby granted as follows to: SECTION 122-750(6)(c.) OF 14.1 FEET, FROM THE 15 FEET MINIMUM REAR BUILDING SETBACK REQUIRED TO THE 0.9 FEET PROPOSED, FOR A DISTANCE OF 16 FEET (EXISTING COOLER ADDITION); SECTION 122-750(4)(a.), OF 2.5 PERCENT FROM THE 50 PERCENT MAXIMUM BUILDING COVERAGE ALLOWED, TO THE 52.5 PERCENT PROPOSED; SECTION 122-750(4)(b.), OF 27.5 PERCENT, FROM THE 60 PERCENT ALLOWED MAXIMUM IMPERVIOUS SURFACE RATIO, TO THE 87.5 PERCENT PROPOSED; SECTION 108-412, OF 11 PERCENT, FROM THE 20 PERCENT MINIMUM LANDSCAPING REQUIRED TO THE 9 PERCENT PROPOSED; SECTION 108-346, OF 11 PERCENT, FROM THE 20 PERCENT MINIMUM OPEN SPACE REQUIRED TO THE 9 PERCENT PROPOSED; AND SECTIONS 108-572 AND 108-573, TO ALLOW REMOVAL OF ALL VEHICLE PARKING SPACES (9 EXISTING, INCLUDING 3 MINIMUM REQUIRED SPACES), TO ALLOW A DRIVEWAY TO BECOME ONE PARKING SPACE, AND TO ADD 8 BICYCLE SPACES ON THE REMAINING RESTAURANT SITE. THE PURPOSE OF THE REQUEST IS TO ALLOW

THE SEPARATION OF A DUVAL STREET RESTAURANT AND MULTI-BOOTH SITE FROM ITS TRUMAN AVENUE PARKING AND LANDSCAPE/OPEN SPACE SITE (EACH HAVING A DIFFERENT OWNER) FOR PROPERTY LOCATED AT 925 DUVAL STREET AND 511 TRUMAN AVENUE, KEY WEST, FLORIDA (RE# 00017790-000000 AND 00017750-000000).

Section 2. It is a condition of this variance that full, complete, and final application for all permits required for any new construction for any use and occupancy for which this variance is wholly or partly necessary, whether or not such construction is suggested or proposed in the documents presented in support of this variance, shall be submitted in its entirety within 12 months after the date hereof; and further, that no application or reapplication for new construction for which the variance is wholly or partly necessary shall be made after expiration of the 12-month period without the applicant obtaining an extension from the Board of Adjustment and demonstrating that no change of circumstances to the property or its underlying zoning has occurred.

section 3. The failure to submit a full and complete application for permits for new construction for which this variance is wholly or partly necessary, or the failure to complete new construction for use and occupancy pursuant to this variance in accordance with the terms of a City building permit issued upon timely application as described in Section 2 hereof, shall immediately operate to terminate this variance, which variance

shall be of no force or effect.

Section 4. This variance does not constitute a finding as to ownership or right to possession of the property, and assumes, without finding, the correctness of applicant's assertion of legal authority respecting the property.

Section 5. This Resolution shall go into effect immediately upon its passage and adoption and authentication by the signatures of the presiding officer and the Clerk of the Commission.

	Read and passed on first reading at a regular meeting held
this	
	Authenticated by the presiding officer and Clerk of the Board
on _	6th day of April, 2006.
ATTES	Filed with the Clerk on April 6 , 2006. MORGAN MCPHERSON, CHAIRMAN BOARD OF ADJUSTMENT

The Historic Architectural Review Commission will hold a public meeting at <u>5:30 p.m.</u>, <u>December 17, 2019 at City Hall</u>, <u>1300 White Street</u>, Key West, Florida. The purpose of the hearing will be to consider a request for:

NEW TWO-STORY MIXED-USE STRUCTURE TOTALING 3,300 SQUARE FEET. FIRST FLOOR TO BE 400SF OF COMMERCIAL FACING TRUMAN AVENUE. REMAINING 2,900SF TO BE RESIDENTIAL. 3 SURFACE PARKING SPACES AT THE REAR. DEMOLITION OF EXISTING NON-HISTORIC KIOSK.
#511 TRUMAN AVENUE

Applicant – Wayne LaRue Smith Application #H2019-0049

If you wish to see the application or have any questions, you may visit the Planning Department during regular office hours at 1300 White Street, call 305-809-3973 or visit our website at www.citvofkevwest-fl.gov.

ADA ASSISTANCE: It is the policy of the City of Key West to comply with all requirements of the Americans with Disabilities Act (ADA). Please call the TTY number at 800-955-8771 or 800-955-8770 (Voice) or the ADA Coordinator at 305-809-3811 at least five business days in advance for sign language interpreters, assistive listening devices, or materials in accessible format.

THIS NOTICE CAN NOT BE REMOVED FROM THE SITE UNTIL HARC FINAL DETERMINATION

HARC POSTING AFFIDAVIT

COUNTY OF MONROE:	
BEFORE ME, the undersigned authority, per	rc

	DRE ME, the undersigned authority, personally appeared
1.	That a legal notice for Public Notice of Hearing of the Historic Architectural Review Commission (HARC) was placed on the following address: 511 Truman Avenue, Key West, FLon the _6th day of _December_, 2019.
	This legal notice(s) contained an area of at least 8.5"x11".
	The property was posted to notice a public hearing before the Key West Historic Architectural Review Commission to be held on _December 17_, 2019
	The legal notice(s) is/are clearly visible from the public street adjacent to the property.
	The Certificate of Appropriateness number for this legal notice is $\#H2019-0049$
2.	A photograph of that legal notice posted in the property is attached hereto.
	Signed Name of Affiant:
	Date: 12/6/20/9 Address: 509 Whitherd Street City: 15/2 15/2
The f	Date: 12/6/2019 Address: 509 Whitherd Street City: by best
By (P	Date: 12/6/20/9 Address: 509 Whither Start City: 15/2 West State, Zip: 17. 33040 orgoing instrument was acknowledged before me on this 11/2 day of

POSTING PHOTOS





PROPERTY APPRAISER INFORMATION



Disclaimer

The Monroe County Property Appraiser's office maintains data on property within the County solely for the purpose of fulfilling its responsibility to secure a just valuation for ad valorem tax purposes of all property within the County. The Monroe County Property Appraiser's office cannot guarantee its accuracy for any other purpose. Likewise, data provided regarding one tax year may not be applicable in prior or subsequent years. By requesting such data, you hereby understand and agree that the data is intended for ad valorem tax purposes only and should not be relied on for any other purpose.

By continuing into this site you assert that you have read and agree to the above statement.

Summary

00017750-000000 Parcel ID Account# 1018201 1018201 Property ID Millage Group 10KW

Location 511 TRUMAN Ave, KEY WEST

Address

KW PT LOT 4 SQR 8 TR 4 OR245-276/77 OR507-56 OR769-173 OR899-346 OR1115-378/79QC Legal Description

OR1115-380/81 OR1117-464/65 OR1497-520/21 OR1818-1155/57Q/C(LG) (Note: Not to be used on legal documents.)

Neighborhood 32080

PARKING LOT (2800) **Property Class**

Subdivision Sec/Twp/Rng 06/68/25 Affordable No

Housing



Owner

FRIEDMAN ILAN C/O SMITH LAW FIRM 509 WHITEHEAD ST STE 3 Key West FL 33040

Valuation

	2019	2018	2017	2016
+ Market Improvement Value	\$0	\$0	\$0	\$0
+ Market Misc Value	\$1,162	\$1,220	\$1,278	\$1,394
+ Market Land Value	\$752,167	\$729,826	\$342,263	\$342,752
= Just Market Value	\$753,329	\$731,046	\$343,541	\$344,146
= Total Assessed Value	\$415,684	\$377,895	\$343,541	\$334,071
- School Exempt Value	\$0	\$0	\$0	\$0
= School Taxable Value	\$753,329	\$731,046	\$343,541	\$344,146

Land

Land Use	Number of Units	Unit Type	Frontage	Depth
COMMERCIAL DRY (100D)	5,136.00	Square Foot	48	107

Yard Items

Description	Year Built	Roll Year	Quantity	Units	Grade
TIKI	1999	2000	1	1/// SE	1

Sales

Sale Date	Sale Price	Instrument	Instrument Number	Deed Book	Deed Page	Sale Qualification	Vacant or Improved
1/11/2002	\$73,000	Quit Claim Deed		1818	1155	P - Unqualified	Vacant
12/1/1997	\$87,400	Warranty Deed		1497	0520	H - Unqualified	Improved
12/1/1989	\$1	Warranty Deed		1115	380	M - Unqualified	Vacant
12/1/1983	\$1	Warranty Deed		899	346	M - Unqualified	Vacant
2/1/1972	\$10,000	Conversion Code		769	173	O - Oualified	Vacant

Permits

Number ♦	Date Issued ♦	Date Completed ♦	Amount ♦	Permit Type ♦	Notes ♦
02/2434	9/12/2002		\$1		AWNINGS

View Tax Info

View Taxes for this Parcel

Photos



Мар



TRIM Notice

Trim Notice

2019 Notices Only

No data available for the following modules: Buildings, Commercial Buildings, Mobile Home Buildings, Exemptions, Sketches (click to enlarge).

The Monroe County Property Appraiser's office maintains data on property within the County solely for the purpose of fulfilling its responsibility to secure a just valuation for ad valorem tax purposes of all property within the County. The Monroe County Property Appraiser's office cannot guarantee its accuracy for any other purpose. Likewise, data provided regarding one tax year may not be applicable in prior or subsequent years. By requesting such data, you hereby understand and agree that the User Privacy Policy GDPR Privacy Notice



Last Data Upload: 12/11/2019 2:22:32 AM

Version 2.3.27