

Historic Architectural Review Commission

Staff Report for Item 5

To: Chairman Bryan Green and Historic Architectural Review Commission

Members

From: Kathleen McDonald, MHP

Historic Preservation Planner II

Meeting Date: February 25, 2020

January 29, 2020 Postponed

November 20, 2019 **Postponed**

Applicant: Artibus Design

Application Number: H2019-0047

Address: #1226 South Street

Description of Work:

Demolition of existing roof overhangs on first and second levels of the rear. Demolition of existing concrete porch. Partial demolition of rear wall for openings into new addition.

Site Facts:

The site under review is a lot containing a main residence and a rear accessory unit. The property is listed as historic, non-contributing to the Key West Historic District. Both existing buildings are listed on the property appraiser's website as two-story, frame vernacular structures that were built circa 1943.

Ordinances Cited on Review:

• Section 102-218, Criteria for demolitions (LDR102:15-102:16).

Staff Analysis:

A Certificate of Appropriateness is under review for the demolition of historic structures, including rear roof overhangs and portions of the rear wall at 1226 South Street. The applicant is

also proposing demolition of the existing concrete front and rear porches as well as the existing carport structure. The applicant has submitted architectural drawings for the new proposal.

It is staff's opinion that the request for the demolition of historic portions of the building shall be based on the demolition criteria of Chapter 102 Section 218 of the LDR's. The criteria state the following;

- a) The historic architectural review commission shall issue a certificate of appropriateness for an application for demolition:
 - 1) If the subject of the application is a contributing or historic building or structure, then it should not be demolished unless its condition is irrevocably compromised by extreme deterioration or it does not meet any of the criteria of section 102-125(1) through (9).

It is staff's opinion that the roof overhangs and wall at the rear of the historic house are not irrevocably compromised by extreme deterioration. It is unlikely that the front porch, rear porch, and carport structure are original to the building.

The following is the criteria of section 102-125:

1) Embodies no distinctive characteristics of a type, period, or method of construction of aesthetic or historic significance in the city and is not a significant and distinguishable building entity whose components may lack individual distinction;

Staff opines that the historic entryway elements and the wall at the rear embody no significant architecture or methods of construction.

2) Is not specifically associated with events that have made a significant contribution to local, state, or national history;

Staff has not found any significant events that have happened on the site that have contributed to local, state, or national history.

3) Has no significant character, interest, or value as part of the development, heritage, or cultural characteristics of the city, state or nation, and is not associated with the life of a person significant in the past;

The features of the house in question do not have significant value as part of a development, heritage, or cultural characteristics of the city.

4) Is not the site of a historic event with a significant effect upon society;

Staff has not found that the house is associated to any significant event.

5) Does not exemplify the cultural, political, economic, social, or historic heritage of the city;

The portions of the house in question are not an example of cultural, political, economic, social, or historic heritage of the city.

6) Does not portray the environment in an era of history characterized by a distinctive architectural style;

The portions of the house in question are not unique examples of distinctive architectural style.

7) If a part of or related to a square, park, or other distinctive area, nevertheless should not be developed or preserved according to a plan based on the area's historic, cultural, natural, or architectural motif;

The house in question is not part of a park or square.

8) Does not have a unique location or singular physical characteristic which represents an established and familiar visual feature of its neighborhood or of the city, and does not exemplify the best remaining architectural type in a neighborhood; and

The rear roof overhangs, rear wall, and the front porch of the historic house do not have a unique location representative of visual features of the neighborhood, and they do not exemplify a type of architecture in the neighborhood.

9) Has not yielded, and is not likely to yield, information important in history.

The rear roof overhangs, rear wall, and the front porch have not yielded, and are not likely to yield, important information in history.

It is staff's opinion that the Commission can review the request for demolition. If approved this will be the first of two required readings for demolition.

APPLICATION

HARC MAJOR PROJECTS CERTIFICATE OF APPROPRIATENESS

\$400 NON-REFUNDABLE BASE APPLICATION FEE - OTHER FEES MAY BE APPLICABLE



City of Key West

1300 WHITE STREET
KEY WEST, FLORIDA 33040

HARC COA # 2019-004	REVISION #	INITIAL & DATE
FLOOD ZONE	ZONING DISTRICT	BLDG PERMIT #

A PRE-APPLICATION MEETING WITH HARC STAFF IS REQUIRED PRIOR TO SUBMITTAL

ADDRESS OF PROPOSED PROJECT:	1226 South St	
NAME ON DEED:	Mathew R Reed, Colleen C Reed	PHONE NUMBER (850) 316-7932
OWNER'S MAILING ADDRESS:	1226 South St	EMAIL matt.r.reed06@gmail.com
	Key West, FL 33040	
APPLICANT NAME:	Serge Mashtakov P.E.	PHONE NUMBER (305) 304-3512
APPLICANT'S ADDRESS:	3706 N. Roosevelt Blvd, Suite i-208	EMAIL Serge@artibusdesign.com
		3
APPLICANT'S SIGNATURE:		DATE 10/21/2019
ANY PERSON THAT MAKES CHANG	SES TO AN APPROVED CERTIFICATE OF APPROPRIA	TENERO WILL
EXCEEDING THE SCOPE OF THE DESCRIPTION WORK AND THE SUBMITTED PLANS, THE AFOR PROJECT INCLUDES: REPLACEMENT (PROJECT INVOLVES A CONTRIBUTING S PROJECT INVOLVES A STRUCTURE THA	EDGES THAT THE SCOPE OF WORK AS DESCRIBED IN THE A CITY. THE APPLICANT FURTHER STIPULATES THAT SHOULD OF WORK, AS DESCRIBED HEREIN, AND IF THERE IS CONFLEMENTIONED DESCRIPTION OF WORK SHALL BE CONTROLL OF WINDOWS RELOCATION OF A STRUCTURE TRUCTURE: YES NO _X INVOLVES A T IS INDIVIDUALLY LISTED ON THE NATIONAL REGION INCLUDING MATERIALS, HEIGHT, DIMENSIONS	FURTHER ACTION BE TAKEN BY THE CITY FOR ICTING INFORMATION BETWEEN THE DESCRIPTION OF ING. RE ELEVATION OF A STRUCTURE HISTORIC STRUCTURE: YES NO STER: YES NO
GENERAL: Proposed two story re	ear addition 14.7 ft deep, 28.33ft wide w	sith covered asset to the
Two bedrooms, one bathroom,	kitchen and dining room. Height of the	addition +/ 21.75 #
Aproximate gross area of addi	tion is 754 sq.ft. conditioned. Woodfra	and construction with compact at it.
aluminum impact windows and	doors, standing seam galvanized met	al recting Front parallel 199
MAIN BUILDING: Interior remode	of first story with rearangements to m	arround. Front porch addition.
	Tearangements to ma	aster bedroom, closet and bathroom.
EMOLITION (PLEASE FILL OUT AND ATT	ACH DEMOLITION APPENDIX): Demo existing	roof overhangs on first and second
evels of the rear. Demo existing	g concrete porch. Demo parts of rear w	vall for new openings into addition.

APPLICATIONS MUST BE SUBMITTED IN PERSON WITH HARD COPIES BY 3PM ON THE SCHEDULED DEADLINE PLEASE SEND AN ELECTRONIC COPY OF ALL DOCUMENTS TO HARC@CITYOFKEYWEST-FL.GOV

	0 11.00
ACCESSORY STRUCTURE(S): No changes proposed.	
shanges proposed.	
PAVERS:	FENCES:
DECKS: Proposed word from	
DECKS: Proposed wood frame deck covered and open, +/- 25 inches above grade	PAINTING:
open, 17-23 litelies above grade	
SITE (INCLUDING GRADING, FILL, TREES, ETC):	POOLS (INCLUDING EQUIPMENT):
ACCESSORY EQUIPMENT (GAS, A/C, VENTS, ETC.):	OTHER:
	VIII.

OFFICIAL USE ONLY:		HARC COMMISS	SION REVIEW	EXPIRES ON:
MEETING DATE:				
	APPROVED _	NOT APPROVED	DEFERRED FOR FUTURE CONSIDERATION	INITIAL:
MEETING DATE:			DEFERRED FOR FUTURE CONSIDERATION	INITIAL
MEETING DATE: REASONS OR CONDITIONS:			DEFERRED FOR FUTURE CONSIDERATION	INITIAL
STAFF REVIEW COMMENTS.				
STAFF REVIEW COMMENTS:				
STAFF REVIEW COMMENTS:				
STAFF REVIEW COMMENTS:		SECON	ID READING FOR DEMO:	

THIS APPLICATION MAY BE REVIEWED BY PLANNING DEPARTMENT STAFF.

HARC Certificate of Appropriateness: Demolition Appendix



HARC COA #	INITIAL & DATE
ZONING DISTRICT	BLDG PERMIT #

PEST, FLOW	
ADDRESS OF PROPOSED PROJECT:	1226 South St
PROPERTY OWNER'S NAME:	
APPLICANT NAME:	Mathew R Reed, Colleen C Reed
AFFEIGANT NAME:	Serge Mashtakov, P.E. Artibus Design LLC
	and that the work shall conform to all applicable laws of this jurisdiction. By receiving a Certificate of ct will require a Building Permit approval PRIOR to proceeding with the work outlined above and that bication. I also understand that any changes to an approved Certificate of Appropriateness must be Colleen Reed 10/21/19 DATE AND PRINT NAM
	DETAILED PROJECT DESCRIPTION OF DEMOLITION
Demo existing roof overhangs	s on first and second levels of the rear. Demo existing concrete porch.
Demo parts of rear wall for new	openings into addition.
CRITERIA I	FOR DEMOLITION OF CONTRIBUTING OR HISTORIC STRUCTURES:
Before any Certificate of Appropriate must find that the following requirement	eness may be issued for a demolition request, the Historic Architectural Review Commission ents are met (please review and comment on each criterion that applies);
(1) If the subject of the application is a co	ontributing or historic building or structure, then it should not be demolished unless its condition is terioration or it does not meet any of the following criteria:
(a) The existing condition of	f the building or structure is irrevocably compromised by extreme deterioration.
Not applicable	•
2) Or explain how the building or structure	re meets the criteria below:
(a) Embodies no distinctive	characteristics of a type, period, or method of construction of aesthetic or historic significance in the
CILV and is not a significant a	and distinguishable building ontity whose server to the state of motions of minutation in the

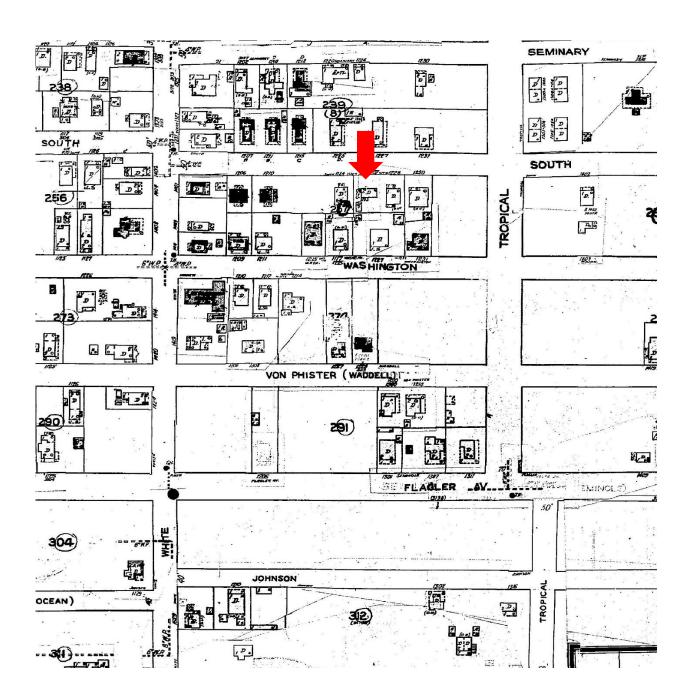
city and is not a significant and distinguishable building entity whose components may lack individual distinction.

No distinctive characteristics of the type, period, or method of construction is reprisented in roof

overhangs of the rear nor in existing front concrete porch.

Nothing in this application is intended to alter the authority of the Building Official to condemn for demolition dangers as provided in Section 102-218 of the Land Development Regulations and Chapter 14 of the Code of Ordina	inces.
(b) Is not specifically associated with events that have made a significant contribution to local, state, or national histo	ory.
Not associated with events of local, state nor national history.	
(c) Has no significant character, interest, or value as part fo the development, heritage, or cultural characteristics of t state or nation, and is not associated with the life of a person significant in the past.	he city
No significatn character, interest, or value is affected by the proposed demolition.	
(d) Is not the site of a historic event with significant effect upon society.	
Property is not the site of a historic event.	
(e) Does not exemplify the cultural, political, economic, social, or historic heritage of the city.	
No cultural, political, economic, social, or historic heritage of the city is affected by the demolition.	
(f) Does not portray the environment in an era of history characterized by a distinctive architectural style.	
lo distinctive architectural style is represented in rear roof overhangs nor in front porch.	
(g) If a part of or related to a square, park, or other distinctive area, nevertheless should not be developed or preserved	1
according to a plan based on the area's historic, cultural, natural, or architectural motif. ot part of the above.	
(h) Does not have a unique location or singular physical characteristic which represents an established and familiar visu feature of its neighborhood or of the city, and does not exemplify the best remaining architectural type in a neighborhoo	ual d.

(i) Has not yielded, and is not likely to yield, information important in history. No historic information is yielded. CRITERIA FOR DEMOLITION OF NON-CONTRIBUTING OR NON-HISTORIC STRUCTURES: The following criteria will also be reviewed by the Historic Architectural Review Commission for proposed demolitions. The Comments on each criterion that applies); (1) Removing buildings or structures that are important in defining the overall historic character of a district or neighborhood so that the character is diminished. Historic character of the district and neighborhood will not be affected by the proposed demolition. 2) Removing historic buildings or structures and thus destroying the historic relationship between buildings or structures and open space. The application does not request the demolition of the historic building - only front concrete porch and parts of rear coof overhangs and rear walls. Historic landscape will not be affected by the proposed demolition activities of overhangs and rear walls. Historic landscape will not be affected by the proposed demolition activities apportant in defining the historic character of a site or the surrounding district or neighborhood. Removing an historic building or structure in a complex; or removing a building facade; or removing a significant later addition that is apportant in defining the historic character of a site or the surrounding district or neighborhood.	Not a unique location.	
CRITERIA FOR DEMOLITION OF NON-CONTRIBUTING OR NON-HISTORIC STRUCTURES: The following criteria will also be reviewed by the Historic Architectural Review Commission for proposed demolitions. The Commission shall not issue a Certificate of Appropriateness that would result in the following conditions (please review and comment on each criterion that applies); 1) Removing buildings or structures that are important in defining the overall historic character of a district or neighborhood so that the character is diminished.	(i) Has not yielded, and is not likely to yield, information important in history	
The following criteria will also be reviewed by the Historic Architectural Review Commission for proposed demolitions. The Commission shall not issue a Certificate of Appropriateness that would result in the following conditions (please review and comment on each criterion that applies); (1) Removing buildings or structures that are important in defining the overall historic character of a district or neighborhood so that the character is diminished. Historic character of the district and neighborhood will not be affected by the proposed demolition. (2) Removing historic buildings or structures and thus destroying the historic relationship between buildings or structures and open space. The application does not request the demolition of the historic building - only front concrete porch and parts of rear poof overhangs and rear walls. Historic landscape will not be affected by the proposed demolition activities (2) Removing an historic building or structure in a complex; or removing a building facade; or removing a significant later addition that is apportant in defining the historic character of a site or the surrounding district or neighborhood. Removing buildings or structures that would otherwise qualify as contributing.		
The following criteria will also be reviewed by the Historic Architectural Review Commission for proposed demolitions. The Commission shall not issue a Certificate of Appropriateness that would result in the following conditions (please review and comment on each criterion that applies); (1) Removing buildings or structures that are important in defining the overall historic character of a district or neighborhood so that the character is diminished. Historic character of the district and neighborhood will not be affected by the proposed demolition. (2) Removing historic buildings or structures and thus destroying the historic relationship between buildings or structures and open space. The application does not request the demolition of the historic building - only front concrete porch and parts of rear poof overhangs and rear walls. Historic landscape will not be affected by the proposed demolition activities (2) Removing an historic building or structure in a complex; or removing a building facade; or removing a significant later addition that is apportant in defining the historic character of a site or the surrounding district or neighborhood. Removing buildings or structures that would otherwise qualify as contributing.		
comment on each criterion that applies); (1) Removing buildings or structures that are important in defining the overall historic character of a district or neighborhood so that the character is diminished. Historic character of the district and neighborhood will not be affected by the proposed demolition. (2) Removing historic buildings or structures and thus destroying the historic relationship between buildings or structures and open space. The application does not request the demolition of the historic building - only front concrete porch and parts of rear poof overhangs and rear walls. Historic landscape will not be affected by the proposed demolition activities (2) Removing an historic building or structure in a complex; or removing a building facade; or removing a significant later addition that is applicable (3) Removing buildings or structures that would otherwise qualify as contributing.	CRITERIA FOR DEMOLITION OF NON-CONTRIBUTING OR NON-HISTORIC STRUCTURES:	
Historic character of the district and neighborhood will not be affected by the proposed demolition. 2) Removing historic buildings or structures and thus destroying the historic relationship between buildings or structures and open space. The application does not request the demolition of the historic building - only front concrete porch and parts of rear oof overhangs and rear walls. Historic landscape will not be affected by the proposed demolition activities a) Removing an historic building or structure in a complex; or removing a building facade; or removing a significant later addition that is apportant in defining the historic character of a site or the surrounding district or neighborhood. In applicable	comment on each criterion that applies);	se review and
Removing historic buildings or structures and thus destroying the historic relationship between buildings or structures and open space. The application does not request the demolition of the historic building - only front concrete porch and parts of rear portion of overhangs and rear walls. Historic landscape will not be affected by the proposed demolition activities. Removing an historic building or structure in a complex; or removing a building facade; or removing a significant later addition that is portant in defining the historic character of a site or the surrounding district or neighborhood. Removing buildings or structures that would otherwise qualify as contributing.	 Removing buildings or structures that are important in defining the overall historic character of a district or neighborhood so character is diminished. 	that the
The application does not request the demolition of the historic building - only front concrete porch and parts of rear poof overhangs and rear walls. Historic landscape will not be affected by the proposed demolition activities and provide the proposed demolition activities. Removing an historic building or structure in a complex; or removing a building facade; or removing a significant later addition that is appropriate in defining the historic character of a site or the surrounding district or neighborhood. Out applicable Removing buildings or structures that would otherwise qualify as contributing.	Historic character of the district and neighborhood will not be affected by the proposed demolitic	on.
The application does not request the demolition of the historic building - only front concrete porch and parts of rear poof overhangs and rear walls. Historic landscape will not be affected by the proposed demolition activities and provide the proposed demolition activities. Removing an historic building or structure in a complex; or removing a building facade; or removing a significant later addition that is appropriate in defining the historic character of a site or the surrounding district or neighborhood. Out applicable Removing buildings or structures that would otherwise qualify as contributing.	2) Removing historic buildings or structures and thus destroying the historic relationship between buildings or structures and o	inen snace
Removing buildings or structures that would otherwise qualify as contributing. Page 1 overnangs and rear walls. Historic landscape will not be affected by the proposed demolition activities activities and rear walls. Historic landscape will not be affected by the proposed demolition activities activities are removed as a significant later addition that is appropriate to the surrounding district or neighborhood. Ot applicable		
ot applicable Removing buildings or structures that would otherwise qualify as contributing.	poof overhangs and rear walls. Historic landscape will not be affected by the proposed demolition	n activities
Removing buildings or structures that would otherwise qualify as contributing.) Removing an historic building or structure in a complex; or removing a building facade; or removing a significant later addition portant in defining the historic character of a site or the surrounding district or neighborhood.	on that is
	ot applicable	
-		
ot applicable	· ·	
	ot applicable	



PROJECT PHOTOS




Historic Photo of 1226 South Street from 1965.



1226 South St, Existing Front Elevation.



1226 South St, Existing Rear Elevation



1226 South St, Existing Right Elevation




1226 South St, Existing Left Elevation



1226 South St, Carport - Front

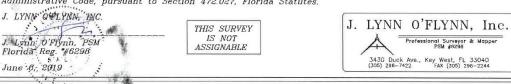


1226 South St, Carport - Rear



1226 South St, Existing Cottage in Rear Right Corner of the property

Boundary Survey Map of Lot 17, Square 5, Tract 19, TROPICAL BUILDING & INVESTMENT COMPANY, Island of Key West Edge of Pavement South St. 50' (R\W) Edge of Pavement Asphait 50' 3-3/4" (r) 50.31' (m) Tropical Ave. Lot 17 ood Fence Square 5 Overhang-0.3 Clear Two Story Frame Structure LEGEND Found 1/2" Iron Pipe (No ID) Lot 16 Lot 18 Found Nail & Disc (6298) Set Nail & Disc (6298) Measured (M) (R) Record CLF 0.5' In C.B.S. Concrete Block Structure Right of Way Chain Link Fence Centerline 0 Wood Utility Pole Concrete Utility Pole \times Overhead Utility Lines 50.31 50.31" (m) 50" 3-3/4" (r) Lot 8 poo, NOTES NOTES: Solution 1. The legal description shown hereon was furnished by the client or their agent. This survey does not determine or imply ownership. 2. Underground foundations and utilities were not located. 3. All angles are 90° (Measured & Record) unless otherwise noted. 4. Street address: 1226 South Street, Key West, FL. 5. This survey is not valid without the signature and the original raised seal of a Florida licensed surveyor and mapper. 6. Lands shown hereon were not abstracted for rights—of—way, easements, ownership, or other instruments of record. 7. North Arrow is assumed and based on the legal description. 8. Date of field work: June 5, 2019 9. Ownership of fences is undeterminable, unless otherwise noted. BOUNDARY SURVEY OF: On the Island of Key West, and known as Lot 17, in Square 5 of Tract 19, according to a diagram of Tract 19 made by William A. Gwynn and filed by the Tropical Building and Investment Company in Plat Book 1, Page 34, Monroe County Records: Commencing at a point on South Street 200 feet, 8-1/2 inches from the corner of Tropical Avenue and South Street, and running thence along South Street in a Southwesterly direction 50 feet, 3-3/4 inches; thence Southeasterly 93 feet and 6 inches; thence at right angles in a Northeasterly direction 50 feet, 3-3/4 inches; thence in a Northwesterly direction 93 feet and 6 inches to the place of beginning on South Street. Matthew Robert Reed and Colleen Catherine Reed; First Internet Bank of Indiana; BOUNDARY SURVEY FOR: Spottswood, Spottswood, Spottswood & Sterling, PLLC; Chicago Title Insurance Company; I HEREBY CERTIFY that this survey was made under my responsible charge and meets the Standard of Practice as set forth by the Florida Board of Professional Surveyors & Mappers in Chapter 5J-17, Florida Administrative Code, pursuant to Section 472.027, Florida Statutes.



PROPOSED DESIGN

CONSTRUCTION PLANS FOR 1226 SOUTH ST



PROJECT LOCATION: 1226 South St KEY WEST, FL 33040

> CLIENT: MATHEW REED

THIS	DRAWING IS NOT VALID WITHOUT THE SIGNATURE AND ORIGINAL SEAL

SIGNATURE:

DATE:

SERGE MASHTAKOV PROFESSIONAL ENGINEER STATE OF FLORIDA LICENSE NO 71480

REV:	DESCRIPTION:	BY:	DATE:
STAT	us: FINAL		

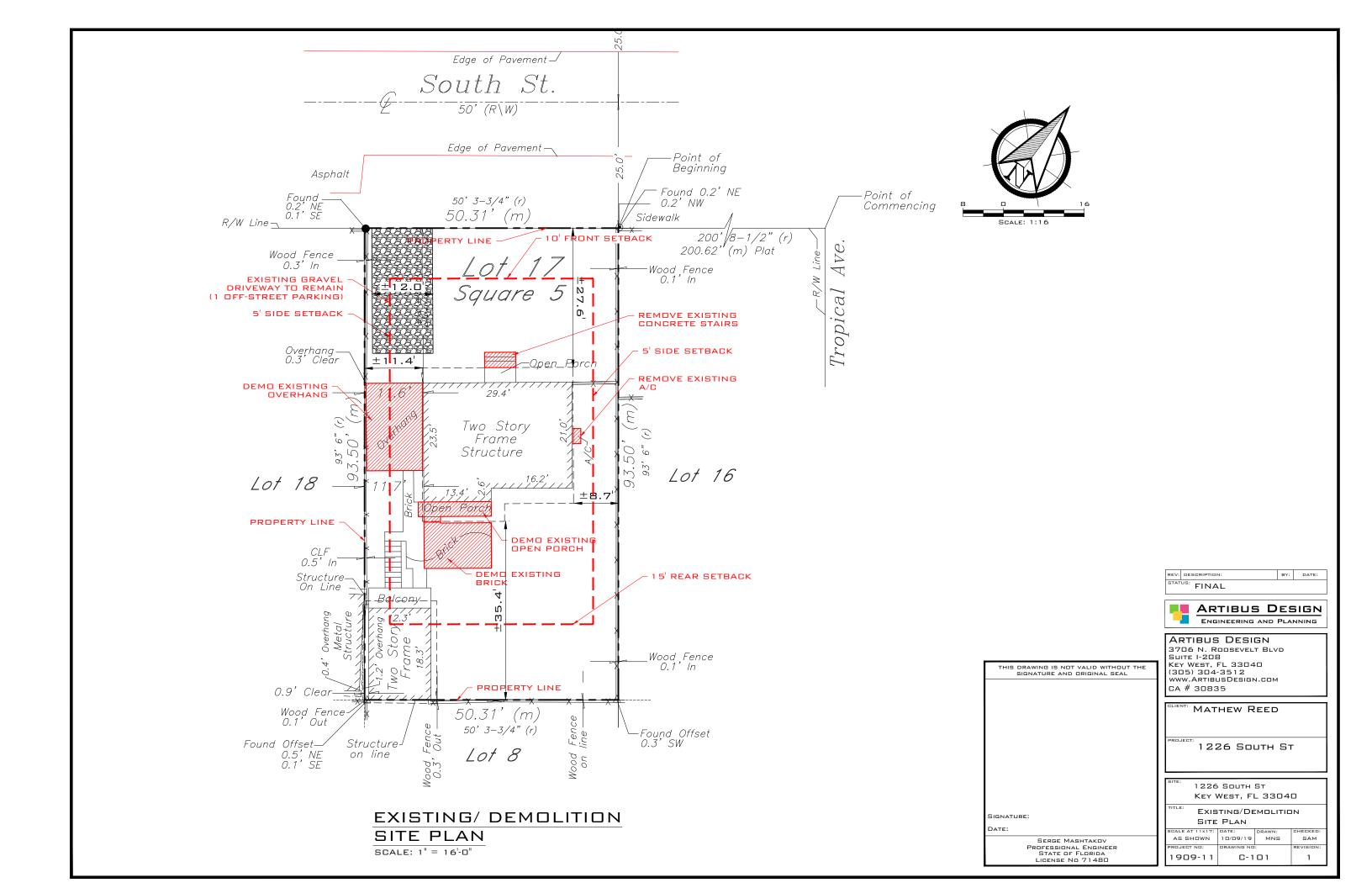


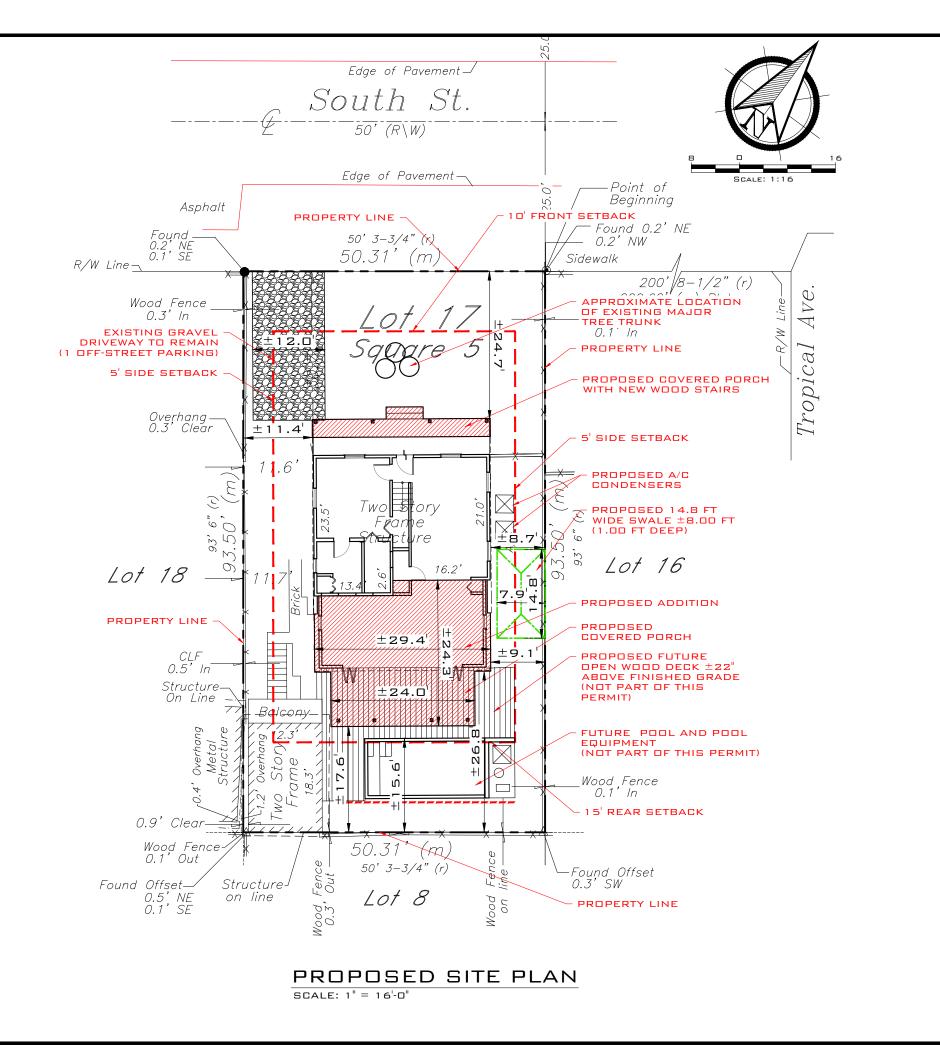
ARTIBUS DESIGN
3706 N. ROOSEVELT BLVD
SUITE I-208
KEY WEST, FL 33040
(305) 304-3512
www.ARTIBUSDESIGN.COM CA # 30835

MATHEW REED
PROJECT: 1226 SOUTH ST

SITE:	1226 South St Key West, FL 33040
TITLE:	COVER

SCALE AT 11x17:	DATE:	DRAWN:	CHECKED:
AS SHOWN	02/03/20	MNS	SAM
PROJECT NO:	DRAWING NO	:	REVISION:
1909-11	G-1		1





SITE DATA:

TOTAL SITE AREA: ±4,704.0 SQ.FT

LAND USE: HMDR

FLOOD ZONE: AE6

SETBACKS

FRONT:

REQUIRED 10 FT EXISTING ±27.6 FT PROPOSED ±24.7 FT

REQUIRED 5 FT EXISTING ±11.4 FT

PROPOSED NO CHANGE

SIDE:

REQUIRED 5 FT EXISTING ±8.7 FT NO CHANGE

PROPOSED

REAR:

REQUIRED 15 FT EXISTING ±35.4 FT PROPOSED ±17.6 FT

MAXIMUM IMPERVIOUS SURFACE RATIO:

REQUIRED: (2,822.40 SQ.FT.) EXISTING 34.48% (±1,622.1 SQ.FT.) PROPOSED 40.28% (±1,895.0 SQ.FT.)

MAXIMUM BUILDING COVERAGE:

REQUIRED 40% (1,881.60 SQ.FT) EXISTING 30.20% (±1,420.7 SQ.FT.) PROPOSED $38.63\% (\pm 1.817.3 \text{ SQ.FT.})$

OPEN SPACE MINIMUM:

REQUIRED 35% (1,646.40 SQ.FT) EXISTING 59.18% (±2,784.0 SQ.FT.) PROPOSED 47.09% (±2,215.0 SQ.FT.)

MAXIMUM HEIGHT: 30 FT

THIS DRAWING IS NOT VALID WITHOUT THE SIGNATURE AND ORIGINAL SEAL





ARTIBUS DESIGN 3706 N. ROOSEVELT BLVD SUITE 1-208 (305) 304-3512 www.ArtibusDesign.com CA # 30835

MATHEW REED

1226 SOUTH ST

1226 SOUTH ST KEY WEST, FL 33040

PROPOSED SITE PLAN

CALE AT 11x17: DATE: AS SHOWN 10/09/19 MNS SAM 1909-11 C-102

SIGNATURE:

SERGE MASHTAKOV PROFESSIONAL ENGINEER STATE OF FLORIDA LICENSE NO 71480



MONROE COUNTY

RESIDENTIAL STORMWATER RETENTION CALCULATION SHEET

1. Determine Total Impervious Coverage on site:

11100111011101	A B	1,420.70	ft ²	Sidewalks	D	004.40	2		
Decks / Patios	В	0.00			D	201.42	ft		
		0.00	ft	Pool/Deck	E	0.00	ft		
Driveways	С	0.00	ft	Other	F	0.00	ft		
Impervious Cove	era	ge EXISTING	3 pr	ior to improv	ement(A + B + C + D +	- E + F)	1,622.12	1a
b. Determine NEW	/ Im	pervious C	ove	rage PROPOS	SED wi	th improven	nent:		
Roof/slabs	4	491.98	ft	Sidewalks	D	0.00	ft		
Decks / Patios	В	-209.10	ft	Pool/Deck	E		ft		
Driveways	С	0.00	ft ²	Other	F	0.00	ft		
Impervious Cov	Impervious Coverage PROPOSED with improvement (A + B + C + D + E + F) 282.88 1b								1b
Total Impervious Coverage: EXISTING + PROPOSED (1a+1b)							1,905.00	1	

2.	Determine I	Percentage of	· Impervious	Coverage on site:

1,905.00 1	ft ²	1	4,704.00	ft ²	=	40.50%	_o 2	% of Impervious Coverage
Total Impervious Covera			Total Lot Area					

3. Determine "Disturbed Area" [(114-3(f)(2) 4]

	4,704.00		ft ² -	. [0.00	ft ²	=	4,704.00	3	Disturbed Area
--	----------	--	-------------------	-----	------	-----------------	---	----------	---	----------------

Total Lot Area Native Vegetation - If no BMP enter "0"

For the purposes of this section, the term "disturbed area" includes the entire lot except that the areas covered by the following best management practices (BMP) shall be subtracted from the calculation of disturbed area: (i) Forested upland areas/vegetative buffer strips (both natural and manmade) which will be retained intact and over or through which vehicular access or travel is not possible and will not occur; and (ii) Open water surfaces and wetlands (salt marsh, buttonwood, mangroves, or freshwater marsh habitat types). It will be the responsibility of the applicant to affirmatively demonstrate that the best management practices used for the project are designed, constructed, and maintained properly.

4. Determine Required Swale Volume – Complete a, b, or c:

a. For a NEW home with less than 40% Impervious Coverage, use: 4,704.00 ft X 0.083 Swale Volume Disturbed Area

b. For a NEW home with 40% or greater Impervious Coverage, use

4,704.00 3 ft X 0.208 X 40.50% Swale Volume Disturbed Area % of Impervious Coverage

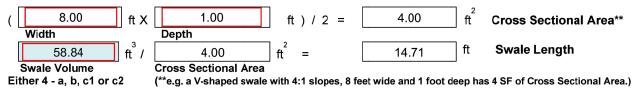
c. When only new impervious area requires storm water retention (Existing Single Family & Duplexes Only):

1. When the total lot impervious coverage remains below 40% after the additional development: 282.88 0.00 $ft^{-} X 0.083 =$ Added Swale Volume

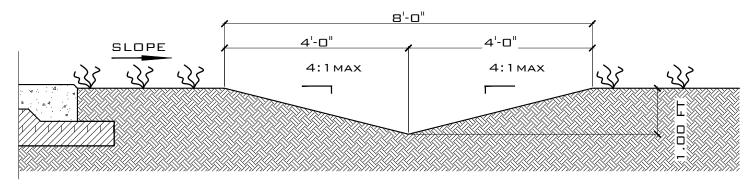
Impervious Coverage PROPOSED **Swale Volume**

When the new development increases the total lot impervious area to 40% or above: 4c2 58.84 ft X 0.208 = Added Swale Volume Impervious Coverage PROPOSED **Swale Volume**


5. Determine Swale Length (Swale side slopes must be no steepr than 4:1)

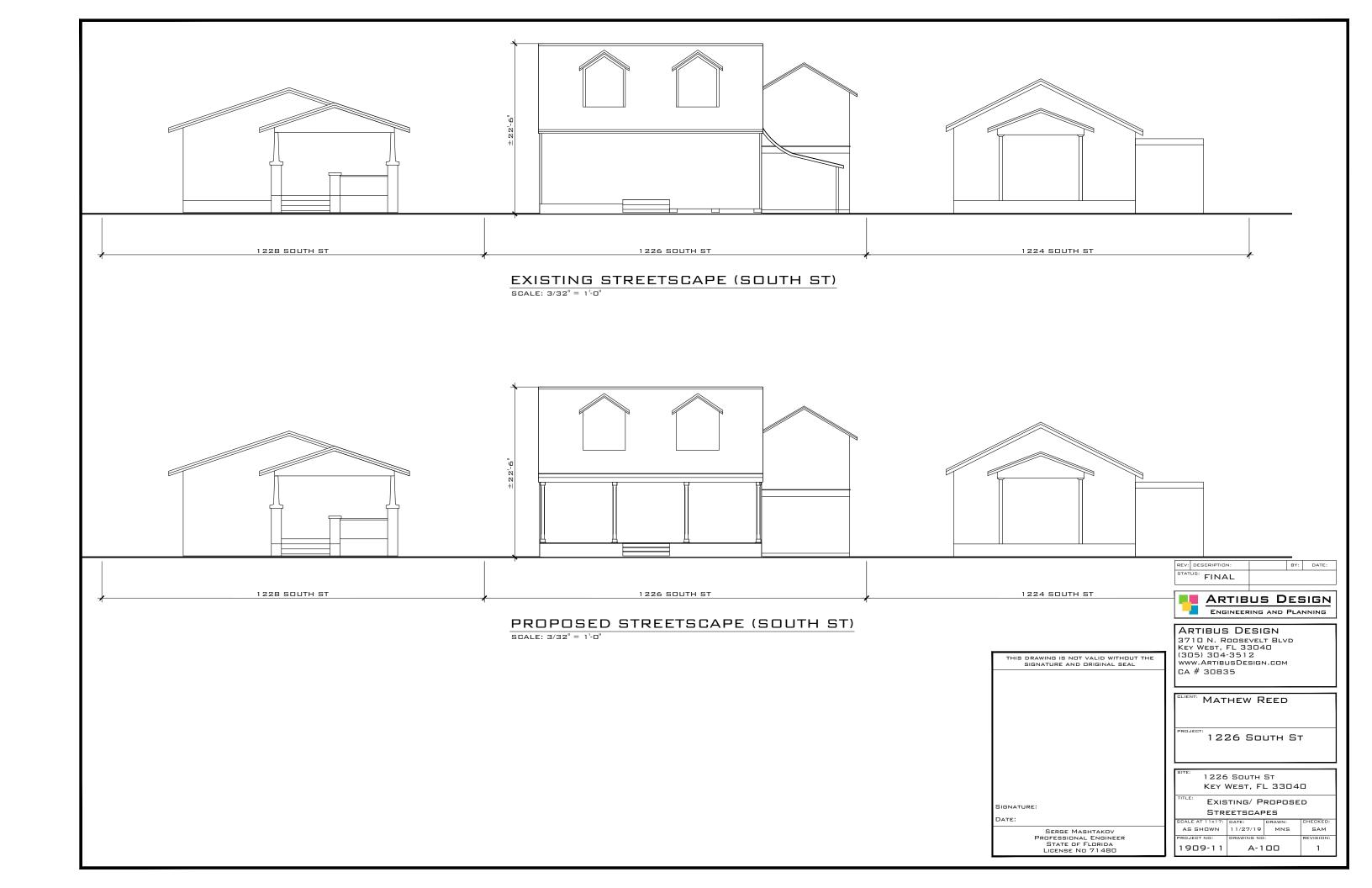


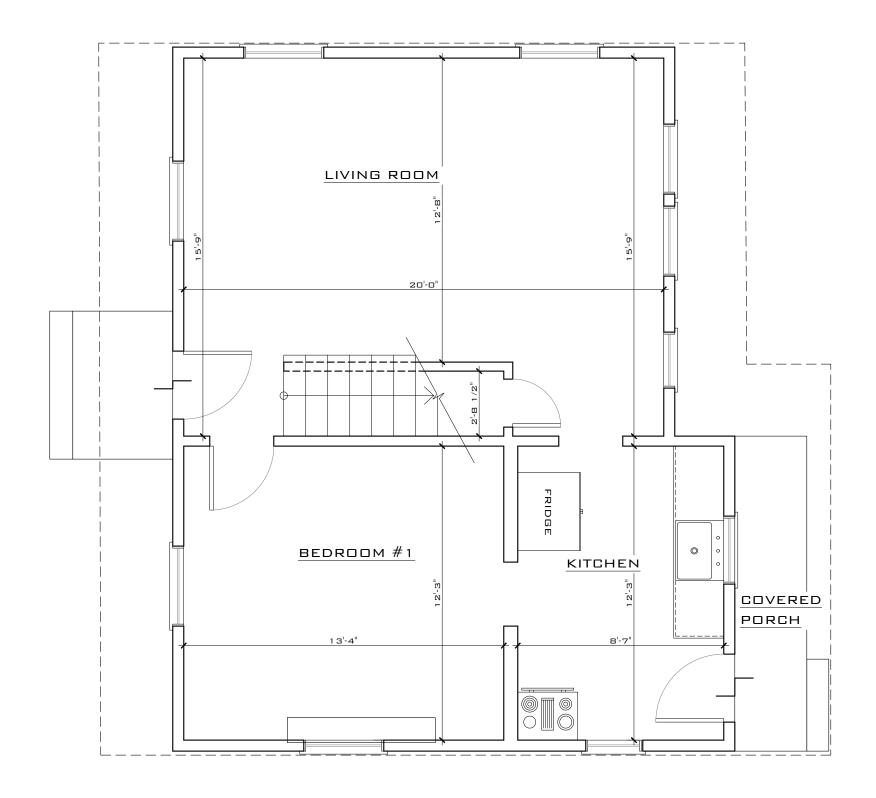
Source: These Formulas are derived from the criteria for Water Quality treatment in paragraphs (f)(2)b. & a. of Monroe County Code 114-3. Updated 9/5/2012



TYPICAL 8'-0" FT SWALE DETAIL SCALE: NTS







EXISTING FIRST FLOOR PLAN

SCALE: 1/4" = 1'-0"

SIGNATURE:

DATE:

SERGE MASHTAKOV
PROFESSIONAL ENGINEER
STATE OF FLORIDA
LICENSE NO 71480

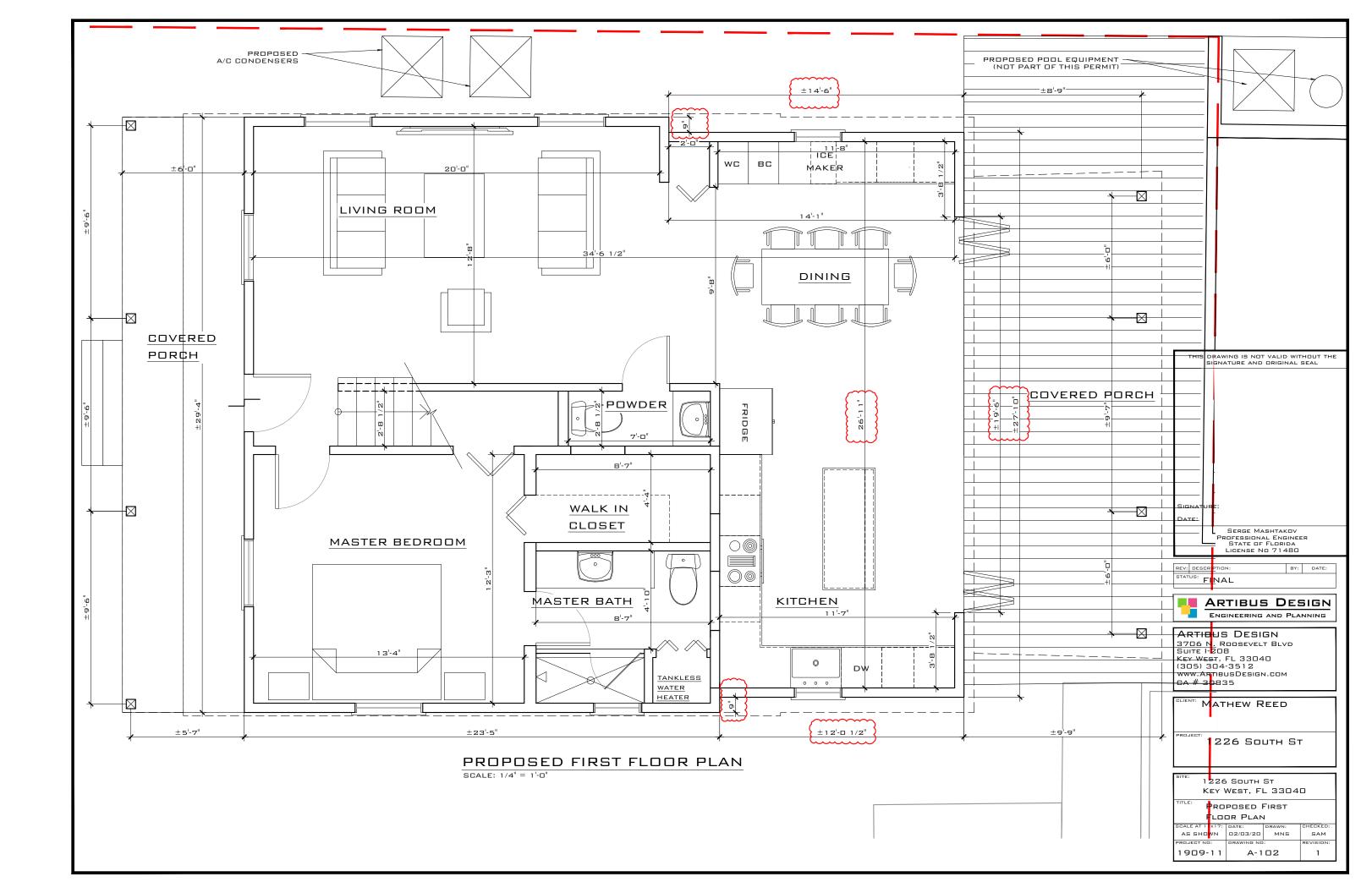
REV: DESCRIPTION: BY: DATE:

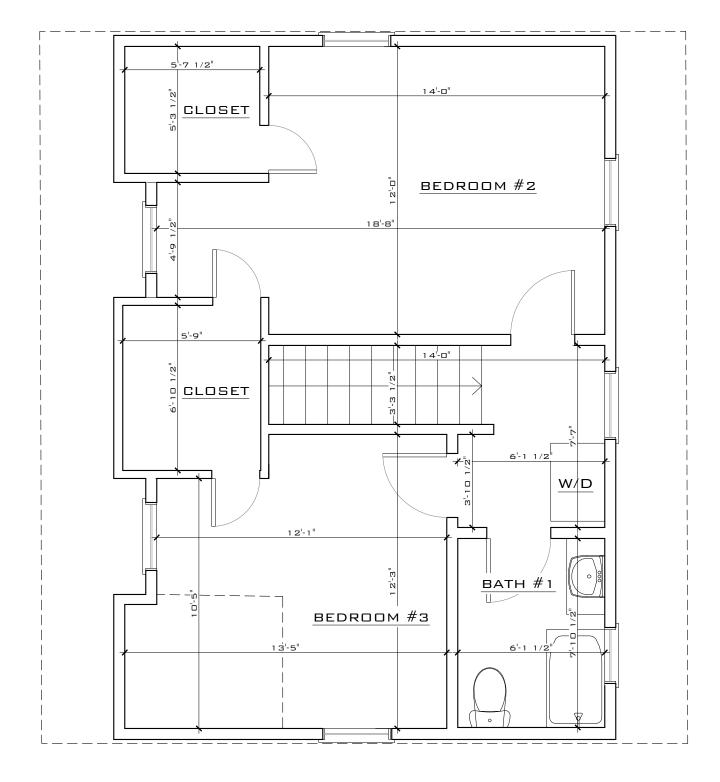


ARTIBUS DESIGN
3706 N. ROOSEVELT BLVD
SUITE I-208
KEY WEST, FL 33040
(305) 304-3512
www.ARTIBUSDESIGN.COM
CA # 30835

PROJECT: 1226 SOUTH ST

| 1226 SOUTH ST | KEY WEST, FL 33040 | TITLE: EXISTING FIRST | FLOOR PLAN | SALE AT 11117: OATE: DRAWN: OHECKED: AS SHOWN 02/03/20 MNS SAM | PROJECT NO: DRAWING NO: REVISION: 1909-11 | A-101 | 1





EXISTING SECOND FLOOR PLAN SCALE: 1/4" = 1'-0"

THIS DRAWING IS NOT VALID WITHOUT THE SIGNATURE AND ORIGINAL SEAL

SIGNATURE:

DATE:

SERGE MASHTAKOV PROFESSIONAL ENGINEER STATE OF FLORIDA LICENSE NO 71480

BY: DATE: FINAL



ARTIBUS DESIGN
3706 N. RODSEVELT BLVD
SUITE I-208
KEY WEST, FL 33040
(305) 304-3512
www.ARTIBUSDESIGN.COM

CA # 30835

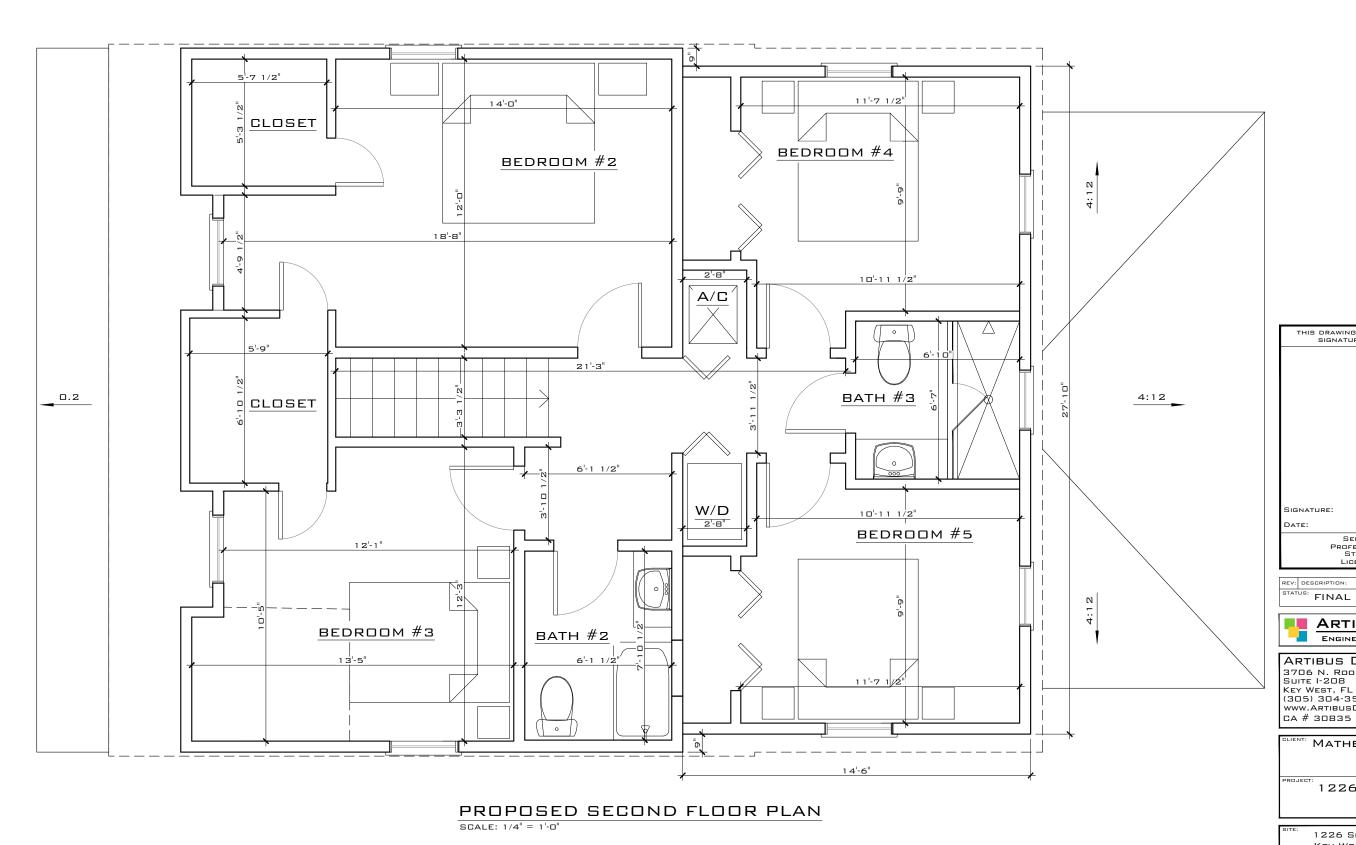
MATHEW REED

1226 SOUTH ST

1226 Souтн Sт Key West, FL 33040

EXISTING SECOND FLOOR PLAN

SAM 1909-11 A-103



THIS DRAWING IS NOT VALID WITHOUT THE SIGNATURE AND ORIGINAL SEAL

SIGNATURE:

DATE:

SERGE MASHTAKOV PROFESSIONAL ENGINEER STATE OF FLORIDA LICENSE NO 71480

BY: DATE: FINAL



ARTIBUS DESIGN
3706 N. RODSEVELT BLVD
SUITE I-208
KEY WEST, FL 33040
(305) 304-3512
www.ARTIBUSDESIGN.COM

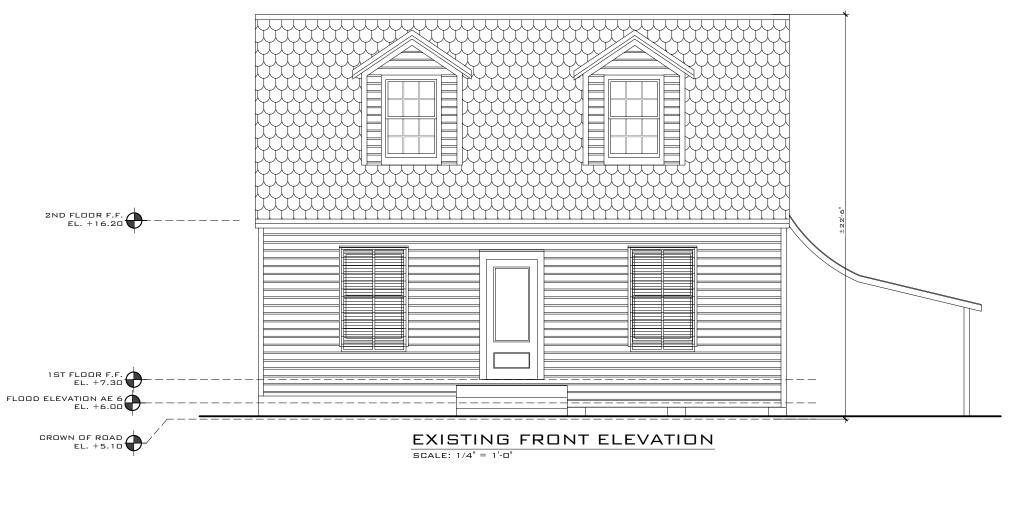
MATHEW REED

1226 South St

1226 Souтн Sт Key West, FL 33040

PROPOSED SECOND FLOOR PLAN

SAM 1909-11 A-104





THIS DRAWING IS NOT VALID WITHOUT THE SIGNATURE AND ORIGINAL SEAL

SIGNATURE:

DATE:

SERGE MASHTAKOV PROFESSIONAL ENGINEER STATE OF FLORIDA LICENSE NO 71480

REV: DESCRIPTION: BY: DATE:
STATUS: FINAL



ARTIBUS DESIGN 3706 N. RODSEVELT BLVD

SUITE I-208
KEY WEST, FL 33040
(305) 304-3512
www.ARTIBUSDESIGN.COM
CA # 30835

MATHEW REED

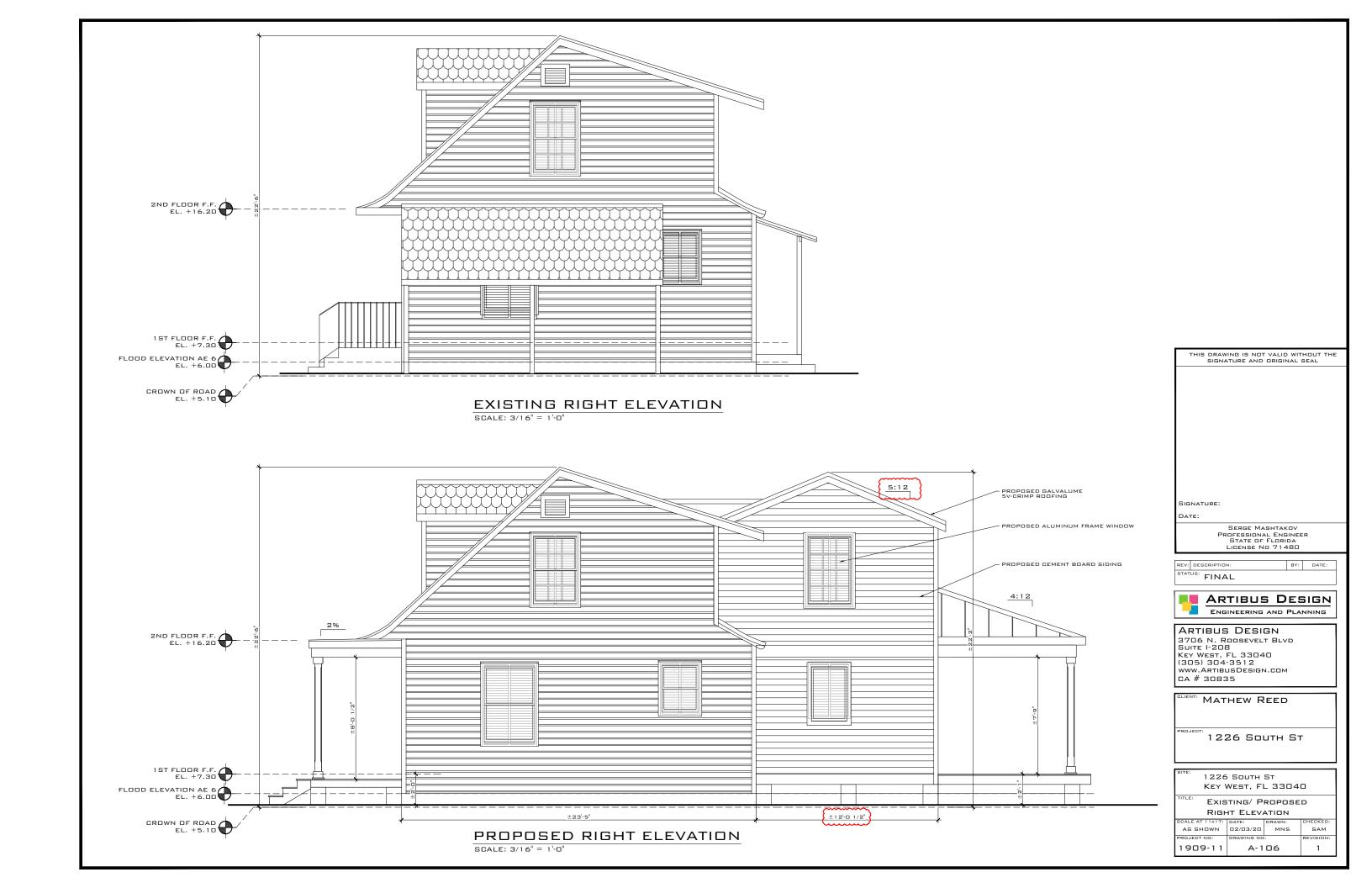
PROJEC

1226 South St

1226 SOUTH ST KEY WEST, FL 33040

EXISTING/ PROPOSED
FRONT ELEVATION

SCALE AT 11x17: DATE: DRAWN: CHECKED:
AS SHOWN 02/03/20 MNS SAM
PROJECT NO: DRAWING NO: REVISION:
1909-11 A-105 1





PROPOSED CEMENT SDARD SIDING

SEL TIO. 320

PROPOSED REAR ELEVATION

SCALE: 3/10 * 1 1/10

SCALE: 3/10 * 1 1/10

THIS DRAWING IS NOT VALID WITHOUT THE SIGNATURE AND ORIGINAL SEAL

SIGNATURE:

DATE:

SERGE MASHTAKOV PROFESSIONAL ENGINEER STATE OF FLORIDA LICENSE NO 71480

REV: DESCRIPTION: BY: DATE:
STATUS: FINAL



ARTIBUS DESIGN
3706 N. ROOSEVELT BLVD
SUITE 1-208
KEY WEST, FL 33040
(305) 304-3512
WWW.ARTIBUSDESIGN.COM
CA # 30835

MATHEW REED

PROJECT:

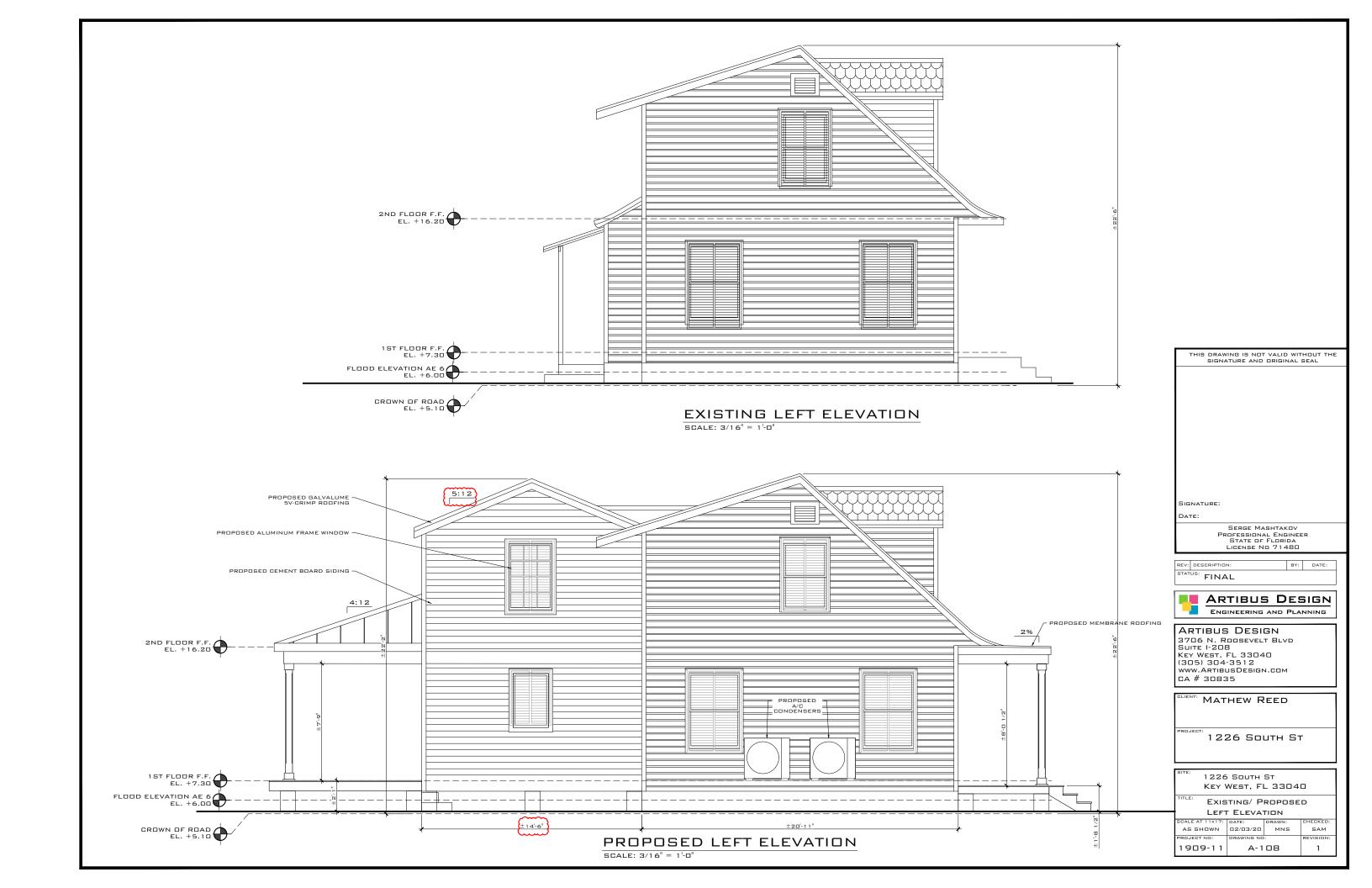
1226 South St

1226 SOUTH ST
KEY WEST, FL 33040

TITLE: EXISTING/ PROPOSED
REAR ELEVATION

SCALE AT 11x17: DATE: DRAWN: CHECKE

AS SHOWN 02/03/20 MNS SAM PROJECT NO: DRAWING NO: REVISION: 1909-11 A-107 1



The Historic Architectural Review Commission will hold a public meeting at <u>5:30 p.m., February 25, 2020 at</u> <u>City Hall, 1300 White Street</u>, Key West, Florida. The purpose of the hearing will be to consider a request for:

NEW TWO-STORY REAR ADDITION WITH COVERED REAR PORCH HOUSING TWO BEDROOMS, ONE BATHROOM, A KITCHEN, AND A DINING ROOM, NEW FRONT PORCH ADDITION. DEMOLITION OF EXISTING ROOF OVERHANGS ON FIRST AND SECOND LEVELS OF THE REAR, DEMOLITION OF EXISTING CONCRETE PORCH, PARTIAL DEMOLITION OF REAR WALL FOR OPENINGS INTO NEW ADDITION.

#1226 SOUTH STREET

Applicant – Artibus Design Application #H2019-0047

If you wish to see the application or have any questions, you may visit the Planning Department during regular office hours at 1300 White Street, call 305-809-3975 or visit our website at www.cityofkeywest-fl.gov.

THIS NOTICE CAN NOT BE REMOVED FROM THE SITE UNTIL HARC FINAL DETERMINATION

ADA ASSISTANCE: It is the policy of the City of Key West to comply with all requirements of the Americans with Disabilities Act (ADA). Please call the TTY number at 800-955-8771 or 800-955-8770 (Voice) or the ADA Coordinator at 305-809-3811 at least five business days in advance for sign language interpreters, assistive listening devices, or materials in accessible format.

HARC POSTING AFFIDAVIT

IIARO I OSIZITO AI I ZDAVI
STATE OF FLORIDA: COUNTY OF MONROE:
BEFORE ME , the undersigned authority, personally appeared <u>Collect Rooc</u> , who, first being duly sworn, on oath
depose and says that the following statements are true and correct to the best of his/her knowledge and belief:
1. That a legal notice for Public Notice of Hearing of the Historic Architectura Review Commission (HARC) was placed on the following address:
19 day of Fep , 2020 .
This legal notice(s) contained an area of at least 8.5"x11".
The property was posted to notice a public hearing before the Key West Historic Architectural Review Commission to be held on _Feb25
The legal notice(s) is/are clearly visible from the public street adjacent to the property.
The Certificate of Appropriateness number for this legal notice is
2. A photograph of that legal notice posted in the property is attached hereto.
Signed Name of Affiant: Date: 21207020 Address: V2(0 Southstreet City: VW State, Zip: FL 33040
The forgoing instrument was acknowledged before me on this 20 day of

The forgoing instrument was acknowledged before me of the forgoing instrument, 20 20.	on this 20 th day of
By (Print name of Affiant)	who is
personally known to me or has produced	as
identification and who did take an oath.	
NOTARY PUBLIC Sign Name: Print Name: Notary Public - State of Florida (seal) My Commission Expires:	GERZALE R. CURRY HILL Commission # GG 174753 Expires May 11, 2022 Bonded Thru Troy Fain Insurance 800-385-7019



PROPERTY APPRAISER INFORMATION

qPublic.net Monroe County, FL

Disclaimer

The Monroe County Property Appraiser's office maintains data on property within the County solely for the purpose of fulfilling its responsibility to secure a just valuation for ad valorem tax purposes of all property within the County. The Monroe County Property Appraiser's office cannot guarantee its accuracy for any other purpose. Likewise, data provided regarding one tax year may not be applicable in prior or subsequent years. By requesting such data, you hereby understand and agree that the data is intended for ad valorem tax purposes only and should not be relied on for any other purpose.

By continuing into this site you assert that you have read and agree to the above statement.

Summary

Parcel ID Account# Property ID Millage Group Location Address 00041470-000000 1042145 1042145 10KW 1226 SOUTH St.KEYWEST

Legal Description KWTROPICAL BLDG AND INVESTMENT CO SUB LOT 17 SQR 5 TR 19 PB1-34 B OF W C-213 E1-480 OR404-1099/1100 OR1675-1507/09 OR2765-69D/C OR2765-54/57 OR2765-58/60

OR2971-1550 (Note: Not to be used on legal documents.)

Neighborhood

Property Class Subdivision Sec/Twp/Rng Affordable 6 137 MULTI FAMILY LESS THAN 10 UNITS (0800) Tropical Building and Investment Co 05/68/25

Housing



Owner

REED MATHEW ROBERT REED COLLEEN CATHERINE 120 Battersea Rd Ocean City NJ 08226 120 Battersea Rd Ocean City NJ 08226

Valuation

	2019	2018	2017	2016
+ Market Improvement Value	\$224,473	\$221,671	\$224,328	\$194,167
+ Market Misc Value	\$5,826	\$1,617	\$1,617	\$1,617
+ Market Land Value	\$316,673	\$328,668	\$326,269	\$364,189
= Just Market Value	\$546,972	\$551,956	\$552,214	\$559,973
Total Assessed Value	\$546,972	\$551,956	\$552,214	\$559,973
- School Exempt Value	\$0	\$0	\$0	\$0
= School Taxable Value	\$546,972	\$551,956	\$552,214	\$559,973

Land

Land Use	Number of Units	Unit Type	Frontage	Depth	
MULTI DESTIDY (080D)	4.704.00	Square Foot	50.3	935	

Buildings

Building ID 3246 2 STORY ELEV FOUNDATION Style Building Type Gross Sq Ft Finished Sq Ft S.F.R. -R1/R1 1044 Finished Sq Pt Stories Condition Perimeter Functional Obs Economic Obs Depreciation % 2 Floo AVERAGE 188

16 WALL BD/WD WAL Interior Walls

Exterior Walls Year Built EffectiveYearBuilt ABOVE AVERAGE WOOD 2005 WD CONC PADS GABLE/HIP METAL

Foundation Roof Type Roof Coverage Flooring Type Heating Type Bedrooms CONC 5/B GRND NONE with 0% NONE Bedrooms Full Bathroom:

Finished Area CPF COVERED PARKING FIN 170 FLOOR LIVAREA FLA 1,044 1,044

Building ID

3247 2 STORY ELEV FOUNDATION 5.F.R. -R1/R1 528 216

Style Building Type Gross Sq Ft Finished Sq Ft Exterior Walls Year Built EffectiveYearBuilt Foundation Roof Type Roof Coverage

Half Bathrooms

Grade Number of Fire PI

> WD FRAME with 100% ABOVE AVERAGE WOOD WD CONC PADS GABLE/HIP METAL

CONC S/B GRND

Perimeter	60			Heating Type	NONE with 0% NONI
Functional	Obs 0			Bedrooms	1
Economic (Obs 0			Full Bathrooms	1
Depreciati	on % 30			Half Bathrooms	0
Interior W	alls WALL BD/WD WAL			Grade	500
				Number of Fire PI	0
Code	Description	Sketch Area	Finished Area	Perimeter	
FLA	FLOOR LIV AREA	216	216	0	
OUU	OP PR UNFIN UL	48	0	0	
OPE	OP PRCH FIN LL	48	0	0	
011					

Yard Items

Description	Year Built	Roll Year	Quantity	Units	Grade	
FENCES	1984	1985	1	564 SF	2	
FENCES	1989	1990	1	120 SF	2	
WALLAIRCOND	1989	1990	1	2UT	1	
LIBEOUD	0048	5. 837		4.117		

Sales

Sale Date	Sale Price	Instrument	Instrument Number	Deed Book	Deed Page	Sale Qualification	Vacant or Improved
6/17/2019	\$770,000	Warranty Deed	2226002	2971	1550	01 - Qualified	Improved
8/26/2015	\$745,000	Warranty Deed		2765	54	30 - Unqualified	Improved
8/25/2015	\$100	Warranty Deed		2765	58	11 - Unqualified	Improved

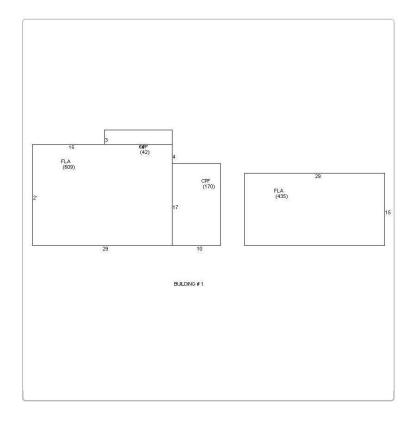
Permits


Notes ♦	Permit Type ♦	Amount ♦	Date Completed \$	Date Issued ♦	Number ♦
REPLACE 10SQRS OF METAL SHINGLE ROOFING	Residential	\$15,000	5/8/2017	12/14/2016	16-4755
SEWER LATERAL.		\$1,500	12/29/2003	10/8/2003	03-3487
BAHAMASHUTTERS		\$4.550	12/1/1994	1/1/1994	B940290

View Tax Info

View Taxes for this Parcel

Sketches (click to enlarge)





Photos



TRIM Notice Trim Notice

2019 Notices Only

 $No \ data \ available \ for the \ following \ modules: Commercial Buildings, Mobile \ Home \ Buildings, Exemptions.$

The Monroe County Property Appraiser's office maintains data on property within the County solely for the purpose of fulfilling its responsibility to secure a just valuation for ad valorem tax purposes of all property within the County. The Monroe County Property Appraiser's office cannot guarantee its accuracy for any other purpose. Likewise, data provided regarding one tax year may not be applicable in prior or subsequent years. By requesting such data, you hereby understand and agree that the User Privacy Policy GDPR Privacy Notice



Last Data Upload: 11/12/2019 5:30:02 AM

Version 2.3.20