

Historic Architectural Review Commission Staff Report for Item 3

To: Chairman Bryan Green and Historic Architectural Review

Commission Members

From: Enid Torregrosa, MSHP

Historic Preservation Planner

Meeting Date: May 20, 2020

Applicant: Thomas E. Pope-Gavin Scarbrough, Architects

Application Number: H2020-0004

Address: #532 Caroline Street

Description of Work

New carport over existing parking area and new fence.

Site Facts

The site under review is located on the southwestern corner of Caroline and Simonton Streets. At the rear, the lot abuts Rose Lane. The principal building in the site is a contributing resource and was build circa 1874. The surrounding houses facing Caroline Street were built during the late eighteen hundred and early nineteen hundred. According to the Sanborn maps, all adjoining and surrounding property had carports at the rear yards.

Currently a perimeter metal fence over a concrete base surrounds the property. On the northwest corner of the lot, a bricked area serves as three parking spaces. There are no carports or garages built on a front yard of any house located in the 500 block of Caroline Street. Through the adjacent context, only one non- historic accessory structure with two double barn doors, located at 601 Caroline Street, can be found on the front yard. Four out of the eight houses located on the 500 block on Caroline Street characterizes themselves with ample front yards. As expressed by the applicant, vagrants continuously use the existing driveway, which has become a safety and health issue for the owners.

SOIS, Guidelines, SOIS Guidelines for Rehabilitation Cited on Review

• Secretary of the Interior's Standards (pages 16-23), specifically standard 1.

- Guidelines for New Construction (pages 38a-39q), specifically paragraphs 2 and 3 of page 38 b, page 38-c paragraph 3 and (1) preserve historic character, guidelines 1, 2, last paragraph page 38-e, last sentence of page 38j, and 10.
- Outbuildings (pages 40-41), specifically first two paragraphs of page 40, guidelines 2, 4, 5, 9, and 11.
- Guidelines for fences and walls (pages 41-42), specifically guidelines 3, 4, and 8.
- SOIS for Rehabilitation and Guidelines for Rehabilitating Historic Buildings (SOIS&G) (pages 31-33) specifically Building Site – Alterations/ Additions for new use

Not Recommended

Placing parking facilities directly adjacent to historic buildings where automobiles may cause damage to the buildings or landscape features or <u>be intrusive to the building site</u>. In addition, introducing new construction onto the building site, which is visually incompatible in terms of size, scale, design, materials, color, and texture or <u>which destroys historic relationships on the site</u>.

Staff Analysis

During the last public meeting, on February 25, HARC members motioned to postpone this item as they raised some concerns about the proposed roof line and type of garage doors included in the design. This report is for the revised plans that includes a different overhead doors and roofline change for the proposed carport. The design still includes a two-bay carport to cover the entire 3 car brick paved parking area on the front yard. The proposed structure will have two side gable roofs and the revised overhead garage doors will have glass panels at the top and the metal louvers below. The structure will be made of wood, the roof will be covered with metal v-crimp, and the carport will be setback one foot from the front property line. The roof will consist of two side gables with different heights, and having the rear one a maximum height of be 11'-11" from ridge to grade.

In addition, the plan includes the installation of a similar metal fence on the northwest corner of the lot.

Consistency with cited guidelines and SOIS

Staff finds the revised plans for the new proposed carport to be inconsistent with cited guidelines for outbuildings, new construction, and the SOIS&G. The carport with garage doors will be highly visible from Caroline Street. This structure will become the first building to be seen on the site at pedestrian view, and as guideline 5 of outbuildings states "The construction of new accessory buildings such as garages or carports which are historic garage and carport structures on adjacent properties do not sit in the front yard.

Staff finds that the construction of an accessory structure in the front yard will have an adverse effect in the immediately surrounding context. The proposed carport will detract from the urban character of the 500 block of Caroline Street as fences are the only structures found in the front yards. The immediate historic urban context does not support the location of an accessory structure in the front yard. By reviewing the Sanborn Maps, it is evident that the property never had any structure dedicated for a car in the front yard. We can conclude that the appropriate and sensible design solution for any accessory structure in this historic urban block is to locate it towards the rear yard and away from the historic principal building.

Because of the above analysis and the adverse impact to the historic site and surrounding context, staff finds that a carport in the front yard fails the cited guidelines.

Pertaining the proposed fence, the existing front fence does not meet current guidelines. Nevertheless, staff finds that replicating the existing fence on the northwest side of the lot will be the appropriate design for this specific situation.

Finally, several years ago staff met with the applicant to discuss the vagrant problems in the site. It still staff recommendation that a gate installation in front of the driveway is the appropriate solution. Turning sliding gates or double sliding gates will be an appropriate solution to protect the property from vagrants. This will give the privacy required to stop anyone getting inside of the private property.

APPLICATION

COMBINATION APPLICATION: FLOODPLAIN, CONSTRUCTION AND HARC

\$50.00 APPLICATION FEE NON-REFUNDABLE



City of Key West

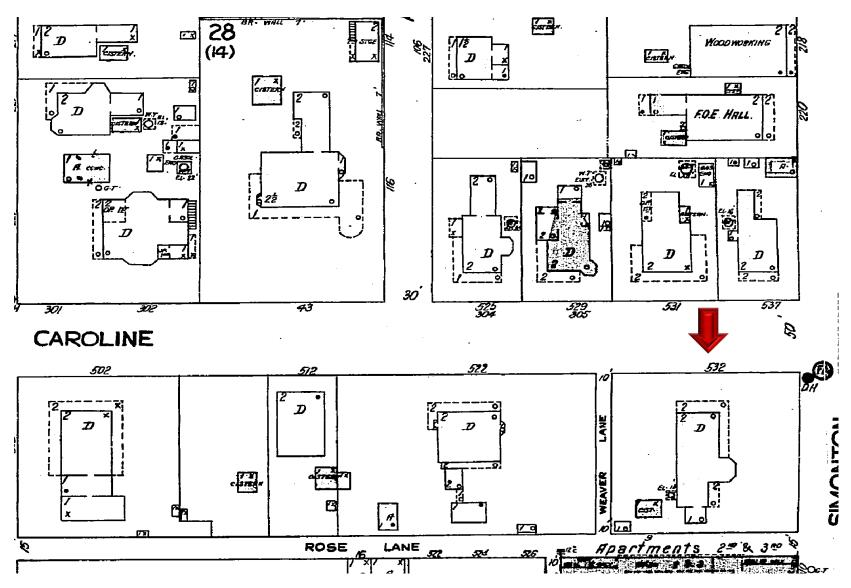
1300 WHITE STREET KEY WEST, FLORIDA 33040 Phone: 305 809 3956

HARC PERMIT		BUILDING PER	RMIT NUMBER	INITIAL & D	ATE
FLOODPLAIN F	PERMIT			REVISION #	#
FLOOD ZONE	PANEL#	ELEV. L. FL.	SUBSTANTIAL	IMPROVEMEN	NT
			YES	NO	%

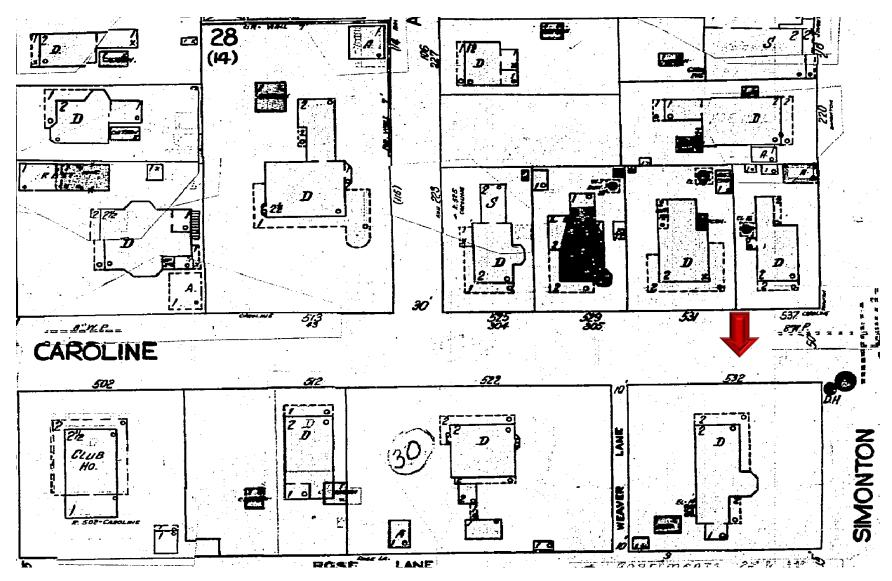
and the second	ofkeywest-fl.gov	1 LOOD LONG	PANEL#	CLEV, L, FL.	YESNO	%
ADDRESS OF PROPOSED PROJECT:	532 Caroline				# OF UN	NITS
RE # OR ALTERNATE KEY:	00004230-000000					
NAME ON DEED:	Spottswood, Robert	A		PHONE NUMBER	2	
OWNER'S MAILING ADDRESS:	500 Fleming			EMAIL		
	Key West, FL 330)40				-
CONTRACTOR COMPANY NAME:				PHONE NUMBER	?	
CONTRACTOR'S CONTACT PERSON:				EMAIL		
ARCHITECT / ENGINEER'S NAME:	Thomas E. Pope			PHONE NUMBER	305-296-3611	
ARCHITECT / ENGINEER'S ADDRESS:	610 White Street			EMAIL holly@	p-s-architects	com
	Key West, FL 330	40		1101196	p o aromicolo	.0011
PROJECT TYPE: ONE OR TWO FA CHANGE OF USE DEMOLITION DETAILED PROJECT DESCRIPTION INC	SHALL BE GUILTY OF A MISDEMEAN MILY MULTI-FAMILY OCCUPANCY ADDITION SITE WORK INTERIOR	COMMERCON SIGN	CIAL I	PUNISHABLE PER NEW REM WITHIN FLOOD AFTER-THE-FA New carport over ex	SECTION 775,082 OR 775 MODEL ZONE CT	.083.
OWNER PRINT NAME: Robert Spottsw	ROM ASSOCIATIONS, GOV'T AGENCE	ES AND OTHER I	RINT NAME:	PLICABLE TO COM	/PLETE THE DESCRIBED	PROJECT:
Notary Signature as to owner:	Booton.	Notary Signatur	re as to qualifier:			
STATE OF FLORIDA; COUNTY OF MONROE, SWO THIS 7 DAY OF January MARJORI Commission	RN TO AND SCRIBED BEFORE ME , 20 20 E HOLLY BOOTON sion # GG 151778			OF MONROE, SW	ORN TO AND SCRIBED BE	EFORE ME
W. 1988 G. W.	December 26, 2021 Budget Notary Services as identification.	ersonally known o	r produced	EGE	as id	entification.

PART B: S	UPPLEMENTARY	PROJECT DETAILS TO	AVOID DELAYS / CALL-BACKS
FENCE STRUCT POOLS: IN PUBLIC POOLS REC PUBLIC POOLS REC ROOFING: FLORIDA ACCES SIGNAGE:	TRUCTURES: GAR, TURES: 4 FT. 6 GROUND ABOVE GOURE BD. OF HEALTH LICENSE DUIRE BD. OF HEALTH LICENSE NEW ROOF-OVE 5 V METAL ASPI	AGE / CARPORT DECK F FT. SOLID 6 FT. / TOP 2 FT. GROUND SPA / HOT TUB SE APPLICATION AT TIME OF CITY APPLICATION TO RECEIVING THE CITY CERTIFIC TEAR-OFF REPAIR LT. SHGLS. METAL SHGLS. MOF PROJECT FUNDS INVESTED # OF DOUBLE FACE REPOJECTING AWNING	PRIVATE PUBLIC CATION. FICATE OF OCCUPANCY. AWNING BLT, UP TPO OTHER
PLEASE SEND ELECTRONIC SE	CAL: DUCTWORK C: COMPLETE SYS CAL: COMPLETE SYS COMPLETE COMPLETE SYS C	AIR HANDLER CO RECEPTACLES HOOK-UP E UNDERGROUND 1 PHASE ERAL PER BLDG. INGROUND WOMEN'S UNISEX AIR ON FOR A CERTIFICATE TO STAFF APPROVAL: \$50 ITIONS FROM HARC, PLANNING BUTTONS TO HARC APPROVAL. OCITYOFKEYWEST-FI.GOV	COUIPMENT LOW VOLTAGE SE 3 PHASE AMPS GREASE INTCPTRS. LPG TANKS CCESSIBLE OF APPROPRIATENESS COMMISSION REVIEW \$100
ADDITIONAL INFORMATION:_		EGG. [4] GENERALDEMOET	IONSIGNPAINTINGOTHER
PROJECT SPECIFICATIONS: PI ARCHITECTURAL FEATURES TO BE A	LEASE PROVIDE PHOTO	S OF EXISTING CONDITIONS, PLA DRIGINAL MATERIAL:	NS, PRODUCT SAMPLES, TECHNICAL DATA PROPOSED MATERIAL:
New carport over existi	ng parking area	NA	wood posts and roof structure
			wood garage doors
		FOR PROPOSED DEMOLITION. ENCOURAGED BY THE HISTORIC	ARCHITECTURAL REVIEW COMMISSION.
IGNAGE: (SEE PART B) B			
USINESS LICENSE #	(F	FAÇADE MOUNTED, SQ. FT. OF F	ACADE

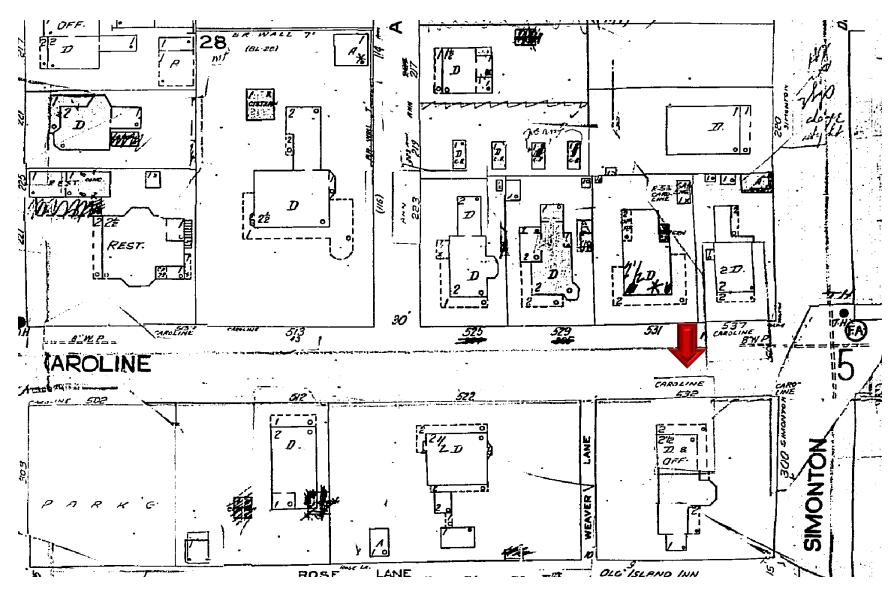
APPROVEDNOT APPROVEDD HARC MEETING DATE: REASONS OR CONDITIONS: STAFF REVIEW COMMENTS: PART D: STATE OF FLORIDA APPROVEMENTS TO YOUR PROPERTY, A NOTICE OF COMMENTER EFORE THE FIRST INSPECTION, IF YOU INTEND TO OBTAIN IN LORIDA STATUTE 469: ABESTOS ABATEMENT. AS OWNER / AGREE THAT I WILL COMPLY WITH THE PROVISIONS F. S. 46	C STAFF OR COMMISSION EFERRED FOR FUTURE COMMISSION HARC MEETING DATE: HARC CH	REVIEW ONSIDERATION HERPERSON SIGNATURE A	TABLED FOR ADD'L. INFO. HARC MEETING DATE: AND DATE:
F USING LIGHT FIXTURES PLEASE INDICATE HOW MANY: OFFICIAL USE ONLY: APPROVED NOT APPROVED HARC HARC MEETING DATE: REASONS OR CONDITIONS: TAFF REVIEW COMMENTS: PART D: ORIDA STATUTE 713.135: WARNING TO OWNER: YOUR FAIL PROVEMENTS TO YOUR PROPERTY. A NOTICE OF COMMENTE OF THE FIRST INSPECTION, IF YOU INTEND TO OBTAIN IN ORIDA STATUTE 469: ABESTOS ABATEMENT. AS OWNER / GREE THAT I WILL COMPLY WITH THE PROVISIONS F. S. 46	C STAFF OR COMMISSION EFERRED FOR FUTURE COMMISSION HARC MEETING DATE: HARC CH	REVIEW ONSIDERATION HERPERSON SIGNATURE A	COLOR AND TOTAL LUMENS: COLORS, TABLED FOR ADD'L. INFO. HARC MEETING DATE: AND DATE:
FUSING LIGHT FIXTURES PLEASE INDICATE HOW MANY: OFFICIAL USE ONLY: APPROVED NOT APPROVED HARC MEETING DATE: REASONS OR CONDITIONS: PART D: STATE OF FLORIDA PROVEMENTS TO YOUR PROPERTY, A NOTICE OF COMMENTE OF THE FIRST INSPECTION, IF YOU INTEND TO OBTAIN INTERPORT OF THE FIRST INSPECTION, IF YOU INTEND TO OBTAIN INTERPORT OF THE FIRST INSPECTION, IF YOU INTEND TO OBTAIN INTERPORT OF THE FIRST INSPECTION, IF YOU INTEND TO OBTAIN INTERPORT OF THE FIRST INSPECTION, IF YOU INTEND TO OBTAIN INTERPORT OF THE FIRST INSPECTION, IF YOU INTEND TO OBTAIN INTERPORT OF THE FIRST INSPECTION, IF YOU INTEND TO OBTAIN INTERPORT OF THE FIRST INSPECTION, IF YOU INTEND TO OBTAIN INTERPORT OF THE FIRST INSPECTION, IF YOU INTEND TO OBTAIN INTERPORT OF THE FIRST INSPECTION, IF YOU INTEND TO OBTAIN INTERPORT OF THE FIRST INSPECTION, IF YOU INTEND TO OBTAIN INTERPORT OF THE FIRST INSPECTION, IF YOU INTEND TO OBTAIN INTERPORT OF THE FIRST INSPECTION, IF YOU INTEND TO OBTAIN INTERPORT OF THE FIRST INSPECTION, IF YOU INTEND TO OBTAIN INTERPORT OF THE FIRST INSPECTION, IF YOU INTEND TO OBTAIN INTERPORT OF THE FIRST INSPECTION, IF YOU INTEND TO OBTAIN INTERPORT OF THE FIRST INSPECTION, IF YOU INTEND TO OBTAIN INTERPORT. CORRECT THAT I WILL COMPLY WITH THE PROVISIONS F. S. 46	C STAFF OR COMMISSION EFERRED FOR FUTURE COMMISSION HARC MEETING DATE: HARC CH	REVIEW ONSIDERATION HERPERSON SIGNATURE A	COLOR AND TOTAL LUMENS: D COLORS, TABLED FOR ADD'L. INFO. HARC MEETING DATE: AND DATE:
F USING LIGHT FIXTURES PLEASE INDICATE HOW MANY: OFFICIAL USE ONLY: APPROVED NOT APPROVED HARC HARC MEETING DATE: REASONS OR CONDITIONS: TAFF REVIEW COMMENTS: PART D: ORIDA STATUTE 713.135: WARNING TO OWNER: YOUR FAIL PROVEMENTS TO YOUR PROPERTY. A NOTICE OF COMMENTE OF THE FIRST INSPECTION, IF YOU INTEND TO OBTAIN IN ORIDA STATUTE 469: ABESTOS ABATEMENT. AS OWNER / GREE THAT I WILL COMPLY WITH THE PROVISIONS F. S. 46	C STAFF OR COMMISSION EFERRED FOR FUTURE COMMISSION HARC MEETING DATE: HARC CH	REVIEW ONSIDERATION HERPERSON SIGNATURE A	COLOR AND TOTAL LUMENS: D COLORS, TABLED FOR ADD'L. INFO. HARC MEETING DATE: AND DATE:
F USING LIGHT FIXTURES PLEASE INDICATE HOW MANY: DEFICIAL USE ONLY: APPROVED NOT APPROVED DEARC MEETING DATE: EASONS OR CONDITIONS: TAFF REVIEW COMMENTS: PART D: ORIDA STATUTE 713.135: WARNING TO OWNER: YOUR FAIR PROVEMENTS TO YOUR PROPERTY, A NOTICE OF COMMENTS: FORE THE FIRST INSPECTION, IF YOU INTEND TO OBTAIN IN ORIDA STATUTE 469: ABESTOS ABATEMENT. AS OWNER / GREE THAT I WILL COMPLY WITH THE PROVISIONS F. S. 46	C STAFF OR COMMISSION EFERRED FOR FUTURE COMMISSION HARC MEETING DATE: HARC CH	REVIEW ONSIDERATION HERPERSON SIGNATURE A	TABLED FOR ADD'L. INFO. HARC MEETING DATE:
APPROVED NOT APPROVED DE LARC MEETING DATE: EASONS OR CONDITIONS: TAFF REVIEW COMMENTS: ARC PLANNER SIGNATURE AND DATE: PROVEMENTS TO YOUR PROPERTY, A NOTICE OF COMMENTS: PROVEMENTS TO YOUR PROPERTY, A NOTICE OF COMMENTS: FORE THE FIRST INSPECTION, IF YOU INTEND TO OBTAIN IN THE PROVISIONS F. S. 46 GREE THAT I WILL COMPLY WITH THE PROVISIONS F. S. 46	C STAFF OR COMMISSION EFERRED FOR FUTURE COMMISSION HARC MEETING DATE: HARC CH	REVIEW ONSIDERATION H AIRPERSON SIGNATURE A	TABLED FOR ADD'L. INFO. HARC MEETING DATE: AND DATE:
APPROVED NOT APPROVED DE L'ARC MEETING DATE: EASONS OR CONDITIONS: TAFF REVIEW COMMENTS: ARC PLANNER SIGNATURE AND DATE: PROVEMENTS TO YOUR PROPERTY, A NOTICE OF COMMENTS: PROVEMENTS TO YOUR PROPERTY, A NOTICE OF COMMENTS: FORE THE FIRST INSPECTION, IF YOU INTEND TO OBTAIN IN THE PROVISIONS F. S. 46 GREE THAT I WILL COMPLY WITH THE PROVISIONS F. S. 46	HARC CH	ONSIDERATION	AND DATE:
PART D: STATE OF FLORIDA LORIDA STATUTE 713.135: WARNING TO OWNER: YOUR FAIL IPROVEMENTS TO YOUR PROPERTY, A NOTICE OF COMMENTE EFORE THE FIRST INSPECTION, IF YOU INTEND TO OBTAIN IN LORIDA STATUTE 469: ABESTOS ABATEMENT, AS OWNER A INGREE THAT I WILL COMPLY WITH THE PROVISIONS F. S. 46	A OFFICIAL NOTIF	CATIONS AND	
ORIDA STATUTE 713.135: WARNING TO OWNER: YOUR FAIR PROVEMENTS TO YOUR PROPERTY, A NOTICE OF COMMENTED THE FIRST INSPECTION, IF YOU INTEND TO OBTAIN IT ORIDA STATUTE 469: ABESTOS ABATEMENT, AS OWNER / GREE THAT I WILL COMPLY WITH THE PROVISIONS F. S. 46	A OFFICIAL NOTIF	CATIONS AND	
LORIDA STATUTE 713.135: WARNING TO OWNER: YOUR FAI IPROVEMENTS TO YOUR PROPERTY. A NOTICE OF COMMEN EFORE THE FIRST INSPECTION, IF YOU INTEND TO OBTAIN I ORIDA STATUTE 469: ABESTOS ABATEMENT. AS OWNER / IGREE THAT I WILL COMPLY WITH THE PROVISIONS F. S. 46			WARNINGS
ROPERTY THAT MAY BE FOUND IN THE PUBLIC RECORDS O ITITIES SUCH AS AQUADUCT ATHORITY, FLORIDA DEP OR O DERAL LAW REQUIRES LEAD PAINT ABATEMENT PER THE	ICEMENT MUST BE RECORDED FINANCING CONSULT WITH YO CONTRACTOR / AGENT OF RECORDED AND TO NOTIFY THE FLOCATION, THERE MAY BE DEED FOR MONROE COUNTY AND THERE THERE STATE AGENCIES; ARM	WITH THE COUNTY REC IR LENDER OR AN ATTOR ORD FOR THE CONSTRU RIDA D. E. P. OF MY INTEN ESTRICTIONS AND / OR / E MAY BE ADDITIONAL P / CORPS OF ENGINEERS	ORDER AND A COPY POSTED ON THE JOB SITE RNEY BEFORE RECORDING A NOTICE. ICTION APPLIED FOR IN THIS APPLICATION, NT TO DEMOLISH / REMOVE ASBESTOS. ADDITIONAL RESTRICTIONS APPLICABLE TO THIS PERMITS REQUIRED FROM OTHER GOVERNMENT OR OTHER FEDERAL AGENCIES.
FICIAL USE ONLY BY PLANS EXAMINER OR CHIEF BUILDING	G OFFICIAL:		lana an ay sayay a sayay
RC FEES: BLDG. FEES;	FIRE MARSHAL FEE:	IMPACT FEES:	CBO OR PL. EXAM. APPROVAL:
11		1	DATE:



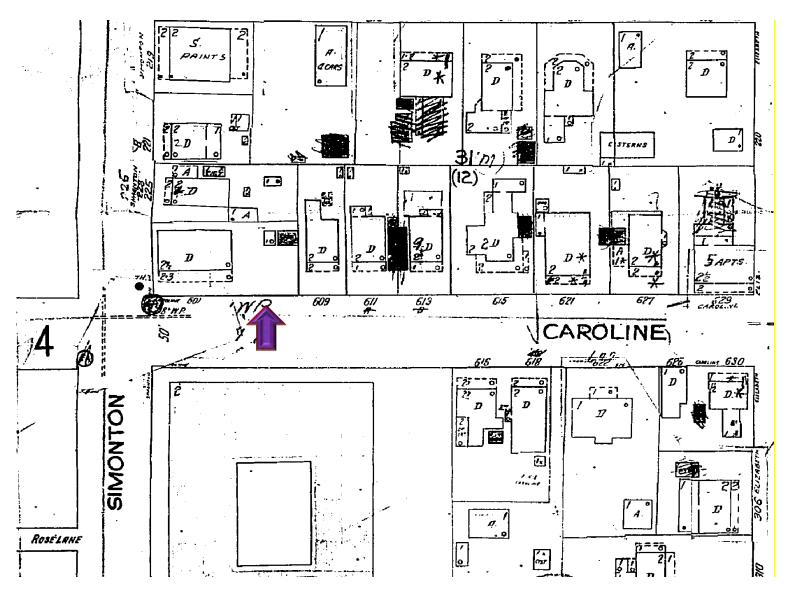
1926 Sanborn map 500 block of Caroline Street



1948 Sanborn map 500 block of Caroline Street



1962 Sanborn map 500 block of Caroline Street



1962 Sanborn map 600 block of Caroline Street

PROJECT PHOTOS




532 Caroline Street circa 1965. Monroe Count Library.



Current view of parking area.




Current view of parking area.



906 SOUTHARD - CARPORT




907 SOUTHARD - CARPORT



629 WILLIAM - CARPORT



426 ELIZABETH - GARAGE




CYPRESS HOUSE – GARAGE
DIAGONALLY ACROSS FROM PROPOSED CARPORT



630 ROSE LANE - GARAGE



630 ROSE LANE – GARAGE



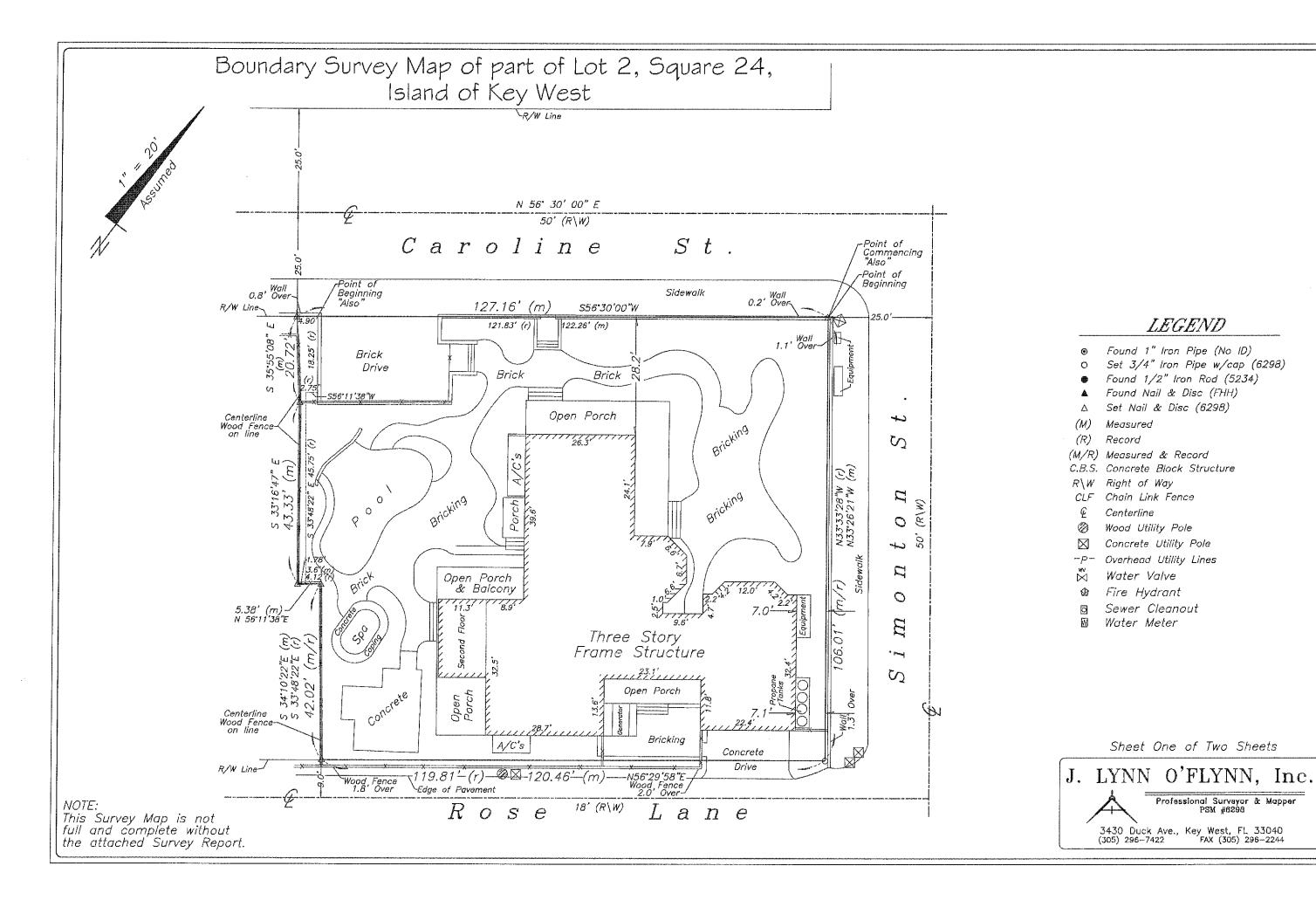
219 ELIZABETH - GARAGE



906 FLEMING - CARPORT



GARAGE DOORS IN NEIGHBORHOOD



Boundary Survey Report of part of Lot 2, Square 24, Island of Key West

NOTES:

- 1. The legal description shown hereon was furnished by the client or their agent, except as shown hereon..
 This survey does not determine or imply ownership.
- 2. Underground foundations and utilities were not located.
- 3. All angles are 90° (Measured & Record) unless otherwise noted.
- 4. Street address: 532 Caroline Street, Key West, FL.
- 5. This survey is not valid without the signature and the original raised seal of a Florida licensed surveyor and mapper.
- 6. Lands shown hereon were not abstracted for rights-of-way, easements, ownership, or other instruments of record.
- 7. Bearings are based on Southeasterly R/W line of Caroline Street as S 56°30'00" W as per legal description.
- 8. Date of field work: October 7, 2019
- 9. Ownership of fences is undeterminable, unless otherwise noted.
- 10. This Survey Report is not full and complete without the attached Survey Map.

BOUNDARY SURVEY OF: A parcel of land on the Island of Key West and known as a part of Lot 2, Square 24 according to William A. Whitehead's map of said Island delineated in February, 1829, said parcel being more particularly described by metes and bounds as follows:

BEGIN at the intersection of the SW'ly right of way line of Simonton Street with the SE'ly right of way line of Caroline Street and run thence S 56°30'00" W along the said SE'ly right of way line of Caroline Street for a distance of 121.83 feet to the SW'ly face of an existing concrete block wall; thence S 33°48'22" E along the said face of said wall for a distance of 18.25 feet; thence S 56°11'38" W along the centerline of a proposed wood fence for a distance of 45.75 feet; thence N 56°11'38" E along the said centerline of a proposed wood fence for a distance of 4.12 feet to the centerline of an existing wood fence; thence S 33°48'22" E along the said centerline of the existing wood fence for a distance of 42.02 feet to the NW'ly right of way line of Rose Lane; thence N 56°29'58" E along the said NW'ly right of way line of Rose Lane for a distance of 119.81 feet to the said SW'ly right of way line of Simonton Street; thence N 33°33'28" W along the said SW'ly right of way line of Simonton Street for a distance of 106.01 feet back to the Point of Beginning.

AND ALSO (Prepared by the undersigned)

A parcel of land on the Island of Key West and known on William A. Whitehead's map of said Island, delineated in February, A.D. 1829, as part of Lot 2, in Square 24, said parcel being more particularly described by metes and bounds as follows: COMMENCE at the intersection of the Southwesterly right of way line of Simonton Street with the Southeasterly right of way line of the said Caroline Street for a distance of 122.26 feet to the Southwesterly face of an existing concrete block wall, said point also being the Point of Beginning; thence continue S 56°30'00" W along the Southeasterly right of way line of the said Caroline Street for a distance of 4.90 feet to the centerline of a wood fence extended Northwesterly; thence S 35°55'08" E along along the centerline of said wood fence and extension thereof for a distance of 20.72 feet; thence S 33°16'47" E along the centerline of said wood fence for a distance of 43.33 feet; thence N 56°11'38" E along the centerline of said wood fence for a distance of 1.78 feet; thence N 33°48'22" W for a distance of 18.25 feet back to the Point of Beginning.

BOUNDARY SURVEY FOR: Robert Spottswood;

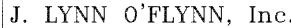
I HEREBY CERTIFY that this survey was made under my responsible charge and meets the Standard of Practice as set forth by the Florida Board of Professional Surveyors & Mappers in Chapter 5J-17, Florida Administrative Code, pursuant to Section 472.027, Florida Statutes.

J. LYNN O'FLYNN, INC.

J. Lynn O'Flynn, PSM Florida Reg. #6298 THIS SURVEY IS NOT ASSIGNABLE

October 17, 2019

Sheet Two of Two Sheets



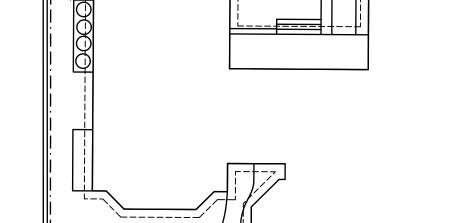


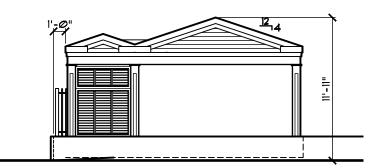
Professional Surveyor & Mapper PSM #6296

3430 Duck Ave., Key West, FL 33040 (305) 296-7422 FAX (305) 296-2244

REVISED PLANS

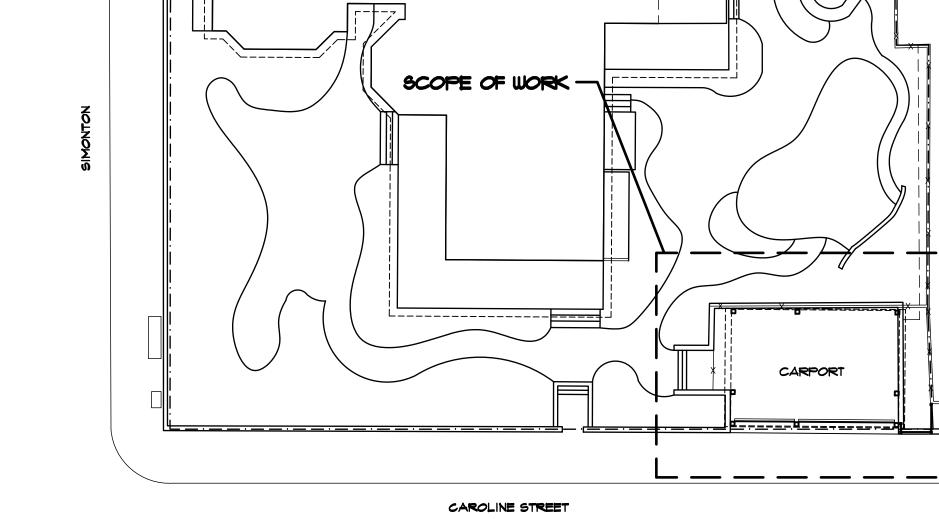






Option Two Proposed Side Elevation

Option Two Proposed Rear Elevation

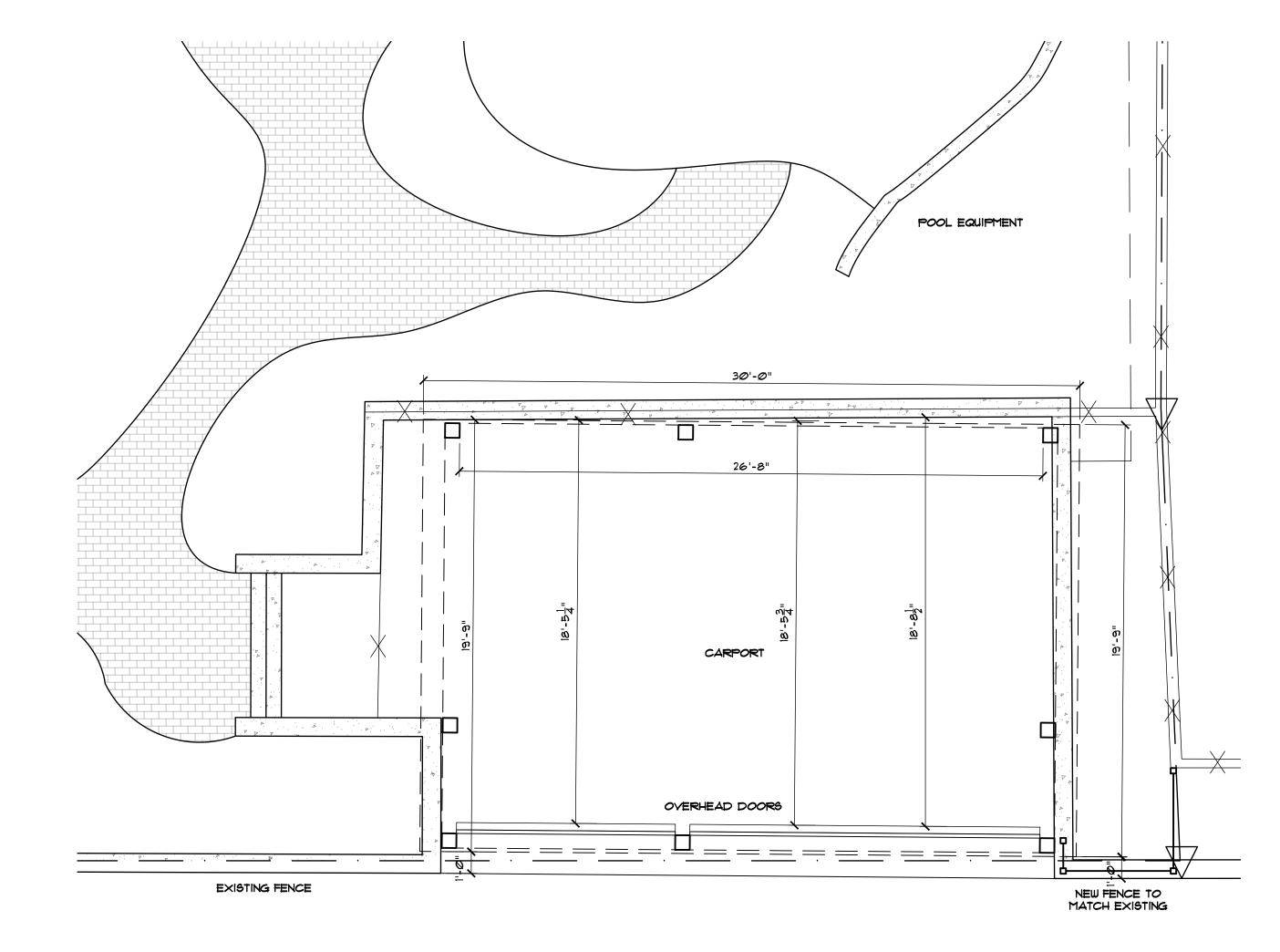


Option Two Proposed Site Plan

1/16" = 1' - 0"



Option Two Proposed Front Elevation



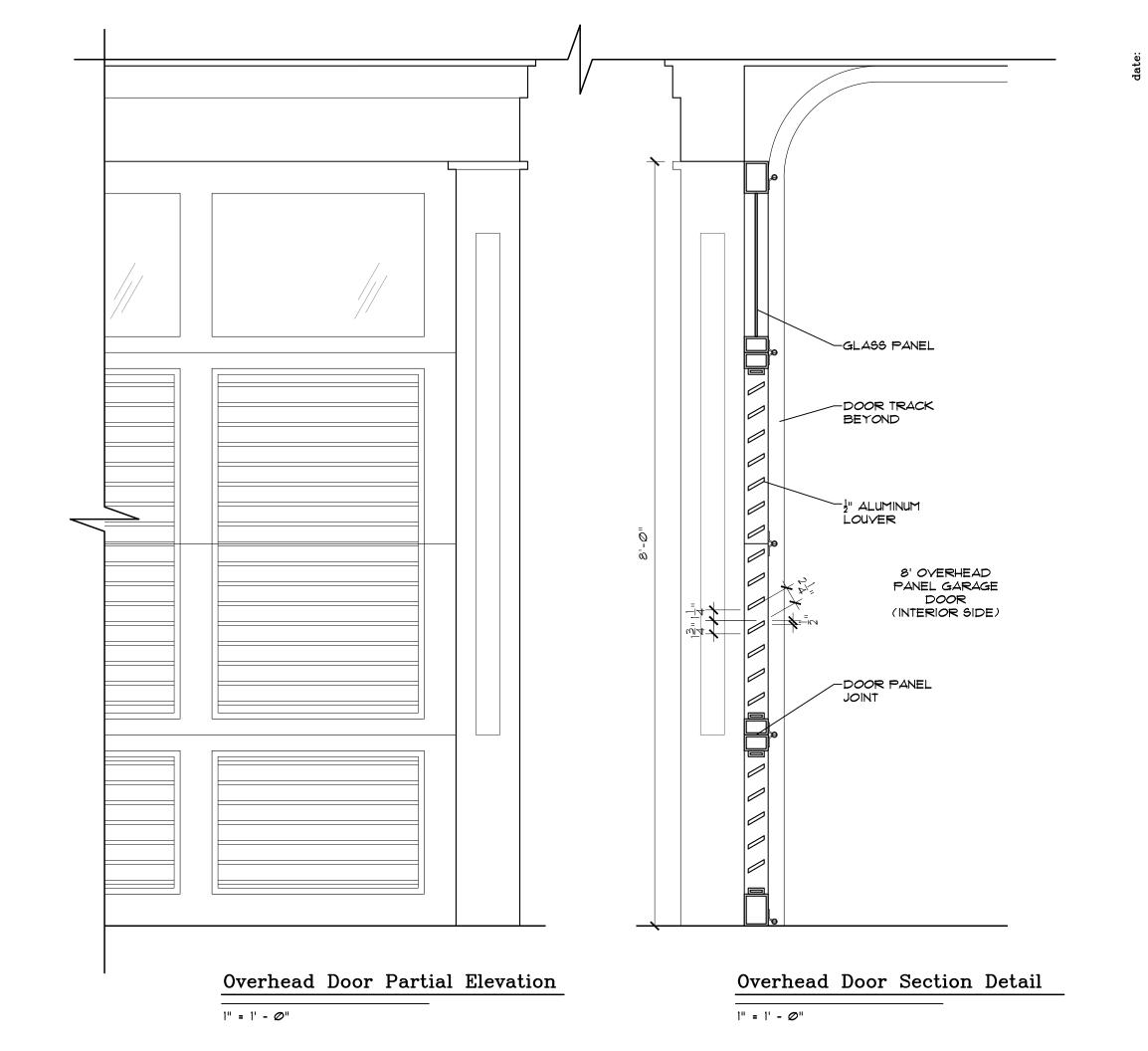
Option Two Proposed Floor Plan 1/4" = 1' - 0"



Existing Front Elevation

1/8" = 1' - Ø"

date: |2/|Ø/|9 revision:



revision:

F

West,

Carport

Spottswood

Caroline


610 White St, Key West FL

296 3611


(302)

THOMAS E. POPE, P.A. POPE-SCARBROUGH-ARCHITECTS

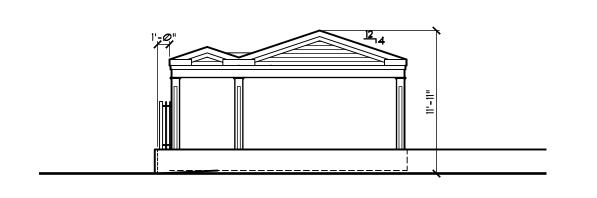
FEBRUARY 25, 2020 MEETING PLANS SUBMITTED FOR THE



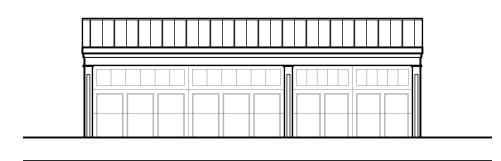
Option







Option Two Proposed Side Elevation 1/8" = 1' - Ø"



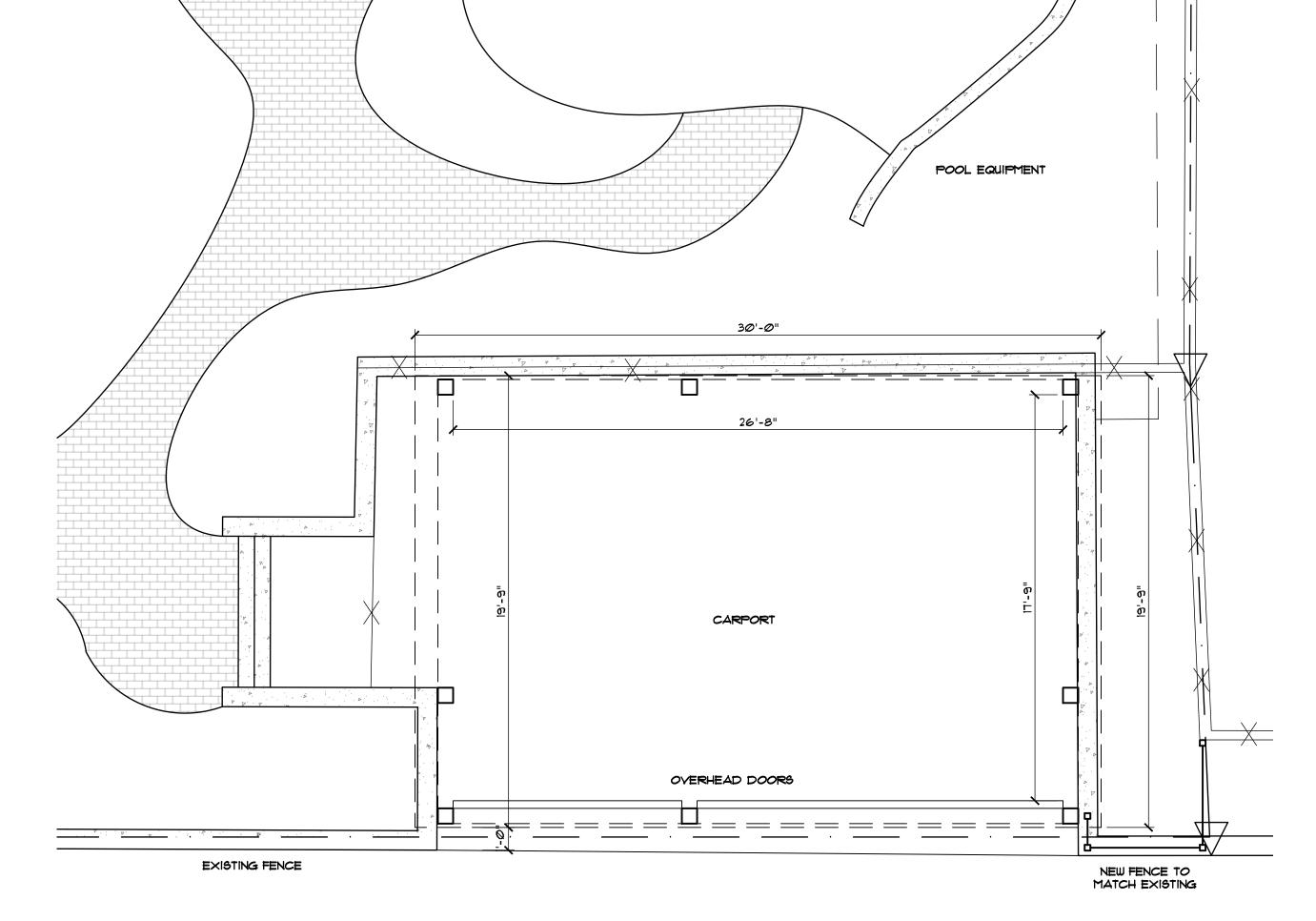
Option Two Proposed Rear Elevation



Option Two Proposed Front Elevation



1/8" = 1' - Ø"



1/4" = 1' - 0"

SCOPE OF WORK -

CAROLINE STREET

Proposed Site Plan

Option Two Proposed Floor Plan

Option Two

1/16" = 1' - 0"

Existing Front Elevation

WHERE TO BUY + SERVICE ▼

LIVE CHAT DOOR IMAGINATION SYSTEM

SEARCH

S

COMMERCIAL DOORS

ENTRY DOORS PH0T0S **BUYING GUIDE**

SERVICE & SUPPORT

CANYON RIDGE

COACHMAN GRAND HARBOR GALLERY CLASSIC MODERN STEEL

GARAGE DOORS

AVANTE RESERVE

CLASSIC WOOD

HOME / RESIDENTIAL GARAGE DOORS / RESERVE WOOD COLLECTION LIMITED EDITION SERIES

WOOD CARRIAGE HOUSE GARAGE DOORS





with exceptional beauty, energy efficiency, and strength.







Authentic carriage house designs combine historical charm and character with the convenience of automatic overhead operation. Eight carriage house designs, available in multiple wood species and top section/window panel designs that can be mixed and matched, painted or stained, to complement any architectural style and color scheme.

WHERE TO BUY

SEE ON MY HOUSE

OVERVIEW

DESIGN OPTIONS

CONSTRUCTION

BROCHURE

INSTALLATION & CARE

DOOR DESIGNS







DESIGN 1

DESIGN 2

DESIGN 3

DESIGN 4









DESIGN 5

DESIGN 6

DESIGN 7


DESIGN 8


For size and color availability, click here

TOP SECTIONS

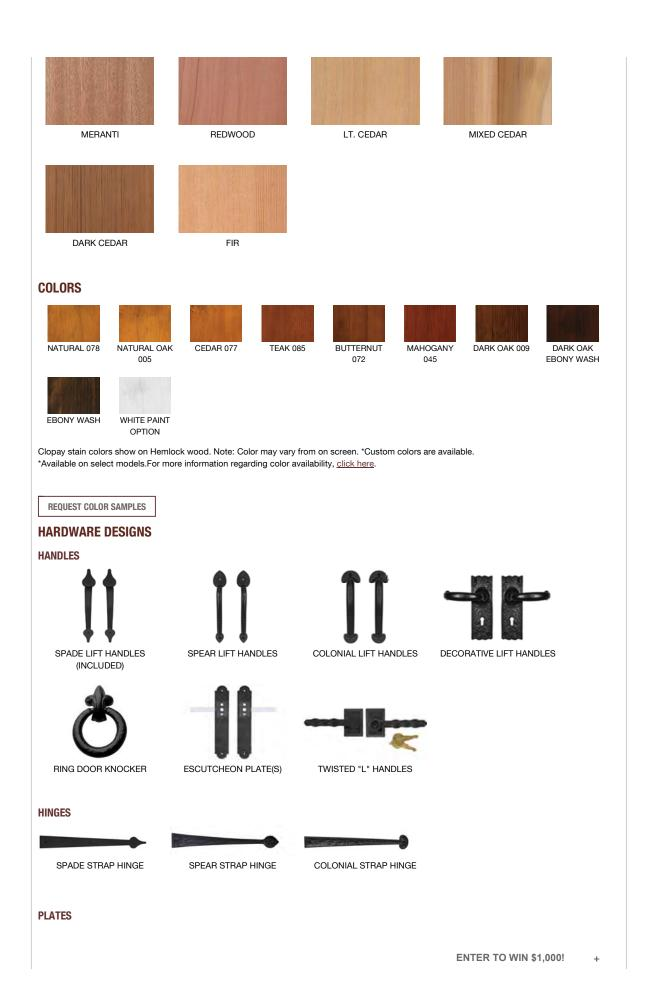
SOLID

ENTER TO WIN \$1,000!

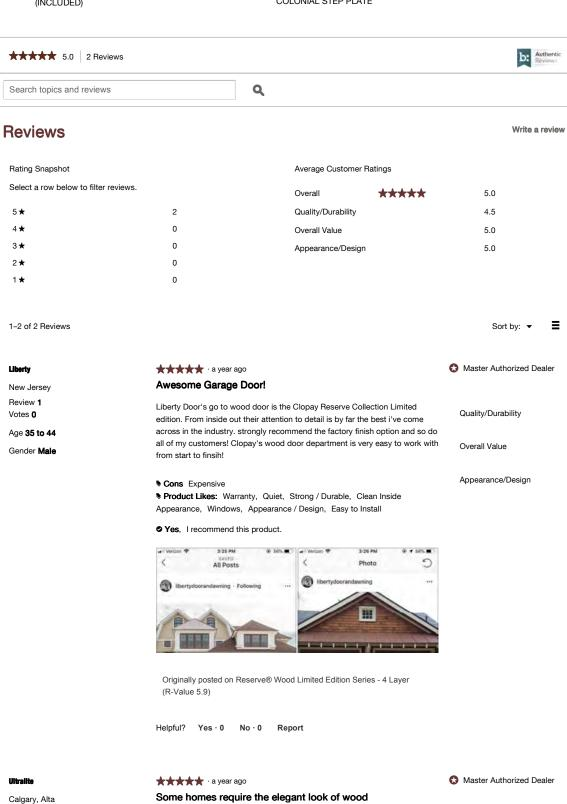




ENTER TO WIN \$1,000!







Vote 1 Age **55 to 64**

Review 1

At Ultra-Lite Doors, when a customer asks for the warmth and natural beauty of wood doors, we turn to Clopay for their Reserve Wood Collection. The Reserve Wood Collection offers designs from the standard raised panel, HNTER TO WIN \$1,000!

Quality/Durability

designs. To enhance these designs there is a variety of wood and stains options to be combined with or without windows. At Ultra-Lite Doors, we guide our customer thru the selection process to ensure they have the long-lasting warmth and beauty of their Clopay wood door.


Overall Value

Appearance/Design

♦ Cons Expensive

▶ Product Likes: Appearance / Design

Yes, I recommend this product.



Originally posted on Reserve® Wood Limited Edition Series - 5 Layer (R-Value 5.9)

Helpful? Yes · 1 No · 4 Report

you may also like











.

NEED HELP?

1-800-225-6729 **Live chat** Register your door Become A Clopay Dealer

ABOUT US

Garage Doors
Awards & Recognition
Griffon Corporation
Press Room
Clopay Blog
Privacy
Terms & Conditions
Careers
Sitemap

Dealer Log-in en español | en français

CLOPAY DOOR BLOG

3 COMMON GARAGE DOOR REPAIRS YOU CAN DIY AND ONE...

February 2020



When your garage door isn't working right, it's a major inconvenience. And, while it's tempting to save time and money by trying to fix it [Read More...]

GARAGE DOOR IDEAS ON DIY NETWORK TV SPECIAL JULY 3

July 2019



Is July 4th a time to get away and relax or do you use the "holiday week" to catch up on house projects that have been on your to-do list since the [Read More...]

*Restrictions apply. See <u>contest entry page</u> for complete details.

If you need assistance accessing or are experiencing any issues with our website, please call 1-800-225-6729. If needed, please leave a message with your name and phone number and we will call you back.

CONNECT WITH US





© Copyright 1996-2020 Clopay Corporation

ENTER TO WIN \$1.000!

The Historic Architectural Review Commission will hold a virtual meeting at <u>5:00 p.m., May 20, 2020.</u> In order to view the live feed of the meeting, you can tune in to Comcast channel 77, AT&T Uverse channel 99, or type this link into your browser: http://keywestcity.granicus.com/MediaPlayer.php?publish_id=1&embed=1

The purpose of the hearing will be to consider a request for:

NEW CARPORT OVER EXISTING PARKING AREA AND NEW FENCE.

#532 CAROLINE STREET

Applicant – Thomas E. Pope Application #H2020-0004

If you wish to see the application or have any questions, you may contact the Planning Department during regular office hours at 305-809-3973 or visit our website at www.citvofkeywest-fl.gov.

THIS NOTICE CAN NOT BE REMOVED FROM THE SITE UNTIL HARC FINAL DETERMINATION

ADA ASSISTANCE: It is the policy of the City of Key West to comply with all requirements of the Americans with Disabilities Act (ADA). Please call the TTY number at 800-955-8771 or 800-955-8770 (Voice) or the ADA Coordinator at 305-809-3811 at least five business days in advance for sign language interpreters, assistive listening devices, or materials in accessible format.

HARC POSTING AFFIDAVIT

STATE	OF	FLO	RID	A:
COUNT	Y C)F M	ONI	ROE:

who, first being duly sworn, on oath,
depose and says that the following statements are true and correct to the best of his/her knowledge and belief:
1. That a legal notice for Public Notice of Hearing of the Historic Architectural Review Commission (HARC) was placed on the following address: 532 Caroline Street on the day of May , 20 20.
This legal notice(s) contained an area of at least 8.5"x11".
The property was posted to notice a public hearing before the Key West Historic Architectural Review Commission to be held on,
The legal notice(s) is/are clearly visible from the public street adjacent to the property.
The Certificate of Appropriateness number for this legal notice is <u>H20 20-00</u> 4
2. A photograph of that legal notice posted in the property is attached hereto.
Signed Name of Affiant:
The forgoing instrument was acknowledged before me on this 13th day of May , 2020. By (Print name of Affiant) Carina Primys Gomes who is personally known to me or has produced as identification and who did take an oath.
NOTARY PUBLIC Sign Name: Diane: Diane T. Castillo Notary Public - State of Florida (seal My Commission Expires: DIANE T. CASTILLO Commission # GG 158307 Expires December 3, 2021 Bonded Thru Troy Fain Insurance 800-385-7019



PROPERTY APPRAISER INFORMATION



Disclaimer

The Monroe County Property Appraiser's office maintains data on property within the County solely for the purpose of fulfilling its responsibility to secure a just valuation for ad valorem tax purposes of all property within the County. The Monroe County Property Appraiser's office cannot guarantee its accuracy for any other purpose. Likewise, data provided regarding one tax year may not be applicable in prior or subsequent years. By requesting such data, you hereby understand and agree that the data is intended for ad valorem tax purposes only and should not be relied on for any other purpose.

By continuing into this site you assert that you have read and agree to the above statement.

Summary

 Parcel ID
 00004230-000000

 Account#
 1004405

 Property ID
 1004405

 Millage Group
 10KW

Location Address 532 CAROLINE St, KEY WEST

Legal Description KW PT LOT 2 SQR 24 OR204-96/102 OR660-860/87 OR660-888/90 OR873-1238/39 OR898-88/89 OR1077-567/70 OR1273-2061/63AFF

OR1563-2228/30

(Note: Not to be used on legal documents.)

Neighborhood 61

Property Class S

SINGLE FAMILY RESID (0100)

Subdivision

Sec/Twp/Rng 06/68/25 Affordable No

Housing



Owner

SPOTTSWOOD ROBERT A

500 Fleming St Key West FL 33040

Valuation

	2019	2018	2017	2016
+ Market Improvement Value	\$1,844,431	\$1,892,969	\$2,025,235	\$876,681
+ Market Misc Value	\$66,474	\$68,231	\$70,209	\$74,034
+ Market Land Value	\$1,083,752	\$954,230	\$954,230	\$1,415,123
= Just Market Value	\$2,994,657	\$2,915,430	\$3,049,674	\$2,365,838
= Total Assessed Value	\$1,372,778	\$1,347,182	\$1,319,474	\$1,292,335
- School Exempt Value	(\$25,000)	(\$25,000)	(\$25,000)	(\$25,000)
= School Taxable Value	\$1,347,778	\$1,322,182	\$1,294,474	\$1,267,335

Land

Land Use	Number of Units	Unit Type	Frontage	Depth
RES SUPERIOR DRY (01SD)	12.957.34	Square Foot	0	0

Buildings

Building ID250Exterior WallsHARDIE BDStyle2 STORY ELEV FOUNDATIONYear Built1933

Building Type S.F.R. - R1 / R1 Gross Sq Ft 9039 Finished Sq Ft 5282 Stories 3 Floor Condition GOOD Perimeter 586 Functional Obs 0 Economic Obs 0

Depreciation % 26 Interior Walls WALL BD/WD WAL Skotch A =

rrective rearBuilt	2001
Foundation	CONC BLOCK
Roof Type	IRR/CUSTOM
Roof Coverage	METAL
Flooring Type	SFT/HD WD

Heating Type FCD/AIR DUCTED with 0% NONE

Bedrooms **Full Bathrooms** 5 Half Bathrooms 0 Grade 700 Number of Fire PI 0

Code	Description	Sketch Area	Finished Area	Perimeter
FLD	3 SIDED SECT	900	900	222
OPX	EXC OPEN PORCH	1,789	0	516
FAT	FINISHED ATTIC	1,248	0	148
FLA	FLOOR LIV AREA	4,382	4,382	536
GBF	GAR FIN BLOCK	720	0	110
TOTAL		9,039	5,282	1,532

Yard Items

Description	Year Built	Roll Year	Quantity	Units	Grade
RW2	1969	1970	1	416 SF	3
CONC PATIO	1975	1976	1	561 SF	2
RW2	1988	1989	1	132 SF	3
WROUGHT IRON	1988	1989	1	808 SF	3
HOT TUB	2000	2001	1	1UT	3
WATER FEATURE	2000	2001	1	1UT	3
FENCES	2000	2001	1	1530 SF	2
BRICK PATIO	2000	2001	1	1785 SF	2
RES POOL	2000	2001	1	490 SF	3

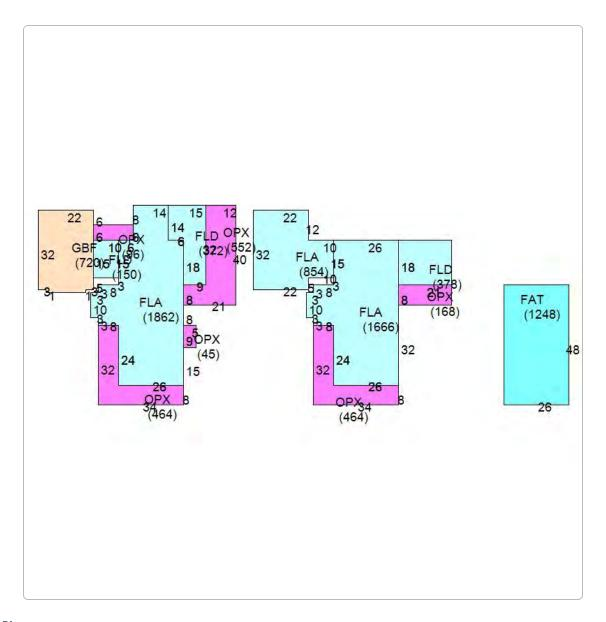
Permits

Number ♦	Date Issued ♦	Date Completed ♦	Amount ♦	Permit Type ◆	Notes ♦
11-3781	10/17/2011	11/14/2011	\$25,000		INSTALL 2400sf OF NEW VICTORIAN STYLE METAL SHINGLE ROOF SYSTEM
9903694	11/2/1999	7/12/2000	\$14,000		5 A/C UNITS
9903391	10/1/1999	7/12/2000	\$5,000		PLUMBING 9 NEW FIX
9900977	3/18/1999	7/12/2000	\$8,000		SECURITY ALARM
9900008	1/15/1999	7/12/2000	\$30,000		POOL AND SPA
9801850	7/14/1998	7/12/2000	\$281,820		NEW ADDITIONS

View Tax Info

View Taxes for this Parcel

Sketches (click to enlarge)



Photos





Map



TRIM Notice

Trim Notice

2019 Notices Only

No data available for the following modules: Commercial Buildings, Mobile Home Buildings, Exemptions, Sales.

The Monroe County Property Appraiser's office maintains data on property within the County solely for the purpose of fulfilling its responsibility to secure a just valuation for ad valorem tax purposes of all property within the County. The Monroe County Property Appraiser's office cannot guarantee its accuracy for any other purpose. Likewise, data provided regarding one tax year may not be applicable in prior or subsequent years. By requesting such data, you hereby understand and agree that the User Privacy Policy

GDPR Privacy Notice

Last Data Upload: 1/7/2020, 3:06:18 AM Version 2.3.31

