

# FLORIDA DEPARTMENT OF Environmental Protection

Ron DeSantis Governor

Jeanette Nuñez Lt. Governor

Noah Valenstein Secretary

South District
PO Box 2549
Fort Myers FL 33902-2549
SouthDistrict@FloridaDEP.gov

January 23, 2019

Mr. Douglas Bradshaw Port and Marina Services Director City of Key West 201 William St Key West, FL 33040 dbradshaw@cityofkeywest-fl.gov

Re: Monroe County - ERP BOT No. 440346895 Site No. 302907

Dear Mr. Bradshaw:

Enclosed is the Temporary Use Agreement Addendum (No. 440346895) to provide the City of Key West with continued temporary authorization for the existing structures and activities on state-owned submerged lands in the City of Key West Mooring Field. The Temporary Use Agreement Addendum is effective through January 4, 2020.

If you have any questions regarding this matter, please contact Mark Miller by phone at (239) 344-5669, or by e-mail at <a href="Mark.Miller@floridadep.gov">Mark.Miller@floridadep.gov</a>.

Thank you for your continued patience and cooperation in this matter.

Sincerely,

Jennifer L. Carpenter

Jawl Carpete

Assistant Director of District Management

South District Office

JLC/ mrm

Enclosure: Temporary Use Agreement Addendum

cc: Mark Tait, mtait@cityofkeywest-fl.gov

David Hawthorne, dhawthorne@cityofkeywest-fl.gov

#### TEMPORARY USE AGREEMENT ADDENDUM BOT # 440346895

This Temporary Use Agreement Addendum (hereinafter referred to as "Addendum") is entered into this 22 day of 3019, and between the Board of Trustees of the Internal Improvement Trust Fund of the State of Florida (hereinafter referred to as the "Board") and the City of Key West, a Florida Municipal Corporation, (hereinafter referred to as the "Applicant"), and is hereby made a part of the Temporary Use Agreement previously entered into on December 18, 2013 by and between the Board and the Applicant, and the Temporary Use Agreement Addendums by and between the Board and the Applicant on January 4, 2016, June 5, 2017 and February 22, 2018.

Whereas, the Temporary Use Agreement Addendum expired on January 4, 2019, and the Applicant needs additional time to complete the application for a sovereignty, submerged lands lease for the structures and activities shown on Exhibit A attached hereto.

The parties hereto, then, agree as follows:

- 1. The parties hereby agree to extend and continue the Temporary Use Agreement for an additional term, commencing on January 4, 2019, and expiring on January 4, 2020, or the date of execution of a sovereignty submerged lands lease between the Board and the Applicant, whichever occurs first.
- 2. Except as specifically amended by the provisions of this Addendum, all of the terms and provisions of the Temporary Use Agreement shall remain unchanged and in full force and effect and the same are hereby ratified, approved and confirmed by the parties hereto.
- 3. The terms and conditions of this Addendum shall be binding upon and inure to the benefit of the parties hereto and their representatives, heirs, personal representatives, successors and assigns.

Executed on the date first written above.

By: School Original Signature
Original Signature
J. K. SCHOLL
Printed/Typed Name
CITY MANACIER
Title

CITY OF KEY WEST

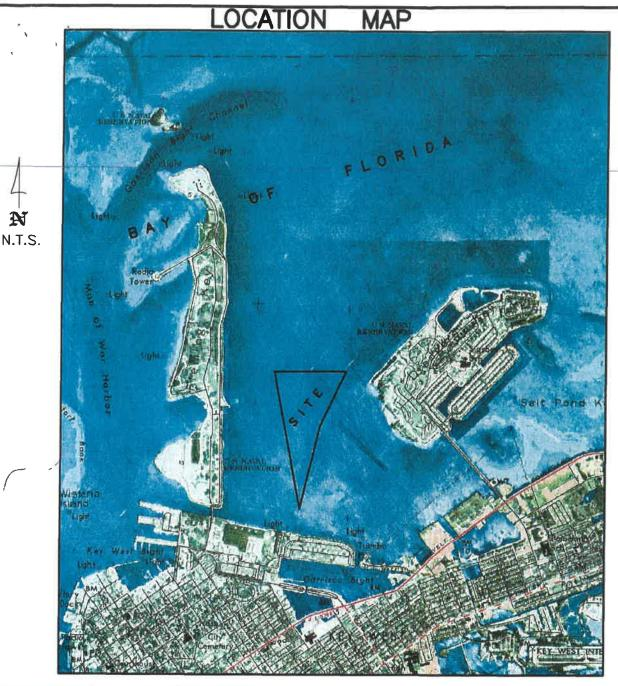
Temporary Use Agreement Addendum BOT No. 440346895 Page 2 of 2

BOARD OF TRUSTEES OF THE INTERNAL IMPROVEMENT TRUST FUND OF THE STATE OF FLORIDA

Ву: \_

Jon. M. Iglehart

Director of District Management,
Department of Environmental Protection, as
agent for and on behalf of the Board of
Trustees of the Internal Improvement Trust
Fund of the State of Florida



Lat: 24'34'35" Long: 81'47'15"

RECEIVED

BOT No. 440346985

Exhibit A

AUG 2 6 2011

Page 1 of 8 Pages

U.S. Q& P. QMandithon EY WEST"

City of Key West Bay of Florida (Mooring Field) Specific Purpose Survey Submerged Land Lease Dwn No.: 11 - 150Ref. Flood panel No. Scale: N.T.S. Dwn. By: F.H.H. Flood Elev. Flood Zone: Date: 4/06/11 REVISIONS AND/OR ADDITIONS 8/23/11: Revise Lease Area f/datafred/dwg//cityK.W./MOORING1

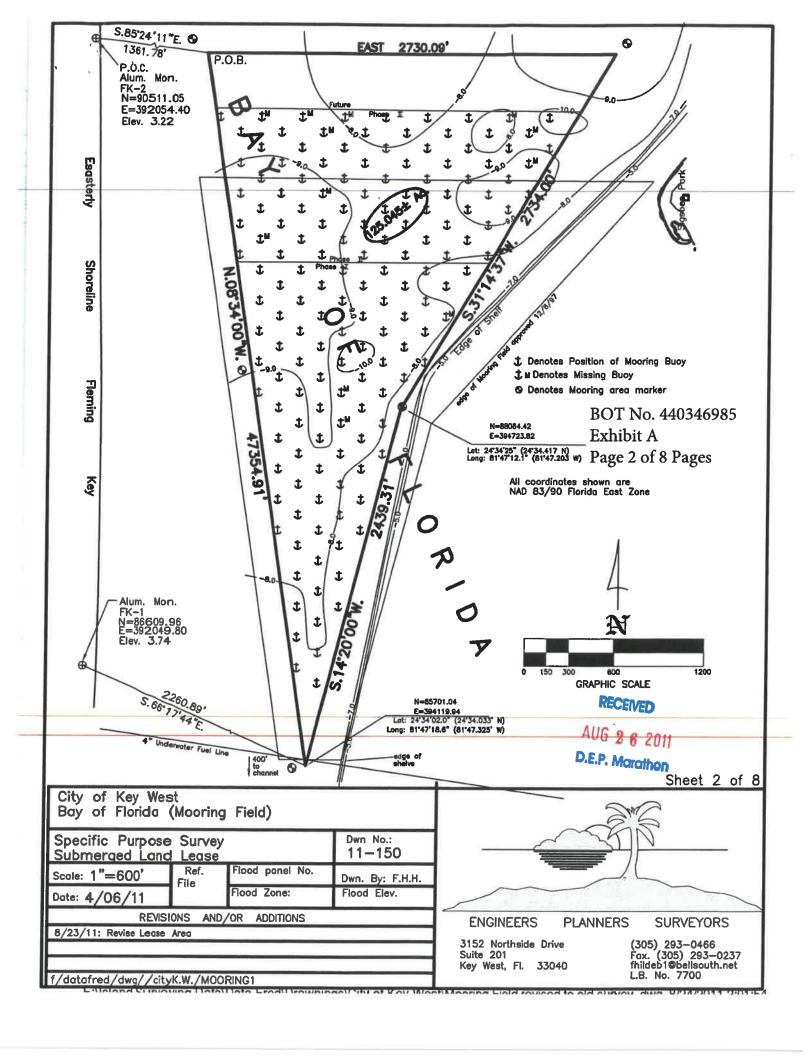


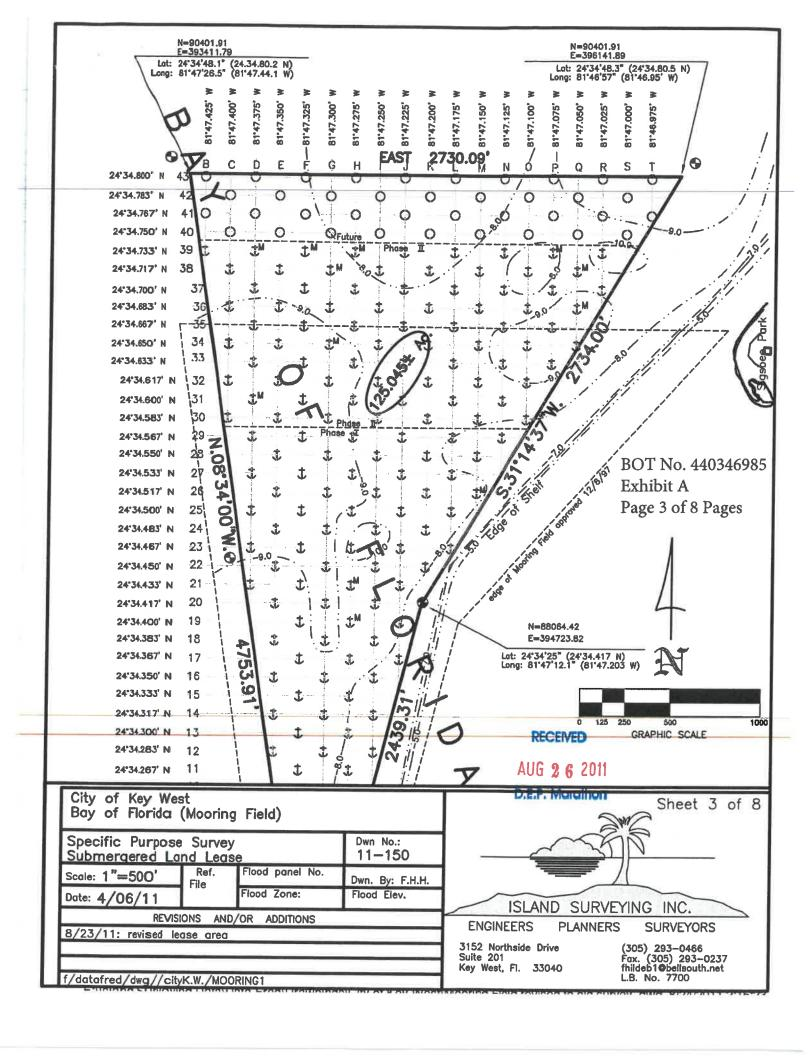
ISLAND SURVEYING INC.

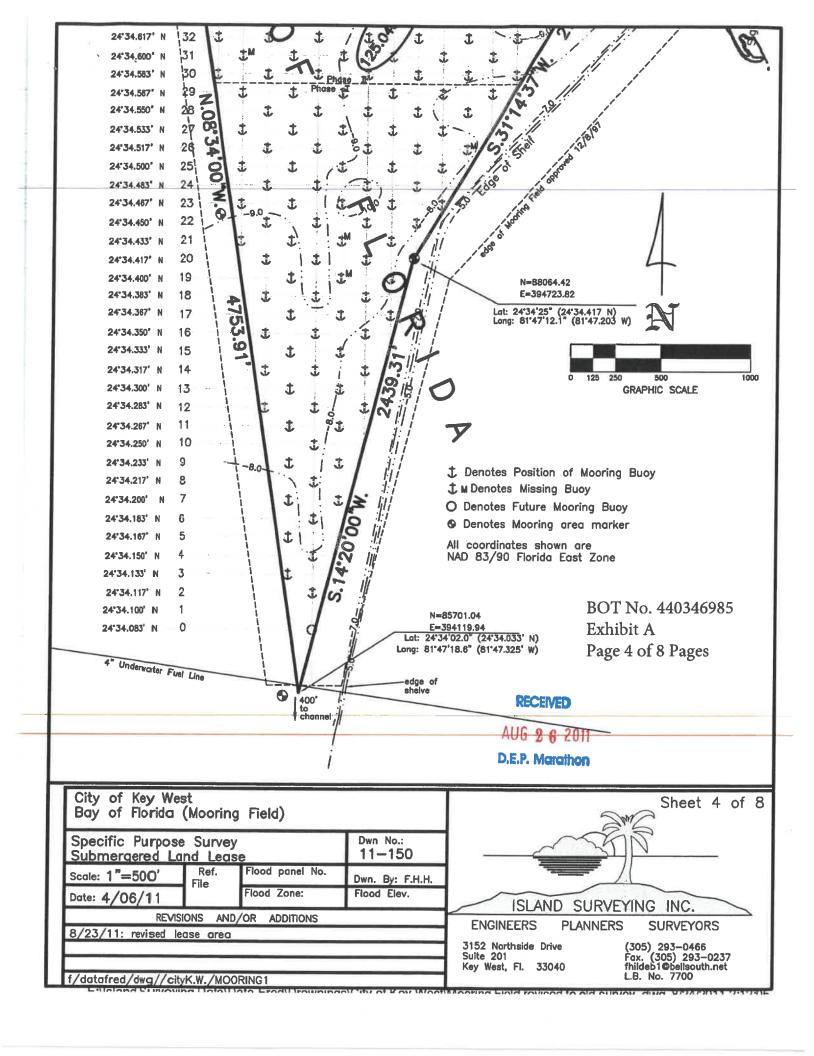
**ENGINEERS PLANNERS** 

**SURVEYORS** 

3152 Northside Drive Suite 201 Key West, Fl. 33040 (305) 293-0466 Fax. (305) 293-0237 fhildeb1@bellsouth.net L.B. No. 7700







## MOORING BUOY POSTIONS PHASE I

BOT No. 440346985 Exhibit A Page 5 of 8 Pages

POSITION	Latitude	Longitude
D-21	24'34.433' N	81'47.375' W
D-23	24'34.467' N	81'47.375' W
D-25	24'34.500' N	81'47.375' W
D-27	24'34.533' N	81'47.375' W
0-29	24'34.567' N	81'47.375' W
E-12	24'34.283' N	81°47.350' W
E-14	24'34.317' N	81°47.350' W
E-16	24'34.350' N	81°47.350' W
E-18	24'34.375' N	81°47.350° W
E-20	24'34.417' N	81°47.350° W
E-22	24'34.450' N	81°47.350° W
E-24	24'34.483' N	81'47.350' W
E-26		
E-28	24'34.517' N 24'34.550' N	81'47.350' W 81'47.350' W
F-03	24'34.133' N	81°47.325′ W
F-05	24'34.167' N	81'47.325' W
F07	24'34.200' N	81°47.325° W
F09	24'34.233' N	81'47.325' W
F-11	24'34.267' N	81°47.325' W
F-13	24'34.300' N	81°47.325' W
F-15	24'34.333' N	81°47.325' W
F-17	24'34.367' N	81'47.325' W
F-19	24'34.400' N	81°47.325' W
F-21	24'34.433' N	81°47.325° W
F-23	24°34.467′ N	81°47.325° W
F-25	24'34.500' N	81'47.325' W
F-27	24°34.533′ N	81'47.325' W
F-29	24"34.567' N	81'47.325' W
G-02	24'34.117' N	81°47.300° W
G04	24'34.150' N	81'47.300' W
G-06	24'34.183' N	81'47,300' W
G-08	24'34.217' N	81°47.300° W
G-10	24'34.250' N	81'47.300' W
G-12	24'34.283' N	81°47.300' W
G-14	24'34.317' N	81°47.300' W
G-16	24'34.350' N	81°47.300' W
G-18	24'34.383' N	81'47.300' W
G-20	24'34.417' N	81°47.300' W
G-22	24'34.450' N	81'47.300' W
G-24	24°34.483' N	81'47.300' W
G-26	24'34.517' N	81'47.300' W
G-28	24°34.550' N	81°47.300' W
H-07	24°34.200' N	81'47.275' W
H-09	24 34.233 N	81'47,275' W
H-11	24°34.267' N	81°47.275' W
H-13	24°34.300' N	81°47.275' W
H-15	24°34.333' N	81°47.275' W

-		
POSITION	Latitude	Longitude
H-19	24°34.400' N	81'47.275' W
H-21	24'34.433' N	81'47.275' W
H-23	24°34,467' N	81'47.275' W
H-25	24°34.500° N	B1'47.275' W
H-27	24'34.533' N	81'47.275' W
H-29	24'34.567' N	81'47.275' W
1-12	24'34.283' N	81°47.250' W
I-14	24'34.317' N	81'47.250' W
1-16	24'34.350' N	81°47.250' W
I-18	24'34.383' N	81'47.250' W
1-20	24°34.417′ N	81°47.250° W
I-22	24'34.450' N	81'47.250' W
1-24	24'34.483' N	81'47.250' W
1-26	24'34.517' N	81'47.250' W
1-28	24'34.550' N	81°47.250' W
J-17	24'34.367' N	81'47.225' W
J-19	24'34.4000' N	81'47.2306' W
J-21	24'34.433' N	81'47.225' W
J-23	24°34.467' N	81'47.225' W
J-25	24'34.500' N	81'47.225' W
J-27	24'34.533' N	81'47.225' W
J-29	24'34.567' N	81'47.225' W
K-22	24'34,450' N	81°47,200' W
K-24	24'34.483' N	81'47.200' W
K-26	24'34.517' N	81°47,200° W
K-28	24'34.550' N	81°47.200' W
L-23	24'34.467' N	81'47.175' W
L-25	24'34.500' N	81'47.175' W
L-27	24'34.533' N	81'47.175' W
L-29	24'34.567' N	81'47.175' W
M-26	24'34.517' N	81'47.150' W
M-28	24'34.550' N	81'47.150' W
N-29	24'34.567' N	81'47.125' W
-		

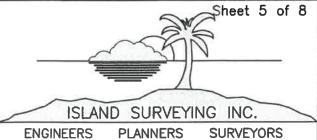
RECEIVED

AUG 2 6 2011

D.E.P. Marathon

City of Key Wes Bay of Florida (	st (Mooring	Field)	
Specific Purpose Survey Submerged Land Lease  Dwn No.: 11-150			
Scale: 1"=500'	Ref. File	Flood panel No.	Dwn. By: F.H.H.
Date: 4/06/11	1110	Flood Zone:	Flood Elev.
REVISIONS AND/OR ADDITIONS			
8/23/11: Revise Lease Area			

f/datafred/dwg//cityK.W./MOORING1



**ENGINEERS** 

**SURVEYORS** 

3152 Northside Drive Suite 201 Key West, Fl. 33040

(305) 293-0466 Fax. (305) 293-0237 fhildeb1@bellsouth.net L.B. No. 7700

### MOORING BUOY POSTIONS PHASE I

BOT No. 440346985 Exhibit A

Page 6 of 8 Pages

POSITION	Latitude	Longitude
8-39	24°34.733′ N	81°47.425' W
C-30	24'34.583' N	81°47.400° W
C-32	24'34.617' N	81°47.400° W
C-34	24'34,650' N	81°47.400° W
C-36	24'34.683' N	81°47.400' W
C-38	24'34,717' N	81'47,400' W
D-31	24'34.600' N	81'47.375' W
D-33	24'34.633' N	81'47.375' W
D-35	24'34.667' N	81'47.375' W
D-37	24°34.700' N	81'47.375' W
D-39	24'34.733' N	81°47.375° W
E-30	24'34.583' N	81'47.350' W
E-32	24'34.617' N	81'47.350' W
E-34	24'34.650' N	81'47,350' W
E-36	24°34.683′ N	81°47.350' W
E-38	24'34.717' N	81'47.350' W
F-31	24'34.600' N	81°47.325 W
F-33	24'34.633' N	81°47.325 W
F-35	24'34.667' N	81'47.325 W
F-37	24'34.700' N	81°47.325 W
F-39	24'34.733' N	81°47.325 W
G-30	24'34.583' N	81'47.300' W
G-32	24'34.617' N	81'47.300' W
G-34	24'34.650' N	81'47.300' W
G-36	24'34.683' N	81'47.300' W
G-38	24°34,717' N	81°47.300' W
H-31	24'34,600' N	81'47.275 W
H-33	24'34.633' N	81°47.275 W
H-35	24'34.667' N	81°47.275 W
H-37	24'34.700' N	81°47.275 W
H-39	24'34.733' N	81°47.275 W
1-30	24'34.583' N	81°47.250' W
1-32	24°34.617' N	81°47.250° W
1-34	24'34.650' N	81°47.250° W
I36	24°34.683' N	81°47.250° W
1-38	24'34.717' N	81°47.250' W
J31	24'34.600' N	81'47.225 W
J-33	24'34.633' N	81'47.225 W
J-35	24'34.667' N	81'47.225 W
J-37	24°34.700' N	81'47.225 W
J-39	24'34.733' N	81'47.225 W
K-30	24°34.583' N	81°47.200' W
K-32	24'34.617' N	81'47.200' W
K-34	24°34.650′ N	81°47.200' W
K-36	24°34.683' N	81'47.200' W
K-38	24 34.717 N	81'47.200' W

POSITION	Latitude	Longitude
L-31	24°34.600' N	81'47.175 W
L-33	24'34.633' N	81°47.175 W
L-35	24'34.667' N	81'47.175 W
L-37	24'34.700' N	81'47.175 W
L-39	24'34.733' N	81°47.175 W
M-30	24'34,583' N	81'47.150' W
M-32	24'34.617' N	81'47.150' W
M-34	24'34.650' N	81'47.150' W
M-36	24'34.683' N	81'47.150' W
M-38	24'34.717' N	81'47.150' W
N-31	24°34.600' N	81'47.125 W
N-33	24'34,633' N	81'47.125 W
N-35	24'34.667' N	81'47.125 W
N-37	24'34,700' N	81'47.125 W
N-39	24'34.733' N	81'47.125 W
0-30	24'34.583' N	81'47.100' W
0-32	24'34.617' N	81'47.100' W
		81'47.100' W
0-34		
0-36	24'34.683' N	81'47.100' W
0-38	24'34.717' N	81'47.100' W 81'47.075 W
P-33	24°34.633° N	
P-35	24°34.667' N	81'47.075 W
P-37	24'34.700' N	81'47.075 W
P-39	24°34.733′ N	81°47.075 W
Q-34	24°34.650' N	81'47.050' W
Q-36	24'34.6B3' N	81'47.050' W
Q-38	24'34.717' N	41 111000 11
R-37	24'34.700' N	81°47.025 W
R-39	24'34.733' N	81°47.025 W
	Code State (45 Cyr	


RECEIVED

AUG 2 6 2011

D.E.P. Marathon

City of Key West Bay of Florida (Mooring Field) Dwn No.: Specific Purpose Survey 11-150 Submerged Land Lease Flood panel No. Ref. Scale: 1"=500' Dwn. By: F.H.H. File Flood Zone: Flood Elev. Date: 4/06/11 REVISIONS AND/OR ADDITIONS 8/23/11: Revise Lease Area

f/datafred/dwg//cityK.W./MOORING1



**ENGINEERS PLANNERS**  **SURVEYORS** 

3152 Northside Drive Suite 201 Key West, Fl. 33040

(305) 293-0466 Fax. (305) 293-0237 fhildeb1@bellsouth.net L.B. No. 7700

# MOORING BUOY POSTIONS FUTURE

POSITION	Latitude	Longitude
B-41	24'34.767' N	81'47.425' W
B-43	24°34.800' N	81'47.425' W
C-40	24'34.750' N	81°47.400' W
C-42	24'34.783' N	81'47.400' W
D41	24'34.767' N	81'47.375' W
D-43	24'34.800' N	81'47.375' W
E-40	24'34.750' N	81'47.350' W
E-42	24'34.783' N	B1°47.350' W
F-41	24'34.767' N	81°47.325' W
F-43	24'34.800' N	81'47.325' W
G-00	24'34.080' N	81'47.300' W
G-40	24 34.750 N	81 47 300 W
G-42	24'34.783' N	81°47,300' W
H-41	24'34.767' N	81'47.275' W
H-43	24'34.800' N	81'47.275' W
I-40	24'34.750' N	81°47.250' W
1-42	24'34.783' N	81'47.250' W
J-41	24'34.767' N	81'47.225' W
J-43	24'34.800' N	81'47.225' W
K-40	24'34.750' N	81°47.200' W
K-42	24'34.783' N	81'47.200' W
L-41	24'34.767' N	81'47.175' W
L-43	24'34,800' N	81'47.175' W
M-40	24'34.750' N	81°47.150' W
M-42	24'34.783' N	81°47.150° W
N-41	24'34.767' N	81°47.125' W
N-43	24'34.800' N	81'47.125' W
0-40	24°34.750° N	81'47.100' W
0-42	24'34.783' N	81°47.100' W
P-41	24'34.767' N	81'47.075' W
P-43	24'34.800' N	81'47.075' W
Q-40	24'34.750' N	81°47.050' W
Q-42	24'34.783' N	81'47.050' W
R-41	24'34.767' N	81'47.025' W
R-43	24'34.800' N	81°47.025' W
S-40	24'34.750' N	81'47.000' W
S-42	24'34.783' N	81'47.000' W
T-41	24'34.767' N	81°46.975' W
T-43	24'34.800' N	81'46.975' W

BOT No. 440346985 Exhibit A Page 7 of 8 Pages

#### RECEIVED

AUG 2 6 2011

D.E.P. Marathon

Sheet 7 of 8 City of Key West Bay of Florida (Mooring Field) Dwn No.: Specific Purpose Survey 11 - 150Submerged Land Lease Ref. Flood panel No. Scale: 1"=500" Dwn. By: F.H.H. File Flood Elev. Flood Zone: Date: 4/06/11 ISLAND SURVEYING INC. **REVISIONS** AND/OR ADDITIONS **SURVEYORS ENGINEERS PLANNERS** 8/23/11: Revise Lease Area (305) 293-0466 Fax. (305) 293-0237 fhildeb1**©**bellsouth.net L.B. No. 7700 3152 Northside Drive Suite 201 Key West, Fl. 33040 f/datafred/dwg//cityK.W./MOORING1

LEGAL DESCRIPTION: SUBMERGERED LAND LEASE Prepared by undersigned:

A parcel of submerged land in the Bay of Florida located in Township 67 South, Range 25 East, Monroe County Florida and being more particularly described as follows: Commence at a Aluminium Monument (FK-2) located on Fleming Key, having for it coordinates N 90511.05, E 392054.40 (NAD-83, Florida East Zone); thence S 85°24'11" E for a distance of 1361.78 feet to the Northwest corner of a mooring field, having a coordinate of N 90,401.91, and E 393411.79 and also being the Point of Beginning of the following parcel; thence East for a distance of 2730.09 feet; thence S 31°14'37" W for a distance of 2734.00 feet; thence S 14°20'00" W for a distance of 2439.31 feet; thence N 08°34'00" W for a distance of 4753.91 feet to the Point of Beginning. Containing 5,446,969.93 square feet, or 125.0452 acres, more or less.

SURVEYOR'S NOTES:

⊕ = Found Alumin. Disc. in Concrete

Elevations based on N.V.A.D. 1988 Bench Mark No.:FK-2, Elev. 3.22

fd. = Found

m. = Measured

M.H.W.= Mean High Water

Sec. = Section

Twp. = Township

Rge. = Ronge

N.T.S.= Not to Scale

Mean High Water Elevation -0.25 Mean Low Water Elevation -1.60

This is a field survey

Field Work performed on: 3/22/11

— -8.0 — Contour line showing the depth of water at Mean Low Water

P.O.C. = Point of Commence P.O.B. = Point of Beginning

The length of the boundary of the mooring field is 12,507.00 l.f. The entire land Lease lies in the Bay of Florida. No part of the lease abuts upland

CERTIFICATION made to: The Board of Trustees of the Internal Improvement Trust Fund of the State of Florida.

**CERTIFICATION:** 

I HEREBY CERTIFY that the attached Specific Purpose Survey, Submerged Land Lease is true and correct to the best of my knowledge and belief; that it meets the minimum technical standards adopted by the Florida Board of Land Surveyors, Chapter 61G17-6, Florida Statute Section 472.027, and the American Land Title Association, and that there are no visible encroachments unless shown hereon.

BOT No. 440346985

RECEIVED

FREDERICK H. HILDEBRANDT

Professional Land Surveyor & Mapper No. 2749

Professional Engineer No. 36810

Page 8 of 8 Pages

Exhibit A

AUG 2 6 2011

D.E.P. Marathon

State of Florida

NOT VALID UNLESS EMBOSSED WITH RAISED SEAL & SIGNATURE

City of Key West Sheet 8 of 8 Bay of Florida (Mooring Field) Specific Purpose Survey Dwn No.: 11 - 150Submerged Land Lease Ref. Flood panel No. Scale: 1"=500' Dwn. By: F.H.H. File Flood Zone: Flood Elev. Date: 4/06/11 ISLAND SURVEYING INC. REVISIONS AND/OR ADDITIONS **ENGINEERS SURVEYORS PLANNERS** 8/23/11: Revise Lease Area (305) 293-0466 Fox. (305) 293-0237 fhildeb1@bellsouth.net 3152 Northside Drive Suite 201 Key West, Fl. 33040 L.B. No. 7700 f/datafred/dwg//cityK.W./MOORING1