
# CITY OF KEY WEST TREE COMMISSION HERITAGE TREE NOMINATION FORM

California de la califo	
MAR 2 7 2020	
Dur P	
Date:	3 25 20
TREE LOCATION:	2213 Fogarty Ave.
PRIVATE OR PUBLIC PROPERTY: _	Private
REE NAME/SPECIES:	Palm - unknown
NOMINATOR NAME: _	Dianne DiBlasi
ADDRESS:	2213 Fogarty Ave.
CITY, STATE, ZIP:	Key West FL 33040
E-MAIL ADDRESS:	diannediblasi@ yzhoo.com
PHONE: _	646-650-8334
Tree is connec	e specimen, size and/or age ted to a historical event/building, or individual cated/planted as a memorial
Attach supporting doc	umentation including photos, newspaper articles, or any additional text
or letters. Sketch a location of the	ne tree below:
50	Two arborists told me
	7) that this is a rare
(1)	palm, possibly of
	Parity Passing My
Backya	dide Cuban origin, My
	home was built
reighbor	in 1943 and They
	in 1943 and they quess the tree is
	Jame age - 77+i
	+ric arti



## City of Key West Heritage Tree Program Property Owner's Agreement

I, Dianne Dibos (printed name), as a voluntary participant in the City of Key West Heritage Tree Program do hereby give the City of Key West (the "City") permission to display on the City's internet website the following information regarding the Heritage tree(s) on my property: species name, size measurements, and county where the tree(s) is/are located.
I acknowledge that the City will retain the following information in order to revisit the tree(s) and update their records in the future: my contact information, including name, mailing address, phone number, and email address; a map or directions to the tree location; and the latitude and longitude where each tree is located. The display of my information on the website shall be subject to my wishes indicated below. The City will prominently display verbiage on the website instructing interested parties who wish to visit my champion tree(s) to request permission from me either by phone or in writing before attempting to do so.
I acknowledge that all information provided to the City, including, but not limited to, the location of the Heritage tree and my contact information, is a public record subject to disclosure in accordance with chapter 119, Florida Statutes, regardless of whether the information is displayed on the internet website.
In consideration of the above, I agree to hold the City, its employees, and agents harmless from any and all claims, liabilities, causes of action or damages whatsoever, including all costs and attorney's fees, arising from the display of the information and photographs agreed to herein on the City's internet website.
I do do not (check one) give the City permission to display my contact information, including address, telephone number and email address, on the website, as well as a map or directions to the tree location, and the latitude and longitude where each tree is located.
I do do not (check one) give the City permission to display one or more photographs of my tree(s) on the website.
I do NA do not (check one), as parent or legal guardian of the minor(s) shown in any above referenced photos, approve the above release and waive any rights in the premises.
Property Owner's Signature: 12/120
Tree ID#: Species: Copernicia Palm Location: 2213 Fogarty A



2213 (Fogarty Ave



#### Disclaimer

The Monroe County Property Appraiser's office maintains data on property within the County solely for the purpose of fulfilling its responsibility to secure a just valuation for ad valorem tax purposes of all property within the County. The Monroe County Property Appraiser's office cannot guarantee its accuracy for any other purpose. Likewise, data provided regarding one tax year may not be applicable in prior or subsequent years. By requesting such data, you hereby understand and agree that the data is intended for ad valorem tax purposes only and should not be relied on for any other purpose.

By continuing into this site you assert that you have read and agree to the above statement.

#### Summary

Parcel ID 00050010-000000 Account# 1050628 Property ID 1050628 Millage Group 10KW

Location

Address

2213 FOGARTY Ave, KEY WEST

KW KW REALTY COS FIRST SUB PB1-43 LOT 4 SQR 40 TR 21 OR94-472/73 OR376-Legal 878/880 OR855-2495 CASE80-236-CP-12 OR915-2241/42 OR1093-1763/64 Description OR1376-713/715R/S (U/R DC ON FILE-GLEASON H B) OR2299-717/18 OR2742-1684/86 OR3011-0732

(Note: Not to be used on legal documents.)

Neighborhood 6183

SINGLE FAMILY RESID (0100) Property Class Subdivision Key West Realty Co's First Sub

Sec/Twp/Rng 05/68/25 Affordable No

Housing



#### Owner

DIBLASI PAUL J	DIBLASI DIANNE C
2213 Fogarty Ave	2213 Fogarty Ave
Key West FL 33040	Key West FL 33040

#### Valuation

		2020	2019	2018	2017
+ M	farket Improvement Value	\$175,030	\$165,818	\$169,503	\$151,761
+ M	farket Misc Value	\$34,924	\$26,579	\$26,833	\$27,221
+ M	flarket Land Value	\$295,000	\$290,000	\$250,000	\$232,500
= Ju	ust Market Value	\$504,954	\$482,397	\$446,336	\$411,482
= To	otal Assessed Value	\$504,954	\$482,397	\$446,336	\$411,482
- Sc	chool Exempt Value	\$0	\$0	\$0	\$0
= Sc	chool Taxable Value	\$504,954	\$482,397	\$446,336	\$411,482

#### Land

Land Use	Number of Units	Unit Type	Frontage	Depth
RESIDENTIAL DRY (010D)	5,000.00	Square Foot	50	100

#### Buildings

F

Building ID	4030	Exterior Walls	HARDIE BD
Style	GROUND LEVEL	Year Built	1943
<b>Building Type</b>	S.F.R R1/R1	EffectiveYearBuilt	2013
Gross Sq Ft	1556	Foundation	CONCRETE
Finished Sq Ft	1154	Roof Type	GABLE/HIP
Stories	1 Floor	Roof Coverage	METAL
Condition	AVERAGE	Flooring Type	CONC S/B GRND
Perimeter	152	Heating Type	FCD/AIR DUCTED with 0% NONE
Functional Obs	0	Bedrooms	2
Economic Obs	0	Full Bathrooms	2
Depreciation %	6	Half Bathrooms	0
Interior Walls	WD PANL/CUSTOM	Grade	450

Code	Description	Sketch Area	Finished Area	Perimeter
FLA	FLOOR LIV AREA	1,154	1,154	0
OPF	OP PRCH FIN LL	402	0	0
TOTAL		1.556	1.154	0

Number of Fire PI



## THE CITY OF KEY WEST TREE COMMISSION Heritage Tree Program Information Sheet

Date:/	1-13-20			
Address:	2213 FOO	jarty Ave		
Number of Trees:	(1)			
Common Name of tre	Bail	ey Fan Palm-	Copernicia	
Scientific Name of Tre		ia baileya		
Circumference (inches	measured 4.5 ft from gro		NA Height (f	t): Approx. 25 f
Canopy Spread (ft):	NA	GPS:	24. 33:35 N	- April 20 1
			81. 46:43 W	
Approximate Age:	+75 yrs	019 3		
Status of Species (National	re/Indigenous/Caribbean/I		ve to Cubs	
Noteworthy Facts or Fe	atures: Conermi	cia robus	are speciman pal	and the same
planted in	andson il	paems	speciman pau	ius men
Printed III	carrascuping. Vi	majestic	solid palm spu	L'es. This
peaman	appears to be	Strong and	healthy.	
			,	
ocation Map:				
•	الوادي وال	,		
		, , , , , , , , , , , , , , , , , , ,		
	<b>'</b>			
	6			
		2213		
	1			
-		,	Fogarty	
			1 DOLON . /	

Palm location

2218 Fogarty Ave

Google Farth

Google Earth aerial view of property and palm location.

Location of palm-Google Street view.





Photo of Palm tree.


## Scientific Name: Copernicia baileyana (ko-pur-NIS-ee-a bay-lee-YAHN-a)

Common Name(s): Bailey copernicia, yarey, yarey hembra, yareyon, Bailey's palm, Bailey fan palm

Classification: Coryphoideae - Corypheae

Height: 40' (12.2 m) Growth Rate: Slow Origin: Cuba

USDA Hardiness Zone: 10B-11; hardy to 30° F (-1.1° C)



### **Horticultural Characteristics**

Salt Tolerance: Low Drought Tolerance: High

Soil Requirements: Widely adaptable

Light Requirements: High Nutritional Requirements: Low

Uses: Specimen tree

Propagation: Seeds, germinating in one to three

months; remote germination
Human Hazards: Spiny
Pest Problems: None reported
Disease Problems: None reported

## **Morphology (Identifying Characteristics)**

Habit: Solitary, bearing 50 or more leaves

**Trunk or Stem:** Smooth, gray, massive to 5' (1.5 m) wide, leaf scars inconspicuous; broad leaf bases per-

sisting on upper portions

**Leaf:** Costapalmate, induplicate, divided about 1/3 into over a hundred stiff segments that split at their tips

Foliage Color: Green

Leaf Size: 5' (1.5 m) diameter, segments 2" (5 cm)

wide

Petiole: 4-5' (1.2-1.5 m) long, broad, armed with

coarse teeth


Crownshaft: None

**Inflorescence:** 5-7' (1.5-2.1 m) long, much-branched, produced from among and extending past the leaves

Gender: Bisexual flowers Flower Color: Cream

Fruit Size: 3/4" (1.9 cm) diameter

Fruit Color: Dark brown



orld's most economically imporrop thoughout the tropics. Coir,