TREE COMMISSION TREE REMOVAL REPORT CITY of KEY WEST

PROPERTY: 1424/ 1428 White St

APPLICATION NUMBER: T2025-0051

REQUEST: Property owner is seeking removal of (1) Sapodilla Tree (Manilkara zapota).

APPLICATION SUMMARY: An application was submitted to remove one Royal Poinciana tree. The application stated that tree is diseased.

TREE ASSESSMENT and PHOTOS:




A photo of the tree overall




2 photos of the tree's canopy and its proximity to the houses





A photo of the tree's proximity to 1424 White and a photo of the tree's proximity to 1428 White





2 photos of a large branch nearly touching the roof of 1428 White st





A photo of the trunk of the tree

Diameter: 25.8"

Condition: 80% (the tree's health is great, it shows no sign of decay or damage, and it appears to have been properly maintained with cuts that have healed properly)

Location: 30% (growing within a fence line between 2 properties that are very close together and the tree is right up against both homes, the canopy is huge and the properties are on White St, but there are large palms between the sapodilla and White St blocking some of the view of the canopy) Species: 100% (on City of KW protected tree list)

Tree Value: 70%

Required Mitigation: 18.1 caliper inches

RECOMMENDATION: This sapodilla is a great, healthy tree in the wrong location. I can see where there will be potential structural damage to both properties during a storm with the tree swaying and hitting them. It would be a safety concern should the tree remain.

PREPARED BY:

Mckenzie Fraley

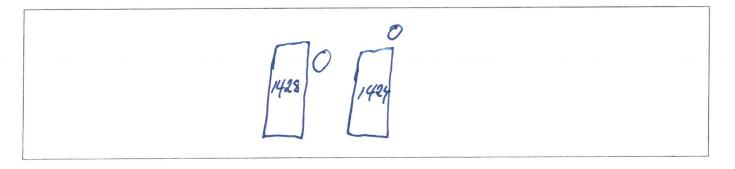
Mckenzie Fraley Urban Forestry Manager City of Key West

Application

		J2025-0050 3 0051
Strey wes	Tree Permit Applica	MAR 1 2 2020 BT: 26
Please Clearly Print All Informa	ation unless indicated otherwis	e. Date:
() Transplant () Heavy Maintenance Trim		<pre>/Explain below y() Other/Explain below ning/Thinning() Crown Reduction</pre>
Property Owner Name Property Owner email Address Property Owner Mailing Address Property Owner Phone Number Property Owner Signature		
*Representative Name Representative email Address Representative Mailing Address	Freeman Keystreeman 10 Kooscalt St	e omail - BPK
*NOTE: A Tree Representation Authorization representing the owner at a Tree Commission r		
		1 1

As of August 1, 2022, application fees are required. See back of application for fee amounts.

Sketch location of tree (aerial view) including cross/corner street. Please identify tree(s) on the property regarding this application with colored tape or ribbon.





Tree Representation Authorization

Attendance at the Tree Commission meeting on the date when your request will be discussed is necessary in order to expedite the resolution of your application. This Tree Representation Authorization form must accompany the application if the property owner is unable to attend or will have someone else pick up the Tree Permit once issued.

Please Clearly Print All Information unless indicated otherwise.

Please cleany Print All Informa	tion unless malcated otherwise.	
Date	2-28-2025	
Tree Address	1428 Whitest KEYWest FL 3.3040	
Property Owner Name	Property Owner Name ROCKY JoiNer	
Property Owner Mailing Address		
Property Owner Mailing City,		
State, Zip	TCXAS 78739	
Property Owner Phone Number		
Property Owner email Address	ROCKYAJI@ADI.Com	
Property Owner Signature	er.	
Representative Name	Treeman - Sean Creedon	
Representative Mailing Address	PO Box 430204	
Representative Mailing City,		
State, Zip	BigPine Key, Florida 33043	
Representative Phone Number	305-900-8448	
Representative email Address	Keystneeman@gmail.com	
Rocky Joiner	hereby authorize the above listed agent(s) to represent me in the	
matter of obtaining a Tree Permit from	n the City of Key West for my property at the tree address above listed. listed above is there is any questions or need access to my property.	
You may contact me at the telephone	isted above is there is any questions of need decess to my property.	
Property Owner Signature		
	ledged before me on this 28 th day FEDYNOVY	
B) (Print name of Affiant) LCCKY	Wer who is personally known to me or has produced	
And Departe	as identification and who did take an oath.	
Notary Public	Dulat	
Sign name:		
Print name:	UEVAN DEFAC	
My Commission expires: Stip. 23	2029 Notary Public-State of LV/AS (Seal)	
System	SUEVAN DEPAZ	
	My Notary ID # 135099792	
	Expires September 23, 2028	
	Constant Con	

Sent from my iPhone

Monroe County, FL

PROPERTY RECORD CARD

Disclaimer

The Monroe County Property Appraiser's office maintains data on property within the County solely for the purpose of fulfilling its responsibility to secure a just valuation for ad valorem tax purposes of all property within the County. The Monroe County Property Appraiser's office cannot guarantee its accuracy for any other purpose. Likewise, data provided regarding one tax year may not be applicable in prior or subsequent years. By requesting such data, you hereby understand and agree that the data is intended for ad valorem tax purposes only and should not be relied on for any other purpose.

By continuing into this site you assert that you have read and agree to the above statement.

Summary

Parcel ID Account# Property ID Millage Group Location	00038680-000000 1039420 1039420 10KW 1428 WHITE St, KEY WEST
Address	
Legal	KW WEBB REALTY CO SUB PB1-42 LOT 2 SQR 3 TR 18 G68-2
Description	OR1177-115/18 OR1178-334/35 OR1331-869/70 OR1337-
	1974/75 OR1643-795/97 OR1912-731/33 OR2661-1793
	OR2661-1796/98 OR2723-2427/28 OR3131-2443
	(Note: Not to be used on legal documents.)
Neighborhood	6131
Property	SINGLE FAMILY RESID (0100)
Class	
Subdivision	The Webb Realty Co
Sec/Twp/Rng	05/68/25
Affordable Housing	No



1039420 1428 WHITE ST 09/14/22

Owner

KATROCK TRUST 6/21/2021 C/O JOINER ROCKY A & KATHERINE E TRUSTEES 1428 White St Key West FL 33040

Valuation

		2024 Certified Values	2023 Certified Values
+	Market Improvement Value	\$824,349	\$794,949
+	Market Misc Value	\$30,583	\$31,600
+	Market Land Value	\$831,424	\$867,573
	Just Market Value	\$1,686,356	\$1,694,122
5-75.5797578 2	Total Assessed Value	\$1,377,024	\$1,251,840
95769400MB	School Exempt Value	\$0	\$0
antonenterinen E	School Taxable Value	\$1,686,356	\$1,694,122



Tree Representation Authorization

Attendance at the Tree Commission meeting on the date when your request will be discussed is necessary in order to expedite the resolution of your application. This Tree Representation Authorization form must accompany the application if the property owner is unable to attend or will have someone else pick up the Tree Permit once issued.

Date Tree Addres Property Owner Name			
Bronorty Owner Nam	S 1424 WHITE ST KW FL		
Property owner ivalin	RORY DCONNOR		
Property Owner Mailing Address			
Property Owner Mailing City			
State, Zip	KEY WEST FL 33040		
Property Owner Phone Number			
Property Owner email Address	FURYADCONSOR @ CMALL. COM		
Property Owner Signature	Rokf ADCKINGV		
Representative Name			
Representative Mailing Address			
Representative Mailing City			
State, Zip	we wanted and a second and a second and a second and a second a s		
	Representative Phone Number <u>305-900-8448</u>		
Representative email Address	Keystneeman@gmail.com		
, RORT A DCONHOR	hereby authorize the above listed agent(s) to represent me in the		
matter of obtaining a Tree Permit from the City of Key West for my property at the tree address above listed.			
You may contact me at the telephon	e listed above is there is any questions or need access to my property.		
Property Owner Signature	Loly AGCANNANT		
The forgoing instrument was ackno	wledged before me on this 28th day Fabruary 2025		
By (Print name of Affiant) KUNG K	r. Common who is personally known to me or has produced		
	as identification and who did take an oath.		
	Kinne		
- them	Tey Siena Gareia		
6. 1021	220 Elaish		
My Commission expires: 01/07/0020 Notary Public-State of +10+040 (Seal)			
WIY COMMINSSION EXPIRES.	granananananananan		
annaa	MAAAAAAAA		
and the second s	ANILEY SIERRA GARCIA		
	ANILEY SIERRA GARCIA IY COMMISSION # HH469858 XPIRES: January 07, 2028		
By (Print name of Affiant) KUNG K TCK Notary Public Sign name: Print name: 107	A Comment who is personally known to me or has produced as identification and who did take an oath. They Sierral Gareia		

PROPERTY RECORD CARD

Disclaimer

The Monroe County Property Appraiser's office maintains data on property within the County solely for the purpose of fulfilling its responsibility to secure a just valuation for ad valorem tax purposes of all property within the County. The Monroe County Property Appraiser's office cannot guarantee its accuracy for any other purpose. Likewise, data provided regarding one tax year may not be applicable in prior or subsequent years. By requesting such data, you hereby understand and agree that the data is intended for ad valorem tax purposes only and should not be relied on for any other purpose.

By continuing into this site you assert that you have read and agree to the above statement.

Summary

Parcel ID Account# Property ID Millage Group	00038670-000000 1039411 1039411 10KW
Location Address	1424 WHITE St, KEY WEST
Legal Description	KW WEBB REALTY CO SUB PB1-42 LOT 1 SQR 3 TR 18 H2-47 H2-500 PROB12-160(CONSTANTINO DIAZ) OR751-1144D/C OR756-1818/19PET OR1281-1266D/C OR1326-2160/61P/R OR1372- 832/33 OR1387-1997 OR1440-2378 OR1442-1843 OR1800-1686/90ADM OR1800-1691/92ORD OR1805-447 OR1805-448 OR1805-449 OR1831- 342/43 OR1985-1636/37AFF OR2631-460/61 OR3020-0683 OR3205-1310 (Note: Not to be used on legal documents.)
Neighborhood Property Class	6131 SINGLE FAMILY RESID (0100)
Subdivision Sec/Twp/Rng Affordable Housing	The Webb Realty Co 05/68/25 No



Owner

OCONNOR RORY A 1424 White St Key West FL 33040

MUHM HELEN CLAIRE 1424 White St Key West FL 33040