STAFF REPORT

DATE: December 21, 2021

RE: 725 Francis Street (permit application # T2021-0403)

FROM: Karen DeMaria, City of Key West Urban Forestry Manager

An application was received requesting the removal of (5) Mahogany, (1) Japanese Fern, and (1) Bottlebrush tree. A site inspection was done and documented the following:



Google Earth photo dated February 2018

Aerial photo showing location of trees on property.

Tree Species: Mahogany (Swietenia mahagoni)

Mahogany tree to remain.

Tree #1:



Photo showing trunks of Tree #1-2 trunks growing from one rootball, view 1.




Photo showing trunks of tree #1, view 2. Note one trunk growing against accessory structure.




Photo showing trunks and canopy of Tree #1.




Photo showing base/rootball of tree #1

Diameter: 18.4" total (2 trunks, 1 rootball)

Location: 40% (growing along side property line with other mahogany trees. One trunk impacting accessory structure-growing into roof eve.)


Species: 100% (on protected tree list)

Condition: 60% (fair-elongated trunk/canopy structure.)

Total Average Value = 66%

Value x Diameter = 12.1 replacement caliper inches

Trees #2, #3, #4 and #5 (Location)





Two photos showing location and canopy of tree #2, 3, 4, & 5.



Tree #2
Diameter: 7"

Mahogany tree

Location: 60% (tree growing along side property line with other mahogany trees.)

Species: 100% (on protected tree list)

Condition: 60% (fair) Total Average Value

= 73%

Value x Diameter = 5.1 replacement caliper inches



Tree #3

Diameter: 7.3"

Location: 60% (tree growing along side property line with other mahogany trees.)

Species: 100% (on protected tree list)

Condition: 60% (fair)

Total Average Value = 73%

Value x Diameter = 5.3 replacement caliper inches

Tree #4 and #5





Photo showing base and trunks of tree $\#4\ \&\ \#5$.



Trunks and canopy of tree #4 & #5.

Mahogany tree to remain.



Tree #4

Diameter: 4.1"

Location: 60% (tree growing along side property line with other mahogany

trees.)

Species: 100% (on protected tree list)

Condition: 40% (poor, root system with girdling roots and poor structure,

trunks crossed.)

Total Average Value = 66%

Value x Diameter = 2.7 replacement caliper inches

Tree #5

Diameter: 4.4"

Location: 60% (tree growing along side property line with other mahogany

trees.)

Species: 100% (on protected tree list)

Condition: 40% (poor, root system with girdling roots and poor structure,

trunks crossed.)

Total Average Value = 66%

Value x Diameter = 2.9 replacement caliper inches

Tree Species: Japanese Fern (Felicium decipiens)




Photo showing location of and whole tree.




Photo showing base and trunk of tree.




Photo showing trunks and canopy branches of tree .




Diameter: 16.5" Location: 60% (growing along side property line in small planter next to pool.)

Species: 50% (not on protected or not protected tree list)

Condition: 60% (fair)

Total Average Value = 56% Value x Diameter = 9.2 replacement caliper inches

Tree Species: Bottlebrush (Calistemon sp.)



Google Street view photo dated July 2018



Photo showing base and trunks of tree.



Photo of tree canopy, view 1.



Photo of base of tree.



Photo showing one trunk with termite mud and bark damage.



Close up photo of termite mud.



Close up photo showing another area of trunk with termite mud.



Photo of termite mud area showing location on tree.



Photo showing two main trunks. There is included bark where the trunks merge.




Photo of tree canopy, view 2.



Photo of tree canopy, view 3.

Diameter: 20.3" (two trunks)

Location: 80% (front yard tree-very visible.)

Species: 50% (not on protected or not protected tree list)

Condition: 30% (poor)

Total Average Value = 53%

Value x Diameter = 10.7 replacement caliper inches

Total replacement value if all trees approved for removal: 48"

Application



remaral TZ021 - 0403 TZOZI - 0404 July the or neighbors

Please Clearly Print All Inform	nation unless indicated otherwise. Date: 12-10-2021
Tree Address	
Cross/Corner Street	5 petronast.
List Tree Name(s) and Quantity	7 male and 12 miles 1 miles
Species Type(s) check all that apply	B Mahogony trees Bottlebush, I Japones Fan Remare () Palm () Flowering () Fruit & Shade () Unsure Gunto Llubo
Reason(s) for Application:	heavituin
(X) Remove	rially letter
() Transplant	
(x) Heavy Maintenance Trim	M Branch Removal () Crown Cleaning/Thinning () Crown Reduction
Additional Information	The large inchaging his grown into the consoit I smiller m
Additional Information and	make 100 many managons in a small space. The Rottleblux
Explanation	13 in a dealine, the Jupaine Fentile 15 in a bad locati
-	The Gunto these needs I large I'ms remised our t
Property Owner Name	huse.
Property Owner email Address	Pavid Co Kval
Property Owner Mailing Address	mupod 49 g) Granlocom
Property Owner Phone Number	Big Pine Kay Pt 33043
Property Owner Signature	716-948-4695
- Specify Owner Signature	
Representative Name	Kennth Kling
Representative email Address	
Representative Mailing Address	1602 Loved St.
Representative Phone Number	305-296-8101
NOTE: A Tree Representation Authori	zation form must accompany this application if someone other than the
owner will be representing the owner	at a Tree Commission meeting or picking up an issued Tree Permit Tree
Representation Authorization form att	tached ()
Sketch location of tree in this area inc Please identify tree(s) with colored ta	ppe TF T T T T T T T T T T T T T T T T T T
	-X- Ispace Feels 10 1,2 = 4,4" W
5	D1:1" = 4:1" 84
-> 7	To Compatible Petrovatt. In 1 11 = 72' V
3 motogon / 172	SI From set
(See)	(1.3") (21.10 =7" W
	RHA LENGY BINNEY
If this process requires blocking of	Bottlebuch Frances St. 20 House
	City right-of-way, a separate ROW Permit is required. Please contact



Tree Representation Authorization

Attendance at the Tree Commission meeting on the date when your request will be discussed is necessary in order to expedite the resolution of your application. This Tree Representation Authorization form must accompany the application if the property owner is unable to attend or will have someone else pick up the Tree Permit once issued.

Please Clearly Print All Information unless indicated otherwise.

Date	12-6-2021
Tree Address	725 FRANCES
Property Owner Name	DAVID C KRAZ
Property Owner Mailing Address	3944 MARY RD
Property Owner Mailing City,	7,00
State, Zip	BIG PINE KEY FA 33043
Property Owner Phone Number	716 998 4695
Property Owner email Address	mepool 49 e Gyail con
Property Owner Signature	Cechil Con
Representative Name	KENNETH KIDL
Representative Mailing Address	1602 LAIRD ST
Representative Mailing City,	1002 miller Si
State, Zip	KEYWEST FL 33040
Representative Phone Number	365-296-8101
Representative email Address	
matter of obtaining a Tree Permit from	hereby authorize the above listed agent(s) to represent me in the name that the City of Key West for my property at the tree address above listed.
You may contact me at the telephone	listed above is there is any questions or need access to my property.
	and a state of the discrete access to my property.
Property Owner Signature	and my
The forgoing instrument was acknow	dodgod before me as this
By (Print name of Affiant) David C	ledged before me on this day Kral who is personally known to me or has produced
Drivers lianse	as identification and who did take an oath.
Notary Public Sign name:	O O
Print name: Alexan	orly Oldhac ac
	ndra Johnson
My Commission expires: 2.17.25	Notary Public-State of Florida (Seal)

