

Historic Architectural Review Commission Staff Report for Item 10

To: Chairman Bryan Green and Historic Architectural Review Commission

Members

From: Kathleen McDonald, MHP

Historic Preservation Planner II

Meeting Date: February 22, 2022

Applicant: Reynolds Engineering

Address: #6 Fletchers Lane

Description of Work:

Partial demolition of rear historic sawtooth roof.

Site Facts:

The property under review contains a historic two-story frame vernacular structure and several historic and non-historic additions. The structure is listed on our survey as contributing, with a year built circa 1923, although it appears on the 1912 Sanborn map. There are two existing historic sawtooth additions on the rear, which can be seen on all of the Sanborn maps, as well as a non-historic shed roof addition on the rear, and a non-historic addition on the East side of the main house.

This project received an administrative variance from the Planning Department in January 2022 because the rear addition that is proposed to be raised in height currently sits in the rear setback.

Ordinances Cited on Review:

- Section 102-217 (3), demolition for non-historic or non-contributing structures of the Land Development Regulations.
- Section 102-217 (4), demolition for historic or contributing structures of the Land Development Regulations.
- Section 102-218, Criteria for demolitions.

Staff Analysis:

The Certificate of Appropriateness under review proposes the demolition of the roof forms of a rear historic sawtooth addition and a non-historic shed roof addition. The proposed demolitions would allow for a new gable roof over both rear additions. Plans for the new roof are under review as part of this application.

The historic rear sawtooth addition that will be affected by this proposal for demolition was present on the site as far back as 1912, which is evidenced by the Sanborn maps. The non-historic rear shed roof addition that will be affected by this proposal for demolition was built sometime after 1962. Staff created the below overlays of the 1912 and 1962 Sanborn maps (in orange) and a current aerial image of the property:





1912 Sanborn Overlay

1962 Sanborn Overlay

It is staff's opinion that the request for the demolition of the roof form of the historic rear sawtooth addition shall be based on the demolition criteria of Chapter 102 Section 218(a) of the LDR's. The criteria state the following;

- a) The historic architectural review commission shall issue a certificate of appropriateness for an application for demolition:
 - (1) If the subject of the application is a contributing or historic building or structure, then it should not be demolished unless its condition is irrevocably compromised by extreme deterioration or it does not meet any of the criteria of section 102-125(1) through (9).

The historic rear sawtooth addition does meet some of the criteria in section 102-125;

The following is the criteria of section 102-125:

(1) Embodies no distinctive characteristics of a type, period, or method of construction of aesthetic or historic significance in the city and is not a significant and distinguishable building entity whose components may lack individual distinction;

Staff finds that the roof form of the historic sawtooth that is proposed for demolition embodies distinctive characteristics of aesthetic or historic significance. Sawtooth additions are very common building forms in the Key West Historic District, and they have been utilized in construction and development throughout the city's history.

(2) Is not specifically associated with events that have made a significant contribution to local, state, or national history;

Staff has not found that the historic roof form proposed for demolition is associated with any significant events that have contributed to local, state, or national history.

(3) Has no significant character, interest, or value as part of the development, heritage, or cultural characteristics of the city, state or nation, and is not associated with the life of a person significant in the past;

As previously stated, the historic roof form proposed for demolition is an example of a sawtooth roof, which is a building form that has been utilized in construction and development throughout the city's history. Multiple, side-gabled roof forms, like what exists at the rear of 6 Fletchers Lane, are what characterizes a sawtooth. Staff has not found this site to be associated with the life of a person significant in the past.

(4) Is not the site of a historic event with a significant effect upon society;

Staff has not found this site to be associated with any historic events that have had a significant effect upon society.

(5) Does not exemplify the cultural, political, economic, social, or historic heritage of the city;

The historic roof form proposed for demolition is not an example of cultural, political, economic, social, or historic heritage of the city.

(6) Does not portray the environment in an era of history characterized by a distinctive architectural style;

The sawtooth roof would not be considered to be characteristic of a distinctive architectural style, per se, but it is a distinctive architectural form found throughout the Key West Historic District.

(7) If a part of or related to a square, park, or other distinctive area, nevertheless should not be developed or preserved according to a plan based on the area's historic, cultural, natural, or architectural motif;

The historic roof form proposed for demolition is not part of a square, park or other distinctive area.

(8) Does not have a unique location or singular physical characteristic which represents an established and familiar visual feature of its neighborhood or of the city, and does not exemplify the best remaining architectural type in a neighborhood; and

The historic sawtooth roof proposed for demolition does not have a unique location or singular physical characteristic, and it does not exemplify the best remaining architectural type in the neighborhood.

(9) Has not yielded, and is not likely to yield, information important in history.

The historic roof form is not likely to yield important historical information.

It is staff's opinion that the request for the demolition of the roof form of the non-historic rear shed roof addition shall be based on the demolition criteria of Chapter 102 Section 218(b) of the LDR's. The criteria state the following;

- b) The historic architectural review commission shall not issue a certificate of appropriateness that would result in:
 - (1) Removing buildings or structures that are important in defining the overall historic character of a district or neighborhood so that the character is diminished;
 - It is staff's opinion that the removal of the roof of the non-historic shed roof addition will not have a negative effect on the character of the surrounding neighborhood.
 - (2) Removing historic buildings or structures and thus destroying the historic relationship between buildings or structures and open space;

The shed roof addition is non-historic.

- (3) Removing an historic building or structure in a complex; or removing a building façade; or removing a significant later addition that is important in defining the historic character of a site or the surrounding district or neighborhood;
 - The shed roof addition under review has not acquired historic significance that is important to the site or surrounding district.
- (4) Removing buildings or structures that would otherwise qualify as contributing, as set forth in section 102-62(3).

It is staff's opinion that the shed roof addition in question will not qualify as a contributing element to the site or to the historic district in the near future.

It is staff's opinion that the Commission can review the request for demolition. If approved, this will be the first of two required readings for demolition, due to the historic nature of the sawtooth addition.

APPLICATION

HARC MAJOR PROJECTS CERTIFICATE OF APPROPRIATENESS

\$441 NON-REFUNDABLE BASE APPLICATION FEE - OTHER FEES MAY BE APPLICABLE Rev 09/27/2021 ET



HARC COA#	REVISION#	INITIAL & DATE
FLOOD ZONE	ZONING DISTRICT	BLDG PERMIT#
AE9	HMDR	

A PRE-APPLICATION MEETING WITH HARC STAFF IS REQUIRED PRIOR TO SUBMITTAL

APPLICATIONS MUST BE SUBMITTED IN PERSON WITH HARD COPIES BY 3PM ON THE SCHEDULED DEADLINE PLEASE SEND AN ELECTRONIC COPY OF ALL DOCUMENTS CITY_HARC@CITYOFKEYWEST-FL.GOV

ACCESSORY STRUCTURE(S): N/A			
PAVERS: N/A		FENCES: N/A	
DECKS: N/A		PAINTING:	
SITE (INCLUDING GRADIN	IG, FILL, TREES, ETC):	POOLS (INCLUDING EQUIPMENT):	
ACCESSORY EQUIPMENT	(GAS, A/C, VENTS, ETC):	OTHER:	
OFFICIAL USE ONLY:	HARC COM	MISSION REVIEW	EXPIRES ON:
OFFICIAL USE ONLY: MEETING DATE:	600A 100A400 U. S. 100A	MISSION REVIEW DEFERRED FOR FUTURE CONSIDERATION	EXPIRES ON:
activities provide proposition of the second provided and an experience of the	APPROVED NOT APPROVED [Control and Control and Control and Control and Control and Control	
MEETING DATE:	APPROVED NOT APPROVED APPROVED NOT APPROVED	DEFERRED FOR FUTURE CONSIDERATION	INITIAL:
MEETING DATE:	APPROVED NOT APPROVED APPROVED NOT APPROVED	DEFERRED FOR FUTURE CONSIDERATION DEFERRED FOR FUTURE CONSIDERATION	INITIAL:
MEETING DATE: MEETING DATE: MEETING DATE:	APPROVED NOT APPROVED APPROVED NOT APPROVED	DEFERRED FOR FUTURE CONSIDERATION DEFERRED FOR FUTURE CONSIDERATION	INITIAL:
MEETING DATE: MEETING DATE: MEETING DATE:	APPROVED NOT APPROVED APPROVED NOT APPROVED	DEFERRED FOR FUTURE CONSIDERATION DEFERRED FOR FUTURE CONSIDERATION	INITIAL:
MEETING DATE: MEETING DATE: MEETING DATE:	APPROVED NOT APPROVED APPROVED NOT APPROVED	DEFERRED FOR FUTURE CONSIDERATION DEFERRED FOR FUTURE CONSIDERATION	INITIAL:
MEETING DATE: MEETING DATE: MEETING DATE: REASONS OR CONDITIONS:	APPROVED NOT APPROVED APPROVED NOT APPROVED	DEFERRED FOR FUTURE CONSIDERATION DEFERRED FOR FUTURE CONSIDERATION	INITIAL:
MEETING DATE: MEETING DATE: MEETING DATE: REASONS OR CONDITIONS:	APPROVED NOT APPROVED APPROVED NOT APPROVED	DEFERRED FOR FUTURE CONSIDERATION DEFERRED FOR FUTURE CONSIDERATION	INITIAL:
MEETING DATE: MEETING DATE: MEETING DATE: REASONS OR CONDITIONS:	APPROVED NOT APPROVED APPROVED NOT APPROVED	DEFERRED FOR FUTURE CONSIDERATION DEFERRED FOR FUTURE CONSIDERATION	INITIAL:

THIS APPLICATION MAY BE REVIEWED BY PLANNING DEPARTMENT STAFF.

HARC CERTIFICATE OF APPROPRIATENESS: DEMOLITION APPENDIX

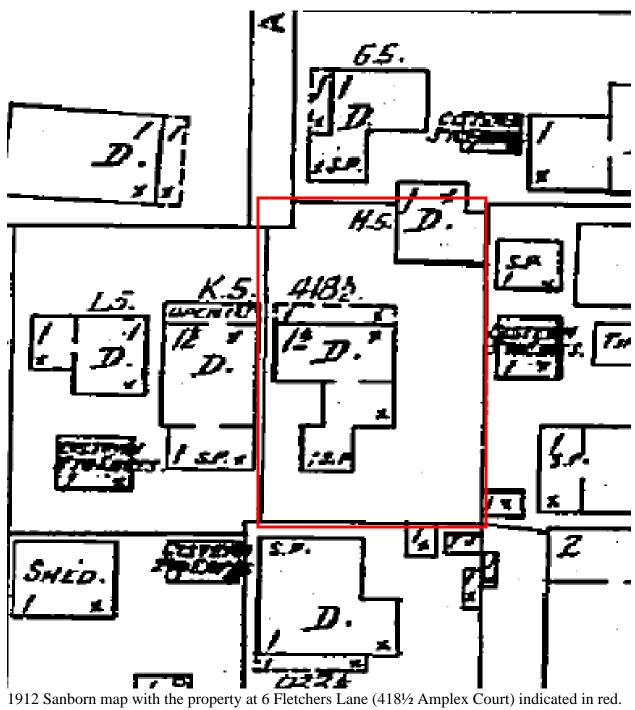


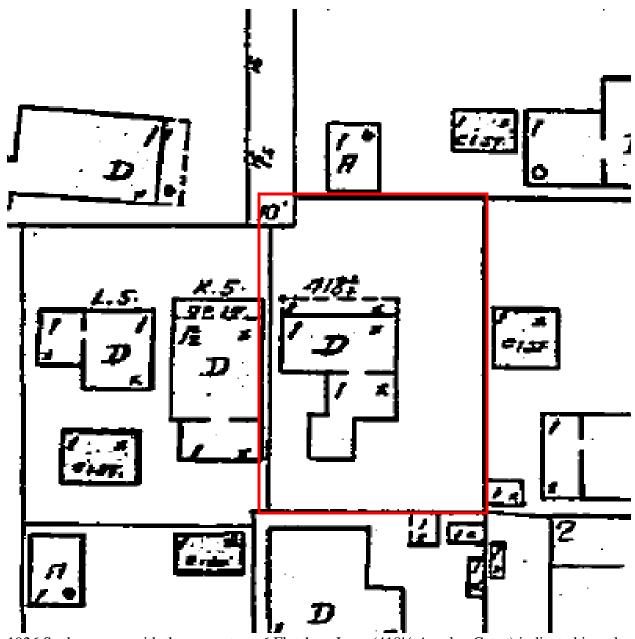
HARC COA #	INITIAL & DATE
2022-0066	2/18/22 KM
ZONING DISTRICT	BLDG PERMIT#

ADDRESS OF PROPOSED PROJECT:	6 Fletchers Ln. Key West, FL
PROPERTY OWNER'S NAME:	DISABATINO MARIO P REV TR 8/30/2002
APPLICANT NAME:	Reynolds Engineering
1 PPP OPPIGIONESS, I FEMILE MALLINS DICHELL	and that the work shall conform to all applicable laws of this jurisdiction. By receiving a Certificate of will require a Building Permit approval PRIOR to proceeding with the work outlined above and that a ication. I also understand that any changes to an approved Certificate of Appropriateness must be
PROPERTY OWNER'S SIGNATURE	MARIO P. DISARATINO 21/5/22 DATE AND PRINT NAME
	DETAILED PROJECT DESCRIPTION OF DEMOLITION
Rear portion of roof to be remo	ved and re framed for more interior head height.
	Toda Holgita
CRITERIA I	FOR DEMOLITION OF CONTRIBUTING OR HISTORIC STRUCTURES:
must find that the following requirem	ness may be issued for a demolition request, the Historic Architectural Review Commission ents are met (please review and comment on each criterion that applies):
(1) If the subject of the application is a construction in a construction in the subject of the application is a construction in the subject of the application is a construction in the subject of the application is a construction in the subject of the application is a construction in the subject of the application is a construction in the subject of the application is a construction in the subject of the application is a construction in the subject of the application is a construction in the subject of the application is a construction in the subject of the application is a construction in the subject of the application is a construction in the subject of the application is a construction in the subject of the application is a construction in the subject of the application in the subject of the application in the subject of the subjec	ontributing or historic building or structure, then it should not be demolished unless its condition is deterioration or it does not meet any of the following criteria:
(a) The existing condition of the	ne building or structure is irrevocably compromised by extreme deterioration.
N/A	
(2) Or explain how the building or structu	re meets the criteria below:
(a) Embodies no distinctive che city and is not a significant	naracteristics of a type, period, or method of construction of aesthetic or historic significance in the and distinguishable building entity whose components may lack individual distinction.
	rk will be conducted was deemed non historic by HARC.
	, , , , , , , , , , , , , , , , , , , ,

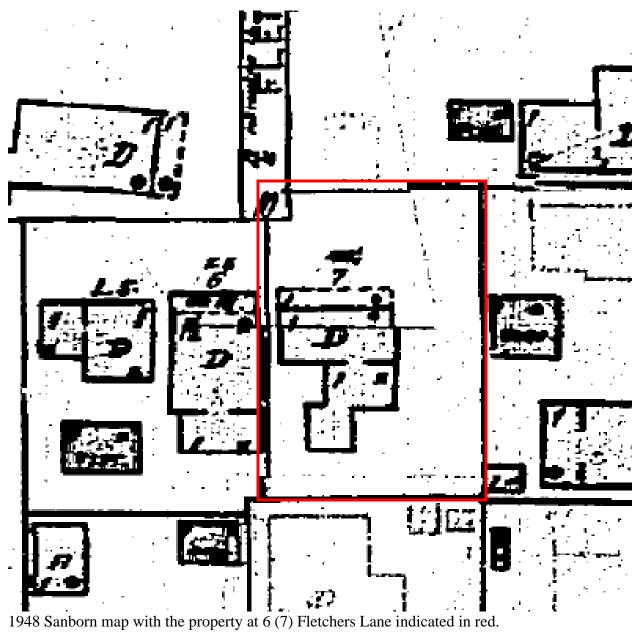
Nothing in this application is intended to alter the authority of the Building Official to condemn for demolition dangerous buildings, as provided in Section 102-218 of the Land Development Regulations and Chapter 14 of the Code of Ordinances. (b) Is not specifically associated with events that have made a significant contribution to local, state, or national history. N/A (c) Has no significant character, interest, or value as part of the development, heritage, or cultural characteristics of the city, state or nation, and is not associated with the life of a person significant in the past. N/A (d) Is not the site of a historic event with significant effect upon society. N/A (e) Does not exemplify the cultural, political, economic, social, or historic heritage of the city. N/A (f) Does not portray the environment in an era of history characterized by a distinctive architectural style. N/A (g) If a part of or related to a square, park, or other distinctive area, nevertheless should not be developed or preserved according to a plan based on the area's historic, cultural, natural, or architectural motif. N/A (h) Does not have a unique location or singular physical characteristic which represents an established and familiar visual feature of its neighborhood or of the city, and does not exemplify the best remaining architectural type in a neighborhood. N/A

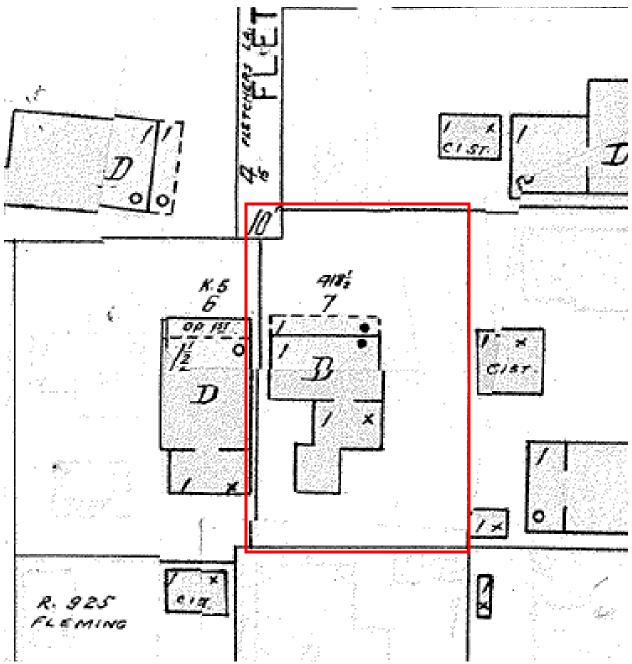
	this application is intended to alter the authority of the Building Official to condemn for demolition dangerous buildings, as provided in Section 102-218 of the Land Development Regulations and Chapter 14 of the Code of Ordinances.
(1)	Harmonia de la contra della contra de la contra de la contra de la contra de la contra della contra de la contra de la contra de la contra della con
(i)	Has not yielded, and is not likely to yield, information important in history,
N/A	
	CRITERIA FOR DEMOLITION OF NON-CONTRIBUTING OR NON-HISTORIC STRUCTURES:
Commission	ing criteria will also be reviewed by the Historic Architectural Review Commission for proposed demolitions. The on shall not issue a Certificate of Appropriateness that would result in the following conditions (please review and on each criterion that applies):
	g buildings or structure that are important in defining the overall historic character of a district or neighborhood so that the ris diminished.
N/A	
) D	
(2) Removin	g historic buildings or structures and thus destroying the historic relationship between buildings or structures and open space.
N/A	
107.	
(2) D	
	g an historic building or structure in a complex; or removing a building façade; or removing a significant later addition that is t in defining the historic character of a site or the surrounding district or neighborhood.
N/A	
(4) Removin	g buildings or structures that would otherwise qualify as contributing.
N/A	





1926 Sanborn map with the property at 6 Fletchers Lane (418½ Amplex Court) indicated in red.





1962 Sanborn map with the property at 6 (7) Fletchers Lane indicated in red.

PROJECT PHOTOS




1965 photo showing the main building at 6 Fletchers Lane.



Reynolds Engineering Services, Inc.


HARC Application Photos 6 Fletcher Ln.



View looking down alley from Fletcher Ln




View from fence at Fletcher Ln.



Rear roof that is the be demolished in place



Aerial Photo with red rectangle over area of work



side photo of area of work standing near pool

BEARING BASE: ALL BEARINGS ARE BASED ON S35°24'46"E ASSUMED ALONG THE NE'LY RIGHT OF WAY LINE OF FLETCHERS LANE.

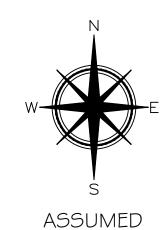
ALL ANGLES DEPICTED ARE 90 DEGREES UNLESS OTHERWISE INDICATED

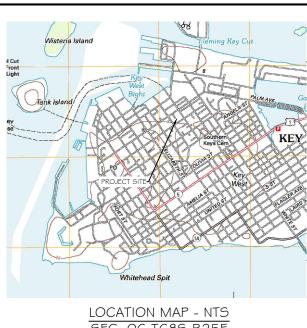
ALL UNITS ARE SHOWN IN U.S. SURVEY FEET

ADDRESS: 6 FLETCHERS LANE KEY WEST, FL 33040

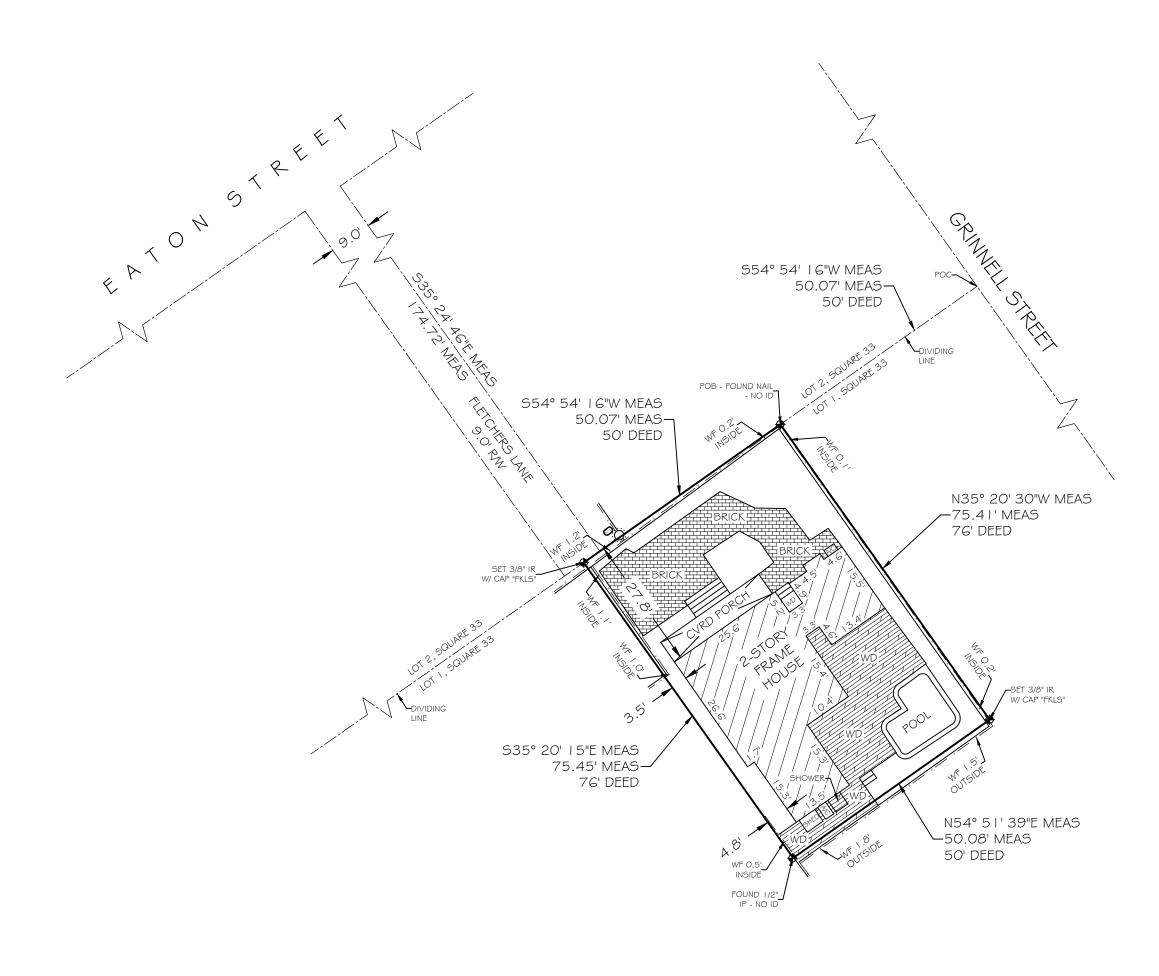
COMMUNITY NO.: 120168 MAP NO.: 12087C-1516K MAP DATE: 02-18-2005 FLOOD ZONE: AE BASE ELEVATION: 6

MAP OF BOUNDARY SURVEY





SEC. 06-T685-R25E





- WATER METER

- MAILBOX

- SANITARY SEWER CLEAN OUT

- WOOD POWER POLE ONCRETE POWER POLE

TOTAL AREA = 3,776.81 SQFT ±

10

1"=20'

20

CERTIFIED TO -

MARIO DISABATINO REV TRUST;

NOTE: FOUNDATIONS BENEATH THE SURFACE ARE NOT SHOWN. MEASURED DIMENSIONS EQUAL PLATTED OR DESCRIBED DIMENSIONS UNLESS INDICATED OTHERWISE.
THE FOLLOWING IS A LIST OF ABBREVIATIONS THAT MAY BE FOUND ON THIS SHEET.

FND = FOUND FO = FENCE OUTSIDE FOL = FENCE ON LINE

PK = PARKER KALON NAIL POB = POINT OF BEGINNING PI = POINT OF INTERSECTION

POC = POINT OF COMMENCEMENT PRC = POINT OF REVERSE CURVE PRM = PERMANENT REFERENCE FRIME FLEWARLEN RELECTION
MODIMENT
PT = POINT OF TANGENT
R = RADJUS
RW = RIGHT OF WAY LINE
SSCO = SANITARY SEWER CLEAN-OUT
SW = SIDE WALK
TBM = TEMPORARY BENCHMARK
TOR = TOP OF BANK TBM = TEMPORARY BENCHMARK
TOB = TOP OF BANK
TOS = TOE OF SLOPE
TS = TRAFFIC SIGN
TYP = TYPICAL
U/R = UNREADABLE
U/E = UTILITY EASEMENT
WD = WOOD DECK
WF = WOOD FENCE
WL = WOOD LANDING
WM = WATER METER
W/P = WOOD POWER POLE
WRACK LINE = LINE OF DEBRIS ON SHORE
W/ = WATER VALVE

LEGAL DESCRIPTION -

On the Island of Key West, according to William A. Whitehead's map or plan of said Island delineated in February 1829, as part of Lot number one (1) in Square number Thirty-three (33).

COMMENCING at a point on the dividing line between Lots number one and two in said Square, Fifty feet from Grinnell Street, and running thence along the dividing line in a Southwesterly direction Fifty (50) feet; thence in a Southeasterly direction Seventy-six (76) feet; thence in a Northeasterly direction Fifty (50) feet; thence in a Northwesterly direction Seventy-six (76) feet to the point of beginning on the dividing line of Lots one and two aforesaid. Said Lot being a parallelogram Seventy-six feet by Fifty (50)

NOTE: LEGAL DESCRIPTIONS HAVE BEEN FURNISHED BY THE CLIENT OR HIS/HER REPRESENTATIVE. ADDITIONS OR DELETIONS TO SURVEY MAP OR REPORT BY OTHER THAN THE SIGNING PARTY IS PROHIBITED WITHOUT WRITTEN CONSENT OF THE SIGNING PARTY. THE BOLD LINE SHOWN HEREON REPRESENTS THE SURVEYORS OPINION OF THE DEED LINES. THE MEAN HIGH WATER LINE WAS NOT DETERMINED FOR THIS SURVEY. THE APPARENT MEAN HIGH WATER LINE IS SHOWN FOR REFERENCE ONLY.

SCALE: 1"=20 FIELD WORK 02/12/202 MAP DATE 03/18/202 REVISION DATE XX/XX/XXXX SHEET OF MPB DRAWN BY: NVOICE NO.: 21-137

HEREBY CERTIFY THAT THIS SURVEY WAS MADE UNDER MY RESPONSIBLE CHARGE AND MEETS THE STANDARDS OF PRACTICE AS SET FORTH BY THE FLORIDA BOARD OF PROFESSIONAL SURVEYORS AND MAPPERS IN CHAPTERS 2014-147 \pm 5J-17.05, FLORIDA ADMINISTRATIVE CODE, PURSUANT TO SECTION 472,027, FLORIDA STATUTES AND COMPLIES WITH CHAPTER 177, PART II FLORIDA





EMAIL: FKLSemail@Gmail.com

PROPOSED DESIGN

SITE DATA

SITE ADDRESS: 6 FLETCHERS LN, KEY WEST, FL 33040 RE: 00005440-000000 **ZONING: HMDR** FLOOD ZONE: AE9 F.I.R.M.- COMMUNITY#12087C; MAP & PANEL #1516 SUFFIX K; DATE:02-18-05 SECTION/TOWNSHIP/RANGE: 6-68-25 LEGAL DESCRIPTION: KW PT LOT 1 SQR 33 YY-86 SETBACKS: FRONT 10 FT; SIDE 5 FT; STREET SIDE 7.5 FT REAR 15 FT OCCUPANCY: R-3 RESIDENTIAL SINGLE FAMILY

TYPE OF CONSTRUCTION: VB **BUILDING RISK CATEGORY: 3**

DESIGN DATA

WIND LOAD: 180 mph; 3 sec gust; EXPOSURE C; ROOF LIVE LOAD 20 PSF; DEAD LOAD 15 PSF; FLOOR LL 40 PSF, DECK LL 60 PSF SOIL BEARING CAPACITY ASSUMED 2000LBS PER SQ.FT.

RAISE ROOF OF EXISTING

REAR ONE STORY FRAME

ADDITION FOR ADDED INTERIOR HEIGHT

INDEX OF DRAWINGS

THE WORK DEPICTED HEREIN WAS DESIGNED TO MEET THE REQUIREMENTS OF THE 7TH FLORIDA BUILDING CODE AND THE LATEST EDITIONS (2020) OF THE FLORIDA MODEL ENERGY CODE, FIRE CODE, LIFE SAFETY CODE AND THE NATIONAL ELECTRÌC CÓDE. THE FOLLOWING LOADINGS WERE USED: DESIGN LOADS: ASCE 7-16

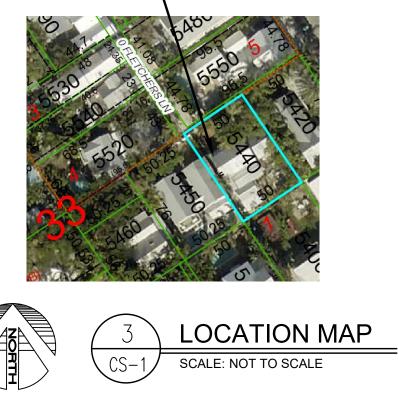
FEMA FLOOD DESIGN PER ASCE 24-14

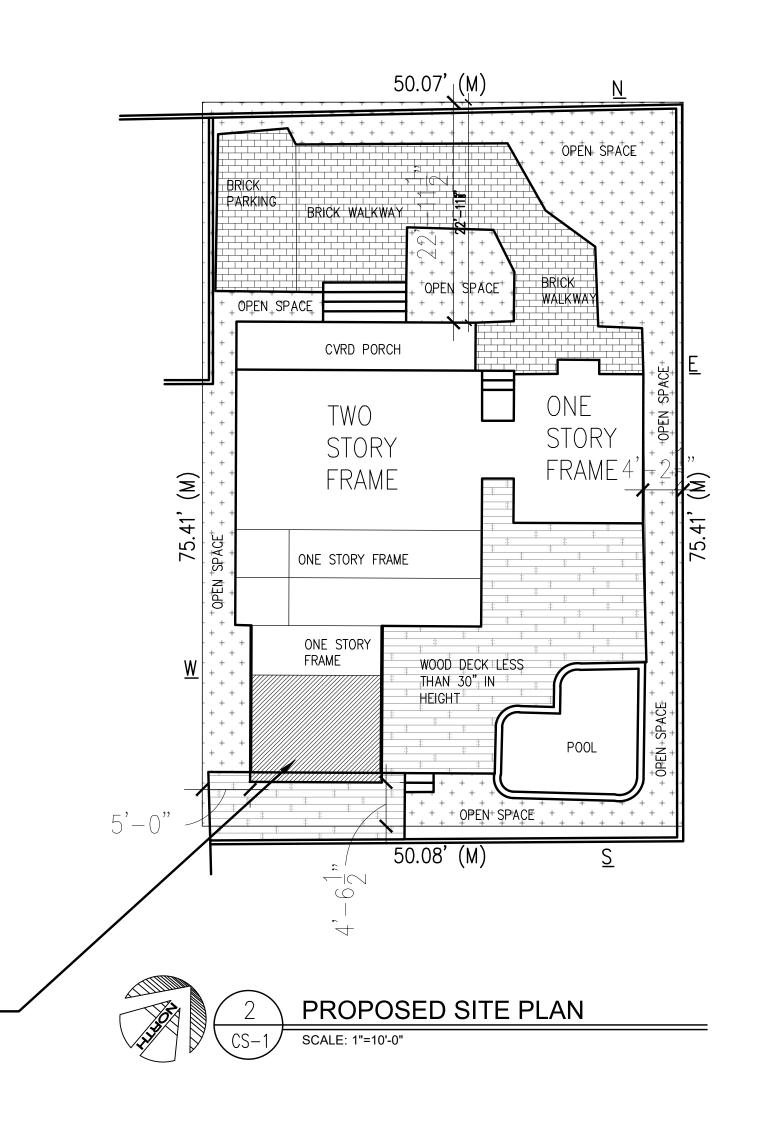
SHEET CS-1 - SITE PLAN AND SURVEY SHEET A-1 - EXISTING FLOOR PLAN AND ELEVATION SHEET A-2 - PROPOSED FLOOR PLAN AND ELEVATION

SCOPE OF WORK

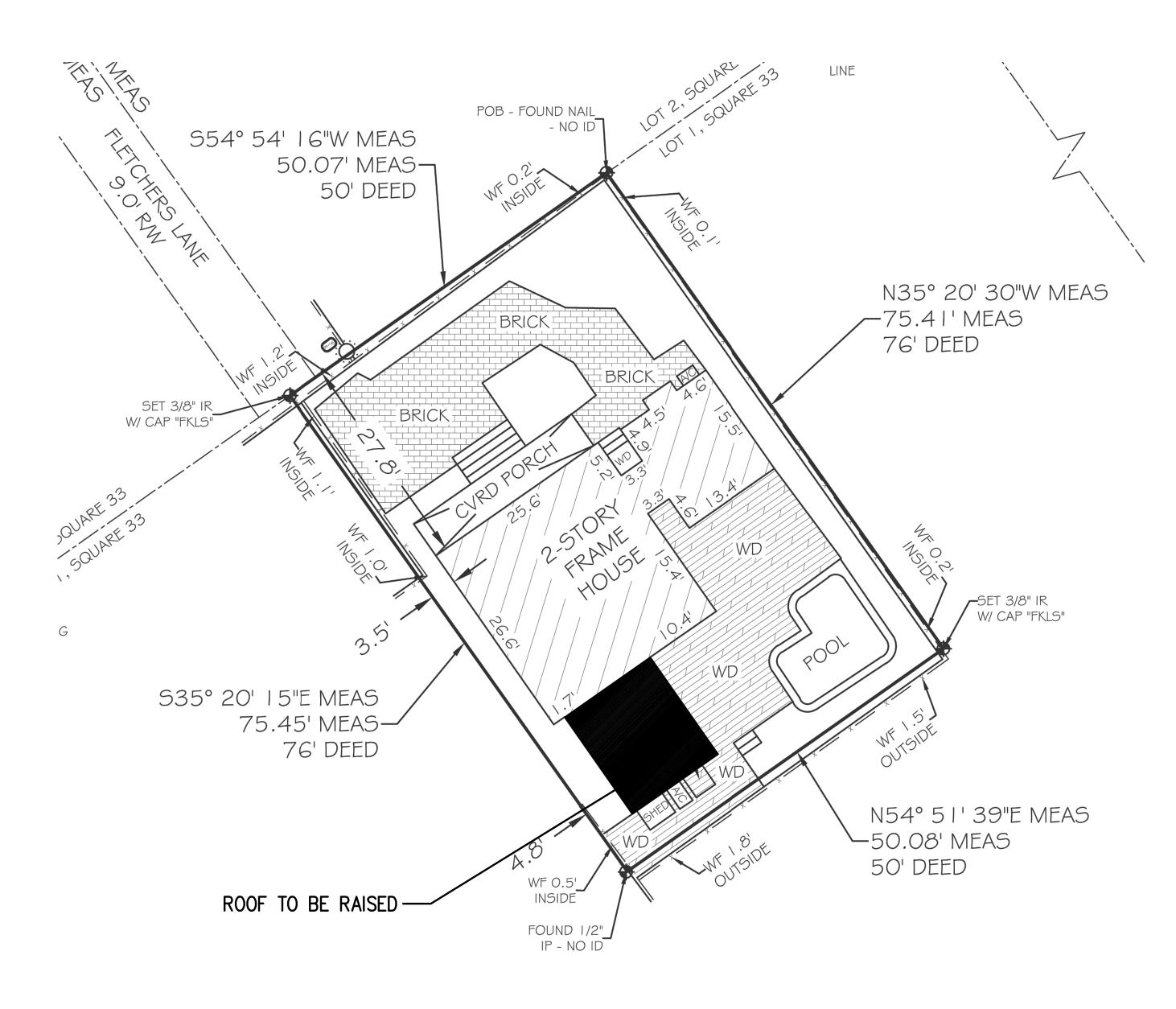
- INTERIOR REMODEL - RAISE REAR ROOF TO PROVIDE HIGHER CEILING HEIGHT








	PROPOSED	EXIS	TING	REQUIRED	VARIANCE REQUESTED	
RE NO.	00005440-000000					
SETBACKS:						
FRONT	NO CHANGE	22'- 11 ½"		10'	NONE	
STREET SIDE	N/A	I/A N/A		7.5'	NONE	
EAST SIDE	NO CHANGE	4'- 2 ½"		5'	NONE	
WEST SIDE	5'	5'		5'	NONE	
REAR	NO CHANGE	4'- 6 ½"		15'	APPROVED	
LOT SIZE	NO CHANGE	3,775 SQ.FT.		4000 SQ.FT.	NONE	
BUILDING COVERAGE	NO CHANGE	1,284 SQ.FT.	34%	40% MAX	NONE	
FLOOR AREA	NO CHANGE	1,709 SQ.FT.	.49	1.0	NONE	
BUILDING HEIGHT	NO CHANGE	22'	•	30' MAX	NONE	
IMPERVIOUS AREA	NO CHANGE	2,677 SQ.FT.	70.9%	60% MAX	APPROVED	
OPEN SPACE	NO CHANGE	1,552 SQ.FT.	41.1%	35% MIN	NONE	







Engineering Services, Inc.

No. DATE REMARKS

APPLICATION ESIDENCE HARC

James C. Reynolds, PE
Fl. License No. 46685

Drawn by:

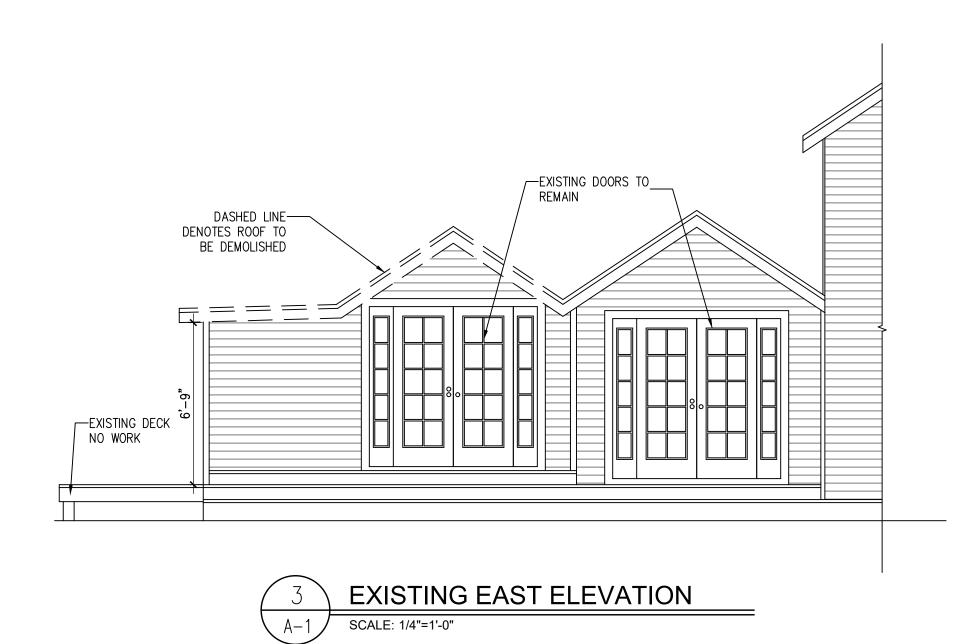
JMT

Checked By:

JCR

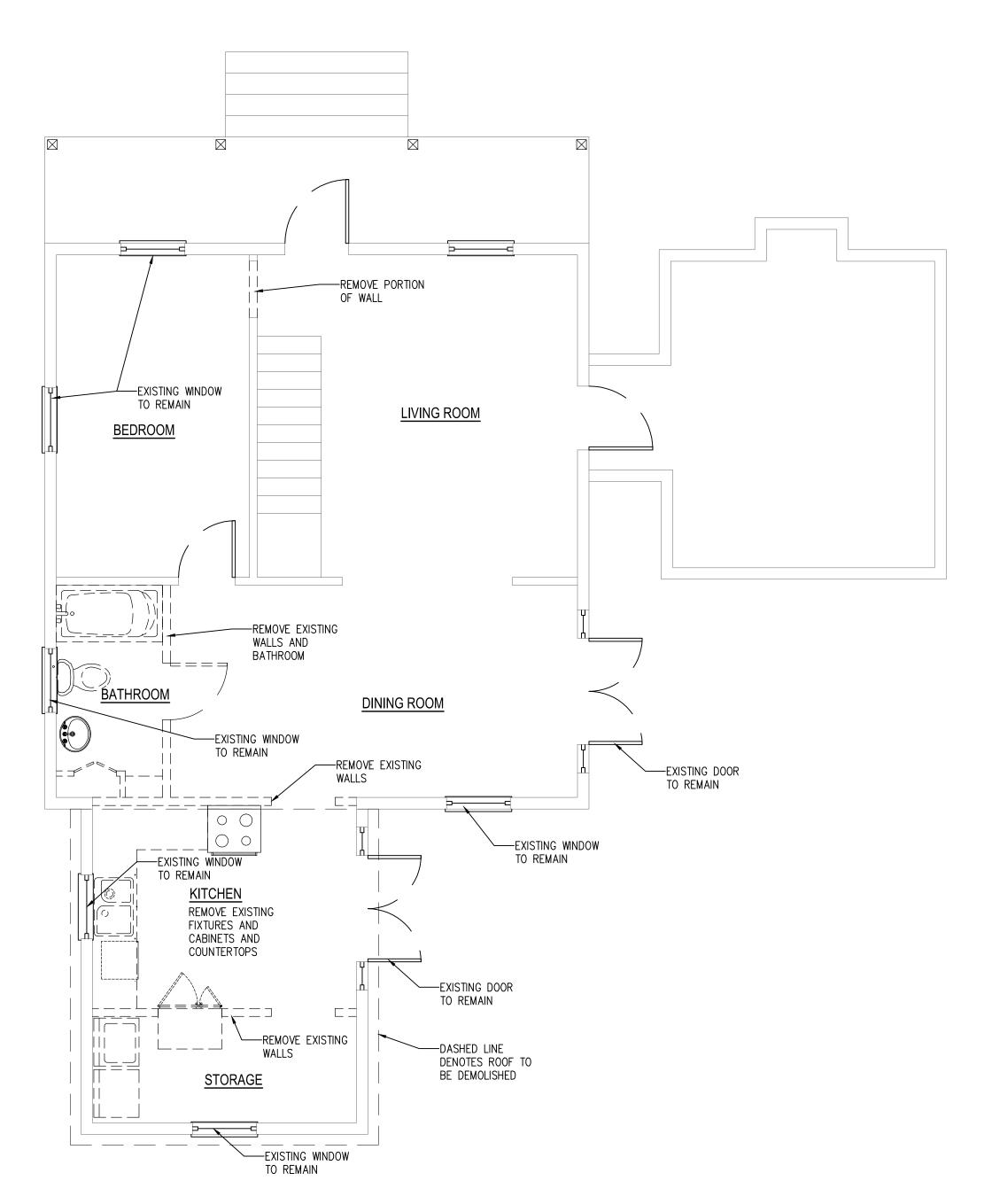
SURVEY AND SITE PLAN

CS-1





EXISTING WEST ELEVATION SCALE: 1/4"=1'-0"





APPLICATION SIDENCE HARC

James C. Reynolds, PE
Fl. License No. 46685

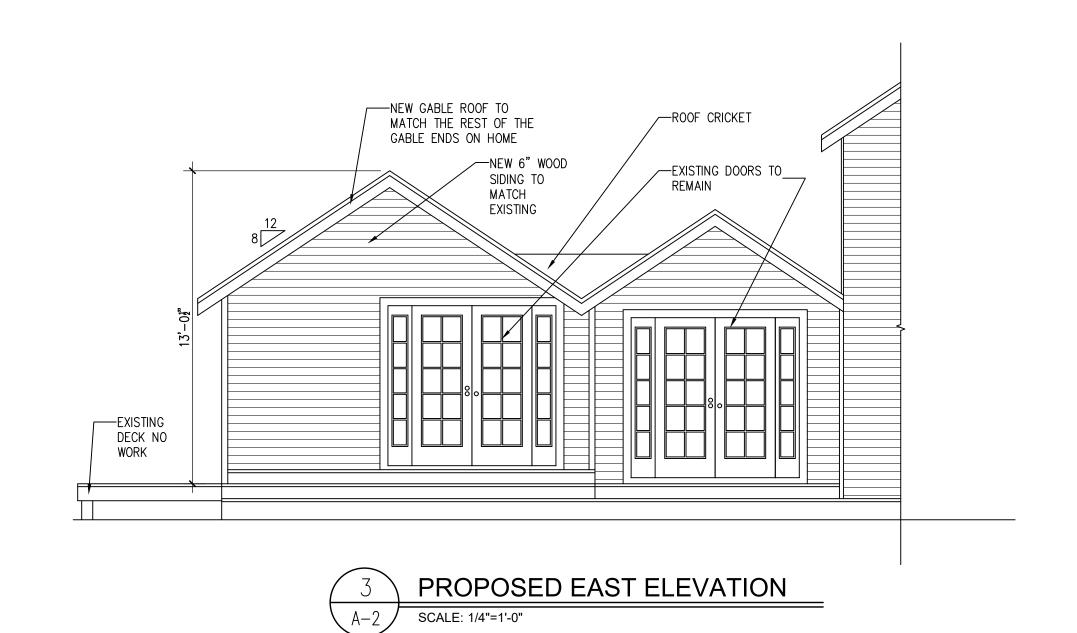
Drawn by:

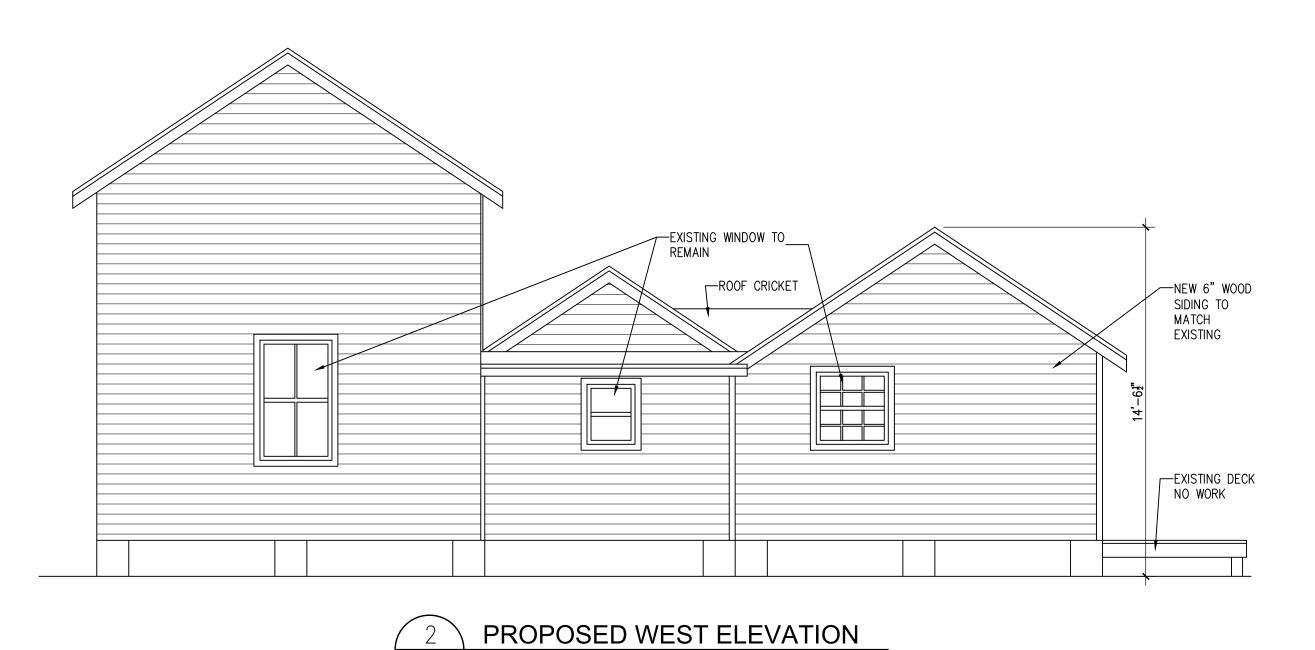
JMT
Checked By:

JCR

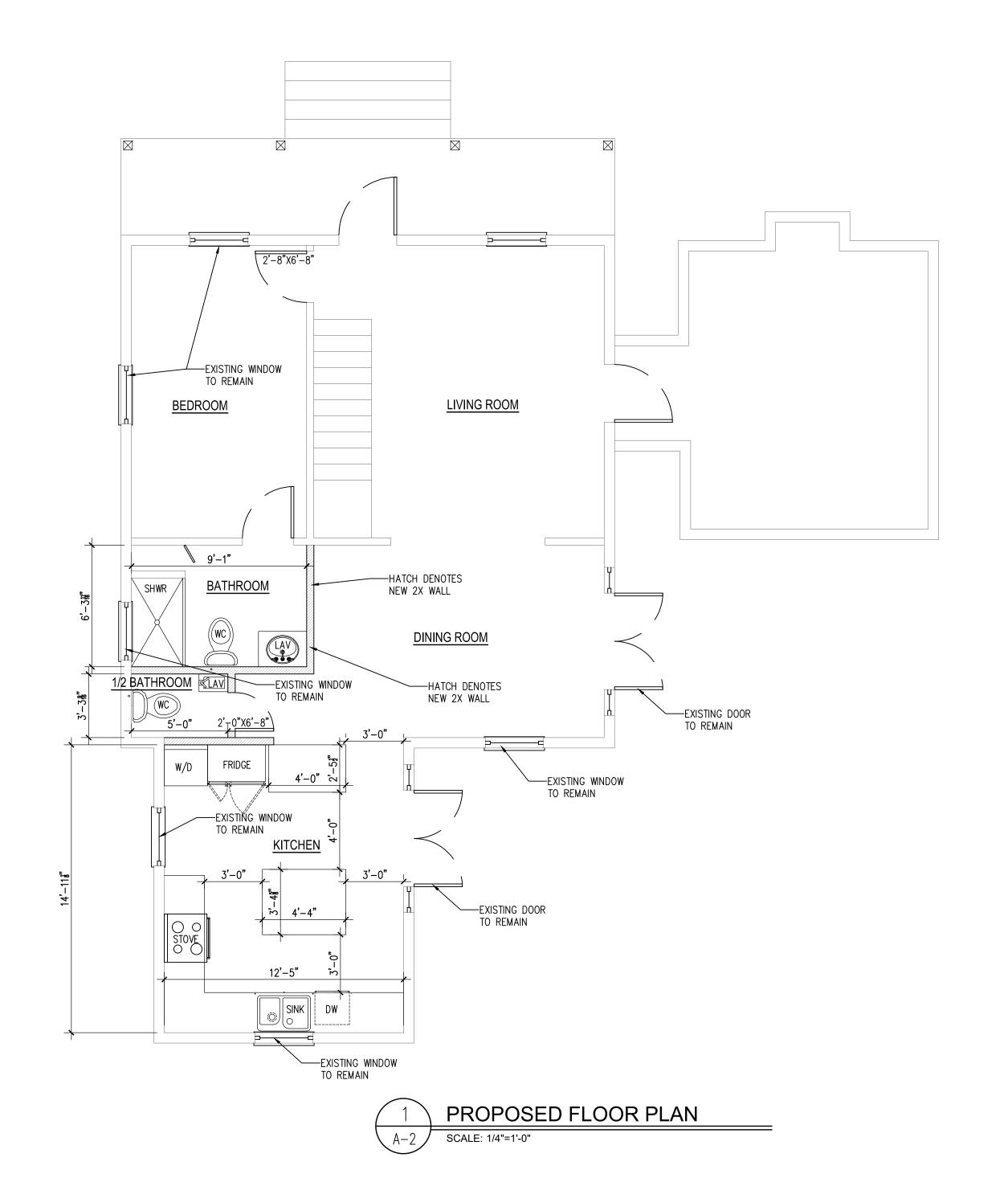
EXISTING FLOOR PLAN AND SIDE ELEVATIONS







SCALE: 1/4"=1'-0"



APPLICATION SIDENCE HARC

James C. Reynolds, PE
Fl. License No. 46685

Drawn by:

JMT
Checked By:

JCR

PROPOSED FLOOR PLAN AND SIDE ELEVATIONS

Sheet: A-2 Date: 2.17.2022

The Historic Architectural Review Commission will hold a public meeting at <u>5:00 p.m., March 22, 2022 at City Hall, 1300 White Street</u>, Key West, Florida. In order to view the live feed of the meeting, you can tune in to Comcast channel 77, AT&T Uverse channel 99, or type this link into your browser:

http://keywestcity.granicus.com/MediaPlayer.php?publish_id=1&embed=1 If you wish to participate virtually, please contact HARC staff at 305-809-3975. The purpose of the hearing will be to consider a request for:

RAISING REAR HISTORIC PORTION OF SAWTOOTH. PARTIAL DEMOLITION OF REAR HISTORIC SAWTOOTH ROOF.

#6 FLETCHERS LANE

Applicant – Reynolds Engineering Application #H2022-0006

If you wish to see the application or have any questions, you may visit the Planning Department during regular office hours at 1300 White Street, call 305-809-3975 or visit our website at www.cityofkeywest-fl.gov.

THIS NOTICE CAN NOT BE REMOVED FROM THE SITE UNTIL HARC FINAL DETERMINATION

ADA ASSISTANCE: It is the policy of the City of Key West to comply with all requirements of the Americans with Disabilities Act (ADA). Please call the TTY number at 800-955-8771 or 800-955-8770 (Voice) or the ADA Coordinator at 305-809-3811 at least five business days in advance for sign language interpreters, assistive listening devices, or materials in accessible format.

HARC POSTING AFFIDAVIT

STATE OF FLORIDA: COUNTY OF MONROE:
BEFORE ME, the undersigned authority, personally appeared MCHAEL KEWINA, who, first being duly sworn, on oath,
depose and says that the following statements are true and correct to the best of his/her knowledge and belief:
1. That a legal notice for Public Notice of Hearing of the Historic Architectural Review Commission (HARC) was placed on the following address: (a FLETCHERS LANE KEY WEST FL 33040 on the LITH day of MARCH , 20 22.
This legal notice(s) contained an area of at least 8.5"x11".
The property was posted to notice a public hearing before the Key West Historic Architectural Review Commission to be held on MARCH 22nd, 2022.
The legal notice(s) is/are clearly visible from the public street adjacent to the property.
The Certificate of Appropriateness number for this legal notice is 2022 1006.
2. A photograph of that legal notice posted in the property is attached hereto.
Signed Name of Affiant:
Address: los Hore pr. City: Ken West, Fl State, Zip: Fl, 33040
114h
The forgoing instrument was acknowledged before me on this \\\\\\\\\\\\\\\\\\\\\\\\\\\\\\\\\\\\
By (Print name of Affiant) MICHAEL KENNA who is as
personally known to me or has producedas identification and who did take an oath.
NOTARY PUBLIC Sign Name: DESSICA L. FORSITHE Notary Public - State of Florida (seal) My Commission Expires: 2 10 25 NOTARY PUBLIC State of Florida Comm# HH093702 Expires 2/16/2025



PROPERTY APPRAISER INFORMATION

The Monroe County Property Appraiser's office maintains data on property within the County solely for the purpose of fulfilling its responsibility to secure a just valuation for ad valorem tax purposes of all property within the County. The Monroe County Property Appraiser's office cannot guarantee its accuracy for any other purpose. Likewise, data provided regarding one tax year may not be applicable in prior or subsequent years. By requesting such data, you hereby understand and agree that the data is intended for ad valorem tax purposes only and should not be relied on for any other purpose.

By continuing into this site you assert that you have read and agree to the above statement.

Summary

Parcel ID
Account#
Property ID
Millage Group
Location
Address
Legal
Description 00005440-000000 1005622 1005622 10KW 6 FLETCHERS Ln, KEY WEST

KW PT LOT 1 SQR 33 YY-86 OR506-33 OR690-739/40 OR961-548 OR1094-1108 OR1464-1349/50 OR1778-1471/72 OR2168-1919/23 OR2485-905/07 (Note: Not to be used on legal documents.)

Neighborhood 6108 SINGLE FAMILY RESID (0100)

Property Class Subdivision

Sec/Twp/Rng Affordable Housing 06/68/25



DISABATINO MARIO PREVTR 8/30/2002 805 Savannah Rd DISABATINO CAROL REV TR 8/30/2002

Lewes DE 19958 Lewes DE 19958

Valuation

	2021	2020	2019	2018
+ MarketImprovementValue	\$541,454	\$553,486	\$445,195	\$457,227
+ MarketMisc Value	\$23,251	\$23,776	\$24,301	\$24,828
+ Market Land Value	\$673,672	\$668,516	\$704,606	\$620,397
= Just Market Value	\$1,238,377	\$1,245,778	\$1,174,102	\$1,102,452
= Total Assessed Value	\$1,238,377	\$1,245,778	\$1,174,102	\$1,102,452
- School Exempt Value	\$0	\$0	\$0	\$0
= School Taxable Value	\$1,238,377	\$1,245,778	\$1,174,102	\$1,102,452

Land

Land Use	Number of Units	Unit Type	Frontage	Depth
Land Ose	radifice of office	Oniciype	LIGHTAGE	Deptil
RES SUPERIOR DRY (01SD)	3.819.00	Square Foot	50.3	76

Buildings

337 2 STORY ELEV FOUNDATION S.F.R. - RI / R1 1630 1495 2 Floor GOOD 274 0 Building ID Style
Building Type
Gross Sq Ft
Finished Sq Ft
Stories
Condition
Perimeter
Functional Obs
Economic Obs

Depreciation % Interior Walls 12 WALL BD/WD WAL ABOVE AVERAGE WOOD
1923
2010
WD CONC PADS
GABLE/HIP
METAL
FT/HD WD
FCD/AIR DUCTED with 0% NONE
3

Exterior Walls Year Built Effective Year Built Foundation Roof Type Roof Coverage Flooring Type Heating Type Bedrooms

Bedrooms Full Bathrooms Half Bathrooms 550 0 Grade Number of Fire PI

Code	Description	Sketch Area	Finished Area	Perimeter
FLG	6 SIDED SECT	250	250	0
OPX	EXC OPEN PORCH	115	0	0
FLA	FLOOR LIV AREA	1,245	1,245	0
OPU	OP PR UNFIN LL	20	0	0
TOTAL		4 (00	4.405	

Yard Items

Description	Year Built	Roll Year	Quantity	Units	Grade
FENCES	1984	1985	1	132 SF	2
FENCES	1997	1998	1	744 SF	2
BRICK PATIO	1984	1985	1	320 SF	2
WOOD DECK	1989	1990	1	192 SF	2
WATER FEATURE	2006	2007	1	1 UT	1
RES POOL	2006	2007	1	140 SF	5
WOOD DECK	2006	2007	1	224 SF	2
BRICK PATIO	2006	2007	1	261 SF	2
BRICK PATIO	2006	2007	1	48 SF	2

Sales

Sale Date	Sale Price	Instrument	Instrument Number	Deed Book	Deed Page	Sale Qualification	Vacant or Improved
9/17/2010	\$100	Quit Claim Deed		2485	905	11 - Unqualified	Improved
4/18/2002	\$440,000	Warranty Deed		1778	1471	Q - Qualified	Improved
6/1/1997	\$315,000	Warranty Deed		1464	1349	Q - Qualified	Improved
6/1/1989	\$200,000	Warranty Deed		1094	1108	Q - Qualified	Improved
12/1/1985	\$97,500	Warranty Deed		961	548	U - Unqualified	Improved
2/1/1977	\$19,000	Conversion Code		690	739	O - Qualified	Improved

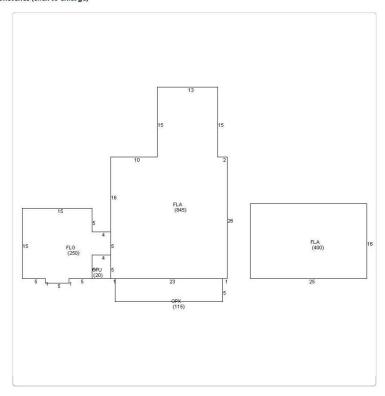
Permits

Notes ♦	Permit Type ♦	Amount ♦	Date Completed ♦	Date Issued 🕏	Number
INSTALL DUCTLESS SPLIT SYSTEM	Residential	\$2,200	12/29/2006	2/16/2006	06-0523
BUILD DECK TO CONNECT POOL TO HOUSE	Residential	\$8,000	12/29/2006	12/22/2005	05-5728
INSTALL V-CRIMP ROOFING	Residential	\$2,000	12/29/2006	12/19/2005	05-5862
PLUMBING	Residential	\$2,500	12/29/2006	12/16/2005	05-5824
WIRE NEW ADDITION	Residential	\$1,500	12/29/2006	12/8/2005	05-5641
BUILD A INGROUND POOL (14'x13')	Residential	\$24,000	12/29/2006	8/1/2005	05-3073
HOOK-UP HEAT PUMP	Residential	\$1,200	12/29/2006	7/29/2005	05-3182
BUILD NEW ADDITION 200 SF	Residential	\$60,000	12/29/2006	5/26/2005	05-1337
UPGRADE ELECTRICAL	Residential	\$1,100	10/24/2002	10/11/2002	02/2816
WOOD PICKET FENCE	Residential	\$2,700	6/1/1995	12/1/1994	A944109

View Tax Info

View Taxes for this Parcel

Sketches (click to enlarge)



Photos



Мар



TRIM Notice

2021 TRIM Notice (PDF)

2021 Notices Only

No data available for the following modules: Exemptions.

The Monroe County Property Appraiser's office maintains data on property within the County solely for the purpose of fulfilling its responsibility to secure a just valuation for ad valorem tax purposes of all property within the County. The Monroe County Property Appraiser's office cannot guarantee its accuracy for any other purpose. Likewise, data provided regarding one tax year may not be applicable in prior or subsequent years. By requesting such data, you hereby understand and agree that the User Privacy Policy

GDPR Privacy Notice

Last Data Upload: 2/23/2022, 2:29:48 AM

Schneider

Version 2.3.177