



Application for Easement

City of Key West, Florida • Planning Department 1300 White Street • Key West, Florida 33040 • 305-809-3764 • www.cityofkeywest-fl.gov

Application Fee: \$2,735.50


(includes \$310.00 advertising/noticing fee and \$110.25 fire review fee) (\$551.25 for each additional easement for same parcel)

Please complete this application and attach all required documents. This will help staff process your request quickly and obtain necessary information without delay. If you have any questions, please call 305-809-3764.

PROPERTY DESCRIPTION:	
Site Address: 2 Go Lane, Key West FL 33040	
Zoning District: Real Estate (RE) #: Real Estate	0
Property located within the Historic District? \square Yes \square No	
APPLICANT: □ Owner □ Authorized Representative	
Name: Oropeza Stones Cardenas	_Mailing
Address: 221 Simonton	City:
State: FL Zip: 53040 Home/Mobile Phone: 305 294 0254	_Office:
Fax:	
Email: Mail a cropezastones Cardenas.com	
PROPERTY OWNER: (if different than above) Name: Had Outdoors Lic Address: V3425 Willow Cay Dr. State: El Zip: 33408 Home/Mobile Phone: Fax: Email:	_Mailing City: _Office:
Description of requested easement and use: Easement for the addition of a Boat Lift	

1 | Page

Are there any easements, deed restrictions or other encumbrances attached to the property? Yes No If yes, please describe and attach relevant documents:
REQUIRED SUBMITTALS: All of the materials listed below must be submitted in order to have a complet application. Applications will not be processed until all materials are provided. Please submit one (1) paper copy of the materials to the Planning Department along with one (1) electronic copy of materials on a flast drive.
□ Correct application fee. Check may be payable to "City of Key West."
\square Notarized verification form signed by property owner or the authorized representative.
\square Notarized authorization form signed by property owner, if applicant is not the owner.
□ Copy of recorded warranty deed
□ Monroe County Property record card
☐ Signed and sealed Specific Purpose Survey with the legal description of the easement area requested and naming the property owner and/or entity on the document along with City of Key West.
□ Photographs showing the proposed area
□ Certificate of Liability Insurance, with the City of Key West listed as additional Certificate Holder. If certificate is not provided at time the application was accepted, the certificate shall be provided to the Planner within 7 days after the application is placed on a Development Review Committee (DRC) Agenda.






City of Key West Planning Department

Authorization Form

(Where Owner is a Business Entity)

Please complete this form if someone other than the owner is representing the property owner in this matter.

ji i	
I, Please Print Name of person with authority to execute documents on behalf of entity	_a
Manager of H2O Out Loors UC Name of office (President, Managing Member) Name of owner from deed	
authorize Oropeza Stones + Cuedenas Puc Please Print Name of Representative	
to be the representative for this application and act on my/our behalf before the City of Key West. Signature of person with authority to execute documents on behalf of entity owner	_,
Subscribed and sworn to (or affirmed) before me on this April 19,2022 Date by Donald Patnayde	
Name of person with authority to execute documents on behalf of entity owner	
Notary's Signature and Seal Notary Public State of Florida Lori Jean Rose My Commission GG 323795 Expires 04/15/2023 Name of Acknowledger typed, printed or stamped	on.
Commission Number, if any	

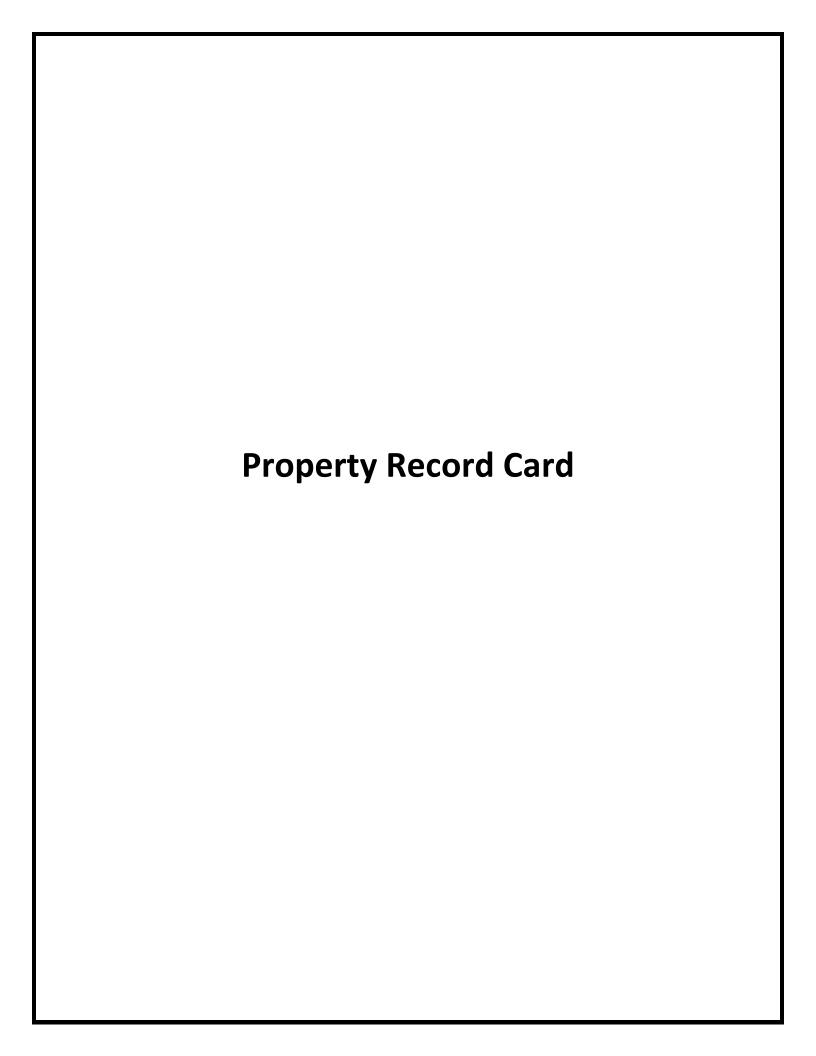




City of Key West Planning Department Verification Form

(Where Applicant is an entity)

I, hand harpy, in my capacity as	Attorney
(print name) (p	rint position; president, managing member)
of Oropeza, Stones, Cardenas (print name of en	474.)
(print name of en	nty)
being duly sworn, depose and say that I am the Authorized the deed), for the following property identified as the subject	Representative of the Owner (as appears on et matter of this application:
O Go Lane + 2 Go Lane Ne Street address of subject	property FL 33040
I, the undersigned, declare under penalty of perjury under Authorized Representative of the property involved in this drawings and sketches attached hereto and all the statements true and correct.	application: that the information on all plans
In the event the City or the Planning Department relies on untrue or incorrect, any action or approval based on said rep	any representation herein which proves to be resentation shall be subject to revocation.
Signature of Applicant	
Subscribed and sworn to (or affirmed) before me on this	7 dear of April 2001
Name of Applicant	date
He/She is personally known to me or has presented	as identification.
Notary's Signature and Seal	MARKET OF ARY PURICE CONTRACTION OF THE PROPERTY OF THE PROPER
Name of Acknowledger typed, printed or stamped	MY COMMISSION EXPIRES 3-21-2026 FOF FLORIDARIAN ON MUMBER
Commission Number, if any	



Disclaimer

The Monroe County Property Appraiser's office maintains data on property within the County solely for the purpose of fulfilling its responsibility to secure a just valuation for ad valorem tax purposes of all property within the County. The Monroe County Property Appraiser's office cannot guarantee its accuracy for any other purpose. Likewise, data provided regarding one tax year may not be applicable in prior or subsequent years. By requesting such data, you hereby understand and agree that the data is intended for ad valorem tax purposes only and should not be relied on for any other purpose.

By continuing into this site you assert that you have read and agree to the above statement.

Summary

Parcel ID 00072000-000000 Account# 1075795 Property ID 1075795 Millage Group 10KW Location

2 GO Ln, KEY WEST Address

Legal

PT LOT 2 AND INTEREST IN GO LANE (A/K/A ROOSEVELT LANE) AMENDED PLAT Description VISTA DEL MAR PB4-136 OR268-243/4 OR293-502/503 OR303-470/1 OR303-521/2

CO JUDGE'S DOCKET 11-146 OR471-675/76 OR496-100 OR1001-1014/15 OR1026-375/7 OR1561-1207 OR1668-204/05 OR2688-600/605 OR2754-006/07 OR3073-

0312 OR3110-2072

(Note: Not to be used on legal documents.)

Neighborhood

Property SINGLE FAMILY RESID (0100) Class Subdivision Amended Plat Vista Del Mar

Sec/Twp/Rng 34/67/25 Affordable No

Housing



Owner

H20 OUTDOORS LLC

13925 Willow Cay Dr North Palm Beach FL 33408

Valuation

	2021	2020	2019	2018
+ Market Improvement Value	\$227,272	\$229,640	\$150.965	\$154.517
+ Market Misc Value	\$48,214	\$48,366	\$40.926	\$39,554
+ Market Land Value	\$497,365	\$609.537	\$500.011	\$476,201
 Just Market Value 	\$772,851	\$887,543	\$691,902	\$670,272
 Total Assessed Value 	\$772.851	\$768.684	\$691,902	
- School Exempt Value	\$0	\$0		\$670,272
= School Taxable Value	\$772.851	\$887.543	\$0	\$0
	4772,031	₽007,343	\$691.902	\$670.27

Land

Land Use	Number of Units	Unit Type	Frontage	Depth
RESIDENTIAL CANAL (010C)	4,484.00	Square Foot	0	70

Buildings

Building ID Style Building Type Gross Sq Ft Finished Sq Ft Stories Condition Perimeter Functional Obs Economic Obs Depreciation % Interior Walls	5677 STILT 1 STORY S.F.R R1 / R1 2070 785 2 Floor GOOD 116 0 0 5 DRYWALL			Exterior Walls Year Built EffectiveYearBuilt Foundation Roof Type Roof Coverage Flooring Type Heating Type Bedrooms Full Bathrooms Half Bathrooms Grade Number of Fire Pl	CUSTOM 2005 2015 CONCRETE SLAB GABLE/HIP CONC/CLAY TILE CERM/CLAY TILE FCD/AIR DUCTED with 0% NONE 2 1 0 650
Code De	scription	Skatch Area	Finish ad A		-

Code	Description	Sketch Area	Finished Area	Perimeter
FLA	FLOOR LIV AREA	785	785	116
GBF	GAR FIN BLOCK	1,035	0	136
SPF	SC PRCH FIN LL	250	0	70
TOTAL		2,070	785	322

Yard Items

Description	Year Built	Roll Year	Quantity	Units	Grade
SEAWALL	1962	1963	1	490 SF	5
GARAGE	1978	1979	1	676 SF	5
BRICK PATIO	2019	2020	1	800 SF	2

Sales

Sale Date	Sale Price	Instrument	Instrument Number	Deed Book	Deed Page	Sale Qualification	Vacant or Improved
7/1/2021	\$4,654,800	Warranty Deed	2328979	3110	2072	05 - Qualified	Improved
2/2/2021	\$900,000	Warranty Deed	2302302	3073	0312	01 - Qualified	Improved
7/24/2015	\$500,000	Warranty Deed		2754	1006	37 - Unqualified	Improved
6/4/2014	\$180,000	Quit Claim Deed		2688	600	11 - Unqualified	Improved
2/12/1999	\$1	Warranty Deed		1561	1207	M - Unqualified	Improved
9/1/1987	\$1	Warranty Deed		1026	375	M - Unqualified	Improved

Permits

Number	Date Issued \$	Date Completed	Amount	Permit Type \$	Notes ≑
17-3256	8/18/2017		\$1,500	Residential	8/16/2017-CUT AND REMOVE 18'X44' OF ASPHALT AND BASE UP TO 6" THICK REPLACE WITH 3000 PSI CONCRETE.
17-2973	8/17/2017		\$3,980	Residential	INSTALL APPROX 800 SF PAVERS FROM ROADWAY TO EXISTING GARAGE.
16-1523	6/24/2017	6/30/2016	\$40,000	Residential	FINISH POOL STARTED IN 2001. PLASTER POOL, TEST PLUMBING, & CONCRETE PAD FOR POOL EQUIPMENT 5' x '12, FILL BOTTOM FROM 10' TO 8' AS PER MERIDIAN ENGINEERING.
16-2649	7/27/2016	11/21/2016	\$10,000	Residential	INSTALL A OPEN FRAME SCREEN ROOM WITH PANELED ROOF OVER TOP OF GARAGE. (SECOND FLOOR LEVEL).
14-3159	4/6/2015	11/28/2016	\$140,000	Residential	REVISION #2 UPDATE GARAGE DOOR LOADING, REVISE INTERIOR. CHANGE BEDROOM TO DEN REMOVE CLOSET.
15-1099	3/31/2015	11/21/2016	\$3,800	Residential	ELECTRICAL WIRING, PER PLANS.
15-0990	3/19/2015	11/21/2016	\$6,500	Residential	REMOVE AND REPLACE EXISTING A/C SYSTEM. INSTALL ONE NEW 2.5 TON A/C SYSTEM CONDENSER TO BE INSTALLED ON STAND PAD BY GC. 8 DUCT DROPS, 1 BATH EXHAUST AND 1 KITCHEN EXHAUST.
15-0889	3/13/2015	11/21/2019	\$3,500	Residential	FINSIH EXISTING PLUMBING; MOVING TUB, KITCHEN, SET TOILETS & ETC.
11-2206	6/24/2011	2/4/2014	\$165,000	Residential	RE-ROOF MAIN HOUSE AND GARAGE
B952957	9/1/1995	12/1/1995	\$5,600	Residential	ALUMINIUM SHUTTERS

View Tax Info

View Taxes for this Parcel

Sketches (click to enlarge)



Photos



Мар



TRIM Notice

2021 TRIM Notice (PDF)

2021 Notices Only

The Monroe County Property Appraiser's office maintains data on property within the County solely for the purpose of fulfilling its responsibility to secure a just valuation for ad valorem tax purposes of all property within the County. The Monroe County Property Appraiser's office cannot guarantee its accuracy for any other purpose. Likewise, data provided regarding one tax year may not be applicable in prior or subsequent years. By requesting such data, you hereby understand and agree that the


Developed by


Schneider
GEOSPATIAL


User Privacy Policy GDPR Privacy Notice

Last Data Upload: 4/5/2022, 2:57:57 AM


Version 2.3.183




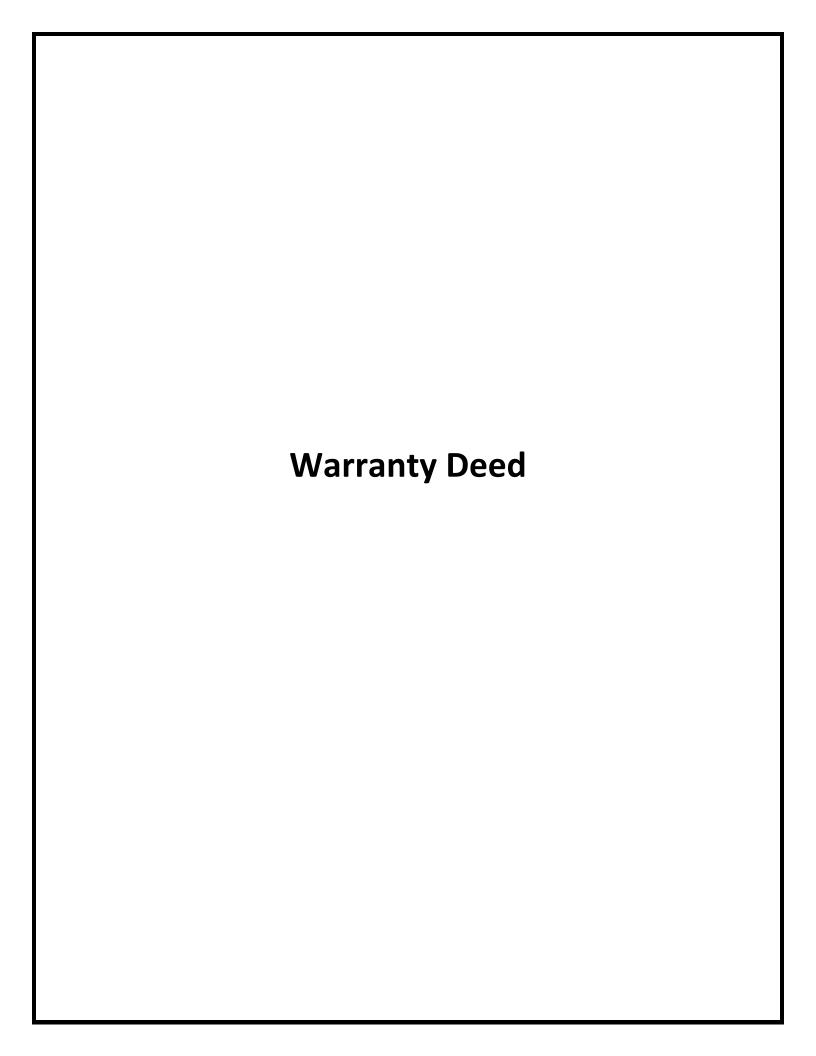












Prepared by and return to: Gregory S. Oropeza, Esq. Attorney at Law Oropeza Stones Cardenas, PLLC 221 Simonton Street Key West, FL 33040 305-294-0252 File Number: 21-628

Consideration: \$4,654,751.00

Parcel Identification No. 00072010-000000 & 00072000-000000

[Space Above This Line For Recording Data]

Warranty Deed (STATUTORY FORM - SECTION 689.02, F.S.)

This Indenture made this 151 day of July, 2021 between GO LN, LLC, a Florida limited liability company whose post office address is 0 Go Lane, Key West, FL 33040 of the County of Monroe, State of Florida, grantor*, and H2O Outdoors, LLC, a Florida limited liability company whose post office address is 13925 Willow Cay Dr., North Palm Beach, FL 33408 of the County of Palm Beach, State of Florida, grantee*,

Witnesseth that said grantor, for and in consideration of the sum of TEN AND NO/100 DOLLARS (\$10.00) and other good and valuable considerations to said grantor in hand paid by said grantee, the receipt whereof is hereby acknowledged, has granted, bargained, and sold to the said grantee, and grantee's heirs and assigns forever, the following described land, situate, lying and being in Monroe County, Florida, to-wit:

Parcel 1

On the Island of Key West, Monroe County, Florida, and is part of Lot 3, part of Lot 2, and a part of Roosevelt Lane according to the amended Plat of Vista del Mar recorded in Plat Book 4, Page 136 of the Monroe County Public Records and is more particularly described as follows:

Beginning at the northwesterly corner of said Lot 3 then Easterly along the Northerly line of said Lots 3 and 2 a distance of 209.05 feet to a point; thence Southerly and at right angles a distance of 70 feet to a point; thence Westerly and at right angles a distance of 44 feet to a point; thence Southerly and at right angles a distance of 23.5 feet to a point; thence Westerly and at right angles a distance of 165.05 feet to a point in the Westerly line of said Lot 3; thence Northerly and at right angles and along the Westerly line of Lot 3 a distance of 93.5 feet back to the Point of Beginning.

On the Island of Key West and is part of Lot 2 and a part of Roosevelt Lane according to the amended Plat of Vista del Mar recorded in Plat Book 4, Page 136 of the Monroe County Public Records and is more particularly described as follows:

Beginning at the northwesterly corner of Lot 2 thence Easterly along the Northerly line of said Lot 2 a distance of 74.05 feet to a point; thence Southerly and at right angles a distance of 70 feet to a point; thence Westerly and at right angles a distance of 44 feet to a point; thence Southerly and at right angles a distance of 18 feet to a point; thence Westerly and at right angles a distance of 30.05 feet to a point on the Westerly line of said Lot 2; thence Northerly and at right angles a distance of 20 feet to a point; thence Easterly and at right angles a distance of 21.4 feet to a point; thence Northerly and at right angles a distance of 58 feet to a point; thence Westerly and at right angles a distance of 21.4 feet to a point thence Northerly and at right angles a distance of 10 feet to the Point Of Parcel 2

On the Island of Key West, Monroe County, Florida, and is part of Lot 2 and a part of Roosevelt Lane according to the amended Plat of Vista del Mar recorded in Plat Book 4, Page 136 of the Monroe County Public Records and is more particularly described as follows:

Beginning at the Northwesterly corner of Lot 2; thence Easterly along the Northerly line of said Lot 2, a distance of 74.05 feet to a point; thence Southerly and at right angles a distance of 70 feet to a point; thence Westerly and at right angles a distance of 44 feet to a point; thence Southerly and at right angles a distance of 18 feet to a point; thence Westerly and at right angles a distance of 30.05 feet to a point on the Westerly line of said Lot 2; thence Northerly and at right angles a distance of 20 feet to a point; thence Easterly and at right angles a distance of 21.4 feet to a point; thence Northerly and at right angles a distance of 58 feet to a point; thence Westerly and at right angles a distance of 21.4 feet to a point; thence Northerly and at right angles a distance of 10 feet to the Point of Beginning.

and said grantor does hereby fully warrant the title to said land, and will defend the same against lawful claims of all persons whomsoever.

* "Grantor" and "Grantee" are used for singular or plural, as context requires.

In Witness Whereof, grantor has hereunto set grantor's hand and seal the day and year first above written.

Signed, sealed and delivered in our presence:

GO LN, LLC, a Florida binited liability company

By:

Witness Name:

Gregory Office

State of Florida

County of Monroe

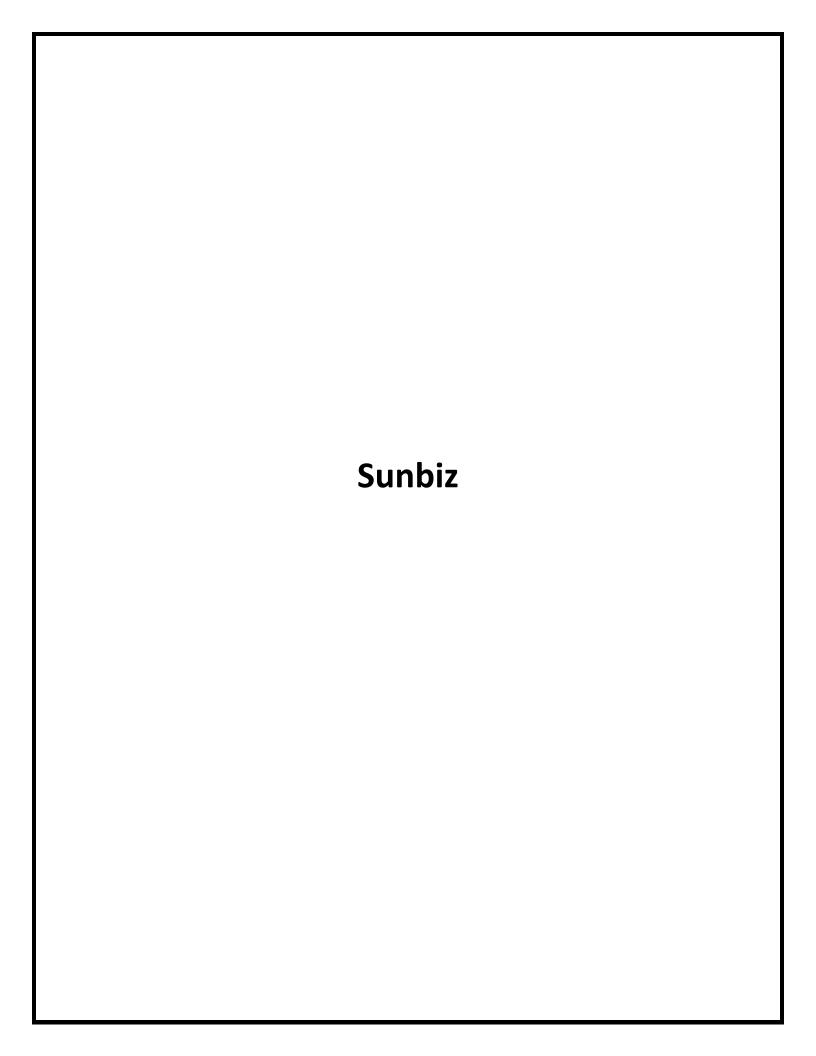
The foregoing instrument was acknowledged before me by means of [X] physical presence or [] online notarization, this lst day of July, 2021 by William A. Geiger, Manager of GO LN, LLC, a Floria limited liability company on behalf of the company, who [] is personally known to me or [X] has produced a driver's license as identification.

[Notary Fusica States of Florida

Gregory Orogeza

Wy Commission Expires:

My Commission Expires:





Department of State / Division of Corporations / Search Records / Search by Registered Agent Name /

Detail by Registered Agent Name

Florida Limited Liability Company H2O OUTDOORS, LLC

Filing Information

Document Number

L21000229529

FEI/EIN Number

NONE

Date Filed

05/18/2021

State

FL

Status

ACTIVE

Principal Address

13925 WILLOW CAY DR N PALM BEACH, FL

Mailing Address

13925 WILLOW CAY DR N PALM BEACH, FL

Registered Agent Name & Address

PATNAUDE, DONALD R 13925 WILLOW CAY DR N PALM BEACH, FL

Authorized Person(s) Detail

Name & Address

Title MGR

PATNAUDE, DONALD R 13925 WILLOW CAY DR N PALM BEACH, FL

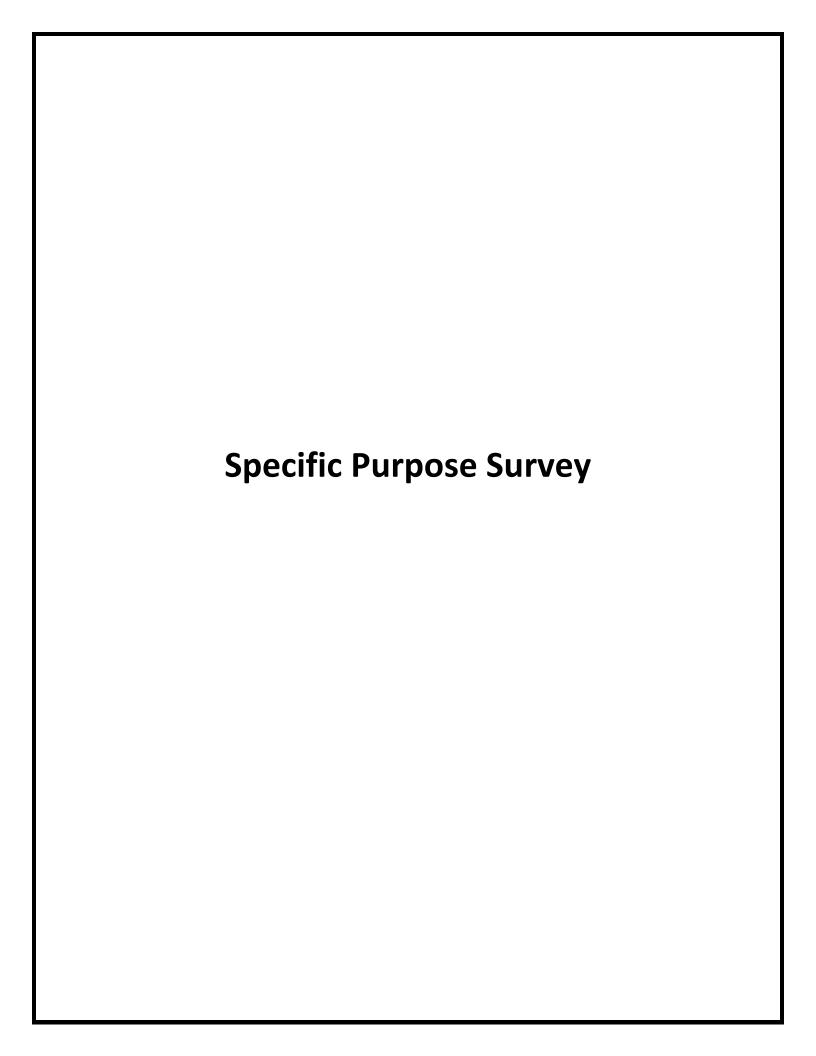
Annual Reports

No Annual Reports Filed

Document Images

CLIBROWN - Florida Limited Liability

View Image in PDF format







ASSUMED FROM PLAT

THE NORTHWESTERLY PLAT LINE OF THE AMENDED PLAT OF VISTA DEL MAR AT S 70° 50' 51" W AS DERIVED FROM THE PLAT

ARE 90 DEGREES UNLESS OTHERWISE INDICATED

KEY WEST, FL 33040

LEGAL DESCRIPTION -

#0 GO LANE BOAT LIFT:

thence Northerly and at right angles a distance of 0.88 feet to the Point of Beginning;

thence Easterly and at right angles a distance of 11 feet to a point; thence Southerly and at right angles a distance of 15 feet to a point; thence Westerly and at right angles a distance of 11 feet back to the Point of Beginning

#2 GO LANE BOAT LIFT:

Page 136 of the Monroe County Public Records and is more particularly described as follows:

of Beginning;

thence continue Northerly a distance of 15 feet to a point; thence Easterly and at right angles a distance of 11 feet to a point; thence Southerly and at right angles a distance of 15 feet to a point; thence Westerly and at right angles a distance of 11 feet back to the Point of Beginning.

SCALE: 1"=20" FIELD WORK 12/23/19

REVISION 02/15/22 1 OF 1 DRAWN BY: JM/RV CHECKED BY: RER

INVOICE #: 19121008

REECE & ASSOCIATES PROFESSIONAL SURVEYOR AND MAPPER, LB 7846

31193 AVENUE A, BIG PINE KEY, FL 33043 OFFICE (305) 872 - 1348 EMAIL INFO@REECESURVEYING.COM

LOT 4

N 70°50'51° E 11.0'

REVISION - ADDED MHWL AND RELATED NOTES 22012503 - 02/15/2022 - RV

SPECIFIC PURPOSE SURVEY MAP PART OF LOT 2, & LOT 3 VISTA DEL MAR TO ILLUSTRATE PROPOSED BOAT LIFT AREA PLAT BOOK 4, PAGE 135

MONROE COUNTY, FLORIDA

MEAN HIGH WATER LINE S 70°51'08" W 201.52' (M) AS LOCATED ON 12/23/19 FALLS ALONG VERTICAL FACE OF CONC SEAWALL

PART OF

LOT 3 (PB 4-136)

THIS SURVEY WAS PERFORMED FOR THE SOLE AND EXCLUSIVE BENEFIT OF THE PARTIES LISTED HEREIN AN SHALL NOT BE RELED UPON BY ANY OTHER ENTITY OR INDIVIDUAL WHOMSORVER, LIKEWISE, ANY GEISE OF THIS SURVEY FOR ANY PURPOSE OTHER THAN WHICH WAS ORIGINALLY INTENDED, WITHOUT THE WEITHEN PERHISSION OF THE UNDESSIGNED SURVEYOR & MAPPER, WILL BE DONE SO AT THE RISK OF THE REUSING PARTY AND WITHOUT ANY LUBBLITY TO THE UNDESSIGNED SURVEYOR & MAPPER.

LEGAL DESCRIPTIONS HAVE BEEN FURNISHED BY THE CLIENT OR HIS/HER REPRESENTATIVE. PUBLIC RECORDS HAVE NOT BEEN RESEARCHED BY THE SURVEYOR TO DETERMINE THE ACCURACY OF THESE DESCRIPTIONS NOR HAVE ADDININING ROPORTIES BEEN RESEARCHED TO DETERMINE OVERLAPS OR HIATUS

THIS SURVEY DOES NOT PURPORT TO SHOW OWNERSHIP OF WALLS OR FENCES ALONG PROPERTY LINES. ADDITIONS OR DELETIONS TO THIS SURVEY MAP BY OTHER THAN THE SIGNING PARTY OR PARTIES IS PROHIBITED WITHOUT WRITTEN CONSENT OF THE SIGNING PARTY OR PARTIES.

NOTE: MEASURED DIMENSIONS EQUAL PLATTED OR DESCRIBED DIMENSIONS UNLESS INDICATED OTHERWISE. FOUNDATIONS BENEATH THE SURFACE ARE NOT SHOWN.

EAKING BASE LIN 5 70° 50' 51" W 5 70° 56' (P&M) 191.56' (P&M)

Manuses 05:09 70.0' (D&M)

PART OF

(PB 4-136)

TOTAL CURVE (PB 4-136)

L=124.90 R=25.00 DELTA=286°15'37"

S 19°09'09" E 18.0' (D&M)

S 19°09'09" E

5.47' (D&M)

LOT 5

THE FOLLOWING IS A LIST OF ABBREVIATIONS THAT MAY BE FOUND ON THIS SHEET.

THE MHWL AS SHOWN ON THIS SURVEY MAP

WAS IDENTIFIED IN THE FIELD BY PHYSICAL EVIDENCE ON SITE SUCH AS DISCOLORATION,

VEGETATION INDICATORS, WRACK LINES OR

LINE SURVEY AND DOES NOT COMPLY WITH

CHAPTER 177, PART II, FLORIDA STATUTES.

VERTICAL FACES ALONG AN ALTERED SHORELINE. THIS IS NOT A MEAN HIGH WATER

N.E.'LY CORNER OF VISTA DEL MAR (PB 4-136) FND 1/2" IR





SCALE: 1" = 20'

BEARING BASE

ALL ANGLES DEPICTED

ADDRESS: #0 & #2 GO LANE

On the Island of Key West, Monroe County, Florida, and a part of Lot 3 according to the amended Plat of Vista del Mar recorded in Plat Book 4 Page 136 of the Monroe County Public Records and is more particularly described as follows:

Commencing at the northwesterly corner of said Lot 3 then Easterly along the Northerly line of said Lot 3 a distance of 65.78 feet to a point;

thence continue Northerly a distance of 15 feet to a point:

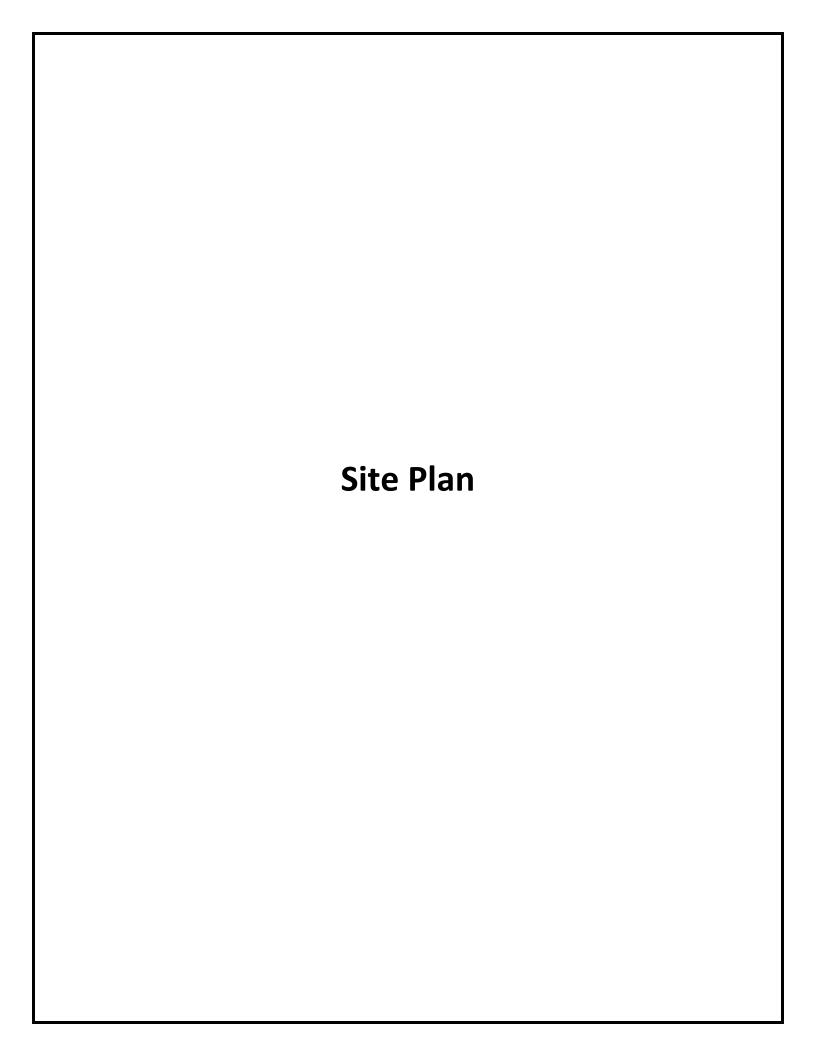
On the Island of Key West, Monroe County, Florida, and a part of Lot 2 according to the amended Plat of Vista del Mar recorded in Plat Book 4,

Commencing at the northwesterly corner of Lot 2 thence Easterly along the Northerly line of said Lot 2 a distance of 31.54 feet to a point; thence Northerly and at right angles a distance of 0.88 feet to the Point



CERTIFIED TO -

H2O OUTDOORS, LLC



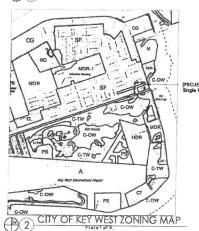
ARNOLD RESIDENCE







3 FEMA MAP



SITE PLAN

PROJECT ADDRESS: 0 GO LANE, KEY WEST, FLORIDA, 33040

SCOPE OF WORK


OVERALL PROJECT INTENT IS TO DEMOUSH THE EXISTING STRUCTURE AND BUILD NEW IN ITS STEAD, TO COMPLY WITH-FEMA REGULATIONS. ALL DEMOUTION AND NEW CONSTRUCTION DOCUMENTS ARE BY OTHERS, AND NOT INCLUDED IN THIS SCOPE OF WORK.

SPECIFIC SCOPE OF WORK INCLUDES LOCATING THE NEW STRUCTURE (BY OTHERS) ON SITE, WITH A NEW DRIVEWAY, SWALE DESIGN AS REQUIRED, AND SITE CALCULATIONS. EXISTING HARDSCAPE IS TO BE RECONFIGURED TO ACCOMMODATE NEW WORK.

SHEET INDEX

COVER, SITE INFORMATION MAPS, AND SCOPE OF WORK

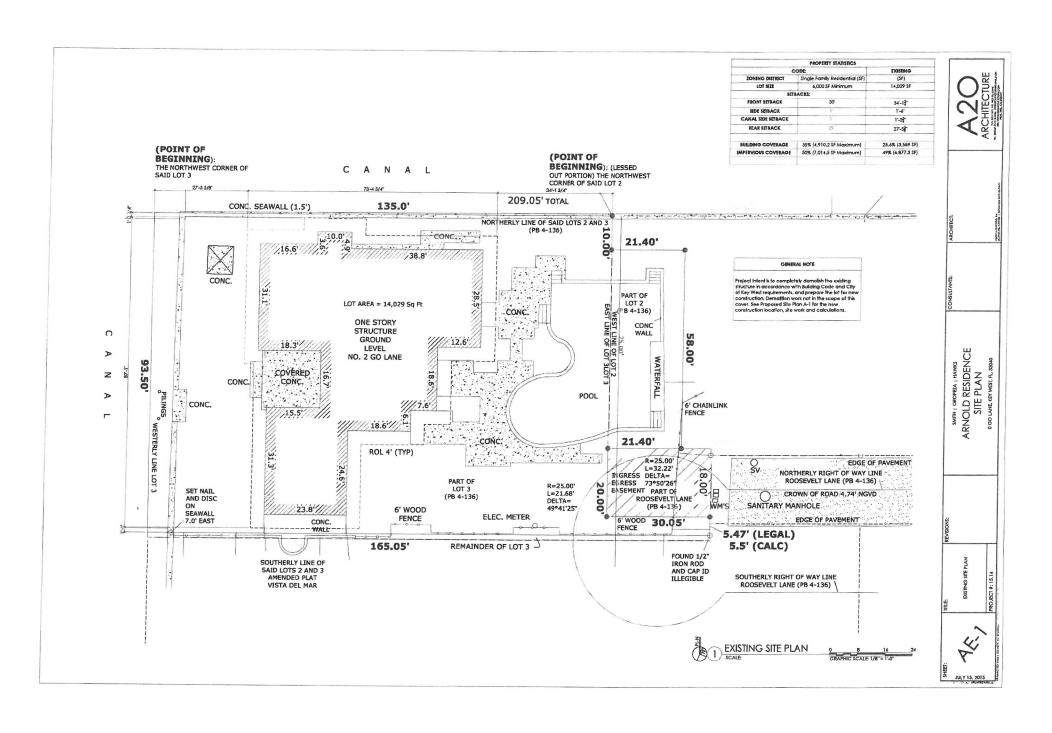
EXSTING SITE PLAN
PROPOSED SITE PLAN
SWALE DESIGN AND CALCULATIONS

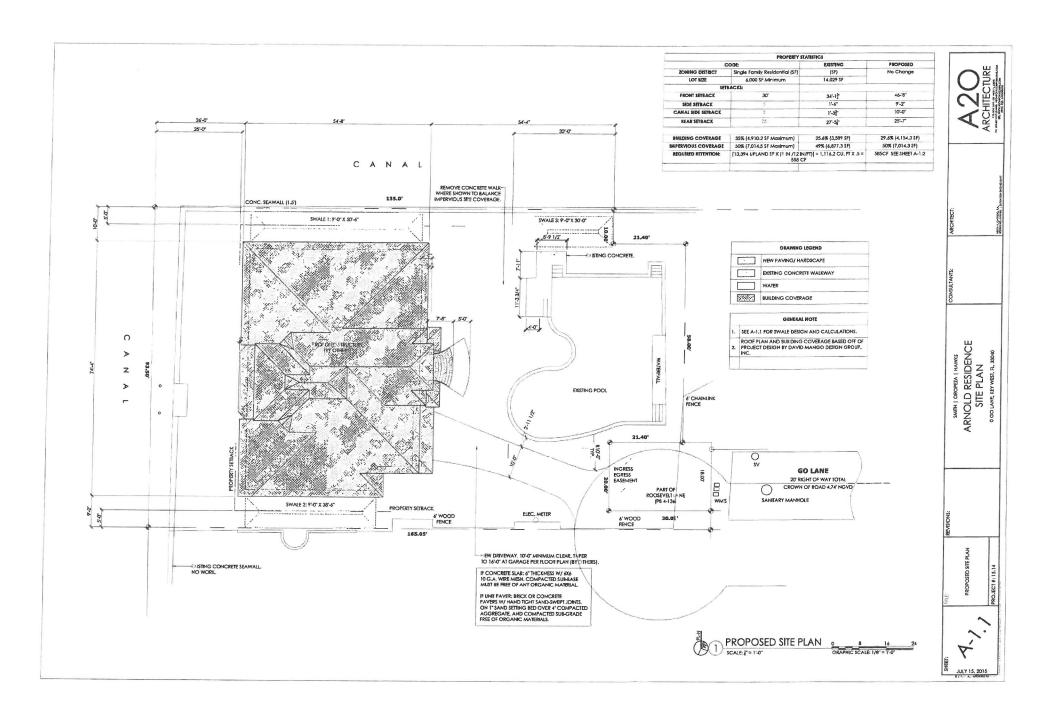


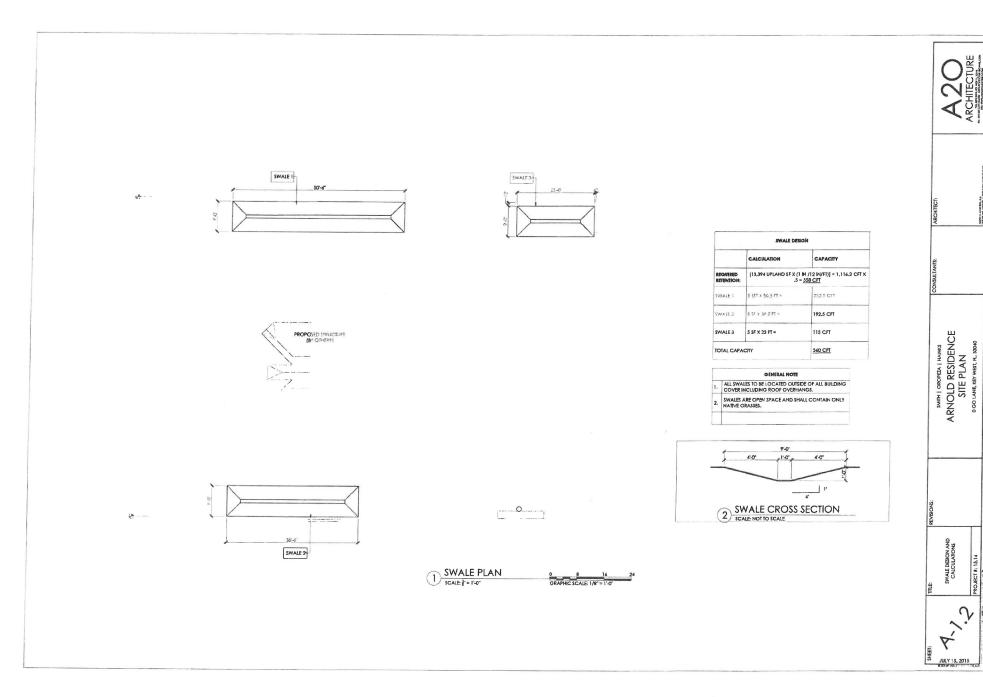
SMITH I OROPEZA I HAWKS ARNOLD RESIDENCE SITE PLAN

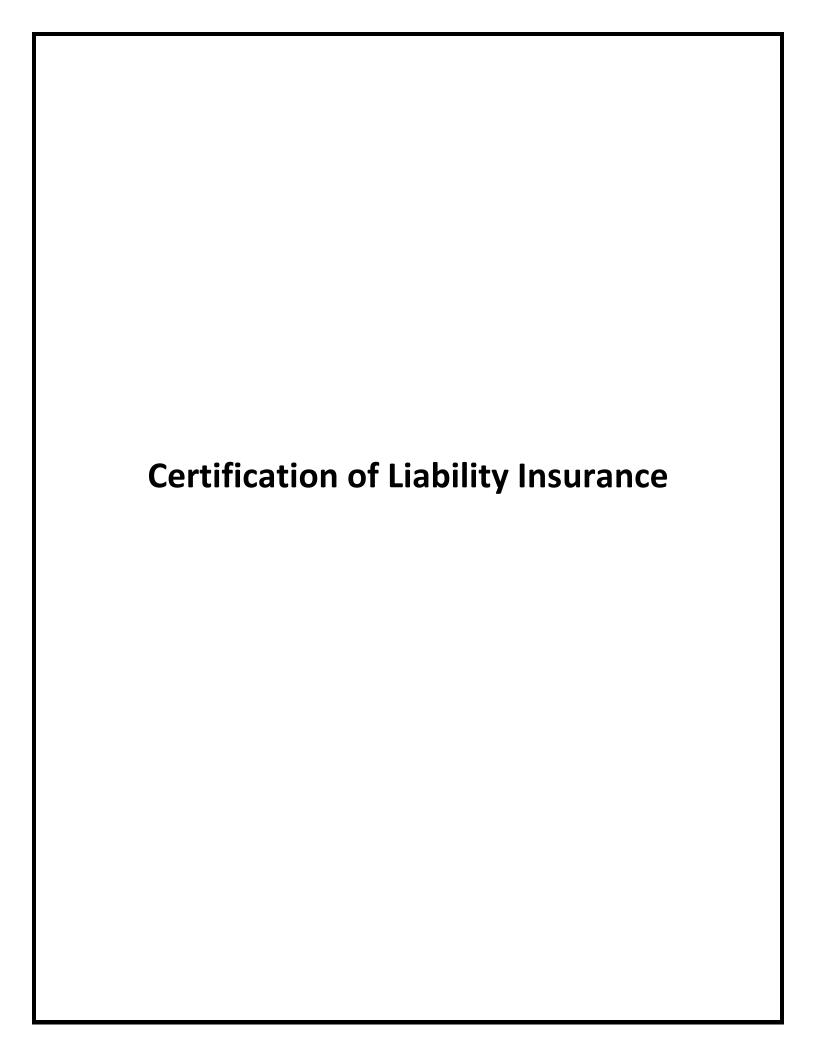
(1)

JULY 15, 2015











CERTIFICATE OF LIABILITY INSURANCE DATE (MM/DD/YYYY) THIS CERTIFICATE IS ISSUED AS A MATTER OF INFORMATION ONLY AND CONFERS NO RIGHTS UPON THE CERTIFICATE HOLDER. THIS CERTIFICATE DOES NOT AFFIRMATIVELY OR NEGATIVELY AMEND, EXTEND OR ALTER THE COVERAGE AFFORDED BY THE POLICIES BELOW. THIS CERTIFICATE OF INSURANCE DOES NOT CONSTITUTE A CONTRACT BETWEEN THE ISSUING INSURER(S), AUTHORIZED IMPORTANT: If the certificate holder is an ADDITIONAL INSURED, the policy(ies) must have ADDITIONAL INSURED provisions or be endorsed. If SUBROGATION IS WAIVED, subject to the terms and conditions of the policy, certain policies may require an endorsement. A statement on this certificate does not confer rights to the certificate holder in lieu of such endorsement(s). PRODUCER Jeff Searcy United Atlantic Insurance Group PHONE (A/C, No, Ext): (305) 748-2134 E-MAIL 3426 Duck Avenue (305) 768-0250 ADDRESS: jeff@uaigkw.com INSURER(S) AFFORDING COVERAGE Key West NAIC # FL 33040 INSURER A: Underwriters at Lloyds of London INSURED INSURER B: H2O Outdoors LLC C/O Don Patnaude INSURER C: 0 and 2 Go Ln INSURER D: INSURER E : Key West FL 33040 INSURER F **COVERAGES CERTIFICATE NUMBER:** THIS IS TO CERTIFY THAT THE POLICIES OF INSURANCE LISTED BELOW HAVE BEEN ISSUED TO THE INSURED NAMED ABOVE FOR THE POLICY PERIOD INDICATED. NOTWITHSTANDING ANY REQUIREMENT, TERM OR CONDITION OF ANY CONTRACT OR OTHER DOCUMENT WITH RESPECT TO WHICH THIS CERTIFICATE MAY BE ISSUED OR MAY PERTAIN, THE INSURANCE AFFORDED BY THE POLICIES DESCRIBED HEREIN IS SUBJECT TO ALL THE TERMS, EXCLUSIONS AND CONDITIONS OF SUCH POLICIES. LIMITS SHOWN MAY HAVE BEEN REDUCED BY PAID CLAIMS. TYPE OF INSURANCE POLICY EFF POLICY EXP POLICY NUMBER COMMERCIAL GENERAL LIABILITY LIMITS CLAIMS-MADE X OCCUR **EACH OCCURRENCE** \$ 500,000 DAMAGE TO RENTED PREMISES (Ea occurrence) Α MED EXP (Any one person) Y Y B08312RTS000086-00 7/1/2021 7/1/2022 PERSONAL & ADV INJURY GEN'L AGGREGATE LIMIT APPLIES PER: \$ PRO-JECT GENERAL AGGREGATE POLICY \$ 500,000 LOC PRODUCTS - COMP/OP AGG OTHER: \$ AUTOMOBILE LIABILITY \$ OMBINED SINGLE LIMIT ANY AUTO (Ea accident) \$ OWNED AUTOS ONLY HIRED AUTOS ONLY BODILY INJURY (Per person) SCHEDULED \$ AUTOS NON-OWNED AUTOS ONLY BODILY INJURY (Per accident) S PROPERTY DAMAGE (Per accident) **UMBRELLA LIAB** \$ OCCUR **EXCESS LIAB** EACH OCCURRENCE \$ CLAIMS-MADE AGGREGATE DED RETENTION \$ \$ WORKERS COMPENSATION AND EMPLOYERS' LIABILITY ANY PROPRIETOR/PARTNER/EXECUTIVE OFFICER/MEMBER EXCLUDED? PER STATUTE N/A (Mandatory in NH) E.L. EACH ACCIDENT If yes, describe under DESCRIPTION OF OPERATIONS below E.L. DISEASE - EA EMPLOYEE \$ E.L. DISEASE - POLICY LIMIT DESCRIPTION OF OPERATIONS / LOCATIONS / VEHICLES (ACORD 101, Additional Remarks Schedule, may be attached if more space is required) CERTIFICATE HOLDER CANCELLATION SHOULD ANY OF THE ABOVE DESCRIBED POLICIES BE CANCELLED BEFORE THE EXPIRATION DATE THEREOF, NOTICE WILL BE DELIVERED IN ACCORDANCE WITH THE POLICY PROVISIONS. CITY OF KEY WEST 1300 WHITE ST AUTHORIZED REPRESENTATIVE

KEY WEST

FL 33040



CERTIFICATE OF LIABILITY INSURANCE

DATE (MM/DD/YYYY) 05/07/2021

THIS CERTIFICATE IS ISSUED AS A MATTER OF INFORMATION ONLY AND CONFERS NO RIGHTS UPON THE CERTIFICATE HOLDER. THIS CERTIFICATE DOES NOT AFFIRMATIVELY OR NEGATIVELY AMEND, EXTEND OR ALTER THE COVERAGE AFFORDED BY THE POLICIES BELOW. THIS CERTIFICATE OF INSURANCE DOES NOT CONSTITUTE A CONTRACT BETWEEN THE ISSUING INSURER(S), AUTHORIZED REPRESENTATIVE OR PRODUCER, AND THE CERTIFICATE HOLDER.

	THE THE OR PRODUCER, AND THE CERTIFICATE HOLDER.								
	MPORTANT: If the certificate holder is SUBROGATION IS WAIVED, subject t his certificate does not confer rights to						L INSURED provisions uire an endorsement.	or be e	ndorsed.
-	DUCER	ne	certi	ncate holder in lieu of su	cn endorsement(s				
					CONTACT HOUSE			AND DESCRIPTION OF THE PARTY OF	
Ke	lly White & Associates Insurance, LLC				PHONE DO 4 DE	30-8881	FAX (A/C, No)		
P.0	D. Box 350909					whiteinsuranc	e.com		
la	cksonville				BN:	SURER(S) AFFOR	RDING COVERAGE		NAIC #
-		-		FL 32235	INSURER A: RLI Ins	urance Co AN	Best A+ XI		
INSC	IRED				INSURER B : Travele	rs Property &	Casualty Company		İ
	Lifetime Dock & Lumber, Inc.	c			INSURER C :				
	P O Box 420794				INSURER D : Everes	National Inci	Image Company		-
	Summerland Key			E1 22040	INSURER E: RLI Ins	urance Co Al	N Best A+ XI		
CO	(IPD 4 OPO			FL 33042	INSURER F :				
		IIFIC	ATE	NUMBER: LIFE210507	15110213		REVISION NUMBER:		
IN	HIS IS TO CERTIFY THAT THE POLICIES OF IDICATED NOTWITHSTANDING ANY REOL	INSL	JRAN(SENT	CE LISTED BELOW HAVE BE	EN ISSUED TO THE I	NSURED NAME	D ABOVE FOR THE POLICE	Y PERIO	00
C	ERTIFICATE MAY BE ISSUED OR MAY PER XCLUSIONS AND CONDITIONS OF SUCH P	TAIN,	THE I	MSURANCE AFFORDED BY MITS SHOWN MAY HAVE BE	THE POLICIES DESC! EN REDUCED BY PAI	THER DOCUME RIBED HEREIN D CLAIMS.	INT WITH RESPECT TO W IS SUBJECT TO ALL THE	HICH TH TERMS,	IIS
LTR	TYPE OF INSURANCE	MSD	SUBR	POLICY NUMBER	POLICY EFF	(MM/DD/YYYY)	1.00	70	
	X COMMERCIAL GENERAL LIABILITY				Delivered (11)	TOUR DOLL IN	LIM	1 40	00.000
	CLAIMS-MADE X OCCUR						DAMAGE TO RENTED	1-	00,000
l	X Protection & Indemnity						PREMISES (Es pocurrence)	\$ 50,0	
A	X Jones Act/Crew	x	x	MRP0200031	1		MED EXP (Any one person)	\$ 5,0	00
1		^	^	MARTUZUUUST	05/10/2021	05/10/2022	PERSONAL & ADV INJURY	\$ 1,0	00,000
	GENL AGGREGATE LIMÍT APPLIES PER:						GENERAL AGGREGATE	s 2,000,000	
	X POLICY PRO-						PRODUCTS - COMP/OP AGG	1,000,000	
-	OTHER						THE PARTY AND AND	\$	
	AUTOMOBILE LIABILITY						COMBINED SINGLE LIMIT	-	00,000
	X AVY AUTO				07/30/2020	07/30/2021	BODILY MUURY (Per person)	-	50,000
В	OWNED SCHEDULED AUTOS ONLY			BA3549R440				\$	
	X HIRED X NON-OWNED AUTOS ONLY				07/30/2020		PROPERTY DAMAGE		
	NOTOS ONLY					Į.	(Per accident)	S	
	UMBRELLA LIAB OCCUP	-	-					\$	
	FYDERSAME						EACH OCCURRENCE	s	
	CLAIMS-MADE						AGGREGATE	5	
-	WORKERS COMPENSATION								
	AND EMPLOYERS' LIABILITY						X PER X OTH	inches	des USL&H
D	ANY PROPRIETOR/PARTNER/EXECUTIVE N	N/A		0700000004 044				-	
-	(Mandatory in Nat)	107A	9	9700000091-211	05/10/2021	05/10/2022	E L EACH ACCIDENT	-	00,000
	If yes, describe under DESCRIPTION OF OPERATIONS below				1		E.L. DISEASE - EA EMPLOYE		00,000
			1				E.L. DISEASE - POLICY LIMIT	\$ 1,0	00,000
E	Rented/Leased Equipment	X	x	MRP0200031			Limit: (Any 1 item)	\$50	0,000
	Inventory/Office Supplies		1	WINF0200031	05/10/2021	05/10/2022	Limit:	\$35	5,000
DES	CRIPTION OF OPERATIONS IL OCATIONS INC.	1 110							
	CRIPTION OF OPERATIONS / LOCATIONS / VEHIC	LES (ACOR	D 101, Additional Remarks School	lule, may be attached if n	nore spece la req	ulrad)	-1	
Cit	y of Key West is an additional insured a ditional insured endorsement. A Waiver	s the	ir inte	erest may appear pertainin	g to ITB Project #13	-022 as requi	red by contract ness the	Maahad	blooket
Lie	ditional insured endorsement. A Waiver ibility and Workers Compensation include	of S	ubrog	ation is included on behalf	f of the City of Key \	Vest as requi	ed by contract for the M	arine G	planket
wit	bility and Workers Compensation included his 30 day notice of cancellation, except	ing t	JSL&	H per the attached blanke	l waiver of subrogati	on forms. Th	is insurance is primary	and non-	-contributory
	and any matter of ballocitation, except	100	ays t	or non-payment.					
CE	RTIFICATE HOLDER	-	-						
					CANCELLATION				
					SHOULD AND SE	W1 100 A 10 - 0 1 1 1 1			
					THE EXPIRATION	IME ABOVE D	ESCRIBED POLICIES BE O	ANCELL	ED BEFORE
	City of Key West				ACCORDANCE W	TH THE POLIC	OF, NOTICE WILL BE DELIVEY PROVISIONS	ÆRED II	N
	P.O. Box 1409						VISIONS.		
					AUTHORIZED REPRESE	NTATIVE			
	Kay Mart								
	Key West			FL 33041-1409	Kul v	Like			