

### **Application for Variance**

City of Key West, Florida • Planning Department 1300 White Street • Key West, Florida 33040 • 305-809-3764 • www.cityofkeywest-fl.gov

### Application Fee: \$2,625.25 / After-the-Fact: \$4,830.25

(includes \$310.00 advertising/noticing fee and \$110.25 fire review fee)

Please complete this application and attach all required documents. This will help staff process your request quickly and obtain necessary information without delay. If you have any questions, please call 305-809-3764.

PROPERTY DESCRIPTION: Site Address: 1905 Staples Lane, Key West	, FL 33040
Zoning District: <u>CL</u>	
Real Estate (RE) #: 00046930-00000	
Property located within the Historic District?	□Yes ズNo
Name: Trepanier and Associates, Inc. City: Key West	orized Representative Mailing Address: _1421 First St. #101  _State: FLzip: _33040  Office: 305-293-8983 Fax:
	Mailing Address: 1901 Flagler State: FL Zip: 33040
	Office: 305-294-0945 Fax:
Description of Proposed Construction, Development, and The project proposes to construct a new single	e-family home.
List and describe the specific variance(s) being requeste	ed:
Setbacks and Building Coverage. Please see attached for detailed descriptions. Covariances for the existing nonconforming lot.	Out of an abundance of caution, we also included
Are there any easements, deed restrictions or other end of the second of	

Variance application REV: 9.21.21 1 | P a g e

Will any work be within the dripline (canopy) of any tree on or off the property?	□Yes	XNo
If yes, provide date of landscape approval, and attach a copy of such approval.		
Is this variance request for habitable space pursuant to Section 122-1078?	X¥Yes	□No

**Please fill out the relevant Site Data in the table below.** For Building Coverage, Impervious Surface, Open Space and F.A.R. *provide square footages and percentages.* 

	:	Site Data Table		
	Code Requireme nt	Existing	Proposed	Variance Request
Zoning				
Flood Zone				
Size of Site				
Height				
Front Setback				
Side Setback				
Side Setback				
Street Side Setback		$\square$ See attache	ed	
Rear Setback			 	
F.A.R				
Building Coverage				
Impervious Surface				
Parking				
Handicap Parking				
Bicycle Parking				
Open Space/ Landscaping				
Number and type of units				
Consumption Area orNumber of seats				

This application is reviewed pursuant to Section 90-391 through 90-397 of the City of Key West Land Development Regulations (LDRs). The City's LDRs can be found in the Code of Ordinances online at <a href="http://www.municode.com/Library/FL/Key">http://www.municode.com/Library/FL/Key</a> West under Subpart B.

Variance application REV: 9.21.21 2 | P a g e

<sup>\*</sup>Please note, variances are reviewed as quasi-judicial hearings, and it is improper for the owner or applicant to speak to a Planning Board member or City Commissioner about the hearing.

### **Standards for Considering Variances**

Before any variance may be granted, the Planning Board and/or Board of Adjustment must find all of the following requirements are met: Please print your responses.

1. Existence of special conditions or circumstances. That special conditions and circumstances exist which are peculiar to the land, structure or building involved and which are not applicable to other land, structures, or buildings in the same zoning district.

Special conditions exist which are peculiar to this property. This is a nonconforming lot, which predates the current code and comprehensive plan; it contains enough density for a single-family home, but the size of the setbacks in the CL make building on the lot an unreasonable use of the land without the benefit of variances.

2. Conditions not created by applicant. That the special conditions and circumstances do not result from the action or negligence of the applicant.

Conditions were not created by applicant. The property has been in its current configuration since at least 1982, which predates the current code and comprehensive plan. The applicant purchased the property in 2021.

3. Special privileges not conferred. That granting the variance(s) requested will not confer upon the applicant any special privileges denied by the land development regulations to other lands, buildings, or structures in the same zoning district.

Special privileges will not be conferred upon the granting of the variance(s). The property has density for one single-family home and the applicant is seeking one single-family home. The variances will allow the property owner reasonable use of the land in a similar manner as other residential lots in the immediate area.

4. Hardship conditions exist. That literal interpretation of the provisions of the land development regulations would deprive the applicant of rights commonly enjoyed by other properties in this same zoning district under the terms of this ordinance and would work unnecessary and undue hardship on the applicant.

Hardship conditions exist. The literal interpretation of the land development regulations will prevent reasonable use of the land.

5. Only minimum variance(s) granted. That the variance(s) granted is/are the minimum variance(s) that will make possible the reasonable use of the land, building or structure.

Only the minimum variance(s) are requested that would permit the applicant the opportunity to reasonably use the land. In this by building a single-family home intended to house employees of the owners' business in a safe and respectful manner including life-safety access to and around the structure.

Revised by applicant agent: 03/17/2023

Variance application REV: 9.21.21 3 | P a g e

6. Not injurious to the public welfare. That granting of the variance(s) will be in harmony with the general intent and purpose of the land development regulations and that such variances will not be injurious to the area involved or otherwise detrimental to the public interest or welfare.

Granting of the variance(s) is not injurious to the public welfare and will be in harmony with the general intent and purpose of the LDRs, and will not be detrimental to the public interest or welfare. The character of the immediate neighborhood is single-family, two-family, multi-family housing, occupied primarily by local working people.

7. Existing nonconforming uses of other property shall not be considered as the basis for approval. That no other nonconforming use of neighboring lands, structures, or buildings in the same district, and that no other permitted use of lands, structures or buildings in other districts shall be considered grounds for the issuance of a variance.

This application does not rely on other nonconforming lots and structures as justificiation.

### The Planning Board and/or Board of Adjustment shall make factual findings regarding the following:

- That the standards established in Section 90-395 have been met by the applicant for a variance.
- That the applicant has demonstrated a "good neighbor policy" by contacting or attempting to contact all noticed property owners who have objected to the variance application, and by addressing the objections expressed by these neighbors. Please describe how you have addressed the "good neighbor policy."

Revised by applicant agent: 03/17/2023

Variance application REV: 9.21.21 4 | P a g e

REQUIRED SUBMITTALS: *All* of the materials listed below must be submitted in order to have a complete application. Applications will not be processed until all materials are provided. Please submit one (1) paper copy of the materials to the Planning Department and one (1) electronic version in PDF format.

Correct application fee, made payable to "City of Key West." M ĽΧ Pre-application meeting form X Notarized verification form signed by property owner or authorized representative. Notarized authorization form signed by property owner, if applicant is not the owner. X Copy of recorded warranty deed X Monroe County Property record card X Signed and sealed survey (Survey must be within 10 years from submittal of this application) Sign and sealed site plan (sign and sealed by an Engineer or Architect) X Floor plans X Any additional supplemental information necessary to render a determination related to the variance request

Variance application REV: 9.21.21 5 | P a g e

### **Pre-Application Meeting Notes**

City of Key West, Florida • Planning Department • 1300 White Street • Key West, Florida 33040 • 305-809-3764 • www.cityofkeywest-fl.gov

Meeting Date: $8$	/30/22 Zoning District: CL
Address/Location	:1905 Staples Lane
Request: Con	struct Single-Family Home on Vacant Lot
Type of Application	variance Variance
Attendees:Zo	oe Porter & Thomas Francis-Siburg
Notes:	No notes were provided by staff to applicant following the pre-application meeting
	following the pre-application meeting
_	

### VARIANCE SPECIFICS 1905 STAPLES

### 1. Side Setbacks – 15ft required, 6ft proposed

(Variance to Sec. 122-390(6)b., of 9 ft from the side setback of 15 ft required to the 6 ft proposed.)

### 2. Rear Setback – 10ft required, 5ft proposed

(Variance to Sec. 122-390(6)a., of 5 ft from the minimum rear setback of 10 ft (or 20% of lot depth for buildings over 25 ft in height) required to the 5 ft proposed.)

## EASSOCIATES INC LAND USE PLANNING DEVELOPMENT CONSULTANTS

Revised March 17, 2023

### 3. Front Setback

(Variance to Sec. 122-390(6)a., of 5 ft from the minimum front setback of 10 ft (or 20% of lot depth for buildings over 25 ft in height) required to the 5 ft proposed.)

### 4. Building Coverage


(Variance to Sec. 122-390(4)a., of 8.7% from the maximum 40% building coverage to the 48.7% proposed.)

### 5. Nonconforming Lot – *Out of an abundance of caution we include variances for the existing non-conforming lot*.

(Variance to Sec. 122-390(5), of 7,450 sq ft from the minimum lot size of 10,000 sq ft to the 2,550 sq ft existing.

Variance to Sec. 122-390(5)a, of 19 ft from the minimum lot width of 70 ft to the 51 ft width existing. Variance to Sec. 122-390(5)b, of 50 ft from the minimum lot depth of 100 ft to the 50 ft depth existing.)

Site Data Table	Required	Existing	Proposed	Compliance
Zoning	CL	CL	No Change	Complies
FLUM	GC	GC	No Change	Complies
FEMA	AE7	AE7	No Change	Complies
Site Size	10,000 sq ft	2,550 sq ft	No Change	Nonconforming
Lot Width	70 ft	51 ft	No Change	Nonconforming
Lot Depth	100 ft	50 ft	No Change	Nonconforming
Height	40 ft	0 ft	38.8 ft	Complies
Building Coverage	40% (1,020 sq ft)	0% (0 sq ft)	48.7% (1,242 sq ft)	Variance (222 sq ft)
Impervious Surface	60% (1,530 sq ft)	12.5% (320 sq ft)	48.7% (1,242 sq ft)	Complies
Open Space	35% (893 sq ft)	87.5% (2,230 sq ft)	48.9% (1,248 sq ft)	Complies
Landscaping	20% (510 sq ft)	87.5% (2,230 sq ft)	48.9% (1,248 sq ft)	Complies
Density	16 du/ac (1 du)	1 du	1 du	Complies
FAR	0.8 (2,040 sq ft)	0.0 (0 sq ft)	0.0 (0 sq ft)	Complies
Front Setback	25 ft or as an alternative 20% of lot depth for buildings over 25 ft in height (10 ft)	NA	5 ft	Variance
Side Setbacks	15 ft or 10% of lot width up to a max. of 20 ft, whichever is greater (15 ft)	NA	6 ft	Variance
Rear Setback	25 ft or as an alternative 20% of lot depth for buildings over 25 ft in height (10 ft)	NA	5 ft	Variance
Auto Parking	1 space per 300 sq ft of office space and 1 space per du (2 spaces)	NA	4 spaces	Complies
Bike Parking	25% auto requirement for office space and no requirement for du (0.3 spaces)	NA	4 spaces	Complies





HH 149093
Commission Number, if any

### City of Key West Planning Department

### **Authorization Form**

(Where Owner is a Business Entity)

Please complete this form if someone other than the owner is representing the property owner in this matter. Please Print Name of person with authority to execute documents on behalf of entity Name of office (President, Managing Member) of LW Empire LLC

Name of owner from deed authorize Owen Trepanier & Associates, Inc.
Please Print Name of Representative to be the representative for this application and act on my/our behalf before the City of Key West. Signature of person with authority to execute documents on behalf of entity owner Subscribed and sworn to (or affirmed) before me on this Name of person with authority to execute documents on behalf of entity owner as identification. He/She is personally known to me or has presented Nikita L. Stange Nikita L. Stange Name of Acknowledger typed, printed or stumped State of Florida Comm# HH149093 Expires 7/5/2025

# **SUN BIZ DOCUMENTATION**



Department of State / Division of Corporations / Search Records / Search by Entity Name /

### **Detail by Entity Name**

Florida Limited Liability Company

KW EMPIRE LLC

**Filing Information** 

 Document Number
 L11000010762

 FEI/EIN Number
 27-4655456

 Date Filed
 01/26/2011

**Effective Date** 

01/25/2011 FL

State

Status ACTIVE

Last Event LC AMENDMENT

Event Date Filed 11/28/2011

**Event Effective Date** 

NONE

Principal Address

1901 FLAGLER AVE. KEY WEST, FL 33040

Changed: 11/28/2011

**Mailing Address** 

1901 FLAGLER AVE. KEY WEST, FL 33040

Changed: 11/28/2011

Registered Agent Name & Address

ZUELCH, CHRISTIAN M 3144 Northside Drive, #101. Key West, FL 33040

Address Changed: 01/30/2019

Authorized Person(s) Detail

Name & Address

Title MGRM

POULIOT, DAVID E 1901 FLAGLER AVE. KEY WEST, FL 33040

### Title MGRM

POULIOT, OKSANA 1901 FLAGLER AVE. KEY WEST, FL 33040

### **Annual Reports**

Report Year	Filed Date
2019	01/30/2019
2020	01/17/2020
2021	01/26/2021

### **Document Images**

01/26/2021 ANNUAL REPORT	View image in PDF format
01/17/2020 ANNUAL REPORT	View image in PDF format
01/30/2019 ANNUAL REPORT	View image in PDF format
01/18/2018 ANNUAL REPORT	View image in PDF format
04/13/2017 ANNUAL REPORT	View image in PDF format
01/27/2016 ANNUAL REPORT	View image in PDF format
01/15/2015 ANNUAL REPORT	View image in PDF format
03/11/2014 ANNUAL REPORT	View image in PDF format
06/11/2013 ANNUAL REPORT	View image in PDF format
01/24/2012 ANNUAL REPORT	View image in PDF format
11/28/2011 LC Amendment	View image in PDF format
01/26/2011 Florida Limited Liability.	View image in PDF format

166130W S66033

Ohia

TUTBLAND HELL STEED ST. S. DAY OF STEED STORY

7

Indenture,

Where cruzel herein, the term "horty" shall technic the heits, personal representatives, uncerana and or sastgued his crapertists parts of heits, the use of the impaint mouher shall include the pland. On one of the plands the angulates and the plands include the discount of the pland include all graders, and if need, the term "near" legal to the discount of the need herein described if more than any.

3 CANO, his wife day of JOSEPH G. CANO and MARIAN

D. 1986

in the State of

of the County of FLORLDA of the first part, and TOM SAWYER, his wife TOM SAWYER and DEBRA V. SAWYER, his wife whose address is: #6 Nassau Lane, Key West, Florida 33040 of the County of MONROE in the State of FLORLDA party of the second part,

065594

Lots Hes. The U Fart of Lot the Class, according Book I, Eage 4, more particulations at the point of boundary line of

FILED FOR RECORD

'86 DEC 11 P4:36

GREAT AMERICAN TITLE & MORTGAGE CO. 1217 WHITE STREET, KEY WEST, FL 33040 305-294-3451 FL

(SEE REVENCE HERODE)
And the said party of the first part does hereby fully warrant the title to said land, and will defend the same against the lawful claims of all persons whomsoever.

In things the hard party of the first party of the first part has hereunto set his hand and seal the day and year first above written.

Market Ball Belluered in Gur Fresence: 2.2

Joseph & Com PART STO OF DE

L.S. L.S.

State of Morida

County of

appeared before me, an officer duly authorized to 3 Merson Certify That on this day personally administer oaths and take acknowledgments, and MARIAN R. CAND

to me well known and known to me to be the individual 8 described in and who executed the foregoing dead, and "Chey," Chey, and "Chey, executed the same freely and voluntarity for the purposes therein expressed.

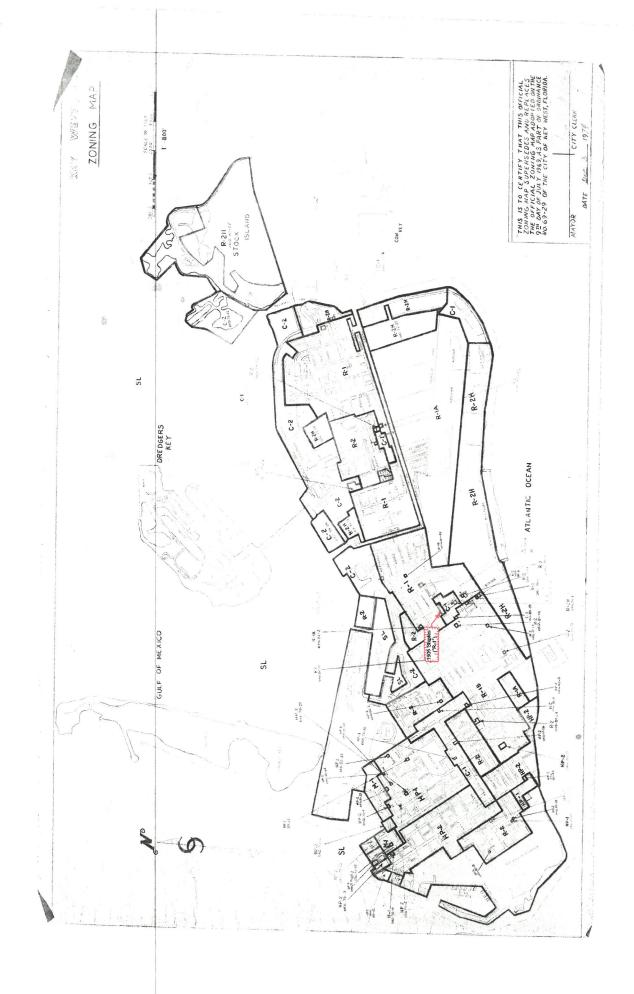
County of the foreign way hand and official seal at the county of the , A. D. 19 86. 9

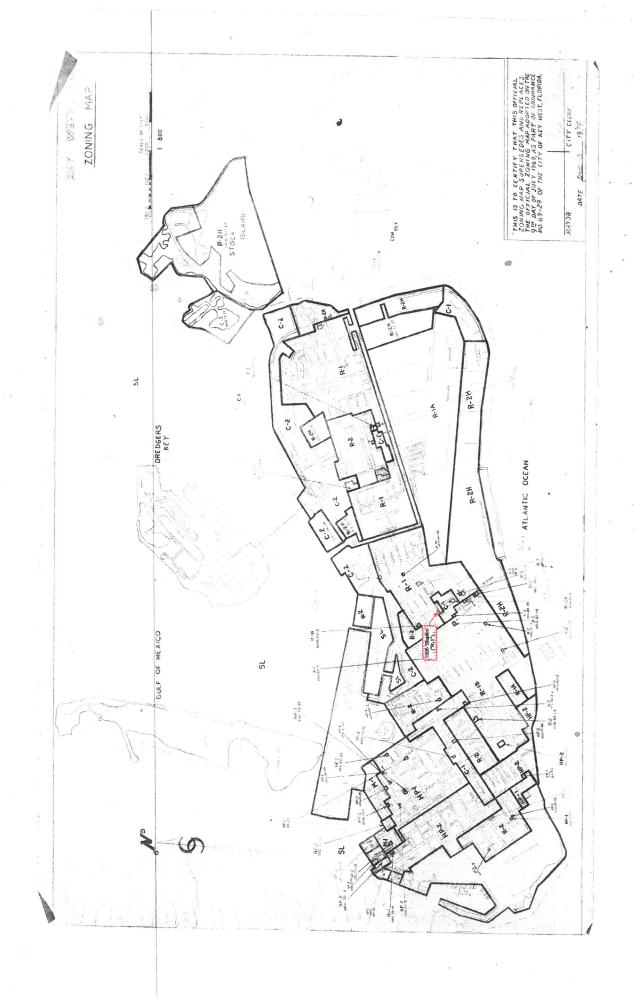
Notary Public, Stato of Florida Sonniusion Expires March 20, 1990 Sondo Thru froy full Haven.co lite. My Commission Ex


X Santana Notary Public

https://or.monroe-clerk.com/LandmarkWeb/search/index?theme=.blue&section=searchCriteriaBookPage&quickSearchSelection=#

Received in Office Tools In Mario Verified Tools In Mario Verified Tools In Court In Court Court RE 0 9 9 5 PAGE 19 9 2 465596 VELLEVCL OF DESCRIPTION









### Disclaimer

The Monroe County Property Appraiser's office maintains data on property within the County solely for the purpose of fulfilling its responsibility to secure a just valuation for ad valorem tax purposes of all property within the County. The Monroe County Property Appraiser's office cannot guarantee its accuracy for any other purpose. Likewise, data provided regarding one tax year may not be applicable in prior or subsequent years. By requesting such data, you neerby understand and agree that the data is intended for ad valorem tax purposes only and should not be relied on for any other purpose.

By continuing into this site you assert that you have read and agree to the above statement.

### Summary

Parcel ID 00046930-000000 1047538 Account# 1047538 Property ID Millage Group 10KW

Location 1905 STAPLES Ave, KEY WEST

Address

KW KW REALTY CO'S FIRST SUB PB1-43 PT LOT 1 & PT LOT 2 SQR 16 TR 21 G26-490 Legal Description

OR439-237 OR508-877/878 OR995-1991/1992 OR3125-1513 OR3128-944

(Note: Not to be used on legal documents.)

Neighborhood 31050

Property COMMERCIAL (1000) Class

Subdivision Key West Realty Co's First Sub

Sec/Twp/Rng 05/68/25 Affordable No

Housing



1047538 1905 STAPLES AVE 8/15/05

### Owner

### **KWEMPIRE LLC**

1901 Flagler Ave Key West FL 33040

### Valuation

		2021	2020	2019	2018
+	Market Improvement Value	\$O	\$0	\$0	<b>\$</b> 0
+	Market Misc Value	\$1,601	\$1,601	\$1,601	\$1,521
+	Market Land Value	\$61,047	\$61,047	\$61,047	\$61,047
=	Just Market Value	\$62,648	\$62,648	\$62,648	\$62,568
-	Total Assessed Value	\$62,648	\$62,648	\$62,648	\$62,568
-	School Exempt Value	\$O	\$0	\$0	\$0
=	School Taxable Value	\$62,648	\$62,648	\$62,648	\$62.568

### Land

Land Use	Number of Units	Unit Type	Frontage	Depth
COMMERCIAL DRY (100D)	2,550.00	Square Foot	51	50

### Yard Items

Description	Year Built	Roll Year	Quantity	Units	Grade
CH LINK FENCE	1964	1965	1	1200 SF	1
LC UTIL BLDG	1974	1975	1	200 SF	1

### Sales

Sale Date	Sale Price	Instrument	Instrument Number	Deed Book	Deed Page	Sale Qualification	Vacant or Improved
9/28/2021	\$100	Quit Claim Deed	2341712	3128	0944	11 - Unqualified	Improved
9/13/2021	\$72,000	Warranty Deed	2339563	3125	1513	99 - Unqualified	Improved
12/1/1986	\$10,000	Warranty Deed		995	1991	Q - Qualified	Vacant

### **Permits**

Number	Date Issued	Date	Amount	Permit Type	
<b>\$</b>	₹	Completed	<b>\$</b>	₹	Notes <b>≑</b>
15-5136	1/5/2016		\$2,300	Commercial	PLUMBING FOR 1-SHAMPOO SINK, 1 TANK-LESS WATER HEATER AND 1 SMALL LIFT STATION FOR SINK DRAIN.
07-1792	4/16/2007		\$1,200	Commercial	INSTALL NEW PANEL 100AMP AND HOOK UP NEW CENTRAL A.C SYSTEM.
07-0890	2/26/2007		\$3,400	Commercial	INSTALL 3 1 TON MINI SPLIT A/C UNITS.
07-0658	2/21/2007		\$9,786	Commercial	REPLACE 7 WINDOWS 4 DOORS 7 HURRICANE SHUTTERS.
07-0500	2/1/2007		\$3,600	Commercial	INSTALL ONE 1.5 TON AND ONE 1 TON MINI-SPLIT A/C SYSTEM.
06-0788	2/9/2006	7/5/2006	\$0		RUBBER ROOFING

### View Tax Info

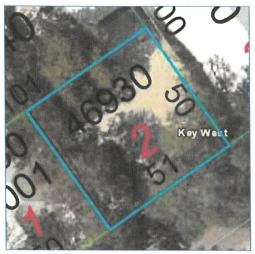
View Taxes for this Parcel

### **Photos**



1047538 1905 STAPLES AVE 8/15/05

### Мар



### **TRIM Notice**

2021 TRIM Notice (PDF)

### 2021 Notices Only

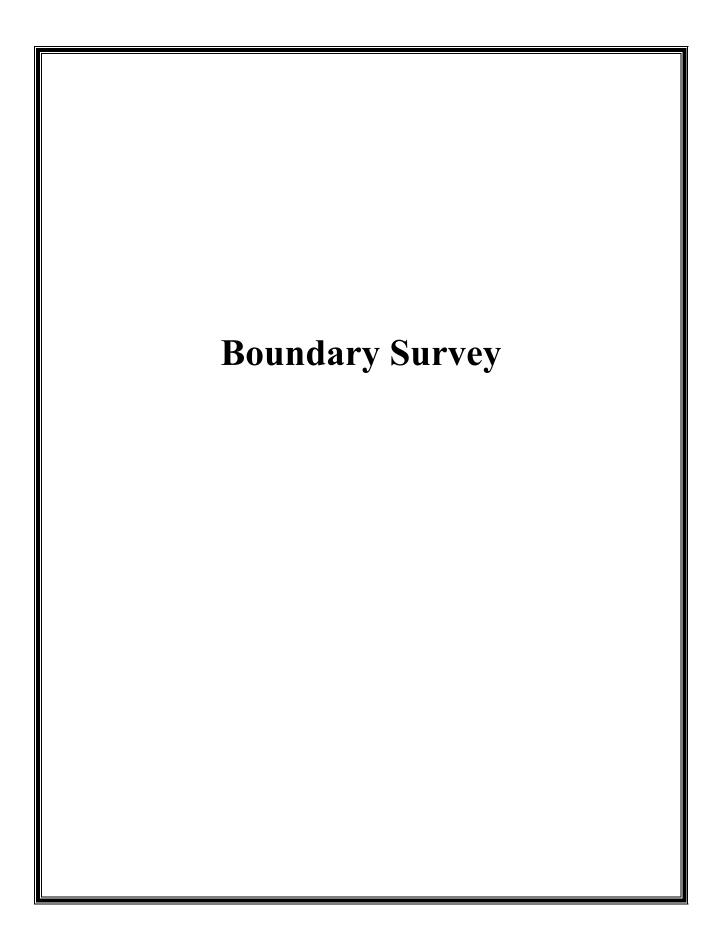
No data available for the following modules: Buildings, Commercial Buildings, Mobile Home Buildings, Exemptions, Sketches (click to enlarge).

The Monroe County Property Approiser's office mathtains data on property within the County solely for the purpose of fulfilling its responsibility to secure ajust valuation for advalorement or purposes of all property within the County. The filomose County Property Appraiser's office cannot guarantee its accuracy for any other purpose. Likewise, data provided regarding one tax year may not be applicable in prior or subsequent years. By requesting such data, you hereby understand and agree that the

User Privacy Policy GDPR Privacy Notice

Last Data Upload: 10/28/2021, 2:44:31 AM

e applicable GEOSPATIAL



### BOUNDARY SURVEY 1905 STAPLES AVE KEY WEST, FL 33040

SURVEYOR: JUAN C. MELENDEZ D.B.A. ORTHOTEK

### **ACCURACY:**

THE ACCURACY OBTAINED BY MEASUREMENT AND CALCULATION OF CLOSED GEOMETRIC FIGURES WAS FOUND TO EXCEED THIS REQUIREMENT 1 FT. IN 10,000 FT. (REQUIRED)

### **BASIS OF BEARING:**

BEARING OF BASIS SHOWN, IS BASED ON THE STATE PLANE COORDINATE SYSTEM FLORIDA EAST NAD(83)-(2011)-(EPOCH 2010.0000).

### **SURVEYORS NOTES:**

OWNERSHIP IS SUBJECT TO OPINION OF TITLE.

ELEVATIONS SHOWN ON THIS SURVEY ARE REFERENCED TO THE N.G.V.D. 29 VERTICAL DATUM.

THERE MAY BE ADDITIONAL RESTRICTIONS NOT SHOWN IN THIS SURVEY THAT MAY BE FOUND IN THE COUNTY PUBLIC RECORDS.

THIS SURVEY IS FOR USE AS PER REQUEST AND NOT FOR ANY OTHER USE.

NO EXCAVATION OR DETERMINATION WAS MADE AS TO HOW THE SUBJECT PROPERTY IS SERVED BY UTILITIES. SUBSURFACE UTILITIES, INCLUDING, BUT WITHOUT LIMITATION TO PIPES, WIRES, VAULTS, BOXES, DRAIN TILES, VOIDS, CABLES AND OTHER MATERIALS AUXILIARY TO THE DELIVERY AND/OR DISPOSAL OF WATER, WASTEWATER, SEWAGE, ELECTRICITY, GAS, TELEPHONE SERVICE, CABLE TELEVISION. AS THEY MAY EXIST WITHIN, UPON, ACROSS OR ABUTTING THE SUBJECT PROPERTY WERE NOT LOCATED. SURFACE STRUCTURES AS THEY MAY EXIST WITHIN, UPON, ACROSS OR ABUTTING THE SUBJECT PROPERTY WERE NOT LOCATED UNLESS OTHERWISE SHOWN ON THE SURVEY MAP.

WELL-IDENTIFIED FEATURES AS DEPICTED ON THE SURVEY MAP WERE MEASURED TO AN ESTIMATED HORIZONTAL POSITIONAL ACCURACY OF 1/10 FOOT, UNLESS OTHERWISE SHOWN.

DATE OF FIELD SURVEY 12/2/2021

### **CERTIFIED TO:**

ONE CALL CONSTRUCTION

### **LEGAL DESCRIPTION**

ON THE ISLAND OF KEY WEST AND KNOWN ON THE KEY WEST REALTY CO.'S FIRST SUBDIVISION OF PART OF TRACT 21, AND LOTS 1,2,3,4,5., ISLAND OF KEY WEST, AS PART OF LOTS (1) AND (2) IN BLOCK SIXTEEN (16) ACCORDING TO A DIAGRAM OF SAID SUBDIVISION, RECORDED IN PLAT BOOK 1 PAGE 43, MONROE COUNTY RECORDS MORE PARTICULAR DESCRIBE BY MEETS AND BOUND AS FOLLOWS:

BIGGING AT THE POINT OF INTERSECTION OF THE EASTERLY RIGHT-OF-WAY BOUNDARY LINE OF FIRST STREET WITH THE NORTHERLY RIGHT-OF-WAY BOUNDARY LINE OF STAPLE AVENUE AND THENCE NORTHEASTERLY ALONG THE NORTHERLY RIGHT-OF-WAY OF STAPLE AVENUE FIFTY (50) FEET TO THE POINT OF BEGINNING; THENCE CONTINUE NORTHEASTERLY ALONG THE NORTHEASTERLY RIG-OF-WAY LINE OF STAPLE AVENUE FOR FIFTY-ONE (51) FEET TO THE NORTHEAST CORNER OF SAID LOT TWO (2); THENCE NORTHWESTERLY AT A RIGHT ANGLE ALONG THE BOUNDARY LINE BETWINE LOT TWO (2) AND LOT THREE(3) FIFTY (50) FEET; THENCE SOUTHWESTERLY AT A RIGHT ANGLES FIFTY (5) FEET TO THE POINT OF BEGINNING.

### LEGEND

SIGN

SIGN

CATCH BASIN GRATES

TRAFFIC SIGNAL POLE

M MANHOLE STORM

T) MANHOLE TELEPHONE

HANDICAP ACCESS RAMPS

FIRE HYDRANT

VALVE SANITARY

MANHOLE SANITARY

₩ VALVE

(S)

V) UTILITY PEDESTAL TELEVISION

WATER METER

PEDESTRIAN CROSSING SIGNAL

POLE POWER

IRRIGATION CONTROL BOX

CG1 VALVE GAS

MANHOLE ELECTRICITY

多 SPOT LIGHT

W) MANHOLE WATER

← GUY WIRE ANCHOR

HEADWALL

T TELEPHONE BOX

TRAFFIC SIGNAL CONDUIT

E ELECTRICAL BOX CONDUIT

© CLEANOUTS

MONITORING WELL

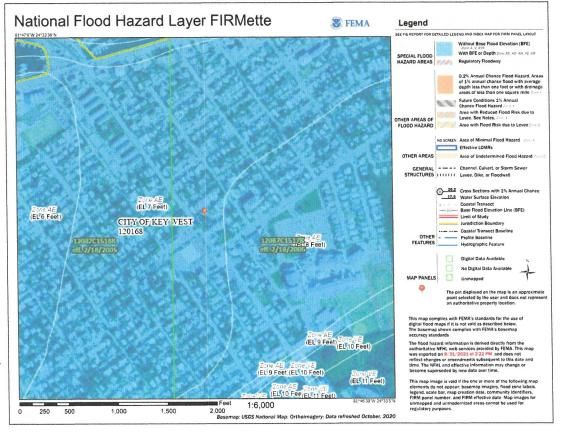
MAIL BOX

SI VALVE SANITARY

TREE

PINE

F PALM



### FLOOD NOTE:

By graphic plotting only, this property is in Zone(s) "AE" of the Flood Insurance Rate Map, Community Panel No.12087C1517K, which bears an effective date of 02/18/2005 and is not in a Special Flood Hazard Area.

### PROFESSIONAL SURVEYOR AND MAPPER CERTIFICATE

I HEREBY CERTIFY: THAT THE ATTACHED BOUNDARY SURVEY OF THE PROPERTY DESCRIBED IS TO THE BEST OF MY KNOWLEDGE AND BELIEF ACCURATE AS RECENTLY SURVEYED UNDER MY DIRECTION; AND THAT THIS SURVEY MEETS THE MINIMAL TECHNICAL STANDARD SET BY THE FLORIDA BOARD OF LAND SURVEYORS AS SET FORTH IN RULE 5J-17 OF THE FLORIDA ADMINISTRATION CODE.

### JUAN C. MELENDEZ

PROFESSIONAL SURVEYOR AND MAPPER LB7920 LS6721

THIS SURVEY IS NOT VALID WITHOUT THE SIGNATURE AND RAISED/DIGITAL SEAL OF A FLORIDA REGISTERED PROFESSIONAL SURVEYOR AND MAPPER.

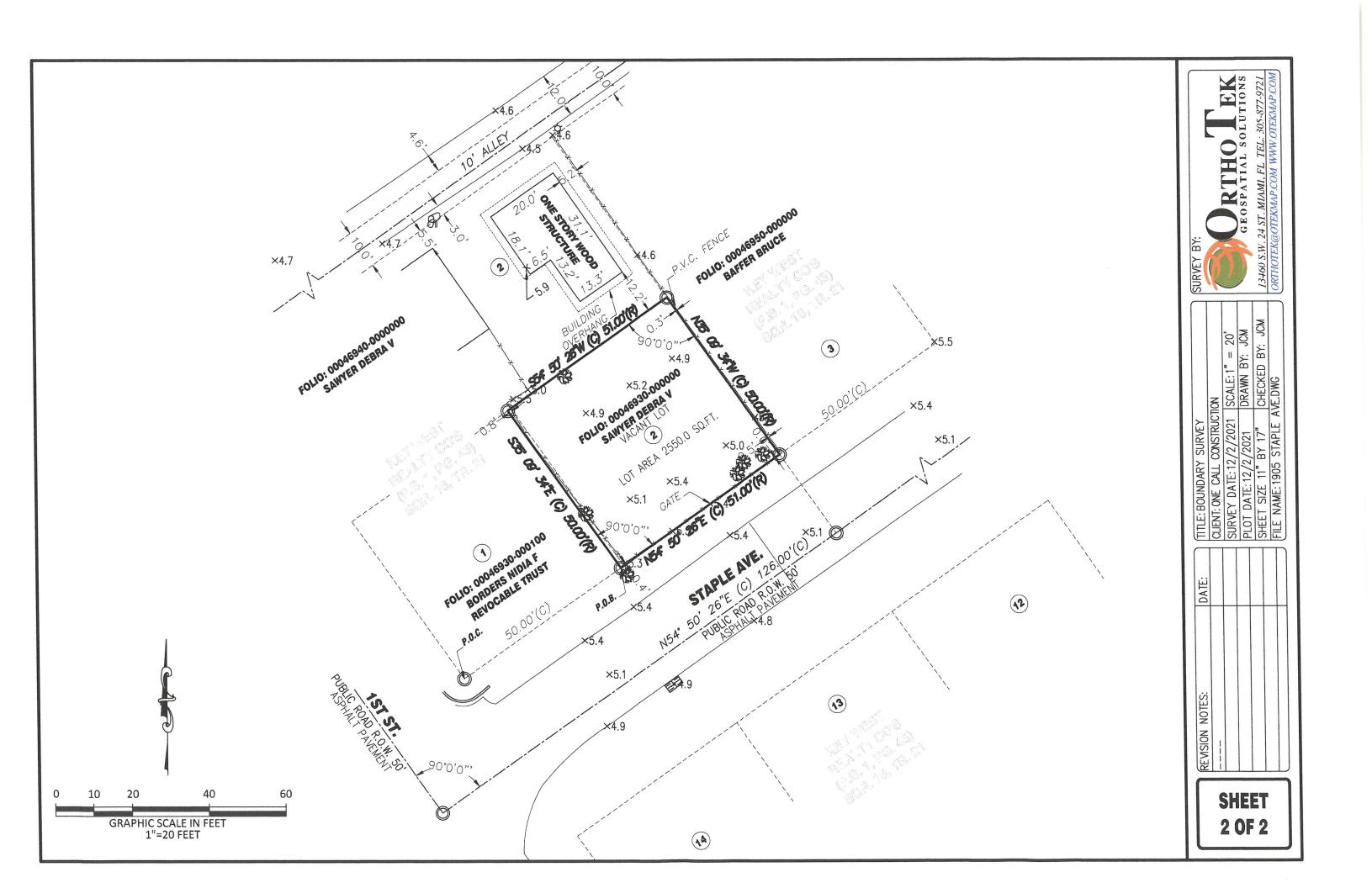
SURVEY BY:


GEOSPATIAL SOLUTIONS
13460 S.W. 24 ST. MIAMI, FL TEL: 305-877-9721

TITLE: BOUNDARY SURVEY
CLIENT: ONE CALL CONSTRUCTION
SURVEY DATE: 12/2/2021 SCALE: 1" = 20"
PLOT DATE: 12/2/2021 DRAWN BY: JCM
SHEET SIZE 11" BY 17" CHECKED BY: JCM
FILE NAME: 1905 STAPLE AVE. DWG

REVISION NOTES: DATE

SHEET 1 OF 2





### VARIANCE PERMIT APPLICATION FOR 1905 STAPLES AVE



SITE LOCATION

LOCATION MAP:

PROJECT LOCATION: 1905 STAPLES AVE, KEY WEST, FL 33040

CLIENT:
ONE CALL CONSTRUCTION







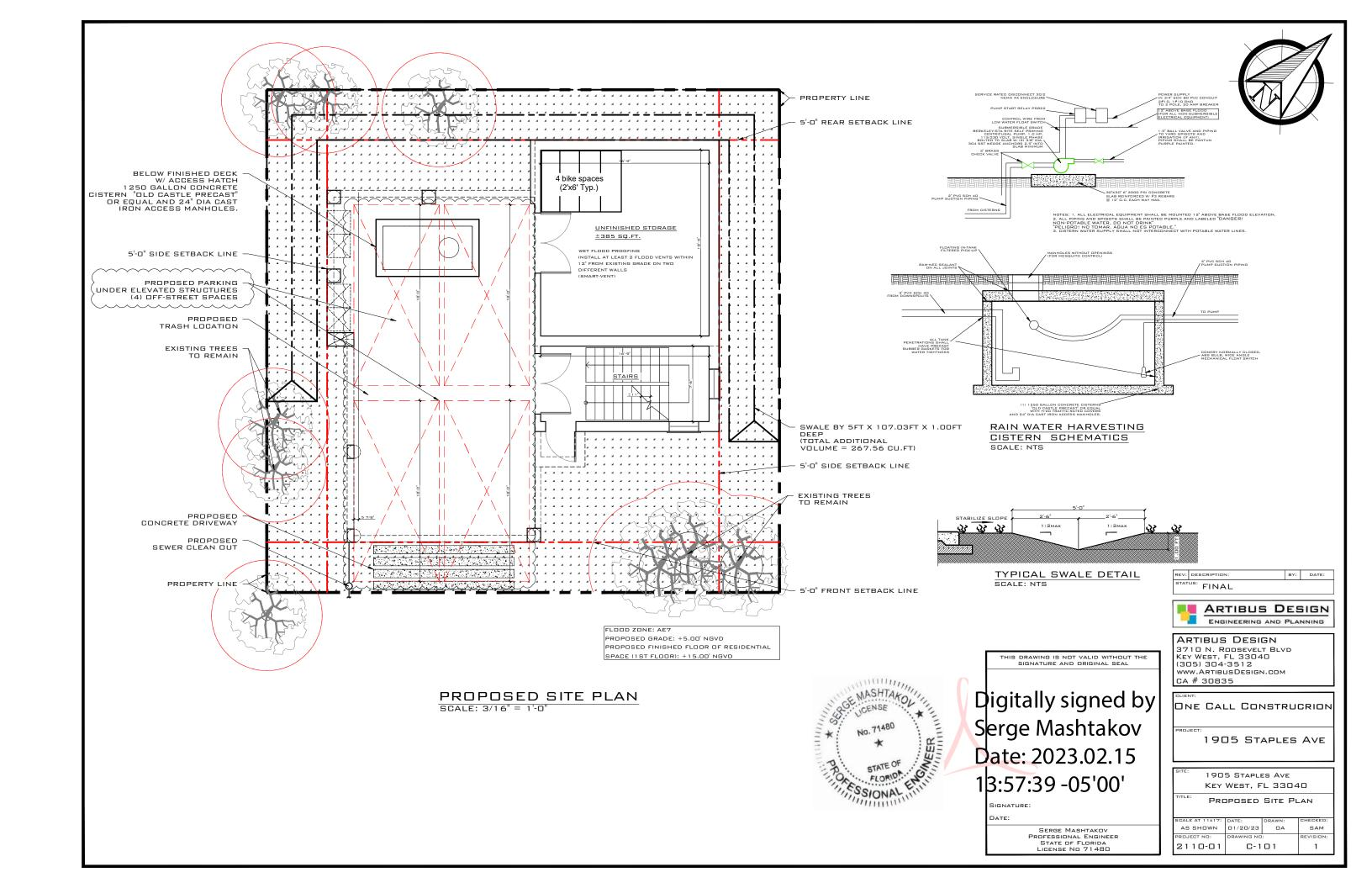
ARTIBUS DESIGN
3710 N. ROOSEVELT BLVD
KEY WEST, FL 33040
(305) 304-3512
www.ARTIBUSDESIGN.COM
CA # 30835

ONE CALL CONSTRUCTION

PROJECT:

1905 STAPLES AVE

| SITE: 1905 STAPLES AVE | KEY WEST, FL 33040 | TITLE: COVER | SCALE AT 11x17: DATE: DRAWN: CHECKED: AS SHOWN 01/20/23 DA SAM PROJECT NO: DRAWING NO: REVISION: 2110-01 G-100 1





### MONROE COUNTY

### RESIDENTIAL STORMWATER RETENTION CALCULATION SHEET

a. Determine Ir	AU CONTRACT		- 2	I a				ement:	1	
Roof/slabs	Α	0.0	",	Sidewalks	9	D	0.00	ft		
Decks / Patios	В	0.0	U ft	Pool/Deck	K	E	0.00	ft		
Driveways	С	0.0	- 10	Other		F	0.00	ft		
Impervious C			Comment III Various III Valley	The state of the s	and the second second second	all of a Control of	- 11h / 2 - / - / - / - / - / - / - / - / - /		0.00	1a
b. Determine N				17-1-1-1			The second second second	ment:	1	
Roof/slabs	Α	1,239	.73 ft	Sidewalks	78	D	0.00	ft		
Decks / Patios	В		ft	Pool/Deck	<	E	0.00	ft		
Driveways	С	46.6	64 ft <sup>*</sup>	Other		F	0.00	ft		
Impervious C	Covera	ige PRC	POSED	with impr	roveme	nt (A +	B + C + E	) + E + F)	1,286.37	1b
										1
Total Imp	erviou	is cove	lage. E	XISTING +	PRUP	OSEL	(la+ib		1,286.37	
atamaina Bar						:				
Determine Per	-	1397 A	10.550.000		1997	1115-52-5	STATE OF THE PARTY	2		
1,286.37	3	ft <sup>2</sup> /			ft <sup>2</sup> =	50	.45%	2 % 0	f Impervious (	Coverag
otal Impervious Co	overage		Total Lot	Area						
		1000			į.					
Determine "Di	sturb	ed Area	a" [(114	-3(f)(2) 41				-		
2,550.00	3	ft <sup>2</sup> -	0.	00 f	ft <sup>2</sup> =	2,5	50.00	3 Di	sturbed Area	
otal Lot Area		Native	Vegetatio	n - If no BM	P enter	0"				
or the purposes of this se	ection, the						ne areas cov	ered by the	following best mana	gement
actices (BMP) shall be s	subtracted	from the ca	lculation of d	listurbed area: (	i) Forested	upland	areas/vegeta	tive buffer st	trips (both natural ar	nd manma
			which wohio	ular access or t	The state of the s		4 94	that the same and	And the second section is a second	
nich will be retained intac	ct and ove	er or through	windi venic	dial access of a	travel is not	possible	and will not	occur; and	(II) Open water surf	
		and the second of the second				A STATE OF THE PARTY OF THE PAR		and the second s	And the second s	aces and
tlands (salt marsh, butte	tonwood, r	mangroves,	or freshwate	r marsh habitat	types). It v	rill be the	responsibilit	y of the app	And the second s	aces and
tlands (salt marsh, butto at the best management	tonwood, r t practices	mangroves, s used for the	or freshwate e project are	r marsh habitat designed, cons	types). It v structed, an	rill be the	responsibilit ned properly	y of the app	And the second s	aces and
etlands (salt marsh, butto at the best management etermine Req	tonwood, r t practices uired	mangroves, s used for the	or freshwate e project are <b>Volume</b>	r marsh habitat designed, cons - Compl	types). It v structed, an <b>lete a,</b>	ill be the maintain	responsibilit ned properly	y of the app	And the second s	aces and
etlands (salt marsh, butto at the best management etermine Req a. <u>For a NEW h</u>	tonwood, r it practices uired nome wi	mangroves, s used for the	or freshwate e project are <b>Volume</b>	r marsh habitat designed, cons - Compl	types). It v structed, an <b>lete a,</b>	b, or	responsibilit ned properly	y of the app	And the second s	aces and
etlands (salt marsh, butto at the best management etermine Req	tonwood, r t practices uired	mangroves, s used for the Swale ith less to	or freshwate e project are <b>Volume</b>	r marsh habitat designed, cons - Compl	types). It v structed, an <b>lete a,</b>	ill be the maintain	responsibilit ned properly	y of the app	And the second s	aces and demonstr
etlands (salt marsh, butto at the best management etermine Req a. <u>For a NEW h</u>	tonwood, r t practices uuired nome wi	mangroves, s used for the Swale ith less to	or freshwate e project are Volume han 40%	r marsh habitat designed, cons — Compl Impervious	types). It v structed, an <b>lete a,</b>	b, or	responsibilit ned properly C: Se:	y of the app	licant to affirmatively	aces and demonstr
etlands (salt marsh, butte at the best management etermine Req a. For a NEW h 2,550.00	tonwood, r t practices uired nome wi	mangroves, s used for the  Swale ith less tl  ft X	or freshwate e project are Volume han 40% 0.083	r marsh habitat designed, cons — Compl Impervious	types). It v structed, an lete a, s Cover	b, or age, us	responsibilit ned properly C: se:	y of the app	licant to affirmatively	aces and demonstr
etlands (salt marsh, butte at the best management etermine Reg a. For a NEW h 2,550.00 Disturbed Are	tonwood, r t practices uired nome wi	mangroves, s used for the Swale ith less the ft X ith 40% of 2	or freshwate e project are Volume han 40% 0.083 or greater	r marsh habitat designed, cons e — Compl Impervious =	types). It v structed, an lete a, s Cover	b, or age, us	responsibilit ned properly C: se: ft	y of the app	icant to affirmatively	aces and demonstr
etlands (salt marsh, butte at the best management etermine Reg a. For a NEW h 2,550.00 Disturbed Arch b. For a NEW h 2,550.00	tonwood, ret practices  uired nome wi  a rea nome wi  ft	mangroves, s used for the  Swale ith less tl  ft X	or freshwate e project are Volume han 40% 0.083 or greater 08 X	r marsh habitat designed, cons e — Compl Impervious = Imperviou 50.45%	types). It vistructed, and lete a, s Cover	b, or age, us	responsibilit ned properly C: se: ft	y of the app	licant to affirmatively	aces and demonstr
etlands (salt marsh, butte at the best management etermine Req a. For a NEW h 2,550.00 Disturbed Arc b. For a NEW h 2,550.00 Disturbed Arc	tonwood, ret practices uired nome wi 3 rea nome wi 3 ft	s used for the Swale ith less that 2 X ith 40% of 2 X 0.20	volume han 40% 0.083 or greater 8 X % of Ir	r marsh habitat designed, consider — Complimpervious = Impervious 50.45% mpervious C	types). It vistructed, and lete a, s Cover.	b, or age, us 4a	responsibilitined properly  C: Se: ft  se: 267.56	y of the app	Swale Volum	aces and demonstr
etlands (salt marsh, butte at the best management etermine Reg a. For a NEW h 2,550.00 Disturbed Arr b. For a NEW h 2,550.00 Disturbed Arr c. When only ne	tonwood, r t practices uired nome wi 3 rea nome wi 3 ft rea ew imp	s used for the Swale ith less that X with 40% of X 0.20	volume han 40% 0.083 or greater 8 X % of Ir	r marsh habitatidesigned, consider — Complimpervious  Impervious  Impervious  50.45%  Impervious Cuires storm	types). It with trucked, and lete a, as Cover secover 2 % Cover water re	b, or age, use 4a rage, use 2	responsibilitined properly  C: Se: ft  se: 267.56  (Existing	y of the app  4b ft  g Single	Swale Volum Swale Volum Family & Dup	e  e  lexes O
etlands (salt marsh, butte at the best management etermine Reg a. For a NEW h 2,550.00 Disturbed Arc b. For a NEW h 2,550.00 Disturbed Arc When only no 1. When the	tonwood, ret practices  uired  ome wi  a  rea  ome wi  frea  ew imp  he total	mangroves, sused for the Swale ith less the ft X dith 40% of X 0.20 dervious lot imper per per per per per per per per per	or freshwate e project are Volume han 40% 0.083 or greater 08 X % of Ir area requivious cov	r marsh habitat designed, cons  B — Compl Impervious  Impervious  Solution	types). It vitrucled, and lete a, s Cover 2 % Coverage water reains below	b, or age, use 4a rage, use 1 sention w 40%	responsibilitined properly  C: Se: ft  Se: (Existing after the	y of the app  4b ft  g Single additions	Swale Volum Swale Volum Family & Dup	e  e  me  lexes O
etlands (salt marsh, butte at the best management etermine Reg a. For a NEW h 2,550.00 Disturbed Arc b. For a NEW h 2,550.00 Disturbed Arc When only no 1. When th 1,286.37	tonwood, rt practices  uired  ome wi  3  rea  ew imp  he total  1b	mangroves, s used for the Swale lith less ti ft X iith 40% c 2 X 0.20 c 2 lot imper ft X	or freshwate e project are  Volume han 40%  0.083  or greater 8 X % of Ir area requ vious cov ( 0.083 :=	r marsh habitat designed, consider — Complete — Complet	types). It vistructed, and lete a, s Cover 2 % Coverage water reains belo 106.77	b, or age, use 4a rage, use 4a restion w 40%	responsibilitined properly  C: Se: ft  se: 267.56  (Existing	y of the app  4b ft  g Single additions	Swale Volum Swale Volum Family & Dup	e  e  me  lexes O
etlands (salt marsh, butte at the best management etermine Reg a. For a NEW h. 2,550.00  Disturbed Ar. b. For a NEW h. 2,550.00  Disturbed Ar. c. When only no 1. When the 1,286.37  Impervious 0	tonwood, rt practices  uired  ome wi  a  rea  ome wi  ftrea  ew imp  he total  1b  Coverage	mangroves, sused for the Swale with less tight X with 40% control of the Swale with the Swale wi	or freshwate e project are  Volume han 40%  0.083  or greater 8 X % of Ir area requ vious cov ( 0.083 : DSED	r marsh habitat designed, considered, considered complementation of the complementation of	lete a, s Covers  S Covers	b, or age, use 4a sention w 40% 4	responsibilitined properly  C: Se: ft  sse: (Existing after the cold ft	y of the app  4b ft  g Single additions	Swale Volum  Swale Volum  Family & Dup  al development	e  e  me  lexes O
etlands (salt marsh, butte at the best management etermine Reg a. For a NEW h. 2,550.00  Disturbed Arc b. For a NEW h. 2,550.00  Disturbed Arc c. When only no 1. When the 1,286.37 Impervious 0 2. When the	tonwood, rt practices  uired  nome wi  rea  nome wi  ftea  ew imp  he total  1b  Coverage  he new	mangroves, s used for the Swale (ith less till 2 X 0.20 coervious lot imper ft ) ge PROPE develop:	or freshwate e project are  Volume han 40% 0.083 or greater 8 X % of Ir area required colors ( 0.083 : 0.083 : 0.083 : 0.083 : 0.083 : 0.085   0.083 : 0.085   0.085	r marsh habitat designed, considered, considered, considered and c	lete a, s Cover 2 % Coverage water reains belo 106.77 le Volumental lot in structure la lot in statut lot in structure la lot	b, or age, use 4a sention w 40% 4 sention w 40	responsibilitined properly  C: ft  ft  (Existing after the column after th	y of the app  4b ft  g Single additions A	Swale Volum  Swale Volum  Family & Dup al development idded Swale V	e  me lexes O
etlands (salt marsh, butte at the best management etermine Reg a. For a NEW h 2,550.00 Disturbed Arc b. For a NEW h 2,550.00 Disturbed Arc When only no 1. When th 1,286.37 Impervious 0 2. When th 1,286.37	tonwood, rt practices  uired  come wi  rea  come wi  ftrea  ew imp  he total  1b  Coverage he new  1b	s used for the Swale (ith less till the state of the stat	or freshwate e project are  Volume han 40%  0.083  or greater  8 X  % of Ir  area requivious cov  ( 0.083 :  DSED  ment incre ( 0.208 :	r marsh habitat designed, consider — Complete — Complet	lete a, s Cover 2 % Coverage water reanins belo 106.77 le Volur 267.56	b, or age, use 4a age, use tention w 40% 4 age pervio	responsibilitined properly  C: Se: ft  sse: (Existing after the cold ft	y of the app  4b ft  g Single additions A	Swale Volum  Swale Volum  Family & Dup  al development	e  me lexes O
etlands (salt marsh, butte at the best management etermine Reg a. For a NEW h. 2,550.00  Disturbed Arc b. For a NEW h. 2,550.00  Disturbed Arc c. When only no 1. When the 1,286.37 Impervious 0 2. When the	tonwood, rt practices  uired  come wi  rea  come wi  ftrea  ew imp  he total  1b  Coverage he new  1b	s used for the Swale (ith less till the state of the stat	or freshwate e project are  Volume han 40%  0.083  or greater  8 X  % of Ir  area requivious cov  ( 0.083 :  DSED  ment incre ( 0.208 :	r marsh habitat designed, consider — Complete — Complet	lete a, s Cover 2 % Coverage water reains belo 106.77 le Volumental lot in structure la lot in statut lot in structure la lot	b, or age, use 4a age, use tention w 40% 4 age pervio	responsibilitined properly  C: ft  ft  (Existing after the column after th	y of the app  4b ft  g Single additions A	Swale Volum  Swale Volum  Family & Dup al development idded Swale V	e  me lexes O
etlands (salt marsh, butte at the best management etermine Req a. For a NEW h 2,550.00 Disturbed Arr b. For a NEW h 2,550.00 Disturbed Arr C. When only no 1,286.37 Impervious (2. When the 1,286.37 Impervious (3. When the 1,286.37 Impervious (4. Marsh 1,286.37 Impervious (5. Marsh 1,286.37 Impervious (6. M	tonwood, ret practices  uired tome wi  a trea tome wi  frea tome wi  frea tome wi  frea tome total  towerage towerage towerage towerage towerage towerage towerage towerage towerage	mangroves, is used for the Swale ith less that I was a substitute of the Swale ith less that I was a substitute of the Swale ith I was a s	or freshwate e project are Volume han 40% 0.083 or greater 08 X % of It area requivious cov ( 0.083 : 005ED ment incre ( 0.208 : 005ED	r marsh habitat designed, cons  e — Compl Impervious  = Impervious  50.45%  pures storm verage rema  Swaleases the to  Swales	lete a, s Cover 2 % Coverage water realins belo 106.77 le Volum 267.56 ile Volum 267.56	b, or age, use 4a section w 40% 4 section w 40	responsibilitined properly  C: Se: ft  Se: 267.56  (Existing after the after the cold ft  us area to cold ft	y of the apply of	Swale Volum  Swale Volum  Family & Dup al development Added Swale V  above:	e  me lexes O
etlands (salt marsh, butte at the best management etermine Req a. For a NEW h 2,550.00 Disturbed Arr b. For a NEW h 2,550.00 Disturbed Arr C. When only no 1,286.37 Impervious (2. When the 1,286.37 Impervious (3. When the 1,286.37 Impervious (4. Marsh 1,286.37 Impervious (5. Marsh 1,286.37 Impervious (6. M	tonwood, ret practices  uired tome wi  a trea tome wi  frea tome wi  frea tome wi  frea tome total  towerage towerage towerage towerage towerage towerage towerage towerage towerage	mangroves, is used for the Swale ith less that I was a substitute of the Swale ith less that I was a substitute of the Swale ith I was a s	or freshwate e project are Volume han 40% 0.083 or greater 08 X % of It area requivious cov ( 0.083 : 005ED ment incre ( 0.208 : 005ED	r marsh habitat designed, cons  e — Compl Impervious  = Impervious  50.45%  pures storm verage rema  Swaleases the to  Swales	lete a, s Cover 2 % Coverage water realins belo 106.77 le Volum 267.56 ile Volum 267.56	b, or age, use 4a section w 40% 4 section w 40	responsibilitined properly  C: Se: ft  Se: 267.56  (Existing after the after the cold ft  us area to cold ft	y of the apply of	Swale Volum  Swale Volum  Family & Dup al development Added Swale V  above:	e  me lexes O
etlands (salt marsh, butte at the best management etermine Req a. For a NEW h 2,550.00 Disturbed Ar. b. For a NEW h 2,550.00 Disturbed Ar. C. When only no 1. When th 1,286.37 Impervious 0 2. When th 1,286.37 Impervious 0	tonwood, rt practices  uired ome wi 3 rea ome wi 3 ft rea ew imp he total 1b Coverage he new 1b Coverage	mangroves, is used for the Swale ith less till ft. X ith 40% control of the swale ith less till ft. X ith 40% control of the swale ith less till ft. X 0.20 cont	or freshwate e project are  Volume han 40% 0.083 or greater 08 X % of Ir area requivious cov ( 0.083 : 0SED ment incre ( 0.208 : 0SED	r marsh habitat designed, cons  B — Compl Impervious  Impervious  Solution	lete a, s Cover 2 % coverage water reains belo 106.77 le Volum 267.56 le Volum s mus	tention w 40% 4 ne tibe n	responsibilitined properly  C: Se: Se: CEXISTING after the cc1 ft  us area to cc2 ft  o steep	y of the app  4b ft g Single additions A 0 40% or A or than	Swale Volum  Swale Volum  Family & Dup al development added Swale V  above: added Swale V	e  me  lexes O  ti  folume
2,550.00  Disturbed Arr  b. For a NEW h 2,550.00  Disturbed Arr  C. When only no 1. When th 1,286.37  Impervious 0 2. When th 1,286.37	tonwood, ret practices  uired tome wi  a trea tome wi  frea tome wi  frea tome wi  frea tome total  towerage towerage towerage towerage towerage towerage towerage towerage towerage	mangroves, is used for the Swale ith less till ft. X ith 40% control of the swale ith less till ft. X ith 40% control of the swale ith less till ft. X 0.20 cont	or freshwate e project are Volume han 40% 0.083 or greater 08 X % of It area requivious cov ( 0.083 : 005ED ment incre ( 0.208 : 005ED	r marsh habitat designed, cons  B — Compl Impervious  Impervious  Solution	lete a, s Cover 2 % Coverage water realins belo 106.77 le Volum 267.56 ile Volum 267.56	tention w 40% 4 ne tibe n	responsibilitined properly  C: Se: ft  Se: 267.56  (Existing after the after the cold ft  us area to cold ft	y of the app  4b ft g Single additions A 0 40% or A or than	Swale Volum  Swale Volum  Family & Dup al development Added Swale V  above:	e  me  lexes O  ti  folume

(\*\*e.g. a V-shaped swale with 4:1 slopes, 8 feet wide and 1 foot deep has 4 SF of Cross Sectional Area.)

Source: These Formulas are derived from the criteria for Water Quality treatment in paragraphs (f)(2)b. & a. of Monroe County Code 114-3.

SITE DATA:

TOTAL SITE AREA:  $\pm 2,550.00 \text{ SQ.FT}$ 

LAND USE: CL (LIMITED COMERCIAL)

FLOOD ZONE: X

SETBACKS

FRONT:

REQUIRED 20'-0"
EXISTING 0'-0"
PROPOSED 5'-0"

LEFT SIDE:

REQUIRED 15'-0"
EXISTING 0'-0"
PROPOSED 6'-0"

RIGHT SIDE:

REQUIRED 15'-0"
EXISTING 0'-0"
PROPOSED 6'-0"

REAR:

REQUIRED 25'-0"
EXISTING 0'-0"
PROPOSED 5'-0"

### MAXIMUM IMPERVIOUS SURFACE RATIO:

REQUIRED: 60% (1,530.0 SQ.FT.) EXISTING 100.0 % (±2,550.0 SQ.FT.) PROPOSED 50.45 % (±1,286.37 SQ.FT.)

### MAXIMUM BUILDING COVERAGE:

REQUIRED 40% (1,020.0 SQ.FT.)
EXISTING 100.0% (±2,550.0 SQ.FT)
PROPOSED 48.61% (±1,239.73 SQ.FT (VARIANCE REQUIRED)

### OPEN SPACE MINIMUM:

REQUIRED 20% (511 SQ.FT.) EXISTING 100.0% (±2,550.0 SQ.FT.) PROPOSED 49.54% (±1,263.36 SQ.FT.)



Digitally signed by Serge
Mashtakov
Date: 2023.01.20
1-0:14:2:37-05'00'

SERGE MASHTAKOV PROFESSIONAL ENGINEER STATE OF FLORIDA LICENSE NO 71480 REV: DESCRIPTION: BY: DATE: STATUS: FINAL



ARTIBUS DESIGN
3710 N. RODSEVELT BLVD
KEY WEST, FL 33040
(305) 304-3512
www.ARTIBUSDESIGN.COM
CA # 30835

ONE CALL CONSTRUCTION

PROJEC.

2110-01

1905 STAPLES AVE

SCALE AT 11x17: DATE:
AS SHOWN 01/20/23 DA SAM

C-102

1

### CODE COMPLIANCE DATA

- 1. APPLICABLE CODES:
  - FLORIDA BUILDING CODE (FBC) 7TH EDITION (2020) (B) BUILDING (A) ACCESSIBILITY (EC) ENERGY CONSERVATI (M) MECHANICAL (P) PLUMBING (EB) EXISTING BUILDING
  - FLORIDA FIRE PREVENTION CODE (FFPC) 7TH EDITION NFPA 1 FIRE CODE 2018 EDITION NFPA 101 LIFE SAFETY CODE 2018 EDITION

NATIONAL ELECTRIC CODE (NEC) - 2014 EDITION

2. CONSTRUCTION TYPE

O HR FIRE RESISTANCE RATING FBC-B: <u>CHAPER 6</u>

3. USE AND OCCUPANCY CLASSIFICATION

RESIDENTIAL: GROUP R2 // RESIDENTIAL- BOARDING HOUSES (NONTRANSIENT) FBC-B: <u>SECTION</u> 310

4. HEIGHTS AND AREAS:

PROJECT AREA:  $\pm$ 1,240.4 S.F. PROJECT HEIGHT: 3 STORY / 44.0 FT

5. OCCUPANT LOAD:

OCCUPANCY R2: FACTOR LOAD: 200 GSF FBC-B TABLE 1004.5 NFPA 101 TABLE 7.3.1.2

SPACE OCCUPANT LOAD LIVING AREA 2,253.6 SF. 11 PERSONS

TOTAL OCCUPANT LOAD

11 PERSONS

- 6. COMMON PATH OF TRAVEL:
  - OCCUPANCY R2: 125 MAXIMUM (WITH SPRINKLER SYSTEM) FBC-B: TABLE 1006.2.1 NFPA 101: TABLE A.7.6

±104'-6" PROVIDED NOTE: MAXIMUM COMMON PATH OF TRAVEL TAKEN FROM LIFE SAFETY PLAN

7. TRAVEL DISTANCE:

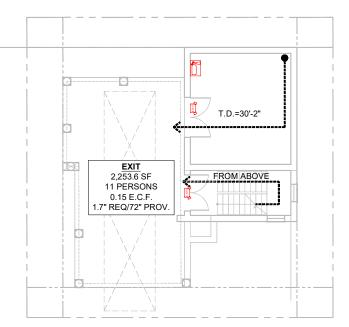
OCCUPANCY R2: 250 MAXIMUM (WITH SPRINKLER SYSTEM) FBC-B: TABLE 1017.2 NFPA 101: TABLE A.7.6 ±104'-6" PROVIDED

NOTE: MAXIMUM COMMON PATH OF TRAVEL TAKEN FROM LIFE SAFETY PLAN

8. EGRESS EXIT AND DOOR OPENING:

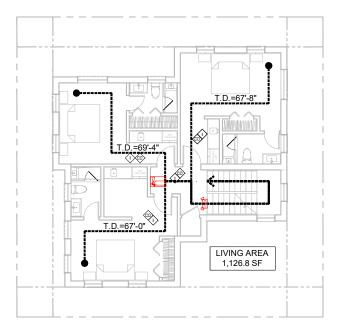
OCCUPANCY R2: OCCUPANT LOAD OF SPACE < 49 1EXIT REQUIRED EXIT PROVIDED FBC-B: SECTION 1006.2.1

> 32" MINIMUM OPENING FBC-B: SECTION 1010.1.1) NFPA 101: SECTION 7.2.1.2.3.2 72" MAX. OPENING PROVIDED



### LIFE SAFETY- GROUND FLOOR

SCALE: 1/16" = 1'-0"



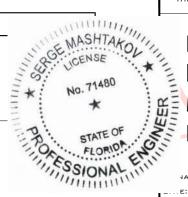
### LIFE SAFETY- 2ND FLOOR

SCALE: 1/16" = 1'-0"

### LIFE SAFETY PLAN NOTES:

FIRE ALARM & DETECTION SYSTEMS: GROUP R

FIRE ALARM SYSTEMS AND SMOKE ALARMS SHALL BE INSTALLED IN GROUP R OCCUPANCIES AS REQUIRED IN SECTIONS 907.2.9.1 THROUGH 907.2.9.3.

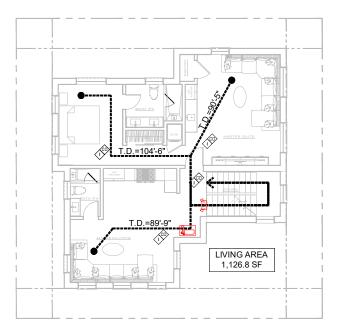


THIS DRAWING IS NOT VALID WITHOUT THE SIGNATURE AND ORIGINAL SEAL

Digitally signed by Serge **Mashtakov** Date: 2023.01.20

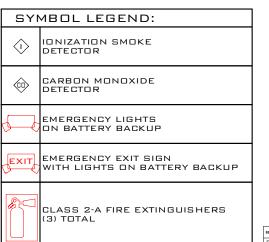
10:12:56 -05'00'

SERGE MASHTAKOV PROFESSIONAL ENGINEER STATE OF FLORIDA LICENSE NO 71480



### LIFE SAFETY- 1ST FLOOR

SCALE: 1/16" = 1'-0"



REV: DESCRIPTION: BY: DATE: FINAL



ARTIBUS DESIGN 3710 N. ROOSEVELT BLVD KEY WEST, FL 33040 (305) 304-3512 www.ArtibusDesign.com CA # 30835

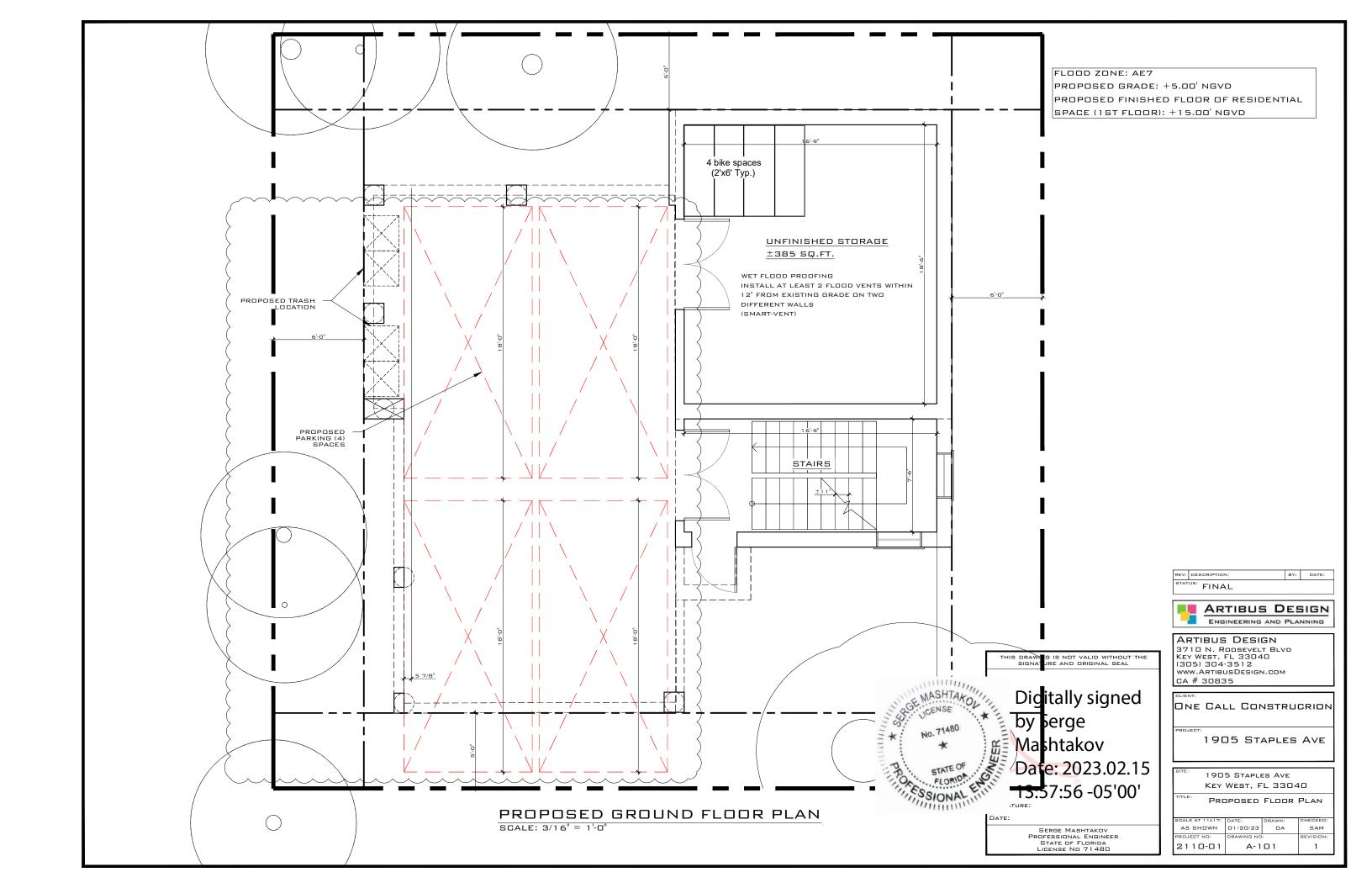
ONE CALL CONSTRUCTION

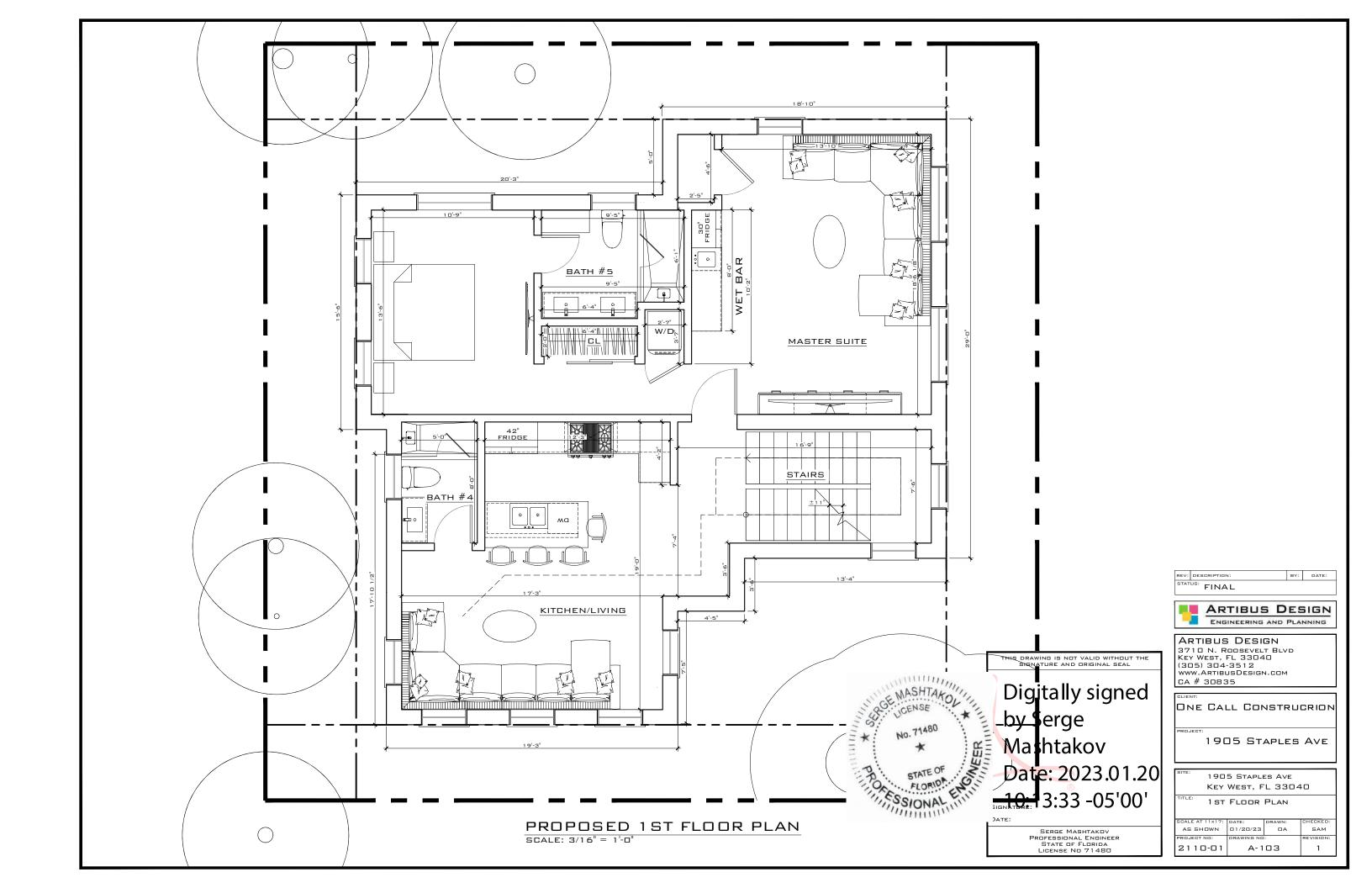
1905 STAPLES AVE

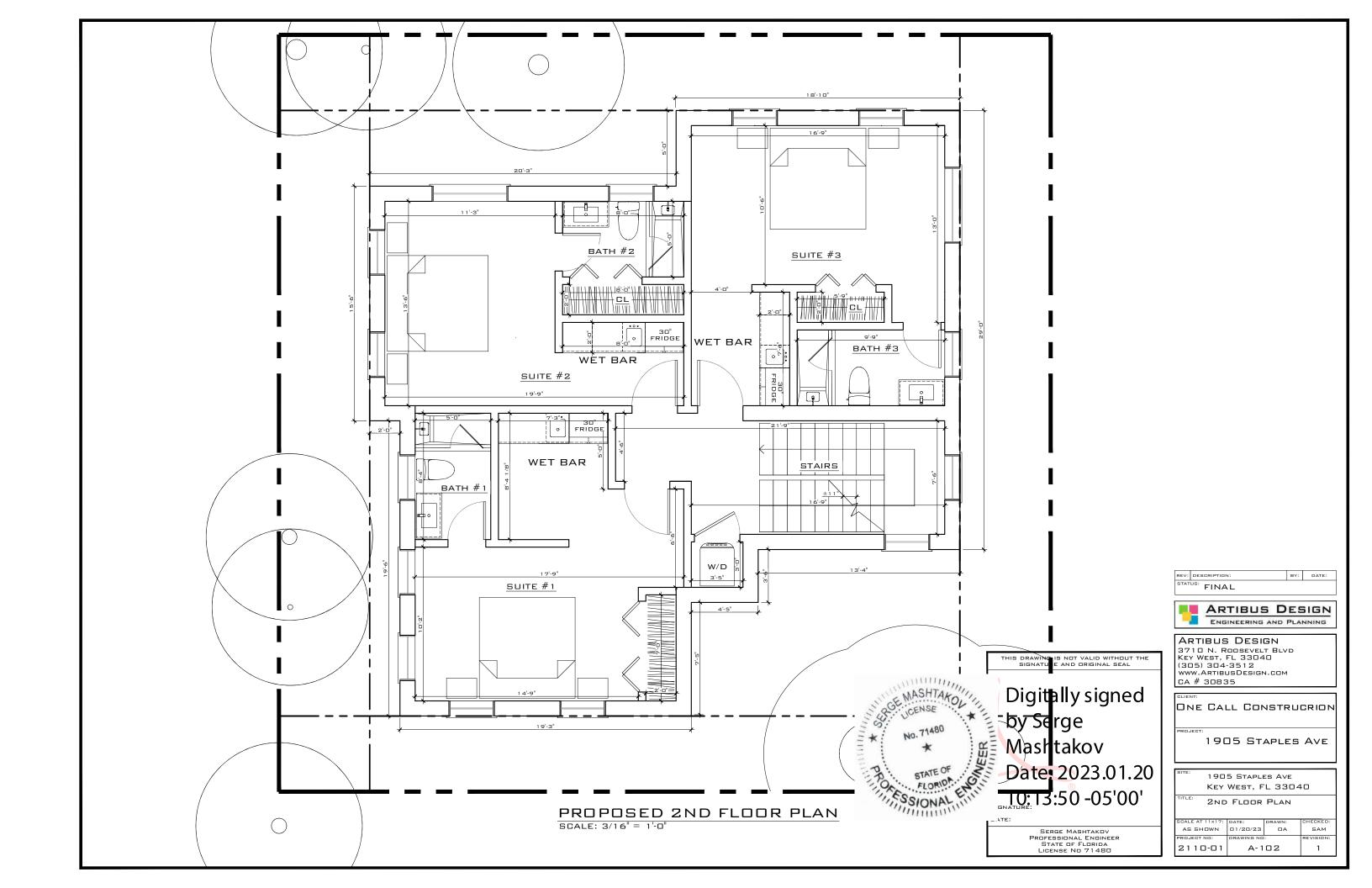
1905 STAPLES AVE KEY WEST, FL 33040

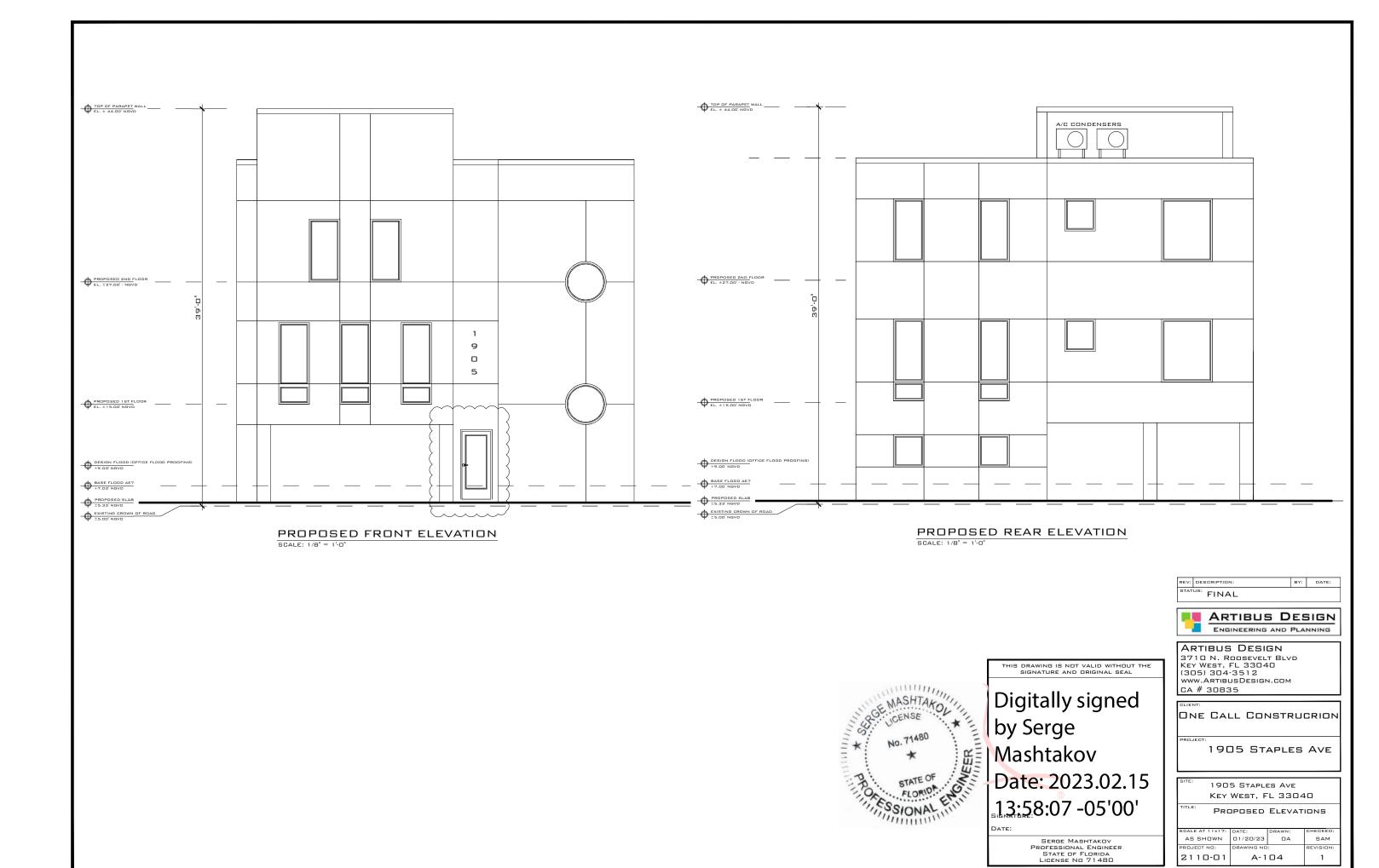
LIFE SAFETY PLAN

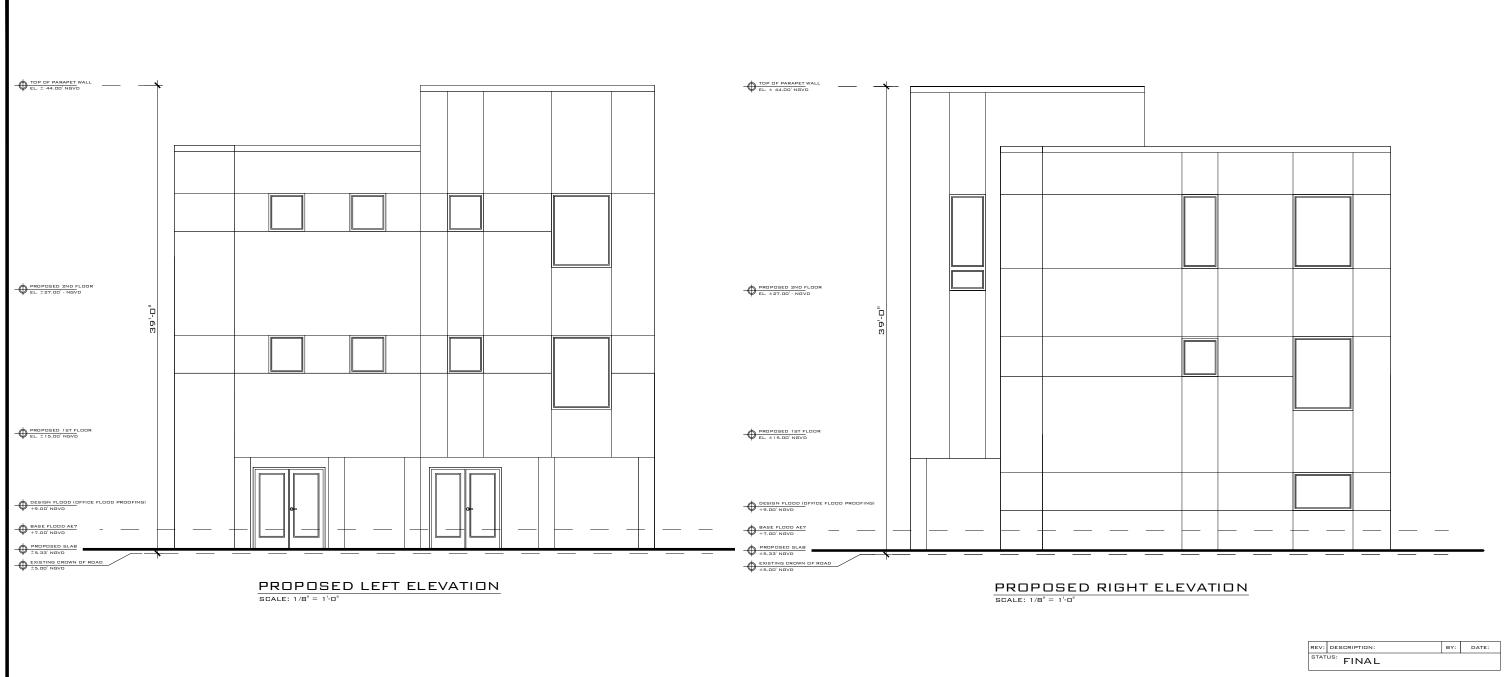
10/25/22 VF SAM 2110-01 A-100 1











MASHTAKOL NO. 71480

\*
NO. 71480

\*
STATE OF
FLORION
FLORION
STATE OF

Digitally signed by Serge
Mashtakov
Date: 2023.01.20
10:14:27 -05'00'

SERGE MASHTAKOV PROFESSIONAL ENGINEER STATE OF FLORIDA LICENSE NO 71480



ARTIBUS DESIGN
3710 N. ROOSEVELT BLVD
KEY WEST, FL 33040
(305) 304-3512
www.ARTIBUS DESIGN.COM
CA # 30835

ONE CALL CONSTRUCTION

PROJECT:

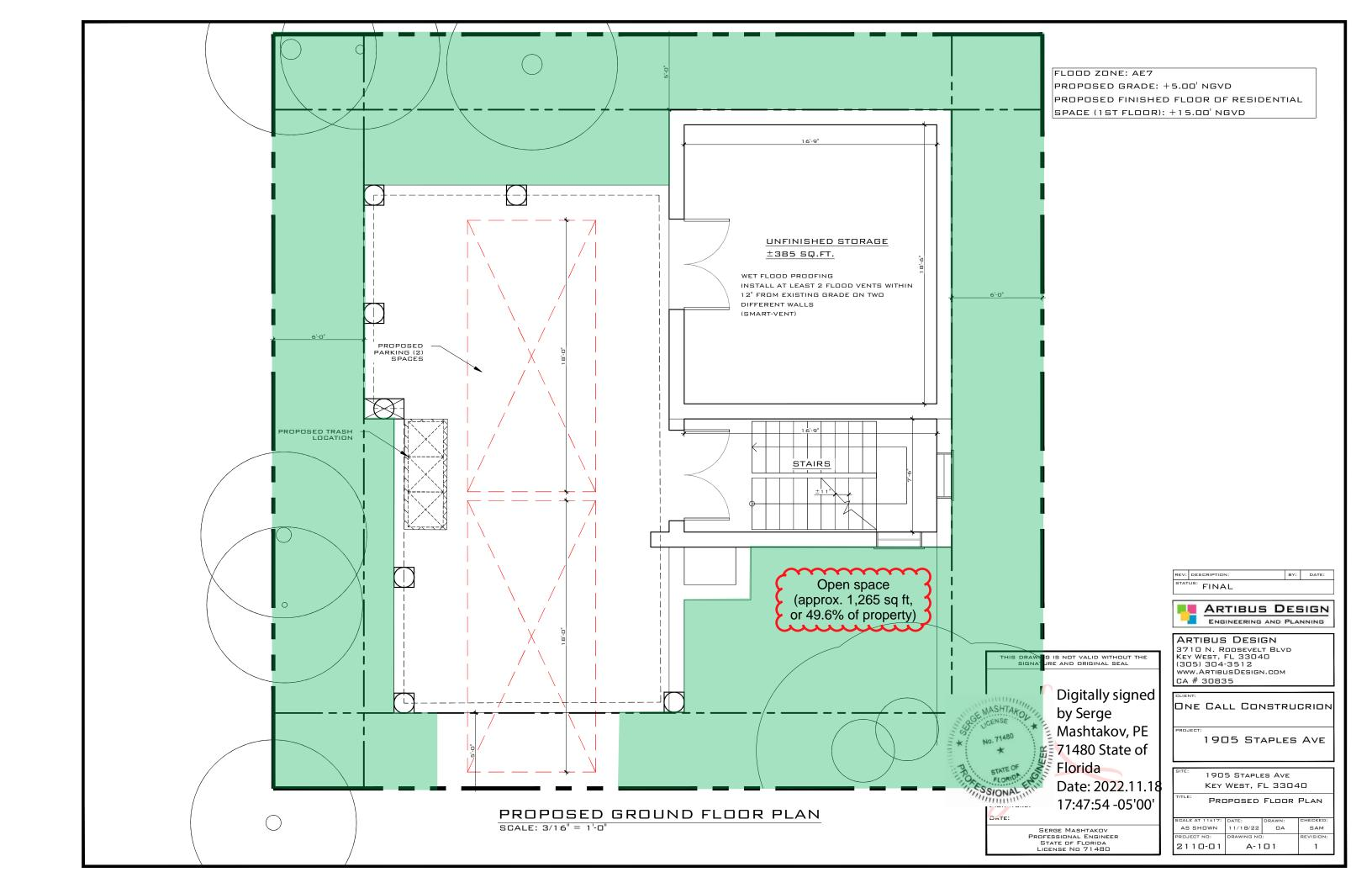
1905 STAPLES AVE

I 1905 STAPLES AVE
KEY WEST, FL 33040


TITLE: PROPOSED ELEVATIONS

SCALE AT 11×17: DATE: DRAWN: CHECKED: AS SHOWN 01/20/23 OA SAM

PROJECT NO: DRAWING NO: REVISION: 2 1 1 0 - 0 1 A - 1 0 5 1







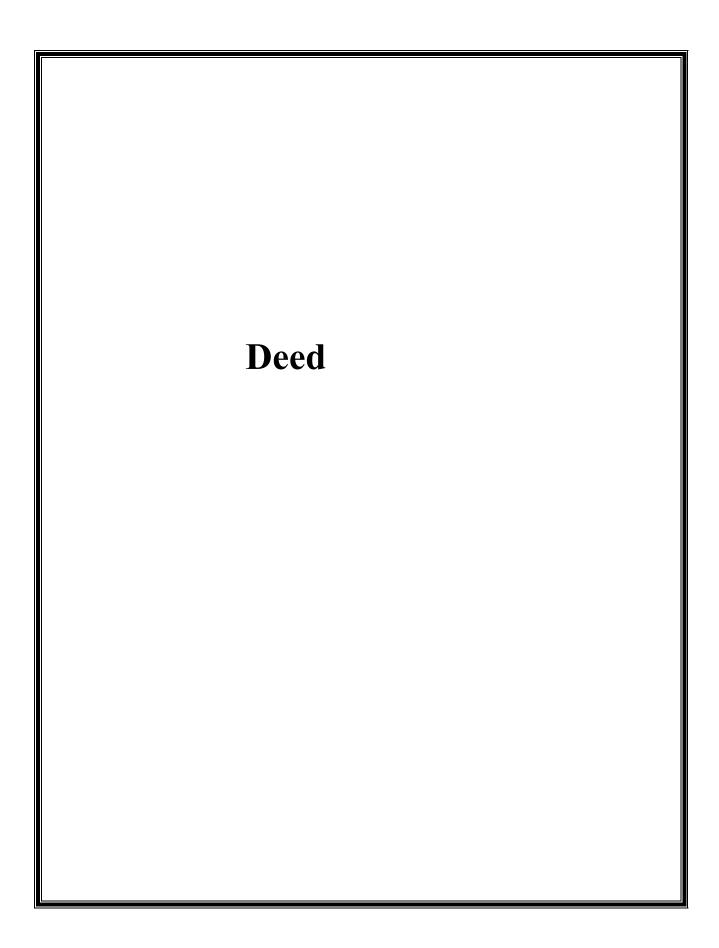


Commission Number, if any

### City of Key West Planning Department Verification Form

(Where Applicant is an entity)

I, Thomas Francis - Sibrg, in my capacity as Planner Development Specialist (print name) (print position; president, managing member)
ofTrepanier & Associates, Inc.
(print name of entity)
being duly sworn, depose and say that I am the Authorized Representative of the Owner (as appears on the deed), for the following property identified as the subject matter of this application:
1905 Staples Avenue, Key West, FL 33040 (RE# 0046937 Street address of subject property -000000)
I, the undersigned, declare under penalty of perjury under the laws of the State of Florida that I am the Authorized Representative of the property involved in this application; that the information on all plans, drawings and sketches attached hereto and all the statements and answers contained herein are in all respects true and correct.
In the event the City or the Planning Department relies on any representation herein which proves to be untrue or incorrect, any action or approval based on said representation shall be subject to revocation.
Mow Fred Signature of Applicant
Subscribed and sworn to (or affirmed) before me on this 10/27/21 by  Thor us Fanis -Sibuz  Name of Applicant date
He/She is personally known to me or has presentedas identification.
Notary's Signature and Seal  Notary's Signature and Seal  Notary Public State of Florida Comm# HH149093
Name of Acknowledger typed, printed or stamped Expires 7/5/2025



Doc # 2341712 Bk# 3128 Pg# 944 Recorded 9/28/2021 at 12:42 PM Pages 2 Filed and Recorded in Official Records of MONROE COUNTY KEVIN MADOK REC: \$18.50 Deed Doc Stamp \$0.70

Prepared by and return to:
David Van Loon
Attorney at Law
Highsmith & Van Loon, P.A.
3158 Northside Drive
Key West, FL 33040

305-296-8851 File Number: 21-9-282

Will Call No .:

Parcel Identification No. 00046930-000000 \$72,000.00

[Space Above This Line For Recording Data]

### **Corrective Warranty Deed**

[The purpose for this Corrective Warranty Deed is to correct the legal description on the Warranty Deed, dated September 13, 2021, and recorded in Official Records Book 3125 at Page 1513, of the Public Records of Monroe County, Florida. Documentary Stamps in the amount of \$504.00 were paid with the recording of the original Warranty Deed.]

This Indenture made this 28th day of September, 2021 between Debra V. Sawyer, a married woman whose post office address is 21 Aster Terrace, Key West, FL 33040 of the County of Monroe, State of Florida, grantor\*, and KW Empire LLC, a Florida limited liability company whose post office address is 1901 Flagler Avenue, Key West, FL 33040 of the County of Monroe, State of Florida, grantee\*.

Witnesseth that said grantor, for and in consideration of the sum of TEN AND NO/100 DOLLARS (\$10.00) and other good and valuable considerations to said grantor in hand paid by said grantee, the receipt whereof is hereby acknowledged, has granted, bargained, and sold to the said grantee, and grantee's heirs and assigns forever, the following described land, situate, lying and being in Monroe County, Florida, to-wit:

On the Island of Key West and known on the Key West Realty Co.'s First Subdivision of Part of Tract 21, and Lots 1, 2,3,4,5, Island of Key West, as Part of Lots (1) and (2) in Block Sixteen (16) according to a diagram of said Subdivision, recorded in Plat Book 1, Page 43, Monroe County Records more particularly described by meets and bounds as follows:

Beginning at the point of Intersection of the Easterly Right-of-Way Boundary line of First Street with the Northerly right-of-way boundary line of Staples Avenue and thence Northeasterly along the Northerly right-of-way of Staples Avenue Fifty (50) feet to the Point of Beginning; thence continue Northeasterly along the Northeasterly right-of-way line of Staples Avenue for Fifty-one (51) feet to the Northeast Corner of said Lot Two (2); thence Northwesterly at a right angle along the Boundary line between Lot Two (2) and Lot Three (3) Fifty (50) feet; thence Southwesterly at a right angle fifty-one (51) feet; thence Southwesterly at a right angle fifty (50) feet to the Point of Beginning.

Grantor warrants that at the time of this conveyance, the subject property is not the Grantor's homestead within the meaning set forth in the constitution of the state of Florida, nor is it contiguous to or a part of homestead property. Grantor's residence and homestead address is: 21 Aster Terrace, Key West, FL 33040.

Subject to taxes for 2021 and subsequent years; covenants, conditions, restrictions, easements, reservations and limitations of record, if any.

and said grantor does hereby fully warrant the title to said land, and will defend the same against lawful claims of all persons whomsoever.

\* "Grantor" and "Grantee" are used for singular or plural, as context requires.

In Witness Whereof, grantor has hereunto set grantor's hand and seal the day and year first above written.

DoubleTime®

Doc. # 2341712 Page Number: 2 of 2

Signed, sealed and delivered in our presence:

Witness Name: Debra L Nickel

Witness Name: Aug of for look

Debra V. Sawyer (Seal

State of Florida County of Monroe

[Notary Seal]

DAVID VAN LOON
MY COMMISSION # GG 331711
EXPIRES: September 7, 2023
Bonded Thru Notary Public Underwriters

Printed Name:

Public

My Commission Expires:

C- 1-23