

Historic Architectural Review Commission Staff Report for Item 8

To: Chairman Haven Burkee and Historic Architectural Review

Commission Members

From: Enid Torregrosa-Silva, MSHP

Historic Preservation Planner

Meeting Date: December 19, 2023

Applicant: Serge Mashtakov, Engineer

Application Number: H2023-0047

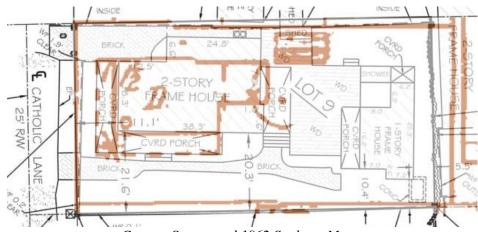
Address: 623 Catholic Lane

Description of Work:

Demolition of side and rear additions at main house. Demolition of side additions to accessory structure. Demolition of existing shed.

Site Facts:

The building under review is a contributing resource to the historic district. The property is located at the eastside of the dead end of Catholic Lane. The lot contains two structures, the principal building is a one and a half-story frame house that was built circa 1912. The house still preserves its original "L" shape porch, with side and rear modifications can be observed by comparing the 1962 Sanborn map with the current survey. A non-historic accessory structure is located behind the house.



Current Survey and 1962 Sanborn Map.



Front of the House circa 1965.



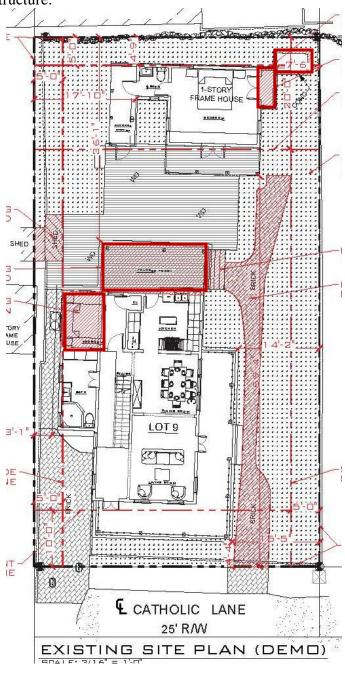
Front of the House.

Ordinance Cited on Review:

• Section 102-217 (3), demolition for non-contributing or non-historic structure of the Land Development Regulations.

Staff Analysis:

The Certificate of Appropriateness proposes the demolition of a one-story non-historic rear addition. In addition, the plan requires the demolition of an existing shed and an addition to the accessory structure.



Areas Proposed to be Demolished.

The rear additions, addition to the accessory structure and rear shed are not historic, therefore the evaluation for this request shall be based on section 102-217 (3) of the Land Development Regulations, which requires the following criteria for demolitions:

The historic architectural review commission shall not issue permits that would result in:

(1) Removing buildings or structures that are important in defining the overall historic character of a district or neighborhood so that the character is diminished;

It is staff's opinion that the structures under review are not character defining features to the historic site or to the historic building.

(2) Removing historic buildings or structures and thus destroying the historic relationship between buildings or structures and open space;

The proposed structures to be demolished are not historic.

(3) Removing an historic building or structure in a complex; or removing a building facade; or removing a significant later addition that is important in defining the historic character of a site or the surrounding district or neighborhood.

The non-historic structures under review are not significant resources that define the historic character of the site and neighborhood. .

(4) Removing buildings or structures that would otherwise qualify as contributing, as set forth in section 102-62(3).

It is staff's opinion that the structures under review will not qualify to be contributing to the district in a near future.

Staff recommends to the Commission the consideration of this request for demolition as it will have no adverse effect on the historic fabric of the urban context. If the Commission finds the design to be appropriate this will be the only required reading for demolition.



Existing and Proposed Site Plans.

APPLICATION

RECEIVED NOV 2 7 2023

HARC MAJOR PROJECTS CERTIFICATE OF APPROPRIATENESS

\$463.05 NON-REFUNDABLE BASE APPLICATION FEE - OTHER FEES MAY BE APPLICABLE Rev 10/02/2022 ET



City of Key West

Key West, Florida 33040

HARC COA#	REVISION#	INITIAL & DATE
	023-0047	TAK 11/23/23
FLOOD ZONE	ZONING DISTRICT	BLDG PERMIT#

A PRE-APPLICATION MEETING WITH HARC STAFF IS REQUIRED PRIOR TO SUBMITTAL

Tina Barks, Duncan Barks PHONE NUMBER (917) 414-3180 OWNER'S MAILING ADDRESS: 623 Catholic Ln, Key West, FL 33040 APPLICANT NAME: APPLICANT'S ADDRESS: 3710 N Roosevelt Blvd Key West, FL 33040 APPLICANT'S SIGNATURE: 3710 N ROOSEVELT Blvd EMAIL serge@artibusdesign.com Key West, FL 33040 APPLICANT'S SIGNATURE: ANY PERSON THAT MAKES CHANGES TO AN APPROVED CERTIFICATE OF APPROPRIATENESS MUST SUBMIT A NEW APPLICATION FLORIDA STATUTE 837 06 WHICE VER KNOWINGLY MAKES A FALSE STATEMENT IN WINTING AND WITH THE INTENT TO MISLEAD A PUBLISHBUSHE PER SECTION 775 082 NHS PUBLISHBUSH EPER SECTION 775 082 NHS SHE APPLICANT FURTHER HEREBY ACKNOWLEDGES THE SCOPE OF THE SECONDED SESCREBED IN THE APPLICANT FURTHER ACTION BE TAKEN BY THE CITY FOR EXCEEDING THE SCOPE OF THE SECONDED SESCREBED IN THE APPLICANT FURTHER ACTION BE TAKEN BY THE CITY FOR EXCEEDING THE SCOPE OF THE SECONDED SESCRIBED IN THE APPLICANT FURTHER SECONDED SESCRIBED IN THE APPLICANT FURTHER SECONDED SESCRIBED IN THE SECONDED SECONDED SESCRIBED IN	ADDRESS OF PROPOSED PROJECT:	623 Catholic Ln. Key West, FL 33040	
APPLICANT NAME: APPLICANT'S ADDRESS: Serge Mashtakov, PE PHONE NUMBER 305-304-3512 3710 N Roosevelt Blvd Key West, FL 33040 APPLICANT'S SIGNATURE: Serge Mashtakov APPLICANT'S SIGNATURE: Serge Mashtakov APPLICANT'S SIGNATURE: Serge Mashtakov DATE 11/26/2023 ANY PERSON THAT MAKES CHANGES TO AN APPROVED CERTIFICATE OF APPROPRIATENESS MUST SUBMIT A NEW APPLICATION FLORIDA STATUTE 837 06: WHO EVER KNOWINGLY MAKES A FALSE STATEMENT IN WRITING AND WITH THE INTENT TO MISLEAD A PUBLISHENGE PER SECTION 75 0802 OF THE SECOND DEGRIPHING AND THE PERSON OF THE SECOND DEGRIPHING AND APPLICANT FURTHER STRIPE APPLICANT FURTHER STRIPES THAT THE SCOPE OF WORK THAT IS CONTEMPLATED BY THE APPLICANT AND THE CITY. THE APPLICANT AND THE CITY FOR EXCEEDING THE SCOPE OF TO BE SCRIPTION OF WORK, AS DESCRIBED HEREIN, AND IF THERE IS CONFLICTING INFORMATION BETWEEN THE DESCRIPTION OF WORK AND THE SUBMITTED PLANS, THE AFOREMENTIONED DESCRIPTION OF WORK SHALL BE CONTROLLING. PROJECT INVOLVES A CONTRIBUTING STRUCTURE: YES NO. INVOLVES A HISTORIC STRUCTURE: YES NO. PROJECT INVOLVES A STRUCTURE THAT IS INDIVIDUALLY LISTED ON THE NATIONAL REGISTER: YES NO. DETAILED PROJECT DESCRIPTION INCLUDING MATERIALS, HEIGHT, DIMENSIONS, SQUARE FOOTAGE, LOCATION, ETC. GENERAL: Major Remodeling of the existing historic structure with rear addition, pool and pool deck Minor changes to existing accessory structure, side addition, shower addition. Addition of roof dormers	NAME ON DEED:		PHONE NUMBER (917) 414-3180
APPLICANT'S ADDRESS: 3710 N Roosevelt Blvd Key West, FL 33040 APPLICANT'S SIGNATURE: Serge Wasktakov DATE 11/26/2023 ANY PERSON THAT MAKES CHANGES TO AN APPROVED CERTIFICATE OF APPROPRIATENESS MUST SUBMIT A NEW APPLICATION FLORIDA STATUTE 837 05: WHO EVER KNOWINGLY MAKES A FALSE STATEMENT IN WRITING AND WITH THE INTENT TO MISLEAD A PUBLICANT IN THE PERFORMANCE OF HIS OR HER OFFICIAL DUTY SHALL BE GUILTY OF A MISDEMEANOR OF THE SECOND DEGREE PUBLISHEABLE PER SECTION 775.082 OR 775.083. THE APPLICANT FURTHER REFERSY ACKNOWLEGES THAT THE SCOPE OF WORK / A POPULANT FURTHER REFERSY ACKNOWLEGES THAT THE SCOPE OF WORK / DESCRIBED IN THE APPLICATION SHALL BE THE SCOPE OF WORK THAT IS CONTEMPLATED BY THE CITY FOR EXCEDING THE SCOPE OF TO PROPER OF WORK / AS DESCRIBED HEREIN, AND IF THERE 'S CONFLICTING INFORMATION BETWEEN THE SCOPE OF TWO PROPER OF WORK / AND THE SUBMITTED PLANS. THE AFOREMENTIONED DESCRIPTION OF WORK SHALL BE CONTROLLING. PROJECT INCLUDES: REPLACEMENT OF WINDOWS. RELOCATION OF A STRUCTURE ELEVATION OF A STRUCTURE PROJECT INVOLVES A CONTRIBUTING STRUCTURE: YES NO INVOLVES A HISTORIC STRUCTURE: YES NO PROJECT INVOLVES A STRUCTURE THAT IS INDIVIDUALLY LISTED ON THE NATIONAL REGISTER: YES NO PROJECT INVOLVES A STRUCTURE THAT IS INDIVIDUALLY LISTED ON THE NATIONAL REGISTER: YES NO PROJECT INVOLVES A STRUCTURE THAT IS INDIVIDUALLY LISTED ON THE NATIONAL REGISTER: YES NO PROJECT DESCRIPTION INCLUDING MATERIALS, HEIGHT, DIMENSIONS, SQUARE FOOTAGE, LOCATION, ETC. GENERAL: Major Remodeling of the existing historic structure with rear addition, pool and pool deck Minor changes to existing accessory structure, side addition, shower addition MAIN BUILDING: Major remodeling, reconstruction of Interior, rear addition. Addition of roof dormers	OWNER'S MAILING ADDRESS:	623 Catholic Ln, Key West, FL 33040	
APPLICANT'S ADDRESS: 3710 N Roosevelt Bivd Key West, FL 33040 APPLICANT'S SIGNATURE: Serge Washtakov DATE 11/26/2023 ANY PERSON THAT MAKES CHANGES TO AN APPROVED CERTIFICATE OF APPROPRIATENESS MUST SUBMIT A NEW APPLICATION FLORIDA STATUTE 837 06: WHO EVER KNOWINGLY MAKES A FALSE STATEMENT IN VIRTING AND WITH THE INTENT TO MISLEAD A PUBLIC SERVANT IN THE PERFORMANCE OF HIS OR HER OFFICIAL DUTY SHALL BE GUILTY OF A MISDEMEANOR OF THE SECOND. DEGRAR DESCRIBED IN THE APPLICANT SHALL BE THE SCOPE OF WORK THAT IS CONTEMPLATED BY THE APPLICANT AND THE CITY. THE APPLICANT FURTHER STIPULATES THAT SHOULD FURTHER ACTION BE TAKEN BY THE CITY OF EXCESSIONED HEREIN, AND IF THERE IS CONFLICTING INFORMATION BETWEEN THE DESCRIPTION OF WORK AND THE SUBMITTED PLANS. THE AFOREMENTIONED DESCRIPTION OF WORK SHALL BE CONTROLLING. PROJECT INCLUDES: REPLACEMENT OF WINDOWS. RELOCATION OF A STRUCTURE. ELEVATION OF A STRUCTURE. PROJECT INVOLVES A CONTRIBUTING STRUCTURE: YES. NO. DETAILED PROJECT DESCRIPTION INCLUDING MATERIALS, HEIGHT, DIMENSIONS, SQUARE FOOTAGE, LOCATION, ETC. GENERAL: Major Remodeling of the existing historic structure with rear addition, pool and pool deck Minor changes to existing accessory structure, side addition, shower addition MAIN BUILDING: Major remodeling, reconstruction of interior, rear addition. Addition of roof dormers	APPLICANT NAME:	Serge Mashtakov, PE	PHONE NUMBER 305-304-3512
ANY PERSON THAT MAKES CHANGES TO AN APPROVED CERTIFICATE OF APPROPRIATENESS MUST SUBMIT A NEW APPLICATION PLORIDA STATUTE 837.06 WHOEVER KNOWINGLY MAKES A FALSE STATEMENT IN WRITING AND WITH THE INTENT TO MISLEAD A PUBL SERVANT IN THE PERFORMANCE OF HIS OR HER OFFICIAL DUTY SHALL BE GUILTY OF A MISDEMEANOR OF THE SECOND-DEGRED PUNISHABLE PER SECTION 775.082 OR 775.083. THE APPLICANT FURTHER HEREBY ACKNOWLEDGES THAT THE SCOPE OF WORK 14 PROPERTION OF WORK 14	APPLICANT'S ADDRESS:	3710 N Roosevelt Blvd	
ANY PERSON THAT MAKES CHANGES TO AN APPROVED CERTIFICATE OFAPPROPRIATENESS MUST SUBMIT A NEW APPLICATION PLORIDA STATUTE 837 06 WHOEVER KNOWNGLY MAKES A FALSE STATEMENT IN WRITING AND WITH THE INTENT TO MISLEAD A PUBL SERVANT IN THE PERFORMANCE OF HIS OR HER OFFICIAL DUTY SHALL BE GUILTY OF A MISDEMEANOR OF THE SECOND-DEGRE PUNISHABLE PER SECTION 775.082 OR 775.083. THE APPLICANT FURTHER HEREBY ACKNOWLEDGES THAT THE SCOPE OF WORK A DESCRIBED IN THE APPLICATION SHALL BE THE SCOPE OF WORK THAT IS CONTEMPLATED BY THE APPLICANT AND THE CITY. THE DESCRIPTION OF WORK, AS DESCRIBED HEREIN, AND IF THERE IS CONFLICTING INFORMATION BETWEEN THE DESCRIPTION OF WORK AND THE SUBMITTED PLANS. THE AFOREMENTIONED DESCRIPTION OF WORK SHALL BE CONTROLLING. PROJECT INCLUDES: REPLACEMENT OF WINDOWS. RELOCATION OF A STRUCTURE. ELEVATION OF A STRUCTURE. PROJECT INVOLVES A CONTRIBUTING STRUCTURE: YES. NO. INVOLVES A HISTORIC STRUCTURE: YES. NO. DETAILED PROJECT DESCRIPTION INCLUDING MATERIALS, HEIGHT, DIMENSIONS, SQUARE FOOTAGE, LOCATION, ETC. GENERAL: Major Remodelling of the existing historic structure with rear addition, pool and pool deck Minor changes to existing accessory structure, side addition, shower addition MAIN BUILDING: Major remodelling, reconstruction of interior, rear addition. Addition of roof dormers		Key West, FL 33040	
ANY PERSON THAT MAKES CHANGES TO AN APPROVED CERTIFICATE OFAPPROPRIATENESS MUST SUBMIT A NEW APPLICATION FLORIDA STATUTE 837 06. WHO EVER KNOWINGLY MAKES A FALSE STATEMENT IN WRITING AND WITH THE INTENT TO MISLEAD A PUBL SERVANT IN THE PERFORMANCE OF HIS OR HER OFFICIAL DUTY SHALL BE GUILTY OF A MISDEMEANOR OF THE SECOND-DEGRE PUBLISHABLE PER SECTION 775.082 OR 775.083. THE APPLICANT FURTHER HERBIT AND WITH THE INTENT TO MISLEAD A PUBL DESCRIBED IN THE APPLICATION SHALL BE THE SCOPE OF WORK THAT IS CONTEMPLATED BY THE APPLICANT AND THE CITY. THE APPLICANT FURTHER STIPULATES THAT SHOULD FURTHER ACTION BE TAKEN BY THE CITY FOR EXCEEDING THE SCOPE OF TO AND THE SUBMITTED PLANS, THE AFOREMENTIONED DESCRIPTION OF WORK SHALL BE CONTROLLING. PROJECT INCLUDES: REPLACEMENT OF WINDOWS. RELOCATION OF A STRUCTURE. PROJECT INVOLVES A CONTRIBUTING STRUCTURE; YES. NO. DETAILED PROJECT DESCRIPTION INCLUDING MATERIALS, HEIGHT, DIMENSIONS, SQUARE FOOTAGE, LOCATION, ETC. GENERAL: Major Remodeling of the existing historic structure with rear addition, pool and pool deck Minor changes to existing accessory structure, side addition, shower addition MAIN BUILDING: MAIN BUILDING: MAIN FROM THE SUBMIT A PERPLACEMENT OF AN APPROVED THE PROJECT INVOLVES A HISTORIC STRUCTURE. ADDITIONAL PROJECT DESCRIPTION INCLUDING MATERIALS, HEIGHT, DIMENSIONS, SQUARE FOOTAGE, LOCATION, ETC. GENERAL: Major Remodeling of the existing historic structure with rear addition, pool and pool deck Minor changes to existing accessory structure, side addition, shower addition Addition of roof dormers	APPLICANT'S SIGNATURE:	Serge Mashtakov	DATE 11/26/2023
ELEVATION OF A STRUCTURE: YES ON THE APPLICATION OF A STRUCTURE: YES ON THE SUBMITTED PLANS, THE APPLICATE THAT IS INDIVIDUALLY LISTED ON THE NATIONAL REGISTER: YES NO DETAILED PROJECT INVOLVES A STRUCTURE THAT IS INDIVIDUALLY LISTED ON THE NATIONAL REGISTER: YES NO DETAILED PROJECT DESCRIPTION INCLUDIng MATERIALS, HEIGHT, pimensions, square footages to existing accessory structure, side addition, rear addition. MAIN BUILDING: Major remodeling, reconstruction of interior, rear addition.	ANY PERSON THAT MAKES CHANGES		ECC MICT CURNIT A NEW ARRUSTION
Main Building: Major remodeling, reconstruction of interior, rear addition. Addition of roof dormers	DETAILED PROJECT DESCRIPTION	AT IS INDIVIDUALLY LISTED ON THE NATIONAL REGIS ON INCLUDING MATERIALS, HEIGHT, DIMENSIONS, SO	QUARE FOOTAGE, LOCATION, ETC.
Addition of roof dormers			
Addition of roof dormers	MAIN BUILDING: Major remodeli	ing, reconstruction of interior, rear addition	on,
DEMOLITION (PLEASE FILL OUT AND ATTACH DEMOLITION APPENDIX):			
	DEMOLITION (PLEASE FILL OUT AND A	ATTACH DEMOLITION APPENDIX):	

APPLICATIONS MUST BE SUBMITTED IN PERSON WITH HARD COPIES BY 3PM ON THE SCHEDULED DEADLINE PLEASE SEND AN ELECTRONIC COPY OF ALL DOCUMENTS CITY_HARC@CITYOFKEYWEST-FL.GOV

PAVERS: Brick Sidewalks	FENCES: 6ft wood picket fence on sides
	Reconstruction of existing stone wall in the rear.
DECKS: Wood frame deck with composite decking	PAINTING: White or HARC Approved pastel color
SITE (INCLUDING GRADING, FILL, TREES, ETC):	POOLS (INCLUDING EQUIPMENT):
No grading is proposed. No fill. Tree protection	New inground pool
ACCESSORY EQUIPMENT (GAS, A/C, VENTS, ETC):	OTHER:
N/A	

OFFICIAL USE ONLY:	HARC COMMISSION REVIEW	EXPIRES ON:
MEETING DATE	APPROVED NOT APPROVED DEFERRED FOR FUTURE CONSIDERATION	INITIAL
MEETING DATE	APPROVEDNOT APPROVEDDEFERRED FOR FUTURE CONSIDERATION	INITIAL.
MEETING DATE	APPROVEDNOT APPROVEDDEFERRED FOR FUTURE CONSIDERATION	INITIAL.
STAFF REVIEW COMMENTS:	SECOND READING FOR DEMO	

THIS APPLICATION MAY BE REVIEWED BY PLANNING DEPARTMENT STAFF.

HARC CERTIFICATE OF APPROPRIATENESS: DEMOLITION APPENDIX



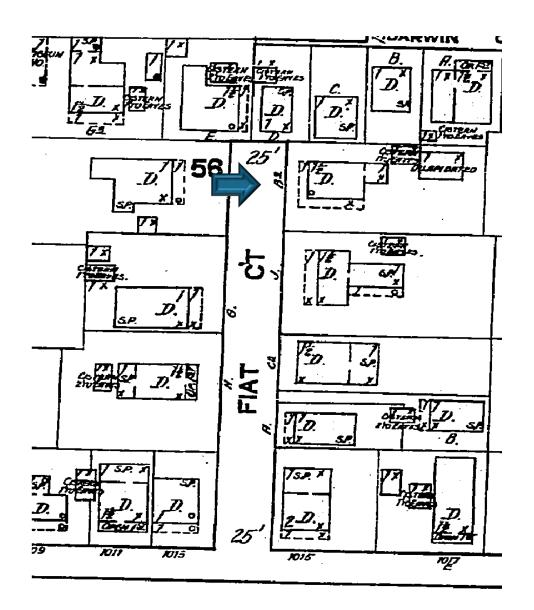
HARC COA#	INITIAL & DATE
4-2023-0047	
ZONING DISTRICT	BLDG PERMIT#

Key West, Flor			ZONING DISTRICT	BLDG PERMIT#
ADDRESS OF PROPOSED PROJECT; PROPERTY OWNER'S NAME: APPLICANT NAME:	Tina Barks,	c Ln, Key West Duncan Barks	, FL 33040 tibus Design LLC	
I hereby certify I am the owner of record Appropriateness, I realize that this project final inspection is required under this appl submitted for review.	and that the work s	hall conform to all app	olicable laws of this jurisdiction.	
PROPERTY OWNER'S SIGNATURE	Duncan	Barks	11/27/2	3 DATE AND PRINT NAME
	DETAILED PROJ	ECT DESCRIPTION O		
Demolition of the existing rea	addition, parts	of accessory bu	ilding exterior walls	

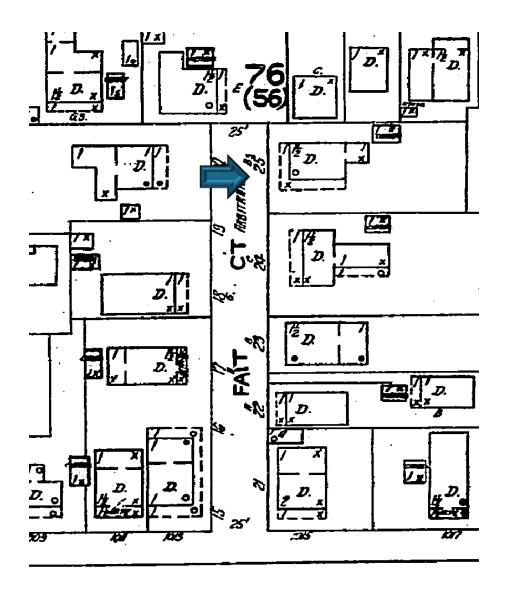
CRITERIA FOR DEMOLITION OF CONTRIBUTING OR HISTORIC STRUCTURES: Before any Certificate of Appropriateness may be issued for a demolition request, the Historic Architectural Review Commission must find that the following requirements are met (please review and comment on each criterion that applies): (1) If the subject of the application is a contributing or historic building or structure, then it should not be demolished unless its condition is irrevocably compromised by extreme deterioration or it does not meet any of the following criteria: (a) The existing condition of the building or structure is irrevocably compromised by extreme deterioration, N/A (2) Or explain how the building or structure meets the criteria below: (a) Embodies no distinctive characteristics of a type, period, or method of construction of aesthetic or historic significance in the city and is not a significant and distinguishable building entity whose components may lack individual distinction. N/A

Nothing in this application is intended to alter the authority of the Building Official to condemn for demolition dangered provided in Section 102-218 of the Land Development Regulations and Chapter 14 of the Code of Ordina	ous buildings, as
(b) Is not specifically associated with events that have made a significant contribution to local, state, or national	
Not associated with events of local, state nor national history.	
(c) Has no significant character, interest, or value as part of the development, heritage, or cultural characteristic state or nation, and is not associated with the life of a person significant in the past.	os of the city,
No significant character, interest, or value is affected by the proposed demolition.	
(d) Is not the site of a historic event with significant effect upon society.	
Property is not the site of a historic event.	
(e) Does not exemplify the cultural, political, economic, social, or historic heritage of the city.	
No cultural, political, economic, social, or historic heritage of the city is affected by the	demolition.
(f) Does not portray the environment in an era of history characterized by a distinctive architectural style.	
No distinctive architectural style is represented in the existing structures proposed to be demolis	shed.
(g) If a part of or related to a square, park, or other distinctive area, nevertheless should not be developed or pr	reserved
according to a plan based on the area's historic, cultural, natural, or architectural motif. Not part of the above.	
(h) Does not have a unique location or singular physical characteristic which represents an established and fan feature of its neighborhood or of the city, and does not exemplify the best remaining architectural type in a r	niliar visual neighborhood.
Not a unique location.	

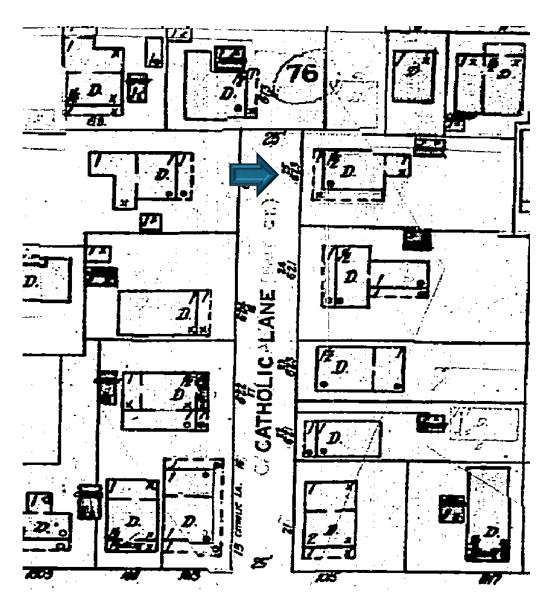
Nothing in this application is intended to alter the authority of the Building Official to condemn for demolition dangerous buildings, a provided in Section 102-218 of the Land Development Regulations and Chapter 14 of the Code of Ordinances.
and the state of t
(i) Has not yielded, and is not likely to yield, information important in history,
No historic information is yielded.
CRITERIA FOR DEMOLITION OF NON-CONTRIBUTING OR NON-HISTORIC STRUCTURES:
The following criteria will also be reviewed by the Historic Architectural Review Commission for proposed demolitions. To Commission shall not issue a Certificate of Appropriateness that would result in the following conditions (please review and comment on each criterion that applies):
(1) Removing buildings or structure that are important in defining the overall historic character of a district or neighborhood so that the character is diminished.
Historic character of the district and neighborhood will not be affected by the proposed demolition.
(2) Removing historic buildings or structures and thus destroying the historic relationship between buildings or structures and open space
The application does not requesting the demolition of the historic building.
(3) Pemoving on blotheir huilding and to all
(3) Removing an historic building or structure in a complex; or removing a building façade; or removing a significant later addition that is important in defining the historic character of a site or the surrounding district or neighborhood.
N/A
(4) Removing buildings or structures that would otherwise qualify as contributing.
N/A



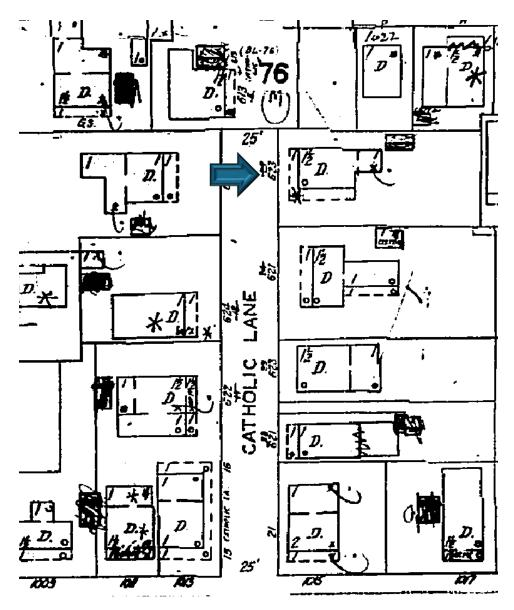
Sanborn Map 1912



Sanborn Map 1926



Sanborn Map 1948




Sanborn Map 1962


PROJECT PHOTOS



623 Catholic Lane circa 1965. Monroe County Library.

623 CATHOLIC LN (FRONT VIEW)





623 CATHOLIC LN (REAR VIEW)





623 CATHOLIC LN (LEFT VIEW)





623 CATHOLIC LN (RIGHT VIEW)






623 CATHOLIC LN (POOL HOUSE)













BEARING BASE: ALL BEARINGS ARE BASED ON N39°36'09"W ASSUMED ALONG THE CENTERLINE OF CATHOLIC LANE.

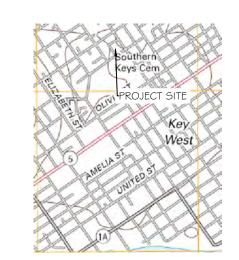
ALL ANGLES DEPICTED ARE 90 DEGREES UNLESS OTHERWISE INDICATED

ALL UNITS ARE SHOWN IN U.S. SURVEY FEET

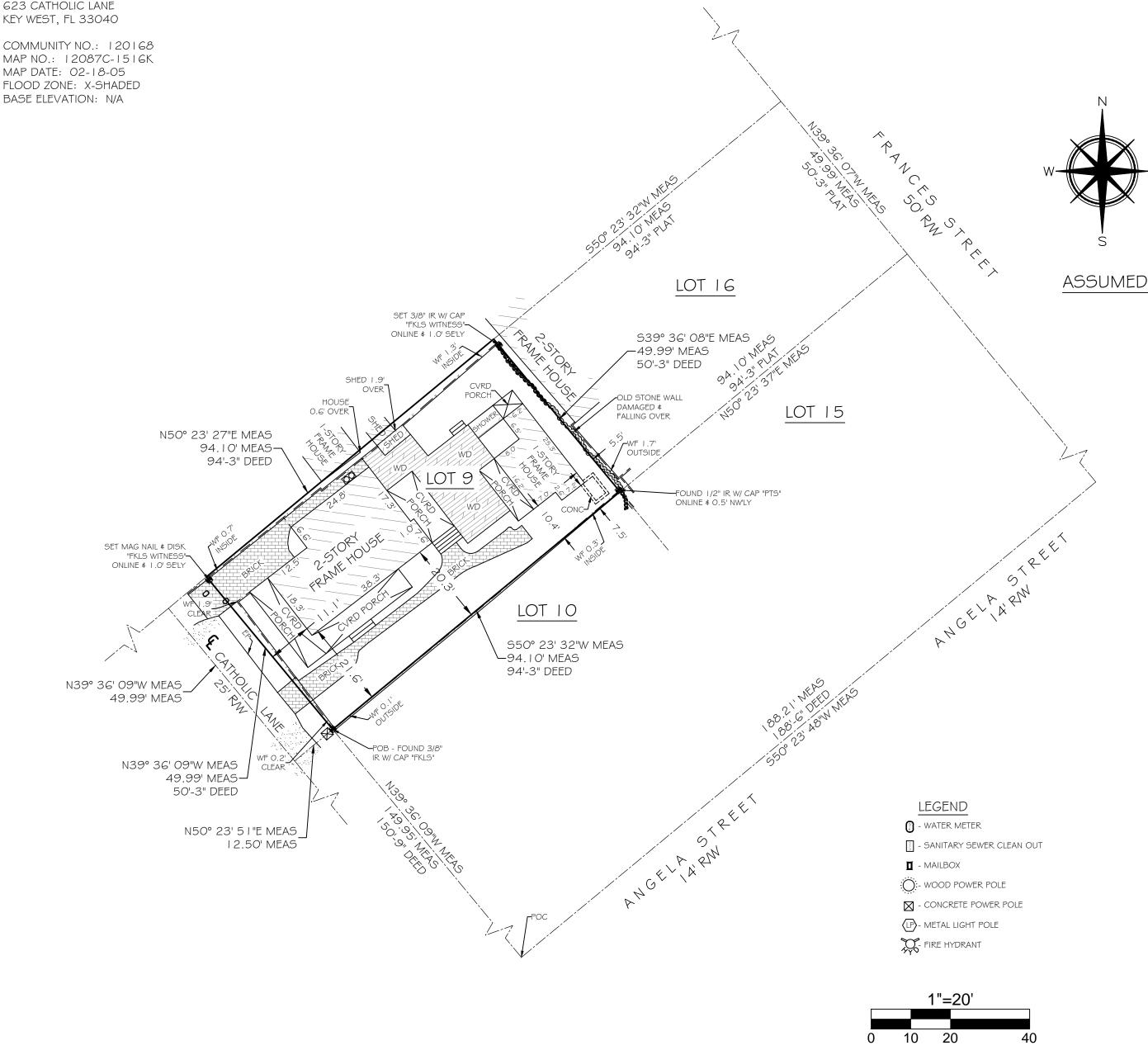
ADDRESS: 623 CATHOLIC LANE KEY WEST, FL 33040

MAP NO.: 12087C-1516K MAP DATE: 02-18-05 FLOOD ZONE: X-SHADED BASE ELEVATION: N/A

MAP OF BOUNDARY SURVEY



LOCATION MAP - NTS SEC. 06-T68S-R25E



CERTIFIED TO -

Tina Barks and Duncan Barks; Morgan Stanley Private Bank, NA; Oropeza Stones & Cardenas; Chicago Title Insurance Company;

NOTE: FOUNDATIONS BENEATH THE SURFACE ARE NOT SHOWN. MEASURED DIMENSIONS EQUAL THE FOLLOWING IS A LIST OF ABBREVIATIONS THAT MAY BE FOUND ON THIS SHEET. POC = POINT OF COMMENCEMENT PRC = POINT OF REVERSE CURVE PRM = PERMANENT REFERENCE

BFP = BACK-FLOW PREVENTER DFF = BACK-FLOW FREVENIER
BO = BLOW OUT
C \$ G = 2' CONCRETE CURB \$ GUTTER
CB = CONCRETE BLOCK
CBW = CONCRETE BLOCK WALL
CL = CENTERLINE CLF = CHAINLINK FENCE CM = CONCRETE MONUMENT

CM = CONCRETE MONUMENT
CONC = CONCRETE POWER POLE
CYP = CONCRETE POWER POLE
CVRD = COVERED
DELTA = CENTRAL ANGLE
DEASE = DRAINAGE EASEMENT
EL = ELEVATION
ENCL = ENCLOSURE
EP = EDGE OF PAVEMENT
FF = FINISHED FLOOR ELEVATION
FH = FIRE HYDRANT
FI = FENCE INSIDE
FND = FOUND
FO = FENCE OUTSIDE
FOL = FENCE ON LINE

MONUMENT PT = POINT OF TANGENT IR = IRON ROD L = ARC LENGTHLS = LANDSCAPING MB = MAILBOX MEAS = MEASURED MEAS = MEASURED
MF = METAL FENCE
MHWL = MEAN HIGH WATER LINE
NGVD = NATIONAL GEODETIC
VERTICAL DATUM (1929)
NTS = NOT TO SCALE
OH = ROOF OVERHANG
OHW = OVERHEAD WRES
PC = POINT OF CURVE
PM = PAPPLIC METEP PM = PARKING METER PCC = POINT OF COMPOUND CURVE PCP = PERMANENT CONTROL POINT PK = PARKER KALON NAIL

POB = POINT OF BEGINNING PI = POINT OF INTERSECTION

PT = POINT OF TANGENT
R = RADIUS
RW = RIGHT OF WAY LINE
SSCO = SANITARY SEWER CLEAN-OUT
SW = SIDE WALK
TBM = TEMPORARY BENCHMARK
TOB = TOP OF BANK
TOS = TOE OF SLOPE
TS = TRAFFIC SIGN
TYP = TYPICAL
U/R = UNREADABLE
U/E = UTILITY EASEMENT
WD = WOOD DECK.
WF = WOOD DECK.
WF = WOOD LANDING
WM = WATER METER
WPP = WOOD POWER POLE
WRACK LINE = LINE OF DEBRIS ON SHORE
W/ = WATER VALVE

NOTE: LEGAL DESCRIPTIONS HAVE BEEN FURNISHED BY THE CLIENT OR HIS/HER REPRESENTATIVE.PUBLIC RECORDS HAVE NOT BEEN RESEARCHED BY THE SURVEYOR TO DETERMINE THE ACCURACY OF THESE DESCRIPTIONS NOR HAVE ADJOINING PROPERTIES BEEN RESEARCHED TO DETERMINE OVERLAPS OR HIATUS. ADDITIONS OR DELETIONS TO SURVEY MAP OR REPORT BY OTHER THAN THE SIGNING PARTY IS PROHIBITED WITHOUT WRITTEN CONSENT OF THE SIGNING PARTY. THE BOLD LINE SHOWN HEREON REPRESENTS THE SURVEYORS OPINION OF THE DEED LINES. THE MEAN HIGH WATER LINE WAS NOT DETERMINED FOR THIS SURVEY, THE APPARENT MEAN HIGH WATER LINE IS SHOWN FOR REFERENCE ONLY.

SCALE: 1"=20' FIELD WORK DATE 12/06/2022 MAP DATE | 2/13/202 XX/XX/XXXX SHEET OF

IDG

22-362

DRAWN BY

JOB NO.

I HEREBY CERTIFY THAT THIS SURVEY WAS MADE UNDER MY RESPONSIBLE CHARGE AND MEETS THE STANDARDS OF PRACTICE AS SET FORTH BY THE FLORIDA BOARD OF PROFESSIONAL SURVEYORS AND MAPPERS IN CHAPTER 5J-17, FLORIDA ADMINISTRATIVE CODE, PURSUANT TO SECTION 472.027, FLORIDA STATUTES AND COMPLIES WITH CHAPTER 177, FLORIDA STATUTES.





LEGAL DESCRIPTION -

Lot 9, according to subdivision of Lot 1, Square 56, City of Key West, made by George G. Watson, and recorded in Book K, Monroe County, Records, Pages 23 and 24 of the 8th day of March, A/d/, 1880, COMMENCING 150 feet 9 inches from the corner of an alley 25 feet wide, and distant 188 feet 6 inches from the corner of Grinnell and Angela Streets, and running thence along said Alley in a Northwesterly direction 50 feet 3 inches; thence in a Northeasterly direction 94 feet 3 inches; thence in a Southeasterly direction 50 feet 3 inches; thence in a Southwesterly direction 94 feet 3 inches to the Place of Beginning; said Lot 9 being more particularly described as follows: COMMENCE at the intersection of the Southwesterly right of way line of Francis Street with the Northwesterly right of way line of Angela Street and run thence Southwesterly along the said Northwesterly right of way line of the said Angela Street for a distance of 188.5 feet (188' 6") to the Northeasterly right of way line of an Alley; thence run Northwesterly along the said Northeasterly right of way line of the said Alley for a distance of 150.75 feet (150'9") to the Point of Beginning of the parcel of land being described herein; thence continue Northwesterly along the said Northeasterly right of way line of the said Alley for a distance of 50.25 feet (50' 3"); thence Northeasterly and at right angles for a distance of 94.25 feet (94' 3"); thence Southeasterly and at right angles for a distance of 50.25 feet (50' 3"); thence Southwesterly and at right angles for a distance of 94.25 feet (94' 3") back to the Point of Beginning.

TOTAL AREA = 4,704.35 SQFT±

PROPOSED DESIGN

HARC APPLICATION PLANS FOR 623 CATHOLIC LN


SITE LOCATION

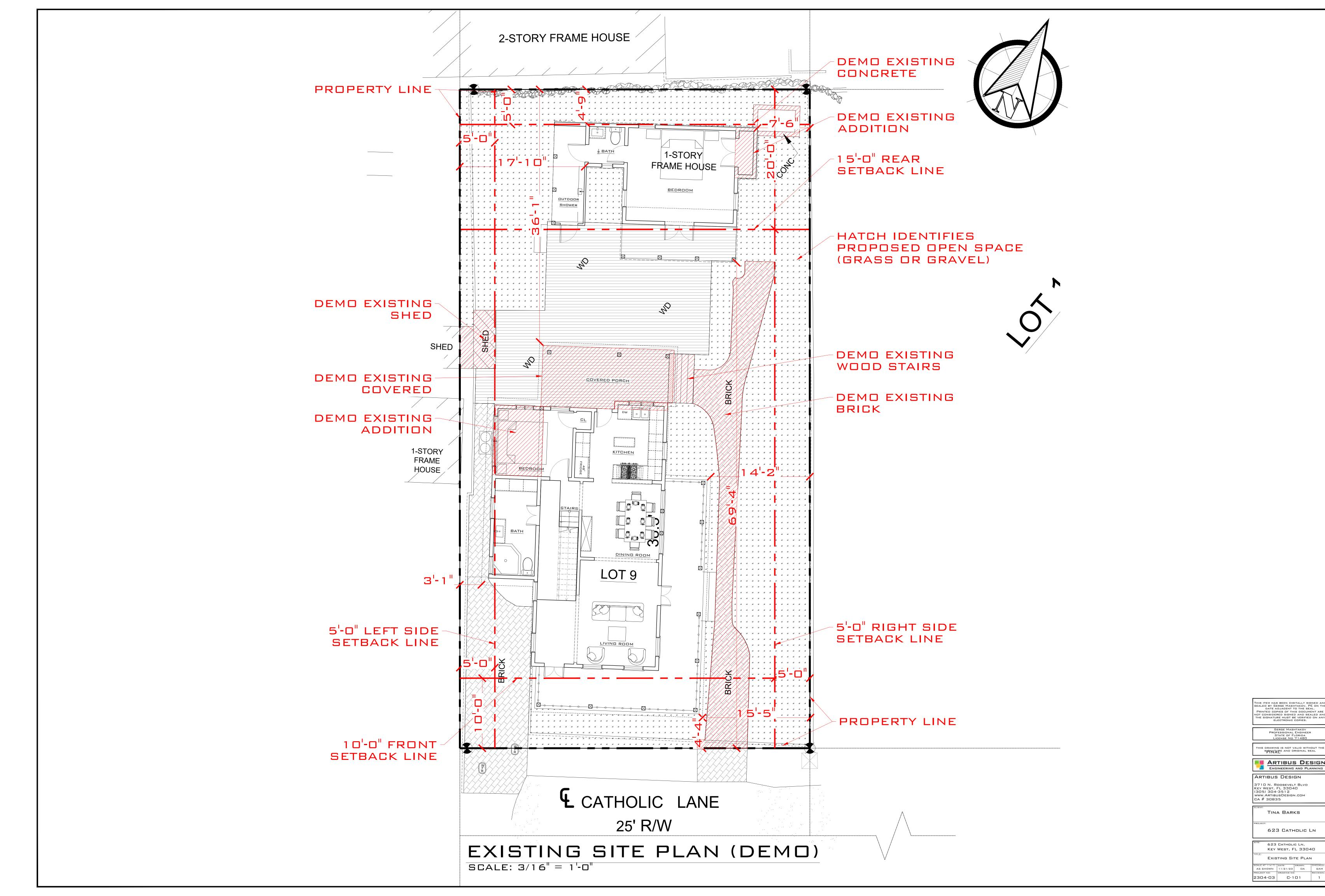


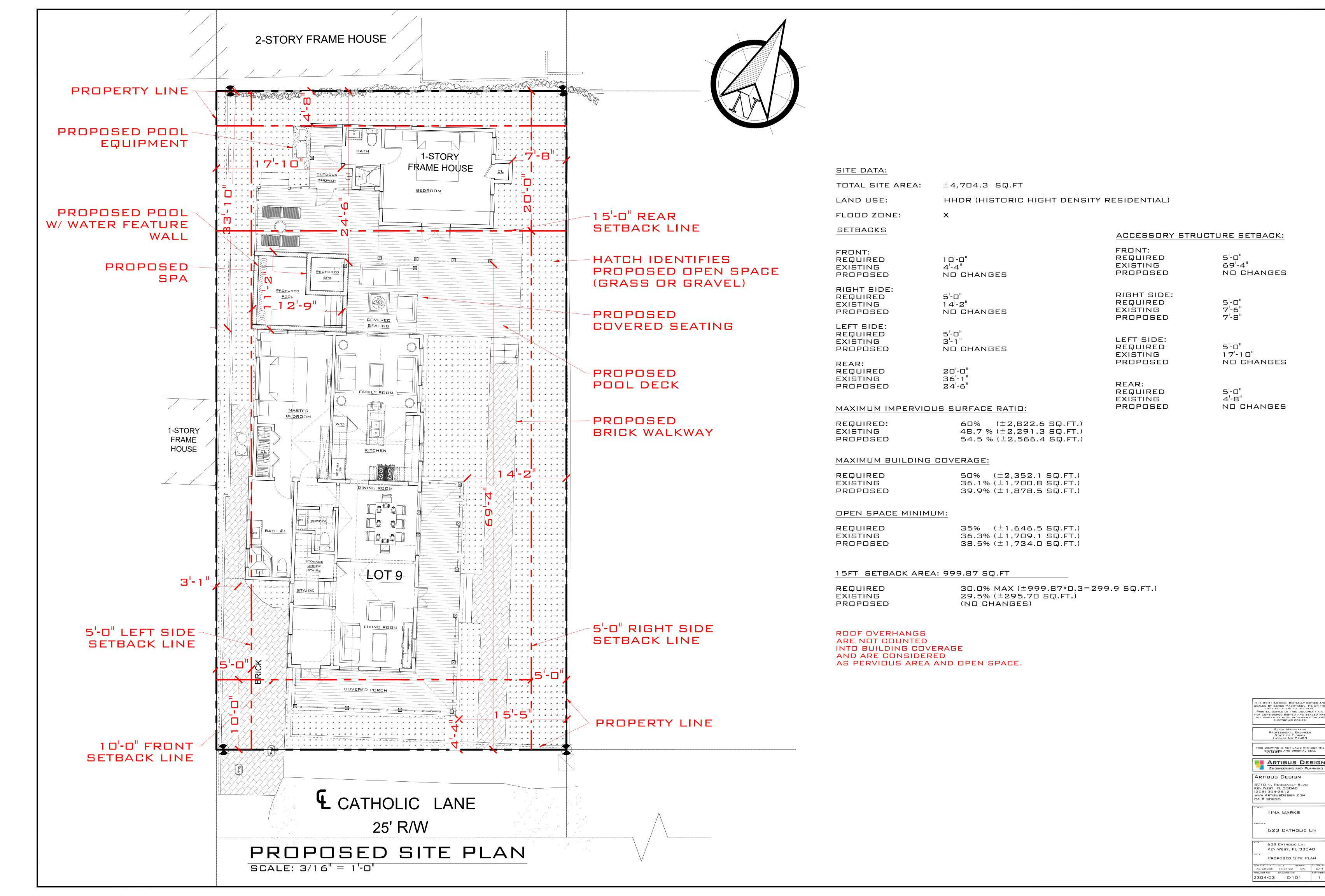
LOCATION MAP:

PROJECT LOCATION:
623 CATHOLIC LN,
KEY WEST, FL 33040

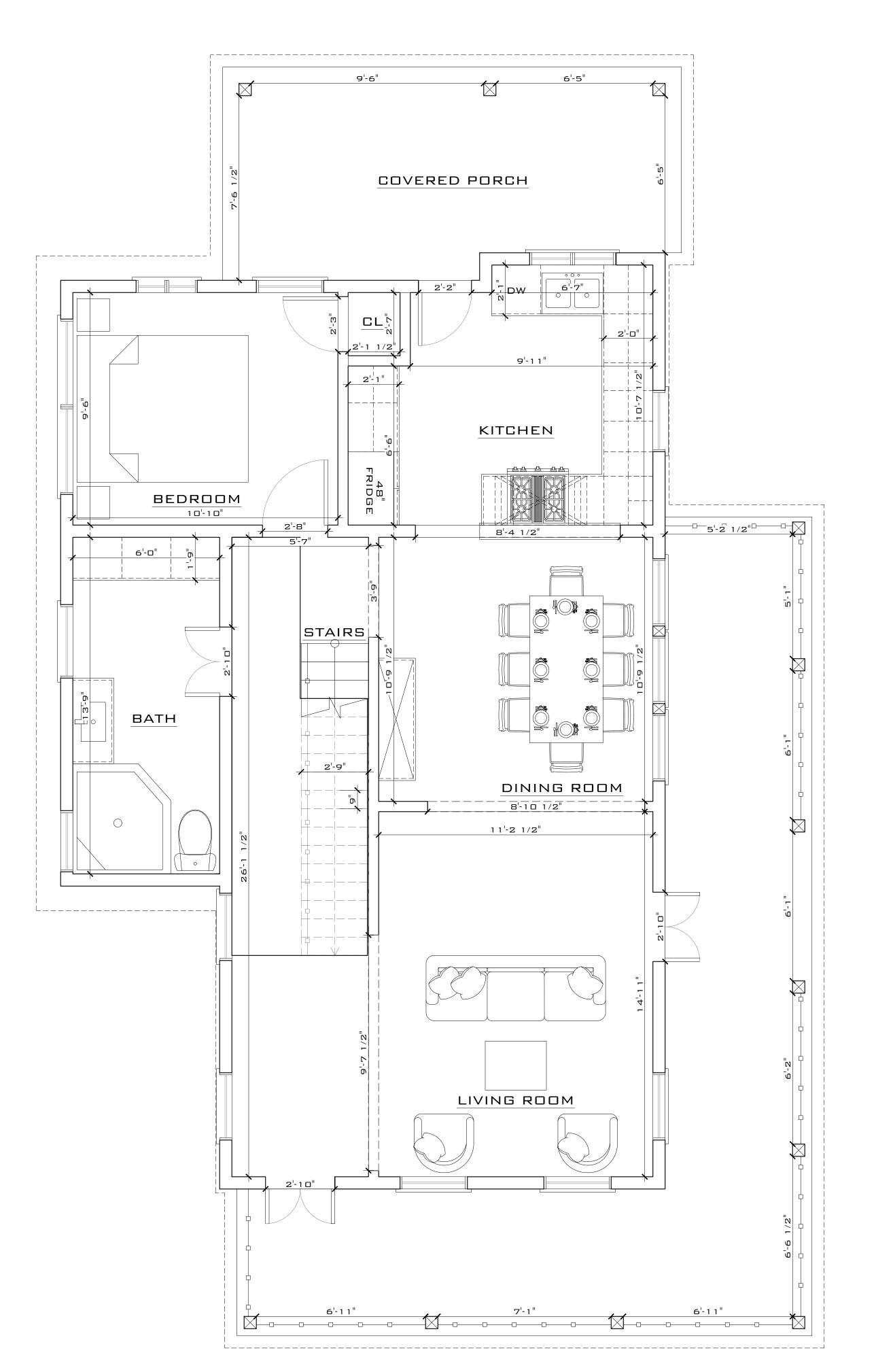
CLIENT: TINA BARKS





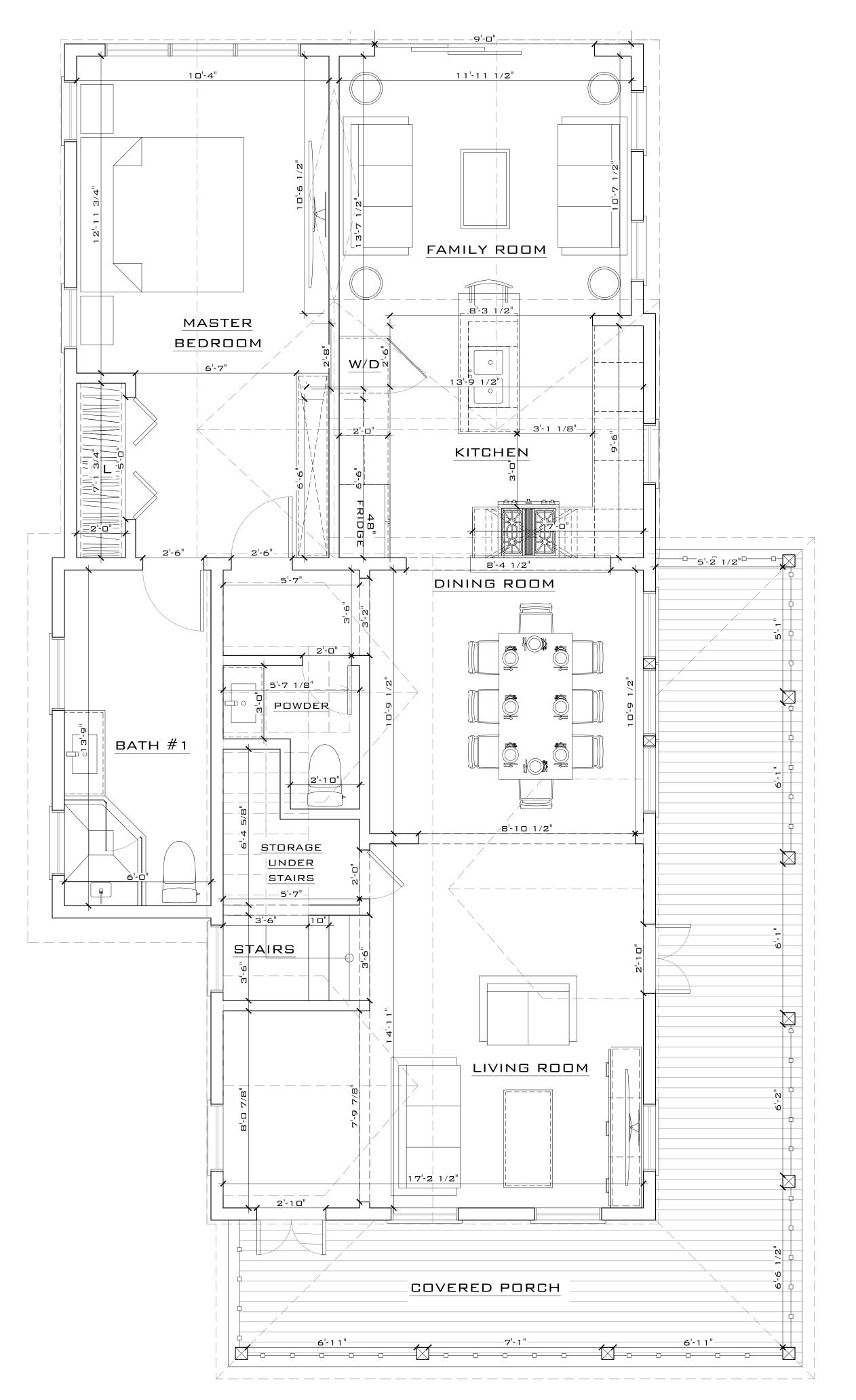


PROFESSIONAL ENGINE STATE OF FLORIDA LICENSE NO 71480




EXISTING 1ST FLOOR PLAN

SCALE: 1/4" = 1'-0"



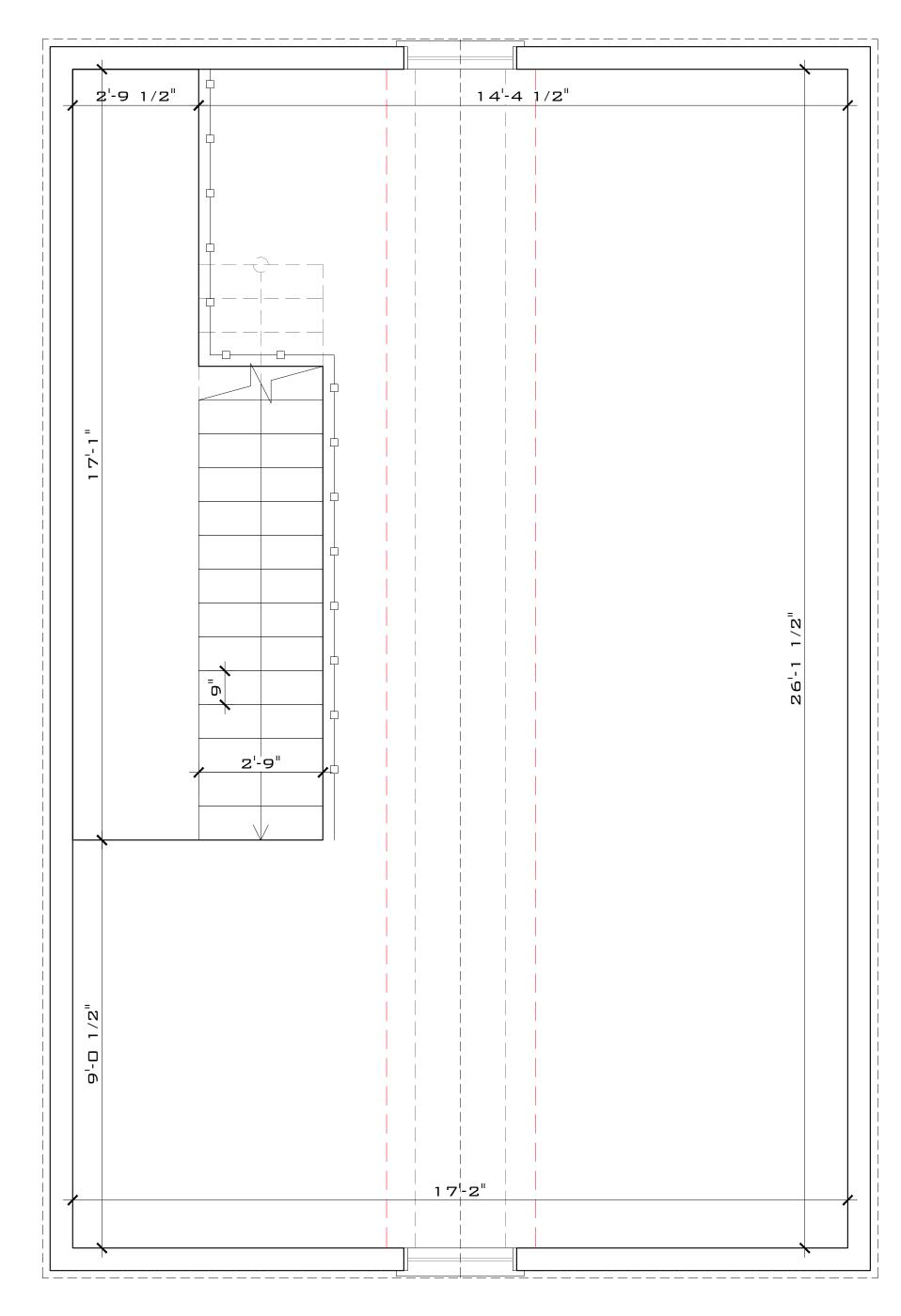
PROPOSED 1ST FLOOR PLAN

SCALE: 1/4" = 1'-0"

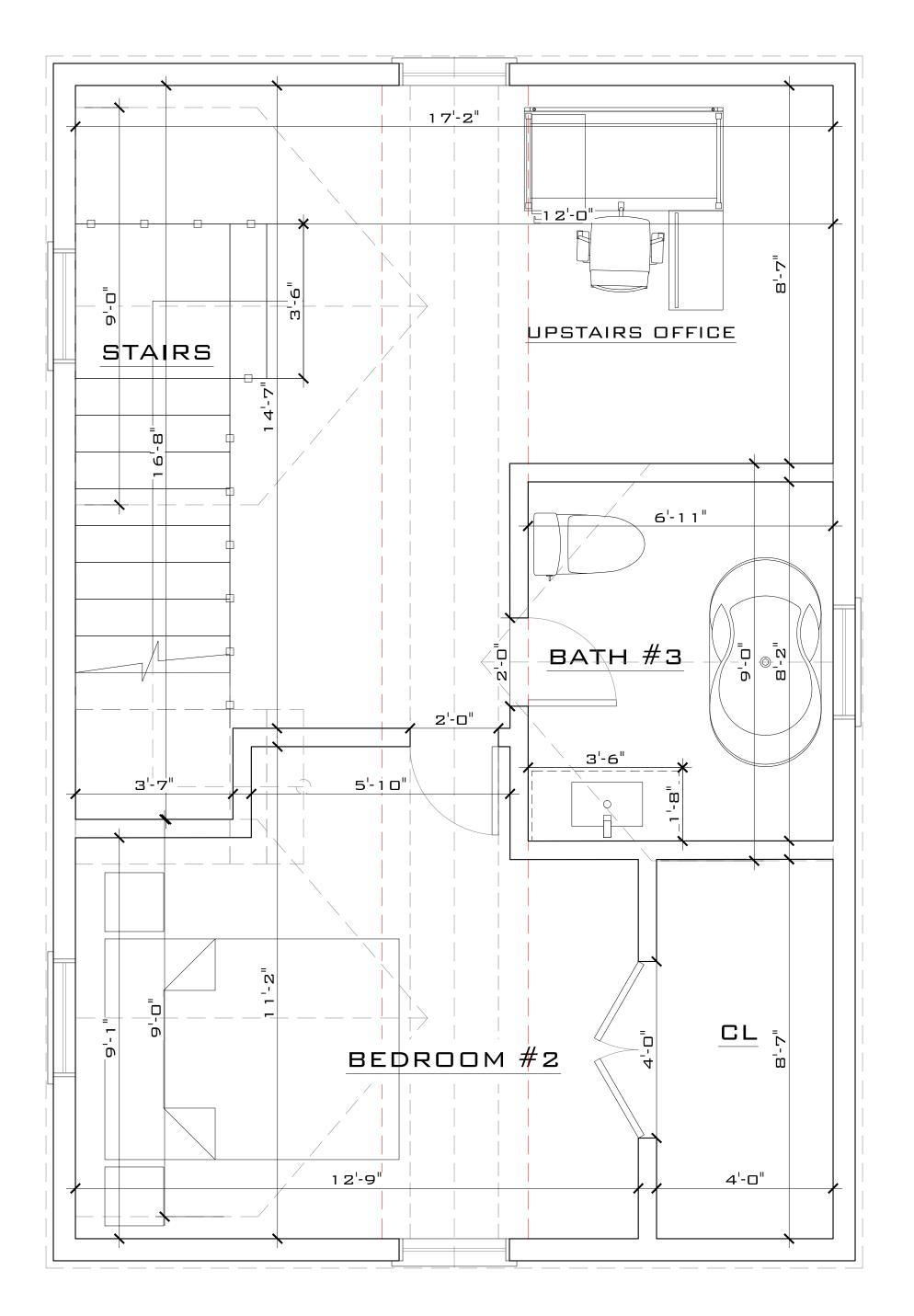


PROPOSED SITE PLAN


2304-03 C-101

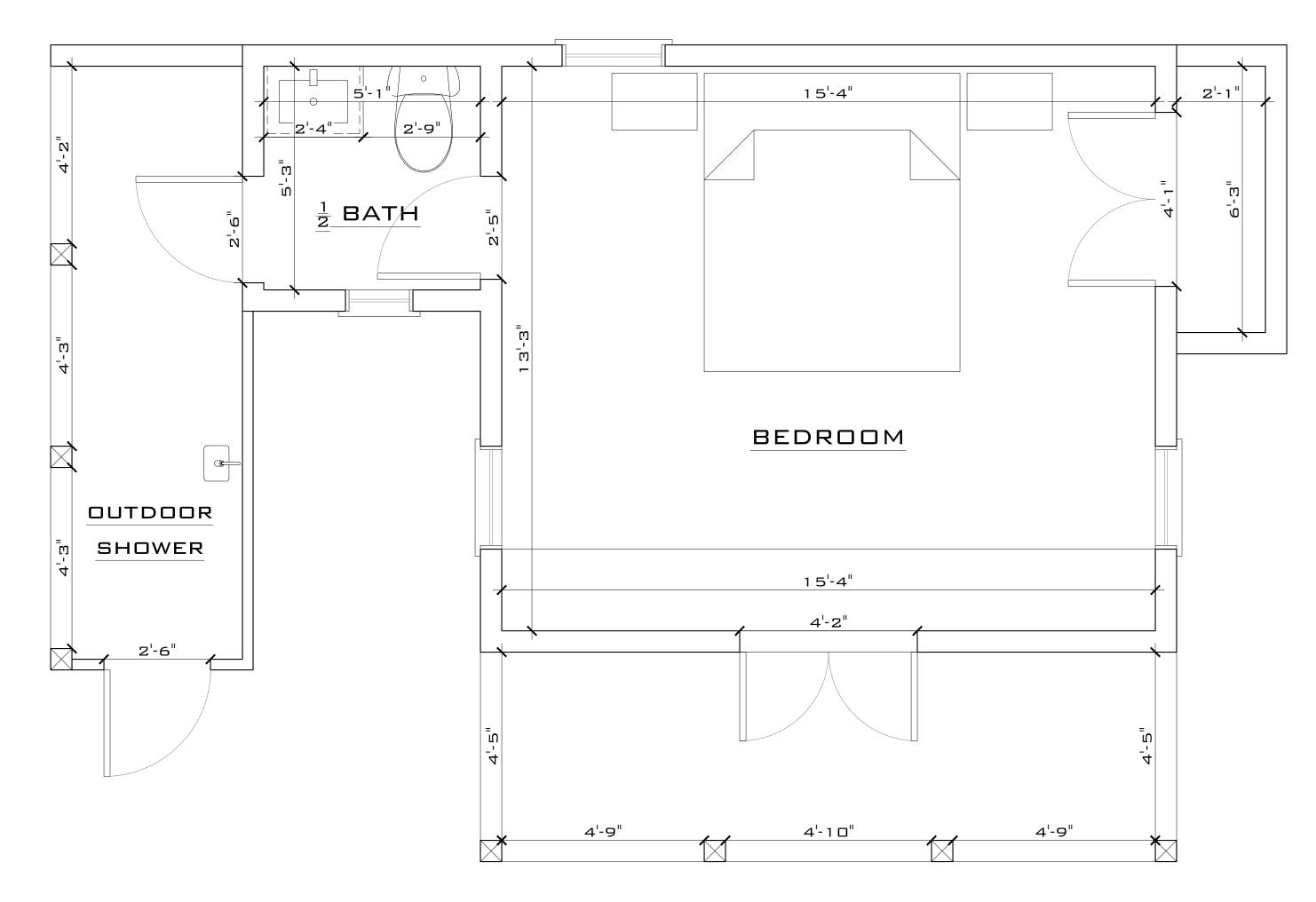


EXISTING 2ND FLOOR PLAN
SCALE: 1/4" = 1'-0"



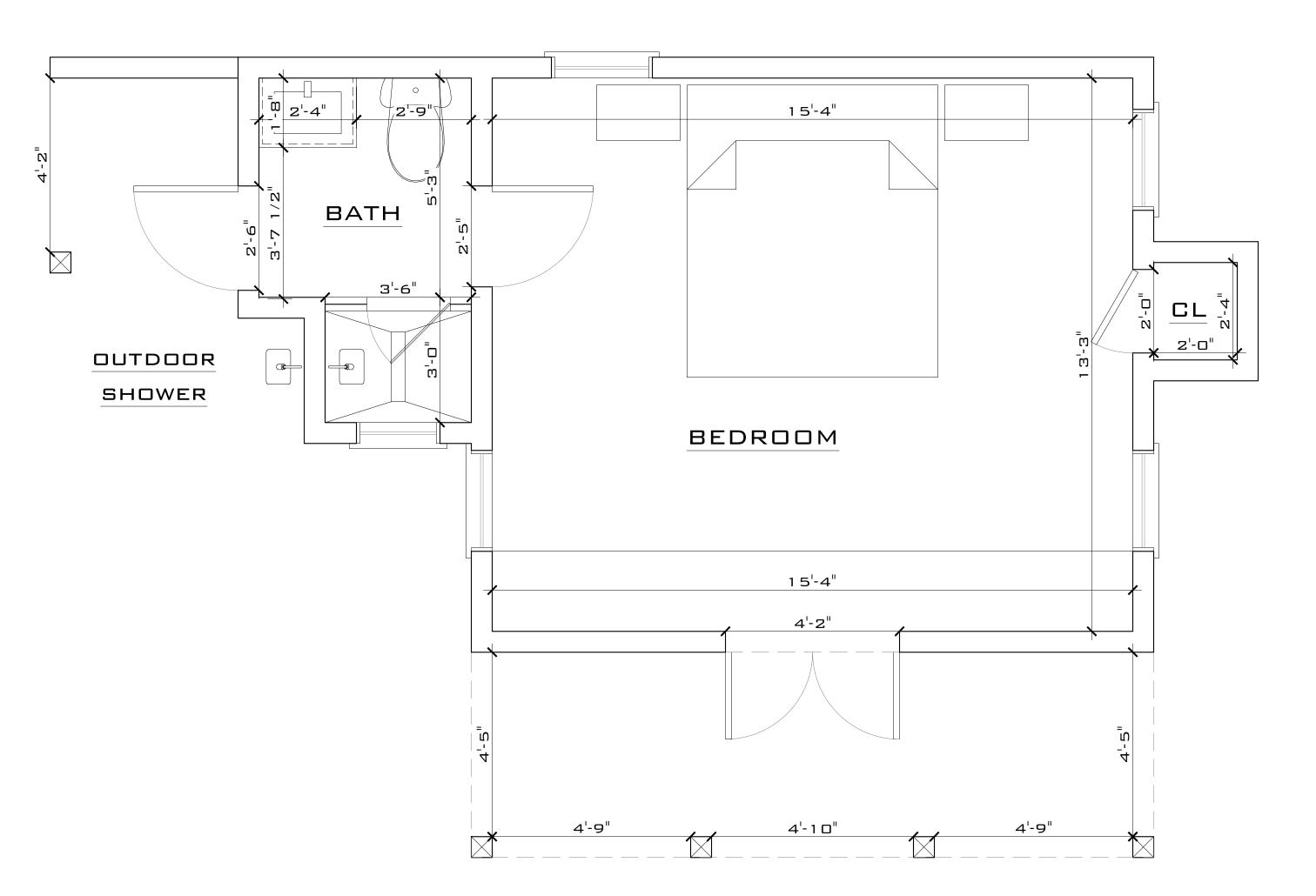
PROPOSED 2ND FLOOR PLAN






EXISTING FLOOR PLAN (POOL HOUSE)

SCALE: 1/2" = 1'-0"



PROPOSED FLOOR PLAN (POOL HOUSE)

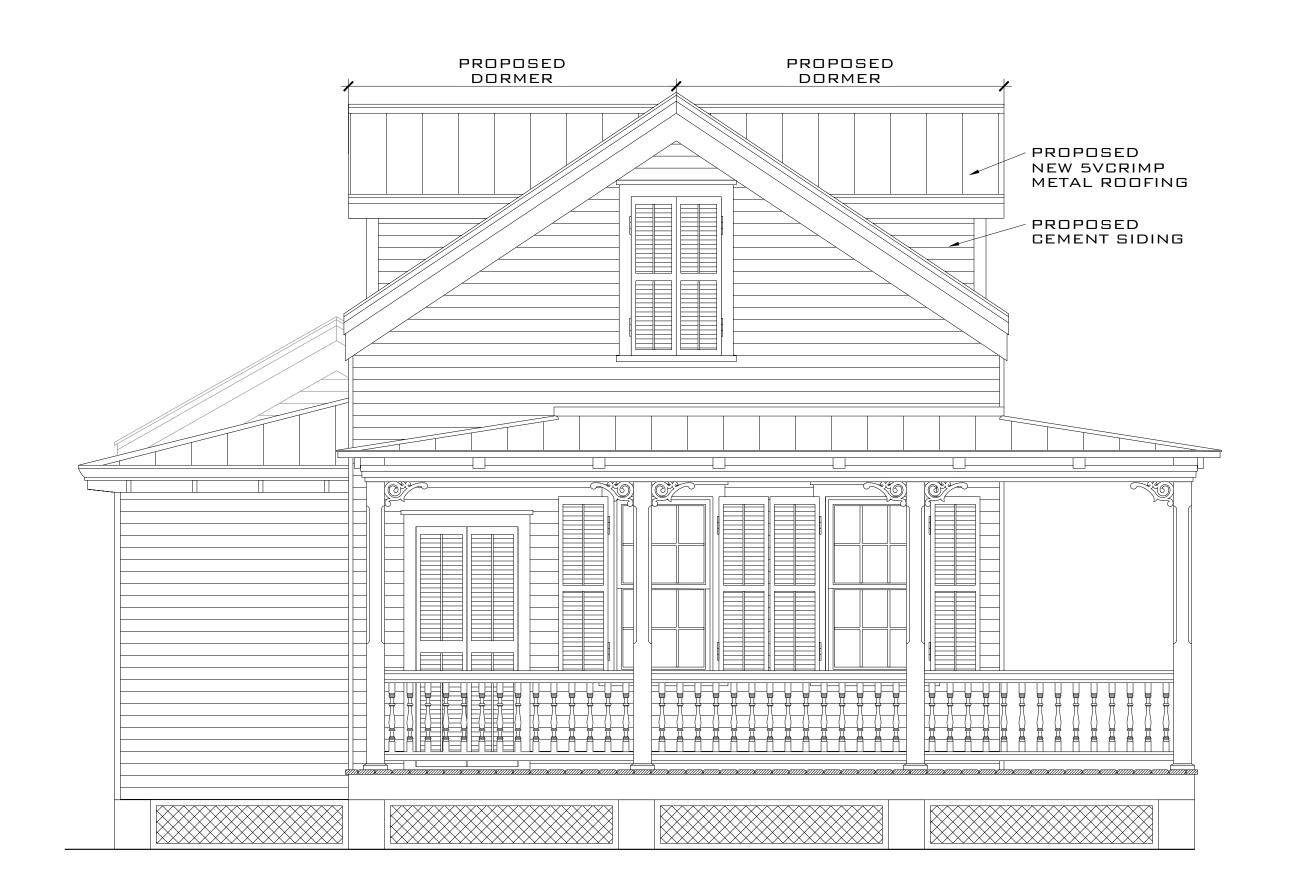
SCALE: 1/2" = 1'-0"





EXISTING FRONT ELEVATION

SCALE: 3/8" = 1'-0"



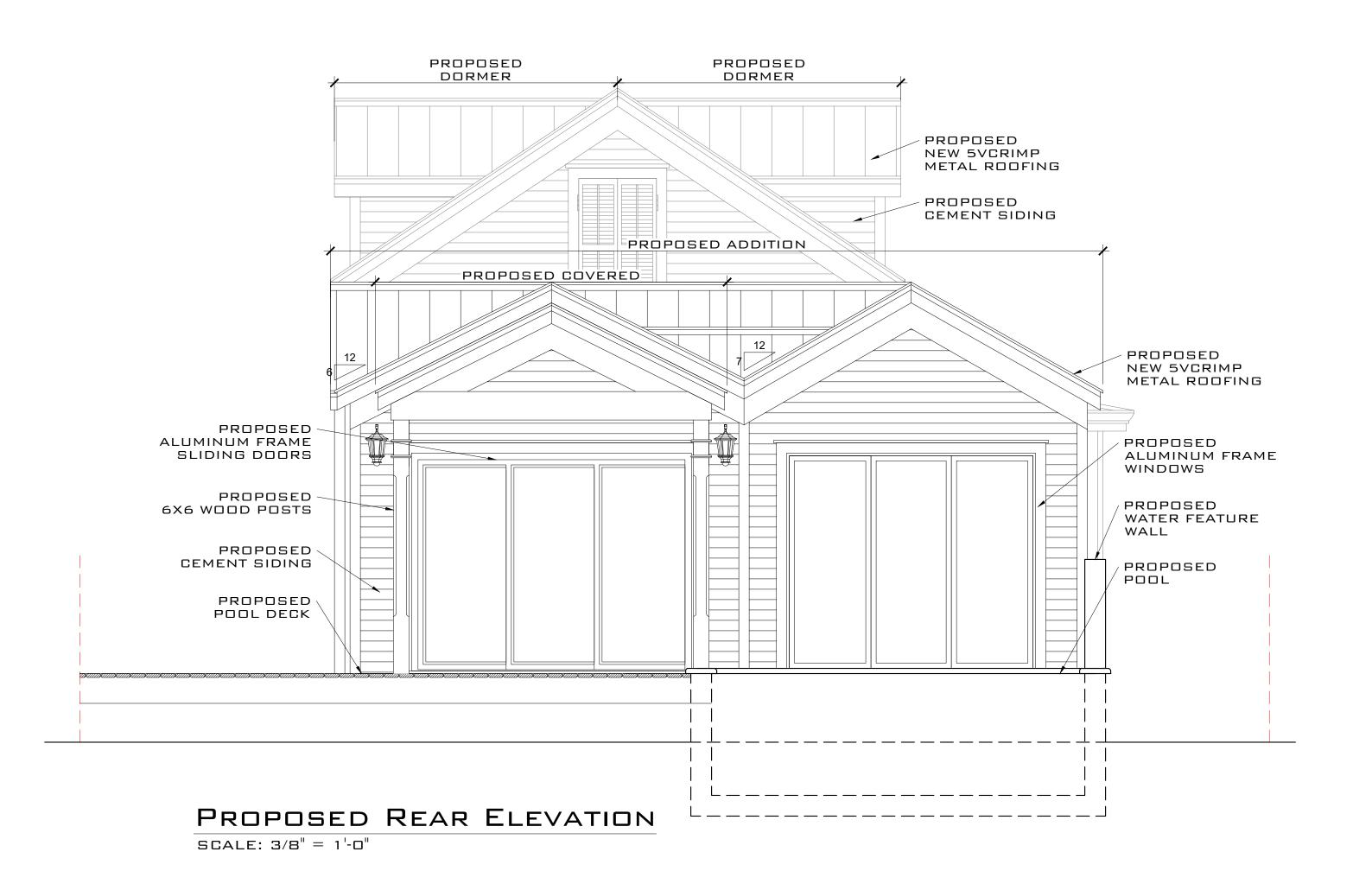
PROPOSED FRONT ELEVATION

SCALE: 3/8" = 1'-0"



EXISTING REAR ELEVATION

SCALE: 3/8" = 1'-0"



THIS ITEM HAS BEEN DIGITALLY SIGNED AND SEALED BY SERGE MASHTAKOV, PE ON THE DATE ADJACENT TO THE SEAL.

PRINTED COPIES OF THIS DOCUMENT ARE NOT CONSIDERED SIGNED AND SEALED AND THE SIGNATURE MUST BE VERIFIED ON ANY ELECTRONIC COPIES.

SERGE MASHTAKOV PROFESSIONAL ENGINEER STATE OF FLORIDA LICENSE NO 714BO

THIS DRAWING IS NOT VALID WITHOUT THE SPINARE AND ORIGINAL SEAL

ARTIBUS DESIGN

3710 N. ROOSEVELT BLVD KEY WEST, FL 33040 (305) 304-3512 WWW.ARTIBUSDESIGN.COM CA # 30835

CLIENT:

TINA BARKS

PROJECT:

623 CATHOLIC LN,

KEY WEST, FL 33040

TITLE:

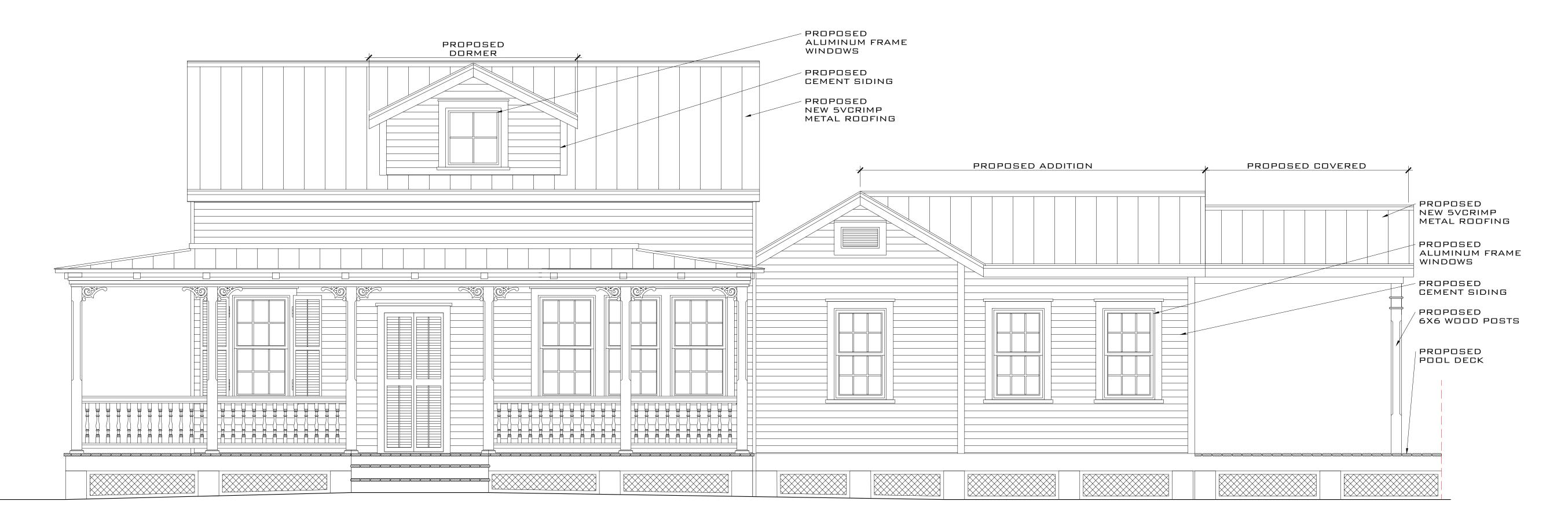
PROPOSED ELEVATIONS

SCALE AT 11x17: DATE:

AS SHOWN 11/21/23 DA SAM PROJECT NO: DRAWING NO: REVISION:



EXISTING RIGHT ELEVATION SCALE: 3/8" = 1'-0"



PROPOSED RIGHT ELEVATION SCALE: 3/8" = 1'-0"

THIS ITEM HAS BEEN DIGITALLY SIGNED AND SEALED BY SERGE MASHTAKOV, PE ON THE DATE ADJACENT TO THE SEAL.

PRINTED COPIES OF THIS DOCUMENT ARE NOT CONSIDERED SIGNED AND SEALED AND THE SIGNATURE MUST BE VERIFIED ON ANY ELECTRONIC COPIES.

SERGE MASHTAKOV PROFESSIONAL ENGINEER STATE OF FLORIDA LICENSE NO 71480

THIS DRAWING IS NOT VALID WITHOUT THE SENTE AND DRIGINAL SEAL

ARTIBUS DESIGN
ENGINEERING AND PLANNING

ARTIBUS DESIGN
3710 N. RODSEVELT BLVD KEY WEST, FL 33040
(305) 304-3512
WWW.ARTIBUSDESIGN.COM CA # 30835

GLIENT:

TINA BARKS

PROJECT:

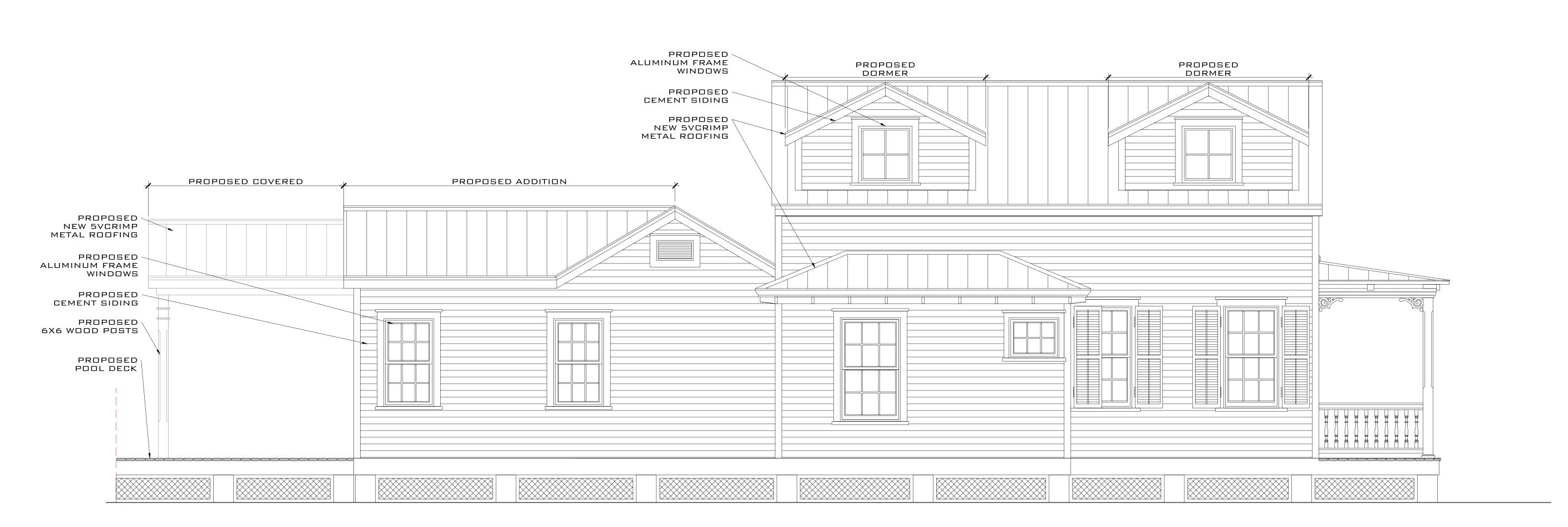
623 CATHOLIC LN

623 CATHOLIC LN,
KEY WEST, FL 33040
PROPOSED ELEVATIONS



EXISTING LEFT ELEVATION

SCALE: 3/8" = 1'-0"



PROPOSED LEFT ELEVATION

SCALE: 3/8" = 1'-0"

THIS ITEM HAS BEEN DIGITALLY SIGNED AND SEALED BY SERGE MASHTAKOV, PE ON THE DATE ADJACENT TO THE SEAL.

PRINTED COPIES OF THIS DOCUMENT ARE NOT CONSIDERED SIGNED AND SEALED AND THE SIGNATURE MUST BE VERIFIED ON ANY ELECTRONIC COPIES.

SERGE MASHTAKOV PROFESSIONAL ENGINEER STATE OF FLORIDA LICENSE NO 71 480

THIS DRAWING IS NOT VALID WITHOUT THE SENTE AND ORIGINAL SEAL

ARTIBUS DESIGN

ARTIBUS DESIGN

3710 N. ROOSEVELT BLVD KEY WEST, FL 33040
(305) 304-3512

WWW.ARTIBUSDESIGN.COM CA # 30835

SITE: 623 CATHOLIC LN,
KEY WEST, FL 33040

TITLE:
PROPOSED ELEVATIONS

SCALE AT 11x17: DATE: DRAWN: CHECKEO:
AS SHOWN 11/21/23 DA SAM
PROJECT NO: DRAWING NO: REVISION:

2304-03 A-106

623 CATHOLIC LN



EXISTING RIGHT ELEVATION SCALE: 3/8" = 1'-0"



PROPOSED RIGHT ELEVATION SCALE: 3/8" = 1'-0"

THIS ITEM HAS BEEN DIGITALLY SIGNED AND SEALED BY SERGE MASHTAKOV, PE ON THE DATE ADJACENT TO THE SEAL.

PRINTED COPIES OF THIS DOCUMENT ARE NOT CONSIDERED SIGNED AND SEALED AND THE SIGNATURE MUST BE VERIFIED ON ANY ELECTRONIC COPIES. SERGE MASHTAKOV PROFESSIONAL ENGINEER STATE OF FLORIDA LICENSE NO 71480

IS DRAWING IS NOT VALID WITHOUT THE

ARTIBUS DESIGN 3710 N. RODSEVELT BLVD KEY WEST, FL 33040 (305) 304-3512 www.ARTIBUSDESIGN.COM CA # 30835

TINA BARKS

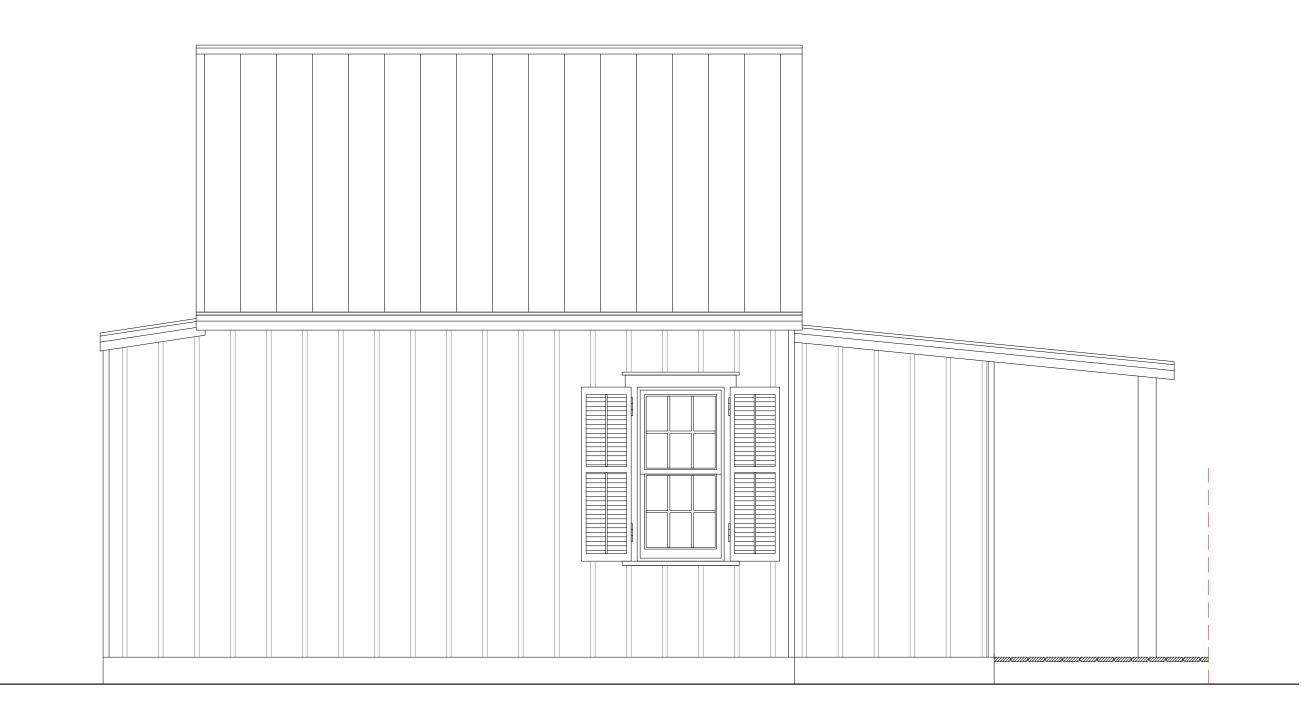
623 CATHOLIC LN

KEY WEST, FL 33040 PROPOSED ELEVATIONS



EXISTING FRONT ELEVATION

SCALE: 3/8" = 1'-0"



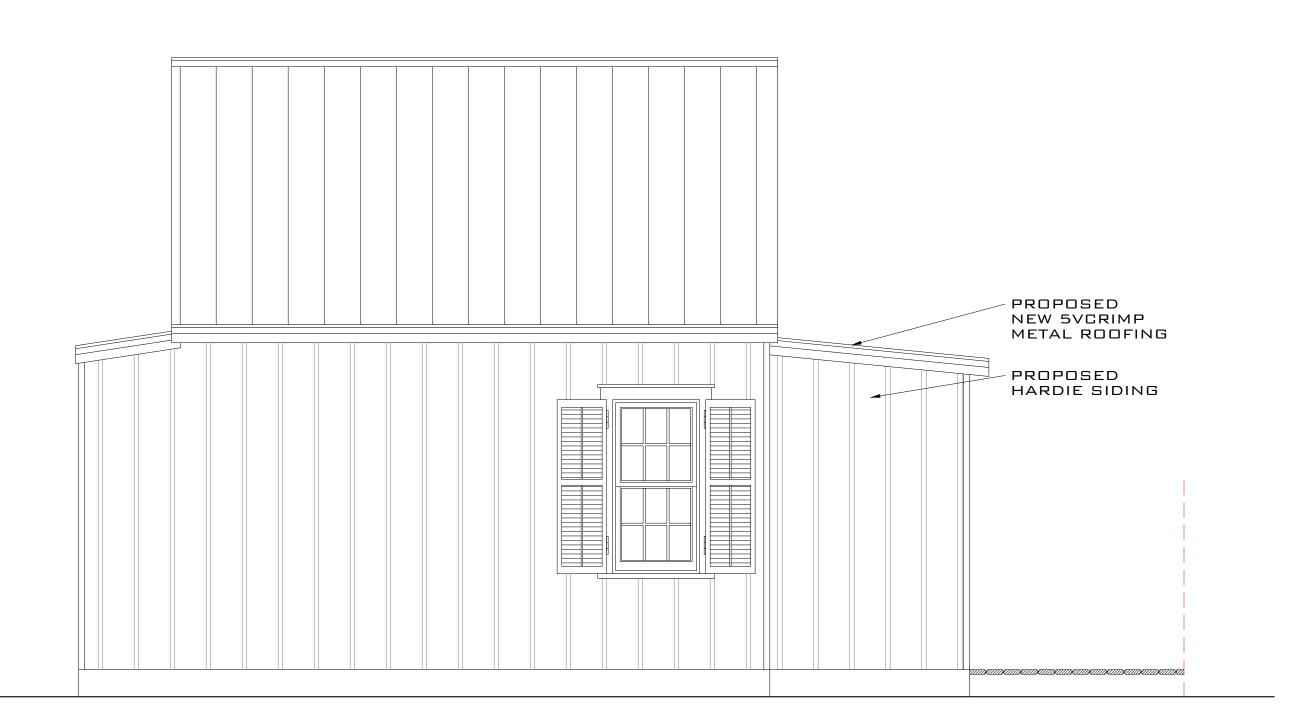
EXISTING REAR ELEVATION

SCALE: 3/8" = 1'-0"




PROPOSED FRONT ELEVATION

SCALE: 3/8" = 1'-0"



PROPOSED REAR ELEVATION

SCALE: 3/8" = 1'-0"



THIS DRAWING IS NOT VALID WITHOUT THE SEAL

ARTIBUS DESIGN
ENGINEERING AND PLANNING

ARTIBUS DESIGN

3710 N. ROOSEVELT BLVD
KEY WEST, FL 33040
(305) 304-3512
www.ARTIBUSDESIGN.COM
CA # 30835

TINA BARKS

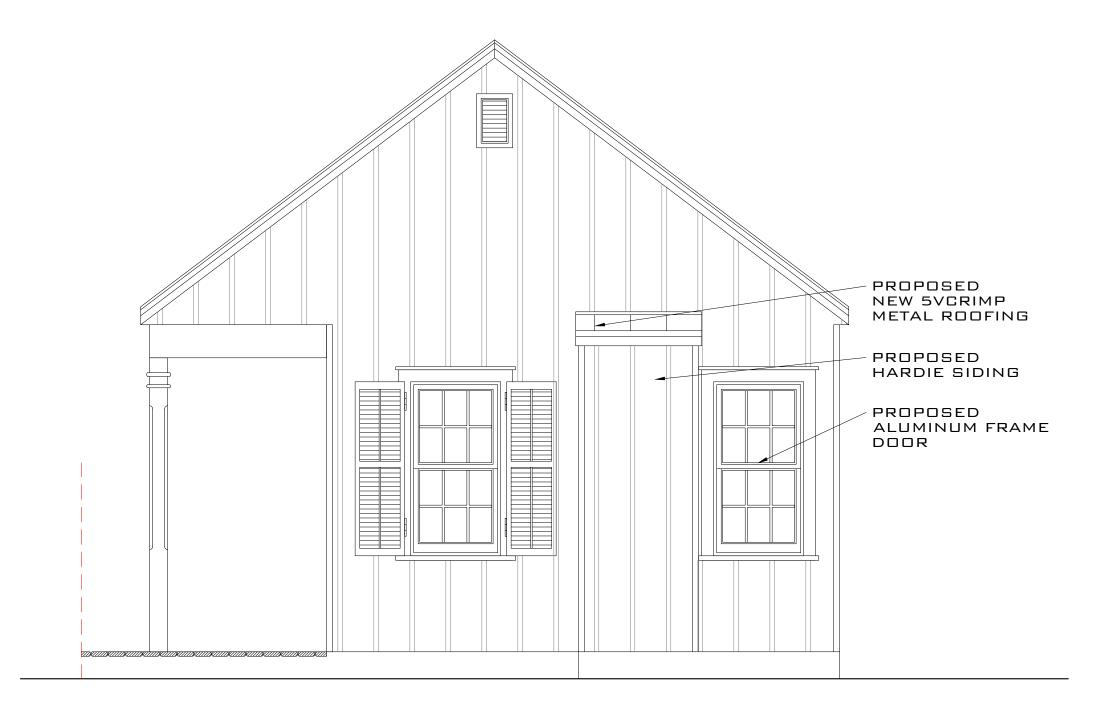
623 CATHOLIC LN

TE: 623 CATHOLIC LN,



EXISTING RIGHT ELEVATION

SCALE: 3/8" = 1'-0"



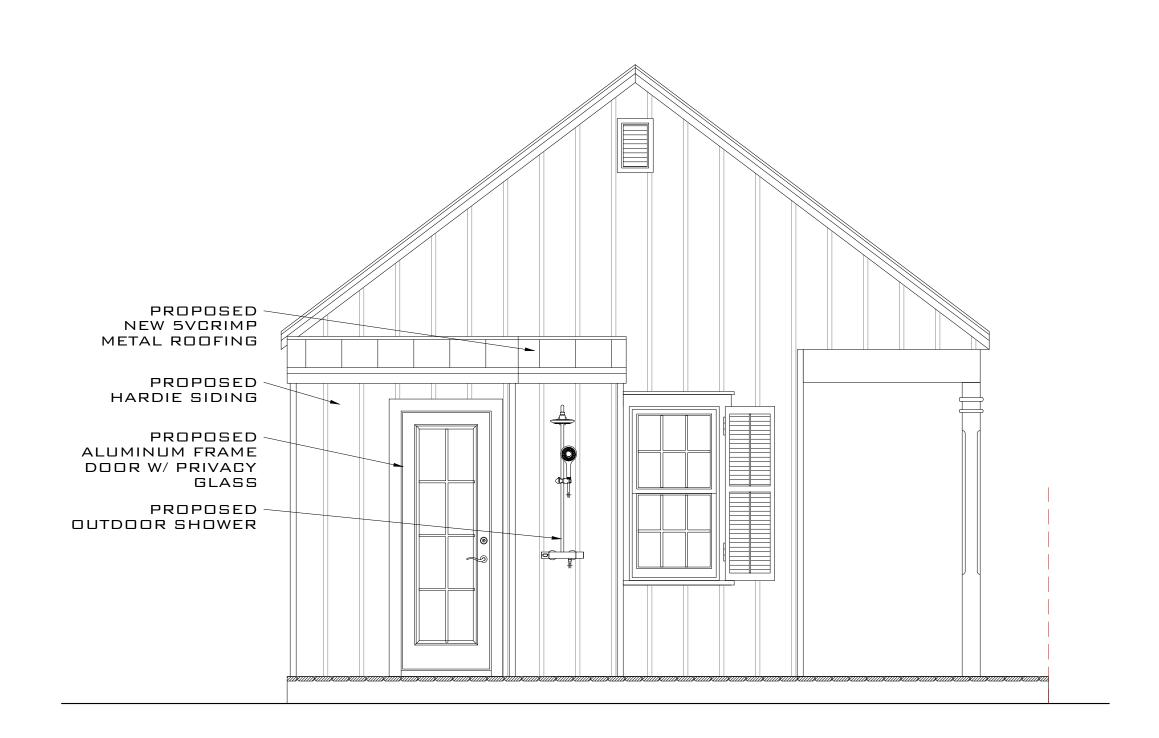
PROPOSED RIGHT ELEVATION

SCALE: 3/8" = 1'-0"




EXISTING LEFT ELEVATION

SCALE: 3/8" = 1'-0"



PROPOSED LEFT ELEVATION

SCALE: 3/8" = 1'-0"



623 CATHOLIC LN,
KEY WEST, FL 33040
PROPOSED ELEVATIONS

The Historic Architectural Review Commission will hold a public meeting at <u>5:00 p.m., December 19, 2023, at</u> <u>City Hall, 1300 White Street</u>, Key West, Florida. The purpose of the hearing will be to consider a request for:

RENOVATIONS TO EXISTING HISTORIC HOUSE, INCLUDING NEW DORMERS AND REAR ADDITION. MINOR CHANGES TO EXISTING ACCESSORY STRUCTURE. NEW POOL AND POOL DECK. DEMOLITION OF SIDE AND REAR ADDITIONS AT MAIN HOUSE. DEMOLITION OF SIDE ADDITIONS TO ACCESSORY STRUCTURE. DEMOLITION OF EXISTING SHED.


#623 CATHOLIC LANE

Applicant – Serge Mashtakov, Engineer Application #H2023-0047 If you wish to see the application or have any questions, you may visit the Planning Department during regular office hours at 1300 White Street, call 305-809-3973 or visit our website at www.cityofkeywest-fl.gov.

THIS NOTICE CAN NOT BE REMOVED FROM THE SITE UNTIL HARC FINAL DETERMINATION

HARC POSTING AFFIDAVIT

STATE OF FLORIDA: COUNTY OF MONROE:	
BEFORE ME , the undersigned authority, personally appear, who, first be	ared <u>Serge Mashtak</u> eing duly sworn, on oath,
depose and says that the following statements are true an his/her knowledge and belief:	
1. That a legal notice for Public Notice of Hearing of the Review Commission (HARC) was placed on the following C23 CATHOUC LW	
12 day of DECEMBER , 2023.	
This legal notice(s) contained an area of at least 8.5%	×11".
The property was posted to notice a public hearing before Architectural Review Commission to be held on	
The legal notice(s) is/are clearly visible from the publi property.	ic street adjacent to the
The Certificate of Appropriateness number for this legal	I notice is <u>H2023-0047</u> .
2. A photograph of that legal notice posted in the proper	ty is attached hereto.
Signed Name of Affian SELGE MASNIANCE Date: 12/12/2023 Address: 37/0 N. Por City: Key West State, Zip: Fl 336	0/
The forgoing instrument was acknowledged before me on the December , 2023.	nis 12th day of
By (Print name of Affiant) Serge Masktalcov personally known to me or has produced identification and who did take an oath.	who is as
NOTARY PUBLIC Sign Name: The Hours Print Name: Tipp: A KOL'O I Notary Public - State of Florida (seal) My Commission Expires: 10 13/2026	Notary Public State of Florida Tippi A Koziol My Commission HH 321920 Expires 10/13/2026





PROPERTY APPRAISER INFORMATION

Monroe County, FL

Disclaimer

The Monroe County Property Appraiser's office maintains data on property within the County solely for the purpose of fulfilling its responsibility to secure a just valuation for ad valorem tax purposes of all property within the County. The Monroe County Property Appraiser's office cannot guarantee its accuracy for any other purpose. Likewise, data provided regarding one tax year may not be applicable in prior or subsequent years. By requesting such data, you hereby understand and agree that the data is intended for ad valorem tax purposes only and should not be relied on for any other purpose.

By continuing into this site you assert that you have read and agree to the above statement.

Summary

Parcel ID 00010620-000000
Account# 1010910
Property ID 1010910
Millage Group 10KW

Location 623 CATHOLIC Ln, KEY WEST Address

Legal KW PT LOT 1 SQR 56 (AKA LOT 9 / BOOK K-22) OR120-22/29 OR922-2493/94

Description OR928-8/9 OR928-14 OR1078-2012/13 OR1200-2288/89 OR3211-0604

(Note: Not to be used on legal documents.)

Neighborhood 610 Property Class SIN

SINGLE FAMILY RESID (0100)

Subdivision

Sec/Twp/Rng 06/68/25 Affordable No

Housing



Owner

 BARKS TINA
 BARKS DUNCAN

 623 Catholic Ln
 623 Catholic Ln

 Key West FL 33040
 Key West FL 33040

Valuation

	2023 Certified Values	2022 Certified Values	2021 Certified Values	2020 Certified Values
+ Market Improvement Value	\$286,523	\$278,095	\$180,913	\$183,426
+ Market Misc Value	\$3,736	\$3,736	\$3,736	\$3,736
+ Market Land Value	\$1,398,600	\$852,480	\$586,080	\$575,424
= Just Market Value	\$1,688,859	\$1,134,311	\$770,729	\$762,586
= Total Assessed Value	\$932,582	\$847,802	\$770,729	\$762,586
- School Exempt Value	\$0	\$0	\$0	\$0
= School Taxable Value	\$1,688,859	\$1,134,311	\$770,729	\$762,586

Historical Assessments

Year	Land Value	Building Value	Yard Item Value	Just (Market) Value	Assessed Value	Exempt Value	Taxable Value	Maximum Portability
2022	\$852,480	\$278,095	\$3,736	\$1,134,311	\$847,802	\$0	\$1,134,311	\$0
2021	\$586,080	\$180,913	\$3,736	\$770,729	\$770,729	\$0	\$770,729	\$0
2020	\$575,424	\$183,426	\$3,736	\$762,586	\$762,586	\$0	\$762,586	\$0
2019	\$575,424	\$185,938	\$3,736	\$765,098	\$765,098	\$0	\$765,098	\$0
2018	\$572,760	\$190,964	\$3,736	\$767,460	\$767,460	\$0	\$767,460	\$0

The Maximum Portability is an estimate only and should not be relied upon as the actual portability amount. Contact our office to verify the actual portability amount.

Land

Land Use	Number of Units	Unit Type	Frontage	Depth
SFR LANE (01LN)	4,736.00	Square Foot	0	0

Buildings

Building ID Exterior Walls ABOVE AVERAGE WOOD 2 STORY ELEV FOUNDATION Year Built 1923 Style SFR - R1 / R1 EffectiveYearBuilt 2012 **Building Type Building Name** Foundation WD CONC PADS Gross Sq Ft 2708 Roof Type GABLE/HIP 1129 Finished Sq Ft **Roof Coverage METAL**

Perimeter 194 Bedrooms

Functional C Economic O Depreciatio Interior Wal	obs 0 on % 12			Full Bathrooms Half Bathrooms Grade Number of Fire Pl	1 2 600 0	
Code	Description	Sketch Area	Finished Area	Perimeter		
OPX	EXC OPEN PORCH	517	0	206		
FHS	FINISH HALF ST	486	0	90		
FLA	FLOOR LIV AREA	1,129	1,129	204		
OPU	OP PR UNFIN LL	552	0	148		
SBF	UTIL FIN BLK	24	0	22		
TOTAL		2,708	1,129	670		

Yard Items

Description	Year Built	Roll Year	Size	Quantity	Units	Grade
WALL AIR COND	1984	1985	0 x 0	1	1 UT	3
BRICK PATIO	1984	1985	3 x 50	1	150 SF	2
WALL AIR COND	1984	1985	0 x 0	1	2 UT	1
FENCES	1986	1987	6 x 180	1	1080 SF	2
FENCES	1986	1987	4 x 48	1	192 SF	2
WALL AIR COND	1994	1995	0 x 0	1	1UT	1

Sales

Sale Date	Sale Price	Instrument	Instrument Number	Deed Book	Deed Page	Sale Qualification	Vacant or Improved	Grantor	Grantee
2/1/2023	\$1,623,000	Warranty Deed	2405944	3211	0604	01 - Qualified	Improved		
2/1/1992	\$185,000	Warranty Deed		1200	2288	Q - Qualified	Improved		
1/1/1989	\$200,000	Warranty Deed		1078	2012	Q - Qualified	Improved		
9/1/1984	\$86,000	Warranty Deed		922	2493	U - Unqualified	Improved		

Permits

Notes ≑	Permit Type	Amount 💠	Date Completed ♦	Date Issued	Number ♦
EMERGENCY PERMIT. ACTIVE LEAK. Work to be done on the small roof, approx. 300 sq ft on the left side of the house, see pictures. Remove 2 layers of the existing roofing. Install new MFM underlayment. Install new 5V Metal crimp roofing system.	Residential	\$7,500	12/15/2022	1/19/2023	22-3512
PORCH ROOF REPAIR AND RE ROOFING 264SF RESTORE T&G SHEATHING TO HIST CONFIG AND INSREASE CAPACITY		\$14,000	9/21/2015	7/13/2015	15-2837
REPLACE EXISTING WOOD DECK BOARDS ON PORCH 282SF ADN PAINT GREY		\$2,200	12/28/2009	5/4/2009	09-1285
7 SQRS METAL ROOFING		\$2,895	12/1/1995	9/1/1995	A953172
ELECTRICAL		\$5,000	12/1/1995	9/1/1995	E953146
PLUMBING		\$2,100	12/1/1995	9/1/1995	P952967
REMOD KITCHEN,N.BLD,PORCH		\$10,000	12/1/1995	7/1/1995	B952328

View Tax Info

View Taxes for this Parcel

Sketches (click to enlarge)



Photos



Map



TRIM Notice

2023 TRIM Notice (PDF)

The Monroe County Property Appraiser's office maintains data on property within the County solely for the purpose of fulfilling its responsibility to secure a just valuation for ad valorem tax purposes of all property within the County. The Monroe County Property Appraiser's office cannot guarantee its accuracy for any other purpose. Likewise, data provided regarding one tax year may not be applicable in prior or subsequent years. By requesting such data, you hereby understand and agree that the

| <u>User Privacy Policy</u> | <u>GDPR Privacy Notice</u> <u>Last Data Upload: 11/24/2023, 4:01:09 AM</u> Contact Us

