

Historic Architectural Review Commission Staff Report for Item 12

To: Chairman Haven Burkee and Historic Architectural Review

Commission Members

From: Enid Torregrosa-Silva, MSHP

Historic Preservation Planner

Meeting Date: February 27, 2024

Applicant: Serge Mashtakov, Engineer

Application Number: H2024-0009

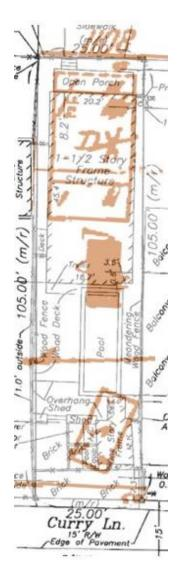
Address: 1108 Fleming Street

Description of Work:

Demolition of Accessory structures at rear of property.

Site Facts:

The site under review comprises of a single-family house and an accessory structure, pergolas, and a pool located behind the principal structure. The property faces Fleming Street at the front yard and Curry Lane at the rear yard. The one and a half-story principal building is a contributing resource to the historic district. The frame vernacular house was built circa 1906. The house has been altered on its rear with attached additions. According to the 1962 Sanborn map a carport was built on the rear yard set on an angle and accessible through Curry Lane. The current accessory structure is located parallel to the right-of-way, is smaller in footprint and the building form is different. while comparing to the structure depicted in the 1962 Sanborn map. The accessory structure is visible from Curry Lane where to the west side of the property there is another accessory structure.



1962 Sanborn map over current survey.



1968 Aerial Photograph.

The current accessory structure sits in the southeast corner of the lot. It has a front gable, corrugated metal panels for siding, and a 5 v-crimp metal roofing system. The current flood zone for this parcel is AE-7.



Monroe County Library.



View of accessory structure's north elevation.



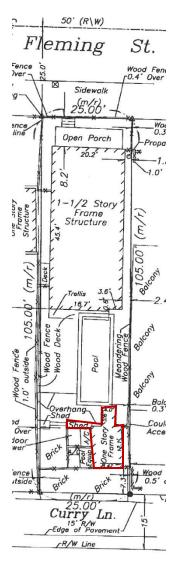
View of accessory structure from Curry Lane.

Ordinance Cited on Review:

- Section 102-217 (3), demolition for non-contributing or non-historic structures of the Land Development Regulations.
- Section 102-218 Criteria for Demolitions.

Staff Analysis:

The Certificate of Appropriateness proposes the demolition of non-historic accessory structures located behind a historic house. The submitted plans include a proposed new accessory structure to replace an existing pool cabana and bathroom.



Structures proposed to be demolished highlighted in red.

Since all proposed structures to be demolish under this review are non-historic, the evaluation shall be based on section 102-218 of the Land Development Regulations, which requires the following criteria for demolitions:

The historic architectural review commission shall not issue permits that would result in:

(1) Removing buildings or structures that are important in defining the overall historic character of a district or neighborhood so that the character is diminished;

It is staff's opinion that the structures under review are not character defining features to the historic house or the site, therefore they are not significant elements of the historic district.

(2) Removing historic buildings or structures and thus destroying the historic relationship between buildings or structures and open space;

The proposed structures to be demolish are not historic.

(3) Removing an historic building or structure in a complex; or removing a building facade; or removing a significant later addition that is important in defining the historic character of a site or the surrounding district or neighborhood.

The non-historic structures under review cannot be consider significant later additions that contributes to the historic character of the property or neighborhood.

(4) Removing buildings or structures that would otherwise qualify as contributing, as set forth in <u>section 102-62(3)</u>.

It is staff's opinion that the structures under review will not qualify to be contributing to the district in a near future.

In conclusion, it is staff's opinion that the request for demolition of non-historic pergolas and accessory structures can be considered by the Commission as it meets the criteria for demolition stated under the Land Development Regulations. If approved, this will be the only required reading for demolition. Staff will review construction plans, once they are submitted, for consistency with the Commission's determination.

APPLICATION

JAN 3 0 2024

HARC MAJOR PROJECTS CERTIFICATE OF APPROPRIATENESS

\$463.05 NON-REFUNDABLE BASE APPLICATION FEE - OTHER FEES MAY BE APPLICABLE Rev 10/02/2022 E



City of Key West 1300 White Street Key West, Florida 33040

HARC COA#	REVISION #	INITIAL & DATE
HARC 20	24-0009	TK 1/29/2025
FLOOD ZONE	ZONING DISTRICT	BLDG PERMIT#

A PRE-APPLICATION MEETING WITH HARC STAFF IS REQUIRED PRIOR TO SUBMITTAL

ADDRESS OF PROPOSED PROJECT:	1108 Fleming St, Key West, FL 33040	
NAME ON DEED:	McCarthy Key West LLC	PHONE NUMBER (410) 310-0741
OWNER'S MAILING ADDRESS:	1108 Fleming St, Key West, FL 33040	
APPLICANT NAME:	Serge Mashtakov, PE	PHONE NUMBER 305-304-3512
APPLICANT'S ADDRESS:	3710 N Roosevelt Blvd	EMAIL serge@artibusdesign.com
	Key West, FL 33040	
APPLICANT'S SIGNATURE:	Serge Mashtakov	DATE 01/26/2024
DESCRIBED IN THE APPLICATION SHAL APPLICANT FURTHER STIPULATES THA DESCRIPTION OF WORK, AS DESCRIBED AND THE SUBMITTED PLANS, THE AFOR PROJECT INCLUDES: REPLACEMENT PROJECT INVOLVES A CONTRIBUTING PROJECT INVOLVES A STRUCTURE THE DETAILED PROJECT DESCRIPTION GENERAL: Demolition of the e	IS OR HER OFFICIAL DUTY SHALL BE GUILTY OF A M 775.083. THE APPLICANT FURTHER HEREBY ACKNOWN IN BETHE SCOPE OF WORK THAT IS CONTEMPLATED AT SHOULD FURTHER ACTION BE TAKEN BY THE CITY OF HEREIN, AND IF THERE IS CONFLICTING INFORMATION OF WINDOWS RELOCATION OF A STRUCTURE STRUCTURE: YES NO INVOLVES A HAT IS INDIVIDUALLY LISTED ON THE NATIONAL REGIS ON INCLUDING MATERIALS, HEIGHT, DIMENSIONS, SQUISTING ACCESSORY STRUCTURE and associated show accessory structure in secondary from	DESCRIPTION OF A STRUCTURE STERE: YES NO NUARE FOOTAGE, LOCATION, ETC.
MAIN DIN DIVIS	sed on main building	
DEMOLITION (PLEASE FILL OUT AND		

APPLICATIONS MUST BE SUBMITTED IN PERSON WITH HARD COPIES BY 3PM ON THE SCHEDULED DEADLINE PLEASE SEND AN ELECTRONIC COPY OF ALL DOCUMENTS CITY_HARC@CITYOFKEYWEST-FL.GOV

PAVERS: Brick Parking Pavers	FENCES: 6ft wood picket fence on sides and rea
DECKS: Wood frame deck with composite decking	PAINTING: White or HARC Approved pastel color
SITE (INCLUDING GRADING, FILL, TREES, ETC):	POOLS (INCLUDING EQUIPMENT):
No grading is proposed. No fill. Tree protection	N/A
ACCESSORY EQUIPMENT (GAS, A/C, VENTS, ETC):	OTHER:

OFFICIAL USE ONLY:	HAR	C COMMISSION REVIEW	EXPIRES ON:
MEETING DATE	APPROVED NOT APPRO	VED DEFERRED FOR FUTURE CONSIDERATION	INITIAL
MEETING DATE.	APPROVED NOT APPRO	VED DEFERRED FOR FUTURE CONSIDERATION	INITIAL
MEETING DATE	APPROVED NOT APPRO	OVEDDEFERRED FOR FUTURE CONSIDERATION	INITIAL
REASONS OR CONDITIONS			
STAFF REVIEW COMMENTS:			
FIRST READING FOR DEMO		SECOND READING FOR DEMO:	
HARC STAFF SIGNATURE AND	DATE	HARC CHAIRPERSON SIGNATURE AND DATE:	

THIS APPLICATION MAY BE REVIEWED BY PLANNING DEPARTMENT STAFF.

JAN 3 0 2024

HARC CERTIFICATE OF APPROPRIATENESS: DEMOLITION APPENDIX



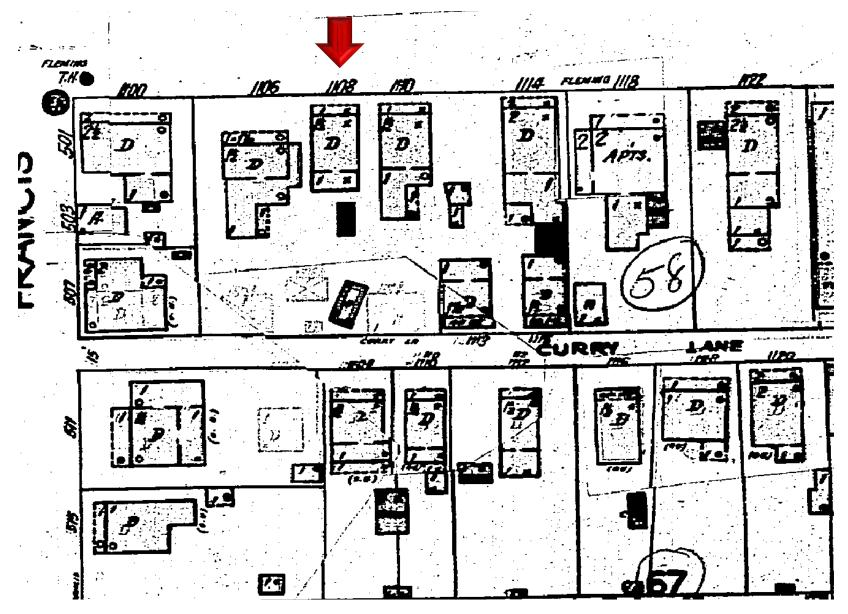
HARC COA#	INITIAL & DATE	
H2024-0009		
ZONING DISTRICT	BLDG PERMIT#	

ADDRESS OF PROPOSED PROJECT:	1108 Fleming St, Key West, FL 33040
PROPERTY OWNER'S NAME:	McCarthy Key West LLC
APPLICANT NAME:	Serge Mashtakov, P.E. Artibus Design LLC
Appropriateness, I realize that this project	and that the work shall conform to all applicable laws of this jurisdiction. By receiving a Certificate of will require a Building Permit approval PRIOR to proceeding with the work outlined above and that a location. I also understand that any changes to an approved Certificate of Appropriateness must be
PROPERTY OWNER'S SIGNATURE	THOUSE COARTHY MBR (Jan 26, 2024 16 21 EST) DATE AND PRINT NAME
	DETAILED PROJECT DESCRIPTION OF DEMOLITION
Demolition of the existing rea	r accessory structure and other misc elements
Before any Certificate of Appropriate must find that the following requirem	FOR DEMOLITION OF CONTRIBUTING OR HISTORIC STRUCTURES: ness may be issued for a demolition request, the Historic Architectural Review Commission tents are met (please review and comment on each criterion that applies):
(1) If the subject of the application is a co	ontributing or historic building or structure, then it should not be demolished unless its condition is deterioration or it does not meet any of the following criteria:
	he building or structure is irrevocably compromised by extreme deterioration.
N/A	
(2) Or explain how the building or struction	ure meets the criteria below:
(a) Embodies no distinctive c city and is not a significan	haracteristics of a type, period, or method of construction of aesthetic or historic significance in the at and distinguishable building entity whose components may lack individual distinction.
N/A	

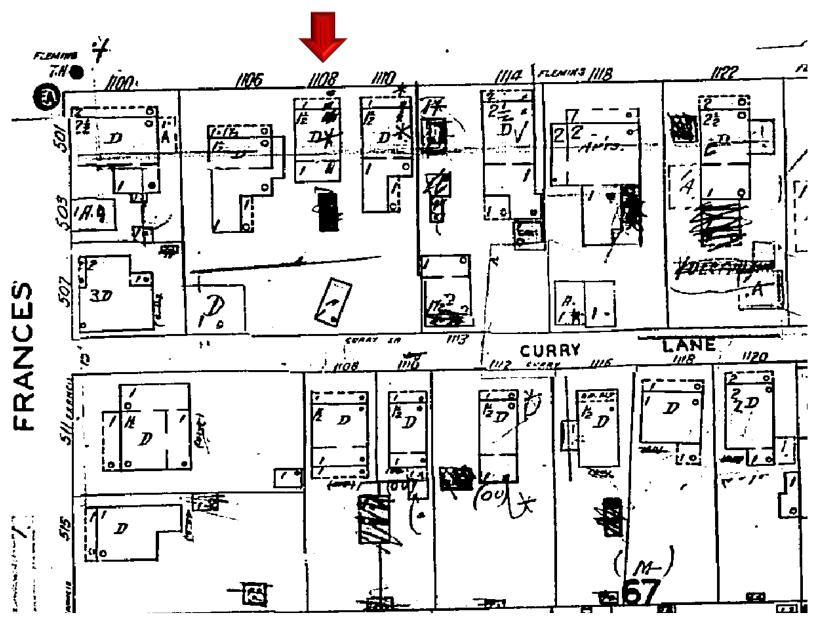
	his application is intended to alter the authority of the Building Official to condemn for demolition dangerous buildings, as rovided in Section 102-218 of the Land Development Regulations and Chapter 14 of the Code of Ordinances.
(b)	Is not specifically associated with events that have made a significant contribution to local, state, or national history,
Not ass	ociated with events of local, state nor national history.
(c)	Has no significant character, interest, or value as part of the development, heritage, or cultural characteristics of the city,
No sign	state or nation, and is not associated with the life of a person significant in the past. ificant character, interest, or value is affected by the proposed demolition.
115 2.9	
(d)	Is not the site of a historic event with significant effect upon society,
Prope	erty is not the site of a historic event.
(e)	Does not exemplify the cultural, political, economic, social, or historic heritage of the city.
No cultu	ral, political, economic, social, or historic heritage of the city is affected by the demolition.
(f)	Does not portray the environment in an era of history characterized by a distinctive architectural style.
lo distino	tive architectural style is represented in the existing structures proposed to be demolished.
(g	
Vot part	according to a plan based on the area's historic, cultural, natural, or architectural motif. of the above.
(+) Does not have a unique location or singular physical characteristic which represents an established and familiar visual feature of its neighborhood or of the city, and does not exemplify the best remaining architectural type in a neighborhood.
Not a ur	nique location.

provided in Section 102-218 of the Land Development Regulations and Chapter 14 of the Code of Ordinances.
(i) Has not yielded, and is not likely to yield, information important in history,
lo historic information is yielded.
CRITERIA FOR DEMOLITION OF NON-CONTRIBUTING OR NON-HISTORIC STRUCTURES:
e following criteria will also be reviewed by the Historic Architectural Review Commission for proposed demolitions. T mmission shall not issue a Certificate of Appropriateness that would result in the following conditions (please review a mment on each criterion that applies):
Removing buildings or structure that are important in defining the overall historic character of a district or neighborhood so that the character is diminished.
storic character of the district and neighborhood will not be affected by the proposed demolition.
Removing historic buildings or structures and thus destroying the historic relationship between buildings or structures and open space
e existing structure does not provide historic relationship between buildings and open space.
Removing an historic building or structure in a complex; or removing a building façade; or removing a significant later addition that is
important in defining the historic character of a site or the surrounding district or neighborhood.
A
Removing buildings or structures that would otherwise qualify as contributing.
/A

Nothing in this application is intended to alter the authority of the Building Official to condemn for demolition dangerous buildings, as



1948 Sanborn Map




1962 Sanborn Map

PROJECT PHOTOS



1108 Fleming Street circa 1965. Monroe County Library.

1108 FLEMING ST (FRONT AND REAR VIEW)





1108 FLEMING ST (LEFT AND RIGHT VIEW)





1108 FLEMING ST (POOL HOUSE)

SECONDARY FRONT VIEW



FRONT VIEW



1108 FLEMING ST (POOL HOUSE)

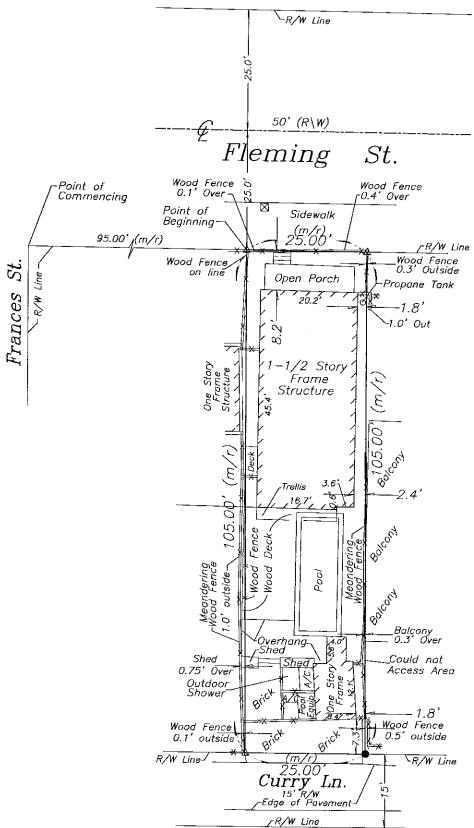
LEFT VIEW

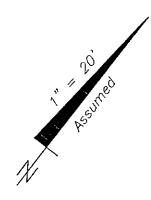


RIGHT VIEW



Boundary Survey Map of part of Lot 3, Square 44, Island of Key West





LEGEND

- Found 2" Iron Pipe (Fence Post)
 - Set #5 rebar w/cap (6298)
- Found 1/2" Iron Rod (No ID)
- ▲ Found Nail & Disc (LB 7131)
- ∆ Set Nail & Disc (6298)
- (M) Measured
- (R) Record
- (M/R) Measured & Record
- C.B.S. Concrete Block Structure
- R\W Right of Way
- CLF Chain Link Fence
- € Centerline
- Wood Utility Pole
- 🛛 Concrete Utility Pole
- -P- Overhead Utility Lines

NOTES:

- 1. The legal description shown hereon was furnished by the client or their agent.
- 2. Underground foundations and utilities were not located.
- 3. All angles are 90° (Measured & Record) unless otherwise noted. 4. Street address: 1108 Fleming Street, Key West, FL.
- 5. This survey is not valid without the signature and the original raised seal of a
- Florida licensed surveyor and mapper. 6. Lands shown hereon were not abstracted for rights—of—way, easements, ownership,
- or other instruments of record.
- 7. North Arrow is assumed and based on the legal description. 3. All concrete, bricking, and decking is not shown.
- 9. Date of field work: July 23, 2023
- 10. Ownership of fences is undeterminable, unless otherwise noted.

11. Adjoiners are not furnished.

BOUNDARY SURVEY OF: Part of Lot 3, Square 44, according to William A. Whitehead's Map of the Island of Key West, as delineated in February, A.D. 1829, but now better known and described as part of the Subdivisions 5 and 6 according to a diagram of Lots 2 and 3 in Square 44, drawn by Charles Howe, Sr., and recorded in Book G Page 485 of the Public Records of Monroe County, Florida. COMMENCING at a point on Fleming Street 95 feet from the corner of Francis and Fleming Streets; running thence along Fleming Street in a Northeasterly direction 25 feet; thence at right angles in a Southeasterly direction 105 feet; thence at right angles in a Northwesterly direction 105 feet back to the Point of Beginning.

BOUNDARY SURVEY FOR: McCarthy Key West, LLC; Spottswood, Spottswood, Spottswood & Sterling; Chicago Title Insurance Company;

I HEREBY CERTIFY that this survey was made under my responsible charge and meets the Standard of Practice as set forth by the Florida Board of Professional Surveyors & Mappers in Chapter 5J-17, Florida Administrative Code, pursuant to Section 472.027, Florida Statutes.

J. LYNN O'FLYNN, INC.

J. Lynn O'Flynn, PSM Floridal Reg. | #6298

August 2, 2023

THIS SURVEY IS NOT ASSIGNABLE



 \triangle

Professional Surveyor & Mapper PSM #6298

3430 Duck Ave., Key West, FL 33040 (305) 296-7422 FAX (305) 296-2244

PROPOSED DESIGN

HARC APPLICATION PLANS FOR 1108 FLEMING ST


SITE LOCATION

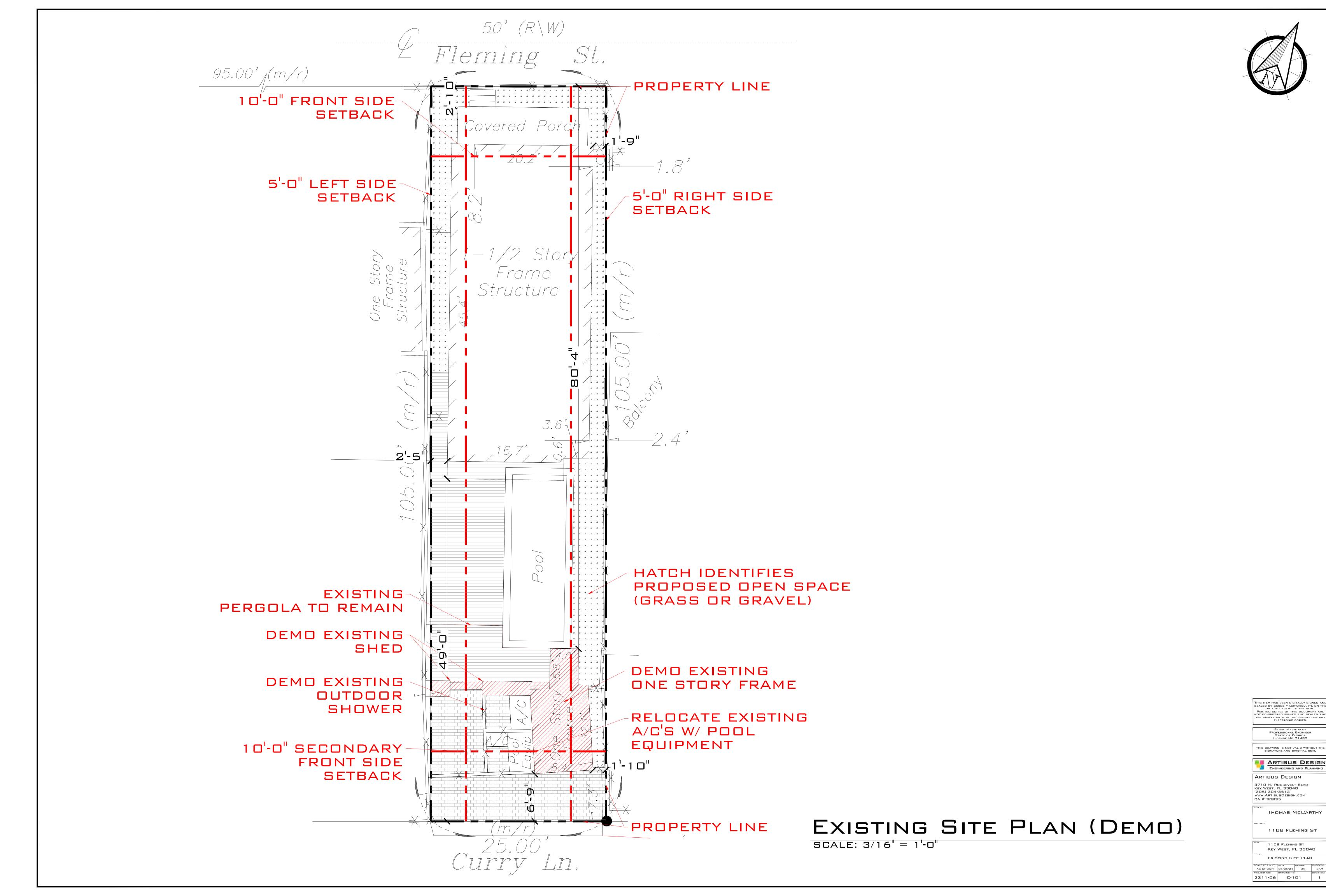


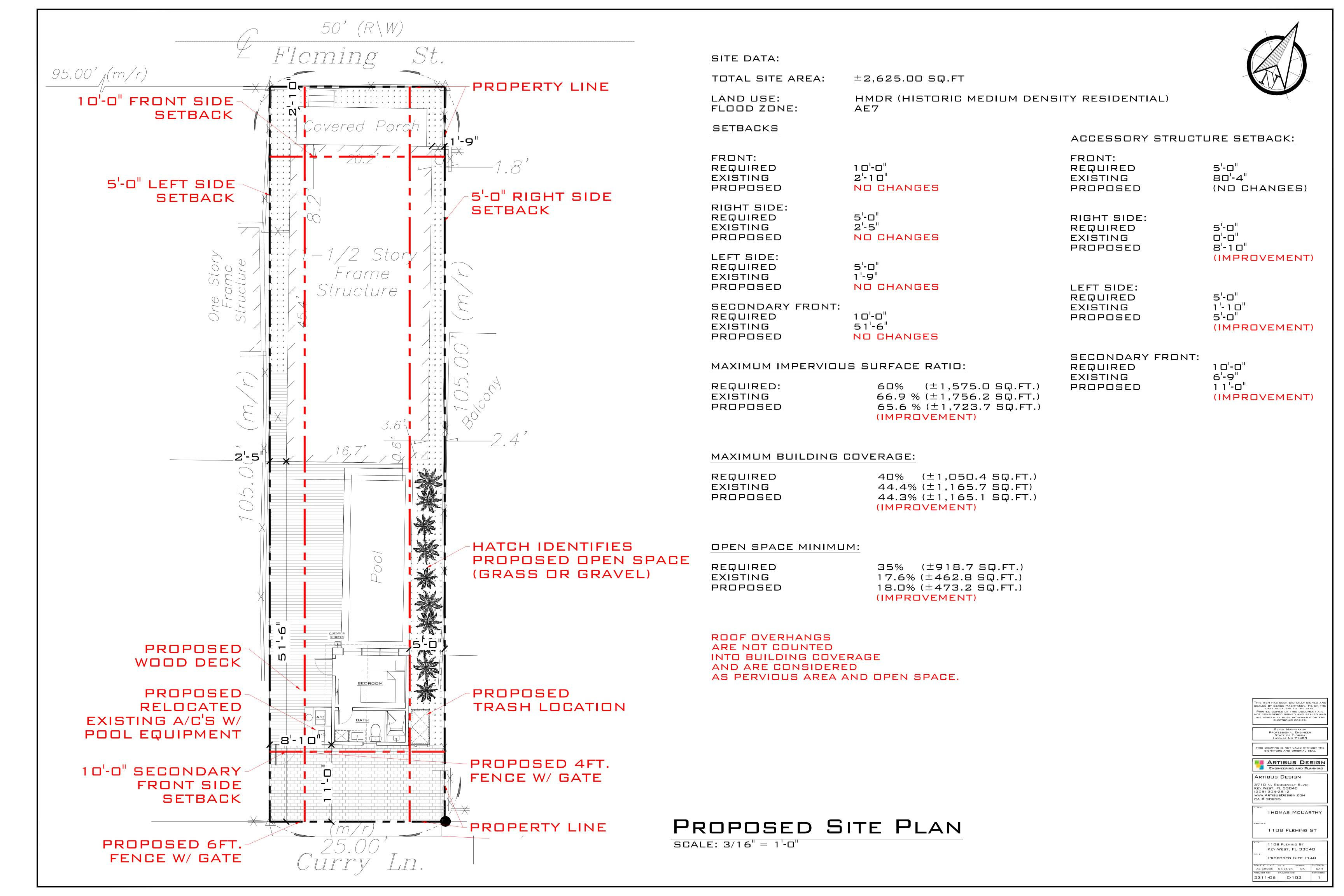
LOCATION MAP:

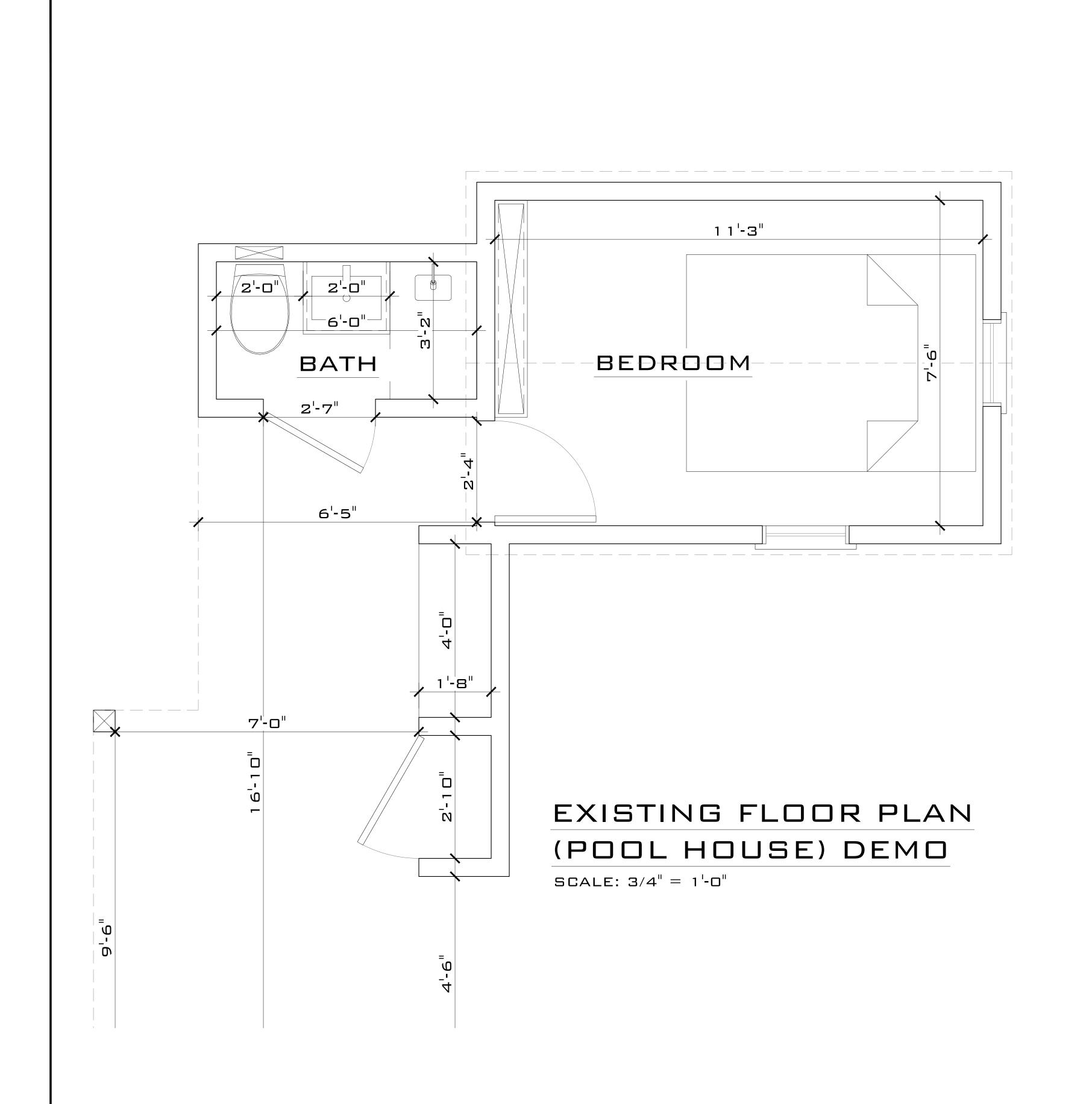
PROJECT LOCATION:
1108 FLEMING ST,
KEY WEST, FL 33040

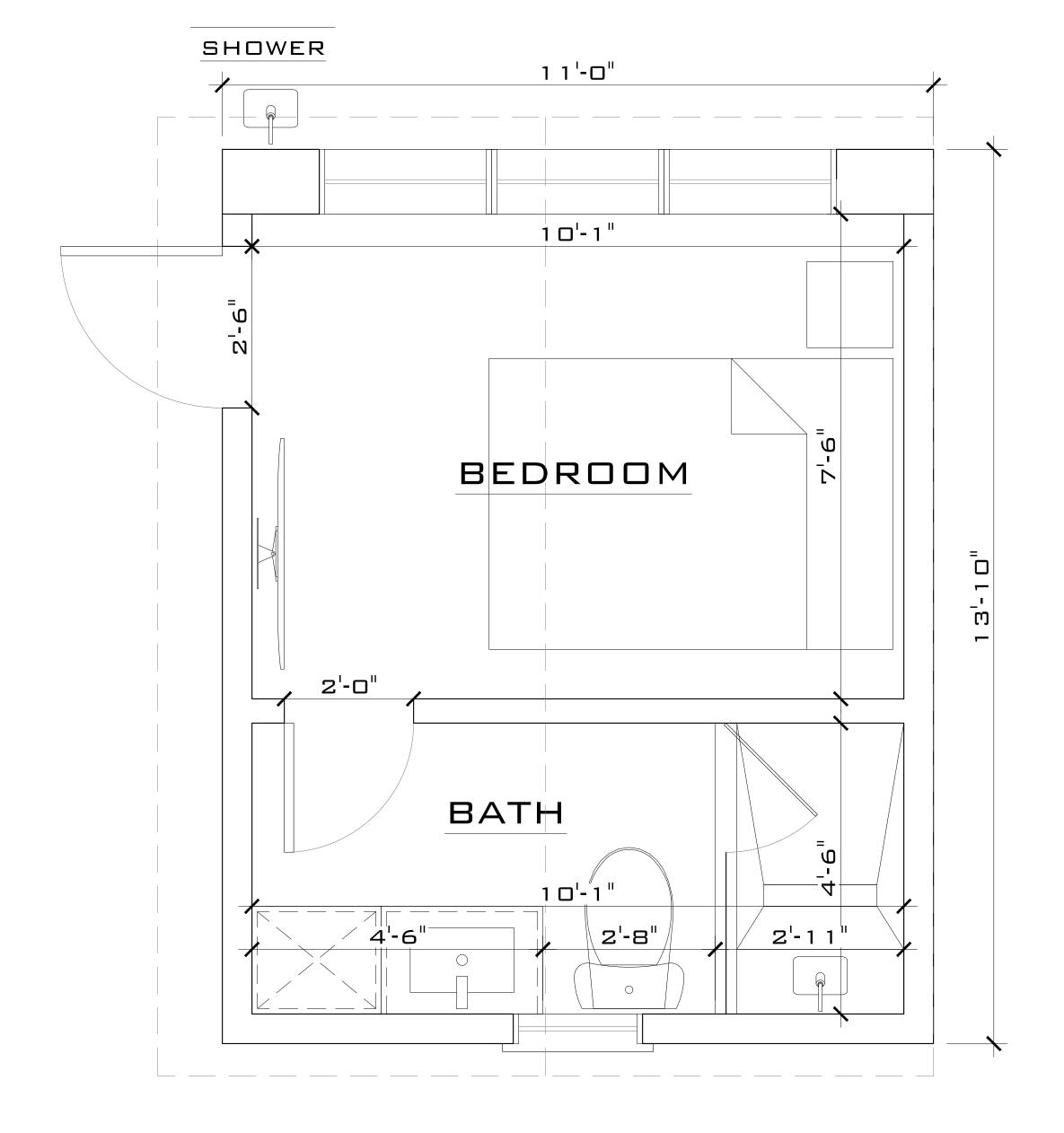
CLIENT: THOMAS MCCARTHY












PROPOSED FLOOR PLAN (POOL HOUSE) SCALE: 3/4" = 1'-0"



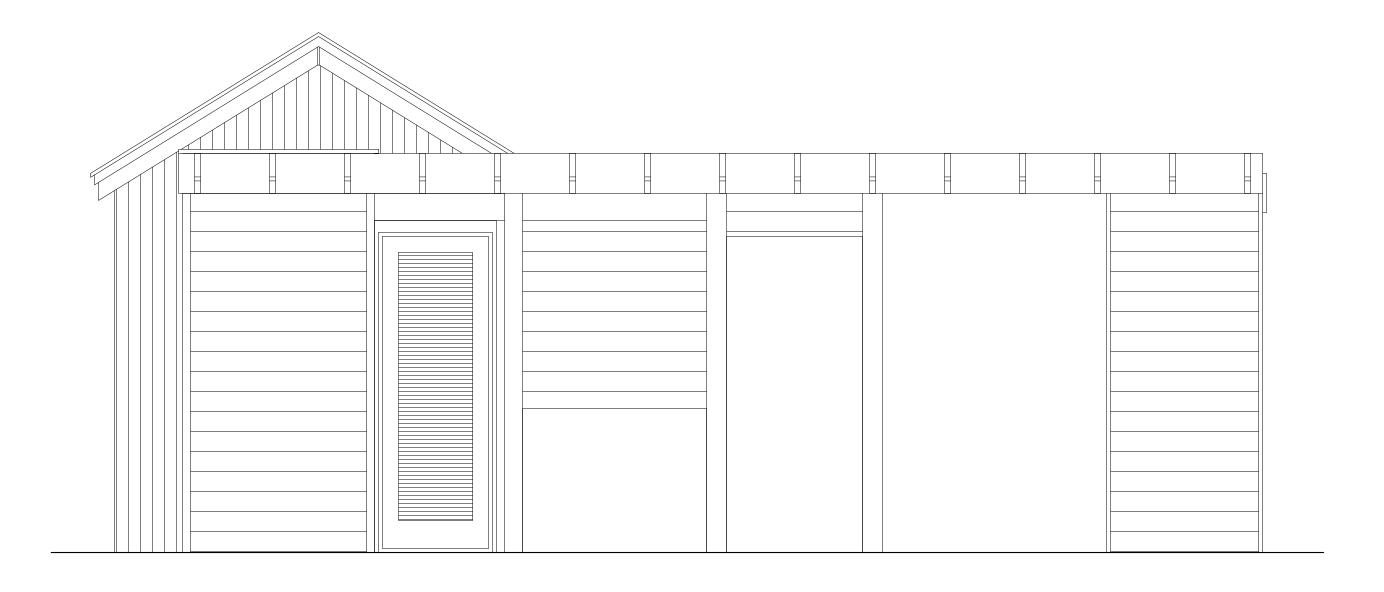
ENGINEERING AND PLAN

ARTIBUS DESIGN

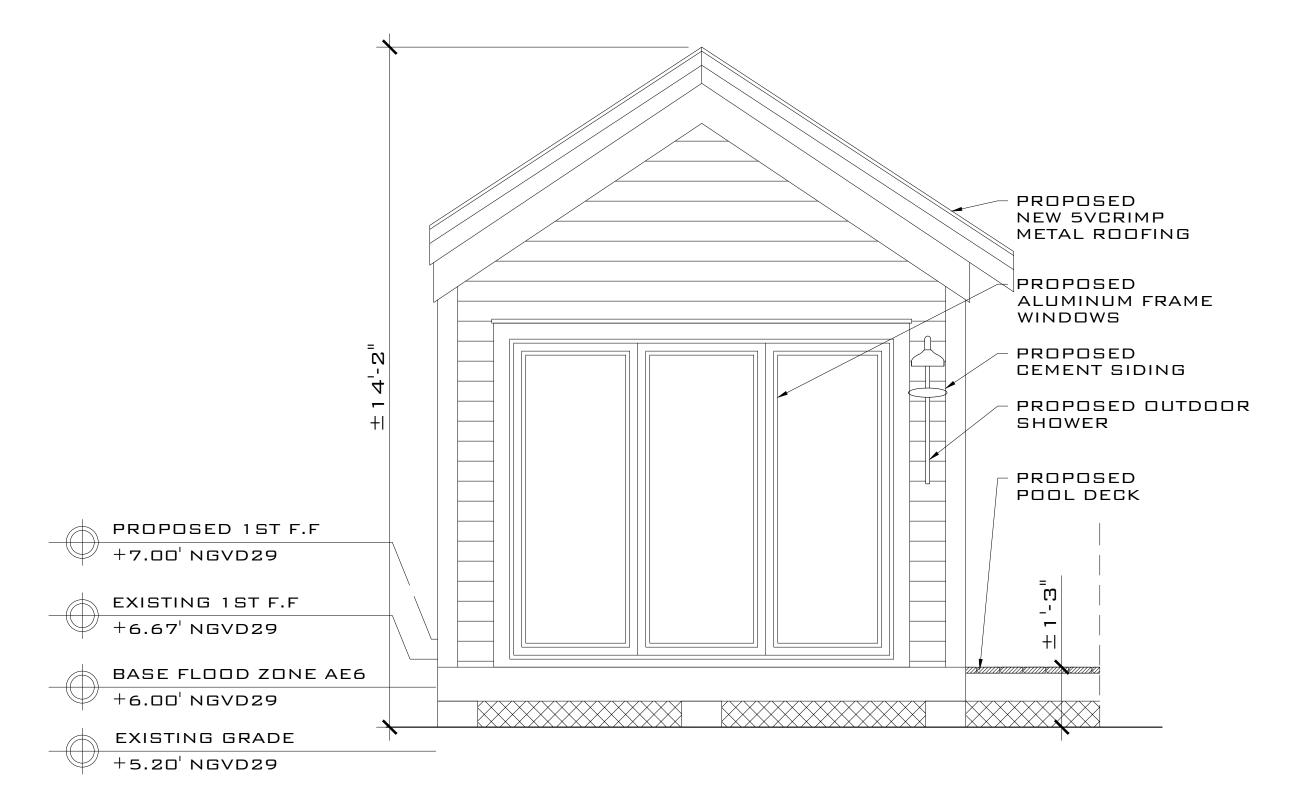
3710 N. ROOSEVELT BLVD
KEY WEST, FL 33040
(305) 304-3512
WWW.ARTIBUSDESIGN.COM
CA # 30835

THOMAS MCCARTHY

1108 FLEMING ST

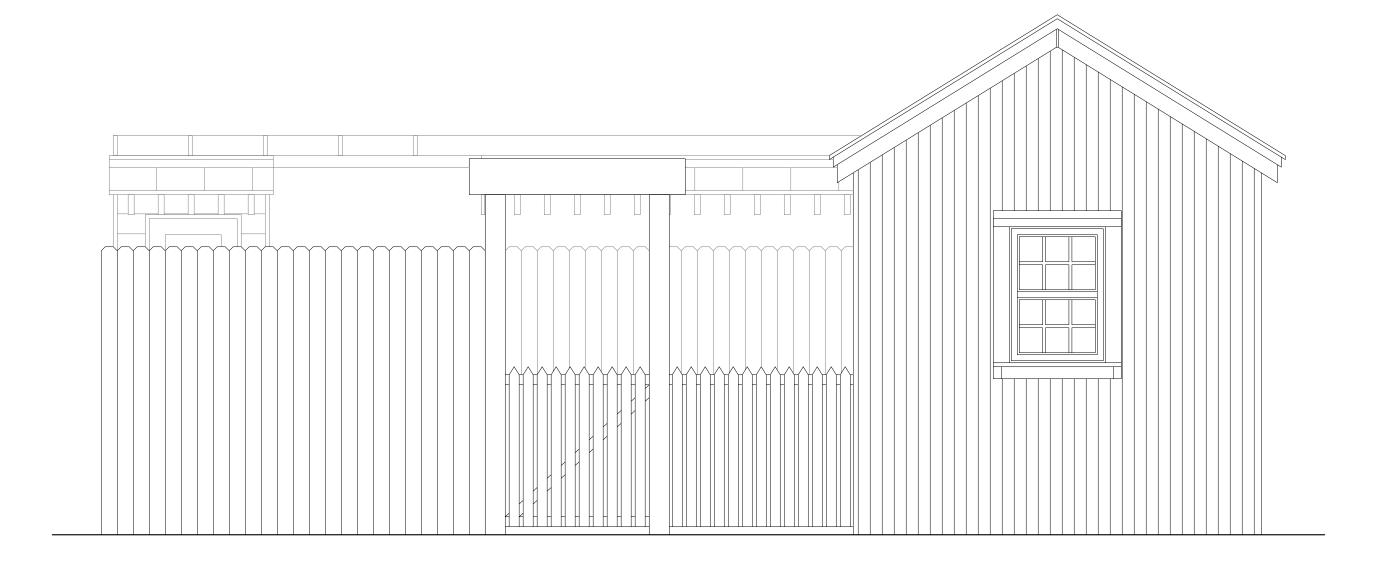


EXISTING FRONT ELEVATION (POOL HOUSE) SCALE: 1/2" = 1'-0"



PROPOSED FRONT ELEVATION
(POOL HOUSE)

SCALE: 1/2" = 1'-0"

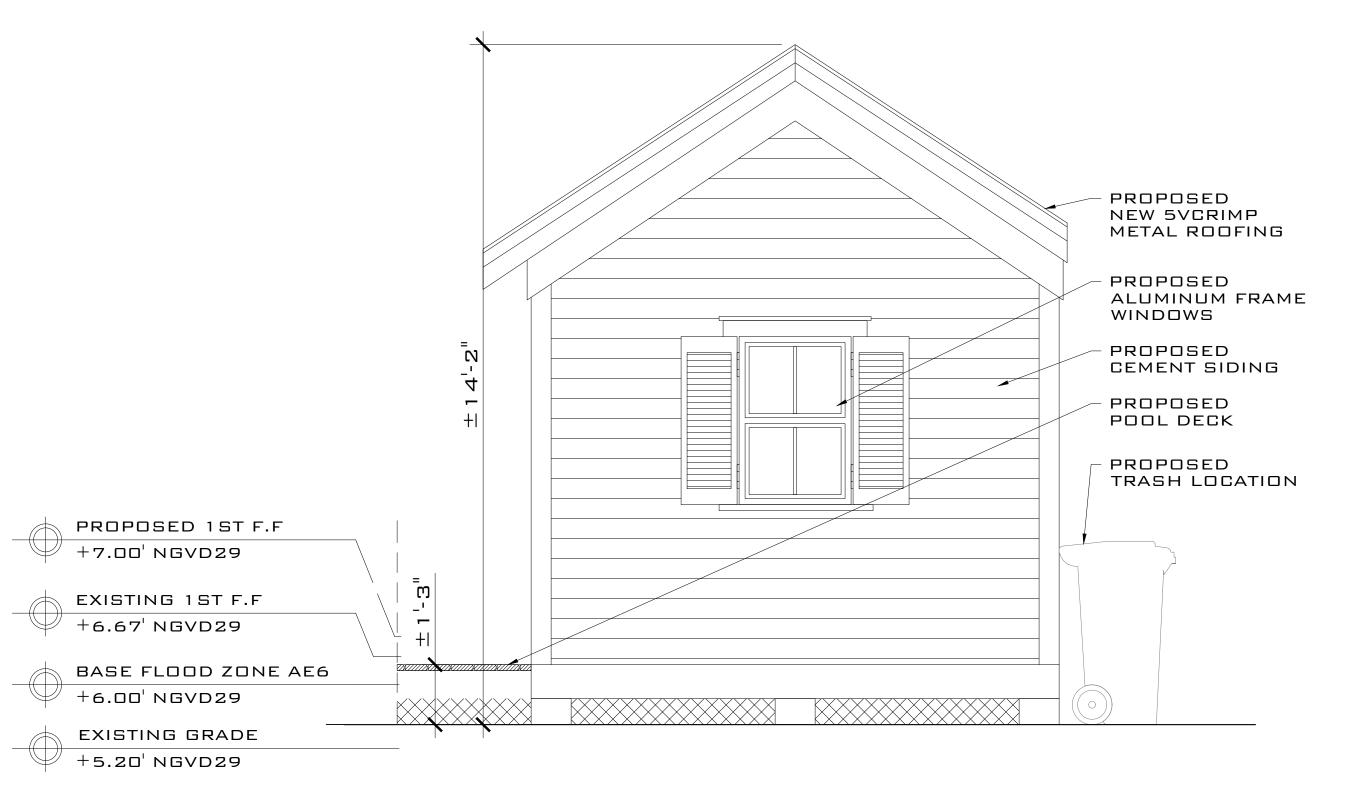


EXISTING SECONDARY FRONT

ELEVATION

(POOL HOUSE)

SCALE: 1/2" = 1'-0"



PROPOSED SECONDARY FRONT

ELEVATION

(POOL HOUSE)

SCALE: 1/2" = 1'-0"

INIS ITEM HAS BEEN DIGITALLY SIGNED AND SEALED BY SERGE MASHTAKOV, PE ON THE DATE ADJACENT TO THE SEAL.

PRINTED COPIES OF THIS DOCUMENT ARE NOT CONSIDERED SIGNED AND SEALED AND THE SIGNATURE MUST BE VERIFIED ON ANY ELECTRONIC COPIES.

SERGE MASHTAKOV

PROFESSIONAL ENGINEER STATE OF FLORIDA LICENSE NO 71480

THIS DRAWING IS NOT VALID WITHOUT THE SIGNATURE AND ORIGINAL SEAL

ARTIBUS DESIGN

ARTIBUS DESIGN

3710 N. ROOSEVELT BLVD KEY WEST, FL 33040
(305) 304-3512

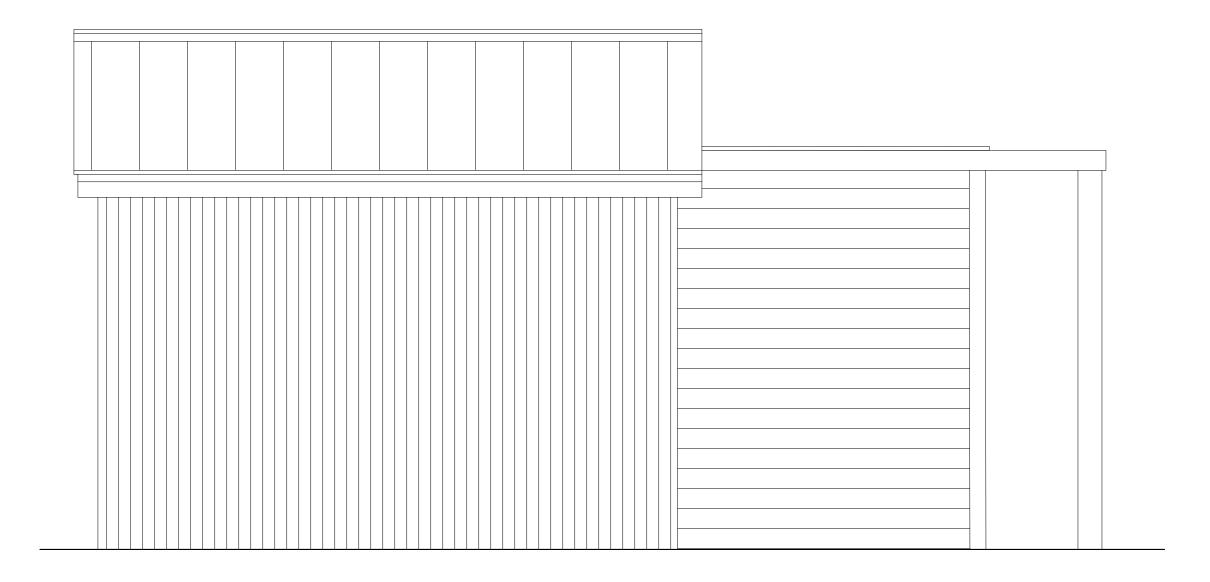
WWW.ARTIBUSDESIGN.COM
CA # 30835

DLIENT:

THOMAS MCCARTHY

PROJECT:

KEY WEST, FL 33040



EXISTING RIGHT ELEVATION (POOL HOUSE)

SCALE: 1/2" = 1'-0"

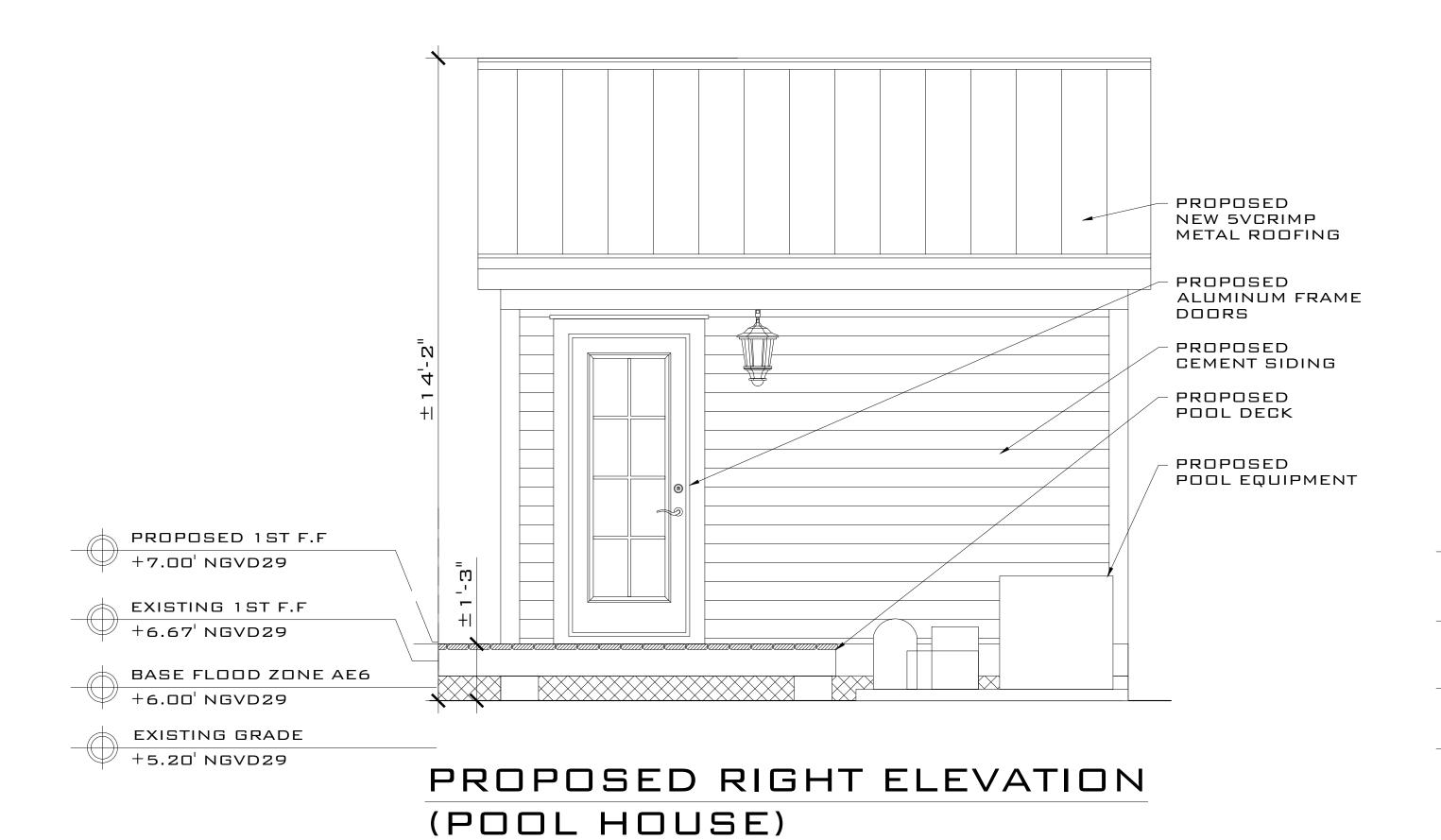
SCALE: 1/2" = 1'-0"

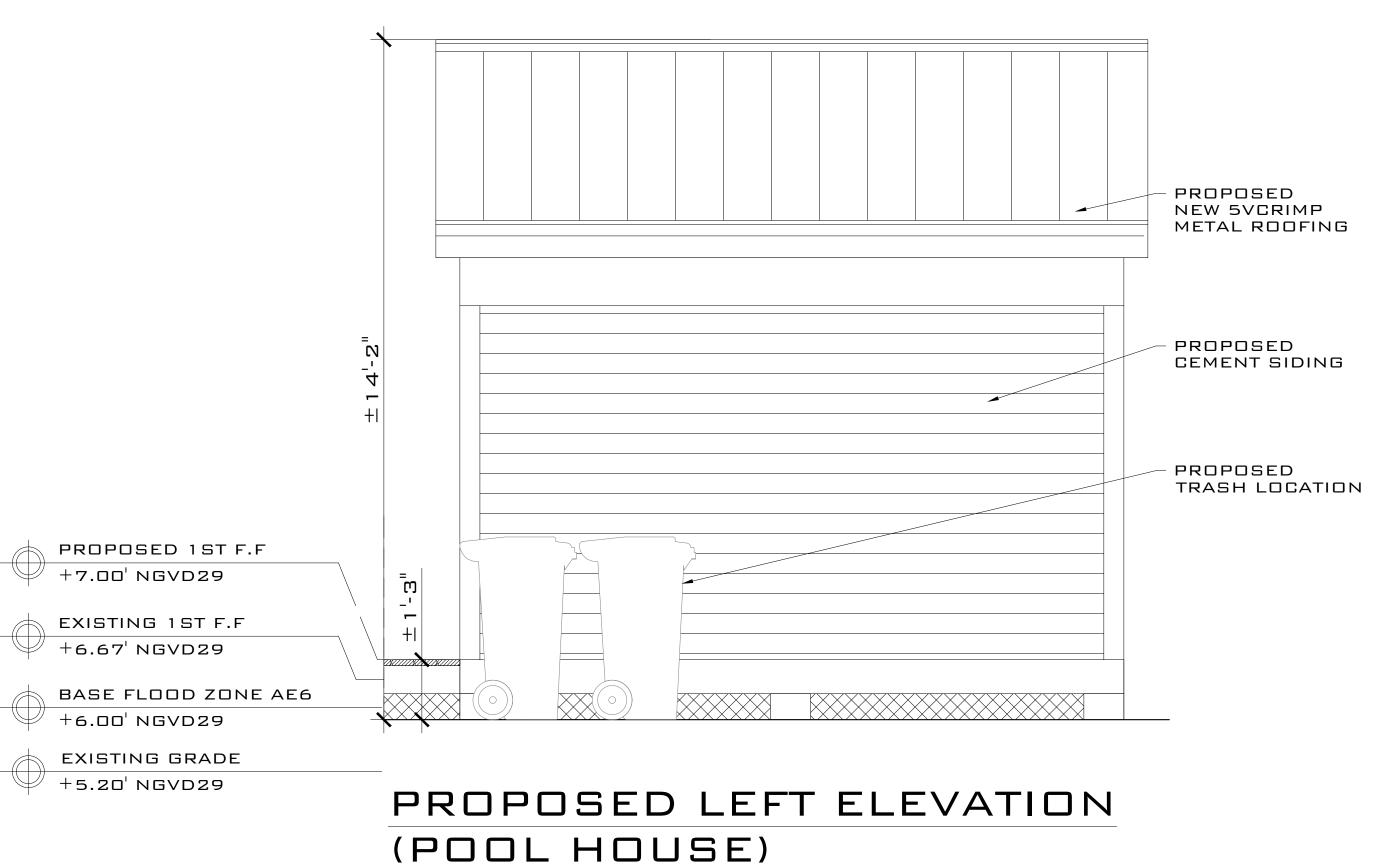


EXISTING LEFT ELEVATION (POOL HOUSE)

SCALE: 1/2" = 1'-0"

SCALE: 1/2" = 1'-0"





THIS ITEM HAS BEEN DIGITALLY SIGNED AND SEALED BY SERGE MASHTAKOV, PE ON THE DATE ADJACENT TO THE SEAL.

PRINTED COPIES OF THIS DOCUMENT ARE NOT CONSIDERED SIGNED AND SEALED AND THE SIGNATURE MUST BE VERIFIED ON ANY ELECTRONIC COPIES.

SERGE MASHTAKOV PROFESSIONAL ENGINEER STATE OF FLORIDA LICENSE NO 71480

THIS DRAWING IS NOT VALID WITHOUT THE SIGNATURE AND DRIGINAL SEAL

ARTIBUS DESIGN

ARTIBUS DESIGN

3710 N. ROOSEVELT BLVD KEY WEST, FL 33040
(305) 304-3512

WWW.ARTIBUSDESIGN.COM
CA # 30835

CLIENT:

THOMAS MCCARTHY

PROJECT:

1108 FLEMING ST

REY WEST, FL 33040
PROPOSED ELEVATIONS

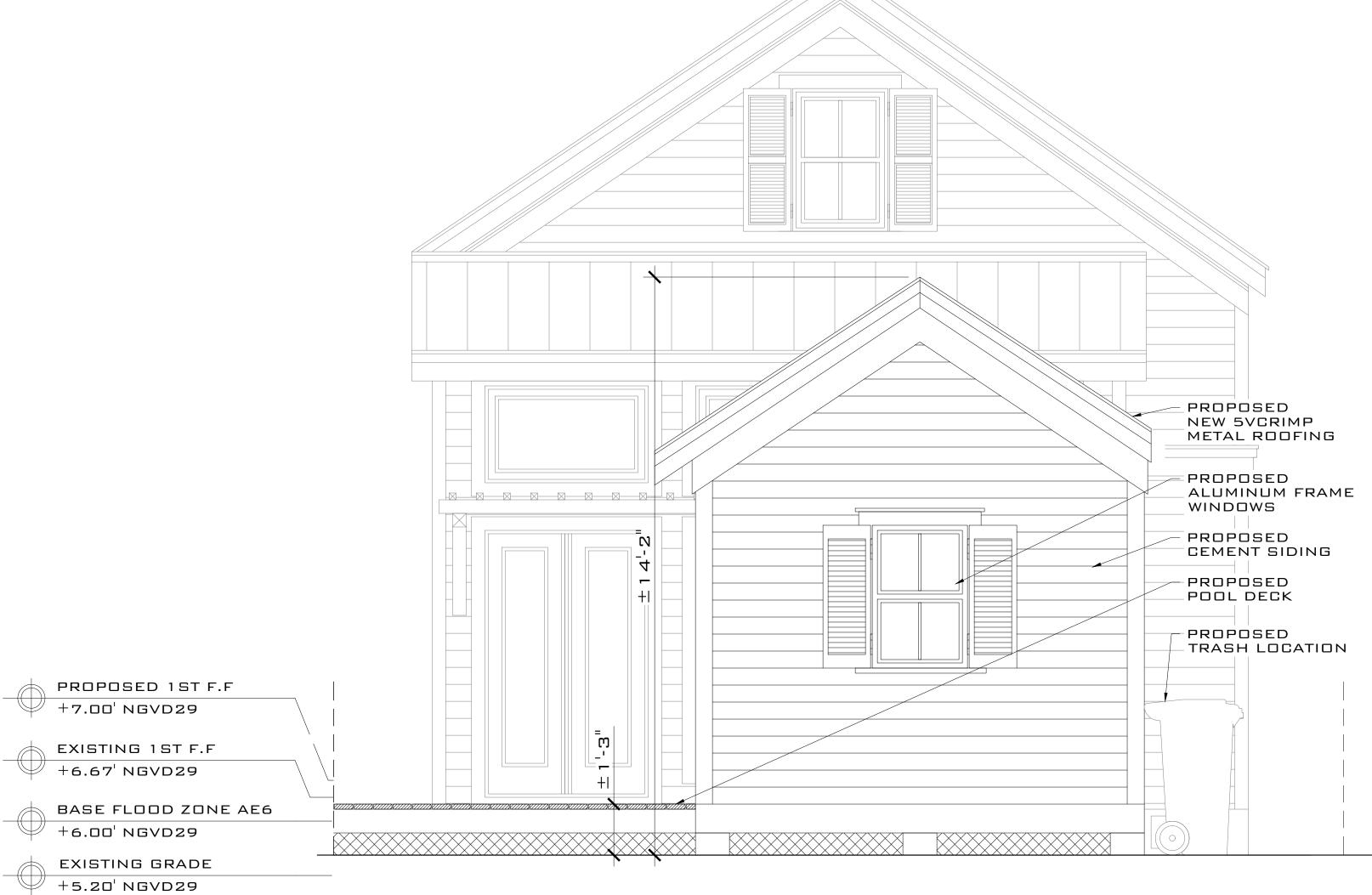
AS SHOWN 01/26/24 0A SAM

PROJECT NO: DRAWING NO: REVISION:




EXISTING SECONDARY FRONT ELEVATION

SCALE: 1/2" = 1'-0"



PROPOSED SECONDARY FRONT ELEVATION

SCALE: 1/2" = 1'-0"



ARTIBUS DESIGN 3710 N. RODSEVELT BLVD KEY WEST, FL 33040 (305) 304-3512 www.ARTIBUSDESIGN.COM CA # 30835

THOMAS MCCARTHY

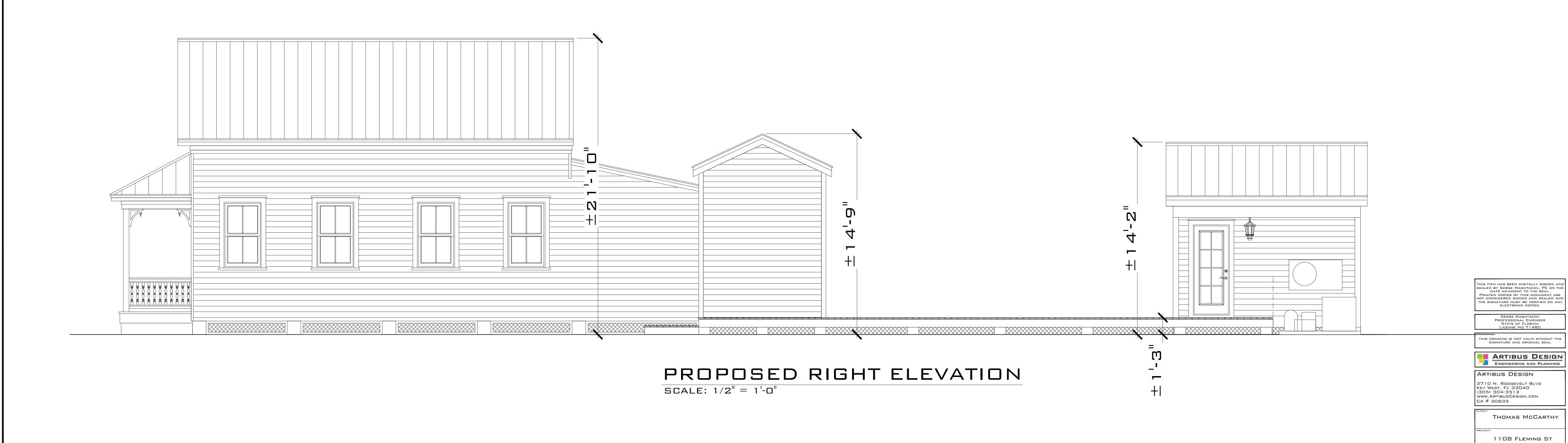
1108 FLEMING ST KEY WEST, FL 33040



EXISTING RIGHT ELEVATION SCALE: 1/2" = 1'-0"

REY WEST, FL 33040
PROPOSED ELEVATIONS

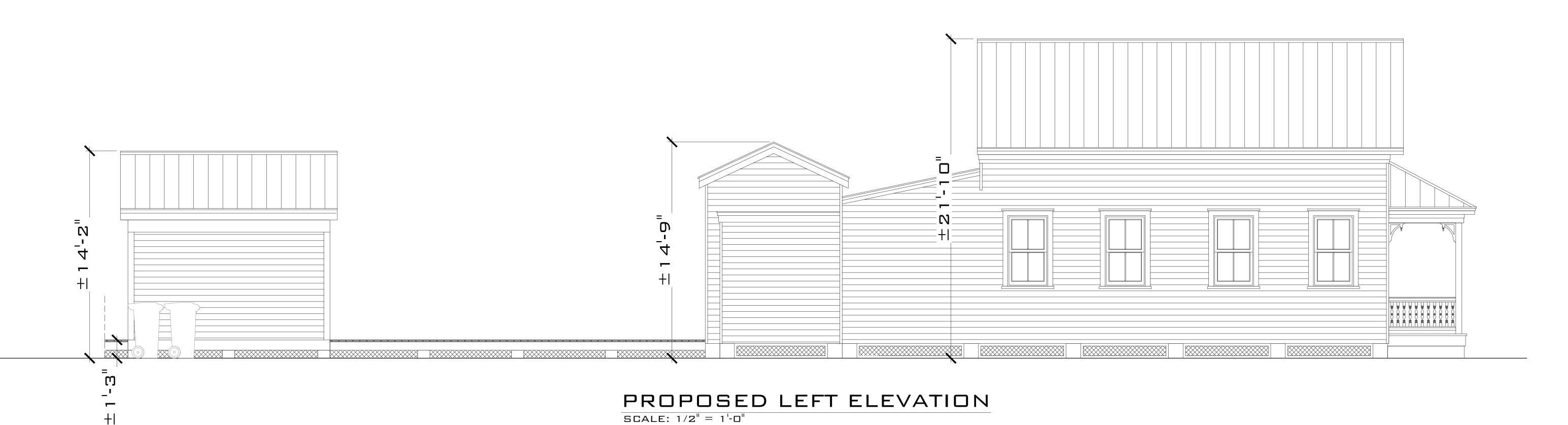
SGALE AT 11x17: DATE: DRAWN: CHECKED:
AS SHOWN 01/26/24 0A SAM
PROJECT NO: DRAWING NO: REVISION:





EXISTING LEFT ELEVATION

SCALE: 1/2" = 1'-0"



THIS ITEM HAS BEEN DIGITALLY SIGNED AND SEALED BY SERGE MASHTAKOV, PE ON THE DATE ADJACENT TO THE SEAL. PRINTED COPIES OF THIS DOCUMENT ARE NOT CONSIDERED SIGNED AND SEALED AND THE SIGNATURE MUST BE VERIFIED ON ANY ELECTRONIC COPIES.

SERGE MASHTAKOV
PROFESSIONAL ENGINEER
STATE OF FLORIDA
LICENSE NO 71480

THIS DRAWING IS NOT VALID WITHOUT THE SIGNATURE AND ORIGINAL SEAL

ARTIBUS DESIGN
ENGINEERING AND PLANNING

ARTIBUS DESIGN

3710 N. ROOSEVELT BLVD
KEY WEST, FL 33040
(305) 304-3512
www.ARTIBUS DESIGN.COM
CA # 30835

THOMAS MCCARTHY

1108 FLEMING ST

The Historic Architectural Review Commission will hold a public meeting at <u>5:00 p.m.</u>, <u>February 27, 2024, at City Hall, 1300 White Street</u>, Key West, Florida. The purpose of the hearing will be to consider a request for:

NEW ACCESSORY STRUCTURE. DEMOLITION OF ACCESSORY STRUCTURES AT REAR OF PROPERTY.

#1108 FLEMING STREET

Applicant – Serge Mashtakov Application #H2024-0009

If you wish to see the application or have any questions, you may visit the Planning Department during regular office hours at 1300 White Street, call 305-809-3973 or visit our website at www.cityofkeywest-fl.gov.

THIS NOTICE CAN NOT BE REMOVED FROM THE SITE UNTIL HARC FINAL DETERMINATION

ADA ASSISTANCE: It is the policy of the City of Key West to comply with all requirements of the Americans with Disabilities Act (ADA). Please call the TTY number at 800-955-8771 or 800-955-8770 (Voice) or the ADA Coordinator at 305-809-3811 at least five business days in advance for sign language interpreters, assistive listening devices, or materials in accessible format.

PROPERTY APPRAISER INFORMATION

Monroe County, FL

Disclaimer

The Monroe County Property Appraiser's office maintains data on property within the County solely for the purpose of fulfilling its responsibility to secure a just valuation for ad valorem tax purposes of all property within the County. The Monroe County Property Appraiser's office cannot guarantee its accuracy for any other purpose. Likewise, data provided regarding one tax year may not be applicable in prior or subsequent years. By requesting such data, you hereby understand and agree that the data is intended for ad valorem tax purposes only and should not be relied on for any other purpose.

By continuing into this site you assert that you have read and agree to the above statement.

Summary

 Parcel ID
 00007040-000000

 Account#
 1007293

 Property ID
 1007293

 Millage Group
 10KW

Location 1108 FLEMING St, KEY WEST

Address
Legal KW PT LOT 3 SQR 44 G31-7

 Legal
 KW PT LOT 3 SQR 44 G31-79/80 OR396-425/27 OR925-2427/29 OR929-1389/94

 Description
 OR930-547 OR956-452 OR1466-2055 OR1537-819 OR1549-1598 OR1618-235/36

OR1631-2096/97 OR1876-1182/83 OR2013-532/33 OR2444-910/12 OR2686-45/47 OR3078-2354 OR3239-0076

(Note: Not to be used on legal documents.)

Neighborhood 6108

Property Class SINGLE FAMILY RESID (0100)

Subdivision

Sec/Twp/Rng 06/68/25 Affordable No

Housing



Owner

MCCARTHY KEY WEST LLC 1108 Fleming St Key West FL 33040

Valuation

	2023 Certified Values	2022 Certified Values	2021 Certified Values	2020 Certified Values
+ Market Improvement Value	\$610,449	\$464,472	\$442,674	\$560,782
+ Market Misc Value	\$15,966	\$16,523	\$17,083	\$17,641
+ Market Land Value	\$945,637	\$716,494	\$529,935	\$525,879
= Just Market Value	\$1,572,052	\$1,197,489	\$989,692	\$1,104,302
= Total Assessed Value	\$1,317,238	\$1,197,489	\$989,692	\$1,104,302
- School Exempt Value	\$0	\$0	\$0	\$0
= School Taxable Value	\$1,572,052	\$1,197,489	\$989,692	\$1,104,302

Historical Assessments

Year	Land Value	Building Value	Yard Item Value	Just (Market) Value	Assessed Value	Exempt Value	Taxable Value	Maximum Portability
2022	\$716,494	\$464,472	\$16,523	\$1,197,489	\$1,197,489	\$0	\$1,197,489	\$0
2021	\$529,935	\$442,674	\$17,083	\$989,692	\$989,692	\$0	\$989,692	\$0
2020	\$525,879	\$560,782	\$17,641	\$1,104,302	\$1,104,302	\$0	\$1,104,302	\$0
2019	\$554,269	\$568,464	\$18,200	\$1,140,933	\$1,140,933	\$0	\$1,140,933	\$0
2018	\$492,765	\$583,828	\$18,759	\$1,095,352	\$1,095,352	\$0	\$1,095,352	\$0

The Maximum Portability is an estimate only and should not be relied upon as the actual portability amount. Contact our office to verify the actual portability amount.

Land

Land Use	Number of Units	Unit Type	Frontage	Depth
RES SUPERIOR DRY (01SD)	2,625.00	Square Foot	25	105

Buildings

Building ID470Exterior WallsABOVE AVERAGE WOODStyle2 STORY ELEV FOUNDATIONYear Built1933

Building Type S.F.R. - R1/R1 Effective Year Built 2013

Building Name Foundation WD CONC PADS Gross Sq Ft 2297 Roof Type IRR/CUSTOM 1688 Finished Sq Ft **Roof Coverage METAL** 2 Floor SFT/HD WD Stories Flooring Type **AVERAGE** FCD/AIR DUCTED Condition **Heating Type**

Perimeter 226 Bedrooms

Full Bathrooms Functional Obs 0 3 Economic Obs Half Bathrooms 0 0 500 Depreciation % 10 Grade Interior Walls WALL BD/WD WAL Number of Fire PI 0 Description Sketch Area **Finished Area** Perimeter Code OPX EXC OPEN PORCH 90 0 46 DUF FIN DET UTILIT 8 0 12 FLA FLOOR LIV AREA 1,688 1,688 294 PTO 0 PATIO 511 186 **TOTAL** 2,297 1,688 538

Yard Items

Description	Year Built	Roll Year	Size	Quantity	Units	Grade
RES POOL	2000	2001	24 x 8	1	192 SF	5
BRICK PATIO	1999	2000	0×0	1	81 SF	2
FENCES	2000	2001	4 x 35	1	140 SF	2
FENCES	1999	2000	6×74	1	444 SF	2
BRICK PATIO	1999	2000	8 x 12	1	96 SF	2
FENCES	2010	2011	4 x 20	1	80 SF	2

Sales

Sale Date	Sale Price	Instrument	Instrument Number	Deed Book	Deed Page
8/17/2023	\$2,254,000	Warranty Deed	2429010	3239	0076
3/1/2021	\$1,250,000	Warranty Deed	2306480	3078	2354
5/21/2014	\$1,140,000	Warranty Deed		2686	45
11/30/2009	\$1,100,000	Warranty Deed		2444	910
5/25/2004	\$995,000	Warranty Deed		2013	0532
3/26/2003	\$675,000	Warranty Deed		1876	1182
2/15/2000	\$395,000	Warranty Deed		1618	0235
11/30/1998	\$210,300	Warranty Deed		1549	1598

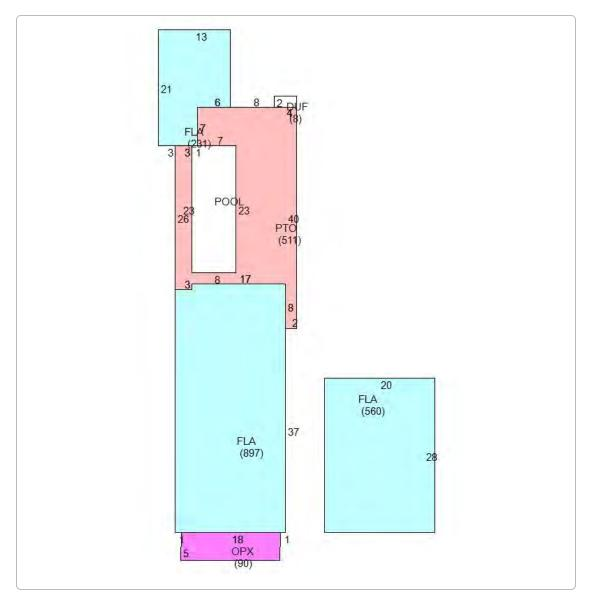
Permits

Number ♦	Date Issued ♦	Date Completed ♦	Amount ♦	Permit Type ◆
23-2753	10/3/2023		\$0	
23-2799	10/2/2023		\$6,850	
22-1408	2/6/2023		\$13,000	Residential
14-5737	12/23/2014	3/10/2016	\$2,400	
10-0808	3/18/2010	10/25/2010	\$1,500	
05-2180	6/7/2005	12/31/2005	\$3,511	
04-1863	5/16/2005	12/31/2005	\$2,400	
05-1067	4/6/2005	12/31/2005	\$22,000	
0002597	8/30/2000	11/6/2000	\$850	
0002057	8/25/2000	11/6/2000	\$8,450	
0002508	8/24/2000	11/6/2000	\$17,500	
0000417	3/6/2000	7/19/2000	\$3,500	
9803850	12/18/1999	8/13/1999	\$5,000	
9900353	2/4/1999	8/13/1999	\$8,000	
9900173	1/15/1999	8/13/1999	\$8,000	
9900207	1/15/1999	8/13/1999	\$5,450	
9801704	12/30/1998	8/13/1999	\$50,000	
9803941	12/28/1998	8/13/1999	\$750	
9803953	12/15/1998	8/13/1999	\$250	

View Tax Info

View Taxes for this Parcel

Sketches (click to enlarge)



Photos





Map



TRIM Notice

2023 TRIM Notice (PDF)

The Monroe County Property Appraiser's office maintains data on property within the County solely for the purpose of fulfilling its responsibility to secure a just valuation for ad valorem tax purposes of all property within the County. The Monroe County Property Appraiser's office cannot guarantee its accuracy for any other purpose. Likewise, data provided regarding one tax year may not be applicable in prior or subsequent years. By requesting such data, you hereby understand and agree that the

| User Privacy Policy | GDPR Privacy Notice Last Data Upload: 1/19/2024, 6:28:58 AM Contact Us

