

### Historic Architectural Review Commission Staff Report for Item 13

**To:** Chairman Haven Burkee and Historic Architectural Review

**Commission Members** 

From: Enid Torregrosa-Silva, MSHP

Historic Preservation Planner

Meeting Date: February 27, 2024

**Applicant:** Pope-Scarbrough Architects

**Application Number:** H2024-0010

Address: 1021 Watson Street

### **Description of Work**

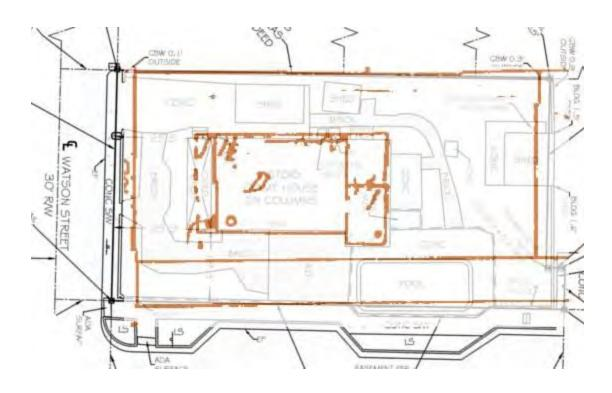
Renovations to existing house. New one-story side and rear additions. New accessory structure and new pool.

### Site Facts

The site under review is on a corner located on the northeast lot on Watson and Virginia Streets. The site consists of a principal historic house with three accessory structures and a swimming pool. The principal building under review is a contributing resource to the historic district. The one -story frame vernacular house was built circa 1900. The sawtooth structure attached at the rear, and visible from Virginia Street is part of the historic fabric, while the northern portion of the rear was added between 1948 and 1962. The free-standing structure located on the northwest side of the lot was originally built as a carport between 1962 and 1965. All windows and doors are not original to the house. The current non-conforming pool was built over city's right-of-way and an easement was granted by the City Commission. The urban forester reviewed these plans and concluded that the addition will not be detrimental to the historic tree.



Aerial photograph from 1972 depicting the house with the northeast addition.



Current survey and 1962 Sanborn Map



Front and street side elevations circa 1965.



Current front elevation.

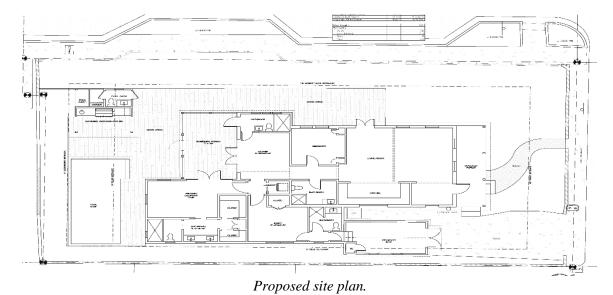
### **Guidelines Cited on Review**

- Guidelines for windows (pages 29a-1), specifically guidelines 3 and 5.
- Entrances, porches, and doors (pages 32-33), specifically 5 and 7.
- Guidelines for Additions (pages 37a-37k), specifically guidelines 1, 5, 6, 11, 12, 13, 14, 19, 22, and 26.
- New construction (pages 38a-38q), specifically guidelines 1, 2, 5, 11, 12, 13, 18, 22, 23, 24, and 25.

- Decks, patios, hot tubs, spas, pools, and related equipment (page 39a), specifically first paragraph and guideline 1 for new proposed deck.
- Outbuildings (pages 40-41), specifically guidelines 1, 3, 4, and 9.

### **Staff Analysis**

A Certificate of Appropriateness is under review for renovations to the historic house, a new one-story addition to replace the northeast rear addition of the house, a new pool, and an accessory structure to screen the pool from public view. The plans propose the replacement of non-original aluminum supports on the front porch with four 6" by 6" wooden posts. The current floor of the front porch is concrete and new tiles are proposed to replace existing non-historic ones.



A new addition is proposed for the rear and side of the house without removing the original sawtooth structure that faces Virginia Street. The north portion of the rear addition has a shed roof and barely has the minimum required height for interior habitable space. The new proposed addition will extend to the east and north elevation and will join the rear elevation of an existing one-story accessory structure. The new addition will be approximately seven inches higher than the rear addition but will be lower than the main house. The addition will have wood lap siding to match existing, aluminum windows and doors and 5 v-crimp panels as a finish material for the roof.



Existing and proposed front elevations.

The plan also includes a small accessory structure to be built on the southeast portion of the site. The new building will be facing Virginia Street and will screen the new pool that is proposed on the northeast portion of the lot. The structure will have a flat roof, and walls will be finished with wood siding and wood slats in portions of its east and south elevations. Overall, the structure will be approximately 10'-10" in height from grade to its highest point and will be rectangular in footprint the roof will extend towards the north creating an open porch.



Existing and proposed Virginia Street elevations.

The design also includes a rear covered open porch with a flat roof that will be below the eave line of the rear historic sawtooth. The structure will be made all of wood. A new pool and deck are also proposed in the new design.

### **Consistency with Guidelines Cited Guidelines**

It is staff's opinion that the proposed design conforms with all cited guidelines. The proposed addition will be attached to the rear side of the house and will not alter character defining features of the contributing house. The scale, mass and proportions of the new addition and accessory structure are in keeping with similar land use structures within the area and will not overshadow the principal or surrounding structures. The proposed pool will be behind the principal structure and the new accessory structure and not visible from the street.

### APPLICATION

### HARC MAJOR PROJECTS CERTIFICATE OF APPROPRIATENESS

\$463.05 NON-REFUNDABLE BASE APPLICATION FEE - OTHER FEES MAY BE APPLICABLE Rev 10/02/2022 ET



City of Key West 1300 White Street Key West, Florida 33040

HARC COA#	REVISION#	INITIAL & DATE
HARC 202	4-0010	TIK 1/29/24
FLOOD ZONE	ZONING DISTRICT	BLDG PERMIT #
		JAN 3 0 2024

A PRE-APPLICATION MEETING WITH HARC STAFF IS REQUIRED PRIOR TO SUBMITTAL

ADDRESS OF PROPOSED PROJECT:	1021 Watson					
NAME ON DEED:	Marcy Haymaker	PHONE NUMBER				
OWNER'S MAILING ADDRESS:	1021 Watson	EMAIL				
	Key West, FL 33040					
APPLICANT NAME:	Pope - Scarbrough Architects	PHONE NUMBER 305-296-3611				
APPLICANT'S ADDRESS:	610 White Street	EMAIL holly@p-s-architects.com				
	Key West, FL 33040					
APPLICANT'S SIGNATURE:						
FLORIDA STATUTE 837.06: WHOEVER KN SERVANT IN THE PERFORMANCE OF H PUNISHABLE PER SECTION 775.082 OR DESCRIBED IN THE APPLICATION SHAL APPLICANT FURTHER STIPULATES THA DESCRIPTION OF WORK, AS DESCRIBED AND THE SUBMITTED PLANS, THE AFOR PROJECT INCLUDES: REPLACEMENT PROJECT INVOLVES A CONTRIBUTING PROJECT INVOLVES A STRUCTURE TH	TO AN APPROVED CERTIFICATE OF APPROPRIA OWINGLY MAKES A FALSE STATEMENT IN WRITIN IS OR HER OFFICIAL DUTY SHALL BE GUILTY OF 775.083. THE APPLICANT FURTHER HEREBY ACT L BE THE SCOPE OF WORK THAT IS CONTEMP AT SHOULD FURTHER ACTION BE TAKEN BY THE OTHEREIN, AND IF THERE IS CONFLICTING INFOREMENTIONED DESCRIPTION OF WORK SHALL BE OF WINDOWS_X RELOCATION OF A STRUCTURE: YES_X_ NO INVOLVE AT IS INDIVIDUALLY LISTED ON THE NATIONAL ON INCLUDING MATERIALS, HEIGHT, DIMENSION	NG AND WITH THE INTENT TO MISLEAD A PUBLIC OF A MISDEMEANOR OF THE SECOND-DEGREE KNOWLEDGES THAT THE SCOPE OF WORK AS LATED BY THE APPLICANT AND THE CITY. THE HE CITY FOR EXCEEDING THE SCOPE OF THE MATION BETWEEN THE DESCRIPTION OF WORK CONTROLLING.  TURE ELEVATION OF A STRUCTURE ES A HISTORIC STRUCTURE: YES _X NO REGISTER: YES NO				
GENERAL:						
Outdoor kitchen in i	vimming pool. New pool and deck. new accessory structure. Remove e t material to be approved by staff.	New bedroom/bathroom addition. xisting tile on front				
MAIN BUILDING:	***					
Addition to altered sid	de and rear elevations.					
DEMOLITION (PLEASE FILL OUT AND	Andrea de la					
rear and side of proper	dition on main house. Demolition of non- ty. Demolition of existing pool.	nistoric free standing sheds at				

### APPLICATIONS MUST BE SUBMITTED IN PERSON WITH HARD COPIES BY 3PM ON THE SCHEDULED DEADLINE PLEASE SEND AN ELECTRONIC COPY OF ALL DOCUMENTS CITY\_HARC@CITYOFKEYWEST-FL.GOV

essory structure with outdoor	kitchen and bath.	
	FENCES:	
	1 21/020	
house as per plans.	PAINTING:	
IG, FILL, TREES, ETC):	POOLS (INCLUDING EQUIPMENT):	
	New pool and equipment as per plan	ns.
(GAS, A/C, VENTS, ETC):	OTHER:	
HARC	COMMISSION DEVIEW	
HARC	COMMISSION REVIEW	EXPIRES ON:
72.22		INITIAL:
APPROVED NOT APPROVE	EDDEFERRED FOR FUTURE CONSIDERATION	
APPROVED NOT APPROVE	EDDEFERRED FOR FUTURE CONSIDERATION  EDDEFERRED FOR FUTURE CONSIDERATION	
APPROVED NOT APPROVE	EDDEFERRED FOR FUTURE CONSIDERATION  EDDEFERRED FOR FUTURE CONSIDERATION	INITIAL:
APPROVED NOT APPROVE	EDDEFERRED FOR FUTURE CONSIDERATION  EDDEFERRED FOR FUTURE CONSIDERATION	INITIAL:
APPROVED NOT APPROVE	EDDEFERRED FOR FUTURE CONSIDERATION  EDDEFERRED FOR FUTURE CONSIDERATION	INITIAL:
APPROVED NOT APPROVE	EDDEFERRED FOR FUTURE CONSIDERATION  EDDEFERRED FOR FUTURE CONSIDERATION	INITIAL:
APPROVED NOT APPROVE	EDDEFERRED FOR FUTURE CONSIDERATION  EDDEFERRED FOR FUTURE CONSIDERATION	INITIAL:
APPROVED NOT APPROVE	EDDEFERRED FOR FUTURE CONSIDERATION  EDDEFERRED FOR FUTURE CONSIDERATION	INITIAL:
APPROVED NOT APPROVE	EDDEFERRED FOR FUTURE CONSIDERATION  EDDEFERRED FOR FUTURE CONSIDERATION	INITIAL:
	house as per plans.  IG, FILL, TREES, ETC):	PAINTING:  house as per plans.  IG, FILL, TREES, ETC):  POOLS (INCLUDING EQUIPMENT):  New pool and equipment as per plant  F (GAS, A/C, VENTS, ETC):  OTHER:

THIS APPLICATION MAY BE REVIEWED BY PLANNING DEPARTMENT STAFF.

### HARC Certificate of Appropriateness: Demolition Appendix



HARC COA #	INITIAL & DATE
TOTY . CONING DISTRICT	BLDG PERMIT #

DDRESS	OF	PROPOSED	PROJECT:
--------	----	----------	----------

1021 Watson

PROPERTY OWNER'S NAME:

Marcy Haymaker

APPLICANT NAME:

Pope - Scarbrough Architects

I hereby certify I am the owner of record and that the work shall conform to all applicable laws of this jurisdiction. By receiving a Certificate of Appropriateness, I realize that this project will require a Building Permit approval PRIOR to proceeding with the work outlined above and that a final inspection is required under this application. I also understand that any changes to an approved Certificate of Appropriateness must be submitted for review.

PROPERTY OWNER'S SIGNATURE M. Haymust

Marcy Haymaker 1.26.24

DATE AND PRINT NAME

### DETAILED PROJECT DESCRIPTION OF DEMOLITION

Demolition of shed addtion on main house and non historic free standing sheds at rear and side of property. Demolition of existing pool.

### CRITERIA FOR DEMOLITION OF CONTRIBUTING OR HISTORIC STRUCTURES:

Before any Certificate of Appropriateness may be issued for a demolition request, the Historic Architectural Review Commission must find that the following requirements are met (please review and comment on each criterion that applies);

- (1) If the subject of the application is a contributing or historic building or structure, then it should not be demolished unless its condition is irrevocably compromised by extreme deterioration or it does not meet any of the following criteria:
  - (a) The existing condition of the building or structure is irrevocably compromised by extreme deterioration.

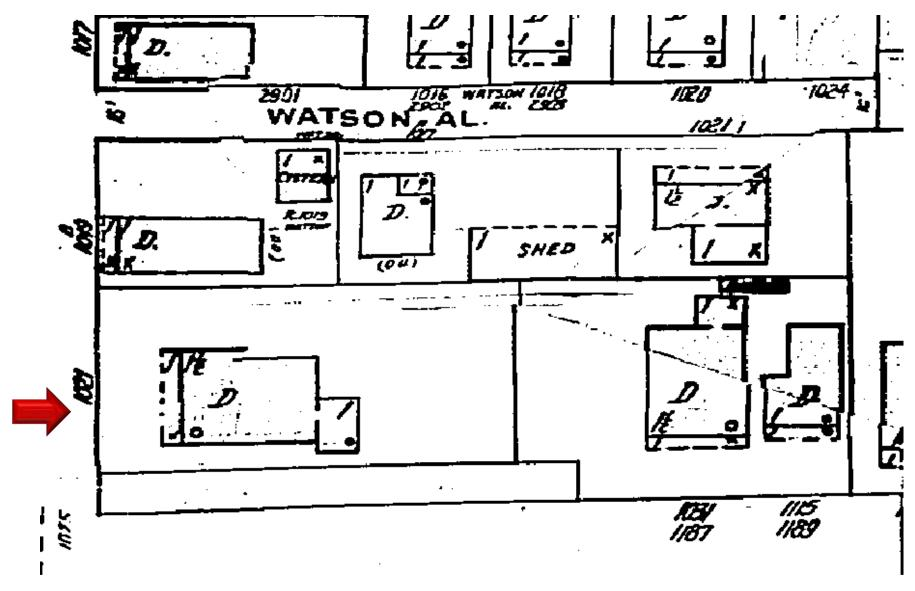
NA

- (2) Or explain how the building or structure meets the criteria below:
  - (a) Embodies no distinctive characteristics of a type, period, or method of construction of aesthetic or historic significance in the city and is not a significant and distinguishable building entity whose components may lack individual distinction.

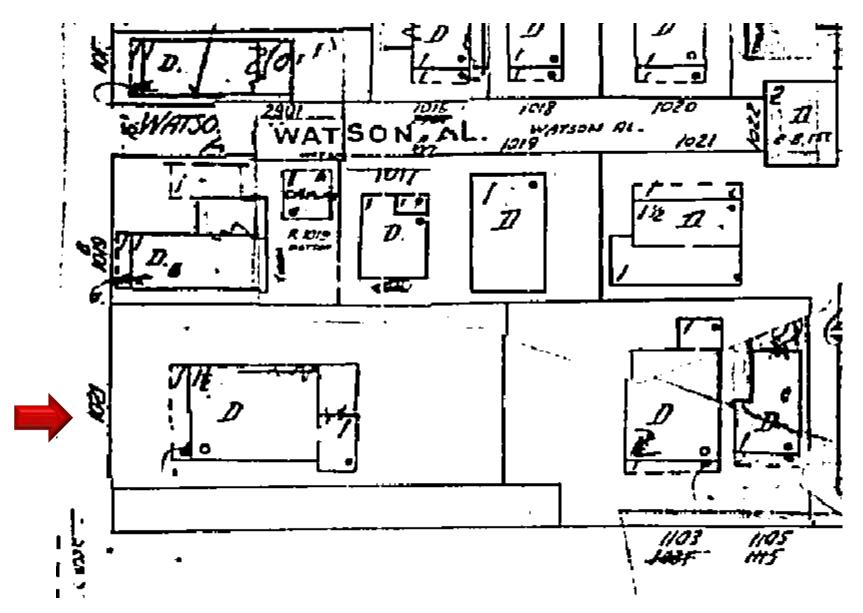
Roof structure in shed form is unsympathetic to the historic main structure.

	LI .
(b) Is not spe	cifically associated with events that have made a significant contribution to local, state, or national history.
NA	
	gnificant character, interest, or value as part fo the development, heritage, or cultural characteristics of the con, and is not associated with the life of a person significant in the past.
NA	
(d) Is not the	site of a historic event with significant effect upon society.
NA	
(e) Does no	exemplify the cultural, political, economic, social, or historic heritage of the city.
NA	
(f) Does not	portray the environment in an era of history characterized by a distinctive architectural style.
NA	
	of or related to a square, park, or other distinctive area, nevertheless should not be developed or preserved a plan based on the area's historic, cultural, natural, or architectural motif.
NA	
(h) Doos n	ot have a unique location or singular physical characteristic which represents an established and familiar vis

NA	
(i) Has not yielded, and is not likely to yield, information	tion important in history.
NA	
CRITERIA FOR DEMOLITION OF NON-C	CONTRIBUTING OR NON-HISTORIC STRUCTURES:
he following criteria will also be reviewed by the Histo ommission shall not issue a Certificate of Appropriaten omment on each criterion that applies);	ric Architectural Review Commission for proposed demolitions. The ess that would result in the following conditions (please review and
Removing buildings or structures that are important in defining haracter is diminished.	ng the overall historic character of a district or neighborhood so that the
Removal does not diminish overall historic cha	aracter.
Removing historic buildings or structures and thus destroyin	g the historic relationship between buildings or structures and open space.
Removal does not diminish historical relations	ship between buidlings or structures and open space.
(3) Removing an historic building or structure in a complex; or i	removing a building facade; or removing a significant later addition that is
important in defining the historic character of a site or the surro	unding district or neighborhood,
Removal does not diminish historic character	of a site or the surrounding district or neighborhood.
(4) Removing buildings or structures that would otherwise qual	lify as contributing.
Structure is unsympathetic to the historic main	



1948 Sanborn map



1962 Sanborn map

## PROJECT PHOTOS



1021 Watson Street circa 1965. Monroe County Library.



Façade / Street View



Street View 1021 Watson with

Neighboring House



**Drive View** 



Rear of House



**Across Street on Watson** 



**Catherine Street View** 



Catherine Street View with Neighbor



Catherine Street
Neighbor

BEARING BASE: ALL BEARINGS ARE BASED ON S49°21'58"E ASSUMED ALONG THE CENTERLINE OF WATSON STREET.

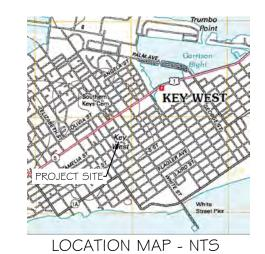
ALL ANGLES DEPICTED ARE 90 DEGREES UNLESS OTHERWISE INDICATED

ALL UNITS ARE SHOWN IN U.S. SURVEY FEET

ADDRESS: 1021 WATSON STREET KEY WEST, FL 33040

COMMUNITY NO.: 120168 MAP NO.: 12087C-1516K MAP DATE: 02-18-2005 FLOOD ZONE: X-SHADED BASE FLOOD ELEVATION: N/A

### MAP OF BOUNDARY SURVEY



SEC. 05-T68S-R25E

540° 18' 50"W MEAS **ASSUMED** 5.00' MEAS N49° 37' 03"W MEAS 50.10' MEAS-50.00' DEED SET MAG NAIL # DISC "FKLS SET MAG NAIL & DISC F"FKLS WITNESS" @4.00' MEAS N49° 37' 43"W MEAS 11.00' MEAS FOUND 1/2" IR SET MAG NAIL NO ID-■

# DISC "FKLS" 0.5' NE'LY \$ 0.2' SE'LY CORNER OF DIVISION(TRUMAN) STREET AND WATSON STREET 540° 19' 07"W MEAS 114.73' MEAS-115.00' DEED N49° 41' 13"W MEAS 25.00' MEAS S49° 21' 58"E MEAS 300.56' MEAS-300.00' DEED FOUND MAG NAIL 0.3' NW'LY & ON LINE N40° 38' 02"E MEAS 15.00' MEAS N40° 18' 47"E MEAS 120.00' MEAS 549° 21' 58"E MEAS NO PO 61.11' MEAS-61.00' DEED N40° 18' 47"E MEAS SET MAG NAIL 120.00' MEAS # DISC "FKLS" N49° 41' 13"W MEAS S49° 21' 58"E MEAS 25.00' MEAS 61.11' MEAS N40° 38' 02"E MEAS 15.00' MEAS

REVISION (1) - 04/07/2021 - REVISED CERTIFICATIONS

### CERTIFIED TO -

DAVID L. EARLEY Jr. AND ALYSSA A. SOUMOFF; OROPEZA, STONES & CARDENAS, PLLC; PENTAGON FEDERAL CREDIT UNION; OLD REPUBLIC NATIONAL TITLE INSURANCE COMPANY; NOTE: FOUNDATIONS BENEATH THE SURFACE ARE NOT SHOWN, MEASURED DIMENSIONS EQUAL PLATTED OR DESCRIBED DIMENSIONS UNLESS INDICATED OTHERWISE. THE FOLLOWING IS A LIST OF ABBREVIATIONS THAT MAY BE FOUND ON THIS SHEET.

BFP = BACK-FLOW PREVENTER
BO = BLOW OUT
C & G = 2' CONCRETE CURB & GUTTER
CB = CONCRETE BLOCK
CBW = CONCRETE BLOCK WALL
CL = CENTERLINE
CLIF = CHAINLINK FENCE
CM = CONCRETE MONUMENT
CONC = CONCRETE
CPP = CONCRETE POWER POLE
CYRD = COVERED
DELTA = CENTRAL ANGLE
A = DELTA
EL = ELEVATION
ENCL = ENGLOSURE
EP = EDGE OF PAVEMENT
FF = FINISHED FLOOR ELEVATION
FH = FIRE HYDRANT
FI = FENCE INSIDE
FND = FOUND
FO = FENCE OUTSIDE
FOL = FENCE OUTSIDE
FOL = FENCE ON LINE

GUY = GUY WIRE

HB = HOSE BIB

IP = IRON PIPE

IR = IRON ROD

L = ARC LENGTH

LS = LANDSCAPING

MBA = MEASURED

MF = METAL FENCE

MINUL = MEAN HIGH WATER LINE

(SEE NOTE)

NGVD = NATIONAL GEODETIC

VERTICAL DATUM (1929)

NTS = NOT TO SCALE

OH = ROOF OVERHANG

O.R.B. = OFFICIAL RECORDS BOOK

PC = POINT OF CURVE

PM = PARKING METER

PCC = POINT OF COMPOUND CURVE

PCP = PERMANENT CONTROL POINT

RK = PARKER KALON MAIL

POB = POINT OF DEGINNING

PI = POINT OF INTERSECTION

POC = POINT OF COMMENCEMENT
PRC = POINT OF REVERSE CURVE
PRM = PERMANENT REFERENCE
MODUMENT
PT = POINT OF TANGENT
R = RADIUS
RW = RIGHT OF WAY LINE
SSCO = SANITARY SEWER CLEAN-OUT
SW = SIDE WALK
TBM = TEMPORARY BENCHMARK
TOB = TOP OF BANK
TOS = TOE OF SLOPE
TS = TRAFFIC SIGN
TYP = TYPICAL
U/R = UNIERPADALE
U/E = UTILITY EASEMENT
WD = WOOD DECK
WF = WOOD FENCE
WL = WOOD FENCE
WM = WOOD FENCE
WM = WOOD PENCE
WM = WATER METER
WPP = WOOD POWER POLE
WRACK LINE = LINE OF DEBRIS ON
SHORE
WM = WATER WETER

I

WOTE: LEGAL DESCRIPTIONS HAVE BEEN FURNISHED BY THE CLIENT OR HIS/HER REPRESENTATIVE. ADDITIONS OR DELETIONS TO SURVEY MAP OR REPORT BY OTHER THAN THE SIGNING PARTY IS PROHIBITED WITHOUT WRITTEN
CONSENT OF THE SIGNING PARTY. THE BOLD LINE SHOWN HEREON REPRESENTS THE SURVEYORS OPINION OF THE DEED LINES. THE MEAN HIGH WATER LINE AS SHOWN ON THIS SURVEY MAP WAS IDENTIFIED IN THE FIELD BY PHYSICAL
EVIDENCE ON SITE SUCH AS DISCOLORATION, VEGETATION INDICATORS OR WRACK LINES. THIS IS NOT A MEAN HIGH WATER LINE SURVEY AND DOES NOT COMPLY WITH CHAPTER 177, PART II, FLORIDA STATUTES. THE SAID MEAN HIGH
WATER LINE IS SHOWN FOR REFERENCE ONLY.

1"=20' FIELD WORK 03/23/202 MAP DATE 04/06/202 | REVISION DATE 04/07/202 SHEET OF GBF JOB NO.: 21-215

I HEREBY CERTIFY THAT THIS SURVEY WAS MADE UNDER MY RESPONSIBLE CHARGE AND MEETS THE STANDARDS OF PRACTICE AS SET FORTH BY THE FLORIDA BOARD OF PROFESSIONAL SURVEYORS AND MAPPERS IN CHAPTERS 2014-147 & 5J-17.05, FLORIDA ADMINISTRATIVE CODE, PURSUANT TO SECTION 472.027, FLORIDA STATUTES AND COMPLIES WITH CHAPTER 177, PART II FLORIDA STATUTES. NOT VALID WITHOUT THE SIGNATURE AND THE RAISED SEAL OF A FLORIDA SURVEYOR AND MAPPER SIGNED ERIC A. ISAA S, PSM #6783, PROFESSIONAL SURVEYOR AND MAPPER, LB# 7847



19960 OVERSEAS HIGHWAY SUGARLOAF KEY, FL 33042 PHONE: (305) 394-3690 FAX: (305) 509-7373 EMAIL: FKLSemail@Gmail.com

LEGEND ) - WATER METER

- SANITARY SEWER CLEAN OUT

- MAILBOX :O: - WOOD POWER POLE

10 □ - CONCRETE POWER POLE - SIGN

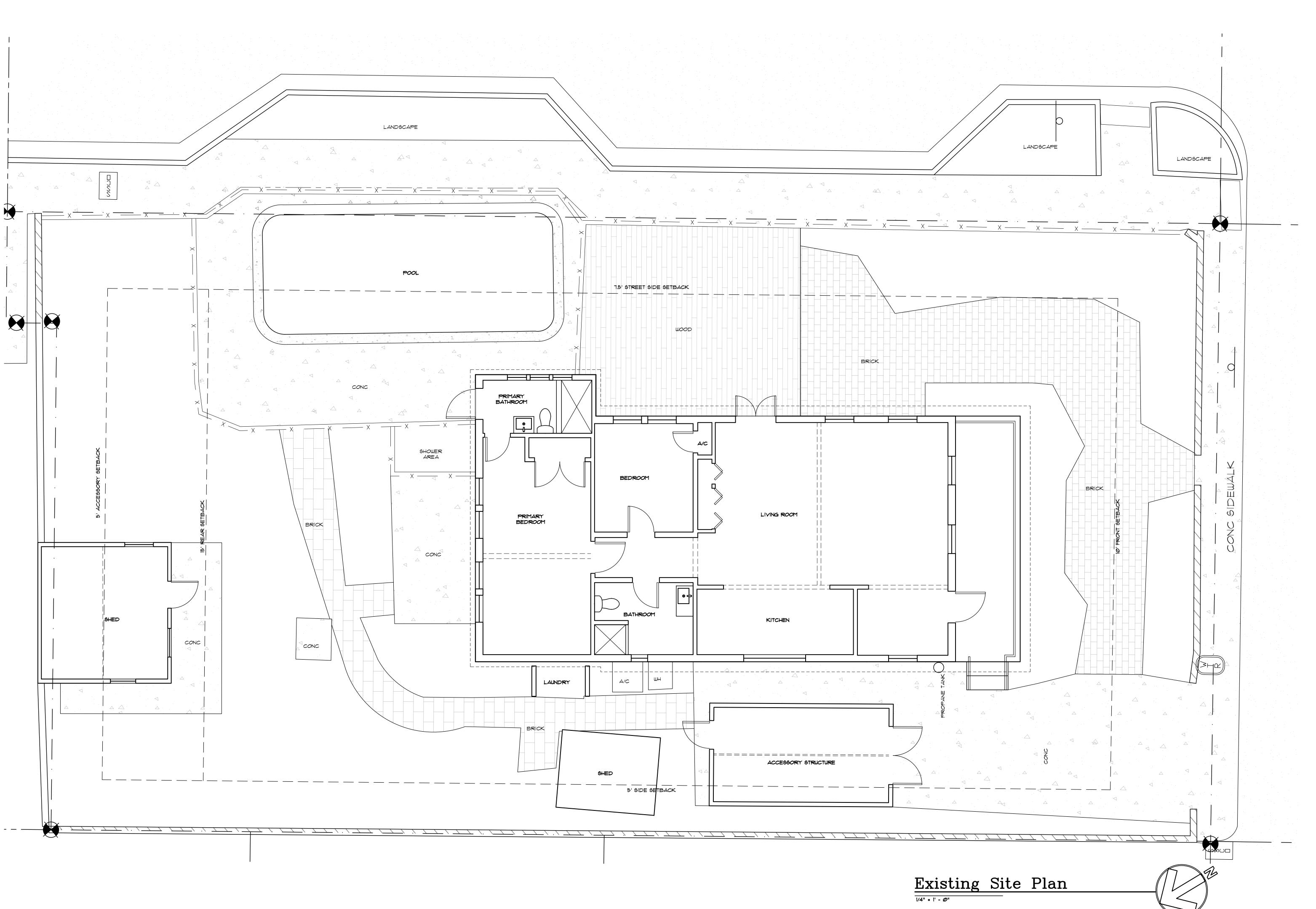
1"=20'

 $TOTAL AREA = 7,073.57 SQFT \pm$ 

### LEGAL DESCRIPTION -

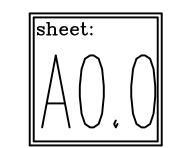
ON THE ISLAND OF KEY WEST, AND KNOWN ON WILLIAM A. WHITEHEAD'S MAP OF SAID ISLAND DELINEATED IN FEBRUARY, A.D. 1829 AS A PART OF TRACT THIRTEEN (13), BETTER DESCRIBED ON A DIAGRAM OF A PART OF SAID TRACT MADE BY GEORGE G. WATSON, AND IS FURTHER DESCRIBED AS COMMENCING AT A POINT THREE HUNDRED (300) FEET FROM THE CORNER OF DIVISION (TRUMAN) AND WATSON STREETS AND RUNNING IN A SOUTHEASTERLY DIRECTION ALONG SAID WATSON STREET SIXTY-ONE (G I ) FEET; THENCE AT RIGHT ANGLES IN A NORTHEASTERLY DIRECTION ON HUNDRED AND TWENTY (120) FEET; THENCE AT RIGHT ANGLES IN A NORTHWESTERLY DIRECTION ELEVEN (11) FEET; THENCE IN A SOUTHWESTERLY DIRECTION FIVE (5) FEET; THENCE IN A NORTHWESTERLY DIRECTION FIFTY (50) FEET; THENCE AT RIGHT ANGLES IN A SOUTHWESTERLY DIRECTION ONE HUNDRED AND FIFTEEN (115) FEET TO THE PLACE OF BEGINNING.

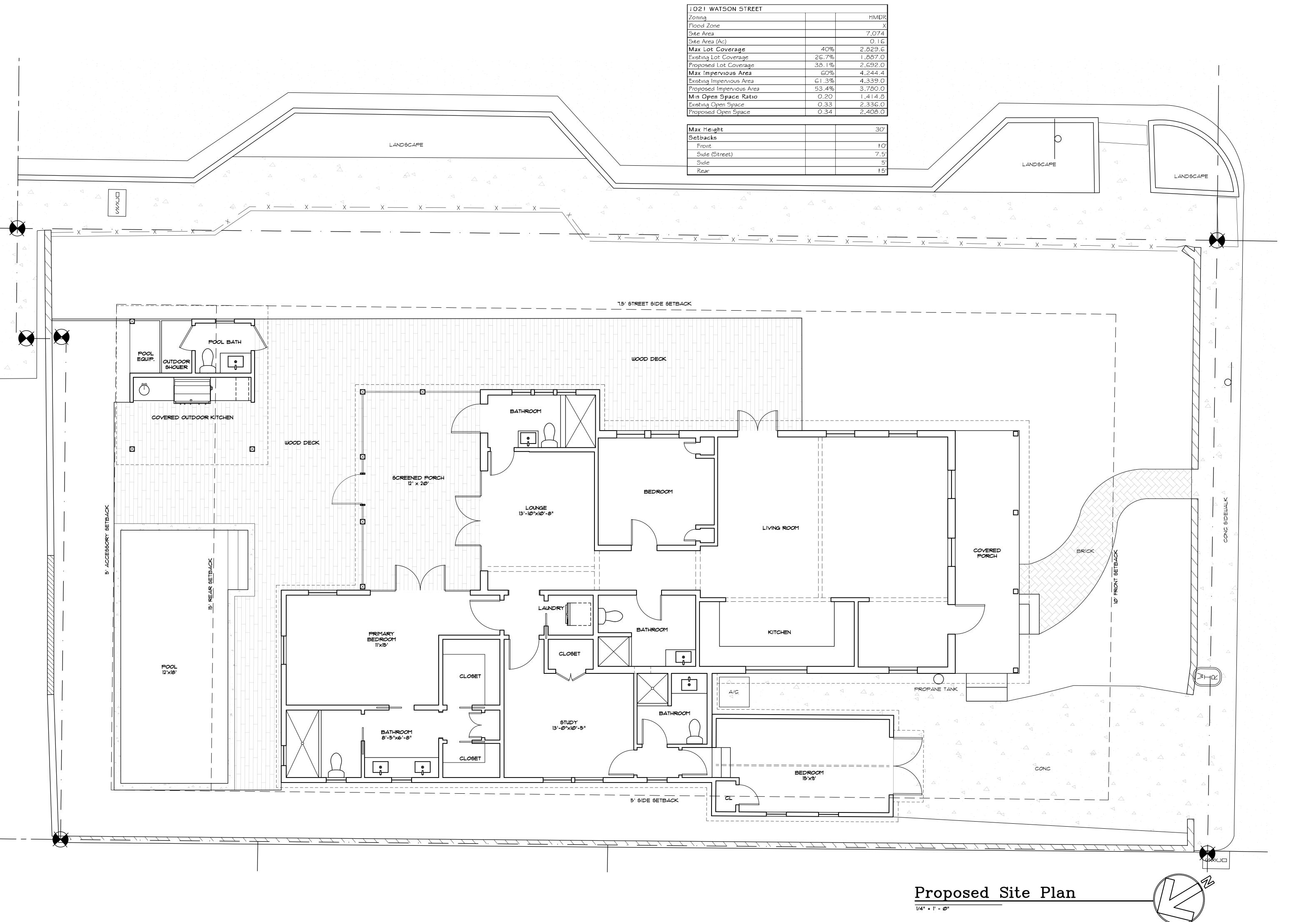
## PROPOSED DESIGN



POPE—SCARBROUGH—ARCHITECTS
THOMAS E. POPE, P.A.
36 3611 610 White St, Key

date: Ø1/29/24 revision:

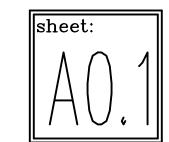




1021 Watson Street

POPE—SCARBROUGH—ARCHITECTS
THOMAS E. POPE, P.A.

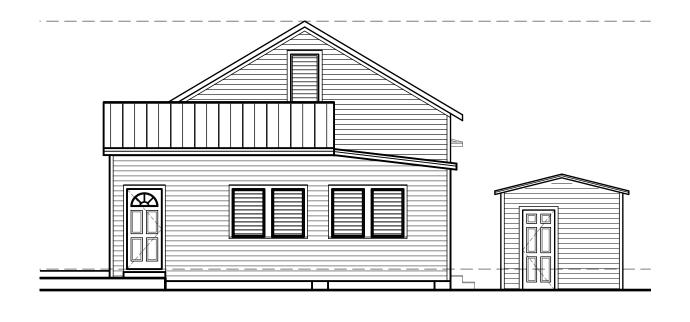
date:
Ø2/14/24
revision:







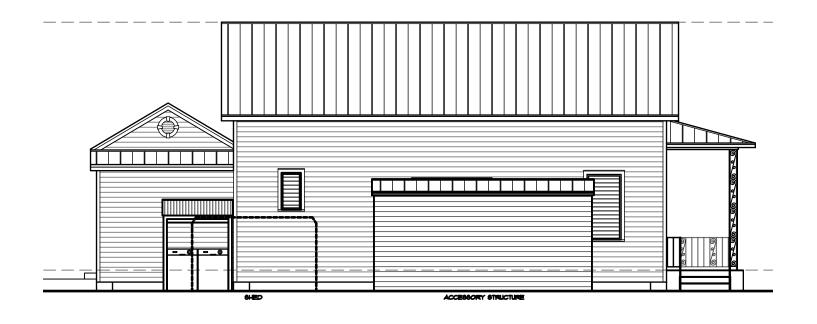
Existing Front Elevation



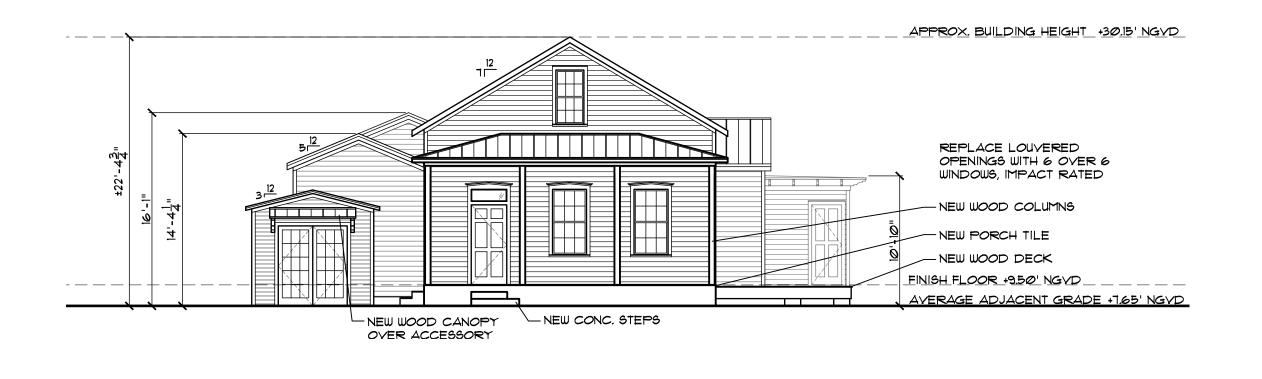
Existing Rear Elevation



Existing East Side Elevation



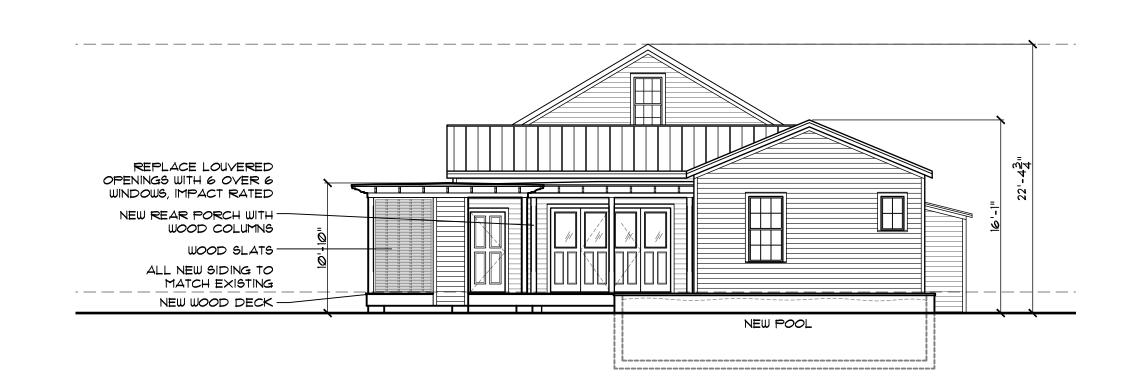
Existing West Side Elevation



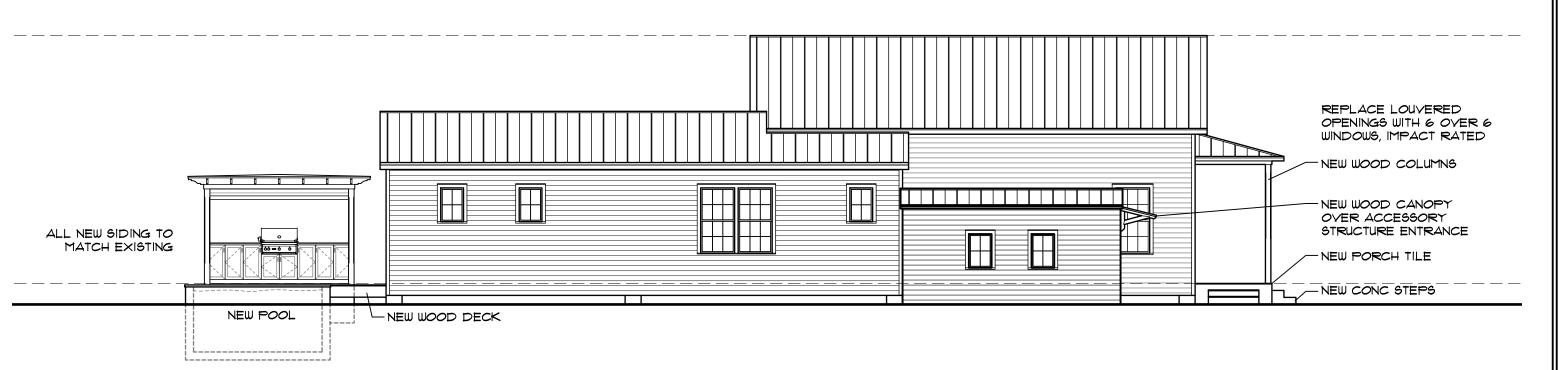
NEW REAR PORCH WITH WOOD COLUMNS REPLACE LOUVERED OPENINGS WITH 6 OVER 6 WINDOWS, IMPACT RATED NEW WOOD COLUMNS -- WOOD SLATS ALL NEW SIDING TO MATCH EXISTING NEW PORCH TILE -NEW CONC STEPS -NEW WOOD DECK —

Proposed Front Elevation

Proposed East Side Elevation



Proposed Rear Elevation



Proposed West Side Elevation 1/8" = 1' - 0"



The Historic Architectural Review Commission will hold a public meeting at <u>5:00 p.m.</u>, <u>February 27, 2024, at City Hall, 1300 White Street</u>, Key West, Florida. The purpose of the hearing will be to consider a request for:

RENOVATIONS TO EXISTING HOUSE. NEW ONE-STORY SIDE AND REAR ADDITIONS. NEW ACCESSORY STRUCTURE, AND NEW POOL. PARTIAL DEMOLITION OF REAR OF MAIN HOUSE. DEMOLITION OF ACCESSORY STRUCTURES AND POOL.

**#1021 WATSON STREET** 

**Applicant – Pope- Scarbrough Architects Application #H2024-0010** 

If you wish to see the application or have any questions, you may visit the Planning Department during regular office hours at 1300 White Street, call 305-809-3973 or visit our website at <a href="https://www.citvofkevwest-fl.gov">www.citvofkevwest-fl.gov</a>.

THIS NOTICE CAN NOT BE REMOVED FROM THE SITE UNTIL HARC FINAL DETERMINATION

ADA ASSISTANCE: It is the policy of the City of Key West to comply with all requirements of the Americans with Disabilities Act (ADA). Please call the TTY number at 800-955-8771 or 800-955-8770 (Voice) or the ADA Coordinator at 305-809-3811 at least five business days in advance for sign language interpreters, assistive listening devices, or materials in accessible format.

### HARC POSTING AFFIDAVIT

STATE OF FLORIDA:

depose and says that the following statements are true and correct his/her knowledge and belief:	sworn, on oath, to the best of
<ol> <li>That a legal notice for Public Notice of Hearing of the Historic Review Commission (HARC) was placed on the following address</li> </ol>	
20 day of February, 2024.	on the
This legal notice(s) contained an area of at least 8.5"x11".	
The property was posted to notice a public hearing before the Ke Architectural Review Commission to be held on February 27 2024.	y West Historic
The legal notice(s) is/are clearly visible from the public street a property.	adjacent to the
The Certificate of Appropriateness number for this legal notice is	H2024.0010
2. A photograph of that legal notice posted in the property is attac	ched hereto.
Signed Name of Affiant:	
Date: 2/20/24 Address: Glo White	= 1
City: Ken West	
State, Zip:	-
The forgoing instrument was acknowledged before me on this 20 February , 2024 .	_ day of
By (Print name of Affiant) Gavin Scarbrough	who is
personally known to me or has produced	as
Sign Name: M. HOTHU BOOKOV.	
Print Name: M. Hally Sontan	RJORIE HOLLY BOOTON
Notary Public - State of Florida (seal)	





# PROPERTY APPRAISER INFORMATION

### Monroe County, FL

### Disclaimer

The Monroe County Property Appraiser's office maintains data on property within the County solely for the purpose of fulfilling its responsibility to secure a just valuation for ad valorem tax purposes of all property within the County. The Monroe County Property Appraiser's office cannot guarantee its accuracy for any other purpose. Likewise, data provided regarding one tax year may not be applicable in prior or subsequent years. By requesting such data, you hereby understand and agree that the data is intended for ad valorem tax purposes only and should not be relied on for any other purpose.

By continuing into this site you assert that you have read and agree to the above statement.

### **Summary**

 Parcel ID
 00033430-000000

 Account#
 1034223

 Property ID
 1034223

 Millage Group
 10KW

Location 1021 WATSON St, KEY WEST

Address

Legal KW GWYNN SUB PT OF TR 13 G12-556 G48-482 OR69-233 OR207-375 OR633-605 OR755-987 OR755-1342 OR758-1036 OR759-355 CO

Description JUDGES DOCKET 78-69 OR769-896 OR769-894 OR761-1816 OR765-421 OR772-282 OR772-900 OR1548-648 OR1683-2035 OR1981-1258

OR3091-2004 OR3257-0681

(Note: Not to be used on legal documents.)

Neighborhood 609

Property Class SINGLE FAMILY RESID (0100)

Subdivision

Sec/Twp/Rng 05/68/25 Affordable No

Housing



### Owner

HAYMAKER MARCY 1021 Watson St Key West FL 33040

### **Valuation**

	2023 Certified Values	2022 Certified Values	2021 Certified Values	2020 Certified Values
+ Market Improvement Value	\$172,368	\$176,286	\$114,008	\$115,592
+ Market Misc Value	\$44,486	\$45,260	\$27,977	\$28,057
+ Market Land Value	\$761,976	\$655,191	\$617,352	\$617,352
= Just Market Value	\$978,830	\$876,737	\$759,337	\$761,001
= Total Assessed Value	\$964,411	\$876,737	\$759,337	\$761,001
- School Exempt Value	\$0	\$0	\$0	\$0
= School Taxable Value	\$978,830	\$876,737	\$759,337	\$761,001

### **Historical Assessments**

Year	Land Value	<b>Building Value</b>	Yard Item Value	Just (Market) Value	Assessed Value	Exempt Value	Taxable Value	Maximum Portability
2022	\$655,191	\$176,286	\$45,260	\$876,737	\$876,737	\$0	\$876,737	\$O
2021	\$617,352	\$114,008	\$27,977	\$759,337	\$759,337	\$0	\$759,337	\$O
2020	\$617,352	\$115,592	\$28,057	\$761,001	\$761,001	\$0	\$761,001	\$0
2019	\$604,839	\$102,498	\$28,137	\$735,474	\$735,474	\$0	\$735,474	\$0
2018	\$648,178	\$102,498	\$27,852	\$778,528	\$778,528	\$0	\$778,528	\$0

The Maximum Portability is an estimate only and should not be relied upon as the actual portability amount. Contact our office to verify the actual portability amount.

### Land

Land Use	Number of Units	Unit Type	Frontage	Depth
RESIDENTIAL DRY (010D)	7,070.00	Square Foot	61	115

### **Buildings**

Building ID 2640

Style 2 STORY ELEV FOUNDATION

Building Type S.F.R. - R1 / R1

**Building Name** 

Gross Sq Ft 1520 Finished Sq Ft 1364 Stories 2 Floor Condition GOOD

Perimeter 208
Functional Obs 0
Economic Obs 0
Depreciation % 13

Interior Walls WALL BD/WD WAL

Code Description Sketch Area **Finished Area** Perimeter OPX EXC OPEN PORCH 144 0 0 FLA FLOOR LIV AREA 1,364 1,364 0 SBF 12 UTIL FIN BLK 0 **TOTAL** 1,520 1,364 0

Exterior Walls ABOVE AVERAGE WOOD

Year Built 1940
Effective Year Built 2011
Foundation WD CONC PADS
Roof Type GABLE/HIP
Roof Coverage METAL
Flooring Type SFT/HD WD

Heating Type FCD/AIR DUCTED with 0% NONE

 Bedrooms
 2

 Full Bathrooms
 1

 Half Bathrooms
 0

 Grade
 500

 Number of Fire PI
 0

### Yard Items

Description	Year Built	Roll Year	Size	Quantity	Units	Grade
UTILITY BLDG	1979	1980	0 x 0	1	144 SF	3
FENCES	1979	1980	0 x 0	1	168 SF	4
CUSTOM PATIO	1979	1980	0 x 0	1	228 SF	4
CONC PATIO	1979	1980	0 x 0	1	304 SF	2
WOOD DECK	1979	1980	0 x 0	1	468 SF	2
BRICK PATIO	1979	1980	0 x 0	1	910 SF	2
WALL AIR COND	1984	1985	0 x 0	1	1UT	2
FENCES	2013	2014	4 x 136	1	544 SF	2
RES POOL	1983	1984	0 x 0	1	348 SF	3

### Sales

Sale Date	Sale Price	Instrument	Instrument Number	Deed Book	Deed Page	Sale Qualification	Vacant or Improved	Grantor	Grantee
1/3/2024	\$1,495,000	Warranty Deed	2446704	3257	0681	01 - Qualified	Improved		
4/16/2021	\$888,000	Warranty Deed	2315686	3091	2004	01 - Qualified	Improved		
2/24/2004	\$733,000	Warranty Deed		1981	1258	Q - Qualified	Improved		
3/19/2001	\$425,000	Warranty Deed		1683	2035	Q - Qualified	Improved		
11/16/1998	\$255,000	Warranty Deed		1548	0648	Q - Qualified	Improved		

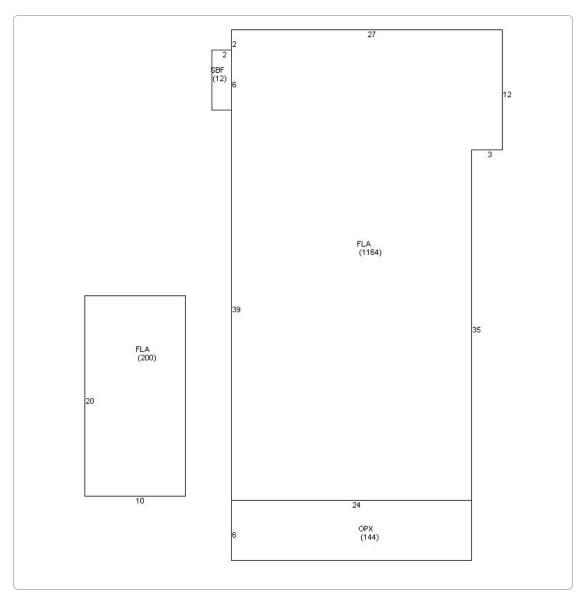
### **Permits**

Note	Permit Type <b>≑</b>	Amount \$	Date Completed <b>♦</b>	Date Issued	Number <b>♦</b>
al Remove and replace existing cabinets and countertop with new. Same locat	Residential	\$0	11/15/2022	11/15/2022	22-0855
al ROUGH IN AND TRIM OUT 1 BATHROOM 1 toilet, 1 lavatory and 1 sho	Residential	\$3,550	11/15/2022	2/7/2022	21-3391
Block wall fence repair to match existing NOC exempt HARC required Revision#1 The request is made so we can repair approximately 110' (LF) of 4' tall wooden pice fence from the Corner of Watson Street to the back corner of the property (adjacent to Virginia Street). (Fence was accidently removed due to a miscommunication Replace 60' (LF) from Watson Street corner of the property to West edge of pool with 4' high wooden picket fence to match existing. Replace remaining approximate 50' (LF) along the pool to back corner of property with 6' high wooden picket fence to match existing. ***Approved as per last plans; 6 feet tall fe	Residential	\$1,800	12/7/2021	12/2/2021	21-2397
al WOOD PICKET FENCE REPLACE TEMP CHAIN LINK 136' OF 4'H PICKET ON VIRGINIA S	Residential	\$5,000	4/8/2014	7/31/2012	12-1501
al CENTRAL	Residential	\$800	8/15/2000	1/11/2000	0000043
al ELECTRIC	Residential	\$1,200	12/5/1999	10/20/1999	9903530

### View Tax Info

View Taxes for this Parcel

Sketches (click to enlarge)



**Photos** 



### Мар



### **TRIM Notice**

<u>User Privacy Policy</u> <u>GDPR Privacy Notice</u> <u>Last Data Upload: 1/26/2024, 5:05:48 AM</u>

