## STAFF REPORT

DATE: February 22, 2024

RE: 410 Truman Avenue (permit application # T2024-0061)

FROM: Karen DeMaria, City of Key West Urban Forestry Manager

An application was received requesting the removal of (1) Royal Poinciana tree. A site inspection was done and documented the following:

Tree Species: Royal Poinciana (Delonix regia)



Photo showing location of tree.



Photo of whole tree, view 1.




Photo of tree canopy, view 1.



Photo of whole tree, view 2.






Two photos of base of tree, views 1 and 2.



Photo of tree trunks, view 1.



Two photos of base of tree views 3 &4.





Two photos of base of tree and storage shed.





Photo showing base of tree and trunk union.



Photo of tree canopy, view 2.



Photo of tree canopy, view 3.



Photo of tree canopy, view 4.



Close up photo of bee hive location-filled with foam.



Photo of bee hive on ground.



Photo of tree trunks and canopy branches.

Diameter: 48.4"

Location: 60% (growing in rear of property behind church structure in

property corner. Canopy over three other lots.)

Species: 100% (on protected tree list)

Condition: 60% (overall condition is fair to good. Tree trunks and base of tree good, some minor decay in canopy branches-bee hive in large canopy

branch that was removed and sealed. Some surface root damage. No

evidence of termites observed.)

Total Average Value = 73%

Value x Diameter = 35.3 replacement caliper inches

# Application



T2024-0061

# **Tree Permit Application**

Please Clearly Print All Informa	ation unless indicated otherwise. Date: 2-14-2029					
Tree Address	410 Tryingin ave.					
Cross/Corner Street	Lilla Hand St					
List Tree Name(s) and Quantity	_ Polyndana tree					
Reason(s) for Application:	- PSIVALVIA IME					
(x) Remove	( ) Tree Health 💢 Safety ( ) Other/Explain below					
( ) Transplant						
( ) Heavy Maintenance Trim	( ) Branch Removal ( ) Crown Cleaning/Thinning ( ) Crown Reduction					
Additional Information and	The tree has territies and bees but					
Explanation	mana sure to the state of the s					
	legh for nears. The voots look like the					
	Fall In a word					
Property Owner Name	Neuman United Methods Church					
Property Owner email Address	RG-RIVAS 4 2) golo Com atta: Rudu					
Property Owner Mailing Address	410 Truman aver Rivas					
Property Owner Phone Number	305-797-5649					
Property Owner Signature	1-14-24					
*Representative Name	Kenneth Kina need authorizat					
Representative email Address	remen king little at					
Representative Mailing Address	1600 taled st					
Representative Phone Number	305-206-8101					
*NOTE: A Tree Representation Authorization	form must accompany this application if someone other than the owner will be					
representing the owner at a Tree Commission r	neeting or picking up an issued Tree Permit.					
As of August 1, 2022, application fees	are required. See back of application for fee amounts.					
regarding this application with colored	ncluding cross/corner street. Please identify tree(s) on the property					
	tape of ribbon.					
	2 4					
Roundana	1 whitchead St					
Tivee	90					
	1 1					
Toyma	ab alve xxx					
	# 20					
	5 35 S S S S S S S S S S S S S S S S S S					
	5.5/5					
	5 15 / Si 10 10 10 10 10 10 10 10 10 10 10 10 10					

### Monroe County, FL

#### Disclaimer

The Monroe County Property Appraiser's office maintains data on property within the County solely for the purpose of fulfilling its responsibility to secure a just valuation for ad valorem tax purposes of all property within the County. The Monroe County Property Appraiser's office cannot guarantee its accuracy for any other purpose. Likewise, data provided regarding one tax year may not be applicable in prior or subsequent years. By requesting such data, you hereby understand and agree that the data is intended for ad valorem tax purposes only and should not be relied on for any other purpose.

By continuing into this site you assert that you have read and agree to the above statement.

#### Summary

Parcel ID 00027260-000000 Account# 1028037 Property ID 1028037 11KW Millage Group

Location Address 410 TRUMAN Ave, KEY WEST

**Legal Description** KW PT SUB 3 PT LOT 3 SQR 3 TR 11 00-324 G54-305/07

(Note: Not to be used on legal documents.)

Neighborhood 32060

**Property Class** CHURCHES (7100) Subdivision

Sec/Twp/Rng 06/68/25

Affordable Housing



#### Owner

NEWMAN CHURCH 410 Truman Ave Key West FL 33040

#### Valuation

		2023 Certified Values	2022 Certified Values	2021 Certified Values	2020 Certified Values
+	Market Improvement Value	\$211,946	\$211,946	\$211,946	\$211,946
+	Market Misc Value	\$984	\$984	\$984	\$984
*	Market Land Value	\$1,218,250	\$1,218,250	\$886,000	\$753,100
=	Just Market Value	\$1,431,180	\$1,431,180	\$1,098,930	\$966,030
=	Total Assessed Value	\$1,241,638	\$1,128,762	\$1,026,148	\$932,862
	School Exempt Value	(\$1,431,180)	(\$1,431,180)	(\$1,098,930)	(\$966,030)
=	School Taxable Value	\$0	\$0	\$0	\$0

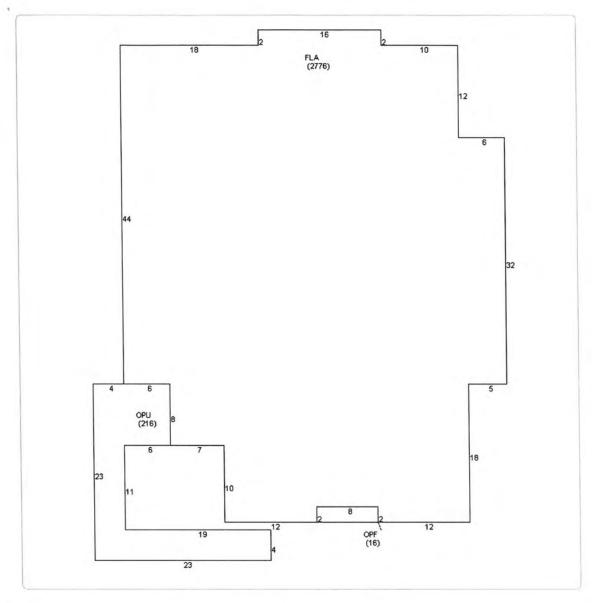
#### **Historical Assessments**

Year	Land Value	<b>Building Value</b>	Yard Item Value	Just (Market) Value	Assessed Value	Exempt Value	Taxable Value	Maximum Portability
2022	\$1,218,250	\$211,946	\$984	\$1,431,180	\$1,128,762	\$1,431,180	\$0	\$0
2021	\$886,000	\$211,946	\$984	\$1,098,930	\$1,026,148	\$1,098,930	\$0	\$0
2020	\$753,100	\$211,946	\$984	\$966,030	\$932,862	\$966,030	\$0	\$0
2019	\$753,100	\$235,496	\$984	\$989,580	\$848,057	\$989,580	\$0	\$0
2018	\$745,569	\$208,692	\$984	\$955,245	\$770,961	\$955,245	\$0	\$0

The Maximum Portability is an estimate only and should not be relied upon as the actual portability amount. Contact our office to verify the actual portability amount.

#### Land


Land Use	Number of Units	Unit Type	Frontage	Depth
COMMERCIAL EXEMPT (100E)	4,430.00	Square Foot	50	89



#### Photos



#### Map



#### **TRIM Notice**

2023 TRIM Notice (PDF)

#### No data available for the following modules: Sales.

The Monroe County Property Appraiser's office maintains data on property within the County solely for the purpose of fulfilling its responsibility to secure a just valuation for ad valorem tax purposes of all property within the County. The Monroe County Property Appraiser's office cannot guarantee its accuracy for any other purpose. Likewise, data provided regarding one tax year may not be applicable in prior or subsequent years, By requesting such data, you hereby understand and agree that the

User Privacy Policy | GDPR Privacy Notice Last Data Upload: 2/14/2024, 5:16:48 AM Contact Us

