

ALCOHOL SALES SPECIAL EXCEPTION APPLICATION CITY OF KEY WEST, FLORIDA • PLANNING DEPARTMENT

Address: 1300 White Street • Key West, Florida 33040

Phone: 305-809-3764

Website: www.cityofkeywest-fl.gov

Application Fee Schedule

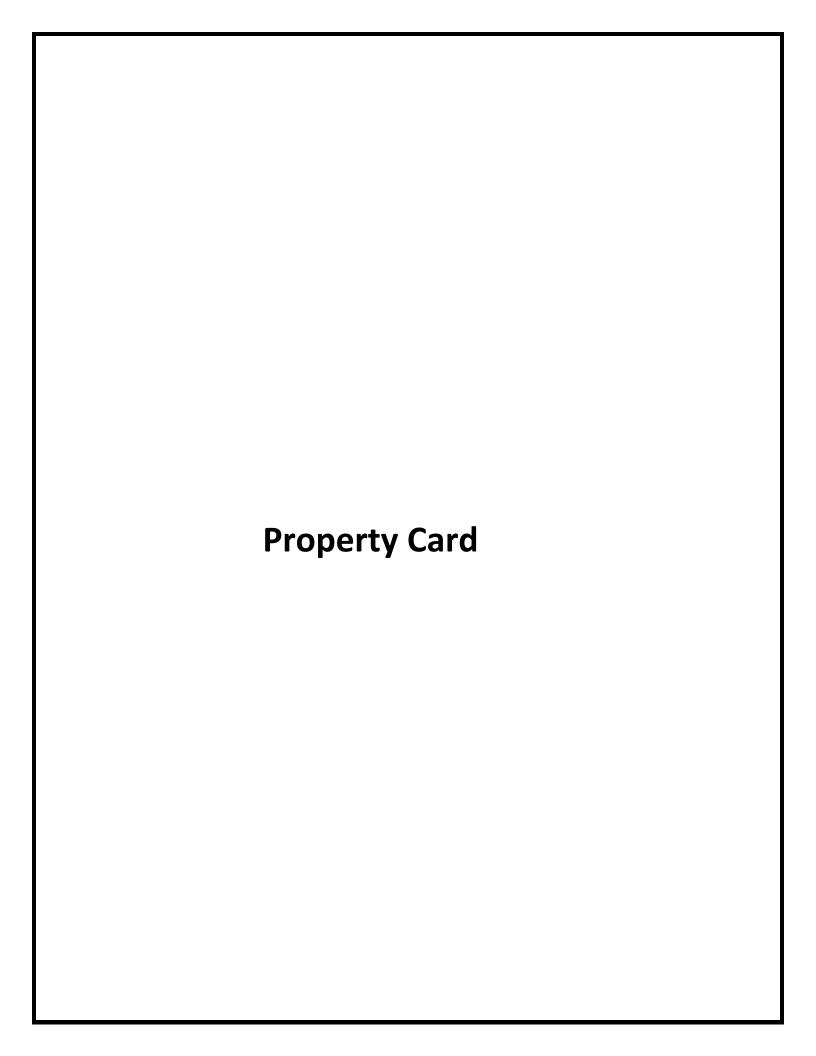
Alcohol Sales Special Exception Application \$ 2,552.56 Advertising and Noticing Fee \$ 341.78 Fire Department Review Fee \$ 121.55 Total Application Fee \$ 3,015.88

Special Exceptions are Quasi-Judicial Hearings, and it is Improper to Speak to Planning Board Members about the Request Outside of the Hearing.

riease	e print of type a response to the following:
1.	Site Address 325 Duval Street
2.	Name of Applicant Spottswood, Spottswood & Sterling, PLLC
3.	Applicant is: Owner Authorized Representative X
	(please see the attached Verification & Authorization Forms)
4.	Address of Applicant 500 Fleming Street, Key West, FL 33040
5.	Phone # of Applicant 305 294-9556Mobile#
6.	E-Mail Address Richard@spottswoodlaw.com
7.	Name of Owner, if different than above The Key West Hotel, LLC
8.	Address of Owner142 Ralph Ave, Copiague, NY 11726
9.	Phone Number of OwnerMobile#
10.	Email Addressrichpesce@icloud.com
11	Zoning District of Parcel HRCC-1 DE# 00004320-000000

12. D	escription of Use and Exception Requested
This is a	n existing guesthouse located directly off of Duval Street. Request is
to sell a	alcohol on the premises to guests of the hotel.
condition applicant specified demonstr owners v neighbor	ote that any special exception granted hereunder may be approved with conditions, which it is shall be monitored in accordance with Section 18-610. The exception shall be to the to only, shall not be transferable and shall only be effective in conjunction with the use(s) in the application. The Planning Board recognizes public input and how the applicant has rated a "good neighbor policy" by contacting or attempting to contact all noticed property who have objected to the application, and by addressing the objections expressed by these is. Further, the Planning Board can consider any other factors they determine relevant to c's health, safety and welfare.
the follow	nning Board may only grant the requested alcohol sales special exception after considering wing criteria. Please provide a response as to how this proposed use and exception meet or ese criteria:
13. D	Demonstrate compatibility with surrounding existing uses:
The property	γ is located within the HRCC-1 zoning district which is the district designated to house the city's
most intense	ely vibrant tourist commercial entertainment activities and is characterized by specialty
	ralk-oriented restaurants, lounges and bars with inviting live entertainment; and transient
residential a	accommodations.
	Demonstrate the extent of conflict between the proposed use and the hours of operation of the acilities:
The hours of o	operation will most closely match the needs of the guests.

15. V	What are the mitigative measures proposed to be implemented by the applicant:
No hazardo	ous materials or conditions are proposed in the sale of alcohol at this location.
The service	area will be confined to the guest house property which is nestled behind and between
other comme	ercial properties.



Monroe County, FL

Disclaimer

The Monroe County Property Appraiser's office maintains data on property within the County solely for the purpose of fulfilling its responsibility to secure a just valuation for ad valorem tax purposes of all property within the County. The Monroe County Property Appraiser's office cannot guarantee its accuracy for any other purpose. Likewise, data provided regarding one tax year may not be applicable in prior or subsequent years. By requesting such data, you hereby understand and agree that the data is intended for ad valorem tax purposes only and should not be relied on for any other purpose.

By continuing into this site you assert that you have read and agree to the above statement.

Summary

Parcel ID 00004320-000000 Account# 1004499 Property ID 1004499 Millage Group 10KW

Location Address

325 DUVAL St REAR, KEY WEST

Legal Description KW PT LOT 4 SQR 24 H3-262 G39-327 OR107-365 OR1190-2210 OR1198-1129 OR1235-1123 OR1235-1124 OR1235-1146 OR1236-2011 OR1236-2031 OR1236-2033 OR1304-1938 OR1370-1576 OR1374-458 OR2584-398 OR2587-2044


OR2599-1466 OR2935-1189 OR2935-1200 OR3254-1964 (Note: Not to be used on legal documents.)

Neighborhood 32030

Property Class HOTEL - LUXURY (3900)

Subdivision Sec/Twp/Rng Affordable Housing

06/68/25



Owner

THE KEY WEST HOTEL LLC 142 Ralph Ave Copiague NY 11726

Valuation

	2023 Certified Values	2022 Certified Values	2021 Certified Values	2020 Certified Values
+ Market Improvement Value	\$1,520,686	\$1,282,184	\$1,498,657	\$1,719,752
+ Market Misc Value	\$217,241	\$184,834	\$166,517	\$171,975
+ Market Land Value	\$2,606,890	\$2,198,030	\$1.665,175	\$1,547,777
= Just Market Value	\$4,344,817	\$3,665,048	\$3,330,349	\$3,439,504
= Total Assessed Value	\$4,029,721	\$3,663,383	\$3,330,349	\$3,266,573
- School Exempt Value	\$0	\$0	\$0	\$0,200,573
= School Taxable Value	\$4,344,817	\$3.665.048	\$3.330.349	\$3 439 504

Historical Assessments

Year	Land Value	Building Value	Yard Item Value	Just (Market) Value	Assessed Value	Exempt Value	Taxable Value	Maximum Portability
2022	\$2,198,030	\$1,282,184	\$184,834	\$3,665,048	\$3,663,383	\$0	\$3,665,048	\$0
2021	\$1,665,175	\$1,498,657	\$166,517	\$3,330,349	\$3,330,349	\$0	\$3,330,349	\$0
2020	\$1,547,777	\$1,719,752	\$171,975	\$3,439,504	\$3,266,573	\$0	\$3,439,504	\$0
2019	\$1,484,806	\$1,336,325	\$148,481	\$2,969,612	\$2,969,612	\$0	\$2,969,612	\$0
2018	\$1,547,562	\$1,392,806	\$154,756	\$3,095,124	\$2,926,476	\$0	\$3,095,124	\$0

The Maximum Portability is an estimate only and should not be relied upon as the actual portability amount. Contact our office to verify the actual portability amount.

Land

Land Use	Number of Units	Unit Type	Frontage	Depth	
(3900)	12,725.00	Square Foot	0	О	

Buildings

Building ID 39307

Style **Building Type**

HOTEL/MOTEL B / 39B

Building Name

Gross Sq Ft 6190 Finished Sq Ft 3595 Stories 2 Floor Condition **EXCELLENT** Perimeter

Exterior Walls

AB AVE WOOD SIDING

Year Built 1933 **EffectiveYearBuilt** 1993

Foundation Roof Type Roof Coverage Flooring Type **Heating Type** Bedrooms

Exterior Walls

Year Built

HARDIE BD

2000

Functional Economic Depreciati Interior W	Obs 0 ion % 40			Full Bathrooms Half Bathrooms Grade Number of Fire Pl	6 0 450 1
Code	Description	Sketch Area	Finished Area	Perimeter	
OPX	EXC OPEN PORCH	700	0	0	
FAT	FINISHED ATTIC	1,512	0	0	
FLA	FLOOR LIV AREA	3,595	3,595	0	
OPU	OP PR UNFIN LL	143	0	0	
OUF	OP PRCH FIN UL	60	0	0	
SBF	UTIL FIN BLK	180	0	0	
TOTAL		6,190	3,595	0	

Building Type M.F. - R2 / R2 EffectiveYearBuilt 2003 Building Name WD CONC PADS GABLE/HIP Foundation Gross Sq Ft 4852 Roof Type Finished Sq Ft 2640 Roof Coverage METAL Stories 2 Floor Flooring Type CONC S/B GRND Condition Perimeter Functional Obs GOOD Heating Type FCD/AIR DUCTED with 0% NONE 296 Bedrooms Full Bathrooms **Economic Obs** Half Bathrooms 0 Depreciation % 28 Grade 550 Interior Walls WD PANL/CUSTOM Number of Fire PI 0 Code Description Sketch Area Finished Area Perimeter OPX **EXC OPEN PORCH** 520 0 FLOOR LIV AREA FLA 2,640 2,640 0 PTO 1,692 0 0 TOTAL 4,852 2,640 0

Yard Items

Building ID

Style

253

Description	Year Built	Roll Year	Size	Quantity	Units	Grade
BRICK PATIO	1979	1980	0×0	1	975 SF	2
CONC PATIO	2000	2001	0×0	1	206 SF	2
TILE PATIO	2000	2001	0×0	1	2736 SF	1
FENCES	2000	2001	5 x 96	1	480 SE	2

Sales

Sale Date	Sale Price	Instrument	Instrument Number	Deed Book	Deed Page	Sale Qualification	Vacant or Improved	Grantor	Grantee
12/15/2023	\$4,899,000	Warranty Deed	2444307	3254	1964	99 - Unqualified	Improved	TT 1000, NO. AND THE MAN THE PROPERTY OF THE	
11/7/2018	\$100	Warranty Deed	2193863	2935	1200	30 - Unqualified	Improved		
11/7/2018	\$100	Quit Claim Deed	2193862	2935	1198	11 - Unqualified	Improved		
11/7/2018	\$100	Quit Claim Deed	2193860	2935	1189	30 - Unqualified	Improved		
9/10/2012	\$0	Quit Claim Deed		2599	1466	11 - Unqualified	Improved		
9/10/2012	\$0	Quit Claim Deed		2587	2044	11 - Unqualified	Improved		
8/13/2012	\$0	Quit Claim Deed		2584	398	11 - Unqualified	Improved		
9/1/1995	\$450,000	Warranty Deed		1370	1576	U - Unqualified	Improved		
11/1/1992	\$1,100,000	Warranty Deed		1235	1146	Q - Qualified	Improved		

Permits

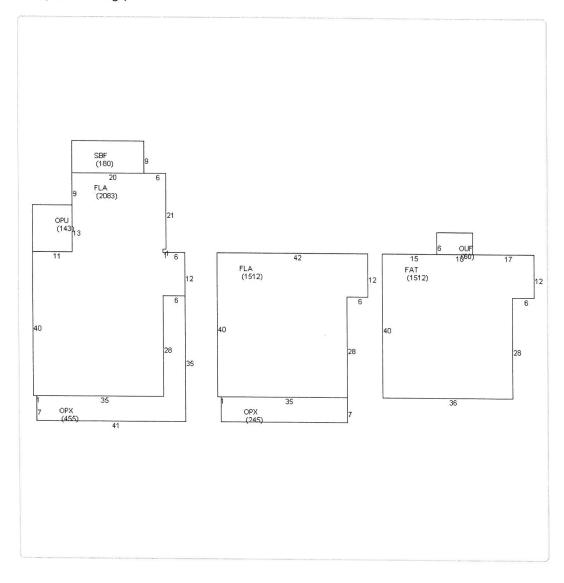
Number \$	Date Issued	Date Completed	Amount	Permit Type	Notes ≑
23-2238	8/4/2023		\$20,000	Commercial	Replace stagger stepped stairs with new spiral staircase
18- 00001819	5/2/2018		\$18,000	Commercial	TEAR OFF OLD METAL SHINGLES ROOF SYSTEM REPLACE ANY ROTTED SHEATHING AND NAIL EXISTING SHEATHING TO CURRENT CODE OF 6" O.C. INSTALL GRACE ICE & WATER SHIELD HT INSTALL BERRIDGE METAL SHINGLES ROOF MEATL SHINGLES SYSTEM TO METAL EXISTING ROOF THAT WAS THERE BEFOER THE REPLACEMENT. N.O.C REQUIRED. HARC INSPECTION REQURED. GH
15-4163	10/28/2015	5/13/2017	\$2,400	Commercial	REPAIR EXISTING EXTERIOR STAIRWELL. INSTALL NEW STRINGERS AS NEEDED.
15-2512	7/30/2015	7/29/2017	\$4,500	Commercial	REPLACE PORCH DECKING WITH SAME, 1 X 4 T & G. PAINT GREY.
13-0070	1/11/2013		\$1,400	Commercial	FRABRICATE AND INSTALL NEW AWNING FABRIC ON EXISTING AWNING FRAME 14'w x 11' PROJECTION + 154 SQ FT (FABRIC TO BE SAME COLOR)
02-1071	5/1/2002	8/16/2002	\$8,000		CHANGE 5-TON A/C
01-1773	4/11/2002	8/16/2002	\$7,500		EXTERIOR LIGHTS
01-4039	12/28/2001	8/16/2002	\$2,800		AWNING & SIGN
01-3860	12/6/2001	8/16/2002	\$4,000		ROOFING
9803624	8/11/1999	9/14/2000	\$287,500		NEW 2 STORY BLDG

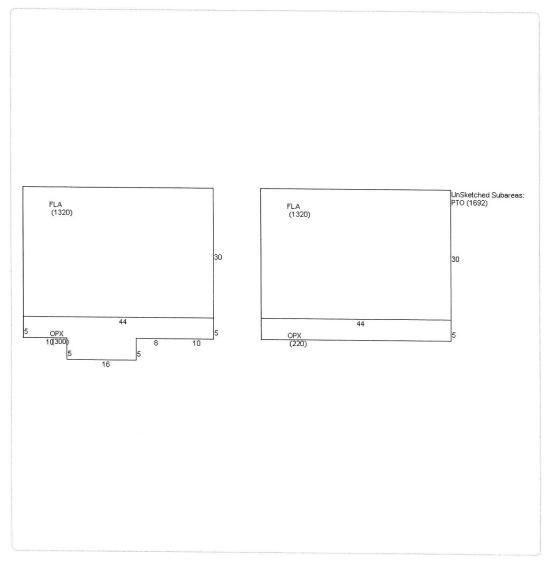
	Date Issued	Date Completed	Amount	Daniel Torre	
Number \$	\$	\$	\$	Permit Type	Notes ≑
9902817	8/11/1999	9/14/2000	\$7,500		JOIN UNITS/REDUCE BY 2 UN
9802353	7/31/1998	12/7/1998	\$2,500	Commercial	REPAIR FLOOR
9801862	6/22/1998	12/7/1998	\$200	Commercial	ELECTRICAL
9801238	4/27/1998	12/7/1998	\$1,500	Commercial	HANDICAPP ENTRANCE
9801112	4/6/1998	12/7/1998	\$1,500	Commercial	A/C DUCTS
9801040	3/31/1998	12/7/1998	\$6,000	Commercial	ROOF
9703612	10/23/1997	12/7/1998	\$1,200	Commercial	REMOVE CON, FENCE
9703140	9/19/1997	12/7/1998	\$2,000	Commercial	REPAIR FENCE LEFT SIDE
9702974	9/10/1997	12/7/1998	\$7,000	Commercial	REPAINT BLDG

View Tax Info

View Taxes for this Parcel

Sketches (click to enlarge)





Photos





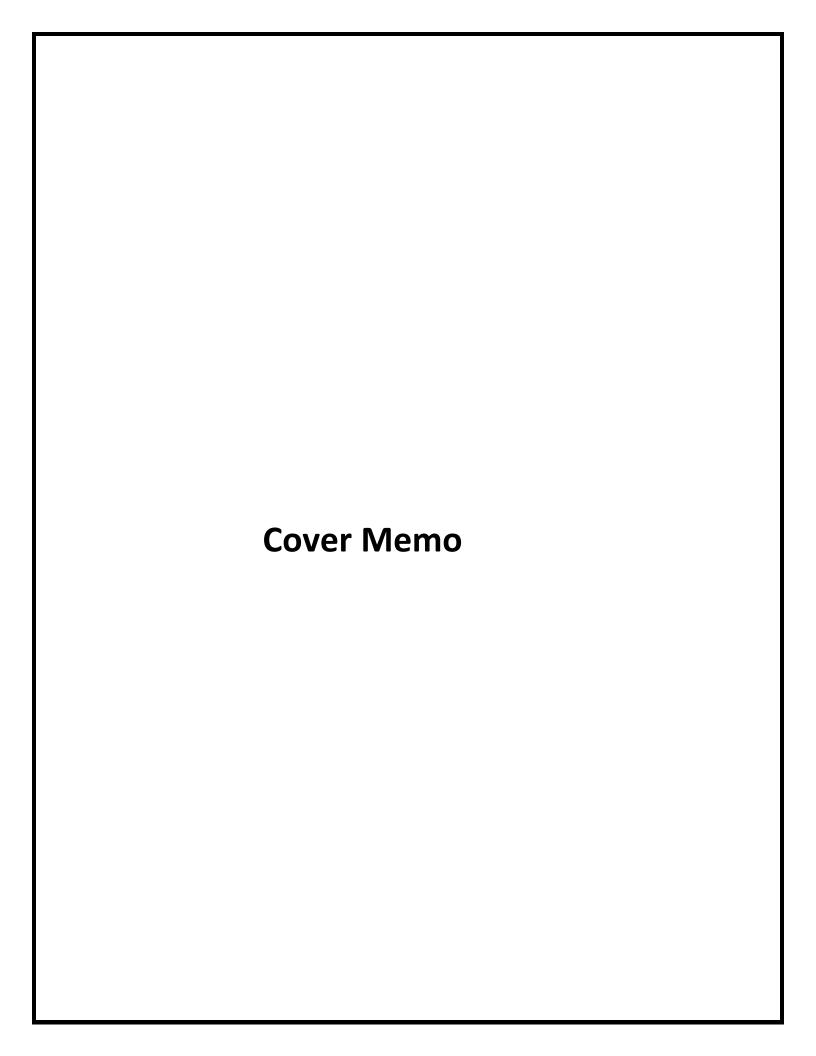
Мар



TRIM Notice



<u>User Privacy Policy</u> <u>GDPR Privacy Notice</u> <u>Last Data Upload: 12/29/2023, 4:11:25 AM</u>



SPOTTSWOOD, SPOTTSWOOD, SPOTTSWOOD & STERLING, PLLC

ATTORNEYS AND COUNSELORS AT LAW 500 FLEMING STREET KEY WEST, FLORIDA 33040

JOHN M. SPOTTSWOOD, JR. ERICA HUGHES STERLING ROBERT A. SPOTTSWOOD, JR. RICHARD J. McCHESNEY ROBERT H. GEBAIDE

OF COUNSEL:

JOHN M. SPOTTSWOOD (1920 – 1975) ROBERT A. SPOTTSWOOD of Counsel WILLIAM B. SPOTTSWOOD of Counsel

January 10, 2024

Katie Halloran, Planning Director City of Key West Planning Department 1300 White Street Key West, Florida 33040

325 Duval Street, Key West, Florida 33040

Alcohol Sales Special Exception Application

Dear Ms. Halloran,

RE:

On behalf of our client, The Key Wet Hotel, LLC, please find attached an application for an exception to alcohol sales at the above referenced location. Because the guesthouse is located within 300 feet of St. Paul's Episcopal Church, we have included a letter of no objection signed by The Very Reverend Donna S Mote.

Please don't hesitate to contact us with any questions or concerns.

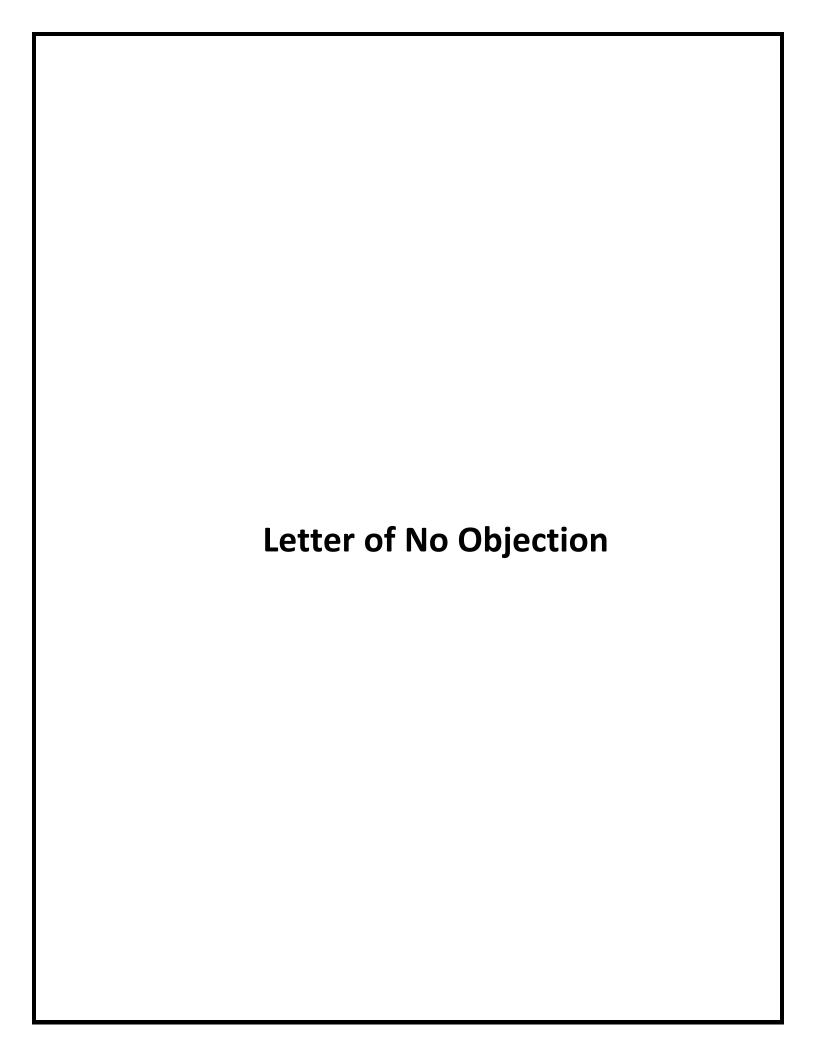
Respectfully,

Lori L Thompson

Research and Planning Coordinator

Telephone | 305-294-9556 Facsimile | 305-504-2696





January 412024

Planning Department City of Key West 1300 White Street Key West, FL 33040

RE: Casa 325 Guesthouse – 325 Duval Street Exception to Alcohol Sales


Dear Planning Chair and Commissioners,

We, at St. Paul's Episcopal Church located at 401 Duval Street, have no objection to the owners of the guesthouse at 325 Duval Street being able to sell alcoholic beverages at their location.

Thank you for the opportunity to provide an objection or support of the application before you.

Respectfully submitted,

Rector, St. Paul's Episcopal Church



City of Key West Planning Department



Authorization Form

(Where Owner is a Business Entity)


Please complete this form if someone other than the owner is representing the property owner in this matter.
Richard Pesce
I,as Please Print Name of person with authority to execute documents on behalf of entity
Richard Pesce Name of office (President, Managing Member) of The Key West Hotel LL Name of owner from deed
authorize Richard McChesney/Spottswood, Spottswood, Spottswood & Sterling
Please Print Name of Representative
to be the representative for this application and act on my/our behalf before the City of Key West.
Signature of person with authority to execute documents on behalf on entity owner
Subscribed and sworn to (or affirmed) before me on this December 18 = 7023 Date
by Richard Pesce
Name of person with authority to execute documents on behalf on entity owner
He/She is personally known to me or has presented NYS Driver's Liceuse as identification.
STEVEN YOW Notary Public, State of New York
No. 01YO6121063 Notary's Signature and Seal Qualified in New York County Commission Expires Jan. 3, 20
•
Name of Acknowledger typed, printed or stamped
N75 O1Y06171063 Commission Number, if any

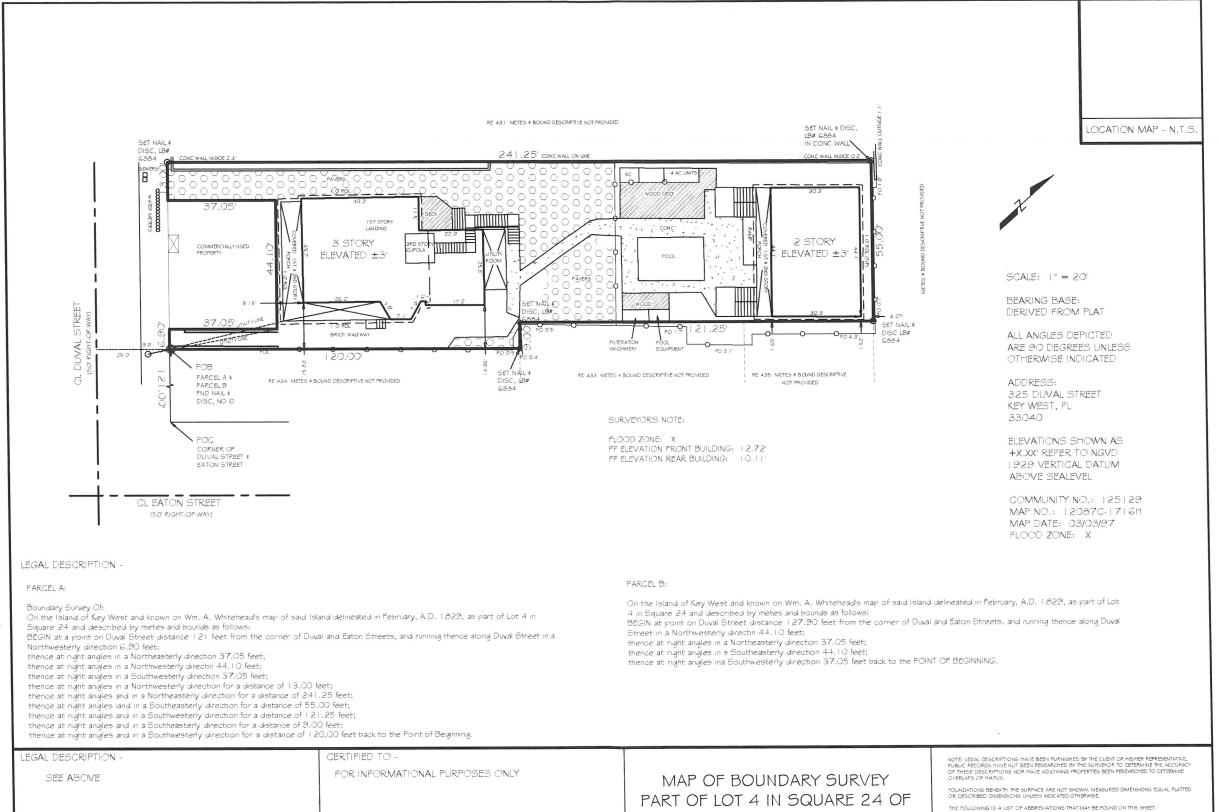


City of Key West Planning Department Verification Form

(Where Applicant is an entity)

I, Richard J. McChesney	_, in my capacity as	Member	
(print name)			ent, managing member)
of Spottswood,	Spottswood, Spo	ottswood & Sterling	
	(print name	of entity)	
being duly sworn, depose and say the deed), for the following proper			
3	325 Duval Street,	Key West, FL	
	Street address of s	ubject property	
I, the undersigned, declare under Authorized Representative of the drawings and sketches attached he true and correct.	property involved in	n this application; that t	the information on all plans.
In the event the City or the Plant untrue or incorrect, any action or	ning Department reli approval based on sa	es on any representation id representation shall b	n herein which proves to be subject to revocation.
Signature of Applicant Subscribed and sworn to (or affirm		nis	by
Name of Applicant	- SWEY	tione .	
He/She is personally known to me Notary Signature and Se	e or has presented		as identification.
Name My Commission Name Exp.12/16/2025 Commission Number, if a			





SCALE: 1"=20

FIELD WORK O3/22/05

DATE MINIMUM TECHNICAL STANDARDS AS SET FORTH BY THE FILDRIDA BOARD OF
PRESSIONAL SURVEY WAS MADE UNIDER MY RESPONSIBLE CHARGE AND MEETS
THE MINIMUM TECHNICAL STANDARDS AS SET FORTH BY THE FILDRIDA BOARD OF
PRESSIONAL SURVEYORS AND MAPPERS IN CHARGE AND MEETS
TO BE MINIMUM TECHNICAL STANDARDS AS SET FORTH BY THE FILDRIDA BOARD OF
PROFESSIONAL SURVEYOR AND MAPPER

SUBPARAGRAPH (18) 105FTBACKS), (18)3(BICKFOACHMENTS), 8 1(B)-4(EASEMENTS), SCHEDULE

PROFESSIONAL SURVEYOR AND MAPPER

PROFESSIONAL SURVEYOR AND MAPPER

RAWN BY: KB
HECKED BY: RR

30364 QUAIL ROOST TRAIL, BIG PINE KEY, FL 33043 0FFICE (305) 872 - 1348

FAX (305) 872 - 5622

MAP OF BOUNDARY SURVEY
PART OF LOT 4 IN SQUARE 24 OF
WILLIAM A. WHITEHEAD'S
MAP OF KEY WEST

E FOLLOWING IS A LIST OF ABBREVIATIONS THAT MAY BE FOUND ON THIS S

DELTA CONTRAL ANGE ASPH A ASPHALT A SPHALT A SPHALT CHERTING MONIMONI CHERTING MONIM

FOL TRIVET ON LINE

FOL TRIVET ON COMMUNICOMENT

FOL TRIVET ON COMMUNICOMENT

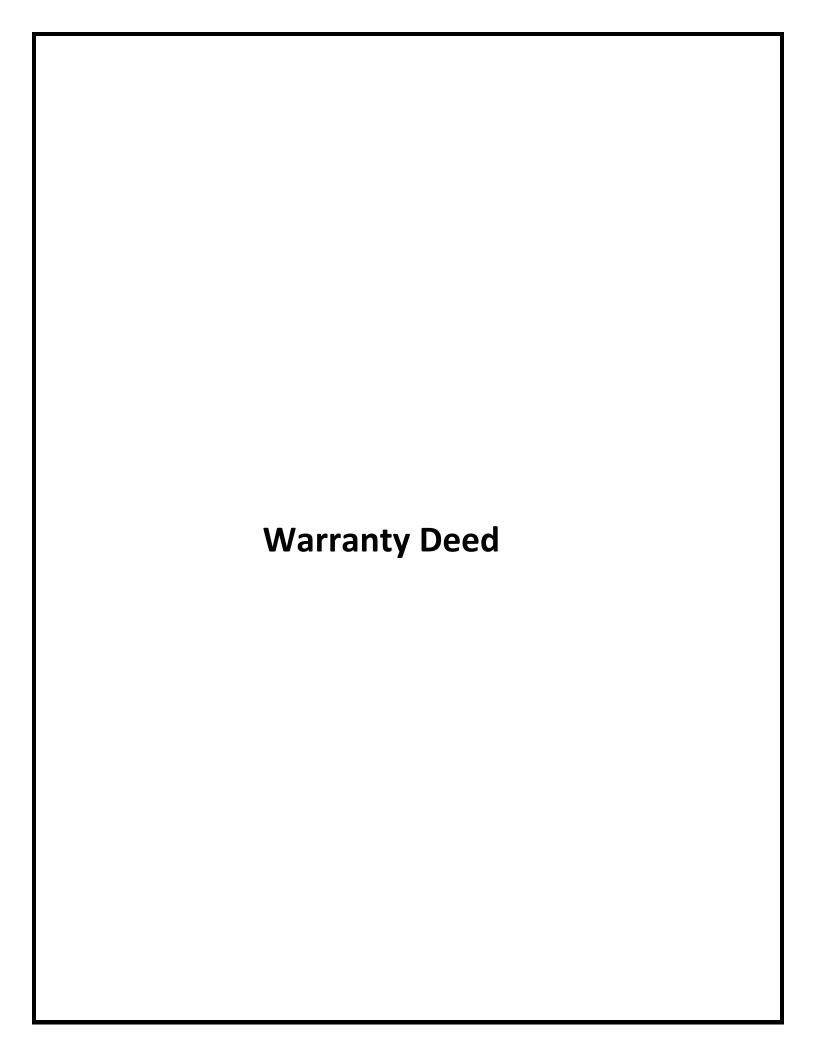
FOL TRIVET ON COMMUNICOMENT

FOL TRIVET ON COMMUNICOMENT

FOL TRIVET

FOL TR

PRC = POINT OF REVENES CURPRM = PROMABINE SET REDICE
MORNINGET
FT = POINT OF TANCOUT
R. RADIUS
ROL = ROCH OVERHANG UNC
ROL = ROCH OVERHANG UNC
ROW = RIGHT OF WAY
ROW = RIGHT OF WAY
LOW = RIGHT OF WAY
LOW = RIGHT OF WAY
WAY = WATER METER.
WAY = WATER METER.



Doc # 2444307 Bk# 3254 Pg# 1964 Recorded 12/15/2023 at 12:46 PM Pages 2 Filed and Recorded in Official Records of MONROE COUNTY KEVIN MADOK REC: \$18.50 Deed Doc Stamp \$34,293.00

Prepared by and return to:
David Van Loon
Attorney at Law
Highsmith & Van Loon, P.A.
3158 Northside Drive
Key West, FL 33040
305-296-8851
File Number: 22-9-82
Will Call No.:

Parcel Identification No. **00004320-000000** \$4,899,000.00

[Space Above This Line For Recording Data]

Warranty Deed

(STATUTORY FORM - SECTION 689.02, F.S.)

This Indenture made this 15th day of December, 2023 between Casa 325 Suites, LLC, a Florida limited liability company whose post office address is 1523 Patricia Street, Key West, FL 33040 of the County of Monroe, State of Florida, grantor*, and The Key West Hotel, LLC, a Florida limited liability company whose post office address is 142 Ralph Avenue, Copiague, NY 11726 of the County of Suffolk, State of New York, grantee*,

Witnesseth that said grantor, for and in consideration of the sum of TEN AND NO/100 DOLLARS (\$10.00) and other good and valuable considerations to said grantor in hand paid by said grantee, the receipt whereof is hereby acknowledged, has granted, bargained, and sold to the said grantee, and grantee's heirs and assigns forever, the following described land, situate, lying and being in Monroe County, Florida, to-wit:

On the Island of Key West and known on Wm. A. Whitehead's map of said Island delineated in February, A.D. 1829, as part of Lot 4, in Square 24 and described by metes and bounds as follows:

Begin at a point on Duval Street distance 121 feet from the corner of Duval and Eaton Streets, and running thence along Duval Street in a Northwesterly direction 6.90 feet; thence at right angles in a Northwesterly direction 37.05 feet; thence at right angles in a Northwesterly direction 44.10 feet; thence at right angles in a Southwesterly direction 37.05 feet; thence at right angles in a Northwesterly direction for a distance of 13.00 feet; thence at right angles and in a Northwesterly direction for a distance of 55.00 feet; thence at right angles and in a Southwesterly direction for a distance of 121.25 feet; thence at right angles and in a Southwesterly direction for a distance of 121.25 feet; thence at right angles and in a Southwesterly direction for a distance of 120.00 feet back to the Point of Beginning.

Subject to taxes for 2023 and subsequent years; covenants, conditions, restrictions, easements, reservations and limitations of record, if any.

Subject to a Purchase Money First Mortgage, given by Grantee to Grantor, securing the original principal sum of \$8,000,000.00.

and said grantor does hereby fully warrant the title to said land, and will defend the same against lawful claims of all persons whomsoever.

* "Grantor" and "Grantee" are used for singular or plural, as context requires.

In Witness Whereof, grantor has hereunto set grantor's hand and seal the day and year first above written.

DoubleTime®

Thomas Favelli

Casa 325 Suites, LLC, a Florida limited liability company

Doc. # 2444307 Page Number: 2 of 2

Signed, sealed and delivered in our presence:

Witness Name: Kim Highsmith

Witness A 2156 Northside Dr., Key West, FL 33040

Witness Address:

David Van Loon

3158 Northside Dr., Key West, FL 33040

State of Florida County of Monroe

The foregoing instrument was acknowledged before me by means of physical presence or online notarization, this 15th day of December, 2023 by Thomas Favelli of Casa 325 Suites, LLC, on behalf of the company, who is personally known to me or [X] has produced a driver's license as identification.

[Notary Seal]

DAVID VAN LOON MY COMMISSION # HH 395802

Printed Name:

My Commission Expires: